# **Grantee: Texas - GLO**

# Grant: B-16-DL-48-0001

# April 1, 2024 thru June 30, 2024 Performance Report

**Contract End Date:** 

**Estimated PI/RL Funds:** 

11/01/2027

Active

\$0.00

**Grant Status:** 

#### **Grant Number:** B-16-DL-48-0001

Grantee Name: Texas - GLO

**Grant Award Amount:** \$238,895,000.00

LOCCS Authorized Amount: \$238,895,000.00

**Total Budget:** \$238,895,000.00

# **Disasters:**

#### **Declaration Number**

FEMA-4266-TX FEMA-4269-TX FEMA-4272-TX

#### **Narratives**

#### **Disaster Damage:**

Over the past two years, Texas has experienced major disaster events — including numerous floods, tornadoes, and wildfires — that have produced six disaster declarations spread over 160 of the state's 254 counties. The Texas counties impacted represent 76 percent of the Texas population, or 20.9 million people — a population greater than that of 48 states. In particular, the recent 2016 events were devastating, killing 29 Texans and causing significantly more public and private property damage due to the compounding effects of the 2015 floods.

The Texas General Land Office estimates a combined loss of over \$2 billion in unmet long-term recovery need, given the impact of the multiple disasters suffered by Texas in both 2015 and 4 | Page 2016. Impacts tied to business interruption, economic losses, unemployment, property tax revenue decreases, agricultural losses, and other measures that are difficult to quantify, are not considered when allocations are made. The 2016 flooding and devastation spanning from March to June resulted in three qualifying events for appropriation under Public Laws 114-223 and 114-254

On April 17, 2016 (DR-4269) Texas was hit with a sixth catastrophic rain event over a 12-month period, initiating a rare flash flood "emergency warning" by the National Weather Service's Houston/Galveston Weather Forecast Office. The rare warning criteria was on target, given the consequences to a highly vulnerable population. The severe flooding greatly affected first responders' abilities to assist residents and, in some instances, even required the rescue of first responders themselves. Parts of Southeast Texas received 10

inches or more of rain during a 24-hour period, with the heaviest rainfall occurring north and west of Houston.3 The devastating floods covered the seven counties. The president approved the governor's Major Disaster Declaration on April 25, 2016, with Amendment #1

issued on May 2, 2016, and Amendment #2 on May 9, 2016.

#### **Recovery Needs:**

The state will be focusing on the variety of data that help provide a comprehensive understanding of the unmet need across Texas in the housing and non-housing sectors. Given the extent of counties impacted by the disasters, a part of the unmet need calculations was determined using data provided by the Texas Division of Emergency Management (TDEM) for all applicants. These data come from the Emergency Management Mission Integrated Environment (EMMIE) database. The total projected cost for damages tied to the 2016 disasters is \$201,341,450. This results in the state's unmet need from public assistance totaling \$57,885,667 with a resiliency multiplier of 15 percent.

The data for housing unmet needs comes from the Federal Emergency Management Agency (FEMA) and the National Emergency Management Information System (NEMIS) database. For the three disaster declarations in 2016, the total FEMA Verified Loss (FVL) is \$186,361,160. The state's unmet need relating to FEMA Individual Assistance (IA) is \$88,131,592 with a resilience multiplier of 15 percent. The figure for unmet need was calculated by FEMA as being FVL minus all assistance provided through the National Flood Insurance Program (NFIP), FEMA housing assistance, and Small Business Administration (SBA) assistance, as well as other assistance that could be accounted for.

The unmet need, as identified by the SBA using the total verified loss of households and businesses, is \$309,254,300 for housing and \$104,720,409 for businesses. These figures also take into consideration a resilience multiplier of 15 percent totaling \$40,337,517 for housing data and \$13,659,184 for business data. FEMA and SBA data alone yield an unmet need for the state of Texas totaling \$559,991,968.

#### Obligation Date:

**Review by HUD:** Submitted - Await for Review

**QPR Contact:** No QPR Contact Found

Award Date:



Overall	This Report Period	To Date
Total Projected Budget from All Sources	\$44,534.25	\$230,402,492.11
Total Budget	\$44,534.25	\$230,402,492.11
Total Obligated	\$44,534.24	\$230,553,505.99
Total Funds Drawdown	\$4,739,987.54	\$173,883,863.36
Program Funds Drawdown	\$4,739,987.54	\$173,883,863.36
Program Income Drawdown	\$0.00	\$0.00
Program Income Received	\$0.00	\$0.00
Total Funds Expended	\$4,739,987.54	\$173,883,863.36
HUD Identified Most Impacted and Distressed	\$14,601,645.11	\$137,949,486.09
Other Funds	\$ 0.00	\$ 0.00
Match Funds	\$ 0.00	\$ 0.00
Non-Match Funds	\$ 0.00	\$ 0.00
Funds Expended		
Overall	This Period	To Date
Arcola	\$ 0.00	\$ 660,007.05
Deweyville Independent School District	\$ 0.00	\$ 5,016,171.13
Fort Bend County	\$ 0.00	\$ 187,481.56
Fulshear, City of	\$ 0.00	\$ 299,883.60
Grimes County	\$ 0.00	\$ 1,977,932.07
Harris, County	\$ 0.00	\$ 28,789,427.78
Houston, City of	\$ 95,675.00	\$ 19,104,870.94
Humble	\$ 0.00	\$ 1,311,813.44
Jasper	\$ 1,043,011.80	\$ 1,395,840.85
Jasper County	\$ 0.00	\$ 1,690,367.95
Jefferson	\$ 0.00	\$ 1,960,233.96
Austin County	\$ 0.00	\$ 2,006,905.31
Jersey Village, City of	\$ 0.00	\$ 1,645,081.27
Katy, City of	\$ 0.00	\$ 1,749,417.87
Kendleton, City of	\$ 0.00	\$ 715,972.23
Lee, County of	\$ 0.00	\$ 193,110.60
Linden	\$ 0.00	\$ 1,516,599.13
Madison County	\$ 0.00	\$ 2,009,423.20
Madisonville	\$ 0.00	\$ 1,969,154.25
Magnolia	\$ 0.00	\$ 1,820,761.90
Missouri City	\$ 0.00	\$ 321,833.40
Montgomery	\$ 0.00	\$ 1,167,963.94
Bastrop County	\$ 0.00	\$ 416,095.24
Montgomery County	\$ 0.00	\$ 3,037,671.94
Navasota	\$ 0.00	\$ 1,798,499.51
Newton County	\$ 584,389.71	\$ 25,746,488.39
Oak Ridge North, City of	\$ 0.00	\$ 239,800.57
Pasadena	\$ 0.00	\$ 1,897,394.13
Patton Village, City of	\$ 1,800,956.42	\$ 9,181,120.68
Rosenberg	\$ 0.00	\$ 713,974.17
San Felipe, Town of	\$ 0.00	\$ 1,986,712.34
San Jacinto County	\$ 0.00	\$ 1,808,731.12
Sealy	\$ 0.00	\$ 1,737,255.90
Baytown	\$ 0.00	\$ 1,213,152.59
Simonton, City of	\$ 0.00	\$ 637,938.01
Stagecoach	\$ 0.00	\$ 1,452,684.66

2



Stephenville, City of	\$ 0.00	\$ 1,984,374.29
Texas A&M University System, The	\$ 0.00	\$ 1,927,169.36
Texas General Land Office	\$ 491,949.83	\$ 11,700,123.64
Tomball	\$ 0.00	\$ 1,596,074.10
Wallis	\$ 0.00	\$ 1,979,653.80
Wharton	\$ 0.00	\$ 754,340.92
Willis	\$ 0.00	\$ 1,309,235.86
Woodloch	\$ 0.00	\$ 741,604.12
Brazoria County	\$ 0.00	\$ 13,681,214.35
Woodville	\$ 0.00	\$ 1,625,606.20
Brookshire, City of	\$ 511,199.80	\$ 1,956,526.02
Clifton, City of	\$ 0.00	\$ 2,003,906.26
Conroe	\$ 0.00	\$ 1,692,965.67
Cross Plains, City of	\$ 212,804.98	\$ 1,553,296.09

# **Progress Toward Required Numeric Targets**

Requirement	Target	Projected	Actual
Overall Benefit Percentage	70.00%	88.22%	64.19%
Minimum Non Federal Match	\$.00	\$.00	\$.00
Overall Benefit Amount	\$156,623,600.41	\$189,894,057.54	\$143,628,469.60
Limit on Public Services	\$35,834,250.00	\$.00	\$.00
Limit on Admin/Planning	\$47,779,000.00	\$15,146,999.42	\$13,638,441.49
Limit on Admin	\$11,944,750.00	\$10,257,499.42	\$9,475,608.00
Most Impacted and Distressed	\$191,116,000.00	\$187,343,988.84	\$137,949,486.09

# **Overall Progress Narrative:**

OVERALL NARRATIVE

During the reporting period, two contracts were able to be fully administratively closed. The majority of contracts are in or nearing the closeout stage. An Action Plan Amendment is under development in order to reallocate the deobligated and/or unutilized funds.

Subrecipient Housing and Infrastructure Program

7 contracts remain active at various stages of activity. 23 have received a closeout letter and 20 are in the closeout phase.

Houston - Buyout Program

During the reporting period, 3 tenants have received 100% benefits and have been reimbursed by the GLO. 1 tenant was not included in the Q4 2023 report. The GLO has reimbursed the City of Houston 53 URA payments.

Measure Description - Q2 Number of Households Relocated during Quarter (Not yet reportable in DRGR) - 4

Affordable Rental Program

Program is continuing compliance monitoring for projects that have completed construction and will be reporting beneficiaries as that data is collected.

Planning

The one active contract for the Combined River Basins Flood Plain Model Reviewer continues to draw against their allocation of funds. There are no other active contracts at this time.

# **Project Summary**

Project #, Project Title	This Report	To Date	
	Program Funds Drawdown	Project Funds Budgeted	Program Funds Drawdown
0001, ADMINISTRATION	(\$14,000.00)	\$11,944,750.00	\$9,475,608.00
0002, PLANNING	\$491,949.83	\$4,889,500.00	\$4,162,833.49
0003, BRAZORIA COUNTY	\$0.00	\$17,315,431.00	\$13,681,214.35



0004, FORT BEND COUNTY	\$0.00	\$18,612,984.94	\$3,956,041.23
0005, HARRIS COUNTY	\$95,675.00	\$66,524,629.00	\$56,888,280.91
0006, MONTGOMERY COUNTY	\$0.00	\$24,292,224.00	\$13,290,640.95
0007, NEWTON COUNTY	\$584,389.71	\$35,695,018.00	\$30,762,659.52
0008, RSA HOUSING	\$738,004.78	\$10,101,009.74	\$6,415,279.39
0009, RSA INFRASTRUCTURE	\$1,043,011.80	\$30,504,897.60	\$27,898,137.13
0010, MI County Competition	\$1,800,956.42	\$19,014,555.72	\$7,353,168.39
9999, Restricted Balance	\$0.00	\$0.00	\$0.00
DELETED-ACTIVITIES, DELETED-ACTIVITIES (Temporary)	\$0.00	\$0.00	\$0.00

# Activities

**Project # /** 

# 0001 / ADMINISTRATION



# Grantee Activity Number: 19-076-049\_SC\_Admin\_CrossPlains Activity Title: Administration

Activity Type:	Activity Status:
Administration	Under Way
Project Number:	Project Title:
0001	ADMINISTRATION
Projected Start Date:	Projected End Date:
05/05/2020	06/30/2025
Benefit Type:	<b>Completed Activity Actual End Date:</b>
N/A	
National Objective:	<b>Responsible Organization:</b>
N/A	Cross Plains, City of

Overall	Apr 1 thru Jun 30, 2024	To Date
Total Projected Budget from All Sources	\$0.00	\$14,000.00
Total Budget	\$0.00	\$14,000.00
Total Obligated	\$0.00	\$14,000.00
Total Funds Drawdown	(\$14,000.00)	\$0.00
Program Funds Drawdown	(\$14,000.00)	\$0.00
Program Income Drawdown	\$0.00	\$0.00
Program Income Received	\$0.00	\$0.00
Total Funds Expended	(\$14,000.00)	\$0.00
Cross Plains, City of	(\$14,000.00)	\$0.00
Most Impacted and Distressed Expended	\$0.00	\$0.00

### **Activity Description:**

The City of Cross Plains administration costs related to disaster.

#### **Location Description:**

Activities shall take place in the City of Cross Plains. Zip Code 76443.

#### **Activity Progress Narrative:**

Drawn amounts from this activity were reallocated to the 19-076-049\_SC\_ARP-LMH\_CrossPlains. Activity will be deleted.

### **Accomplishments Performance Measures**



No Beneficiaries Performance Measures found.

#### **Activity Locations**

No Activity Locations found.

Other Funding Sources No Other Funding Sources Found

# **Other Funding Sources Budgeted - Detail**

**No Other Match Funding Sources Found** 

**Activity Supporting Documents:** 





# **Grantee Activity Number: GLO-Admin Activity Title: Administration**

Activity Type:	Activity Status:
Administration	Under Way
Project Number:	Project Title:
0001	ADMINISTRATION
Projected Start Date:	Projected End Date:
11/10/2017	10/01/2025
Benefit Type:	<b>Completed Activity Actual End Date:</b>
N/A	
National Objective:	Responsible Organization:
N/A	Texas General Land Office

Overall Total Projected Budget from All Sources	<b>Apr 1 thru Jun 30, 2024</b> \$0.00	<b>To Date</b> \$10,232,350.93
Total Budget	\$0.00	\$10,232,350.93
Total Obligated	\$0.00	\$10,232,350.93
Total Funds Drawdown	\$0.00	\$9,464,459.51
Program Funds Drawdown	\$0.00	\$9,464,459.51
Program Income Drawdown	\$0.00	\$0.00
Program Income Received	\$0.00	\$0.00
Total Funds Expended	\$0.00	\$9,464,459.51
Most Impacted and Distressed Expended	\$8,185,880.74	\$8,185,880.74

### **Activity Description:**

Administration costs related to the disaster.

#### **Location Description:**

Activities shall take place throughout the impacted areas.

#### **Activity Progress Narrative:**

Most Impacted and Distressed expenditure were added to allign with previously reported expenditure.

### **Accomplishments Performance Measures**

**No Accomplishments Performance Measures** 

### **Beneficiaries Performance Measures**

No Beneficiaries Performance Measures found.



# **Activity Locations**

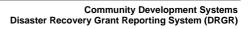
### No Activity Locations found.

Other Funding Sources No Other Funding Sources Found

# **Other Funding Sources Budgeted - Detail**

### No Other Match Funding Sources Found

Activity Supporting Do	cuments:	None
Project # /	0002 / PLANNING	





# Grantee Activity Number: 19-181-000\_00\_Plan\_Texas A&M University Activity Title: Texas A&M-Planning

Activity Type:	Activity Status:
Planning	Under Way
Project Number:	Project Title:
0002	PLANNING
Projected Start Date:	Projected End Date:
02/18/2019	10/31/2023
Benefit Type:	Completed Activity Actual End Date:
Area(Survey)	
National Objective:	<b>Responsible Organization:</b>
N/A	Texas A&M University System, The

Overall	<b>Apr 1 thru Jun 30, 2024</b>	To Date
Total Projected Budget from All Sources	\$0.00	\$2,000,000.00
Total Budget	\$0.00	\$2,000,000.00
Total Obligated	\$0.00	\$2,000,000.00
Total Funds Drawdown	\$0.00	\$1,927,169.36
Program Funds Drawdown	\$0.00	\$1,927,169.36
Program Income Drawdown	\$0.00	\$0.00
Program Income Received	\$0.00	\$0.00
Total Funds Expended	\$0.00	\$1,927,169.36
Most Impacted and Distressed Expended	\$1,600,000.00	\$1,600,000.00

#### **Activity Description:**

Texas A&M shall complete a comprehensive planning study entitled ¿Measuring, Mapping, and Managing Flood Risk in Texas,¿ to measure, map, model, and visually present data recorded during historical flood events across Texas and recommend techniques to mitigate future hazards and risks of flooding in targeted regions of Texas affected by the 2016 Floods (the ¿Project¿).

#### **Location Description:**

Activities shall take place throughout the impacted areas.

#### **Activity Progress Narrative:**

Most Impacted and Distressed expenditure were added to allign with previously reported expenditure.

### **Accomplishments Performance Measures**



No Beneficiaries Performance Measures found.

#### **Activity Locations**

No Activity Locations found.

Other Funding Sources No Other Funding Sources Found

# **Other Funding Sources Budgeted - Detail**

**No Other Match Funding Sources Found** 

**Activity Supporting Documents:** 





# **Grantee Activity Number: GLO-Planning Activity Title: Planning**

#### **Activity Type: Activity Status:** Under Way Planning **Project Number: Project Title:** 0002 PLANNING **Projected Start Date: Projected End Date:** 11/11/2017 10/01/2025 **Benefit Type: Completed Activity Actual End Date:** Area (Survey) **National Objective: Responsible Organization:** Texas General Land Office N/A

Overall	Apr 1 thru Jun 30, 2024	To Date
Total Projected Budget from All Sources	\$0.00	\$4,789,500.00
Total Budget	\$0.00	\$4,789,500.00
Total Obligated	\$0.00	\$2,789,500.00
Total Funds Drawdown	\$491,949.83	\$2,235,664.13
Program Funds Drawdown	\$491,949.83	\$2,235,664.13
Program Income Drawdown	\$0.00	\$0.00
Program Income Received	\$0.00	\$0.00
Total Funds Expended	\$491,949.83	\$2,235,664.13
Texas General Land Office	\$491,949.83	\$2,235,664.13
Most Impacted and Distressed Expended	\$2,231,600.00	\$2,231,600.00

### **Activity Description:**

Planning costs related to the disaster.

#### **Location Description:**

Activities shall take place throughout the impacted areas.

#### **Activity Progress Narrative:**

The one active contract for the Combined River Basins Flood Plain Model Reviewer continues to draw against their allocation of funds. A proportional MID budget, based on the target for this grant, was added to this activity and MID expenditures are being entered this quarter.

# **Accomplishments Performance Measures**





No Beneficiaries Performance Measures found.

### **Activity Locations**

No Activity Locations found.

Other Funding Sources No Other Funding Sources Found

### **Other Funding Sources Budgeted - Detail**

**No Other Match Funding Sources Found** 

**Activity Supporting Documents:** 

None

Project # / 0003 / BRAZORIA COUNTY





# Grantee Activity Number: 19-076-003\_MI\_4-LMI\_Brazoria Activity Title: Street Improvements

Activity Type:	Activity Status:
Construction/reconstruction of streets	Under Way
Project Number:	Project Title:
0003	BRAZORIA COUNTY
Projected Start Date:	Projected End Date:
03/30/2019	07/31/2025
Benefit Type:	Completed Activity Actual End Date:
Area(Survey)	
National Objective:	Responsible Organization:
Low/Mod	Brazoria County

Overall Total Projected Budget from All Sources	<b>Apr 1 thru Jun 30, 2024</b> \$123.04	<b>To Date</b> \$6,775,642.58
Total Budget	\$123.04	\$6,775,642.58
Total Obligated	\$123.03	\$6,775,642.58
Total Funds Drawdown	\$0.00	\$5,398,526.77
Program Funds Drawdown	\$0.00	\$5,398,526.77
Program Income Drawdown	\$0.00	\$0.00
Program Income Received	\$0.00	\$0.00
Total Funds Expended	\$0.00	\$5,398,526.77
Most Impacted and Distressed Expended	\$0.00	\$5,398,526.77

### **Activity Description:**

Brazoria County shall remove and reconstruct roads and perform necessary asphalt repairs, including widening and raising sections of roadway. In addition to roadway improvements, there will be roadside ditch improvements, including culvert replacement and ditch regrading as well as associated road repairs for culvert replacement. These activities will meet the low to moderate income national objective.

#### **Location Description:**

Construction shall take place in Brazoria County at CR 30 S, CR 671, Cr 518, CR 611, Cr 611 A, Cr 611 B, CR 612, CR 670, CR 32 N, CR 32 S, and CR 36 A.

#### **Activity Progress Narrative:**

Increase in activity budget related to state costs in support of activity delivery.

### **Accomplishments Performance Measures**



No Beneficiaries Performance Measures found.

#### **Activity Locations**

No Activity Locations found.

Other Funding Sources No Other Funding Sources Found

# **Other Funding Sources Budgeted - Detail**

**No Other Match Funding Sources Found** 

**Activity Supporting Documents:** 





# Grantee Activity Number: 19-076-003\_MI\_4-UN\_Brazoria Activity Title: Street Improvements

Activity Type:	Activity Status:
Construction/reconstruction of streets	Under Way
Project Number:	Project Title:
0003	BRAZORIA COUNTY
Projected Start Date:	Projected End Date:
03/30/2019	07/31/2025
Benefit Type:	Completed Activity Actual End Date:
Area(Survey)	
National Objective:	Responsible Organization:
Urgent Need	Brazoria County

Overall Total Projected Budget from All Sources	<b>Apr 1 thru Jun 30, 2024</b> \$123.04	<b>To Date</b> \$2,299,768.95
Total Budget	\$123.04	\$2,299,768.95
Total Obligated	\$123.04	\$2,299,768.95
Total Funds Drawdown	\$0.00	\$1,722,119.99
Program Funds Drawdown	\$0.00	\$1,722,119.99
Program Income Drawdown	\$0.00	\$0.00
Program Income Received	\$0.00	\$0.00
Total Funds Expended	\$0.00	\$1,722,119.99
Most Impacted and Distressed Expended	\$0.00	\$1,722,119.99

### **Activity Description:**

Brazoria County shall remove and reconstruct roads and perform necessary asphalt repairs, including widening and raising sections of roadway. In addition to roadway improvements, there will be roadside ditch improvements, including cross culvert replacement and ditch regrading as well as associated road repairs for culvert replacement.

### **Location Description:**

Construction shall take place in Brazoria County at CR 34 (Harris Reservoir Rd).

#### **Activity Progress Narrative:**

Increase in activity budget related to state costs in support of activity delivery.

### **Accomplishments Performance Measures**



No Beneficiaries Performance Measures found.

#### **Activity Locations**

No Activity Locations found.

Other Funding Sources No Other Funding Sources Found

# **Other Funding Sources Budgeted - Detail**

**No Other Match Funding Sources Found** 

**Activity Supporting Documents:** 





# Grantee Activity Number: 19-076-003\_MI\_5-LMI\_Brazoria Activity Title: Flood and Drainage Facilities

Activity Type:	Activity Status:
Rehabilitation/reconstruction of a public improvement	Under Way
Project Number:	Project Title:
0003	BRAZORIA COUNTY
Projected Start Date:	Projected End Date:
03/31/2019	07/31/2025
Benefit Type:	Completed Activity Actual End Date:
Area(Survey)	
National Objective:	<b>Responsible Organization:</b>
Low/Mod	Brazoria County

Overall Total Projected Budget from All Sources	<b>Apr 1 thru Jun 30, 2024</b> \$123.03	<b>To Date</b> \$4,739,564.88
Total Budget	\$123.03	\$4,739,564.88
Total Obligated	\$123.03	\$4,746,924.33
Total Funds Drawdown	\$0.00	\$4,649,444.89
Program Funds Drawdown	\$0.00	\$4,649,444.89
Program Income Drawdown	\$0.00	\$0.00
Program Income Received	\$0.00	\$0.00
Total Funds Expended	\$0.00	\$4,649,444.89
Most Impacted and Distressed Expended	\$0.00	\$4,649,444.89

#### **Activity Description:**

Brazoria County shall remove debris and de-snag creeks and bayous to restore flow. And shall remove and dispose of existing pipe and drainage structures, remove and replace existing asphalt pavement, install pipe, concrete headwalls, slide gates, junction boxes, storm sewer manholes, and complete associated concrete slope paving, site restoration, and appurtenances. These activities will meet low to the moderate-income national objective.

#### **Location Description:**

Construction shall take place in Brazoria County at Upper Oyster Creek - County Road 34 to 1.8 miles upstream of FM 2004, Bastrop Bayou - FM 2004 to County Road 288, Holiday Lakes - Creekside at Texas, Holiday Lakes - Creekside at Nome, Holiday Lakes - Creekside North of Western Way and Holiday Lakes - Northwest of 228 Creekside.

### **Activity Progress Narrative:**

Increase in activity budget related to state costs in support of activity delivery.



# Accomplishments Performance Measures No Accomplishments Performance Measures

# **Beneficiaries Performance Measures** No Beneficiaries Performance Measures found.

# **Activity Locations**

No Activity Locations found.

Other Funding Sources No Other Funding Sources Found

# **Other Funding Sources Budgeted - Detail**

No Other Match Funding Sources Found

**Activity Supporting Documents:** 





# Grantee Activity Number: 19-076-003\_MI\_5-UN\_Brazoria Activity Title: Flood and Drainage Facilities

Activity Type:	Activity Status:
Rehabilitation/reconstruction of a public improvement	Under Way
Project Number:	Project Title:
0003	BRAZORIA COUNTY
Projected Start Date:	Projected End Date:
03/31/2019	07/31/2025
Benefit Type:	Completed Activity Actual End Date:
Area(Census)	
National Objective:	<b>Responsible Organization:</b>
Urgent Need	Brazoria County

Overall	Apr 1 thru Jun 30, 2024	To Date
Total Projected Budget from All Sources	\$123.03	\$1,502,778.42
Total Budget	\$123.03	\$1,502,778.42
Total Obligated	\$123.03	\$1,510,137.83
Total Funds Drawdown	\$0.00	\$1,489,238.35
Program Funds Drawdown	\$0.00	\$1,489,238.35
Program Income Drawdown	\$0.00	\$0.00
Program Income Received	\$0.00	\$0.00
Total Funds Expended	\$0.00	\$1,489,238.35
Most Impacted and Distressed Expended	\$0.00	\$1,489,238.35

### **Activity Description:**

Brazoria County shall remove debris and de-snag stretches of Lower Oyster Creek to restore flow. These activities will meet the urgent need national objective.

### **Location Description:**

Construction shall take place in Brazoria County at Lower Oyster Creek - 1.8 miles upstream of FM 2004 to Stratton Ridge Road.

#### **Activity Progress Narrative:**

Increase in activity budget related to state costs in support of activity delivery.

### **Accomplishments Performance Measures**



No Beneficiaries Performance Measures found.

### **Activity Locations**

No Activity Locations found.

Other Funding Sources No Other Funding Sources Found

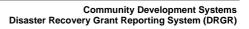
### **Other Funding Sources Budgeted - Detail**

**No Other Match Funding Sources Found** 

**Activity Supporting Documents:** 

None

Project # / 0004 / FORT BEND COUNTY





# Grantee Activity Number: 18-523-000\_MI\_BP-LMH\_Fort Bend Activity Title: LMH-BP & PD

Activity Type:	Activity Status:
Acquisition - buyout of residential properties	Under Way
Project Number:	Project Title:
0004	FORT BEND COUNTY
Projected Start Date:	Projected End Date:
08/26/2018	11/01/2025
Benefit Type:	Completed Activity Actual End Date:
Direct ( HouseHold )	
National Objective:	Responsible Organization:
Low/Mod	Fort Bend County

Overall Total Projected Budget from All Sources	<b>Apr 1 thru Jun 30, 2024</b> \$3,540.33	<b>To Date</b> \$6,137,147.35
Total Budget	\$3,540.33	\$6,137,147.35
Total Obligated	\$3,540.33	\$6,154,461.47
Total Funds Drawdown	\$0.00	\$130,330.48
Program Funds Drawdown	\$0.00	\$130,330.48
Program Income Drawdown	\$0.00	\$0.00
Program Income Received	\$0.00	\$0.00
Total Funds Expended	\$0.00	\$130,330.48
Most Impacted and Distressed Expended	\$0.00	\$130,330.48

### **Activity Description:**

Fort Bend County will offer buyout assistance for low to moderate income households. These activities will meet low to the moderate-income national objective.

#### **Location Description:**

Activities shall take place in Fort Bend County. Zip Codes 77053, 77083, 77099, 77406-77407, 77417, 77423, 77435, 77441, 77444, 77450-77451, 77459, 77461, 77464, 77469, 77471, 77476-77479, 77481, 77485, 77487, 77489, 77494, 77498, 77545 and 77583-77584.

#### **Activity Progress Narrative:**

Increase in activity budget related to state costs in support of activity delivery.

### **Accomplishments Performance Measures**



No Beneficiaries Performance Measures found.

#### **Activity Locations**

No Activity Locations found.

Other Funding Sources No Other Funding Sources Found

# **Other Funding Sources Budgeted - Detail**

**No Other Match Funding Sources Found** 

**Activity Supporting Documents:** 





# Grantee Activity Number: 18-523-000\_MI\_BP-UN\_Fort Bend Activity Title: UN-BP & PD

Activity Type:	Activity Status:
Acquisition - buyout of residential properties	Under Way
Project Number:	Project Title:
0004	FORT BEND COUNTY
Projected Start Date:	Projected End Date:
08/26/2018	11/01/2025
Benefit Type:	<b>Completed Activity Actual End Date:</b>
Direct ( HouseHold )	
National Objective:	<b>Responsible Organization:</b>
Urgent Need	Fort Bend County

Overall Total Projected Budget from All Sources	<b>Apr 1 thru Jun 30, 2024</b> \$2,957.96	<b>To Date</b> \$2,004,797.97
Total Budget	\$2,957.96	\$2,004,797.97
Total Obligated	\$2,957.96	\$2,005,403.46
Total Funds Drawdown	\$0.00	\$39,441.70
Program Funds Drawdown	\$0.00	\$39,441.70
Program Income Drawdown	\$0.00	\$0.00
Program Income Received	\$0.00	\$0.00
Total Funds Expended	\$0.00	\$39,441.70
Most Impacted and Distressed Expended	\$0.00	\$39,441.70

### **Activity Description:**

Fort Bend County will offer buyout assistance for urgent need households. These activities will meet the urgent need national objective.

#### **Location Description:**

Activities shall take place in Fort Bend County. Zip Codes 77053, 77083, 77099, 77406-77407, 77417, 77423, 77435, 77441, 77444, 77450-77451, 77459, 77461, 77464, 77469, 77471, 77476-77479, 77481, 77485, 77487, 77489, 77494, 77498, 77545 and 77583-77584.

#### **Activity Progress Narrative:**

Increase in activity budget related to state costs in support of activity delivery.

#### **Accomplishments Performance Measures**



No Beneficiaries Performance Measures found.

#### **Activity Locations**

No Activity Locations found.

Other Funding Sources No Other Funding Sources Found

# **Other Funding Sources Budgeted - Detail**

**No Other Match Funding Sources Found** 

**Activity Supporting Documents:** 





# Grantee Activity Number: 19-076-016\_MI\_5\_Missouri City Activity Title: Flood and Drainage Facilities

Activity Type:	Activity Status:
Rehabilitation/reconstruction of public facilities	Completed
Project Number:	Project Title:
0004	FORT BEND COUNTY
Projected Start Date:	Projected End Date:
02/25/2019	05/31/2024
Benefit Type:	Completed Activity Actual End Date:
Area ( Census )	06/28/2023
National Objective:	<b>Responsible Organization:</b>
Low/Mod	Missouri City

Overall	Apr 1 thru Jun 30, 2024	To Date
Total Projected Budget from All Sources	\$0.00	\$312,472.07
Total Budget	\$0.00	\$312,472.07
Total Obligated	\$0.00	\$321,833.40
Total Funds Drawdown	\$0.00	\$321,833.40
Program Funds Drawdown	\$0.00	\$321,833.40
Program Income Drawdown	\$0.00	\$0.00
Program Income Received	\$0.00	\$0.00
Total Funds Expended	\$0.00	\$321,833.40
Most Impacted and Distressed Expended	\$0.00	\$321,833.40

### **Activity Description:**

The City of Missouri City shall install flood warning/alert gauges to aid in providing early warning of potential flooding. These activities will meet low to the moderate-income national objective. Missouri City is a FY 2018 Exception Grantee. LMI of at least 41.30% meets the national objective.

#### **Location Description:**

Construction shall take place in the City of Missouri Ciyt at Site #1 - Willow @ Gessner, Site #2 - Willow @Cravens, Site #3 - TxDOT Channel, Site #4 - Cangelosi @ Buffalo, Site #5 - Cangelosi @ Texas Parkway, Site #6 - North Ditch, Site #7 - Stafford Run @ Court Road, Site #8 - Ditch B-1 and Site #9 - Lexington @ Hunters Trail.

#### **Activity Progress Narrative:**

Adjusted activity type to align with the actual outcomes, from public improvement to public facilities, to allow for accomplishments to be entered. This contract is administratively closed and the activity status has been updated to Completed.

This Report Period	<b>Cumulative Actual Total / Expected</b>
Total	Total



<b>Beneficiaries Pereinante</b>	erformance	e Measures	5				
		This Rep	ort Period	Cu	umulative Act	ual Total / Ex	pected
	Low	Mod	Total	Low	Mod	Total	Low/Mod%
# of Persons	0	0	0	0/0	0/9110	1/21820	0.00
LMI%:							41.75

### **Activity Locations**

No Activity Locations found.

Other Funding Sources

No Other Funding Sources Found

#### **Other Funding Sources Budgeted - Detail**

#### **No Other Match Funding Sources Found**

**Activity Supporting Documents:** 





# Grantee Activity Number: 19-076-023\_MI\_1b\_Rosenberg Activity Title: Sewer Facilities

Activity Type:	Activit
Construction/reconstruction of water/sewer lines or systems	Complete
Project Number:	Project
0004	FORT BE
Projected Start Date:	Project
12/17/2018	05/31/202
Benefit Type:	Comple
Area ( Survey )	
National Objective:	Respo
Low/Mod	Rosenbe

Activity Status: Completed Project Title: FORT BEND COUNTY Projected End Date: D5/31/2024 Completed Activity Actual End Date:

Responsible Organization: Rosenberg

Overall	Apr 1 thru Jun 30, 2024	To Date
Total Projected Budget from All Sources	\$0.00	\$701,864.90
Total Budget	\$0.00	\$701,864.90
Total Obligated	\$0.00	\$713,974.17
Total Funds Drawdown	\$0.00	\$713,974.17
Program Funds Drawdown	\$0.00	\$713,974.17
Program Income Drawdown	\$0.00	\$0.00
Program Income Received	\$0.00	\$0.00
Total Funds Expended	\$0.00	\$713,974.17
Most Impacted and Distressed Expended	\$0.00	\$713,974.17

### **Activity Description:**

The City of Rosenberg shall install a generator to serve as a back-up power source for a critical wastewater system component. These activities will meet low to the moderate-income national objective.

# Location Description:

Construction shall take place in the City of Rosenberg Rosenberg WWTP 1A - 2700 Avenue A.

#### **Activity Progress Narrative:**

Activity has been administratively closed. All accomplishments have been entered and the activity status has been updated to Completed.

	This Report Period	Cumulative Actual Total / Expected
	Total	Total
# of public facilities	0	1/1



		This Rep	ort Period	Cu	mulative Act	ual Total / Ex	pected
	Low	Mod	Total	Low	Mod	Total	Low/Mod%
# of Persons	0	0	0	0/3850	0/2824	0/11653	0

#### **Activity Locations**

No Activity Locations found.

Other Funding Sources No Other Funding Sources Found

### **Other Funding Sources Budgeted - Detail**

#### **No Other Match Funding Sources Found**

**Activity Supporting Documents:** 

None

# Project # / 0005 / HARRIS COUNTY



# Grantee Activity Number: 18-545-000\_MI\_BP-LMHI\_Harris County Activity Title: LMHI-BP & PD

Activity Type:	Activity Status:
Acquisition - buyout of residential properties	Under Way
Project Number:	Project Title:
0005	HARRIS COUNTY
Projected Start Date:	Projected End Date:
09/09/2018	02/28/2024
Benefit Type:	<b>Completed Activity Actual End Date:</b>
Direct ( HouseHold )	
National Objective:	<b>Responsible Organization:</b>
Low/Mod	Harris, County

Overall	Apr 1 thru Jun 30, 2024	To Date
Total Projected Budget from All Sources	\$1,027.17	\$2,061,084.50
Total Budget	\$1,027.17	\$2,061,084.50
Total Obligated	\$1,027.17	\$2,063,989.42
Total Funds Drawdown	\$0.00	\$2,017,612.63
Program Funds Drawdown	\$0.00	\$2,017,612.63
Program Income Drawdown	\$0.00	\$0.00
Program Income Received	\$0.00	\$0.00
Total Funds Expended	\$0.00	\$2,017,612.63
Most Impacted and Distressed Expended	\$0.00	\$2,017,612.63

#### **Activity Description:**

Harris County will offer buyout assistance for low to moderate income households. These activities will meet low to the moderate-income national objective.

#### **Location Description:**

Activities shall take place in Harris County. Zip Codes 77001 - 77009, 77011-77096, 77098-77099, 77336, 77338-77339, 77345, 77346, 77357, 77365, 77373, 77375, 77379, 77383, 77383, 77389, 77396, 77401, 77411, 77413, 77429, 77433, 77447, 77449, 77450, 77477, 77479, 77484, 77489, 77491, 77493, 77494, 77502 - 77508, 77520 - 77521, 77523, 77530, 77532, 77536, 77546, 77547, 77562, 77571, 77572, 77581, 77586, 77587 and 77598.

#### **Activity Progress Narrative:**

Increase in activity budget related to state costs in support of activity delivery.

	This Report Period	Cumulative Actual Total / Expected
	Total	Total
# of Housing Units	0	9/4



0

### **Beneficiaries Performance Measures**

		This Report Period			Cumulative Actual Total / Expected		
	Low	Mod	Total	Low	Mod	Total	Low/Mod%
# of Households	0	0	0	0/0	9/4	9/4	100.00
# Owner	0	0	0	0/0	9/4	9/4	100.00

#### **Activity Locations**

#### No Activity Locations found.

Other Funding Sources No Other Funding Sources Found

# **Other Funding Sources Budgeted - Detail**

# No Other Match Funding Sources Found

**Activity Supporting Documents:** 





# Grantee Activity Number: 18-545-000\_MI\_BP-UN\_Harris County Activity Title: UN-BP & PD

Activity Type:	Activity Status:
Acquisition - buyout of residential properties	Under Way
Project Number:	Project Title:
0005	HARRIS COUNTY
Projected Start Date:	Projected End Date:
09/10/2018	02/28/2024
Benefit Type:	<b>Completed Activity Actual End Date:</b>
Direct ( HouseHold )	
National Objective:	<b>Responsible Organization:</b>
Urgent Need	Harris, County

Overall Total Projected Budget from All Sources	<b>Apr 1 thru Jun 30, 2024</b> \$497.96	<b>To Date</b> \$576,308.79
Total Budget	\$497.96	\$576,308.79
Total Obligated	\$497.96	\$576,392.86
Total Funds Drawdown	\$0.00	\$66,293.44
Program Funds Drawdown	\$0.00	\$66,293.44
Program Income Drawdown	\$0.00	\$0.00
Program Income Received	\$0.00	\$0.00
Total Funds Expended	\$0.00	\$66,293.44
Most Impacted and Distressed Expended	\$0.00	\$66,293.44

### **Activity Description:**

Harris County will offer buyout assistance for urgent need households. These activities will meet the urgent need national objective.

#### **Location Description:**

Activities shall take place in Harris County. Zip Codes 77001 - 77009, 77011-77096, 77098-77099, 77336, 77338-77339, 77345, 77346, 77357, 77365, 77373, 77375, 77379, 77383, 77388, 77389, 77396, 77401, 77411, 77413, 77429, 77433, 77447, 77449, 77450, 77477, 77479, 77484, 77489, 77491, 77493, 77494, 77502 - 77508, 77520 - 77521, 77523, 77530, 77532, 77536, 77546, 77547, 77562, 77571, 77572, 77581, 77586, 77587 and 77598.

#### **Activity Progress Narrative:**

Increase in activity budget related to state costs in support of activity delivery.

#### **Accomplishments Performance Measures**



No Beneficiaries Performance Measures found.

#### **Activity Locations**

No Activity Locations found.

Other Funding Sources No Other Funding Sources Found

# **Other Funding Sources Budgeted - Detail**

**No Other Match Funding Sources Found** 

**Activity Supporting Documents:** 





# Grantee Activity Number: 18-545-000\_MI\_HAP-LMH\_Harris County Activity Title: LMH-HAP & PD

Activity Type:	Activity Status:
Rehabilitation/reconstruction of residential structures	Under Way
Project Number:	Project Title:
0005	HARRIS COUNTY
Projected Start Date:	Projected End Date:
09/11/2018	02/28/2024
Benefit Type:	Completed Activity Actual End Date:
Direct ( HouseHold )	
National Objective:	<b>Responsible Organization:</b>
Low/Mod	Harris, County

Overall Total Projected Budget from All Sources	<b>Apr 1 thru Jun 30, 2024</b> \$970.29	<b>To Date</b> \$3,129,073.47
Total Budget	\$970.29	\$3,129,073.47
Total Obligated	\$970.29	\$3,129,563.10
Total Funds Drawdown	\$0.00	\$2,015,675.56
Program Funds Drawdown	\$0.00	\$2,015,675.56
Program Income Drawdown	\$0.00	\$0.00
Program Income Received	\$0.00	\$0.00
Total Funds Expended	\$0.00	\$2,015,675.56
Most Impacted and Distressed Expended	\$0.00	\$2,015,675.56

#### **Activity Description:**

Harris County will provide homeowner rehabilitation and reconstruction assistance activities. These activities will meet low to the moderate-income national objective.

#### **Location Description:**

Activities shall take place in Harris County. Zip Codes 77001 - 77009, 77011-77096, 77098-77099, 77336, 77338-77339, 77345, 77346, 77357, 77365, 77373, 77375, 77379, 77383, 77388, 77389, 77396, 77401, 77411, 77413, 77429, 77433, 77447, 77449, 77450, 77477, 77479, 77484, 77489, 77491, 77493, 77494, 77502 - 77508, 77520 - 77521, 77523, 77530, 77532, 77536, 77546, 77547, 77562, 77571, 77572, 77581, 77586, 77587 and 77598.

#### **Activity Progress Narrative:**

Increase in activity budget related to state costs in support of activity delivery.

	This Report Period	Cumulative Actual Total / Expected		
	Total	Total		
# of Housing Units	0	6/25		



0

6/25

#### **Beneficiaries Performance Measures**

		This Rep	ort Period	Cu	Cumulative Actual Total / Expected		
	Low	Mod	Total	Low	Mod	Total	Low/Mod%
# of Households	0	0	0	4/15	2/10	6/25	100.00
# Owner	0	0	0	4/15	2/10	6/25	100.00

#### **Activity Locations**

#### No Activity Locations found.

Other Funding Sources No Other Funding Sources Found

# **Other Funding Sources Budgeted - Detail**

#### **No Other Match Funding Sources Found**

**Activity Supporting Documents:** 





# Grantee Activity Number: 18-545-000\_MI\_HAP-UN\_Harris County Activity Title: UN-HAP & PD

Activity Type:	Activity Status:
Rehabilitation/reconstruction of residential structures	Under Way
Project Number:	Project Title:
0005	HARRIS COUNTY
Projected Start Date:	Projected End Date:
09/11/2018	02/28/2024
Benefit Type:	Completed Activity Actual End Date:
Direct ( HouseHold )	
National Objective:	<b>Responsible Organization:</b>
Urgent Need	Harris, County

Overall Total Projected Budget from All Sources	<b>Apr 1 thru Jun 30, 2024</b> \$312.95	<b>To Date</b> \$1,409,432.94
Total Budget	\$312.95	\$1,409,432.94
Total Obligated	\$312.95	\$1,421,872.90
Total Funds Drawdown	\$0.00	\$863,717.58
Program Funds Drawdown	\$0.00	\$863,717.58
Program Income Drawdown	\$0.00	\$0.00
Program Income Received	\$0.00	\$0.00
Total Funds Expended	\$0.00	\$863,717.58
Most Impacted and Distressed Expended	\$0.00	\$863,717.58

#### **Activity Description:**

Harris County will provide homeowner rehabilitation and reconstruction assistance activities. These activities will meet the urgent need national objective.

#### **Location Description:**

Activities shall take place in Harris County. Zip Codes 77001 - 77009, 77011-77096, 77098-77099, 77336, 77338-77339, 77345, 77346, 77357, 77365, 77373, 77375, 77379, 77383, 77383, 77389, 77396, 77401, 77411, 77413, 77429, 77433, 77447, 77449, 77450, 77477, 77479, 77484, 77489, 77491, 77493, 77494, 77502 - 77508, 77520 - 77521, 77523, 77530, 77532, 77536, 77546, 77547, 77562, 77571, 77572, 77581, 77586, 77587 and 77598.

#### **Activity Progress Narrative:**

Increase in activity budget related to state costs in support of activity delivery.

	This Report Period	<b>Cumulative Actual Total / Expected</b>		
	Total	Total		
# of Housing Units	0	3/10		



0

### **Beneficiaries Performance Measures**

		This Report Period			Cumulative Actual Total / Expected		
	Low	Mod	Total	Low	Mod	Total	Low/Mod%
# of Households	0	0	0	0/0	0/0	3/10	0.00
# Owner	0	0	0	0/0	0/0	3/10	0.00

#### **Activity Locations**

#### No Activity Locations found.

Other Funding Sources No Other Funding Sources Found

# **Other Funding Sources Budgeted - Detail**

#### **No Other Match Funding Sources Found**

**Activity Supporting Documents:** 





## Grantee Activity Number: 19-076-007\_MI\_4\_Harris County Activity Title: Street Improvements

Activity Type:	Activity Status:
Construction/reconstruction of streets	Under Way
Project Number:	Project Title:
0005	HARRIS COUNTY
Projected Start Date:	Projected End Date:
12/20/2018	03/31/2024
Benefit Type:	<b>Completed Activity Actual End Date:</b>
Area(Census)	
National Objective:	Responsible Organization:
Low/Mod	Harris, County

Overall Total Projected Budget from All Sources	<b>Apr 1 thru Jun 30, 2024</b> \$527.56	<b>To Date</b> \$2,026,466.80
Total Budget	\$527.56	\$2,026,466.80
Total Obligated	\$527.56	\$2,028,293.04
Total Funds Drawdown	\$0.00	\$1,819,496.63
Program Funds Drawdown	\$0.00	\$1,819,496.63
Program Income Drawdown	\$0.00	\$0.00
Program Income Received	\$0.00	\$0.00
Total Funds Expended	\$0.00	\$1,819,496.63
Most Impacted and Distressed Expended	\$0.00	\$1,819,496.63

#### **Activity Description:**

Harris County shall reconstruct roads, stabilize sub-grade, apply asphalt, remove and replace culverts, regrade roadside ditches, and complete associated appurtenances. These activities will meet low to the moderate-income national objective.

#### **Location Description:**

Construction shall take place in Harris County at Precinct 3 Cypress Trail, Tawinee Road, Lodge Run Road, Trapper Lane and Mission Road.

#### **Activity Progress Narrative:**

Increase in activity budget related to state costs in support of activity delivery.

## **Accomplishments Performance Measures**



No Beneficiaries Performance Measures found.

#### **Activity Locations**

No Activity Locations found.

Other Funding Sources No Other Funding Sources Found

## **Other Funding Sources Budgeted - Detail**

**No Other Match Funding Sources Found** 

**Activity Supporting Documents:** 





## Grantee Activity Number: 19-076-007\_MI\_5\_Harris County Activity Title: Flood and Drainage

Activity Type:	Activity Status:
Rehabilitation/reconstruction of a public improvement	Under Way
Project Number:	Project Title:
0005	HARRIS COUNTY
Projected Start Date:	Projected End Date:
12/20/2018	03/31/2024
Benefit Type:	Completed Activity Actual End Date:
Area(Census)	
National Objective:	Responsible Organization:
Low/Mod	Harris, County

Overall Total Projected Budget from All Sources	<b>Apr 1 thru Jun 30, 2024</b> \$527.56	<b>To Date</b> \$16,457,639.79
Total Budget	\$527.56	\$16,457,639.79
Total Obligated	\$527.56	\$16,459,466.02
Total Funds Drawdown	\$0.00	\$16,088,521.12
Program Funds Drawdown	\$0.00	\$16,088,521.12
Program Income Drawdown	\$0.00	\$0.00
Program Income Received	\$0.00	\$0.00
Total Funds Expended	\$0.00	\$16,088,521.12
Most Impacted and Distressed Expended	\$0.00	\$16,088,521.12

#### **Activity Description:**

Harris County shall widen channels, construct detention basins, reconstruct propagation houses, acquire land, and complete associated appurtenances. These activities will meet low to the moderate-income national objective.

#### **Location Description:**

Construction shall take place in Harris County at Precinct 2 Halls Bayou, Isom Street and Aldine Mail Route Road. Precinct 3 Marcia Drive, Beverly Drive, Kelly Drive and Cypress Place Drive. And Precinct 4 Mercer Park & Botanical Gardens

#### **Activity Progress Narrative:**

Increase in activity budget related to state costs in support of activity delivery.

### **Accomplishments Performance Measures**



No Beneficiaries Performance Measures found.

#### **Activity Locations**

No Activity Locations found.

Other Funding Sources No Other Funding Sources Found

## **Other Funding Sources Budgeted - Detail**

**No Other Match Funding Sources Found** 

**Activity Supporting Documents:** 





## Grantee Activity Number: 19-076-007\_MI\_9\_Harris County Activity Title: Parks, Playgrounds & Other Recreational Faciliti

#### **Activity Type:**

Rehabilitation/reconstruction of public facilities **Project Number:** 

0005 Projected Start Date: 12/20/2018 Benefit Type: Area ( Census ) National Objective:

Low/Mod

## Activity Status: Under Way Project Title: HARRIS COUNTY Projected End Date: 03/31/2024 Completed Activity Actual End Date:

# Responsible Organization:

Harris, County

Overall Total Projected Budget from All Sources	<b>Apr 1 thru Jun 30, 2024</b> \$527.55	<b>To Date</b> \$581,272.75
Total Budget	\$527.55	\$581,272.75
Total Obligated	\$527.55	\$583,098.95
Total Funds Drawdown	\$0.00	\$456,654.88
Program Funds Drawdown	\$0.00	\$456,654.88
Program Income Drawdown	\$0.00	\$0.00
Program Income Received	\$0.00	\$0.00
Total Funds Expended	\$0.00	\$456,654.88
Most Impacted and Distressed Expended	\$0.00	\$456,654.88

#### **Activity Description:**

Harris County shall relocate and reconstruct restroom facilities. These activities will meet low to the moderate-income national objective.

#### **Location Description:**

Construction shall take place in Harris County at the Mercer Park & Botanic Gardens.

#### **Activity Progress Narrative:**

Increase in activity budget related to state costs in support of activity delivery.

## **Accomplishments Performance Measures**



No Beneficiaries Performance Measures found.

#### **Activity Locations**

No Activity Locations found.

Other Funding Sources No Other Funding Sources Found

## **Other Funding Sources Budgeted - Detail**

**No Other Match Funding Sources Found** 

**Activity Supporting Documents:** 





## Grantee Activity Number: 19-076-008\_MI\_BP-LMI\_Houston Activity Title: LMI-BP & PD

Activity Type:	Activity Status:
Acquisition - buyout of residential properties	Under Way
Project Number:	Project Title:
0005	HARRIS COUNTY
Projected Start Date:	Projected End Date:
03/18/2019	11/30/2025
Benefit Type:	<b>Completed Activity Actual End Date:</b>
Area(Census)	
National Objective:	<b>Responsible Organization:</b>
Low/Mod	Houston, City of

Overall	Apr 1 thru Jun 30, 2024	To Date
Total Projected Budget from All Sources	\$10,635.04	\$19,006,229.98
Total Budget	\$10,635.04	\$19,006,229.98
Total Obligated	\$10,635.04	\$19,028,512.50
Total Funds Drawdown	\$0.00	\$17,616,745.73
Program Funds Drawdown	\$0.00	\$17,616,745.73
Program Income Drawdown	\$0.00	\$0.00
Program Income Received	\$0.00	\$0.00
Total Funds Expended	\$0.00	\$17,616,745.73
Most Impacted and Distressed Expended	\$0.00	\$17,616,745.73

#### **Activity Description:**

The 2016 Floods Buyout Program will remove multifamily housing units from areas with high flood risk. The acquisition of the existing multifamily properties and land will create green space, park amenities, and/or detention areas. This will serve to reduce density in vulnerable areas. The program is intended to assist residents with moving out of areas that have been impacted by multiple disasters or are at high risk of flooding from future disasters. The program is also intended to reduce the impact of future disasters by creation of open space and detention areas to help absorb water and mitigate street and residential flooding in the future. The acquisition of 5312 Clarewood Drive is dually funded with the 2016 Floods Buyout Program and the Harvey Buyout Program, with the beneficiaries of this project attributed to this activity. These activities will meet the low to moderate-income area benefit national objective.

#### **Location Description:**

Activities shall take place in the City of Houston. Zip Codes 77001-77009, 77011-77051, 77053-77096, 77098-77099, 77339, 77345, 77373, 77377, 77489 and 77530.

#### **Activity Progress Narrative:**

Increase in activity budget related to state costs in support of activity delivery.



## Accomplishments Performance Measures No Accomplishments Performance Measures

## **Beneficiaries Performance Measures** No Beneficiaries Performance Measures found.

## **Activity Locations**

No Activity Locations found.

Other Funding Sources No Other Funding Sources Found

## **Other Funding Sources Budgeted - Detail**

No Other Match Funding Sources Found

**Activity Supporting Documents:** 





## Grantee Activity Number: 19-076-008\_MI\_BP-LMI\_Houston\_RA Activity Title: Relocation Assistance

Activity Type:	Activity Status:
Relocation payments and assistance	Under Way
Project Number:	Project Title:
0005	HARRIS COUNTY
Projected Start Date:	Projected End Date:
03/19/2019	11/30/2025
Benefit Type:	Completed Activity Actual End Date:
Direct ( HouseHold )	
National Objective:	<b>Responsible Organization:</b>
Low/Mod	Houston, City of

Overall	Apr 1 thru Jun 30, 2024	To Date
Total Projected Budget from All Sources	\$10,635.06	\$4,554,571.94
Total Budget	\$10,635.06	\$4,554,571.94
Total Obligated	\$10,635.06	\$4,554,571.94
Total Funds Drawdown	\$95,675.00	\$1,488,125.21
Program Funds Drawdown	\$95,675.00	\$1,488,125.21
Program Income Drawdown	\$0.00	\$0.00
Program Income Received	\$0.00	\$0.00
Total Funds Expended	\$95,675.00	\$1,488,125.21
Houston, City of	\$95,675.00	\$1,488,125.21
Most Impacted and Distressed Expended	\$95,675.00	\$1,488,125.21

#### **Activity Description:**

The City of Houston will offer relocation assistance to residents located in a floodplain that agree to relocate outside of the floodplain. These activities will meet low to the moderate-income national objective.

#### **Location Description:**

Activities shall take place in the City of Houston. Zip Codes 77001-77009, 77011-77051, 77053-77096, 77098-77099, 77339, 77345, 77373, 77377, 77489 and 77530.

#### **Activity Progress Narrative:**

This quarter the GLO reimbursed the City of Houston for relocation assistance costs associated with 3 tenant households. One tenant should have been included in the Q4, 2023 numbers. This adds 1 to this quarter totaling 53 tenants reimbursed from the City of Houston. The GLO also reimbursed for costs associated with salary.

#### **Accomplishments Performance Measures**





		This Report Period		Cu	Cumulative Actual Total / Expected		pected
	Low	Mod	Total	Low	Mod	Total	Low/Mod%
# of Households	0	4	4	11/0	42/274	53/274	100.00
# Renter	0	4	4	11/0	42/274	53/274	100.00

### **Activity Locations**

### No Activity Locations found.

**Other Funding Sources** 

No Other Funding Sources Found

## **Other Funding Sources Budgeted - Detail**

#### **No Other Match Funding Sources Found**

**Activity Supporting Documents:** 





## Grantee Activity Number: 19-076-010\_MI\_5\_Humble Activity Title: Flood and Drainage Facilities

Activity Type:	Activity Status:
Rehabilitation/reconstruction of a public improvement	Under Way
Project Number:	Project Title:
0005	HARRIS COUNTY
Projected Start Date:	Projected End Date:
02/25/2020	11/30/2024
Benefit Type:	Completed Activity Actual End Date:
Area ( Census )	
National Objective:	<b>Responsible Organization:</b>
Urgent Need	Humble

Overall Total Projected Budget from All Sources	<b>Apr 1 thru Jun 30, 2024</b> \$1,599.13	<b>To Date</b> \$2,064,414.62
Total Budget	\$1,599.13	\$2,064,414.62
Total Obligated	\$1,599.13	\$2,064,414.62
Total Funds Drawdown	\$0.00	\$1,311,813.44
Program Funds Drawdown	\$0.00	\$1,311,813.44
Program Income Drawdown	\$0.00	\$0.00
Program Income Received	\$0.00	\$0.00
Total Funds Expended	\$0.00	\$1,311,813.44
Most Impacted and Distressed Expended	\$0.00	\$1,311,813.44

### **Activity Description:**

The City of Humble shall improve flood control by regrading, compacting with stabilization subgrade, installing new sod and concrete slops, removing and replacing Rip Rap and bulkhead, and completing associated appurtenances. These activities will meet the urgent need national objective.

#### **Location Description:**

Construction shall take place in the Clty of Humble On Blacks Bayou and Ditch NW of Blacks Bayou.

#### **Activity Progress Narrative:**

Increase in activity budget related to state costs in support of activity delivery.

#### **Accomplishments Performance Measures**



No Beneficiaries Performance Measures found.

#### **Activity Locations**

No Activity Locations found.

Other Funding Sources No Other Funding Sources Found

## **Other Funding Sources Budgeted - Detail**

**No Other Match Funding Sources Found** 

**Activity Supporting Documents:** 





## Grantee Activity Number: 19-076-012\_MI\_4\_Katy-Harris County Activity Title: Flood and Drainage Facilities

Activity Type:	Activity Status:
Rehabilitation/reconstruction of a public improvement	Under Way
Project Number:	Project Title:
0005	HARRIS COUNTY
Projected Start Date:	Projected End Date:
07/18/2019	09/15/2024
Benefit Type:	Completed Activity Actual End Date:
Area(Census)	
National Objective:	<b>Responsible Organization:</b>
Low/Mod	Katy, City of

Overall Total Projected Budget from All Sources	<b>Apr 1 thru Jun 30, 2024</b>	<b>To Date</b>
Total Projected Budget from All Sources	\$192.95	\$1,704,690.79
Total Budget	\$192.95	\$1,704,690.79
Total Obligated	\$192.95	\$1,704,690.79
Total Funds Drawdown	\$0.00	\$1,330,466.66
Program Funds Drawdown	\$0.00	\$1,330,466.66
Program Income Drawdown	\$0.00	\$0.00
Program Income Received	\$0.00	\$0.00
Total Funds Expended	\$0.00	\$1,330,466.66
Most Impacted and Distressed Expended	\$0.00	\$1,330,466.66

#### **Activity Description:**

The City of Katy in Harris County shall reconstruct an existing earthen channel by excavating and adding concrete lining, installing rip rap and fencing, removing and disposing of existing storm sewer pipe, installing manholes, adjusting utility conflicts, and completing associated appurtenances. These activities will meet low to the moderate-income national objective.

#### **Location Description:**

Construction shall take place in the City of Katy at Channel Improvements for Riceland Terrace Subdivision.

#### **Activity Progress Narrative:**

Increase in activity budget related to state costs in support of activity delivery.

#### **Accomplishments Performance Measures**



No Beneficiaries Performance Measures found.

#### **Activity Locations**

No Activity Locations found.

Other Funding Sources No Other Funding Sources Found

### **Other Funding Sources Budgeted - Detail**

**No Other Match Funding Sources Found** 

**Activity Supporting Documents:** 

None

Project # / 0006 / MONTGOMERY COUNTY





## Grantee Activity Number: 18-522-000\_MI\_BP-LMH\_Montgomery County\_HA Activity Title: LMH-Housing Assistance

#### **Activity Type:**

Homeownership Assistance to low- and moderate-income

Project Number:

0006 **Projected Start Date:** 09/11/2018

Benefit Type:

Direct (HouseHold)

National Objective: Low/Mod

#### Activity Status: Under Way

Project Title: MONTGOMERY COUNTY Projected End Date: 11/30/2025 Completed Activity Actual End Date:

### **Responsible Organization:**

Montgomery County

Overall Total Projected Budget from All Sources	<b>Apr 1 thru Jun 30, 2024</b> \$0.00	<b>To Date</b> \$169,103.46
Total Budget	\$0.00	\$169,103.46
Total Obligated	\$0.00	\$169,103.46
Total Funds Drawdown Program Funds Drawdown	\$0.00 \$0.00	\$2,813.74 \$2,813.74
Program Income Drawdown	\$0.00	\$0.00
Program Income Received	\$0.00	\$0.00
Total Funds Expended	\$0.00	\$2,813.74
Most Impacted and Distressed Expended	\$2,813.74	\$2,813.74

#### **Activity Description:**

Montgomery County will offer housing assistance for low to moderate income households. These activities will meet low to the moderate-income national objective.

#### **Location Description:**

Activities shall take place in the Montgomery County. Zip Codes 77301-77306, 77316, 77318, 77328, 77333, 77339, 77353-77358, 77362, 77365, 77372, 77378, 77380-77382, 77384-77387 and 77447.

#### **Activity Progress Narrative:**

Most Impacted and Distressed expenditure were added to allign with previously reported expenditure.

## **Accomplishments Performance Measures**





No Beneficiaries Performance Measures found.

#### **Activity Locations**

No Activity Locations found.

Other Funding Sources No Other Funding Sources Found

## **Other Funding Sources Budgeted - Detail**

**No Other Match Funding Sources Found** 

**Activity Supporting Documents:** 





## Grantee Activity Number: 18-522-000\_MI\_BP-LMH\_Montgomery County\_RA Activity Title: LMH-Relocation Assistance

Activity Type:	Activity Status:
Relocation payments and assistance	Under Way
Project Number:	Project Title:
0006	MONTGOMERY COUNTY
Projected Start Date:	Projected End Date:
09/11/2018	11/30/2025
Benefit Type:	Completed Activity Actual End Date:
Direct ( HouseHold )	
National Objective:	<b>Responsible Organization:</b>
Low/Mod	Montgomery County

Overall Total Projected Budget from All Sources	<b>Apr 1 thru Jun 30, 2024</b> \$0.00	<b>To Date</b> \$897,324.65
Total Budget	\$0.00	\$897,324.65
Total Obligated	\$0.00	\$897,324.65
Total Funds Drawdown	\$0.00	\$85.03
Program Funds Drawdown	\$0.00	\$85.03
Program Income Drawdown	\$0.00	\$0.00
Program Income Received	\$0.00	\$0.00
Total Funds Expended	\$0.00	\$85.03
Most Impacted and Distressed Expended	\$85.03	\$85.03

#### **Activity Description:**

Montgomery County will offer relocation assistance for low to moderate income households. These activities will meet low to the moderate-income national objective.

#### **Location Description:**

Activities shall take place in the Montgomery County. Zip Codes 77301-77306, 77316, 77318, 77328, 77333, 77339, 77353-77358, 77362, 77365, 77372, 77378, 77380-77382, 77384-77387 and 77447.

#### **Activity Progress Narrative:**

Most Impacted and Distressed expenditure were added to allign with previously reported expenditure.

## **Accomplishments Performance Measures**





No Beneficiaries Performance Measures found.

#### **Activity Locations**

No Activity Locations found.

Other Funding Sources No Other Funding Sources Found

## Other Funding Sources Budgeted - Detail

**No Other Match Funding Sources Found** 

**Activity Supporting Documents:** 





## Grantee Activity Number: 18-522-000\_MI\_BP-LMHI\_Montgomery County Activity Title: Buyout Incentives

#### **Activity Type:**

Housing incentives to encourage resettlement **Project Number:** 

0006 **Projected Start Date:** 09/11/2018

Benefit Type:

Direct ( HouseHold )

National Objective: Low/Mod

#### **Activity Status:**

Under Way **Project Title:** MONTGOMERY COUNTY **Projected End Date:** 11/30/2025 **Completed Activity Actual End Date:** 

## **Responsible Organization:**

Montgomery County

Overall Total Projected Budget from All Sources	<b>Apr 1 thru Jun 30, 2024</b> \$0.00	<b>To Date</b> \$480,085.03
Total Budget	\$0.00	\$480,085.03 \$480,085.03
Total Obligated	\$0.00	\$480,085.03
Total Funds Drawdown	\$0.00	\$90,085.03
Program Funds Drawdown	\$0.00	\$90,085.03
Program Income Drawdown	\$0.00	\$0.00
Program Income Received	\$0.00	\$0.00
Total Funds Expended	\$0.00	\$90,085.03
Most Impacted and Distressed Expended	\$90,085.03	\$90,085.03

#### **Activity Description:**

Montgomery County will offer buyout incentives for low to moderate income households. These activities will meet low to the moderate-income national objective.

#### **Location Description:**

Activities shall take place in the Montgomery County. Zip Codes 77301-77306, 77316, 77318, 77328, 77333, 77339, 77353-77358, 77362, 77365, 77372, 77378, 77380-77382, 77384-77387 and 77447.

#### **Activity Progress Narrative:**

Most Impacted and Distressed expenditure were added to allign with previously reported expenditure.

#### **Accomplishments Performance Measures**



No Beneficiaries Performance Measures found.

#### **Activity Locations**

No Activity Locations found.

Other Funding Sources No Other Funding Sources Found

## **Other Funding Sources Budgeted - Detail**

**No Other Match Funding Sources Found** 

**Activity Supporting Documents:** 





## Grantee Activity Number: 18-522-000\_MI\_BP-UN\_Montgomery County\_HA Activity Title: UN-Housing Assistance

Activity Type:	Activity Status:
Homeownership Assistance (with waiver only)	Under Way
Project Number:	Project Title:
0006	MONTGOMERY COUNTY
Projected Start Date:	Projected End Date:
09/11/2018	11/30/2025
Benefit Type:	Completed Activity Actual End Date:
Direct ( HouseHold )	
National Objective:	<b>Responsible Organization:</b>
Urgent Need	Montgomery County

Overall	Apr 1 thru Jun 30, 2024	To Date
Total Projected Budget from All Sources	\$0.00	\$221,248.44
Total Budget	\$0.00	\$221,248.44
Total Obligated	\$0.00	\$221,248.44
Total Funds Drawdown	\$0.00	\$53.15
Program Funds Drawdown	\$0.00	\$53.15
Program Income Drawdown	\$0.00	\$0.00
Program Income Received	\$0.00	\$0.00
Total Funds Expended	\$0.00	\$53.15
Most Impacted and Distressed Expended	\$53.15	\$53.15

#### **Activity Description:**

Montgomery County will offer housing assistance for low to moderate income households. These activities will meet the urgent need national objective.

#### **Location Description:**

Activities shall take place in the Montgomery County. Zip Codes 77301-77306, 77316, 77318, 77328, 77333, 77339, 77353-77358, 77362, 77365, 77372, 77378, 77380-77382, 77384-77387 and 77447.

#### **Activity Progress Narrative:**

Most Impacted and Distressed expenditure were added to allign with previously reported expenditure.

#### **Accomplishments Performance Measures**



No Beneficiaries Performance Measures found.

#### **Activity Locations**

No Activity Locations found.

Other Funding Sources No Other Funding Sources Found

## **Other Funding Sources Budgeted - Detail**

**No Other Match Funding Sources Found** 

**Activity Supporting Documents:** 





## Grantee Activity Number: 18-522-000\_MI\_BP-UN\_Montgomery County\_HI Activity Title: Buyout Incentives

Activity Type:	Activity Status:
Housing incentives to encourage resettlement	Under Way
Project Number:	Project Title:
0006	MONTGOMERY COUNTY
Projected Start Date:	Projected End Date:
09/11/2018	11/30/2025
Benefit Type:	<b>Completed Activity Actual End Date:</b>
Direct ( HouseHold )	
National Objective:	<b>Responsible Organization:</b>
Urgent Need	Montgomery County

Overall	Apr 1 thru Jun 30, 2024	To Date
Total Projected Budget from All Sources	\$0.00	\$100,053.15
Total Budget	\$0.00	\$100,053.15
Total Obligated	\$0.00	\$100,053.15
Total Funds Drawdown	\$0.00	\$10,053.15
Program Funds Drawdown	\$0.00	\$10,053.15
Program Income Drawdown	\$0.00	\$0.00
Program Income Received	\$0.00	\$0.00
Total Funds Expended	\$0.00	\$10,053.15
Most Impacted and Distressed Expended	\$10,053.15	\$10,053.15

#### **Activity Description:**

Montgomery County will offer buyout incentives for low to moderate income households. These activities will meet the urgent need national objective.

#### **Location Description:**

Activities shall take place in the Montgomery County. Zip Codes 77301-77306, 77316, 77318, 77328, 77333, 77339, 77353-77358, 77362, 77365, 77372, 77378, 77380-77382, 77384-77387 and 77447.

#### **Activity Progress Narrative:**

Most Impacted and Distressed expenditure were added to allign with previously reported expenditure.

#### **Accomplishments Performance Measures**





No Beneficiaries Performance Measures found.

#### **Activity Locations**

No Activity Locations found.

Other Funding Sources No Other Funding Sources Found

## **Other Funding Sources Budgeted - Detail**

**No Other Match Funding Sources Found** 

**Activity Supporting Documents:** 





## Grantee Activity Number: 18-522-000\_MI\_BP-UN\_Montgomery County\_RA Activity Title: UN-Relocation Assistance

Activity Type:	Activity Status:
Relocation payments and assistance	Under Way
Project Number:	Project Title:
0006	MONTGOMERY COUNTY
Projected Start Date:	Projected End Date:
09/11/2018	11/30/2025
Benefit Type:	Completed Activity Actual End Date:
Direct ( HouseHold )	
National Objective:	<b>Responsible Organization:</b>
Urgent Need	Montgomery County

Overall	Apr 1 thru Jun 30, 2024	To Date
Total Projected Budget from All Sources	\$0.00	\$160,650.76
Total Budget	\$0.00	\$160,650.76
Total Obligated	\$0.00	\$160,650.76
Total Funds Drawdown	\$0.00	\$53.14
Program Funds Drawdown	\$0.00	\$53.14
Program Income Drawdown	\$0.00	\$0.00
Program Income Received	\$0.00	\$0.00
Total Funds Expended	\$0.00	\$53.14
Most Impacted and Distressed Expended	\$53.14	\$53.14

#### **Activity Description:**

Montgomery County will offer relocation assistance for low to moderate income households. These activities will meet urgent need national objective.

#### **Location Description:**

Activities shall take place in the Montgomery County. Zip Codes 77301-77306, 77316, 77318, 77328, 77333, 77339, 77353-77358, 77362, 77365, 77372, 77378, 77380-77382, 77384-77387 and 77447.

#### **Activity Progress Narrative:**

Most Impacted and Distressed expenditure were added to allign with previously reported expenditure.

## **Accomplishments Performance Measures**





No Beneficiaries Performance Measures found.

#### **Activity Locations**

No Activity Locations found.

Other Funding Sources No Other Funding Sources Found

## **Other Funding Sources Budgeted - Detail**

**No Other Match Funding Sources Found** 

**Activity Supporting Documents:** 





## Grantee Activity Number: 19-076-017\_MI\_1a\_Montgomery Activity Title: Water Facilities

Activity	Type:
----------	-------

Construction/reconstruction of water/sewer lines or systems

Project Number: 0006 Projected Start Date: 07/30/2019 Benefit Type: Area ( Survey )

#### National Objective: Urgent Need

Activity Status: Under Way Project Title: MONTGOMERY COUNTY Projected End Date: 06/30/2024 Completed Activity Actual End Date:

Responsible Organization: Montgomery

Overall Total Projected Budget from All Sources	<b>Apr 1 thru Jun 30, 2024</b> \$222.30	<b>To Date</b> \$599,958.77
Total Budget	\$222.30	\$599,958.77 \$599.958.77
Total Obligated	\$222.30	\$600,162.96
Total Funds Drawdown	\$0.00	\$491,119.74
Program Funds Drawdown	\$0.00	\$491,119.74
Program Income Drawdown	\$0.00	\$0.00
Program Income Received	\$0.00	\$0.00
Total Funds Expended	\$0.00	\$491,119.74
Most Impacted and Distressed Expended	\$0.00	\$491,119.74

### **Activity Description:**

The City of Montgomery shall install 1 600 kW generator, 1 sound-attenuating enclosure, 1 sub-base fuel tank, and 1 automatic transfer switch and complete associated appurtenances. These activities will meet the urgent need national objective.

#### **Location Description:**

Construction shall take place in the City of Montgomery at Water Plant #3 - 109 Business Park Drive Montgomery, TX.

#### **Activity Progress Narrative:**

Increase in activity budget related to state costs in support of activity delivery.

## **Accomplishments Performance Measures**





No Beneficiaries Performance Measures found.

#### **Activity Locations**

No Activity Locations found.

Other Funding Sources No Other Funding Sources Found

## Other Funding Sources Budgeted - Detail

**No Other Match Funding Sources Found** 

**Activity Supporting Documents:** 





## Grantee Activity Number: 19-076-017\_MI\_1b\_Montgomery Activity Title: Sewer Facilities

#### **Activity Type:**

Construction/reconstruction of water/sewer lines or systems

Project Number: 0006 Projected Start Date: 07/30/2019 Benefit Type: Area ( Survey )

**National Objective:** 

Low/Mod

#### Activity Status: Under Way Project Title:

MONTGOMERY COUNTY **Projected End Date:** 06/30/2024 **Completed Activity Actual End Date:** 

**Responsible Organization:** Montgomery

Overall	Apr 1 thru Jun 30, 2024	To Date
Total Projected Budget from All Sources	\$222.30	\$839,698.80
Total Budget	\$222.30	\$839,698.80
Total Obligated	\$222.30	\$839,902.99
Total Funds Drawdown	\$0.00	\$616,849.69
Program Funds Drawdown	\$0.00	\$616,849.69
Program Income Drawdown	\$0.00	\$0.00
Program Income Received	\$0.00	\$0.00
Total Funds Expended	\$0.00	\$616,849.69
Most Impacted and Distressed Expended	\$0.00	\$616,849.69

### **Activity Description:**

The City of Montgomery will replace sewer line with cured-in-place pipe, install culverts, perform ancillary manhole adjustments, service lead replacement and reconnection, point and lead repairs, roadside ditch regrading, asphalt street and driveway repair, and site restoration, and complete associated appurtenances. These activities will meet low to the moderate-income national objective.

#### **Location Description:**

Construction shall take place in the City of Montgomery at MLK Drive, Baja Road, McGinnis Lane and School Street (west boundary).

#### **Activity Progress Narrative:**

Increase in activity budget related to state costs in support of activity delivery.

## **Accomplishments Performance Measures**





No Beneficiaries Performance Measures found.

#### **Activity Locations**

No Activity Locations found.

Other Funding Sources No Other Funding Sources Found

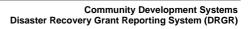
### **Other Funding Sources Budgeted - Detail**

**No Other Match Funding Sources Found** 

Activity Supporting Documents:

None

Project # / 0007 / NEWTON COUNTY





## Grantee Activity Number: 18-533-000\_MI\_BP-LMI\_Newton County Activity Title: LMI-BP & PD

Activity Type:	Activity Status:
Acquisition - buyout of residential properties	Under Way
Project Number:	Project Title:
0007	NEWTON COUNTY
Projected Start Date:	Projected End Date:
07/01/2018	07/31/2025
Benefit Type:	<b>Completed Activity Actual End Date:</b>
Direct ( HouseHold )	
National Objective:	<b>Responsible Organization:</b>
Low/Mod	Newton County

Overall Total Projected Budget from All Sources	<b>Apr 1 thru Jun 30, 2024</b> \$131.86	<b>To Date</b> \$1,620,379.80
Total Budget	\$131.86	\$1,620,379.80
Total Obligated	\$131.86	\$1,627,099.96
Total Funds Drawdown	\$500.00	\$1,010,459.07
Program Funds Drawdown	\$500.00	\$1,010,459.07
Program Income Drawdown	\$0.00	\$0.00
Program Income Received	\$0.00	\$0.00
Total Funds Expended	\$500.00	\$1,010,459.07
Newton County	\$500.00	\$1,010,459.07
Most Impacted and Distressed Expended	\$500.00	\$1,010,459.07

#### **Activity Description:**

Newton County will offer buyout assistance for low to moderate income households. These activities will meet low to the moderate-income national objective.

#### **Location Description:**

Activities shall take place in Newton County. Zip Codes 75928, 75932-75933, 75951, 75966, 75977, 77612, 77614, 77626 and 77632.

#### **Activity Progress Narrative:**

During the reporting period, Newton County had no activity under the LMI DRGR activity. Time extension to 1/31/25 was approved.

	This Report Period	Cumulative Actual Total / Expected
	Total	Total
# of Properties	0	0/0





	This Report Period	Cumulative Actual Total / Expected
	Total	Total
# of Housing Units	0	5/6
# of Singlefamily Units	0	5/6

		This Report Period		Cu	mulative Act	ual Total / Ex	Total / Expected	
	Low	Mod	Total	Low	Mod	Total	Low/Mod%	
# of Households	0	0	0	5/0	0/6	5/6	100.00	
# Owner	0	0	0	5/0	0/6	5/6	100.00	

## **Activity Locations**

No Activity Locations found.

#### **Other Funding Sources**

No Other Funding Sources Found

## **Other Funding Sources Budgeted - Detail**

## No Other Match Funding Sources Found

**Activity Supporting Documents:** 



## Grantee Activity Number: 18-533-000\_MI\_BP-UN\_Newton County Activity Title: UN-BP & PD

9:
Actual End Date:
ization:

Overall	Apr 1 thru Jun 30, 2024	To Date
Total Projected Budget from All Sources	\$92.94	\$1,679,608.07
Total Budget	\$92.94	\$1,679,608.07
Total Obligated	\$92.94	\$1,681,602.60
Total Funds Drawdown	\$1,000.00	\$1,134,010.32
Program Funds Drawdown	\$1,000.00	\$1,134,010.32
Program Income Drawdown	\$0.00	\$0.00
Program Income Received	\$0.00	\$0.00
Total Funds Expended	\$1,000.00	\$1,134,010.32
Newton County	\$1,000.00	\$1,134,010.32
Most Impacted and Distressed Expended	\$1,000.00	\$1,134,010.32

#### **Activity Description:**

Newton County will offer buyout assistance for urgent need households. These activities will meet the urgent need national objective.

#### **Location Description:**

Activities shall take place in Newton County. Zip Codes 75928, 75932-75933, 75951, 75966, 75977, 77612, 77614, 77626 and 77632.

#### **Activity Progress Narrative:**

During the reporting period, Newton County has obtained 3 appraisals under the UN DRGR activity for the buyout process. Time extension to 1/31/25 was approved.

	This Report Period	<b>Cumulative Actual Total / Expected</b>
	Total	Total
# of Housing Units	0	3/5
# of Singlefamily Units	0	3/5



		This Rep	ort Period	Cumulative Actual Total / Expected			pected
	Low	Mod	Total	Low	Mod	Total	Low/Mod%
# of Households	0	0	0	0/0	0/0	3/5	0.00
# Owner	0	0	0	0/0	0/0	3/5	0.00

### **Activity Locations**

### No Activity Locations found.

Other Funding Sources

No Other Funding Sources Found

## **Other Funding Sources Budgeted - Detail**

#### **No Other Match Funding Sources Found**

**Activity Supporting Documents:** 





## Grantee Activity Number: 18-535-000\_MI\_4\_Newton County Activity Title: Street Improvements

Activity Type:	Activity Status:	
Construction/reconstruction of streets	Under Way	
Project Number:	Project Title:	
0007	NEWTON COUNTY	
Projected Start Date:	Projected End Date:	
07/01/2018	11/30/2025	
Benefit Type:	Completed Activity Actual End Date:	
Area(Survey)		
National Objective:	<b>Responsible Organization:</b>	
Low/Mod	Newton County	

Overall	<b>Apr 1 thru Jun 30, 2024</b>	To Date
Total Projected Budget from All Sources	\$1,089.69	\$19,946,156.40
Total Budget	\$1,089.69	\$19,946,156.40
Total Obligated	\$1,089.69	\$19,949,829.68
Total Funds Drawdown	\$582,889.71	\$16,618,492.77
Program Funds Drawdown	\$582,889.71	\$16,618,492.77
Program Income Drawdown	\$0.00	\$0.00
Program Income Received	\$0.00	\$0.00
Total Funds Expended	\$582,889.71	\$16,618,492.77
Newton County	\$582,889.71	\$16,618,492.77
Most Impacted and Distressed Expended	\$582,889.71	\$16,618,492.77

#### **Activity Description:**

Newton County shall reconstruct roads, stabilize sub-grade, apply asphalt, remove and replace culverts, regrade roadside ditches, and complete associated appurtenances. These activities will meet low to the moderate-income national objective.

#### **Location Description:**

Construction shall take place in Newton County at Precinct #1 CR 3068, CR 3073, CR 4002, CR 4004, and CR 3037. Precinct #2 CR 1084, 1085, CR 1090, CR 1091, CR 1081, CR 1082, CR 1078, CR 1079, CR 1087, CR 1083, CR 1036, CR 1037, CR 1039, CR 2040, CR 2041, CR 4091, CR 4393, CR 1020 W, CR 2036 W, Lewis Road, Washington Rd, and CR 1006. Precinct #3 CR 4075, CR 4076 (Sabine Sands Road), CR 2016, CR 2076, CR 2001, CR 2053, and Klines Ferry Rd CR 2018. Precinct #4 CR 4191, CR 4153, CR 4171, CR 4122, CR 3139, CR 4181 N, CR 3148, and CR 3149.

#### **Activity Progress Narrative:**

During the reporting period, Newton County completed work for PCT 4. Work continues for PCT 1, PCT 2 and PCT 3. \$1,723,742.52 expended during Q2. Contract extended to 11/30/24.



## Accomplishments Performance Measures No Accomplishments Performance Measures

**Beneficiaries Performance Measures** No Beneficiaries Performance Measures found.

### **Activity Locations**

No Activity Locations found.

Other Funding Sources No Other Funding Sources Found

## **Other Funding Sources Budgeted - Detail**

**No Other Match Funding Sources Found** 

**Activity Supporting Documents:** 

None

Project # / 0008 / RSA HOUSING





## Grantee Activity Number: 19-076-049\_SC\_ARP-LMH\_CrossPlains Activity Title: ARP-LMH

Activity Type:	Activity Status:
Affordable Rental Housing	Under Way
Project Number:	Project Title:
0008	RSA HOUSING
Projected Start Date:	Projected End Date:
02/18/2020	06/30/2025
Benefit Type:	<b>Completed Activity Actual End Date:</b>
Direct ( HouseHold )	
National Objective:	Responsible Organization:
Low/Mod	Cross Plains, City of

Overall	Apr 1 thru Jun 30, 2024	To Date
Total Projected Budget from All Sources	\$0.00	\$1,989,177.68
Total Budget	\$0.00	\$1,989,177.68
Total Obligated	\$0.00	\$1,989,379.84
Total Funds Drawdown	\$226,804.98	\$1,553,296.09
Program Funds Drawdown	\$226,804.98	\$1,553,296.09
Program Income Drawdown	\$0.00	\$0.00
Program Income Received	\$0.00	\$0.00
Total Funds Expended	\$226,804.98	\$1,553,296.09
Cross Plains, City of	\$226,804.98	\$1,553,296.09
Most Impacted and Distressed Expended	\$0.00	\$0.00

### **Activity Description:**

The City of Cross Plains will provide reconstruction and new construction assistance activities. These activities will meet low to the moderate-income national objective.

#### **Location Description:**

Activities shall take place in the City of Cross Plains. Zip Codes 76443.

#### **Activity Progress Narrative:**

Construction is completed on this project and expenditures are related to the final release of funds. Compliance and closeout continue and reporting of beneficiaries is expected in the coming quarters.

### **Accomplishments Performance Measures**



No Beneficiaries Performance Measures found.

#### **Activity Locations**

No Activity Locations found.

Other Funding Sources No Other Funding Sources Found

## **Other Funding Sources Budgeted - Detail**

**No Other Match Funding Sources Found** 

**Activity Supporting Documents:** 





## Grantee Activity Number: 19-076-050\_SC\_HAP-LMH\_Wharton Activity Title: LMH-HAP & PD

Activity Type:	Activity Status:
Rehabilitation/reconstruction of residential structures	Under Way
Project Number:	Project Title:
0008	RSA HOUSING
Projected Start Date:	Projected End Date:
03/28/2019	12/31/2025
Benefit Type:	Completed Activity Actual End Date:
Direct ( HouseHold )	
National Objective:	<b>Responsible Organization:</b>
Low/Mod	Wharton

Overall Total Projected Budget from All Sources Total Budget Total Obligated	<b>Apr 1 thru Jun 30, 2024</b> \$4,731.67 \$4,731.67 \$4,731.67	<b>To Date</b> \$2,031,951.59 \$2,031,951.59 \$2,042,311.98
Total Funds Drawdown	\$0.00	\$754,340.92
Program Funds Drawdown	\$0.00	\$754,340.92
Program Income Drawdown	\$0.00	\$0.00
Program Income Received	\$0.00	\$0.00
Total Funds Expended	\$0.00	\$754,340.92
Most Impacted and Distressed Expended	\$0.00	\$0.00

### **Activity Description:**

The City of Wharton will provide homeowner rehabilitation and reconstruction assistance activities. These activities will meet low to the moderate-income national objective.

# Location Description:

Activities shall take place in the City of Wharton. Zip Code 77488.

#### **Activity Progress Narrative:**

Increase in activity budget related to state costs in support of activity delivery.

	This Report Period	<b>Cumulative Actual Total / Expected</b>
	Total	Total
# of Housing Units	0	3/8
# of Singlefamily Units	0	3/8



		This Report Period		Cu	<b>Cumulative Actual Total / Expected</b>		pected
	Low	Mod	Total	Low	Mod	Total	Low/Mod%
# of Households	0	0	0	2/5	1/3	3/8	100.00
# Owner	0	0	0	2/5	1/3	3/8	100.00

## **Activity Locations**

### No Activity Locations found.

**Other Funding Sources** 

No Other Funding Sources Found

### **Other Funding Sources Budgeted - Detail**

### **No Other Match Funding Sources Found**

**Activity Supporting Documents:** 





## Grantee Activity Number: 19-076-051\_SC\_ARP-LMH\_Madisonville Activity Title: ARP-LMH

Activity Type:	Activity Status:	
Affordable Rental Housing	Under Way	
Project Number:	Project Title:	
0008	RSA HOUSING	
Projected Start Date:	Projected End Date:	
01/10/2020	12/31/2024	
Benefit Type:	Completed Activity Actual End Date:	
Direct ( HouseHold )		
National Objective:	Responsible Organization:	
Low/Mod	Madisonville	

Overall Total Projected Budget from All Sources	<b>Apr 1 thru Jun 30, 2024</b> \$228.05	<b>To Date</b> \$2,001,321.91
Total Budget	\$228.05	\$2,001,321.91
Total Obligated	\$228.05	\$2,001,827.30
Total Funds Drawdown	\$0.00	\$1,969,154.25
Program Funds Drawdown	\$0.00	\$1,969,154.25
Program Income Drawdown	\$0.00	\$0.00
Program Income Received	\$0.00	\$0.00
Total Funds Expended	\$0.00	\$1,969,154.25
Most Impacted and Distressed Expended	\$0.00	\$0.00

#### **Activity Description:**

The City of Madisonville will provide new construction assistance activities for multifamily units. These activities will meet low to the moderate-income national objective.

## Location Description:

Activities shall take place in the City of Madisonville. Zip Code 77864.

#### **Activity Progress Narrative:**

Increase in activity budget related to state costs in support of activity delivery.

#### **Accomplishments Performance Measures**



No Beneficiaries Performance Measures found.

#### **Activity Locations**

No Activity Locations found.

Other Funding Sources No Other Funding Sources Found

## **Other Funding Sources Budgeted - Detail**

**No Other Match Funding Sources Found** 

**Activity Supporting Documents:** 





## Grantee Activity Number: 19-076-052\_SC\_HAP-LMH\_Brookshire Activity Title: LMH-HAP & PD

#### **Activity Type:**

Homeownership Assistance to low- and moderate-income

Project Number: 0008 Projected Start Date: 07/15/2019 Benefit Type:

Direct (HouseHold)
National Objective:

Low/Mod

### Activity Status: Under Way Project Title: RSA HOUSING Projected End Date: 01/31/2025 Completed Activity Actual End Date:

## **Responsible Organization:**

Brookshire, City of

Overall	Apr 1 thru Jun 30, 2024	To Date
Total Projected Budget from All Sources	\$754.82	\$2,027,381.36
Total Budget	\$754.82	\$2,027,381.36
Total Obligated	\$754.82	\$2,027,381.36
Total Funds Drawdown	\$511,199.80	\$1,956,526.02
Program Funds Drawdown	\$511,199.80	\$1,956,526.02
Program Income Drawdown	\$0.00	\$0.00
Program Income Received	\$0.00	\$0.00
Total Funds Expended	\$511,199.80	\$1,956,526.02
Brookshire, City of	\$511,199.80	\$1,956,526.02
Most Impacted and Distressed Expended	\$0.00	\$0.00

## **Activity Description:**

The City of Brookshire will provide homeowner repair and reconstruction activities. These activities will meet low to the moderate-income national objective.

#### **Location Description:**

Activities shall take place in the City of Brookshire. Zip Codes 77423 and 77494.

#### **Activity Progress Narrative:**

During the reporting period, the City of Brookshire had no activity as the closeout is underway. Once documentation is completed, \$58,100.52 will be deobligated from this activity.

## **Accomplishments Performance Measures**



No Beneficiaries Performance Measures found.

### **Activity Locations**

No Activity Locations found.

Other Funding Sources No Other Funding Sources Found

### **Other Funding Sources Budgeted - Detail**

**No Other Match Funding Sources Found** 

**Activity Supporting Documents:** 

None

Project # / 0009 / RSA INFRASTRUCTURE





## Grantee Activity Number: 19-076-042\_SC\_4\_Jasper County Activity Title: Street Improvements

Activity Type:	Activity Status:
Construction/reconstruction of streets	Under Way
Project Number:	Project Title:
0009	RSA INFRASTRUCTURE
Projected Start Date:	Projected End Date:
06/24/2019	03/31/2024
Benefit Type:	<b>Completed Activity Actual End Date:</b>
Area(Survey)	
National Objective:	Responsible Organization:
Low/Mod	Jasper County

Overall Total Projected Budget from All Sources	<b>Apr 1 thru Jun 30, 2024</b> \$103.56	<b>To Date</b> \$2,005,154.38
Total Budget	\$103.56	\$2,005,154.38
Total Obligated	\$103.56	\$2,006,511.90
Total Funds Drawdown	\$0.00	\$1,690,367.95
Program Funds Drawdown	\$0.00	\$1,690,367.95
Program Income Drawdown	\$0.00	\$0.00
Program Income Received	\$0.00	\$0.00
Total Funds Expended	\$0.00	\$1,690,367.95
Most Impacted and Distressed Expended	\$0.00	\$0.00

#### **Activity Description:**

Jasper County shall remove and repair portions of Precincts 3 and 4 roads outside the floodway and contractor to install culverts/drainage and associated appurtenances for both precincts. These activities will meet low to the moderate-income national objective.

#### **Location Description:**

Construction shall take place in Jasper County at the following locations: Site 1 Precinct 3 - County Road 555, County Road 556, County Road 557, County Road 558, County Road 559 and County Road 561. Site 2 Precinct 4 - County Road 740, County Road 745, County Road 744 and County Road 746.

#### **Activity Progress Narrative:**

Increase in activity budget related to state costs in support of activity delivery.

	This Report Period	<b>Cumulative Actual Total / Expected</b>
	Total	Total
# of Linear feet of Public	0	20520/20520



		This Rep	ort Period	Cı	<b>Cumulative Actual Total / Expected</b>		
	Low	Mod	Total	Low	Mod	Total	Low/Mod%
# of Persons	0	0	0	0/0	227/227	282/282	80.50

#### **Activity Locations**

No Activity Locations found.

Other Funding Sources No Other Funding Sources Found

## **Other Funding Sources Budgeted - Detail**

#### **No Other Match Funding Sources Found**

**Activity Supporting Documents:** 



## Grantee Activity Number: 19-076-047\_SC\_5\_Jasper Activity Title: Flood and Drainage Facilities

Activity Type:	Activity Status:
Rehabilitation/reconstruction of a public improvement	Under Way
Project Number:	Project Title:
0009	RSA INFRASTRUCTURE
Projected Start Date:	Projected End Date:
08/07/2019	09/30/2025
Benefit Type:	Completed Activity Actual End Date:
Area(Survey)	
National Objective:	<b>Responsible Organization:</b>
Low/Mod	Jasper

Overall Total Projected Budget from All Sources	<b>Apr 1 thru Jun 30, 2024</b> \$1,257.13	<b>To Date</b> \$2,008,205.66
Total Budget	\$1,257.13	\$2,008,205.66
Total Obligated	\$1,257.13	\$2,008,487.05
Total Funds Drawdown	\$1,043,011.80	\$1,395,840.85
Program Funds Drawdown	\$1,043,011.80	\$1,395,840.85
Program Income Drawdown	\$0.00	\$0.00
Program Income Received	\$0.00	\$0.00
Total Funds Expended	\$1,043,011.80	\$1,395,840.85
Jasper	\$1,043,011.80	\$1,395,840.85
Most Impacted and Distressed Expended	\$0.00	\$0.00

### **Activity Description:**

The City of Jasper shall clear channel rights-of-way, clear trees from the channel bank areas, install erosion control, place appropriate seeding, and complete associated appurtenances. These activities will meet low to the moderate-income national objective.

### **Location Description:**

Construction shall take place in the City of Jasper at Sandy Creek Channel - From: East side of Hwy 96, To: East Approximately 3,700 linear feet. Activity provides a city-wide benefit to the City of Jasper.

#### **Activity Progress Narrative:**

The City of Jasper had construction activities and is at 94.02 percent complete for this Flood and Drainage Facilities project.

### **Accomplishments Performance Measures**





No Beneficiaries Performance Measures found.

### **Activity Locations**

No Activity Locations found.

Other Funding Sources No Other Funding Sources Found


### **Other Funding Sources Budgeted - Detail**

**No Other Match Funding Sources Found** 

**Activity Supporting Documents:** 

None

Project # / 0010 / MI County Competition





## Grantee Activity Number: 19-076-055\_MI\_5-LMI\_Patton Village Activity Title: Flood and Drainage

Activity	Type:
----------	-------

Rehabilitation/reconstruction of a public improvement

Project Number: 0010 Projected Start Date: 07/02/2020 Benefit Type: Area ( Survey )

**National Objective:** 

Low/Mod

## Activity Status:

Under Way
Project Title:
MI County Competition
Projected End Date:
10/31/2024
Completed Activity Actual End Date:

#### **Responsible Organization:**

Patton Village, City of

Overall	Apr 1 thru Jun 30, 2024	To Date
Total Projected Budget from All Sources	\$1,256.28	\$19,015,812.00
Total Budget	\$1,256.28	\$19,015,812.00
Total Obligated	\$1,256.28	\$19,015,812.00
Total Funds Drawdown	\$1,800,956.42	\$7,353,168.39
Program Funds Drawdown	\$1,800,956.42	\$7,353,168.39
Program Income Drawdown	\$0.00	\$0.00
Program Income Received	\$0.00	\$0.00
Total Funds Expended	\$1,800,956.42	\$7,353,168.39
Patton Village, City of	\$1,800,956.42	\$7,353,168.39
Most Impacted and Distressed Expended	\$1,800,956.42	\$7,353,168.39

### **Activity Description:**

The City of Patton Village shall deepen existing detention pond and excavate channel for improving conveyance; and install overflow piping and inlet and outlet pipes and shall complete all associated appurtenances. These activities will meet low to the moderate-income national objective.

#### **Location Description:**

Construction shall take place in the City of Patton Village at Patton Lake Detention Pond #2 and Peach Creek Tributary.

### **Activity Progress Narrative:**

During the reporting period, the City of Patton Village had construction underway for its flood and drainage project. A time extension has been submitted.

### **Accomplishments Performance Measures**





#### No Beneficiaries Performance Measures found.

#### **Activity Locations**

No Activity Locations found.

Other Funding Sources No Other Funding Sources Found

### **Other Funding Sources Budgeted - Detail**

#### **No Other Match Funding Sources Found**

**Activity Supporting Documents:** 

None

# Monitoring, Audit, and Technical Assistance

Event Type	This Report Period	To Date
Monitoring, Audits, and Technical Assistance	0	119
Monitoring Visits	0	4
Audit Visits	0	0
Technical Assistance Visits	0	6
Monitoring/Technical Assistance Visits	0	109
Report/Letter Issued	0	119



