Grantee: Texas - GLO

Grant: B-08-DI-48-0001

April 1, 2018 thru June 30, 2018 Performance Report



**Grant Number:** B-08-DI-48-0001

Grantee Name: Texas - GLO

Grant Award Amount: \$3,113,472,856.00

LOCCS Authorized Amount: \$3,113,472,856.00

**Total Budget:** \$3,122,270,146.86

# **Disasters:**

**Declaration Number** 

FEMA-1791-TX

## **Narratives**

#### **Disaster Damage:**

According to Governor Perry's Texas Rebounds Report November 2008, the 2008 hurricane season will go down in history as having been particularly unkind to Texas. The State was impacted by Hurricanes Ike, Gustav, and Dolly and a significant tropical storm within a 52 day time frame. Hurricane Ike, the most damaging, was enormous, 900 miles wide, and the size of West Virginia. As it rolled across the Gulf of Mexico, Ike grew from a Category 2 storm to a powerful Category 4 that unleashed a 20-foot storm surge that engulfed Galveston and other coastal areas, proving to be the third-most destructive storm to hit the United States. Hurricane Dolly, although less damaging only in absolute terms, had already struck the south Texas coastline as a Category 2 hurricane. It was the most destructive storm to hit the Rio Grande valley in over four decades.

**Obligation Date:** 

**Contract End Date:** 

**Estimated PI/RL Funds:** 

03/31/2009

**Grant Status:** 

\$8,797,290.86

Active

Preliminary unreimbursed damage estimates for the 2008 hurricane season total more than \$29.4 billion. Of this amount, almost \$22.9 billion in non-housing related damages have been identified as well as \$3.4 billion of housing assistance needs. Homes, businesses, and infrastructure were damaged and destroyed. Physical structures may be replaced and rebuilt, but harder to address are the effects the disasters of 2008 have had on the thousands of Texans whose neighborhoods, communities, places of employment and daily lives have been fundamentally altered. The many facets of what makes a place a community, and not just a geographic location, must be repaired, restored, and rebuilt. This requires not only the strength of these communities as they rebuild individually, but the strength of our State to unify these communities as they rebuild Texas.

The Texas Rebounds Report also estimates over \$1.1 billion in losses to the forestry, agricultural, and fishery industries. Over 473,000 acres of timber were affected, agricultural fields were destroyed by salt contamination, and barns and barbed-wire fences were destroyed, thereby affecting the availability and suitability of grazing lands, with an estimated 15,000 head of livestock killed. The report details damages to area crops and recreational and commercial fisheries. Instances where large-scale damage necessitates a massive or multi-faceted recovery process with a long recovery period, such as the devastation of an entire area, the immediate need of safe and sanitary housing on a significant scale, the decimation of an industry, medical facilities, or the destruction of a major public infrastructure system, are scenarios in which the urgent need of such a situation shall be considered.

Texas is making the most of state and federal funds, and has received notice that the U.S. Department of Housing and Urban Development (HUD) will provide \$1,314,990,193 in disaster recovery supplemental funds from the Community Development Block Grant (CDBG) Program as a primary source of funding that is available for public infrastructure, economic development, and housing. The Action Plan for recovery encourages atriangular approach to disaster recovery – public infrastructure, economic development, and housing- with each piece critical to the recovery effort.

#### **Recovery Needs:**

Action Plan Amendment #4 contained a detailed budget accounting for \$37,481,416 in DREF funds to specific categories for administration, planning and program activities, for a total allocation of \$3,113,472,856 when added to previously awarded amounts program-wide. The Amendment also stratified the administration and planning dollars by Round (1 and 2) and between housing and non-housing. This was done in part to ensure the 55% housing and 45% non-housing allocations, as stipulated by the Conciliation Agreement, were maintained across two agencies - Texas Department of Housing and Community Affairs (TDHCA) and Texas Department of Rural Affairs (TDRA). Now that the housing and non-housing programs are under one agency and in order to create a more efficient internal accounting mechanism,

Amendment #5 will allow the Disaster Recovery (DR) Program to:

• Combine the administrative dollars into one allocation, eliminating the distinction between housing and non-housing and between Rounds 1 and 2 (see Tables 1 and 2).

Combine the planning dollars into one allocation, eliminating the distinction between housing and non-housing and

**Review by HUD:** Original - In Progress

**QPR Contact:** No QPR Contact Found



between Rounds 1 and 2.

• Allow for the utilization of administration and planning dollars to supplement existing allocations in accordance with GLO policies.

• Allow for transfer of program dollars between Rounds 1 and 2, maintaining the distinction between housing and non-housing, for budgeting and planning purposes.

• Also, in order to facilitate the creation of an economic development and other programs which may generate program income locally, the GLO is affirming that program income is governed by the waiver in the Federal Register, Volume 74, No. 29, February 13, 2009 and may be retained by the grantees for economic development and other activities within program guidelines.

• Because the Action Plan appears to restrict eligible grantees to cities and counties, Amendment #5 will allow public universities and other non-profit entities, as identified in the MODs, to be grantees for non-housing and housing activities.

Finally, in order to maintain maximum flexibility for the use of funds and to allow for innovation and efficiency in the construction of affordable rental units, Amendment #5 will allow for construction of either single or multi-family rental units as long as the affordable rental requirement for each region is maintained. The Amendment will also allow the GLO to waive the \$10,000,000 cap for multifamily project-based applications as well as the \$20,000,000 cap per Developer/Applicant for applications related to public housing.

Overall	This Report Period	To Date
Total Projected Budget from All Sources	N/A	\$3,122,269,146.86
Total Budget	\$3,707,471.35	\$3,122,269,146.86
Total Obligated	\$872,534.93	\$3,006,203,150.71
Total Funds Drawdown	\$24,687,896.76	\$2,681,482,113.57
Program Funds Drawdown	\$24,643,255.12	\$2,680,823,300.43
Program Income Drawdown	\$44,641.64	\$658,813.14
Program Income Received	\$66,962.46	\$681,133.96
Total Funds Expended	\$44,588,161.38	\$2,680,631,476.53
Most Impacted and Distressed Expended	\$0.00	\$1,843.67
Match Contributed	\$0.00	\$5,600.00

# **Progress Toward Required Numeric Targets**

Requirement	Target	Actual
Overall Benefit Percentage (Projected)		83.22%
Overall Benefit Percentage (Actual)		81.73%
Minimum Non-Federal Match	\$0.00	\$5,600.00
Limit on Public Services	\$467,020,928.40	\$0.00
Limit on Admin/Planning	\$155,673,642.80	\$204,529,331.86
Limit on Admin	\$0.00	\$144,062,277.37
Most Impacted and Distressed Threshold (Projected)	\$0.00	\$0.00

# **Overall Progress Narrative:**

# Project Summary

Project #, Project Title	This Report Period	To Date	•
	Program Funds Drawdown	Project Funds Budgeted	Program Funds Drawdown
0001, ADMINISTRATION	\$2,253,354.85	\$155,683,766.35	\$144,062,277.37



0002, PLANNING	\$889,691.12	\$59,055,149.55	\$50,607,624.56
0003, NON-HOUSING	\$11,183,494.82	\$1,332,955,114.86	\$1,127,311,014.25
0004, HOUSING	\$10,316,714.33	\$1,608,934,906.80	\$1,358,842,384.25
9999, Restricted Balance	\$0.00	\$0.00	\$0.00



# **Activities**

# Project # / Title: 0001 / ADMINISTRATION

Grantee Activity Number:	72120001-Admin
Activity Title:	HGAC

Activitiy Category:	Activity Status:
Administration	Under Way
Project Number:	Project Title:
0001	ADMINISTRATION
Projected Start Date:	Projected End Date:
01/02/2013	12/31/2018
Benefit Type: N/A	Completed Activity Actual End Date:
National Objective:	Responsible Organization:
N/A	Houston

Overall	Apr 1 thru Jun 30, 2018	To Date
Total Projected Budget from All Sources	N/A	\$2,739,880.00
Total Budget	\$0.00	\$2,739,880.00
Total Obligated	\$0.00	\$2,739,880.00
Total Funds Drawdown	\$14,934.08	\$2,331,251.77
Program Funds Drawdown	\$14,934.08	\$2,331,251.77
Program Income Drawdown	\$0.00	\$0.00
Program Income Received	\$0.00	\$0.00
Total Funds Expended	\$0.00	\$2,316,317.69
Most Impacted and Distressed Expended	\$0.00	\$0.00
Match Contributed	\$0.00	\$0.00

# **Activity Description:**

Admin funds for the City of Houston.

### **Location Description:**

City of Houston

# **Activity Progress Narrative:**

Still in construction phase. Will complete construction by end of the year.



# **Accomplishments Performance Measures**

No Accomplishments Performance Measures

# **Beneficiaries Performance Measures**

No Beneficiaries Performance Measures found.

# **Activity Locations**

No Activity Locations found.

# **Other Funding Sources Budgeted - Detail**

# No Other Match Funding Sources Found

# Other Funding Sources

No Other Funding Sources Found Total Other Funding Sources



Grantee Activity Number: Activity Title:

72120004-Admin SETRPC

# Activitiy Category: Administration Project Number: 0001 Projected Start Date: 08/01/2012 Benefit Type: N/A National Objective:

N/A

Activity Status: Under Way Project Title: ADMINISTRATION Projected End Date: 12/31/2018 Completed Activity Actual End Date:

**Responsible Organization:** Southeast Texas Regional Planning Commission

Overall	Apr 1 thru Jun 30, 2018	To Date
Total Projected Budget from All Sources	N/A	\$3,257,431.00
Total Budget	\$0.00	\$3,257,431.00
Total Obligated	\$0.00	\$3,257,431.00
Total Funds Drawdown	\$36,258.53	\$2,900,571.79
Program Funds Drawdown	\$36,258.53	\$2,900,571.79
Program Income Drawdown	\$0.00	\$0.00
Program Income Received	\$0.00	\$0.00
Total Funds Expended	\$198,979.01	\$2,900,571.79
Southeast Texas Regional Planning Commission	\$198,979.01	\$2,900,571.79
Most Impacted and Distressed Expended	\$0.00	\$0.00
Match Contributed	\$0.00	\$0.00

### **Activity Description:**

# **Location Description:**

### **Activity Progress Narrative:**

Still in construction phase. Will complete construction by end of the year.

# **Accomplishments Performance Measures**



No Beneficiaries Performance Measures found.

# **Activity Locations**

No Activity Locations found.

# **Other Funding Sources Budgeted - Detail**

# No Other Match Funding Sources Found

Other Funding Sources No Other Funding Sources Found Total Other Funding Sources



# 72120012-Admin DETCOG-GLO#12-476-000-6641

Activitiy Category:	Activity Status:
Administration	Under Way
Project Number:	Project Title:
0001	ADMINISTRATION
Projected Start Date:	Projected End Date:
08/01/2012	12/31/2018
Benefit Type: N/A	Completed Activity Actual End Date:
National Objective:	Responsible Organization:
N/A	Deep East Texas Council of Governments (DETCOG)

Overall	Apr 1 thru Jun 30, 2018	To Date
Total Projected Budget from All Sources	N/A	\$394,222.91
Total Budget	\$0.00	\$394,222.91
Total Obligated	\$0.00	\$394,222.91
Total Funds Drawdown	(\$316.20)	\$393,906.71
Program Funds Drawdown	(\$316.20)	\$393,906.71
Program Income Drawdown	\$0.00	\$0.00
Program Income Received	\$0.00	\$0.00
Total Funds Expended	\$0.00	\$394,222.91
Most Impacted and Distressed Expended	\$0.00	\$0.00
Match Contributed	\$0.00	\$0.00

### **Activity Description:**

# **Location Description:**

#### **Activity Progress Narrative:**

Still in construction phase. Will complete construction by end of the year.

# **Accomplishments Performance Measures**





No Beneficiaries Performance Measures found.

# **Activity Locations**

No Activity Locations found.

# **Other Funding Sources Budgeted - Detail**

# No Other Match Funding Sources Found

Other Funding Sources No Other Funding Sources Found Total Other Funding Sources



Activitiy Category:	Activity Status:
Administration	Under Way
Project Number:	Project Title:
0001	ADMINISTRATION
Projected Start Date:	Projected End Date:
08/01/2012	06/30/2018
Benefit Type: N/A	Completed Activity Actual End Date:
National Objective:	Responsible Organization:
N/A	Houston-Galveston Area Council of Governments

Overall	Apr 1 thru Jun 30, 2018	To Date
Total Projected Budget from All Sources	N/A	\$873,514.18
Total Budget	\$0.00	\$873,514.18
Total Obligated	\$0.00	\$873,514.18
Total Funds Drawdown	\$21,408.30	\$778,634.29
Program Funds Drawdown	\$21,408.30	\$778,634.29
Program Income Drawdown	\$0.00	\$0.00
Program Income Received	\$0.00	\$0.00
Total Funds Expended	\$0.00	\$757,225.99
Most Impacted and Distressed Expended	\$0.00	\$0.00
Match Contributed	\$0.00	\$0.00

### **Activity Description:**

The Subrecipient will provide single family, non-rental housing program administration services to include rehabilitation, reconstruction, and new construction activities for low and moderate (LMI) income families.

#### **Location Description:**

Construction shall take place in the area of Houston-Galveston Area Council of Governments area

# **Activity Progress Narrative:**

Still in construction phase. Will complete construction by end of the year.

# **Accomplishments Performance Measures**





No Beneficiaries Performance Measures found.

# **Activity Locations**

No Activity Locations found.

# **Other Funding Sources Budgeted - Detail**

# No Other Match Funding Sources Found

Other Funding Sources No Other Funding Sources Found Total Other Funding Sources



# Activitiy Category: Administration Project Number: 0001 Projected Start Date: 08/01/2012 Benefit Type: N/A National Objective:

N/A

# 72121004-Admin SETRPC-GLO#12-495-000-6693

Activity Status: Under Way Project Title: ADMINISTRATION Projected End Date: 12/31/2018 Completed Activity Actual End Date:

**Responsible Organization:** Southeast Texas Regional Planning Commission

Overall Total Projected Budget from All Sources	<b>Apr 1 thru Jun 30, 2018</b> N/A	<b>To Date</b> \$279,084.00
Total Budget	\$0.00	\$279,084.00
Total Obligated	\$0.00	\$279,084.00
Total Funds Drawdown	\$1,566.06	\$279,051.70
Program Funds Drawdown	\$1,566.06	\$279,051.70
Program Income Drawdown	\$0.00	\$0.00
Program Income Received	\$0.00	\$0.00
Total Funds Expended	\$0.00	\$277,485.64
Most Impacted and Distressed Expended	\$0.00	\$0.00
Match Contributed	\$0.00	\$0.00

# **Activity Description:**

# **Location Description:**

### **Activity Progress Narrative:**

Still in construction phase. Will complete construction by end of the year.

# **Accomplishments Performance Measures**





No Beneficiaries Performance Measures found.

# **Activity Locations**

No Activity Locations found.

# **Other Funding Sources Budgeted - Detail**

# No Other Match Funding Sources Found

Other Funding Sources No Other Funding Sources Found Total Other Funding Sources



# 72121014-Admin HGAC-GLO#12-511-000-6725

Activitiy Category:	Activity Status:
Administration	Under Way
Project Number:	Project Title:
0001	ADMINISTRATION
Projected Start Date:	Projected End Date:
03/01/2013	12/31/2018
Benefit Type: N/A	Completed Activity Actual End Date:
National Objective:	Responsible Organization:
N/A	Galveston County

Overall	Apr 1 thru Jun 30, 2018	To Date
Total Projected Budget from All Sources	N/A	\$725,643.36
Total Budget	\$0.00	\$725,643.36
Total Obligated	\$0.00	\$725,643.36
Total Funds Drawdown	\$139,657.61	\$354,019.19
Program Funds Drawdown	\$139,657.61	\$354,019.19
Program Income Drawdown	\$0.00	\$0.00
Program Income Received	\$0.00	\$0.00
Total Funds Expended	\$236,921.91	\$354,019.19
Galveston County	\$236,921.91	\$354,019.19
Most Impacted and Distressed Expended	\$0.00	\$0.00
Match Contributed	\$0.00	\$0.00

# **Activity Description:**

Carryout administrative responsibilities related to Galveston County's Multi-family and Single-family rental programs.

# **Location Description:**

Galveston County

#### **Activity Progress Narrative:**

Construcition is stll ongoing, the remaining homes will be completed by the end of the year.

# **Accomplishments Performance Measures**



No Beneficiaries Performance Measures found.

# **Activity Locations**

No Activity Locations found.

# **Other Funding Sources Budgeted - Detail**

### No Other Match Funding Sources Found

Other Funding Sources No Other Funding Sources Found Total Other Funding Sources



# 72121034-Admin LRGVDC-GLO#12-500-000-6699

Activitiy Category:	Activity Status:
Administration	Under Way
Project Number:	Project Title:
0001	ADMINISTRATION
Projected Start Date:	Projected End Date:
08/01/2012	12/31/2018
Benefit Type: N/A	Completed Activity Actual End Date:
National Objective:	Responsible Organization:
N/A	LRGVDC

Overall	Apr 1 thru Jun 30, 2018	To Date
Total Projected Budget from All Sources	N/A	\$370,268.94
Total Budget	\$0.00	\$370,268.94
Total Obligated	\$0.00	\$370,268.94
Total Funds Drawdown	\$1,798.94	\$326,666.97
Program Funds Drawdown	\$1,798.94	\$326,666.97
Program Income Drawdown	\$0.00	\$0.00
Program Income Received	\$0.00	\$0.00
Total Funds Expended	\$3,635.28	\$326,666.97
LRGVDC	\$3,635.28	\$326,666.97
Most Impacted and Distressed Expended	\$0.00	\$0.00
Match Contributed	\$0.00	\$0.00

### **Activity Description:**

# **Location Description:**

### **Activity Progress Narrative:**

Construcition is stll ongoing, the remaining homes will be completed by the end of the year.

# **Accomplishments Performance Measures**





No Beneficiaries Performance Measures found.

# **Activity Locations**

No Activity Locations found.

# **Other Funding Sources Budgeted - Detail**

### No Other Match Funding Sources Found

Other Funding Sources No Other Funding Sources Found Total Other Funding Sources



**Grantee Activity Number: GLO-Admin Activity Title:** GLO **Activity Status: Activitiy Category:** Under Way Administration **Project Number: Project Title:** 0001 ADMINISTRATION **Projected Start Date: Projected End Date:** 09/01/2011 12/31/2018 **Completed Activity Actual End Date: Benefit Type:** N/A National Objective: **Responsible Organization:** N/A **Texas General Land Office** 

Overall	Apr 1 thru Jun 30, 2018	To Date
Total Projected Budget from All Sources	N/A	\$59,638,584.77
Total Budget	\$0.00	\$59,638,584.77
Total Obligated	\$0.00	\$59,203,135.28
Total Funds Drawdown	\$2,038,047.53	\$49,939,512.28
Program Funds Drawdown	\$2,038,047.53	\$49,939,512.28
Program Income Drawdown	\$0.00	\$0.00
Program Income Received	\$0.00	\$0.00
Total Funds Expended	\$4,161,318.64	\$49,939,512.28
Texas General Land Office	\$4,161,318.64	\$49,939,512.28
Most Impacted and Distressed Expended	\$0.00	\$0.00
Match Contributed	\$0.00	\$0.00

### **Activity Description:**

# **Location Description:**

### **Activity Progress Narrative:**

During the reporting period the Texas General Land Office continued the administration of the Ike/Dolly grant.

# **Accomplishments Performance Measures**



No Beneficiaries Performance Measures found.

### **Activity Locations**

No Activity Locations found.

# **Other Funding Sources Budgeted - Detail**

#### No Other Match Funding Sources Found

Other Funding Sources No Other Funding Sources Found

Total Other Funding Sources

Amount

# Project # / Title: 0002 / PLANNING

Grantee Activity Number:	72121008-State Planning-12-258
Activity Title:	HGAC
Activitiy Category:	Activity Status:
Planning	Under Way
Project Number:	Project Title:
0002	PLANNING
Projected Start Date:	Projected End Date:
12/09/2016	12/31/2018
Benefit Type: Area Benefit (Survey)	Completed Activity Actual End Date:
National Objective:	Responsible Organization:
Low/Mod	Texas General Land Office

Overall Total Projected Budget from All Sources	<b>Apr 1 thru Jun 30, 2018</b> N/A	<b>To Date</b> \$370,500.00
Total Budget	\$0.00	\$370,500.00
Total Obligated	\$0.00	\$370,500.00
Total Funds Drawdown	\$37,800.00	\$201,600.00
Program Funds Drawdown	\$37,800.00	\$201,600.00
Program Income Drawdown	\$0.00	\$0.00
Program Income Received	\$0.00	\$0.00
Total Funds Expended	\$126,000.00	\$201,600.00
Texas General Land Office	\$126,000.00	\$201,600.00



Most Impacted and Distressed Expended	\$0.00	\$0.00
Match Contributed	\$0.00	\$0.00

### **Activity Description:**

Contractor shall perform, or cause to be performed at the direction of the GLO, assistance to the GLO, comprehensive administration and planning services necessary to facilitate activities for the disaster relief, recovery, restoration, and economic revitalization in areas affected by Hurricane Ike or Dolly under the CDBG-DR Program.

#### **Location Description:**

Construction shall take place in the City of Galveston

#### **Activity Progress Narrative:**

Construcition is stll ongoing, the remaining homes will be completed by the end of the year.

### **Accomplishments Performance Measures**

	This Report Period	<b>Cumulative Actual Total / Expected</b>
	Total	Total
# of Plans or Planning Products	0	0/1

# **Beneficiaries Performance Measures**

No Beneficiaries Performance Measures found.

### **Activity Locations**

No Activity Locations found.

# **Other Funding Sources Budgeted - Detail**

#### **No Other Match Funding Sources Found**

#### **Other Funding Sources**

No Other Funding Sources Found Total Other Funding Sources Amount



# **PMC**

**Activitiy Category:** Planning **Project Number:** 0002 **Projected Start Date:** 10/01/2009 **Benefit Type:** Area Benefit (Survey)

National Objective: N/A

**Activity Status:** Under Way **Project Title:** PLANNING **Projected End Date:** 12/31/2018 **Completed Activity Actual End Date:** 

**Responsible Organization:** HNTB CORPORATION

Overall	Apr 1 thru Jun 30, 2018	To Date
Total Projected Budget from All Sources	N/A	\$13,018,502.05
Total Budget	\$0.00	\$13,018,502.05
Total Obligated	\$0.00	\$13,018,502.05
Total Funds Drawdown	\$0.00	\$13,018,502.05
Program Funds Drawdown	\$0.00	\$13,018,502.05
Program Income Drawdown	\$0.00	\$0.00
Program Income Received	\$0.00	\$0.00
Total Funds Expended	\$169,413.44	\$13,018,502.05
HNTB CORPORATION	\$169,413.44	\$4,450,963.02
Most Impacted and Distressed Expended	\$0.00	\$0.00
Match Contributed	\$0.00	\$0.00

### **Activity Description:**

Planned Activity Project Management Contract

# **Location Description:**

Planned Activity Austin, TX

### **Activity Progress Narrative:**

HNTB Adjustment from GLO-TDHCA Planning R1 to GLO-HNTB-DRS013000-31

# **Accomplishments Performance Measures**



	Beneficiaries - Area Benefit Survey Method			
	Low	Mod	Total	Low/Mod
# of Persons	0	0	0	0

# **Activity Locations**

No Activity Locations found.

# **Other Funding Sources Budgeted - Detail**

# No Other Match Funding Sources Found

Other Funding Sources No Other Funding Sources Found Total Other Funding Sources





# Activitiy Category:

Planning **Project Number:** 0002 **Projected Start Date:** 09/01/2011

Benefit Type: Area Benefit (Census)

National Objective: N/A

# GLO-Planning GLO Services (Planning)

Activity Status: Under Way Project Title: PLANNING Projected End Date: 12/31/2018 Completed Activity Actual End Date:

**Responsible Organization:** Texas General Land Office

Overall	Apr 1 thru Jun 30, 2018	To Date
Total Projected Budget from All Sources	N/A	\$26,756,336.52
Total Budget	\$0.00	\$26,756,336.52
Total Obligated	\$1,594,189.00	\$22,558,296.04
Total Funds Drawdown	\$851,891.12	\$18,477,711.53
Program Funds Drawdown	\$851,891.12	\$18,477,711.53
Program Income Drawdown	\$0.00	\$0.00
Program Income Received	\$0.00	\$0.00
Total Funds Expended	\$1,853,994.72	\$18,477,711.53
Texas General Land Office	\$1,853,994.72	\$18,477,711.53
Most Impacted and Distressed Expended	\$0.00	\$0.00
Match Contributed	\$0.00	\$0.00

# **Activity Description:**

Planned Activity Round 1 and Round 2

### **Location Description:**

**Planned Activity** 

### **Activity Progress Narrative:**

During the reporting period the GLO continued planning services.

	This Report Period	Cumulative Actual Total / Expected
	Total	Total
# of Plans or Planning Products	0	0/0



No Beneficiaries Performance Measures found.

# **Activity Locations**

No Activity Locations found.

# **Other Funding Sources Budgeted - Detail**

# No Other Match Funding Sources Found

#### **Other Funding Sources**

No Other Funding Sources Found Total Other Funding Sources



# GLO-TDHCA Planning R1 TDHCA Planning (R1)

Apr 1 thru Jun 30, 2018

Activitiy Category:	Activity Status:
Planning	Completed
Project Number:	Project Title:
0002	PLANNING
Projected Start Date:	Projected End Date:
03/31/2011	03/31/2013
Benefit Type: Area Benefit (Census)	Completed Activity Actual End Date:
National Objective:	Responsible Organization:
N/A	Texas Department of Housing and Community Affairs

Program Income Account: GetUnder1000Limit\_7.17.2012

#### **Overall**

• • • • • • • • • • • • • • • • • • • •		
Total Projected Budget from All Sources	N/A	\$203,453.59
Total Budget	\$0.00	\$203,453.59
Total Obligated	\$0.00	\$203,453.59
Total Funds Drawdown	\$0.00	\$203,453.59
Program Funds Drawdown	\$0.00	\$203,453.59
Program Income Drawdown	\$0.00	\$0.00
Program Income Received	\$0.00	\$0.00
Total Funds Expended	(\$175,513.44)	\$203,453.59
Texas Department of Housing and Community Affairs	(\$175,513.44)	\$203,453.59
Most Impacted and Distressed Expended	\$0.00	\$0.00
Match Contributed	\$0.00	\$0.00

# **Activity Description:**

Professional engineering services to assist the GLO in fulfilling statutory duties under Chapter 418 of the Gov't Code re: natural disasters along the Texas coast. Pre- and post-disaster hazard mitigation, and cleanup of debris, reconstruction of housing assessment.

# **Location Description:**

**Activity Progress Narrative:** 

# **Accomplishments Performance Measures**

**No Accomplishments Performance Measures** 

**To Date** 



No Beneficiaries Performance Measures found.

### **Activity Locations**

No Activity Locations found.

# **Other Funding Sources Budgeted - Detail**

#### No Other Match Funding Sources Found

Other Funding Sources No Other Funding Sources Found Total Other Funding Sources Amount

# Project # / Title: 0003 / NON-HOUSING

# Grantee Activity Number:DRS010002-5-Activity Title:SETRPC-GLO#10-5004-000-4978

Construction/reconstruction of water/sewer lines or systems

Project Number: 0003 Projected Start Date: 09/01/2009

**Activitiy Category:** 

Benefit Type: Area Benefit (Census)

National Objective: Urgent Need

# Activity Status: Under Way Project Title: NON-HOUSING Projected End Date: 12/31/2018 Completed Activity Actual End Date:

**Responsible Organization:** Hardin County

Overall	Apr 1 thru Jun 30, 2018	To Date
Total Projected Budget from All Sources	N/A	\$4,663,212.58
Total Budget	\$0.00	\$4,663,212.58
Total Obligated	(\$33,845.15)	\$4,663,212.58
Total Funds Drawdown	\$0.00	\$803,182.33
Program Funds Drawdown	\$0.00	\$803,182.33
Program Income Drawdown	\$0.00	\$0.00
Program Income Received	\$0.00	\$0.00
Total Funds Expended	\$369.31	\$803,182.33
Hardin County	\$369.31	\$803,182.33



Most Impacted and Distressed Expended	\$0.00	\$0.00
Match Contributed	\$0.00	\$0.00

#### **Activity Description:**

Contractor shall construct a detention pond with a total capacity of approximately one hundred eighty thousand cubic yards to two hundred twenty thousand cubic yards (180,000 c.y. - 220,000 c.y.), construct two outfall structures, and perform site work associated with construction. The project is approximately 44 acres in size and is located approximately two thousand linear feet (2,000 l.f.) south of Old Beaumont Road on the west side of Attaway Drive. Improvements will address a failure to function caused by Hurricane Ike.

#### **Location Description:**

Construction shall take place approximately two thousand linear feet (2,000 l.f.) south of Old Beaumont Road on the west side of Attaway Drive.

#### **Activity Progress Narrative:**

Salary Allocations

### **Accomplishments Performance Measures**

	This Report Period	Cumulative Actual Total / Expected
	Total	Total
# of public facilities	0	0/1

# **Beneficiaries Performance Measures**

	Beneficiaries - Area Benefit Census Method			
	Low	Mod	Total	Low/Mod
# of Persons	0	794	1667	47.63
LMI%:				

### **Activity Locations**

No Activity Locations found.

# **Other Funding Sources Budgeted - Detail**

#### No Other Match Funding Sources Found

**Other Funding Sources** 

No Other Funding Sources Found Total Other Funding Sources



Grantee Activity Number: Activity Title:

# DRS010020-4-GCRPC-GLO#10-5019-000-4993

Activitiy Category:	Activity Status:
Construction/reconstruction of streets	Under Way
Project Number:	Project Title:
0003	NON-HOUSING
Projected Start Date:	Projected End Date:
11/01/2009	12/31/2018
Benefit Type: Area Benefit (Census)	Completed Activity Actual End Date:
National Objective:	Responsible Organization:
Low/Mod	Calhoun County
Program Income Account:	

**Overall** Apr 1 thru Jun 30, 2018 **To Date** \$282,262.13 **Total Projected Budget from All Sources** N/A **Total Budget** \$0.00 \$282,262.13 **Total Obligated** \$0.00 \$282,262.13 **Total Funds Drawdown** \$0.00 \$276,223.50 \$0.00 **Program Funds Drawdown** \$276,223.50 **Program Income Drawdown** \$0.00 \$0.00 **Program Income Received** \$0.00 \$0.00 **Total Funds Expended** \$202.89 \$276,223.50 Calhoun County \$202.89 \$276,223.50 \$0.00 \$0.00 Most Impacted and Distressed Expended Match Contributed \$0.00 \$0.00

### **Activity Description:**

Getunder1000limit\_7.17.2012

Contractor shall elevate the roadway by installing approximately three thousand eight hundred cubic yards (3,800 c.y.) of roadway embankment, approximately one thousand nine hundred linear feet (1,900 l.f.) of road base, and associated drainage pipes and flumes. Construction shall take place from Old Town Lake (Crabbing Bridge) to approximately 0.34 miles southeast in order to alleviate associated street drainage failures caused by Hurricane Ike.

#### **Location Description:**

Construction shall take place from Old Town Lake (Crabbing Bridge) to approximately 0.5 miles southeast in Calhoun County, Texas.

#### **Activity Progress Narrative:**

Salary Allocations

	This Report Period	Cumulative Actual Total / Expected
	Total	Total
# of Linear feet of Public	0	0/2500



	Beneficiaries -	Beneficiaries - Area Benefit Census Method		
	Low	Mod	Total	Low/Mod
# of Persons	0	17	27	62.96
LMI%:				62.96

# **Activity Locations**

No Activity Locations found.

# **Other Funding Sources Budgeted - Detail**

# No Other Match Funding Sources Found

#### **Other Funding Sources**

No Other Funding Sources Found Total Other Funding Sources



Grantee Activity Number: **Activity Title:** 

# DRS010024-5-HGAC-GLO#10-5045-000-5021

Activitiy Category:	Activity Status:
Construction/reconstruction of streets	Under Way
Project Number:	Project Title:
0003	NON-HOUSING
Projected Start Date:	Projected End Date:
04/01/2010	12/31/2018
<b>Benefit Type:</b> Area Benefit (Census)	Completed Activity Actual End Date:
National Objective:	Responsible Organization:
Urgent Need	Chambers County

**Program Income Account:** Getunder1000limit\_7.17.2012

#### Overall

Overall	Apr 1 thru Jun 30, 2018	To Date
Total Projected Budget from All Sources	N/A	\$10,342,307.90
Total Budget	\$0.00	\$10,342,307.90
Total Obligated	\$0.00	\$10,342,307.90
Total Funds Drawdown	\$0.00	\$6,891,248.03
Program Funds Drawdown	\$0.00	\$6,891,248.03
Program Income Drawdown	\$0.00	\$0.00
Program Income Received	\$0.00	\$0.00
Total Funds Expended	\$57,606.95	\$6,891,248.03
Chambers County	\$57,606.95	\$6,891,248.03
Most Impacted and Distressed Expended	\$0.00	\$0.00
Match Contributed	\$0.00	\$0.00

# **Activity Description:**

Contractor shall perform drainage improvements on approx. (8,460 l.f.) including clearing and grubbing and excavation as needed. Remove and replace two (2) road crossing culverts at the locations of Hayes Road and Campbell Road. Construction shall take place in the Mayhaw Ditch located in the Winnie Stowell area of Chambers Co. Contractor shall perform drainage improvements on approx. (3,850 l.f.) including clearing and grubbing and excavation as needed. Construction shall take place in Cotton Bayou from FM 565 to Cotton Lake SW of Cove, TX. Contractor shall perform drainage improvements on approx. (8,000 l.f.) including clearing and grubbing and excavation as needed. Construction shall take place in Cotton Bayou from IH-10 to FM 565 W of Cove, TX. Contractor shall perform drainage improvements on approx. (3,040 l.f.) including clearing and grubbing and excavation as needed. Construction shall take place in Hackberry Gully from FM 3180 to FM 565 W of Cove, TX. Contractor shall perform drainage improvements on approx. (5,220 l.f.) including clearing and grubbing and excavation as needed. Construction shall take place in Hackberry Gully from FM 565 to Cotton Bayou W of Cove, TX. Contractor shall perform drainage improvements on approx. (8,760 l.f.) including clearing and grubbing and excavation as needed. Construction shall take place in Hackberry Gully from IH-10 to FM 3180 W of Cove, TX. Contractor shall perform drainage improvements on approx. (5,740 l.f.) including clearing and grubbing and excavation as needed. Construction shall take place in Point Barrow Gully from McCollum Park Rd. to Trinity Bay in Beach City, TX. Contractor shall perform drainage improvements on approx. (2,245 l.f.) including clearing and grubbing and excavation as needed. Construction shall take place in Spring Branch Gully from Gou Hole Rd. to Cotton Lake S of Cove, TX. Contractor shall purchase and install approx. (250 I.f.) of thirty-six inch (36 in.) diameter pipe culvert. Construction shall take place in the Bayridge Subdivision in Beach City, TX. Contractor shall perform drainage improvements on approx. (8,140 l.f.) including clearing and grubbing and excavation as needed. In addition, Contractor shall remove and replace two (2) road cross culverts at the following locations: Airport Runway



and Skyline Dr. Construction shall take place in Cognata Ditch in Beach City, TX. Contractor shall perform approx. (8 ac.) of vegetation clearing, and (38,491 s.y.) site stabilization. The project shall also remove (240 l.f.) of existing culvert at the crossing at FM 3180 and install (160 l.f.) of dual (5 ft. x 7 ft.) RCB culverts including related road repairs. Construction shall take place in McAdams Ditch in Chambers Co., southwest of Cove, TX. Contractor shall perform approx. (10 ac.) of vegetation clearing, (1,388 c.y.) of ditch excavation and (59,627 s.y.) of site stabilization. The project will also install one (1) culvert crossing across West Bay Exit Road. Construction shall take place in Saw Pit Gully in Baytown, TX. Contractor shall perform approx. (231 c.y.) of ditch excavation and (653 s.y.) of site stabilization. The project shall also include the removal and installation of one (1) culvert crossing including related road repairs. Construction shall take place in City of Cove Tributary in Cove, TX. Contractor shall perform road and drainage improvements on approx. (34,145 l.f.) of road base repairs and incidental ditch improvements. Construction shall take place in an area known as the Ranches of Turtle Bayou but will impact an area in Chambers Co. N of IH 10. Contractor shall perform approx. (1,700 l.f.) of grade control improvements and slope stabilization and will also include a culvert buffer to reduce storm water velocity that is causing extensive erosion. Construction shall take place in an area in Mont Belvieu along Old River Dr. Improvements will address direct damage caused by Hurricane Ike.

#### **Location Description:**

Construction shall take place at various locations throughout Chambers County, Texas

#### **Activity Progress Narrative:**

During the reporting period, procurement was completed with NTP 6/25/18

## **Accomplishments Performance Measures**

	This Report Period	Cumulative Actual Total / Expected
	Total	Total
# of Linear feet of Public	0	35985/100896

# **Beneficiaries Performance Measures**

	Beneficiaries - Area Benefit Census Method			l
	Low	Mod	Total	Low/Mod
# of Persons	0	9022	22548	40.01
LMI%:				40.01

### **Activity Locations**

No Activity Locations found.

# **Other Funding Sources Budgeted - Detail**

#### No Other Match Funding Sources Found

**Other Funding Sources** 

No Other Funding Sources Found Total Other Funding Sources



Grantee Activity Number: Activity Title:

Activitiy Category:	Activity Status:
Construction/reconstruction of water/sewer lines or systems	Completed
Project Number:	Project Title:
0003	NON-HOUSING
Projected Start Date:	Projected End Date:
02/01/2010	12/31/2013
Benefit Type: Area Benefit (Survey)	Completed Activity Actual End
National Objective:	Responsible Organization:
Low/Mod	Donna

Overall	Apr 1 thru Jun 30, 2018	To Date
Total Projected Budget from All Sources	N/A	\$9,220.15
Total Budget	\$0.00	\$9,220.15
Total Obligated	\$0.00	\$9,220.15
Total Funds Drawdown	\$0.00	\$9,220.15
Program Funds Drawdown	\$0.00	\$9,220.15
Program Income Drawdown	\$0.00	\$0.00
Program Income Received	\$0.00	\$0.00
Total Funds Expended	\$0.00	\$9,220.15
		•
Most Impacted and Distressed Expended	\$0.00	\$0.00
Match Contributed	\$0.00	\$0.00

#### **Activity Description:**

Activity amended out of grantee contract. Due to budget constraints the City of Donna had to remove the sewer project from the scope. The flood and drainage project bids were over the budget, so funds were moved from the sewer project to make-up for budget shortfall. Contractor was to purchase and install one (I) one hundred fi fty kilowatt (150 kW) permanently-affixed, dieselfueled

generator with automatic trans fer switch. one (I) two thousand gallon {2,000 gal} fuel tank. and associated appurtenances, and to construct a pad for generator mounting and perform site work associated with construction. Installation of the backup generator was to ensure continuous operation of the lift station and uninterrupted sewage treatment.

#### **Location Description:**

Activity amended out of grantee contract. Construction was to takeplaceat the sanitary sewer Lift Station located onCanal Streetat SouthAvenue.

#### **Activity Progress Narrative:**

Date:



# **Accomplishments Performance Measures**

	This Report Period	<b>Cumulative Actual Total / Expected</b>
	Total	Total
# of public facilities	0	0/1

**Beneficiaries Performance Measures** 

	Beneficiaries - Area Benefit Survey Method			
	Low	Mod	Total	Low/Mod
# of Persons	0	9352	14768	63.33

# **Activity Locations**

No Activity Locations found.

# **Other Funding Sources Budgeted - Detail**

# No Other Match Funding Sources Found

#### **Other Funding Sources**

No Other Funding Sources Found Total Other Funding Sources





# DRS010048-10-Fire Station 1-2 HGAC-GLO#10-5048-000-5024

Activitiy Category:	Activity Status:
Acquisition, construction, reconstruction of public facilities	Completed
Project Number:	Project Title:
0003	NON-HOUSING
Projected Start Date:	Projected End Date:
03/01/2010	12/31/2018
Benefit Type: Area Benefit (Census)	Completed Activity Actual End Date:
National Objective:	Responsible Organization:
Urgent Need	Friendswood

Overall	Apr 1 thru Jun 30, 2018	To Date
Total Projected Budget from All Sources	N/A	\$172,536.85
Total Budget	\$0.00	\$172,536.85
Total Obligated	\$0.00	\$172,536.85
Total Funds Drawdown	\$0.00	\$172,536.85
Program Funds Drawdown	\$0.00	\$172,536.85
Program Income Drawdown	\$0.00	\$0.00
Program Income Received	\$0.00	\$0.00
Total Funds Expended	\$88.34	\$172,536.85
Friendswood	\$88.34	\$172,536.85
Most Impacted and Distressed Expended	\$0.00	\$0.00
Match Contributed	\$0.00	\$0.00

### **Activity Description:**

Contractor shall purchase and install a 35 kW natural gas generator with manual transfer switch at Fire Station No. 1 located at 1001 South Friendswood Drive (Latitude: 29.5217\Longitude: -95.1927). Contractor shall purchase and install a 35 kW natural gas generator with manual transfer switch at Fire Station No. 2 located at 2605 West Parkwood (Latitude: 29.4771\Longitude: -95.2193). Improvements will address a failure to function caused by Hurricane Ike.

### **Location Description:**

Construction shall take place at Fire Station No. 1 located at 1001 South Friendswood Drive (Latitude: 29.5217\Longitude: -95.1927) and at Fire Station No. 2 located at 2605 West Parkwood (Latitude: 29.4771\Longitude: -95.2193).

# **Activity Progress Narrative:**

### **Accomplishments Performance Measures**

This Report Period Total Cumulative Actual Total / Expected Total



	Beneficiarie	Beneficiaries - Area Benefit Census Method		
	Low	Mod	Total	Low/Mod
# of Persons	0	5097	29037	17.55
LMI%:				

# **Activity Locations**

No Activity Locations found.

# **Other Funding Sources Budgeted - Detail**

# No Other Match Funding Sources Found

#### **Other Funding Sources**

No Other Funding Sources Found Total Other Funding Sources





# DRS010048-10-Fire Station 3 HGAC-GLO#10-5048-000-5024

Activitiy Category:	Activity Status:
Acquisition, construction, reconstruction of public facilities	Completed
Project Number:	Project Title:
0003	NON-HOUSING
Projected Start Date:	Projected End Date:
03/01/2010	12/31/2018
Benefit Type: Area Benefit (Census)	Completed Activity Actual End Date:
National Objective:	Responsible Organization:
Urgent Need	Friendswood

Overall	Apr 1 thru Jun 30, 2018	To Date
Total Projected Budget from All Sources	N/A	\$368,425.32
Total Budget	\$0.00	\$368,425.32
Total Obligated	\$0.00	\$368,425.32
Total Funds Drawdown	\$0.00	\$368,425.32
Program Funds Drawdown	\$0.00	\$368,425.32
Program Income Drawdown	\$0.00	\$0.00
Program Income Received	\$0.00	\$0.00
Total Funds Expended	\$88.35	\$368,425.32
Friendswood	\$88.35	\$368,425.32
Most Impacted and Distressed Expended	\$0.00	\$0.00
Match Contributed	\$0.00	\$0.00

### **Activity Description:**

Contractor shall purchase and install one (1) thirty-five kilowatt (35 kW) permanently-affixed, natural gas-fueled generator with automatic transfer switch and associated appurtenances. Contractor shall construct a concrete pad for generator mounting, raised two feet (2 ft) above the 100-year flood elevation, and perform site work associated with construction. Contractor shall remove and replace the HVAC system, roof, interior walls, flooring, and perform hurricane rated hardening of roof, windows and doors. Contractor shall rehabilitate the restroom and parking lot to conform to the standards of the Americans with Disabilities Act (ADA). Contractor shall conduct lead-based pain and asbestos testing associated with the rehabilitation. Construction shall take place at Fire Station No. 3 located at 4302 Laura Leigh. The City has elected to extend the existing equipment bay with roofing, foundation and exterior walls to be paid with City funds. The City will fund the portion of the roof that extends over the new extension of the bay. GLO will fund the roof portion that is over the existing building. Both the City funded portion and the GLO funded portion will be bid together in one bid package for Fire Station #3. Improvements are to address damage caused by Hurricane Ike.

# **Location Description:**

Construction shall take place at Fire Station No. 3 located at 4302 Laura Leigh.

# Activity Progress Narrative:

# **Accomplishments Performance Measures**

	This Report Period	Cumulative Actual Total / Expected
	Total	Total
# of public facilities	0	1/1

# **Beneficiaries Performance Measures**

	Beneficiaries - A	Area Benefit Ce	nsus Method	
	Low	Mod	Total	Low/Mod
# of Persons	0	5097	29037	17.55
LMI%:				

# **Activity Locations**

No Activity Locations found.

# **Other Funding Sources Budgeted - Detail**

# No Other Match Funding Sources Found

#### **Other Funding Sources**

No Other Funding Sources Found Total Other Funding Sources



Grantee Activity Number: Activity Title:

# DRS010048-1a-HGAC-GLO#10-5048-000-5024

Activitiy Category:	Activity St
Construction/reconstruction of water/sewer lines or systems	Completed
Project Number:	Project Tit
0003	NON-HOUS
Projected Start Date:	Projected
01/01/2010	12/31/2018
Benefit Type: Area Benefit (Census)	Completed
National Objective:	Responsit
Urgent Need	Friendswood

Activity Status: Completed Project Title: NON-HOUSING Projected End Date: 12/31/2018 Completed Activity Actual End Date:

Responsible Organization: Friendswood

Overall	Apr 1 thru Jun 30, 2018	To Date
Total Projected Budget from All Sources	N/A	\$605,944.69
Total Budget	\$0.00	\$605,944.69
Total Obligated	\$0.00	\$605,944.69
Total Funds Drawdown	\$0.00	\$605,944.69
Program Funds Drawdown	\$0.00	\$605,944.69
Program Income Drawdown	\$0.00	\$0.00
Program Income Received	\$0.00	\$0.00
Total Funds Expended	\$88.35	\$605,944.69
Friendswood	\$88.35	\$605,944.69
Most Impacted and Distressed Expended	\$0.00	\$0.00
Match Contributed	\$0.00	\$0.00

### **Activity Description:**

Contractor shall address the failure of the power supply to Surface Water Station #1 during Hurricane Ike by purchasing and installing a permanently affixed 450 kW natural gas generator. Contractor shall address the failure of the power supply to Water Well #2 by purchasing and installing a permanently affixed 250 kW natural gas generator.

### **Location Description:**

Surface Water Station #1 and Water Well #2 - City of Friendswood

### **Activity Progress Narrative:**

	This Report Period	Cumulative Actual Total / Expected
	Total	Total
# of public facilities	0	4/8



	Beneficiaries -	<b>Beneficiaries - Area Benefit Census Method</b>			
	Low	Mod	Total	Low/Mod	
# of Persons	0	5097	29037	17.55	
LMI%:				17.55	

# **Activity Locations**

No Activity Locations found.

# **Other Funding Sources Budgeted - Detail**

# No Other Match Funding Sources Found

#### **Other Funding Sources**

No Other Funding Sources Found Total Other Funding Sources



Grantee Activity Number: Activity Title:

# DRS010048-1b-HGAC-GLO#10-5048-000-5024

Activitiy Category:	Activity Status:
Construction/reconstruction of water/sewer lines or systems	Completed
Project Number:	Project Title:
0003	NON-HOUSING
Projected Start Date:	Projected End Date:
01/01/2010	12/31/2018
Benefit Type: Area Benefit (Census)	Completed Activity Actual End Date:
National Objective:	Responsible Organization:
Urgent Need	Friendswood

Overall	Apr 1 thru Jun 30, 2018	To Date
Total Projected Budget from All Sources	N/A	\$1,568,732.56
Total Budget	\$0.00	\$1,568,732.56
Total Obligated	\$0.00	\$1,568,732.56
Total Funds Drawdown	\$0.00	\$1,568,732.56
Program Funds Drawdown	\$0.00	\$1,568,732.56
Program Income Drawdown	\$0.00	\$0.00
Program Income Received	\$0.00	\$0.00
Total Funds Expended	\$88.35	\$1,568,732.56
Friendswood	\$88.35	\$1,568,732.56
Most Impacted and Distressed Expended	\$0.00	\$0.00
Match Contributed	\$0.00	\$0.00

# **Activity Description:**

Contractor shall address the failure of 33 lift stations to function due to power outages caused by Hurricane Ike by purchasing and installing a permanently affixed generator at each lift station. Generators will be located at Lift Stations 1, 3, 4, 5, 6, 7, 8, 9, 10, 11, 12, 13, 14, 15, 16, 17, 18, 19, 20, 21, 22, 24, 25, 26, 27, 28, 29, 30, 31, 32, 33, 34 and 35 throughout the city.

### **Location Description:**

City of Friendswood - 33 lift stations throughout the city: Lift Stations #1;3-22;24-35.

### **Activity Progress Narrative:**

	This Report Period	<b>Cumulative Actual Total / Expected</b>
	Total	Total
# of public facilities	0	29/29



	Beneficiaries - Area Benefit Census Method			
	Low	Mod	Total	Low/Mod
# of Persons	0	5097	29037	17.55
LMI%:				17.55

# **Activity Locations**

No Activity Locations found.

# **Other Funding Sources Budgeted - Detail**

# No Other Match Funding Sources Found

#### **Other Funding Sources**

No Other Funding Sources Found Total Other Funding Sources



# DRS010051-10-Fire Pump Truck HGAC-GLO#10-5051-000-5027

Activitiy Category:	Activity Status:
Acquisition, construction, reconstruction of public facilities	Under Way
Project Number:	Project Title:
0003	NON-HOUSING
Projected Start Date:	Projected End Date:
03/01/2010	12/31/2018
Benefit Type: Area Benefit (Census)	Completed Activity Actual End Date:
National Objective:	Responsible Organization:
Low/Mod	Galveston

**Program Income Account:** Getunder1000limit\_7.10.2012

### **Overall**

Overall	Apr 1 thru Jun 30, 2018	To Date
Total Projected Budget from All Sources	N/A	\$532,905.18
Total Budget	\$0.00	\$532,905.18
Total Obligated	\$0.00	\$532,905.18
Total Funds Drawdown	\$0.00	\$532,755.18
Program Funds Drawdown	\$0.00	\$532,755.18
Program Income Drawdown	\$0.00	\$0.00
Program Income Received	\$0.00	\$0.00
Total Funds Expended	\$137.42	\$532,755.18
Galveston	\$137.42	\$532,755.18
Most Impacted and Distressed Expended	\$0.00	\$0.00
Match Contributed	\$0.00	\$0.00

# **Activity Description:**

Contractor shall purchase one fire pumper truck to operate from the Fire Station located at 2115 Terminal Drive. Improvement will address damage caused by Hurricane Ike. GLO#10-5051-000-5027.

# **Location Description:**

Construction shall take place around City of Galveston - Texas

# **Activity Progress Narrative:**

Salary Allocations

	This Report Period	Cumulative Actual Total / Expected
	Total	Total
# of public facilities	0	1/1



	Beneficiarie	Beneficiaries - Area Benefit Census Method		
	Low	Mod	Total	Low/Mod
# of Persons	0	32644	54807	59.56
LMI%:				59.6

# **Activity Locations**

No Activity Locations found.

# **Other Funding Sources Budgeted - Detail**

# No Other Match Funding Sources Found

#### **Other Funding Sources**

No Other Funding Sources Found Total Other Funding Sources



# DRS010051-10-Fire Station #4 HGAC-GLO#10-5051-000-5027

Activitiy Category:	Activity Status:
Acquisition, construction, reconstruction of public facilities	Under Way
Project Number:	Project Title:
0003	NON-HOUSING
Projected Start Date:	Projected End Date:
03/01/2010	12/31/2018
<b>Benefit Type:</b> Area Benefit (Census)	Completed Activity Actual End Date:
National Objective:	Responsible Organization:
Urgent Need	Galveston

**Program Income Account:** Getunder1000limit\_7.10.2012

### Overall

Overall	Apr 1 thru Jun 30, 2018	To Date
Total Projected Budget from All Sources	N/A	\$2,123,765.65
Total Budget	\$0.00	\$2,123,765.65
Total Obligated	\$0.00	\$2,123,765.65
Total Funds Drawdown	\$0.00	\$2,085,015.65
Program Funds Drawdown	\$0.00	\$2,085,015.65
Program Income Drawdown	\$0.00	\$0.00
Program Income Received	\$0.00	\$0.00
Total Funds Expended	(\$2,374,481.53)	\$2,085,015.65
Galveston	(\$2,374,481.53)	\$2,085,015.65
Most Impacted and Distressed Expended	\$0.00	\$0.00
Match Contributed	\$0.00	\$0.00

### **Activity Description:**

Contractor shall construct an approximately 2,000 square foot fire station elevated to the 500 year flood elevation in order to address the direct damage and failure to function caused by Hurricane Ike of the previous fire station. The new facility will be located at 8700 Cessna Drive. GLO#10-5051-000-5027.

# **Location Description:**

Construction shall take place in the City of Galveston - Texas area

# **Activity Progress Narrative:**

Galveston Refund due to an inelgible project, 137.43 - Salary Allocations

	This Report Period	Cumulative Actual Total / Expected
	Total	Total
# of public facilities	0	1/1



	Beneficiarie	Beneficiaries - Area Benefit Census Method		
	Low	Mod	Total	Low/Mod
# of Persons	0	5436	11823	45.98
LMI%:				46

# **Activity Locations**

No Activity Locations found.

# **Other Funding Sources Budgeted - Detail**

# No Other Match Funding Sources Found

#### **Other Funding Sources**

No Other Funding Sources Found Total Other Funding Sources



# DRS010051-1a-30th-59th St HGAC-GLO#10-5051-000-5027

# Activitiy Category:

Construction/reconstruction of water/sewer lines or systems

Project Number:

0003

**Projected Start Date:** 

03/01/2010

Benefit Type: Area Benefit (Census)

# National Objective:

Low/Mod

Activity Status: Under Way Project Title: NON-HOUSING Projected End Date: 12/31/2018 Completed Activity Actual End Date:

**Responsible Organization:** Galveston

Overall	Apr 1 thru Jun 30, 2018	To Date
Total Projected Budget from All Sources	N/A	\$1,496,958.74
Total Budget	\$0.00	\$1,496,958.74
Total Obligated	\$0.00	\$1,496,958.74
Total Funds Drawdown	\$0.00	\$1,496,458.74
Program Funds Drawdown	\$0.00	\$1,496,458.74
Program Income Drawdown	\$0.00	\$0.00
Program Income Received	\$0.00	\$0.00
Total Funds Expended	\$137.43	\$1,496,458.74
Galveston	\$137.43	\$1,496,458.74
Most Impacted and Distressed Expended	\$0.00	\$0.00
Match Contributed	\$0.00	\$0.00

# **Activity Description:**


Contractor shall purchase and install approximately twelve thousand nine hundred twenty linear feet (12,920 l.f.) of twenty-four inch (24 in.) diameter water distribution main and related appurtenances. Construction shall take place between 30thStreet and 59thStreet along the route of Church Street to 41stStreet, then along Post Office Street. Additionally, the line will include an extension along 51stStreet between Post Office Street and Port Industrial Road necessary to connect the line to the existing distribution system. Installation of the water distribution main between the 30thStreet Pump Station to the existing 59thStreet Pump Station to the continuous operation of the water plant and uninterrupted water service. Improvements willaddress a failure to function caused by Hurricane Ike.

# **Location Description:**

Construction shall take place between 30thStreet and 59thStreet along the route of Church Street to 41st Street, then along Post Office Street, and an extension along 51st Street between Post Office Street and Port Industrial Road necesary to connect the line to the existing distribution system.

### **Activity Progress Narrative:**

Salary Allocations





# **Accomplishments Performance Measures**

	This Report Period	Cumulative Actual Total / Expected
	Total	Total
# of Linear feet of Public	0	10437/12920

# **Beneficiaries Performance Measures**

	Beneficiaries - Area Benefit Census Method			
	Low Mod Total Low/M			Low/Mod
# of Persons	0	32287	53895	59.91

LMI%:

# **Activity Locations**

No Activity Locations found.

# **Other Funding Sources Budgeted - Detail**

# No Other Match Funding Sources Found

**Other Funding Sources** 

No Other Funding Sources Found Total Other Funding Sources





# DRS010051-1a-Pelican, Airport HGAC-GLO#10-5051-000-5027

### Activitiy Category:

Construction/reconstruction of water/sewer lines or systems

Project Number:

0003

**Projected Start Date:** 

03/01/2010

Benefit Type: Area Benefit (Census)

# National Objective:

Low/Mod

# Activity Status: Under Way Project Title: NON-HOUSING Projected End Date: 12/31/2018 Completed Activity Actual End Date:

**Responsible Organization:** Galveston

Overall	Apr 1 thru Jun 30, 2018	To Date
Total Projected Budget from All Sources	N/A	\$6,412,256.74
Total Budget	\$0.00	\$6,412,256.74
Total Obligated	\$0.00	\$6,412,256.74
Total Funds Drawdown	\$0.00	\$6,411,256.74
Program Funds Drawdown	\$0.00	\$6,411,256.74
Program Income Drawdown	\$0.00	\$0.00
Program Income Received	\$0.00	\$0.00
Total Funds Expended	\$137.43	\$6,411,256.74
Galveston	\$137.43	\$6,411,256.74
Most Impacted and Distressed Expended	\$0.00	\$0.00
Match Contributed	\$0.00	\$0.00

# Activity Description:

Grantee shall purchase and install approximately thirteen thousand eight hundred linear feet (13,800 l.f.) of twenty-inch (20 in.) diameter water line and related appurtenances. Construction shall take place along Seawolf Parkway and under Galveston Bay and along Holiday Drive from Bradner Street to the University of Texas Medical Branch Hospital (UTMB). Installation of the water distribution main between Pelican Island and UTMB will ensure the continuous operation and uninterrupted water service and fire protection. Contractor shall purchase and install one (1) one megawatt (1 MW) permanently-affixed, diesel-fueled generator with automatic transfer switch and associated appurtenances. Construction shall take place at the Airport Water Pump Station located near 7618 Mustang Drive. Installation of the backup generator will ensure continuous operation of the water pump station and uninterrupted water service. Improvements will address a failure to function caused by Hurricane Ike.

# **Location Description:**

Construction shall take place along Seawolf Parkway and under Galveston Bay and along Holiday Drive from Bradner Street to the University of Texas Medical Branch Hospital (UTMB) for the water distribution main. Construction for theg generator will take place at the Airport Water Pump Station located near 7618 Mustang Drive. (2000 Census: Tract: 723800; Block Group: 2; Tract: 723900; Block Group: 4)

# **Activity Progress Narrative:**

Salary Allocations



# **Accomplishments Performance Measures**

	This Report Period	<b>Cumulative Actual Total / Expected</b>
	Total	Total
# of public facilities	0	1/1
# of Linear feet of Public	0	10184/13800

### **Beneficiaries Performance Measures**

	Beneficiarie	<b>Beneficiaries - Area Benefit Census Method</b>		d
	Low	Mod	Total	Low/Mod
# of Persons	0	32644	54807	59.56
LMI%:				

# **Activity Locations**

No Activity Locations found.

# **Other Funding Sources Budgeted - Detail**

# No Other Match Funding Sources Found

#### **Other Funding Sources**

No Other Funding Sources Found Total Other Funding Sources



# DRS010051-1b-LS #1 HGAC-GLO#10-5051-000-5027

Activitiy Category:	Activity Status:
Construction/reconstruction of water/sewer lines or systems	Under Way
Project Number:	Project Title:
0003	NON-HOUSING
Projected Start Date:	Projected End Date:
03/01/2010	12/31/2018
<b>Benefit Type:</b> Area Benefit (Survey)	Completed Activity Actual End Date:
National Objective:	Responsible Organization:
Low/Mod	Galveston
Program Income Account:	

Apr 1 thru Jun 30, 2018 **To Date Overall** \$2,237,264.77 **Total Projected Budget from All Sources** N/A **Total Budget** \$0.00 \$2,237,264.77 **Total Obligated** \$0.00 \$2,237,264.77 **Total Funds Drawdown** \$0.00 \$2,236,764.77 \$2,236,764.77 \$0.00 **Program Funds Drawdown Program Income Drawdown** \$0.00 \$0.00 **Program Income Received** \$0.00 \$0.00 **Total Funds Expended** (\$235,734.43) \$2,236,764.77 Galveston (\$235,734.43) \$2,236,764.77 \$0.00 Most Impacted and Distressed Expended \$0.00 Match Contributed \$0.00 \$0.00

### **Activity Description:**

Getunder1000limit\_7.10.2012

Contractor shall construct a new lift station of 10,500 gpm firm capacity compliant with 500 year flood plain to address a failure to function caused by Hurricane Ike. GLO#10-5051-000-5027

# **Location Description:**

Construction shall take place in the City of Galveston Texas Sewer Lift Station #1

### **Activity Progress Narrative:**

Galveston Refund due to an inelgible project, 137.43 - Salary Allocations

	This Report Period	Cumulative Actual Total / Expected
	Total	Total
# of public facilities	0	1/1





	Beneficiaries - Area Benefit Survey Method			
	Low	Mod	Total	Low/Mod
# of Persons	0	14782	22307	66.27
Activity Locations				
No Activity Locations found.				
No Activity Locations found.				

# **Other Funding Sources Budgeted - Detail**

# No Other Match Funding Sources Found

### **Other Funding Sources**

No Other Funding Sources Found Total Other Funding Sources



# DRS010051-1b-Main WWTP HGAC-GLO#10-5051-000-5027

#### Activitiy Category:

Construction/reconstruction of water/sewer lines or systems

**Project Number:** 

0003

**Projected Start Date:** 

03/01/2010

**Benefit Type:** Area Benefit (Survey)

#### National Objective: Low/Mod

**Program Income Account:** Getunder1000limit\_7.10.2012

# **Activity Status:** Under Way **Project Title:** NON-HOUSING **Projected End Date:** 12/31/2018 **Completed Activity Actual End Date:**

**Responsible Organization:** Galveston

Apr 1 thru Jun 30, 2018 **Overall To Date Total Projected Budget from All Sources** N/A \$85,872,409.37 **Total Budget** \$0.00 \$85,872,409.37 **Total Obligated** \$0.00 \$85,872,409.37 **Total Funds Drawdown** \$0.00 \$85,515,736.83 **Program Funds Drawdown** \$0.00 \$85,515,736.83 **Program Income Drawdown** \$0.00 \$0.00 **Program Income Received** \$0.00 \$0.00 **Total Funds Expended** \$85,515,736.83 (\$37,788.87)Galveston (\$37,788.87)\$85,515,736.83 \$0.00 Most Impacted and Distressed Expended \$0.00

# **Activity Description:**

Match Contributed

Contractor shall rebuild existing aeration basins, air diffusers and blowers, rebuilding the existing clarifiers and return sludge pump station, modifying the existing disinfection system and converting to ultraviolet disinfection, necessary site work, stand-by power, and modifications to the existing solids handling processes to accomodate gravity flow under 100 year flood plain water surface elevation conditions. Improvements are to address a failure to function caused by Hurricane Ike. GLO#10-5051-000-5027

\$0.00

# **Location Description:**

Construction shall take place in the area of City of Galveston - Texas

# **Activity Progress Narrative:**

Galveston Refund due to an inelgible project, 137.43 - Salary Allocations

# **Accomplishments Performance Measures**

	This Report Period	Cumulative Actual Total / Expected
	Total	Total
# of public facilities	0	1/1

\$0.00



	Beneficiaries - Area Benefit Survey Method			
	Low	Mod	Total	Low/Mod
# of Persons	0	28299	43944	64.40
Activity Locations				
No Activity Locations found.				

# **Other Funding Sources Budgeted - Detail**

# No Other Match Funding Sources Found

### **Other Funding Sources**

No Other Funding Sources Found Total Other Funding Sources



# DRS010051-21a-HGAC-GLO#10-5051-000-5027

Activitiy Category:	Activity Status:
Rehabilitation/reconstruction of other non-residential	Under Way
Project Number:	Project Title:
0003	NON-HOUSING
Projected Start Date:	Projected End Date:
08/01/2010	12/31/2018
Benefit Type: Area Benefit (Survey)	Completed Activity Actual End Date:
National Objective:	Responsible Organization:
Slums and Blight	Galveston
Program Income Account:	

Getunder1000limit\_7.10.2012 

Overall	Apr 1 thru Jun 30, 2018	To Date
Total Projected Budget from All Sources	N/A	\$1,179,651.19
Total Budget	\$0.00	\$1,179,651.19
Total Obligated	\$0.00	\$1,179,651.19
Total Funds Drawdown	\$0.00	\$1,179,251.14
Program Funds Drawdown	\$0.00	\$1,179,251.14
Program Income Drawdown	\$0.00	\$0.00
Program Income Received	\$0.00	\$0.00
Total Funds Expended	\$137.43	\$1,179,251.14
Galveston	\$137.43	\$1,179,251.14
Most Impacted and Distressed Expended	\$0.00	\$0.00
Match Contributed	\$0.00	\$0.00

### **Activity Description:**

Contractor shall repair the blighted conditions of unique historical buildings in the downtown Strand/Mechanic Historic District. Improvements are to address slum and blight caused by Hurricane Ike.

# **Location Description:**

City of Galveston - Downtown Strand/Mechanic Historic District

# **Activity Progress Narrative:**

Salary Allocations

# **Accomplishments Performance Measures**

	This Report Period	Cumulative Actual Total / Expected
	Total	Total
# of Businesses	0	1/3



	Beneficiaries - Area Benefit Survey Method			
	Low	Mod	Total	Low/Mod
# of Persons	0	32644	54807	59.56
Activity Locations				
No Activity Locations found.				

# **Other Funding Sources Budgeted - Detail**

# No Other Match Funding Sources Found

#### **Other Funding Sources**

No Other Funding Sources Found Total Other Funding Sources



**Grantee Activity Number: Activity Title:** 

Activitiy Category:	Activity Status:
Econ. development or recovery activity that creates/retains	Under Way
Project Number:	Project Title:
0003	NON-HOUSING
Projected Start Date:	Projected End Date:
03/01/2010	12/31/2018
Benefit Type: Area Benefit (Census)	Completed Activity Actual End Date:
National Objective:	Responsible Organization:
Low/Mod	Galveston

**Program Income Account:** Getunder1000limit\_7.10.2012

#### **Overall**

Overall	Apr 1 thru Jun 30, 2018	To Date
Total Projected Budget from All Sources	N/A	\$2,477,804.57
Total Budget	\$0.00	\$2,477,804.57
Total Obligated	\$0.00	\$2,477,804.57
Total Funds Drawdown	\$0.00	\$2,477,554.57
Program Funds Drawdown	\$0.00	\$2,477,554.57
Program Income Drawdown	\$0.00	\$0.00
Program Income Received	\$0.00	\$0.00
Total Funds Expended	\$137.42	\$2,477,554.57
Galveston	\$137.42	\$2,477,554.57
Most Impacted and Distressed Expended	\$0.00	\$0.00
Match Contributed	\$0.00	\$0.00

### **Activity Description:**

Contractor shall use grant funds to create Economic Development Loan program to assist in recovery from Hurricane Ike.

### **Location Description:**

Construction shall take place around the City of Galveston

# **Activity Progress Narrative:**

Salary Allocations

	This Report Period	Cumulative Actual Total / Expected
	Total	Total
# of Businesses	0	97/67



	This R	eport Period		Cumulative A	Actual Total /	Expected		
	Low	Mod	Total	Low	Mod	-	Total L	ow/Mod%
# of Permanent Jobs Created	0	0	0	0/0	0/35		0/67	52.24
			Bene	ficiaries - Are	a Benefit Cen	sus Metho	d	
				Low	Mod	Total	Low/Mod	ł
# of Persons				0	32644	54807	59.56	3
LMI%:								]

# **Activity Locations**

No Activity Locations found.

# **Other Funding Sources Budgeted - Detail**

# No Other Match Funding Sources Found

#### **Other Funding Sources**

No Other Funding Sources Found Total Other Funding Sources





# DRS010051-31-City Ordinances HGAC-GLO#10-5051-000-5027

Activitiy Category:	Activity Status:
Planning	Under Way
Project Number:	Project Title:
0003	NON-HOUSING
Projected Start Date:	Projected End Date:
03/01/2010	12/31/2018
<b>Benefit Type:</b> Area Benefit (Census)	Completed Activity Actual End Date:
National Objective:	Responsible Organization:
Low/Mod	Galveston
Program Income Account:	

Apr 1 thru Jun 30, 2018 **Overall To Date Total Projected Budget from All Sources** N/A \$1,781,133.38 **Total Budget** \$0.00 \$1,781,133.38 **Total Obligated** \$0.00 \$1,781,133.38 **Total Funds Drawdown** \$0.00 \$1,780,783.38 \$0.00 **Program Funds Drawdown** \$1,780,783.38 **Program Income Drawdown** \$0.00 \$0.00 **Program Income Received** \$0.00 \$0.00 **Total Funds Expended** \$137.43 \$1,780,783.38 Galveston \$137.43 \$1,780,783.38 \$0.00 \$0.00 Most Impacted and Distressed Expended Match Contributed \$0.00 \$0.00

### **Activity Description:**

Getunder1000limit\_7.10.2012

Contractor shall develop new city ordinances in order for the city to control and monitor planning and construction which will ensure proper planning and construction practices. The project will include subdivision ordinance, zoning ordinance, wetland and dune setback requirements, coastal conservation, sustainable best practices, green streets initiative, open space conservation, historic structure hazard mitigation, water and wastewater design guidelines, smart street guidelines, standard construction specifications and details, comprehensive plan update, and trust for public land green print integration. Improvements are to address damage caused by Hurricane Ike.

DREF: Category D - Development and implementation of new city ordinances to reduce risk, update development standards, and promote disaster resiliency in Galveston. GLO#10-5051-000-5027.

### **Location Description:**

Construction shall take place in the City of Galveston - Texas

### **Activity Progress Narrative:**

Salary Allocations



# **Accomplishments Performance Measures**

	This Report Period	Cumulative Actual Total / Expected
	Total	Total
Activity funds eligible for DREF	0	0/1830533

# **Beneficiaries Performance Measures**

	Beneficiaries - /	Area Benefit Cer	nsus Methoo	I
	Low	Mod	Total	Low/Mod
# of Persons	0	32644	54807	59.56

Activity	Locations

LMI%:

No Activity Locations found.

# **Other Funding Sources Budgeted - Detail**

# No Other Match Funding Sources Found

**Other Funding Sources** 

No Other Funding Sources Found Total Other Funding Sources Amount

59.6



# **DRS010051-31-Construction Specs** HGAC-GLO#10-5051-000-5027

Activitiy Category:	Activity Status:
Planning	Under Way
Project Number:	Project Title:
0003	NON-HOUSING
Projected Start Date:	Projected End Date:
03/01/2010	12/31/2018
Benefit Type: Area Benefit (Survey)	Completed Activity Actual End Date:
National Objective:	Responsible Organization:
Low/Mod	Galveston

**Program Income Account:** Getunder1000limit\_7.10.2012

### **Overall**

Overall	Apr 1 thru Jun 30, 2018	To Date
Total Projected Budget from All Sources	N/A	\$286,902.73
Total Budget	\$0.00	\$286,902.73
Total Obligated	\$0.00	\$286,902.73
Total Funds Drawdown	\$0.00	\$286,702.73
Program Funds Drawdown	\$0.00	\$286,702.73
Program Income Drawdown	\$0.00	\$0.00
Program Income Received	\$0.00	\$0.00
Total Funds Expended	\$137.42	\$286,702.73
Galveston	\$137.42	\$286,702.73
Most Impacted and Distressed Expended	\$0.00	\$0.00
Match Contributed	\$0.00	\$0.00

### **Activity Description:**

# **Location Description:**

### **Activity Progress Narrative:**

Salary Allocations

# **Accomplishments Performance Measures**



	Beneficiaries - Area Benefit Survey Method			
	Low	Mod	Total	Low/Mod
# of Persons	0	32644	54807	59.56

# **Activity Locations**

No Activity Locations found.

# **Other Funding Sources Budgeted - Detail**

# No Other Match Funding Sources Found

Other Funding Sources No Other Funding Sources Found Total Other Funding Sources Amount

...





# DRS010051-31-Downtown Redev HGAC-GLO#10-5051-000-5027

Activitiy Category:	Activity Status:
Planning	Under Way
Project Number:	Project Title:
0003	NON-HOUSING
Projected Start Date:	Projected End Date:
03/01/2010	12/31/2018
<b>Benefit Type:</b> Area Benefit (Census)	Completed Activity Actual End Date:
National Objective:	Responsible Organization:
Low/Mod	Galveston
Des man la serie Assessat	

**Program Income Account:** Getunder1000limit\_7.10.2012

Overall	Apr 1 thru Jun 30, 2018	To Date
Total Projected Budget from All Sources	N/A	\$106,985.69
Total Budget	\$0.00	\$106,985.69
Total Obligated	\$0.00	\$106,985.69
Total Funds Drawdown	\$0.00	\$106,935.69
Program Funds Drawdown	\$0.00	\$106,935.69
Program Income Drawdown	\$0.00	\$0.00
Program Income Received	\$0.00	\$0.00
Total Funds Expended	\$137.42	\$106,935.69
Galveston	\$137.42	\$106,935.69
Most Impacted and Distressed Expended	\$0.00	\$0.00
Match Contributed	\$0.00	\$0.00

# **Activity Description:**

Contractor shall conduct a sustainable strategy/action plan and a comprehensive retail and marketing plan for the greater downtown Galveston area. The study will analyze and review the Greater Galveston Island Marketplace and associated areas that may contribute to the economic viability of the downtown area and produce a financial investment analysis, a market analysis, and a feasibility analysis. Improvements are to address damage caused by Hurricane Ike. GLO#10-5051-000-5027

### **Location Description:**

Construction shall take place in the City of Galveston - Texas area

# **Activity Progress Narrative:**

Salary Allocations

	This Report Period	Cumulative Actual Total / Expected
	Total	Total
Activity funds eligible for DREF	0	0/0



	Beneficiaries - Area Benefit Census Method			I
	Low	Mod	Total	Low/Mod
# of Persons	0	568	993	57.20
LMI%:				

### **Activity Locations**

No Activity Locations found.

# **Other Funding Sources Budgeted - Detail**

### No Other Match Funding Sources Found

#### **Other Funding Sources**

No Other Funding Sources Found Total Other Funding Sources





# DRS010051-31-East End Study HGAC-GLO#10-5051-000-5027

Activitiy Category:	Activity Status:
Planning	Under Way
Project Number:	Project Title:
0003	NON-HOUSING
Projected Start Date:	Projected End Date:
03/01/2010	12/31/2018
<b>Benefit Type:</b> Area Benefit (Survey)	Completed Activity Actual End Date:
National Objective:	Responsible Organization:
Low/Mod	Galveston

Program Income Account: Getunder1000limit\_7.10.2012

Overall	Apr 1 thru Jun 30, 2018	To Date
Total Projected Budget from All Sources	N/A	\$43,035.66
Total Budget	\$0.00	\$43,035.66
Total Obligated	\$0.00	\$43,035.66
Total Funds Drawdown	\$0.00	\$42,735.66
Program Funds Drawdown	\$0.00	\$42,735.66
Program Income Drawdown	\$0.00	\$0.00
Program Income Received	\$0.00	\$0.00
Total Funds Expended	\$137.42	\$42,735.66
Galveston	\$137.42	\$42,735.66
Most Impacted and Distressed Expended	\$0.00	\$0.00
Match Contributed	\$0.00	\$0.00

# **Activity Description:**

Project canceled through a contract amendment/revision and removed from the Performance Statement. DRGR status change to occur upon completion of any pending adjustments.

Contractor shall address tidal flooding behind the seawall during Hurricane lke by conducting a study to provide protection alternatives for the east end of Galveston to include alignment considerations, gate and pump station locations, storm water system improvements, environmental impacts, construction and right of way costs, and geotechnical considerations.

DREF: Category A - Hazard mitigation plan will reduce risk by guiding subsequent land use decisions to address flooding and reduce existing or future development

### **Location Description:**

Project activity removed by contract amendment - Galveston - Texas

### **Activity Progress Narrative:**

Salary Allocations

65



# **Accomplishments Performance Measures**

	This Report Period	Cumulative Actual Total / Expected
	Total	Total
Activity funds eligible for DREF	0	0/0

# **Beneficiaries Performance Measures**

	Beneficiaries - Area Benefit Survey Method			
	Low	Mod	Total	Low/Mod
# of Persons	0	568	993	57.20

# **Activity Locations**

No Activity Locations found.

# **Other Funding Sources Budgeted - Detail**

# No Other Match Funding Sources Found

#### **Other Funding Sources**

No Other Funding Sources Found Total Other Funding Sources



# DRS010052-10-Crystal Beach HGAC-GLO#10-5052-000-5028

Activitiy Category:	Activity Status:
Acquisition, construction, reconstruction of public facilities	Under Way
Project Number:	Project Title:
0003	NON-HOUSING
Projected Start Date:	Projected End Date:
02/01/2010	12/31/2018
Benefit Type: Area Benefit (Census)	Completed Activity Actual End Date:
National Objective:	Responsible Organization:
Urgent Need	Galveston County

# **Program Income Account:**

Getunder1000limit\_7.10.2012

### Overall

Overall	Apr 1 thru Jun 30, 2018	To Date
Total Projected Budget from All Sources	N/A	\$4,219,173.26
Total Budget	\$0.00	\$4,219,173.26
Total Obligated	\$0.00	\$4,219,173.26
Total Funds Drawdown	\$0.00	\$4,109,973.26
Program Funds Drawdown	\$0.00	\$4,109,973.26
Program Income Drawdown	\$0.00	\$0.00
Program Income Received	\$0.00	\$0.00
Total Funds Expended	\$121.43	\$4,109,973.26
Galveston County	\$121.43	\$4,109,973.26
Most Impacted and Distressed Expended	\$0.00	\$0.00
Match Contributed	\$0.00	\$0.00

# **Activity Description:**

Contractor shall construct a new, fully functioning ADA compliant fire station and emergency medical services (EMS) facility. Construction shall include building foundation, exterior, interior, equipment, electrical, and a diesel generator at each of the two sites. The new stations will include truck bays, meeting, office, storage, and sleeping spaces, new doors, windows, lights, flooring, ceiling, and plumbing fixtures, HVAC, fire protection, communication, and security systems. Contractor shall construct experior improvements including grading, paving, utilities, surfacing and brick masonry hardening. Contractor shall purchase and install one (1) tro hundred to tow hundred seveny-five kilowatt (200 kW - 275 kW) permanently-affixed, diesel-fueled generator with automatic transfer switch and associated appurtenances at the Crystal Beach VFD and one (1) one hundred to one hundred seveny-five kilowatt (100 kW - 175 kW) permanently-affixed, diesel-fueled generator with automatic transfer switch and associated appurtenances at the Port Bolivar VFD, including a concrete pad for each generator mounting and site work associated. Construction shall take place at the Crystal Beach facility location is 946 Noble Carl Drive, Crystal Beach and the Port Bolivar location is 724 Broadway, Port Bolivar, Texas. Contractor shall address the failure to function of the fire protection system and facility damage caused by Hurricane Ike to both the Crystal Beach and Port Bolivar volunteer fire departments.

# **Location Description:**

Construction shall take place in Galveston County - Crystal Beach Fire and EMS Facility (Bolivar Peninsula VFD) at 946 Noble Carl Drive, Crystal Beach, Texas and at the Port Bolivar Fire and EMS Facility (Bolivar Peninsula VFD) at 724 Broadway, Port Bolivar, Texas.



### **Activity Progress Narrative:**

Salary Allocations

# **Accomplishments Performance Measures**

	This Report Period	Cumulative Actual Total / Expected
	Total	Total
# of buildings (non-residential)	0	3/0
# of public facilities	0	3/2

### **Beneficiaries Performance Measures**

	Beneficiaries	Beneficiaries - Area Benefit Census Method		
	Low	Mod	Total	Low/Mod
# of Persons	0	1929	3853	50.06
LMI%:				50.06

# **Activity Locations**

No Activity Locations found.

# **Other Funding Sources Budgeted - Detail**

# No Other Match Funding Sources Found

#### **Other Funding Sources**

No Other Funding Sources Found Total Other Funding Sources



# DRS010052-14-Justice Center HGAC-GLO#10-5052-000-5028

Activitiy Category:	Activity Status:
Acquisition, construction, reconstruction of public facilities	Under Way
Project Number:	Project Title:
0003	NON-HOUSING
Projected Start Date:	Projected End Date:
02/01/2010	12/31/2018
Benefit Type: Area Benefit (Census)	Completed Activity Actual End Date:
National Objective:	Responsible Organization:
Low/Mod	Galveston County

**Program Income Account:** Getunder1000limit\_7.10.2012

### Overall

Overall	Apr 1 thru Jun 30, 2018	To Date
Total Projected Budget from All Sources	N/A	\$1,860,491.62
Total Budget	\$0.00	\$1,860,491.62
Total Obligated	\$0.00	\$1,860,491.62
Total Funds Drawdown	\$0.00	\$1,860,491.59
Program Funds Drawdown	\$0.00	\$1,860,491.59
Program Income Drawdown	\$0.00	\$0.00
Program Income Received	\$0.00	\$0.00
Total Funds Expended	\$121.43	\$1,860,491.59
Galveston County	\$121.43	\$1,860,491.59
Most Impacted and Distressed Expended	\$0.00	\$0.00
Match Contributed	\$0.00	\$0.00

### **Activity Description:**

Contractor shall purchase and install a permanently affixed automatic transfer switch, including related electrical controls and components, at the Galveston County Law Enforcement Building Central Plant. The County shall ensure the availability of a two thousand kilowatt (2,000 kW) permanent generator for use in conjunction iwth the transfer switch. Installation of automatic transfer switch will allow removing the jail and law enforcement minimum life safety circuits from the existing generator so it can provide continuous power to chill water for the Law Enforcement Building to keep it sufficiently cool. Contractor shall also purchase and install, at each of two (2) locations: one (1) permanently affixed 700 kW - 1000 kW) diesel-fueled generator with automatic transfer switch, and associated appurtenenaces, at 601 54th Street, Galveston, Texas 77551; and one (1) permanently affixed 300 kW - 750 kW diesel-fueled generator with automatic transfer switch and associated appertenances, pad for generator mounting, and perform site work associated with construction at 9850 Emmett F. Lowry Expressway, Texas City, Texas. Improvements are to address a failure to function of the Justice Center chiller system, which were caused by Hurricane Ike.

# **Location Description:**

Construction shall take place in Galveston County - Galveston County Jail located at 601 54th Street, Galveston, TX 77551, and the Galveston County Law Enforcement Building 9850 Emmett F. Lowry Expy, Texas City, TX.

### **Activity Progress Narrative:**

Salary Allocations



# **Accomplishments Performance Measures**

	This Report Period	Cumulative Actual Total / Expected		
	Total	Total		
# of public facilities	0	1/2		

# **Beneficiaries Performance Measures**

	Beneficiarie	Beneficiaries - Area Benefit Census Method		
	Low	Mod	Total	Low/Mod
# of Persons	0	935	935	100.00
LMI%:				100

# **Activity Locations**

No Activity Locations found.

# **Other Funding Sources Budgeted - Detail**

# No Other Match Funding Sources Found

#### **Other Funding Sources**

No Other Funding Sources Found Total Other Funding Sources



Grantee Activity Number: Activity Title:

# DRS010052-1a-Bolivar HGAC-GLO#10-5052-000-5028

### Activitiy Category:

Construction/reconstruction of water/sewer lines or systems

Project Number:

0003

Projected Start Date:

06/27/2017

Benefit Type: Area Benefit (Census)

# National Objective:

Low/Mod

Activity Status: Under Way Project Title: NON-HOUSING Projected End Date: 12/31/2018 Completed Activity Actual End Date:

**Responsible Organization:** Galveston County

Overall	Apr 1 thru Jun 30, 2018	To Date
Total Projected Budget from All Sources	N/A	\$3,761,086.10
Total Budget	\$0.00	\$3,761,086.10
Total Obligated	\$0.00	\$3,761,086.10
Total Funds Drawdown	\$40,930.69	\$223,803.79
Program Funds Drawdown	\$40,930.69	\$223,803.79
Program Income Drawdown	\$0.00	\$0.00
Program Income Received	\$0.00	\$0.00
Total Funds Expended	\$184,969.43	\$223,803.79
Galveston County	\$184,969.43	\$223,803.79
Most Impacted and Distressed Expended	\$0.00	\$0.00
Match Contributed	\$0.00	\$0.00

# **Activity Description:**

Contractor shall construct a one million gallon elevated storage tank located at the Singing Sands pump station. Contractor shall construct a concrete pad for the storage tank and perform site work associated with construction including but not limited to installation of water pipe and permanent fencing. Improvements will address a failure to function caused by Hurricane Ike.

# **Location Description:**

Construction shall take place on 3597 State hwy 87, Crystal Beach, TX 77650 2010 Census Tract: 7239, Blocks #1-4.

### **Activity Progress Narrative:**

Salary Allocations

	This Report Period	Cumulative Actual Total / Expected		
	Total	Total		
# of public facilities	0	0/1		



	Beneficiaries - Area Benefit Census Method			
	Low	Mod	Total	Low/Mod
# of Persons	1550	0	2890	53.63

LMI%:

# **Activity Locations**

No Activity Locations found.

# **Other Funding Sources Budgeted - Detail**

# No Other Match Funding Sources Found

#### **Other Funding Sources**

No Other Funding Sources Found Total Other Funding Sources



# DRS010052-1a-Jail Water HGAC-GLO#10-5052-000-5028

#### Activitiy Category:

Construction/reconstruction of water/sewer lines or systems

Project Number:

0003

**Projected Start Date:** 

06/27/2017

Benefit Type: Area Benefit (Census)

# National Objective:

Low/Mod

# Activity Status: Under Way Project Title: NON-HOUSING Projected End Date: 12/31/2018 Completed Activity Actual End Date:

**Responsible Organization:** Galveston County

Overall	Apr 1 thru Jun 30, 2018	To Date
Total Projected Budget from All Sources	N/A	\$624,665.03
Total Budget	\$0.00	\$624,665.03
Total Obligated	\$0.00	\$624,665.03
Total Funds Drawdown	\$0.00	\$49,097.03
Program Funds Drawdown	\$0.00	\$49,097.03
Program Income Drawdown	\$0.00	\$0.00
Program Income Received	\$0.00	\$0.00
Total Funds Expended	\$24,547.43	\$49,097.03
Galveston County	\$24,547.43	\$49,097.03
Most Impacted and Distressed Expended	\$0.00	\$0.00
Match Contributed	\$0.00	\$0.00

## Activity Description:

Grantee shall construct one thousand two hundred fifty linear feet of 12 inch Ductile Iron Pipe dedicated to the County Jail. Construction activities shall include techniques such as directional boring and open trench installation of pipe. Various appurtenances including but not limited too: fire hydrants, gate valves, tapping sleeves and valves and reducers. Pipe shall ensure that no loss of critical water used for health and sanitation uses along with air conditioning.

## **Location Description:**

Construction shall take place at the Galveston County Jail Water Lines 1000 feet west of 54th street and Post Office, southward 850 feet on Avenue H for approximately 850 l.f. and 800 feet west of intersection of Avenue H and 54th street eastward to 400 feet west of 54th street for approximately 400 l.f.

#### **Activity Progress Narrative:**

Salary Allocations

## **Accomplishments Performance Measures**

This Report Period Total Cumulative Actual Total / Expected Total



	Beneficiaries - Area Benefit Census Method		1	
	Low	Mod	Total	Low/Mod
# of Persons	986	0	986	100.00
LMI%:				

# **Activity Locations**

No Activity Locations found.

# **Other Funding Sources Budgeted - Detail**

## No Other Match Funding Sources Found

#### **Other Funding Sources**

No Other Funding Sources Found Total Other Funding Sources





# DRS010052-1b-Bayview HGAC-GLO#10-5052-000-5028

**Activity Status:** 

NON-HOUSING

Galveston County

**Projected End Date:** 

**Responsible Organization:** 

**Completed Activity Actual End Date:** 

Under Way **Project Title:** 

12/31/2018

#### Activitiy Category:

Construction/reconstruction of water/sewer lines or systems

**Project Number:** 

0003

# **Projected Start Date:**

02/01/2010

**Benefit Type:** Area Benefit (Census)

#### National Objective: Urgent Need

**Program Income Account:** 

Getunder1000limit\_7.10.2012

#### Overall

Overall	Apr 1 thru Jun 30, 2018	To Date
Total Projected Budget from All Sources	N/A	\$189,440.77
Total Budget	\$0.00	\$189,440.77
Total Obligated	\$0.00	\$189,440.77
Total Funds Drawdown	\$0.00	\$189,440.76
Program Funds Drawdown	\$0.00	\$189,440.76
Program Income Drawdown	\$0.00	\$0.00
Program Income Received	\$0.00	\$0.00
Total Funds Expended	\$121.43	\$189,440.76
Galveston County	\$121.43	\$189,440.76
Most Impacted and Distressed Expended	\$0.00	\$0.00
Match Contributed	\$0.00	\$0.00

## **Activity Description:**

Contractor shall purchase and install, at each of three (3) locations, one (1) twenty to forty kilowatt (20 kW - 40 kW) permanently-affixed, natural gas-fueled generator with automatic transfer switch and associated appurtenances and shall construct pads for generator mounting and perform site work associated with construction. Installation of the backup generators will ensure the continuous operation of the lift stations and uninterrupted sewage treatment. Improvements are to address a failure to function caused by Hurricane Ike.

## **Location Description:**

Construction shall take place at the following lift station locations in Bayview, Texas: Lift Station 1 at 915 Miles Road, Lift Station 2 at 521 Jasper Street, and Lift Station 3 at 3221 Demrod Street all in Galveston County, Texas.

## **Activity Progress Narrative:**

Salary Allocations

# **Accomplishments Performance Measures**

	This Report Period	<b>Cumulative Actual Total / Expected</b>
	Total	Total
# of public facilities	0	2/3



	Beneficiari	Beneficiaries - Area Benefit Census Method		d
	Low	Mod	Total	Low/Mod
# of Persons	0	729	1458	50.00
LMI%:				50

# **Activity Locations**

No Activity Locations found.

# **Other Funding Sources Budgeted - Detail**

# No Other Match Funding Sources Found

#### **Other Funding Sources**

No Other Funding Sources Found Total Other Funding Sources



# DRS010052-1b-Crystal Beach HGAC-GLO#10-5052-000-5028

**Activity Status:** 

NON-HOUSING

Galveston County

**Projected End Date:** 

**Responsible Organization:** 

**Completed Activity Actual End Date:** 

Under Way **Project Title:** 

12/31/2018

#### Activitiy Category:

Construction/reconstruction of water/sewer lines or systems

**Project Number:** 

0003

# **Projected Start Date:**

08/01/2010

**Benefit Type:** Area Benefit (Census)

#### National Objective: Urgent Need

**Program Income Account:** 

Getunder1000limit\_7.10.2012

#### Overall

Overall	Apr 1 thru Jun 30, 2018	To Date
Total Projected Budget from All Sources	N/A	\$1,759,894.93
Total Budget	\$0.00	\$1,759,894.93
Total Obligated	\$0.00	\$1,759,894.93
Total Funds Drawdown	\$0.00	\$1,594,804.91
Program Funds Drawdown	\$0.00	\$1,594,804.91
Program Income Drawdown	\$0.00	\$0.00
Program Income Received	\$0.00	\$0.00
Total Funds Expended	\$121.43	\$1,594,804.91
Galveston County	\$121.43	\$1,594,804.91
Most Impacted and Distressed Expended	\$0.00	\$0.00
Match Contributed	\$0.00	\$0.00

## **Activity Description:**

Contractor shall construct a Wastewater Treatment Plant (WWTP), lift stations, new sanitary sewer lines, connect homes to the new sewer system, and perform site work associated with construction. Contractor will also abandon in place or remove existing on-site sanitary sewage facilities. Installation of the wastewater facilities will ensure continuous operation of the sewage system and uninterrupted sewage treatment. Construction shall take place at Bolivar Peninsula Waste Water Treatment Plant (WWTP) located at Crystal Beach. Improvements shall address direct damage caused by Hurricane Ike.

## **Location Description:**

Construction shall take place at the Bolivar Peninsula Wastewater Treatment Plant at Crystal Beach, Texas.

#### **Activity Progress Narrative:**

Salary Allocations

## **Accomplishments Performance Measures**

**This Report Period** Total

**Cumulative Actual Total / Expected** Total



	Beneficiarie	Beneficiaries - Area Benefit Census Method		t k
	Low	Mod	Total	Low/Mod
# of Persons	0	826	1652	50.00
LMI%:				50.06

# **Activity Locations**

No Activity Locations found.

# **Other Funding Sources Budgeted - Detail**

## No Other Match Funding Sources Found

#### **Other Funding Sources**

No Other Funding Sources Found Total Other Funding Sources



# DRS010052-5-Bolivar Culvert Outfalls HGAC-GLO#10-5052-000-5028

Activitiy Category:	Activity Status:
Construction/reconstruction of streets	Under Way
Project Number:	Project Title:
0003	NON-HOUSING
Projected Start Date:	Projected End Date:
02/01/2010	12/31/2018
Benefit Type: Area Benefit (Census)	Completed Activity Actual End Date:
National Objective:	Responsible Organization:
Urgent Need	Galveston County

Overall	Apr 1 thru Jun 30, 2018	To Date
Total Projected Budget from All Sources	N/A	\$1,512,702.13
Total Budget	\$0.00	\$1,512,702.13
Total Obligated	\$0.00	\$1,512,702.13
Total Funds Drawdown	\$0.00	\$156,567.17
Program Funds Drawdown	\$0.00	\$156,567.17
Program Income Drawdown	\$0.00	\$0.00
Program Income Received	\$0.00	\$0.00
Total Funds Expended	\$121.44	\$156,567.17
Galveston County	\$121.44	\$156,567.17
Most Impacted and Distressed Expended	\$0.00	\$0.00
Match Contributed	\$0.00	\$0.00

## **Activity Description:**

Contractor shall restore (re-align) culverts ranging in size from twenty four to forty eight inches (24 in. – 48 in.), and outfall ditches at various locations along the Bolivar Peninsula. Work includes re-aligning and restoring damaged culverts; restore outfall ditches via clearing and re-grading; install rip rap for erosion control; install driveway culverts as needed; remove existing structures as needed; re-construct pavement at various locations as needed; provide other associated appurtenances and perform site work associated with construction. Proposed drainage improvements will increase the drainage capacity of the existing drainage system and reduce flooding. Construction shall take place at Bay 2 on the west side of 5th Street, Bay 2 CC accoss 5th Street, Bay 5-1 West of 6th Street/Quarles Avenue approximately 200 feet outside ROW, Bay 6 East side of 7th Street-Bulkhead penetration, Bay 6 CC cross culvert beneath 7th Street, Bay 7 on West or East side of 9th Street, Bay 8 East side of 10th Street, Bay 9-1 on West side of 12th Street, Bay 9-2 CC across 12th Street, 10-1 on West side of 13th Street, Bay 10-2 on East side of 13th Street, Bay 30 across Yacht Basin Road North, Bay 32 on West side of Severs Cove Lane, Bay 33 on West side of Boyt Road, Bay 48-1 on West side of N. Crystal Beach Road, Bay 48-2 on East side of North Crystal Beach Road, Bay 50 on West side of Bay Vue Road and Bay 51 along west side of North Loop along the Bolivar Peninsula in Galveston County, Texas. Improvements shall address a failure to function caused by Hurricane Ike.

## **Location Description:**

Construction shall take place at various locations along the Bolivar Peninsula in Galveston County, Texas: at Bay 2 on the west side of 5th Street, Bay 2 CC actoss 5th Street, Bay 5-1 West of 6th Street/Quarles Avenue approximately 200 feet outside ROW, Bay 6 East side of 7th Street-Bulkhead penetration, Bay 6 CC cross culvert



beneath 7th Street, Bay 7 on West or East side of 9th Street, Bay 8 East side of 10th Street, Bay 9-1 on West side of 12th Street, Bay 9-2 CC across 12th Street, 10-1 on West side of 13th Street, Bay 10-2 on East side of 13th Street, Bay 11 on East side of 14th Street, Bay 11 CC across 14th Street, Bay 14 on West side of 16th Street, Bay 14 CC across 16th Street, Bay 30 across Yacht Basin Road North, Bay 32 on West side of Severs Cove Lane, Bay 33 on West side of Boyt Road, Bay 48-1 on West side of N. Crystal Beach Road, Bay 48-2 on East side of North Crystal Beach Road, Bay 50 on West side of Bay Vue Road and Bay 51 along west side of North Loop in Galveston County, Texas.

#### **Activity Progress Narrative:**

Salary Allocations

#### **Accomplishments Performance Measures**

	This Report Period	Cumulative Actual Total / Expected
	Total	Total
# of Linear feet of Public	0	0/3010

## **Beneficiaries Performance Measures**

	Beneficiaries - Area Benefit Census Method		l i	
	Low	Mod	Total	Low/Mod
# of Persons	0	1929	3853	50.06

# LMI%:

#### **Activity Locations**

No Activity Locations found.

## **Other Funding Sources Budgeted - Detail**

#### **No Other Match Funding Sources Found**

#### **Other Funding Sources**

No Other Funding Sources Found Total Other Funding Sources



Grantee Activity Number: Activity Title:

# DRS010052-5-Gum Bayou HGAC-GLO#10-5052-000-5028

Activitiy Category:	Activity Status:
Rehabilitation/reconstruction of public facilities	Under Way
Project Number:	Project Title:
0003	NON-HOUSING
Projected Start Date:	Projected End Date:
06/27/2017	12/31/2018
Benefit Type: Area Benefit (Census)	Completed Activity Actual End Date:
National Objective:	Responsible Organization:
Low/Mod	Galveston County

Overall	Apr 1 thru Jun 30, 2018	To Date
Total Projected Budget from All Sources	N/A	\$5,627,279.20
Total Budget	\$0.00	\$5,627,279.20
Total Obligated	\$0.00	\$5,627,279.20
Total Funds Drawdown	\$0.00	\$147,013.44
Program Funds Drawdown	\$0.00	\$147,013.44
Program Income Drawdown	\$0.00	\$0.00
Program Income Received	\$0.00	\$0.00
Total Funds Expended	\$146,889.84	\$147,013.44
Galveston County	\$146,889.84	\$147,013.44
Most Impacted and Distressed Expended	\$0.00	\$0.00
Match Contributed	\$0.00	\$0.00

#### **Activity Description:**

Grantee shall acquire approximately 10.5 acres, clean and grub the area, and excavate in order to lower the overall elevation thus creating a detention basin. The proposed project expects to reduce water surface elevations during 10 and 100 year rainfall events along developed portions of the West Gum Bayou Tributary.

## **Location Description:**

Construction shall take place (29°28'50.38"N, 95° 3'11.08"W) Area bounded by Wyoming Avenue to the east, Deats Road to the south, Ohio Avenue to the west and the extension of 23rd Street to the north. 2010 Census Tract: 7211, Blocks – All

## **Activity Progress Narrative:**

Salary Allocations

## **Accomplishments Performance Measures**

	This Report Period	Cumulative Actual Total / Expected
	Total	Total
# of public facilities	0	0/1



	Beneficiarie	Beneficiaries - Area Benefit Census Method		
	Low	Mod	Total	Low/Mod
# of Persons	3635	0	10885	33.39

LMI%:

# **Activity Locations**

No Activity Locations found.

# **Other Funding Sources Budgeted - Detail**

# No Other Match Funding Sources Found

#### **Other Funding Sources**

No Other Funding Sources Found Total Other Funding Sources



# DRS010052-5-Willow Bayou HGAC-GLO#10-5052-000-5028

Activitiy Category:	Activity Status:
Construction/reconstruction of streets	Under Way
Project Number:	Project Title:
0003	NON-HOUSING
Projected Start Date:	Projected End Date:
06/27/2017	12/31/2018
<b>Benefit Type:</b> Area Benefit (Census)	Completed Activity Actual End Date:
National Objective:	Responsible Organization:
Low/Mod	Galveston County

Overall	Apr 1 thru Jun 30, 2018	To Date
Total Projected Budget from All Sources	N/A	\$1,784,157.04
Total Budget	\$0.00	\$1,784,157.04
Total Obligated	\$0.00	\$1,784,157.04
Total Funds Drawdown	\$10,214.51	\$133,033.61
Program Funds Drawdown	\$10,214.51	\$133,033.61
Program Income Drawdown	\$0.00	\$0.00
Program Income Received	\$0.00	\$0.00
Total Funds Expended	\$64,813.31	\$133,033.61
Galveston County	\$64,813.31	\$133,033.61
Most Impacted and Distressed Expended	\$0.00	\$0.00
Match Contributed	\$0.00	\$0.00

## Activity Description:

Grantee shall construc drainage improvements where 2,600 feet of ditch will be widened and graded and combined with 2, 72" x 1,300 linear feet of reinforced concrete drainage pipe. Work includes: improving ditches via cleaning and re-grading, install driveway culverts as needed; remove existing structures as needed; re-construct pavement at various locations as needed; provide other associated appurtenances and perform site work associated with construction. Proposed drainage improvements will increase the drainage capacity of the existing drainage system and reduce flooding.

## **Location Description:**

Construction shall take place on Ave L from 33rd street to Willow Bayou approximately 1000 feet south of Power Rd . For approximately 5000 l.f. in Santa Fe, Texas 2010 census tract: 7235, Blocks-All.

#### **Activity Progress Narrative:**

Salary Allocations

## **Accomplishments Performance Measures**



Cumulative Actual Total / Expected Total



	Beneficiaries - Area Benefit Census Method			
	Low	Mod	Total	Low/Mod
# of Persons	3241	0	9822	33.00
LMI%:				

# **Activity Locations**

No Activity Locations found.

# **Other Funding Sources Budgeted - Detail**

## No Other Match Funding Sources Found

#### **Other Funding Sources**

No Other Funding Sources Found Total Other Funding Sources





# DRS010052-6-High Island HGAC-GLO#10-5052-000-5028

Activitiy Category:	Activity Status:
Acquisition, construction, reconstruction of public facilities	Under Way
Project Number:	Project Title:
0003	NON-HOUSING
Projected Start Date:	Projected End Date:
07/01/2012	12/31/2018
Benefit Type: Area Benefit (Survey)	Completed Activity Actual End Date:
National Objective:	Responsible Organization:
Low/Mod	Galveston County
Brogram Income Account:	

Program Income Account: GetUnder1000limit04112013

#### Overall

Overall	Apr 1 thru Jun 30, 2018	To Date
Total Projected Budget from All Sources	N/A	\$4,837,207.75
Total Budget	\$0.00	\$4,837,207.75
Total Obligated	\$0.00	\$4,837,207.75
Total Funds Drawdown	\$0.00	\$4,497,987.23
Program Funds Drawdown	\$0.00	\$4,497,987.23
Program Income Drawdown	\$0.00	\$0.00
Program Income Received	\$0.00	\$0.00
Total Funds Expended	\$107,278.71	\$4,497,987.23
Galveston County	\$107,278.71	\$4,497,987.23
Most Impacted and Distressed Expended	\$0.00	\$0.00
Match Contributed	\$0.00	\$0.00

#### **Activity Description:**

Contractor shall construct an approximately nine thousand five hundred square foot (9,500 s.f.) fully functioning ADA compliant emergency shelter/community center. The new facility will include: windows, lights, flooring, ceiling, plumbing, an ADA compliant kitchen, restrooms and showering facilities, HVAC, fire protection, communication, and security systems. Grantee shall construct exterior improvements including: grading, paving, utilities, and surface hardening. Grantee shall purchase and install one (1) one hundred to one hundred fifty kilowatt (100 - 150 kW) permanently-affixed diesel-fueled generator with automatic transfer switch and associated appurtenances. Contractor shall construct a concrete pad for generator mounting and perform site work associated with construction. Construction shall take place at 2116 6th Street, High Island, Texas 77623, a parcel of land that is to be donated by the High Island Independent School District. Acquisition costs will be limited to the expense to transfer ownership of the parcel. Improvements shall address direct damage caused by Hurricane Ike. GLO#10-5052-000-5028.

#### **Location Description:**

Construction shall take place at 2116 6th Street, High Island, Texas 77623, a parcel of land that is to be donated by the High Island Independent School District.

#### **Activity Progress Narrative:**

Salary Allocations



# **Accomplishments Performance Measures**

	This Report Period	Cumulative Actual Total / Expected
	Total	Total
# of public facilities	0	0/1

# **Beneficiaries Performance Measures**

	Beneficiaries - Area Benefit Survey Method			
	Low	Mod	Total	Low/Mod
# of Persons	0	490	835	58.68

# **Activity Locations**

No Activity Locations found.

# **Other Funding Sources Budgeted - Detail**

# No Other Match Funding Sources Found

#### **Other Funding Sources**

No Other Funding Sources Found Total Other Funding Sources



# DRS010052-9-Lauderdale HGAC-GLO#10-5052-000-5028

Activitiy Category:
Acquisition, construction, reconstruction of public facilities
Project Number:
0003
Projected Start Date:
06/27/2017
Benefit Type: Area Benefit (Census)
National Objective:

Low/Mod

Activity Status: Under Way Project Title: NON-HOUSING Projected End Date: 12/31/2018 Completed Activity Actual End Date:

**Responsible Organization:** Galveston County

Overall	Apr 1 thru Jun 30, 2018	To Date
Total Projected Budget from All Sources	N/A	\$2,428,470.04
Total Budget	\$0.00	\$2,428,470.04
Total Obligated	\$0.00	\$2,428,470.04
Total Funds Drawdown	\$274,419.37	\$277,553.04
Program Funds Drawdown	\$274,419.37	\$277,553.04
Program Income Drawdown	\$0.00	\$0.00
Program Income Received	\$0.00	\$0.00
Total Funds Expended	\$277,429.44	\$277,553.04
Galveston County	\$277,429.44	\$277,553.04
Most Impacted and Distressed Expended	\$0.00	\$0.00
Match Contributed	\$0.00	\$0.00

## **Activity Description:**

Grantee shall construct a boat ramp and dock facility. Additional site appurtenances include: parking, bathroom, shower, and picnic facilities. Parking lighting and dock lighting will also be included in the project. Project shall demolish existing boat ramp and bulkhead and replace with hardened structures. Real property acquisition will be conducted prior to construction.

## **Location Description:**

Construction shall take place on the North End of Yacht Basin Road. Gilchrist, TX 2010 Census Tract: 7239, Blocks 1-4

#### **Activity Progress Narrative:**

Salary Allocations

# **Accomplishments Performance Measures**

	This Report Period	Cumulative Actual Total / Expected
	Total	Total
# of public facilities	0	0/1



	Beneficiaries - Area Benefit Census Method			
	Low	Mod	Total	Low/Mod
# of Persons	1550	0	2890	53.63

LMI%:

# **Activity Locations**

No Activity Locations found.

# **Other Funding Sources Budgeted - Detail**

# No Other Match Funding Sources Found

#### **Other Funding Sources**

No Other Funding Sources Found Total Other Funding Sources



Activitiy Category:	Activity Status:
Acquisition, construction, reconstruction of public facilities	Under Way
Project Number:	Project Title:
0003	NON-HOUSING
Projected Start Date:	Projected End Date:
09/01/2010	12/31/2018
Benefit Type: Area Benefit (Census)	Completed Activity Actual End Date:
National Objective:	Responsible Organization:
Urgent Need	Harris County

# **Program Income Account:**

Getunder1000limit\_7.10.2012

#### Overall

Overall	Apr 1 thru Jun 30, 2018	To Date
Total Projected Budget from All Sources	N/A	\$303,170.58
Total Budget	\$0.00	\$303,170.58
Total Obligated	\$0.00	\$303,170.58
Total Funds Drawdown	\$0.00	\$303,170.58
Program Funds Drawdown	\$0.00	\$303,170.58
Program Income Drawdown	\$0.00	\$0.00
Program Income Received	\$0.00	\$0.00
Total Funds Expended	\$10.51	\$303,170.58
Harris County	\$10.51	\$303,170.58
Most Impacted and Distressed Expended	\$0.00	\$0.00
Match Contributed	\$0.00	\$0.00

#### **Activity Description:**

Contractor shall purchase and install one (1) two hundred kilowatt (200 kW) permanently-affixed, diesel-fueled generator with automatic transfer switch and associated appurtenances and a belly mounted twenty-four hour (24 hr.) fuel storage tank. Contractor shall construct a sound attenuating weatherproof enclosure, seven (7) parking bollards, and perform site work associated with construction. Construction shall take place at the existing HCHRT facility at 2326 Atascocita Road, in Humble, Texas. Installation of the backup generator will ensure continuous operation of the Harris County HCHRT facility. Improvements are to addresss a failure to function caused by Hurricane Ike.

# **Location Description:**

Construction shall take place at the existing HCHRT facility at 2326 Atascocita Road, in Humble, Harris County, Texas.

## **Activity Progress Narrative:**

Salary Allocations



# **Accomplishments Performance Measures**

	This Report Period	<b>Cumulative Actual Total / Expected</b>
	Total	Total
# of public facilities	0	1/1

## **Beneficiaries Performance Measures**

	Beneficiaries - Area Benefit Census Method			
	Low	Mod	Total	Low/Mod
# of Persons	0	1521319	3358430	45.30

# **Activity Locations**

No Activity Locations found.

# **Other Funding Sources Budgeted - Detail**

# No Other Match Funding Sources Found

**Other Funding Sources** 

No Other Funding Sources Found Total Other Funding Sources



# DRS010064-14-Community Services HGAC-GLO#11-314-000-5039

Activitiy Category:	Activity Status:
Acquisition, construction, reconstruction of public facilities	Under Way
Project Number:	Project Title:
0003	NON-HOUSING
Projected Start Date:	Projected End Date:
09/01/2010	12/31/2018
Benefit Type: Area Benefit (Census)	Completed Activity Actual End Date:
National Objective:	Responsible Organization:
Low/Mod	Harris County

Program Income Account: Getunder1000limit\_7.10.2012

Overall	Apr 1 thru Jun 30, 2018	To Date
Total Projected Budget from All Sources	N/A	\$534,617.16
Total Budget	\$0.00	\$534,617.16
Total Obligated	\$0.00	\$534,617.16
Total Funds Drawdown	\$0.00	\$534,617.16
Program Funds Drawdown	\$0.00	\$534,617.16
Program Income Drawdown	\$0.00	\$0.00
Program Income Received	\$0.00	\$0.00
Total Funds Expended	\$10.51	\$534,617.16
Harris County	\$10.51	\$534,617.16
Most Impacted and Distressed Expended	\$0.00	\$0.00
Match Contributed	\$0.00	\$0.00

#### **Activity Description:**

Contractor shall purchase and install one (1) one hundred fifty kilowatt (150 kW) permanently-affixed, natural gas-fueled generator with automatic transfer switch and associated appurtenances. Contractor shall construct a concrete pad for generator mounting, install sound enclosure, parking bollards, and perform site work associated with construction. Construction shall take place at 8410 Lantern Point in Houston, Texas (Latitude: 29.6843\Longitude: -95.4167). Contractor shall purchase and install one (1) two hundred five kilowatt (205 kW) permanently-affixed, natural gas-fueled generator with automatic transfer switch and associated appurtenances. Contractor shall construct a concrete pad for generator mounting, install sound enclosure, and perform site work associated with construction. Construction shall take place at 9418 Jensen in Houston, Texas (Latitude: 29.8471\Longitude: -95.3421). Improvements will address a failure to function caused by Hurricane Ike. GLO#11-314-000-5039.

## **Location Description:**

Construction shall take place in Harris County - Community Service Centers at 8410 Lantern Point in Houston, Texas (Latitude: 29.6843\Longitude: -95.4167) and at 9418 Jensen in Houston, Texas (Latitude: 29.8471\Longitude: -95.3421).

## **Activity Progress Narrative:**

Salary Allocations



# **Accomplishments Performance Measures**

	This Report Period	Cumulative Actual Total / Expected
	Total	Total
# of public facilities	0	4/2

# **Beneficiaries Performance Measures**

	Beneficiaries - Area Benefit Census Method			
	Low	Mod	Total	Low/Mod
# of Persons	0	5293	5293	100.00
LMI%:				100

# **Activity Locations**

No Activity Locations found.

# **Other Funding Sources Budgeted - Detail**

# No Other Match Funding Sources Found

#### **Other Funding Sources**

No Other Funding Sources Found Total Other Funding Sources



# DRS010064-14-CPS HGAC-GLO#11-314-000-5039

Apr 1 thru Jun 30, 2018

Activitiy Category:	Activity Status:
Acquisition, construction, reconstruction of public facilities	Under Way
Project Number:	Project Title:
0003	NON-HOUSING
Projected Start Date:	Projected End Date:
09/01/2010	12/31/2018
Benefit Type: Direct Benefit (Persons)	Completed Activity Actual End Date:
National Objective:	Responsible Organization:
Low/Mod	Harris County

# Getunder1000limit\_7.10.2012 Overall Total Projected Budget from All Sources

**Program Income Account:** 

Total Projected Budget from All Sources	N/A	\$397,386.69
Total Budget	\$0.00	\$397,386.69
Total Obligated	\$0.00	\$397,386.69
Total Funds Drawdown	\$0.00	\$397,386.69
Program Funds Drawdown	\$0.00	\$397,386.69
Program Income Drawdown	\$0.00	\$0.00
Program Income Received	\$0.00	\$0.00
Total Funds Expended	\$10.51	\$397,386.69
Harris County	\$10.51	\$397,386.69
Most Impacted and Distressed Expended	\$0.00	\$0.00
Match Contributed	\$0.00	\$0.00

## Activity Description:

Contractor shall purchase and install one (1) two hundred fifty kilowatt (250 kW) permanently-affixed, natural gas-fueled generator with automatic transfer switch, and associated appurtenances. Grantee shall construct a concrete pad for generator mounting and perform site work associated with construction. Construction shall take place at the Children and Adult Protective Services Facility located at 2525 Murworth Drive, in Houston, Texas. Installation of the backup generator will ensure continuous operation of the facility allowing staff to continue providing family services to the county. Improvements will address a failure to function caused by Hurricane Ike.

## **Location Description:**

Construction shall take place in Harris County Children and Adult Protective Services Facility located at 2525 Murworth Drive, in Houston, Texas, Harris County, Texas. (Limited Clientele based on Child and Adult Protective Services data.)

## **Activity Progress Narrative:**

Salary Allocations

**To Date** 





# **Accomplishments Performance Measures**

	This Report Period	<b>Cumulative Actual Total / Expected</b>
	Total	Total
# of public facilities	0	1/1

#### **Beneficiaries Performance Measures**

	This	Report Period		Cumulative	Actual Total / E	xpected	
	Low	Mod	Total	Low	Mod	Total	Low/Mod
# of Persons	0	0	0	0/0	0/6547	0/6547	0

# **Activity Locations**

No Activity Locations found.

# **Other Funding Sources Budgeted - Detail**

# No Other Match Funding Sources Found

#### **Other Funding Sources**

No Other Funding Sources Found Total Other Funding Sources



# DRS010064-14-EI Centro HGAC-GLO#11-314-000-5039

Activitiy Category:	Activity Status:
Acquisition, construction, reconstruction of public facilities	Under Way
Project Number:	Project Title:
0003	NON-HOUSING
Projected Start Date:	Projected End Date:
09/01/2010	12/31/2018
Benefit Type: Direct Benefit (Persons)	Completed Activity Actual End Date:
National Objective:	Responsible Organization:
Low/Mod	Harris County

#### **Program Income Account:** Getunder1000limit\_7.10.2012

Overall	Apr 1 thru Jun 30, 2018	To Date
Total Projected Budget from All Sources	N/A	\$43,870.55
Total Budget	\$0.00	\$43,870.55
Total Obligated	\$0.00	\$43,870.55
Total Funds Drawdown	\$0.00	\$43,870.55
Program Funds Drawdown	\$0.00	\$43,870.55
Program Income Drawdown	\$0.00	\$0.00
Program Income Received	\$0.00	\$0.00
Total Funds Expended	\$10.51	\$43,870.55
Harris County	\$10.51	\$43,870.55
Most Impacted and Distressed Expended	\$0.00	\$0.00
Match Contributed	\$0.00	\$0.00

## **Activity Description:**

Contractor shall purchase and install one (1) one hundred twenty-five kilowatt (125 kW) permanently-affixed, diesel-fueled generator with automatic transfer switch, diesel fuel tank, and associated appurtenances. Contractor shall construct a concrete pad for generator mounting and perform site work associated with construction. Construction shall take place at 412 Telephone Road in Houston, Texas (Latitude: 29.7378\Longitude: -95.3329). Installation of the backup generator will ensure continuous operation of the health clinic. Improvements will address a failure to function caused by Hurricane Ike.

## **Location Description:**

Construction shall take place at Eastwood Health Clinic at 412 Telephone Road in Houston, Texas (Latitude: 29.7378\Longitude: -95.3329), Harris County, Texas. Benefit based on Limited Clientele per El Centro De Corazon Healthcare Services data

## **Activity Progress Narrative:**

Salary Allocations



# **Accomplishments Performance Measures**

	This Report Period	Cumulative Actual Total / Expected
	Total	Total
# of public facilities	0	0/1

#### **Beneficiaries Performance Measures**

	This	Report Period		Cumulative	Actual Total / E	xpected	
	Low	Mod	Total	Low	Mod	Total	Low/Mod
# of Persons	0	0	0	0/0	0/4512	0/4512	0

# **Activity Locations**

No Activity Locations found.

# **Other Funding Sources Budgeted - Detail**

# No Other Match Funding Sources Found

#### **Other Funding Sources**

No Other Funding Sources Found Total Other Funding Sources



# DRS010064-14-Memorial City HGAC-GLO#11-314-000-5039

Activitiy Category:	Activity Status:
Acquisition, construction, reconstruction of public facilities	Under Way
Project Number:	Project Title:
0003	NON-HOUSING
Projected Start Date:	Projected End Date:
09/01/2010	12/31/2018
<b>Benefit Type:</b> Direct Benefit (Persons)	Completed Activity Actual End Date:
National Objective:	Responsible Organization:
Urgent Need	Harris County

# **Program Income Account:**

Getunder1000limit\_7.10.2012

Overall	Apr 1 thru Jun 30, 2018	To Date
Total Projected Budget from All Sources	N/A	\$563,243.46
Total Budget	\$0.00	\$563,243.46
Total Obligated	\$0.00	\$563,243.46
Total Funds Drawdown	\$0.00	\$563,243.46
Program Funds Drawdown	\$0.00	\$563,243.46
Program Income Drawdown	\$0.00	\$0.00
Program Income Received	\$0.00	\$0.00
Total Funds Expended	\$10.51	\$563,243.46
Harris County	\$10.51	\$563,243.46
Most Impacted and Distressed Expended	\$0.00	\$0.00
Match Contributed	\$0.00	\$0.00

## **Activity Description:**

Contractor shall purchase and install one (1) two megawatt (2 MW) permanently-affixed, diesel-fueled generator with automatic transfer switch and associated appurtenances. Contractor shall construct a concrete pad for generator mounting and perform site work associated with construction. Construction shall take place at 921 Gessner Road in Houston, Texas. Improvements will address a failure to function caused by Hurricane Ike. National Objective Reclassified to Urgent Need.

**Location Description:** 

Construction shall take place in Harris County - Memorial City Ho spital at 921 Gessner Rd, Houston, Texas. Benefit based on Limited Clientele per Memorial City Hospital data

#### **Activity Progress Narrative:**

Salary Allocations

# **Accomplishments Performance Measures**

	This Report Period	Cumulative Actual Total / Expected
	Total	Total
# of public facilities	0	1/1



	Thi	This Report Period		Cumulative Actual Total / Expected			
	Low	Mod	Total	Low	Mod	Total	Low/Mod
# of Persons	0	0	0	0/0	0/9882	0/20449	0

# **Activity Locations**

No Activity Locations found.

# **Other Funding Sources Budgeted - Detail**

# No Other Match Funding Sources Found

#### **Other Funding Sources**

No Other Funding Sources Found Total Other Funding Sources





# DRS010064-14-MHHS HGAC-GLO#11-314-000-5039

Activitiy Category:	Activity Status:
Acquisition, construction, reconstruction of public facilities	Under Way
Project Number:	Project Title:
0003	NON-HOUSING
Projected Start Date:	Projected End Date:
09/01/2010	12/31/2018
<b>Benefit Type:</b> Direct Benefit (Persons)	Completed Activity Actual End Date:
National Objective:	<b>Responsible Organization:</b>
Low/Mod	Harris County

#### Apr 1 thru Jun 30, 2018 **Overall To Date Total Projected Budget from All Sources** N/A \$1,726,956.49 **Total Budget** \$0.00 \$1,726,956.49 **Total Obligated** \$0.00 \$1,726,956.49 **Total Funds Drawdown** \$0.00 \$1,726,956.49 **Program Funds Drawdown** \$0.00 \$1,726,956.49 **Program Income Drawdown** \$0.00 \$0.00 **Program Income Received** \$0.00 \$0.00 **Total Funds Expended** \$10.51 \$1,726,956.49 Harris County \$10.51 \$1,726,956.49 \$0.00 \$0.00 Most Impacted and Distressed Expended Match Contributed \$0.00 \$0.00

#### **Activity Description:**

Program Income Account: Getunder1000limit\_7.10.2012

Contractor shall purchase and install a chiller and associated pumps, automatic transfer switch, cooling tower, and switchgear cubicle. Contractor shall renovate existing plant to accommodate installation of the new chiller. Construction shall take place at 11800 Astoria Boulevard in Houston, Texas. Improvements will address a failure to function caused by Hurricane Ike.

#### **Location Description:**

Construction shall take place in Harris County - Memorial Hermann Healthcare System Southeast Hospital at 11800 Astoria Blvd, Houston, Texas. Benefit based on Limited Clientele Data provided by grantee.

#### **Activity Progress Narrative:**

Salary Allocations

## **Accomplishments Performance Measures**

	This Report Period	Cumulative Actual Total / Expected		
	Total	Total		
# of public facilities	0	1/1		



	This	This Report Period		Cumulative Actual Total / Expected			
	Low	Mod	Total	Low	Mod	Total	Low/Mod
# of Persons	0	0	0	0/0	0/8143	0/12977	0

# **Activity Locations**

No Activity Locations found.

# **Other Funding Sources Budgeted - Detail**

# No Other Match Funding Sources Found

#### **Other Funding Sources**

No Other Funding Sources Found Total Other Funding Sources



# DRS010064-14-Mosquito HGAC-GLO#11-314-000-5039

Activitiy Category:	Activity Status:
Acquisition, construction, reconstruction of public facilities	Under Way
Project Number:	Project Title:
0003	NON-HOUSING
Projected Start Date:	Projected End Date:
09/01/2010	12/31/2018
Benefit Type: Area Benefit (Census)	Completed Activity Actual End Date:
National Objective:	Responsible Organization:
Urgent Need	Harris County

# **Program Income Account:**

Getunder1000limit\_7.10.2012

Overall	Apr 1 thru Jun 30, 2018	To Date
Total Projected Budget from All Sources	N/A	\$768,647.61
Total Budget	\$0.00	\$768,647.61
Total Obligated	\$0.00	\$768,647.61
Total Funds Drawdown	\$0.00	\$768,647.61
Program Funds Drawdown	\$0.00	\$768,647.61
Program Income Drawdown	\$0.00	\$0.00
Program Income Received	\$0.00	\$0.00
Total Funds Expended	\$10.51	\$768,647.61
Harris County	\$10.51	\$768,647.61
Most Impacted and Distressed Expended	\$0.00	\$0.00
Match Contributed	\$0.00	\$0.00

# **Activity Description:**

Contractor shall purchase and install one (1) two hundred kilowatt (200 kW) permanently-affixed, natural gas-fueled generator with automatic transfer switch and associated appurtenances. Contractor shall construct a concrete pad for generator mounting, sound attenuating enclosure, fencing, and perform site work associated with construction. Construction shall take place at 6104 Dixie Drive in Houston, Texas. Installation of the backup generator will ensure continuous operation of the mosquito control maintenance facility. Also, Contractor shall purchase and install one (1) two hundred kilowatt (200 kW) permanently-affixed, natural gas-fueled generator with automatic transfer switch and associated appurtenances. Contractor shall construct a concrete pad for generator mounting, sound attenuating enclosure, fencing, and perform site work associated with construction. Construction shall take place at 612 Canino Road in Houston, Texas. Installation of the backup generator will ensure continuous operation of the animal control facility. Finally, Contractor shall purchase and install one (1) two hundred kilowatt (200 kW) permanently-affixed, diesel-fueled generator with automatic transfer switch and associated appurtenances. Contractor shall construct a concrete pad for generator mounting, sound attenuating enclosure, fencing, and perform site work associated with construction. Construction shall take place at 3330 Old Spanish Trail in Houston, Texas. Installation of the backup generator will ensure continuous operation of the mosquito control facility. Improvements shall address a failure to function caused by Hurricane Ike. GLO#11-314-000-5039

# **Location Description:**

Construction shall take place at 6104 Dixie Drive, 612 Canino, and 3330 Old Spanish Trail in Houston, Texas - Harris County, Texas - which is the Mosquito Control Division, Veterinary Public Health Division, and Mosquito Control Lab.



#### Activity Progress Narrative:

Salary Allocations

# **Accomplishments Performance Measures**

	This Report Period	Cumulative Actual Total / Expected		
	Total	Total		
# of public facilities	0	1/3		

#### **Beneficiaries Performance Measures**

Beneficiaries - Area Benefit Census Method			
Low	Mod	Total	Low/Mod
0	1521319	3358430	45.30
			45.3
	Low	Low Mod	Low Mod Total

# **Activity Locations**

No Activity Locations found.

# **Other Funding Sources Budgeted - Detail**

# No Other Match Funding Sources Found

#### **Other Funding Sources**

No Other Funding Sources Found Total Other Funding Sources Amount



. 🏠 .

# DRS010064-1a-Adair Park HGAC-GLO#11-314-000-5039

Activitiy Category:
Construction/reconstruction of water/sewer lines or systems
Project Number:
0003
Projected Start Date:
09/01/2010
Benefit Type: Area Benefit (Census)
National Objective:
Low/Mod

Activity Status: Under Way Project Title: NON-HOUSING Projected End Date: 12/31/2018 Completed Activity Actual End Date:

Responsible Organization:

Harris County

Overall	Apr 1 thru Jun 30, 2018	To Date
Total Projected Budget from All Sources	N/A	\$501,124.54
Total Budget	\$0.00	\$501,124.54
Total Obligated	\$0.00	\$501,124.54
Total Funds Drawdown	\$0.00	\$501,124.54
Program Funds Drawdown	\$0.00	\$501,124.54
Program Income Drawdown	\$0.00	\$0.00
Program Income Received	\$0.00	\$0.00
Total Funds Expended	\$10.51	\$501,124.54
Harris County	\$10.51	\$501,124.54
Most Impacted and Distressed Expended	\$0.00	\$0.00
Match Contributed	\$0.00	\$0.00

## Activity Description:

Contractor shall purchase and install approximately two hundred to three hundred linear feet (200-300 l.f.) of eight-inch (8 in.) steel pipe, one hundred to two hundred linear feet (100-200 l.f.) of six-inch (6 in.) steel pipe in a ten-inch (10 in.) steel casing, nine thousand two hundred to nine thousand five hundred linear feet (9,200 - 9,500 l.f.) of eight-inch (8 in.) PVC pipe and connections, two thousand seven hundred to three thousand one hundred linear feet (2,700-3100 l.f.) of various line sizes, hydrants, perform all necessary construction site preparation and site work, materials testing, and metes and bounds survey. Contractor shall pay all required service connection fees and water capacity reservations. Construction shall take place in Adair Park located at 15107 Cullen Boulevard (FM 865). Installation of the improvements will ensure uninterrupted water service. Improvements will address direct damage caused by Hurricane Ike.

## **Location Description:**

Construction shall take place in Adair Park located at 15107 Cullen Boulevard (FM 865), Harris County, Texas.

#### **Activity Progress Narrative:**

Salary Allocations





# **Accomplishments Performance Measures**

	This Report Period	<b>Cumulative Actual Total / Expected</b>
	Total	Total
# of Linear feet of Public	0	13007/13100

## **Beneficiaries Performance Measures**

	Beneficiaries - Area Benefit Census Method			
	Low	Mod	Total	Low/Mod
# of Persons	0	10223	17723	57.68

LMI%:	57.68
-------	-------

# **Activity Locations**

No Activity Locations found.

# **Other Funding Sources Budgeted - Detail**

# No Other Match Funding Sources Found

**Other Funding Sources** 

No Other Funding Sources Found Total Other Funding Sources





# DRS010064-1a-El Lago HGAC-GLO#11-314-000-5039

Activitiy Category:	Activity Status:
Construction/reconstruction of water/sewer lines or systems	Under Way
Project Number:	Project Title:
0003	NON-HOUSING
Projected Start Date:	Projected End Date:
09/01/2010	12/31/2018
Benefit Type: Area Benefit (Census)	Completed Activity Actual End Date:
National Objective:	Responsible Organization:
Urgent Need	Harris County
Brogram Income Account:	

Program Income Account:		
Getunder1000limit_7.10.2012		
Overall	Apr 1 thru Jun 30, 2018	To Date
Total Projected Budget from All Sources	N/A	\$357,725.92
Total Budget	\$0.00	\$357,725.92
Total Obligated	\$0.00	\$357,725.92
Total Funds Drawdown	\$0.00	\$357,725.92
Program Funds Drawdown	\$0.00	\$357,725.92
Program Income Drawdown	\$0.00	\$0.00
Program Income Received	\$0.00	\$0.00
Total Funds Expended	\$10.51	\$357,725.92
Harris County	\$10.51	\$357,725.92
Most Impacted and Distressed Expended	\$0.00	\$0.00
Match Contributed	\$0.00	\$0.00
Match Contributed	\$0.00	\$0.00

## **Activity Description:**

Contractor shall purchase and install one (1) two hundred fifty kilowatt (250 kW) permanently-affixed, natural gas-fueled generator with automatic transfer switch and associated appurtenances. Contractor shall construct a concrete pad for generator mounting and perform site work associated with construction. Construction shall take place at the WCID #50 water plant located between 419 Tallowood and 1226 Ferndale, El Lago, Texas. Improvements will address a failure to function caused by Hurricane Ike.

## **Location Description:**

Construction shall take place at the WCID #50 water plant located between 419 Tallowood and 1226 Ferndale, El Lago, Texas, Harris County.

#### **Activity Progress Narrative:**

Salary Allocations

# **Accomplishments Performance Measures**

	This Report Period Cumulative Actual Total / E	
	Total	Total
# of public facilities	0	1/1



	Beneficiaries -	Beneficiaries - Area Benefit Census Method		
	Low	Mod	Total	Low/Mod
# of Persons	0	406	3313	12.25
LMI%:				12.25

# **Activity Locations**

No Activity Locations found.

# **Other Funding Sources Budgeted - Detail**

# No Other Match Funding Sources Found

#### **Other Funding Sources**

No Other Funding Sources Found Total Other Funding Sources



# DRS010064-1a-Sheldon Rd HGAC-GLO#11-314-000-5039

Activity Status:

NON-HOUSING

**Projected End Date:** 

**Responsible Organization:** 

**Completed Activity Actual End Date:** 

Under Way **Project Title:** 

12/31/2018

Harris County

#### Activitiy Category:

Construction/reconstruction of water/sewer lines or systems

**Project Number:** 

0003

# **Projected Start Date:**

09/01/2010

**Benefit Type:** Area Benefit (Survey)

#### National Objective: Low/Mod

**Program Income Account:** 

Getunder1000limit\_7.10.2012

#### Overall

Overall	Apr 1 thru Jun 30, 2018	To Date
Total Projected Budget from All Sources	N/A	\$173,664.07
Total Budget	\$0.00	\$173,664.07
Total Obligated	\$0.00	\$173,664.07
Total Funds Drawdown	\$0.00	\$173,664.07
Program Funds Drawdown	\$0.00	\$173,664.07
Program Income Drawdown	\$0.00	\$0.00
Program Income Received	\$0.00	\$0.00
Total Funds Expended	\$10.50	\$173,664.07
Harris County	\$10.50	\$173,664.07
Most Impacted and Distressed Expended	\$0.00	\$0.00
Match Contributed	\$0.00	\$0.00

## **Activity Description:**

Contractor shall purchase and install one (1) one hundred fifty kilowatt (150 kW) permanently-affixed, diesel-fueled generator with automatic transfer switch and associated appurtenances. Contractor shall construct a concrete pad for generator mounting and perform site work associated with construction. Construction shall take place at the Rolling Hills Water Plant located at 11155 Penrose Drive, Houston, Texas. Improvements will address a failure to function caused by Hurricane Ike.

## **Location Description:**

Construction shall take place in Harris County, Texas - Rolling Hills Water Plant at 11155 Penrose Drive, Houston, Texas

## **Activity Progress Narrative:**

Salary Allocations

# **Accomplishments Performance Measures**

	This Report Period Cumulative Actual Total / E	
	Total	Total
# of public facilities	0	1/1



	Beneficiaries - Area Benefit Survey Method			
	Low	Mod	Total	Low/Mod
# of Persons	0	1374	1925	71.38
Activity Locations				
No Activity Locations found.				

# **Other Funding Sources Budgeted - Detail**

# No Other Match Funding Sources Found

#### **Other Funding Sources**

No Other Funding Sources Found Total Other Funding Sources



### DRS010064-1a-WCID #21 HGAC-GLO#11-314-000-5039

Activitiy Category: Construction/reconstruction of water/sewer lines or systems
Project Number:
0003
Projected Start Date:
09/01/2010
Benefit Type: Area Benefit (Survey)
National Objective:
Low/Mod
Program Income Account: Getunder1000limit_7.10.2012

**Activity Status:** Under Way **Project Title:** NON-HOUSING **Projected End Date:** 12/31/2018 **Completed Activity Actual End Date:** 

**Responsible Organization:** Harris County

Overall
---------

Overall	Apr 1 thru Jun 30, 2018	To Date
Total Projected Budget from All Sources	N/A	\$185,238.04
Total Budget	\$0.00	\$185,238.04
Total Obligated	\$0.00	\$185,238.04
Total Funds Drawdown	\$0.00	\$185,238.04
Program Funds Drawdown	\$0.00	\$185,238.04
Program Income Drawdown	\$0.00	\$0.00
Program Income Received	\$0.00	\$0.00
Total Funds Expended	\$10.50	\$185,238.04
Harris County	\$10.50	\$185,238.04
Most Impacted and Distressed Expended	\$0.00	\$0.00
Match Contributed	\$0.00	\$0.00

#### **Activity Description:**

Contractor shall purchase and install one (1) four hundred kilowatt (400 kW) permanently-affixed, diesel-fueled generator with automatic transfer switch and associated appurtenances. Contractor shall construct a concrete pad for generator mounting and perform site work associated with construction. Construction shall take place at the water plant located at 305 Cedar Lane in Channelview, Texas. Installation of the backup generator will ensure continuous operation of the water plant and uninterrupted water service.

#### **Location Description:**

Construction shall take place in Harris County - WCID No. 21 plant at 305 Cedar Lane, Channelview, Texas 77530

### **Activity Progress Narrative:**

Salary Allocations

### **Accomplishments Performance Measures**

	This Report Period	<b>Cumulative Actual Total / Expected</b>
	Total	Total
# of public facilities	0	1/1



	Beneficiaries - Area Benefit Survey Method			
	Low	Mod	Total	Low/Mod
# of Persons	0	5472	8364	65.42
Activity Locations				
No Activity Locations found.				

# **Other Funding Sources Budgeted - Detail**

### No Other Match Funding Sources Found

#### **Other Funding Sources**

No Other Funding Sources Found Total Other Funding Sources



## DRS010064-1b-Duessen Park HGAC-GLO#11-314-000-5039

Activitiy Category:
Construction/reconstruction of water/sewer lines or systems
Project Number:
0003
Projected Start Date:
09/01/2010
Benefit Type: Area Benefit (Census)
National Objective:
Low/Mod

Activity Status: Under Way Project Title: NON-HOUSING Projected End Date: 12/31/2018 Completed Activity Actual End Date:

**Responsible Organization:** Harris County

Overall	Apr 1 thru Jun 30, 2018	To Date
Total Projected Budget from All Sources	N/A	\$175,370.08
Total Budget	\$0.00	\$175,370.08
Total Obligated	\$0.00	\$175,370.08
Total Funds Drawdown	\$0.00	\$175,370.08
Program Funds Drawdown	\$0.00	\$175,370.08
Program Income Drawdown	\$0.00	\$0.00
Program Income Received	\$0.00	\$0.00
Total Funds Expended	\$10.50	\$175,370.08
Harris County	\$10.50	\$175,370.08
Most Impacted and Distressed Expended	\$0.00	\$0.00
Match Contributed	\$0.00	\$0.00

#### **Activity Description:**

Contractor shall decommission the existing WasteWater Treatment plant and construct a five thousand gallon per day (5,000 gpd) on-site sewage facility at 12303 Sonnier Street in Houston, Texas (Latitude: 29.9045\Longitude: -95.1533). Installation of the improvements will ensure uninterrrupted sewage treatment. Improvements will address direct damage caused by Hurricane Ike. GLO #11-314-000-5039.

### **Location Description:**

Construction shall take place at on-site sewage facility at 12303 Sonnier Street in Houston, Texas (Latitude: 29.9045\Longitude: -95.1533).

#### **Activity Progress Narrative:**

Salary Allocations

### **Accomplishments Performance Measures**

	This Report Period	Cumulative Actual Total / Expected
	Total	Total
# of public facilities	0	1/1



	Beneficiarie	s - Area Benefit	Census Methor	d
	Low	Mod	Total	Low/Mod
# of Persons	0	172375	383403	44.96

LMI%:

### **Activity Locations**

No Activity Locations found.

## **Other Funding Sources Budgeted - Detail**

# No Other Match Funding Sources Found

#### **Other Funding Sources**

No Other Funding Sources Found Total Other Funding Sources



### DRS010064-1b-El Lago HGAC-GLO#11-314-000-5039

#### Activitiy Category:

Construction/reconstruction of water/sewer lines or systems

**Project Number:** 

0003

### **Projected Start Date:**

09/01/2010

**Benefit Type:** Area Benefit (Census)

# National Objective:

Urgent Need

### **Program Income Account:**

Getunder1000limit\_7.10.2012

#### Overall

Overall	Apr 1 thru Jun 30, 2018	To Date
Total Projected Budget from All Sources	N/A	\$67,764.15
Total Budget	\$0.00	\$67,764.15
Total Obligated	\$0.00	\$67,764.15
Total Funds Drawdown	\$0.00	\$67,764.15
Program Funds Drawdown	\$0.00	\$67,764.15
Program Income Drawdown	\$0.00	\$0.00
Program Income Received	\$0.00	\$0.00
Total Funds Expended	\$10.51	\$67,764.15
Harris County	\$10.51	\$67,764.15
Most Impacted and Distressed Expended	\$0.00	\$0.00
Match Contributed	\$0.00	\$0.00

### **Activity Description:**

Contractor shall purchase and install one (1) permanently-affixed generator quick-connect, including related electrical controls and components, at each of the two (2) lift stations, located at the following locations: Lift Station No. 1 located at the southeast corner of property at 98 Bayou View, in El Lago, Texas (Latitude: 29.5646\Longitude: -95.0501), and Lift Station No. 2 located at the southeast corner of property at 426 Crestwood Drive in El Lago, Texas (Latitude: 29.5774\Longitude: -95.0410). Improvements will address a failure to function caused by Hurricane Ike.

### **Location Description:**

Construction shall be at Lift Station No. 1 located at the southeast corner of property at 98 Bayou View, in El Lago, Texas (Latitude: 29.5646\Longitude: -95.0501), and Lift Station No. 2 located at the southeast corner of property at 426 Crestwood Drive in El Lago, Texas (Latitude: 29.5774\Longitude: -95.0410).

### **Activity Progress Narrative:**

Salary Allocations

Activity Status:
Under Way
Project Title:
NON-HOUSING
Projected End Date:
12/31/2018
Completed Activity Actual End Date:

# **Responsible Organization:**

Harris County



### **Accomplishments Performance Measures**

	This Report Period	<b>Cumulative Actual Total / Expected</b>
	Total	Total
# of public facilities	0	1/2

### **Beneficiaries Performance Measures**

	Beneficiarie	Beneficiaries - Area Benefit Census Method		ł
	Low	Mod	Total	Low/Mod
# of Persons	0	406	3313	12.25
LMI%:				12.3

### **Activity Locations**

No Activity Locations found.

# **Other Funding Sources Budgeted - Detail**

### No Other Match Funding Sources Found

**Other Funding Sources** 

No Other Funding Sources Found Total Other Funding Sources



### DRS010064-1b-General HGAC-GLO#11-314-000-5039

**Activity Status:** 

NON-HOUSING

**Projected End Date:** 

**Responsible Organization:** 

**Completed Activity Actual End Date:** 

Under Way **Project Title:** 

12/31/2018

\$10.51

\$0.00

\$0.00

### Activitiy Category:

Construction/reconstruction of water/sewer lines or systems

**Project Number:** 

0003

#### **Projected Start Date:**

09/01/2010

**Benefit Type:** Area Benefit (Census)

# National Objective:

### Prograi

#### **Overall**

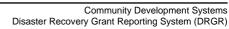
	neepeneisie ergamzatern	
Urgent Need	Harris County	
Program Income Account:		
Getunder1000limit_7.10.2012		
Oreand	Ann 4 (hm) - hm 20, 2040	To Data
Overall	Apr 1 thru Jun 30, 2018	To Date
Total Projected Budget from All Sources	N/A	\$629,433.98
Total Budget	\$0.00	\$629,433.98
Total Obligated	\$0.00	\$629,433.98
Total Funds Drawdown	\$0.00	\$629,433.98
Program Funds Drawdown	\$0.00	\$629,433.98
Program Income Drawdown	\$0.00	\$0.00
Program Income Received	\$0.00	\$0.00
Total Funds Expended	\$10.51	\$629,433.98

Harris County

#### Most Impacted and Distressed Expended Match Contributed

### **Activity Description:**

Contractor shall purchase and install lift station improvements. Construction shall take place at the following locations: Purchase and install a new control panel, manual transfer switch and replace pump and upgrade power supply from single phase to three (3) phase, including all related electrical appurtenances at Randolph Park Lift Station No. 2 and 3 both located at 5150 FM 2351, Friendswood, Texas (Latitude: 29.5453)Longitude: -95.1950); Purchase and install a new control panel and manual transfer switch and replace pump including all related electrical appurtenances at Tom Bass I Park Lift Station No. 2 located at 3602 Fellows Road, Houston, Texas (Latitude: 29.5466\Longitude: -95.1953); Purchase and install a new control panel and manual transfer switch, and shall replace pump and upgrade power supply from single phase to three (3) phase, including all related electrical appurtenances at Tom Bass I Park Lift Station No. 3 located at 3602 Fellows Road in Houston, Texas (Latitude: 29.5456\Longitude: -95.1975); Purchase and install a new control panel and manual transfer switch, and replace pump including all related electrical appurtenances at Tom Bass I Park Lift Station No. 4 located at 3602 Fellows Road in Houston, Texas (Latitude: 29.5903\Longitude: -95.3770); Purchase and install a new control panel, manual transfer switch, and replace pump including all related electrical appurtenances at Tom Bass III Park Lift Station No. 1 at 15108 Cullen Boulevard, Houston, Texas (Latitude: 29.5931\Longitude: -95.3523); Purchase and install a new control panel, manual transfer switch, and replace pump including all related electrical appurtenances at Tom Bass III Park Main Lift Station at 15108 Cullen Boulevard, Houston, Texas (Latitude: 29.5901\Longitude: -95.3554); Purchase and install pump and upgrade power supply to three (3) phase, including all related electrical appurtenances. The lift stations and appurtenances will be installed at eight (8) locations within Duessen Park located at 12303 Sonnier Street in Houston, Texas (Latitude: 29.9045\Longitude: -95.1533); and shall decommission the on-site sewage facility (OSSF) at Crowley Park Sewage Treatment located at 5100 Lauder Road in Houston, Texas and connect to the existing nearby Waste Water Treatment Plant owned and operated by Sunbelt



\$629.433.98

\$0.00

\$0.00



Fresh Water Supply District. Improvements will address direct damage caused by Hurricane Ike.

#### **Location Description:**

Construction shall take place at the following locations: at Randolph Park Lift Station No. 2 and 3 both located at 5150 FM 2351, Friendswood, Texas (Latitude: 29.5453\Longitude: -95.1950); at Tom Bass I Park Lift Station No. 2 located at 3602 Fellows Road, Houston, Texas (Latitude: 29.5466\Longitude: -95.1953); at Tom Bass I Park Lift Station No. 3 located at 3602 Fellows Road in Houston, Texas (Latitude: 29.5456\Longitude: -95.1975); at Tom Bass I Park Lift Station No. 4 located at 3602 Fellows Road in Houston, Texas (Latitude: 29.5456\Longitude: -95.1975); at Tom Bass I Park Lift Station No. 4 located at 3602 Fellows Road in Houston, Texas (Latitude: 29.5903\ Longitude: 95.3770); at Tom Bass III Park Lift Station No. 1 at 15108 Cullen Boulevard, Houston, Texas (Latitude: 29.5901\Longitude: -95.3523); at Tom Bass III Park Main Lift Station at 15108 Cullen Boulevard, Houston, Texas (Latitude: 29.5901\Longitude: -95.3554); at eight (8) locations within Duessen Park located at 12303 Sonnier Street in Houston, Texas (Latitude: 29.9045\Longitude: -95.1533); and decommission the on-site sewage facility (OSSF) at Crowley Park Sewage Treatment located at 5100 Lauder Road in Houston, Texas and connect to the existing nearby Waste Water Treatment Plant owned and operated by Sunbelt Fresh Water Supply District.

#### **Activity Progress Narrative:**

Salary Allocations

#### **Accomplishments Performance Measures**

	This Report Period	<b>Cumulative Actual Total / Expected</b>
	Total	Total
# of public facilities	0	2/16

### **Beneficiaries Performance Measures**

	Beneficiarie	Beneficiaries - Area Benefit Census Method		
	Low	Mod	Total	Low/Mod
# of Persons	0	1033793	1967154	52.55
LMI%:				50.27

### **Activity Locations**

No Activity Locations found.

### **Other Funding Sources Budgeted - Detail**

#### No Other Match Funding Sources Found

#### **Other Funding Sources**

No Other Funding Sources Found Total Other Funding Sources



# DRS010064-1b-Sheldon Road MUD HGAC-GLO#11-314-000-5039

Activitiy Category:	Activity Status:
Construction/reconstruction of water/sewer lines or systems	Under Way
Project Number:	Project Title:
0003	NON-HOUSING
Projected Start Date:	Projected End Date:
09/01/2010	12/31/2018
Benefit Type: Area Benefit (Survey)	Completed Activity Actual End Date:
National Objective:	Responsible Organization:
Low/Mod	Harris County
Program Income Account:	

Apr 1 thru Jun 30, 2018 **To Date Overall** \$148,657.61 **Total Projected Budget from All Sources** N/A **Total Budget** \$0.00 \$148,657.61 **Total Obligated** \$0.00 \$148,657.61 **Total Funds Drawdown** \$0.00 \$148,657.61 \$0.00 **Program Funds Drawdown** \$148,657.61 **Program Income Drawdown** \$0.00 \$0.00 **Program Income Received** \$0.00 \$0.00 **Total Funds Expended** \$10.50 \$148,657.61 Harris County \$10.50 \$148,657.61 \$0.00 \$0.00 Most Impacted and Distressed Expended Match Contributed \$0.00 \$0.00

#### **Activity Description:**

Getunder1000limit\_7.10.2012

Contractor shall purchase and install one (1) one hundred twenty-five kilowatt (125 kW) permanently-affixed, diesel-fueled generator with transfer switch and associated appurtenances. Contractor shall construct a concrete pad for generator mounting and perform site work associated with construction. Construction shall take place at the Sheldon M.U.D Wastewater Treatment Plant located at 9403 Sheldon Road, Houston, Texas. Improvements will address a failure to function caused by Hurricane Ike.

#### **Location Description:**

Construction shall take place in Harris County - Sheldon Woods Wastewater Treatment Plant at 9403 Sheldon Road, Houston, Texas

#### **Activity Progress Narrative:**

Salary Allocations

### **Accomplishments Performance Measures**

	This Report Period	<b>Cumulative Actual Total / Expected</b>
	Total	Total
# of public facilities	0	1/1



	Beneficiaries - Area Benefit Survey Method			
	Low	Mod	Total	Low/Mod
# of Persons	0	1374	1925	71.38
Activity Locations				
No Activity Locations found.				

# **Other Funding Sources Budgeted - Detail**

### No Other Match Funding Sources Found

#### **Other Funding Sources**

No Other Funding Sources Found Total Other Funding Sources



### DRS010064-1b-WCID #21 HGAC-GLO#11-314-000-5039

Activitiy Category: Construction/reconstruction of water/sewer lines or systems
Project Number:
0003 Projected Start Date:
09/01/2010 Benefit Type:
Area Benefit (Survey)
National Objective: Low/Mod
Program Income Account: Getunder1000limit_7.10.2012

**Activity Status:** Under Way **Project Title:** NON-HOUSING **Projected End Date:** 12/31/2018 **Completed Activity Actual End Date:** 

**Responsible Organization:** Harris County

Overall	Apr 1 thru Jun 30, 2018	To Date
Total Projected Budget from All Sources	N/A	\$207,309.68
Total Budget	\$0.00	\$207,309.68
Total Obligated	\$0.00	\$207,309.68
Total Funds Drawdown	\$0.00	\$207,309.68
Program Funds Drawdown	\$0.00	\$207,309.68
Program Income Drawdown	\$0.00	\$0.00
Program Income Received	\$0.00	\$0.00
Total Funds Expended	\$10.50	\$207,309.68
Harris County	\$10.50	\$207,309.68
Most Impacted and Distressed Expended	\$0.00	\$0.00
Match Contributed	\$0.00	\$0.00

### **Activity Description:**

Contractor shall purchase and install one (1) four hundred fifty kilowatt (450 kW) permanently-affixed, diesel-fueled generator with automatic transfer switch and associated appurtenances. Contractor shall construct a concrete pad for generator mounting and perform site work associated with the construction. Construction shall take place at the wastewater treatment plant located at 218 Cedar Lane in Channelview, Texas. Improvements will address a failure to function caused by Hurricane Ike.

#### **Location Description:**

Construction shall take place at WCID NO. 21 WasteWater Treament Plant at 218 Cedar Lane, Channelview, Texas

#### **Activity Progress Narrative:**

Salary Allocations

### **Accomplishments Performance Measures**

	This Report Period	Cumulative Actual Total / Expected
	Total	Total
# of public facilities	0	1/1



	<b>Beneficiaries - Area Benefit Survey Method</b>			
	Low	Mod	Total	Low/Mod
# of Persons	0	5472	8364	65.42
Activity Locations				
No Activity Locations found.				

# **Other Funding Sources Budgeted - Detail**

### No Other Match Funding Sources Found

#### **Other Funding Sources**

No Other Funding Sources Found Total Other Funding Sources



Grantee Activity Number: Activity Title:

### DRS010064-4-HGAC-GLO#11-314-000-5039

Activitiy Category:	Activity Status:
Construction/reconstruction of streets	Under Way
Project Number:	Project Title:
0003	NON-HOUSING
Projected Start Date:	Projected End Date:
09/01/2010	12/31/2018
<b>Benefit Type:</b> Area Benefit (Census)	Completed Activity Actual End Date:
National Objective:	Responsible Organization:
Urgent Need	Harris County
Program Income Account:	

**Overall** Apr 1 thru Jun 30, 2018 **To Date** \$871,758.32 **Total Projected Budget from All Sources** N/A **Total Budget** \$0.00 \$871,758.32 **Total Obligated** \$0.00 \$871,758.32 **Total Funds Drawdown** \$0.00 \$871,758.32 \$0.00 **Program Funds Drawdown** \$871,758.32 **Program Income Drawdown** \$0.00 \$0.00 **Program Income Received** \$0.00 \$0.00 **Total Funds Expended** \$10.51 \$871,758.32 Harris County \$10.51 \$871,758.32 \$0.00 Most Impacted and Distressed Expended \$0.00 Match Contributed \$0.00 \$0.00

#### **Activity Description:**

Getunder1000limit\_7.10.2012

Contractor shall purchase and install a highway traffic signal, three (3) manholes, approximately two and three quarters of a mile (2.75 miles) of underground fiber cable, three (3) ITS controller cabinets, three (3) Model 2070 controller units, three (3) low power assembly units, three (3) battery assembly units, three (3) solar panels, and three (3) light emitting diode (LED) bulbs. Construction shall take place on Spring Cypress at the Skinner, Barker Cypress, and Huffmeister intersections. Improvements will address a failure to function caused by Hurricane Ike.

#### **Location Description:**

Construction shall take place in Harris County, Texas - Spring Cypress at Skinner, Spring Cypress at Baker Cypress, and Spring Cypress at Huffmeister intersections.

#### **Activity Progress Narrative:**

Salary Allocations

#### **Accomplishments Performance Measures**

	This Report Period	Cumulative Actual Total / Expected
	Total	Total
# of Linear feet of Public	0	13000/14520



	Beneficiaries - Area Benefit Census Method			ł
	Low	Mod	Total	Low/Mod
# of Persons	0	1524	10901	13.98
LMI%:				13.98

### **Activity Locations**

No Activity Locations found.

### **Other Funding Sources Budgeted - Detail**

### No Other Match Funding Sources Found

#### **Other Funding Sources**

No Other Funding Sources Found Total Other Funding Sources



## DRS010064-5-Cypress Creek HGAC-GLO#11-314-000-5039

Activitiy Category:	Activity Status:
Construction/reconstruction of streets	Under Way
Project Number:	Project Title:
0003	NON-HOUSING
Projected Start Date:	Projected End Date:
09/01/2010	12/31/2018
Benefit Type: Area Benefit (Census)	Completed Activity Actual End Date:
National Objective:	Responsible Organization:
Urgent Need	Harris County
Program Income Account:	

Apr 1 thru Jun 30, 2018 **Overall To Date Total Projected Budget from All Sources** N/A \$235,748.84 **Total Budget** \$0.00 \$235,748.84 **Total Obligated** \$0.00 \$235,748.84 **Total Funds Drawdown** \$0.00 \$235,748.84 \$0.00 \$235,748.84 **Program Funds Drawdown Program Income Drawdown** \$0.00 \$0.00 **Program Income Received** \$0.00 \$0.00 **Total Funds Expended** \$10.51 \$235,748.84 Harris County \$10.51 \$235,748.84 Most Impacted and Distressed Expended \$0.00 \$0.00 Match Contributed \$0.00 \$0.00

#### **Activity Description:**

Getunder1000limit\_7.10.2012

Contractor shall excavate approximately nine hundred and thirty-six cubic yards (936 c.y.), and perform site preparation. Contractor shall place approximately one hundred to one hundred fifty cubic yards (100 - 150 c.y.) of pour in-place concrete, install sixty-eight linear feet (68 l.f.) of forty-eight-inch (48 in.) diameter Corrugated Metal Pipe (CMP), perform site grading and vegetation stabilization, and perform site work associated with the construction. Improvements will address a failure to function caused by Hurricane Ike. DREF: Category C

Targeted drainage improvements will reduce risk of flood damage to households in Cypress Creek.

#### **Location Description:**

Construction shall take place within Mercer Park as part of the Cypress Creek Drainage Project located at 22306 Aldine Westfield Road in Houston, Texas, Harris County.

#### **Activity Progress Narrative:**

Salary Allocations

#### **Accomplishments Performance Measures**



Cumulative Actual Total / Expected Total



# of Linear feet of Public	0	45/68
Activity funds eligible for DREF	0	0/220263

	Beneficiaries - Area Benefit Census Method			
	Low	Mod	Total	Low/Mod
# of Persons	0	201469	519959	38.75
LMI%:				38.7

# **Activity Locations**

No Activity Locations found.

### **Other Funding Sources Budgeted - Detail**

### No Other Match Funding Sources Found

#### **Other Funding Sources**

No Other Funding Sources Found Total Other Funding Sources



# DRS010064-5-Spring Creek HGAC-GLO#11-314-000-5039

a . . .

.

00 0040

Activitiy Category:	Activity Status:
Construction/reconstruction of streets	Under Way
Project Number:	Project Title:
0003	NON-HOUSING
Projected Start Date:	Projected End Date:
09/01/2010	12/31/2018
Benefit Type: Area Benefit (Census)	Completed Activity Actual End Date:
National Objective:	Responsible Organization:
Urgent Need	Harris County
Program Income Account:	

Getunder1000limit\_7.10.2012

Overall	Apr 1 thru Jun 30, 2018	To Date
Total Projected Budget from All Sources	N/A	\$113,722.89
Total Budget	\$0.00	\$113,722.89
Total Obligated	\$0.00	\$113,722.89
Total Funds Drawdown	\$0.00	\$113,722.89
Program Funds Drawdown	\$0.00	\$113,722.89
Program Income Drawdown	\$0.00	\$0.00
Program Income Received	\$0.00	\$0.00
Total Funds Expended	\$10.51	\$113,722.89
Harris County	\$10.51	\$113,722.89
Most Impacted and Distressed Expended	\$0.00	\$0.00
Match Contributed	\$0.00	\$0.00

#### **Activity Description:**

Contractor shall perform site preparation including installation of temporary fencing, place approximately fifteen to twenty-five cubic yards (15-25 s.y.) of concrete headwall and toewall, twenty to thirty square yards (20-30 s.y.) of concrete slab, sixty to eighty square yards (60-80 s.y.) of slope paving, twenty to thirty-five linear feet (20-35 l.f.) of reinforced concrete pipe culvert, forty to sixty square yards (40-60 s.y.) of riprap, sixty-five to eighty-five square yards (65-85 s.y.) of crushed aggregate base, hydro-mulch, and a construction access drive. Contractor shall excavate thirty to fifty cubic yards (30-50 c.y.) of material and place fifteen to twenty-five cubic yards (15-25 c.y.) of borrow material. Construction shall take place at the Jesse H. Jones Park and Nature Center located at 20634 Kenswick Drive, Humble, Harris County, Texas 77338. Proposed improvements will increase the capacity of the storm sewer and reduce flooding. Improvements will address a failure to function caused by Hurricane Ike.

### **Location Description:**

Construction shall take place at Harris County, Texas - Jesse H. Jones Park and Nature Center located at 20634 Kenswick Drive, Humble, Texas 77338.

### **Activity Progress Narrative:**

Salary Allocations



### **Accomplishments Performance Measures**

	This Report Period	Cumulative Actual Total / Expected
	Total	Total
# of Linear feet of Public	0	1/35

### **Beneficiaries Performance Measures**

	Beneficiaries - Area Benefit Census Method			
	Low	Mod	Total	Low/Mod
# of Persons	0	153015	455287	33.61

LMI%:	34.05
-------	-------

### **Activity Locations**

No Activity Locations found.

# **Other Funding Sources Budgeted - Detail**

### No Other Match Funding Sources Found

**Other Funding Sources** 

No Other Funding Sources Found Total Other Funding Sources





# DRS010064-5-Taylor Lake Village HGAC-GLO#11-314-000-5039

Activitiy Category:	Activity Status:
Construction/reconstruction of streets	Under Way
Project Number:	Project Title:
0003	NON-HOUSING
Projected Start Date:	Projected End Date:
09/01/2010	12/31/2018
Benefit Type: Area Benefit (Census)	Completed Activity Actual End Date:
National Objective:	Responsible Organization:
Low/Mod	Harris County
Program Income Account:	

Getunder1000limit\_7.10.2012

Overall	Apr 1 thru Jun 30, 2018	To Date
Total Projected Budget from All Sources	N/A	\$229,474.68
Total Budget	\$0.00	\$229,474.68
Total Obligated	\$0.00	\$229,474.68
Total Funds Drawdown	\$0.00	\$229,474.68
Program Funds Drawdown	\$0.00	\$229,474.68
Program Income Drawdown	\$0.00	\$0.00
Program Income Received	\$0.00	\$0.00
Total Funds Expended	\$10.51	\$229,474.68
Harris County	\$10.51	\$229,474.68
Most Impacted and Distressed Expended	\$0.00	\$0.00
Match Contributed	\$0.00	\$0.00

#### **Activity Description:**

Contractor shall remove and dispose of thirty-seven (37) inlets, approximately five hundred fifty square yards (550 s.y.) of reinforced concrete pavement, and two hundred seventy-nine linear feet (279 l.f.) of reinforced concrete curb. Contractor shall also purchase and install thirty-nine (39) Type BB inlets and related appurtenances, place approximately one hundred ninetyeight cubic yards (198 c.y.) of crushed stone/concrete stabilization, two hundred eighty linear feet (280 l.f.) of six-inch (6 in.) reinforced concrete curb, and five hundred fifty square yards (550 s.y.) of eight-inch (8 in.) reinforced concrete pavement. Construction shall take place as part of the Clear Lake Forrest Inlet Improvement Project in the City of Taylor Lake Village. Improvements will address a failure to function caused by Hurricane Ike. DREF:

Category C

Targeted drainage improvements will reduce risk of flood damage to low-and-moderate income households Taylor Lake Village. GLO#11-314-000-5039

### **Location Description:**

Construction shall take place as part of the Clear Lake Forrest Inlet Improvement Project in the City of Taylor Lake Village, Harris County, Texas.

#### **Activity Progress Narrative:**

Salary Allocations



# **Accomplishments Performance Measures**

	This Report Period	<b>Cumulative Actual Total / Expected</b>
	Total	Total
# of Linear feet of Public	0	280/559

### **Beneficiaries Performance Measures**

	Beneficiaries -	Beneficiaries - Area Benefit Census Method			
	Low	Mod	Total	Low/Mod	
# of Persons	0	142	2250	6.31	
LMI%:				93.7	

### **Activity Locations**

No Activity Locations found.

# **Other Funding Sources Budgeted - Detail**

### No Other Match Funding Sources Found

#### **Other Funding Sources**

No Other Funding Sources Found Total Other Funding Sources





### DRS010064-6-Bayland HGAC-GLO#11-314-000-5039

Activitiy Category:
Acquisition, construction, reconstruction of public facilities
Project Number:
0003
Projected Start Date:
09/01/2010
<b>Benefit Type:</b> Area Benefit (Census)
National Objective:

Low/Mod

Activity Status: Under Way Project Title: NON-HOUSING Projected End Date: 12/31/2018 Completed Activity Actual End Date:

**Responsible Organization:** Harris County

Overall	Apr 1 thru Jun 30, 2018	To Date
Total Projected Budget from All Sources	N/A	\$201,604.87
Total Budget	\$0.00	\$201,604.87
Total Obligated	\$0.00	\$201,604.87
Total Funds Drawdown	\$0.00	\$201,604.87
Program Funds Drawdown	\$0.00	\$201,604.87
Program Income Drawdown	\$0.00	\$0.00
Program Income Received	\$0.00	\$0.00
Total Funds Expended	\$10.51	\$201,604.87
Harris County	\$10.51	\$201,604.87
Most Impacted and Distressed Expended	\$0.00	\$0.00
Match Contributed	\$0.00	\$0.00

#### **Activity Description:**

Contractor shall purchase and install one (1) four hundred to six hundred kilowatt (400 - 600 kW) permanently-affixed, dieselfueled generator with automatic transfer switch, sound attenuating enclosure, auxiliary fuel tank, fencing as needed, and associated appurtenances. Grantee shall construct a concrete pad for generator mounting and perform site work associated with construction. Construction shall take place at the Bayland Community Center located at 6400 Bissonnet Street, in Houston, Texas. Installation of the backup generator will ensure continuous operation of the community center as a shelter facility for emergency events. Improvements shall address a failure to function caused by Hurricane Ike.

### **Location Description:**

Construction shall take place at the Bayland Community Center located at 6400 Bissonnet Street, in Houston, Harris County, Texas

### **Activity Progress Narrative:**

Salary Allocations



### **Accomplishments Performance Measures**

	This Report Period	Cumulative Actual Total / Expected
	Total	Total
# of public facilities	0	1/1

### **Beneficiaries Performance Measures**

	Beneficiaries - Area Benefit Census Method			
	Low	Mod	Total	Low/Mod
# of Persons	0	212902	397001	53.63

LMI%:

### **Activity Locations**

No Activity Locations found.

# **Other Funding Sources Budgeted - Detail**

# No Other Match Funding Sources Found

**Other Funding Sources** 

No Other Funding Sources Found Total Other Funding Sources



Activitiy Category:	Activity Status:
Acquisition, construction, reconstruction of public facilities	Under Way
Project Number:	Project Title:
0003	NON-HOUSING
Projected Start Date:	Projected End Date:
09/01/2010	12/31/2018
Benefit Type: Area Benefit (Census)	Completed Activity Actual End Date:
National Objective:	Responsible Organization:
Low/Mod	Harris County
<b>_</b>	

**Program Income Account:** Getunder1000limit\_7.10.2012

# Overall

Overall	Apr 1 thru Jun 30, 2018	To Date
Total Projected Budget from All Sources	N/A	\$499,540.46
Total Budget	\$0.00	\$499,540.46
Total Obligated	\$0.00	\$499,540.46
Total Funds Drawdown	\$0.00	\$499,540.46
Program Funds Drawdown	\$0.00	\$499,540.46
Program Income Drawdown	\$0.00	\$0.00
Program Income Received	\$0.00	\$0.00
Total Funds Expended	\$10.51	\$499,540.46
Harris County	\$10.51	\$499,540.46
Most Impacted and Distressed Expended	\$0.00	\$0.00
Match Contributed	\$0.00	\$0.00

#### **Activity Description:**

Contractor shall purchase and install, at each of three (3) locations, one (1) one hundred to two hundred kilowatt (100-200 kW) permanently-affixed, diesel-fueled generator with transfer switch and associated appurtenances. Contractor shall construct concrete pads for generator mounting and perform site work associated with construction. Construction shall take place at the following locations within Precinct No. 1: Lincoln Park at 979 Grenshaw Street, Houston, Texas (Latitude: 29.8802\Longitude: -95.4247), Finnigan Park at 4900 Providence Street, Houston, Texas (Latitude: 29.7694\Longitude: -95.3196) and Alexander Deussen Park Community Center at 12303 Sonnier Street, Houston, Texas. Improvements will address a failure to function caused by Hurricane Ike.

### **Location Description:**

Construction shall take place at the Harris County Precinct #1 locations: Lincoln Park at 979 Grenshaw Street, Houston, Texas (Latitude: 29.8802\Longitude: -95.4247), Finnigan Park at 4900 Providence Street, Houston, Texas (Latitude: 29.7694\Longitude: -95.3196) and Alexander Deussen Park Community Center at 12303 Sonnier Street, Houston, Texas.

#### **Activity Progress Narrative:**

Salary Allocations



### **Accomplishments Performance Measures**

	This Report Period	Cumulative Actual Total / Expected
	Total	Total
# of public facilities	0	13007/3

### **Beneficiaries Performance Measures**

	Beneficiaries	Beneficiaries - Area Benefit Census Method			
	Low	Mod	Total	Low/Mod	
# of Persons	0	196331	418599	46.90	

### **Activity Locations**

LMI%:

No Activity Locations found.

# **Other Funding Sources Budgeted - Detail**

### No Other Match Funding Sources Found

**Other Funding Sources** 

No Other Funding Sources Found Total Other Funding Sources Amount

53.4



# Activitiy Category: Acquisition, construction, reconstruction of public facilities Project Number: 0003 Projected Start Date: 09/01/2010 Benefit Type: Area Benefit (Census) National Objective: Low/Mod Program Income Account:

Getunder1000limit\_7.10.2012

Activity Status: Under Way Project Title: NON-HOUSING Projected End Date: 12/31/2018 Completed Activity Actual End Date:

Responsible Organization:

Harris County

Overall	Apr 1 thru Jun 30, 2018	To Date
Total Projected Budget from All Sources	N/A	\$2,625,047.70
Total Budget	\$0.00	\$2,625,047.70
Total Obligated	\$0.00	\$2,625,047.70
Total Funds Drawdown	\$0.00	\$2,625,047.70
Program Funds Drawdown	\$0.00	\$2,625,047.70
Program Income Drawdown	\$0.00	\$0.00
Program Income Received	\$0.00	\$0.00
Total Funds Expended	\$10.51	\$2,625,047.70
Harris County	\$10.51	\$2,625,047.70
Most Impacted and Distressed Expended	\$0.00	\$0.00
Match Contributed	\$0.00	\$0.00

### **Activity Description:**

Contractor shall perform between sixteen thousand five hundred and seventeen thousand five hundred square feet (16,500-17,500 s.f.) of demolition, restore existing front and side exterior facades, and construct a new nine to ten thousand square foot (9,000-10,000 s.f.) building within restored facades, including mechanical, plumbing, electrical, and associated facilities. Contractor shall perform approximately three thousand to three thousand five hundred square yards (3,000-3,500 s.y.) of parking lot paving and make improvements to the drainage, utilities, and landscaping. Grantee shall purchase and install one (1) seventy five to one-hundred kilowatt (75-100 kW) permanently-affixed, diesel-fueled generator with transfer switch and associated appurtenances. Contractor shall construct a concrete pad for generator mounting and perform site work associated with construction. Construction shall take place at the community center located at 2102 South Street, in Houston, Texas. The proposed improvements will ensure continuous operation of the community center. Improvements will address direct damage caused by Hurricane Ike.

### **Location Description:**

Construction shall take place at the community center located at 2102 South Street, in Houston, Harris County, Texas.

### Activity Progress Narrative:

Salary Allocations



# **Accomplishments Performance Measures**

	This Report Period	<b>Cumulative Actual Total / Expected</b>
	Total	Total
# of public facilities	0	1/1

### **Beneficiaries Performance Measures**

	Beneficiaries	Beneficiaries - Area Benefit Census Method		
	Low	Mod	Total	Low/Mod
# of Persons	0	28646	44113	64.94
LMI%:				57.49

# **Activity Locations**

No Activity Locations found.

# **Other Funding Sources Budgeted - Detail**

### No Other Match Funding Sources Found

#### **Other Funding Sources**

No Other Funding Sources Found Total Other Funding Sources



## DRS010064-6-Precinct #3 HGAC-GLO#11-314-000-5039

Ame 4 them. Iven 20, 2040

Activitiy Category:	Activity Status:
Acquisition, construction, reconstruction of public facilities	Under Way
Project Number:	Project Title:
0003	NON-HOUSING
Projected Start Date:	Projected End Date:
09/01/2010	12/31/2018
Benefit Type: Area Benefit (Census)	Completed Activity Actual End Date:
National Objective:	Responsible Organization:
Low/Mod	Harris County

#### **Program Income Account:** Getunder1000limit\_7.10.2012

Overall	Apr 1 thru Jun 30, 2018	To Date
Total Projected Budget from All Sources	N/A	\$172,477.27
Total Budget	\$0.00	\$172,477.27
Total Obligated	\$0.00	\$172,477.27
Total Funds Drawdown	\$0.00	\$172,477.27
Program Funds Drawdown	\$0.00	\$172,477.27
Program Income Drawdown	\$0.00	\$0.00
Program Income Received	\$0.00	\$0.00
Total Funds Expended	\$10.51	\$172,477.27
Harris County	\$10.51	\$172,477.27
Most Impacted and Distressed Expended	\$0.00	\$0.00
Match Contributed	\$0.00	\$0.00

### **Activity Description:**

Contractor shall purchase and install one (1) one hundred twenty-five kilowatt (125 kW) permanently-affixed, diesel-fueled generator, with automatic transfer switch, sound enclosure, fuel tank, and associated appurtenances. Contractor shall construct a concrete pad for generator mounting and perform site work associated with construction. Construction shall take place at the Sosa Community Center located at 1414 Wirt Road, in Houston, Texas. Installation of the backup generator will ensure continuous operation of the community center as a shelter facility for emergency events. Improvements will address a failure to function caused by Hurricane Ike. GLO#11-314-000-5039.

### **Location Description:**

Construction shall take place at the Sosa Community Center located at 1414 Wirt Road in Houston, Harris County, Texas.

### **Activity Progress Narrative:**

Salary Allocations

To Date



### **Accomplishments Performance Measures**

	This Report Period	Cumulative Actual Total / Expected
	Total	Total
# of public facilities	0	1/1

### **Beneficiaries Performance Measures**

	Beneficiarie	<b>Beneficiaries - Area Benefit Census Method</b>		
	Low	Mod	Total	Low/Mod
# of Persons	0	11378	19250	59.11
LMI%:				59.1

## **Activity Locations**

No Activity Locations found.

# **Other Funding Sources Budgeted - Detail**

### No Other Match Funding Sources Found

#### **Other Funding Sources**

No Other Funding Sources Found Total Other Funding Sources



## DRS010064-6-Sylvan Beach HGAC-GLO#11-314-000-5039

a 4 Abarry June 20, 2040

Activitiy Category:	Activity Status:
Acquisition, construction, reconstruction of public facilities	Under Way
Project Number:	Project Title:
0003	NON-HOUSING
Projected Start Date:	Projected End Date:
09/01/2010	12/31/2018
Benefit Type: Area Benefit (Census)	Completed Activity Actual End Date:
National Objective:	Responsible Organization:
Urgent Need	Harris County

#### **Program Income Account:** Getunder1000limit\_7.10.2012

Overall	Apr 1 thru Jun 30, 2018	To Date
Total Projected Budget from All Sources	N/A	\$5,579,600.24
Total Budget	\$0.00	\$5,579,600.24
Total Obligated	\$0.00	\$5,579,600.24
Total Funds Drawdown	\$0.00	\$5,579,600.24
Program Funds Drawdown	\$0.00	\$5,579,600.24
Program Income Drawdown	\$0.00	\$0.00
Program Income Received	\$0.00	\$0.00
Total Funds Expended	\$10.51	\$5,579,600.24
Harris County	\$10.51	\$5,579,600.24
Most Impacted and Distressed Expended	\$0.00	\$0.00
Match Contributed	\$0.00	\$0.00

### **Activity Description:**

Contractor shall rehab utilities, repair or replace roofing materials, rehab building pilings and replace deck, rehab or replace floor, perform mold abatement in HVAC if necessary, rehab interior walls, replace windows, replace electrical as required to bring building up to code, rehab building exterior and deck, install permanent fixtures, repair or install plumbing and HVAC as needed, and perform site work associated with construction. The building will be used as a fully functional neighborhood facility. Construction shall take place at 400 N. Bayshore Drive, La Porte, Texas. Rehabilitation of this facility will ensure an adequate civic center for the County. Improvements will address direct damage caused by Hurricane Ike. GLO#11-314-000-5039

### **Location Description:**

Construction shall take place at 400 N. Bayshore Drive, La Porte, Texas.

#### **Activity Progress Narrative:**

Salary Allocations

### **Accomplishments Performance Measures**

**This Report Period** 

Total

**Cumulative Actual Total / Expected** Total

To Date



	Beneficiarie	<b>Beneficiaries - Area Benefit Census Method</b>		
	Low	Mod	Total	Low/Mod
# of Persons	0	4293	9421	45.57
LMI%:				45.6

### **Activity Locations**

No Activity Locations found.

# **Other Funding Sources Budgeted - Detail**

### No Other Match Funding Sources Found

#### **Other Funding Sources**

No Other Funding Sources Found Total Other Funding Sources



# DRS010064-6-Tejano Center HGAC-GLO#11-314-000-5039

Activitiy Category:	Activity Status:
Acquisition, construction, reconstruction of public facilities	Under Way
Project Number:	Project Title:
0003	NON-HOUSING
Projected Start Date:	Projected End Date:
09/01/2010	12/31/2018
Benefit Type: Area Benefit (Census)	Completed Activity Actual End Date:
National Objective:	Responsible Organization:
Low/Mod	Harris County

#### Program Income Account: Getunder1000limit\_7.10.2012

Overall	Apr 1 thru Jun 30, 2018	To Date
Total Projected Budget from All Sources	N/A	\$896,290.28
Total Budget	\$0.00	\$896,290.28
Total Obligated	\$0.00	\$896,290.28
Total Funds Drawdown	\$0.00	\$896,290.28
Program Funds Drawdown	\$0.00	\$896,290.28
Program Income Drawdown	\$0.00	\$0.00
Program Income Received	\$0.00	\$0.00
Total Funds Expended	\$10.51	\$896,290.28
Harris County	\$10.51	\$896,290.28
Most Impacted and Distressed Expended	\$0.00	\$0.00
Match Contributed	\$0.00	\$0.00

### **Activity Description:**

Contractor shall purchase and install one (1) seven hundred twenty-five kilowatt (725 kW) permanently-affixed, natural gasfueled generator, with automatic transfer switch, building enclosure, and associated appurtenances. Contractor shall construct a concrete pad for generator mounting and perform site work associated with construction. Construction shall take place at the Tejano Center located at 2950 Broadway, in Houston, Texas. Improvements will address a failure to function caused by Hurricane Ike. GLO#11-314-000-5039.

### **Location Description:**

Construction shall take place at the Tejano Center located at 2950 Broadway in Houston, Texas.

### **Activity Progress Narrative:**

Salary Allocations

# **Accomplishments Performance Measures**

	This Report Period	<b>Cumulative Actual Total / Expected</b>
	Total	Total
# of public facilities	0	1/1



	Beneficiarie	Beneficiaries - Area Benefit Census Method		
	Low	Mod	Total	Low/Mod
# of Persons	0	5278	7556	69.85
LMI%:				98.3

### **Activity Locations**

No Activity Locations found.

### **Other Funding Sources Budgeted - Detail**

### No Other Match Funding Sources Found

#### **Other Funding Sources**

No Other Funding Sources Found Total Other Funding Sources



## DRS010064-9-Cypress Creek HGAC-GLO#11-314-000-5039

Activitiy Category:	Activity Status:
Acquisition, construction, reconstruction of public facilities	Under Way
Project Number:	Project Title:
0003	NON-HOUSING
Projected Start Date:	Projected End Date:
09/01/2010	12/31/2018
Benefit Type: Area Benefit (Census)	Completed Activity Actual End Date:
National Objective:	Responsible Organization:
Urgent Need	Harris County

**Program Income Account:** Getunder1000limit\_7.10.2012

#### Overall

Overall	Apr 1 thru Jun 30, 2018	To Date
Total Projected Budget from All Sources	N/A	\$218,155.84
Total Budget	\$0.00	\$218,155.84
Total Obligated	\$0.00	\$218,155.84
Total Funds Drawdown	\$0.00	\$218,155.84
Program Funds Drawdown	\$0.00	\$218,155.84
Program Income Drawdown	\$0.00	\$0.00
Program Income Received	\$0.00	\$0.00
Total Funds Expended	\$10.51	\$218,155.84
Harris County	\$10.51	\$218,155.84
Most Impacted and Distressed Expended	\$0.00	\$0.00
Match Contributed	\$0.00	\$0.00

#### **Activity Description:**

Contractor shall purchase and install a trail with a stairway and ramp landing that incorporate a Gabian Wall and Mattress and energy dissipators. Construction shall take place within Mercer Park as part of the Cypress Creek Drainage Project located at 22306 Aldine Westfield Road, in Houston, Texas. Improvements will address a failure to function caused by Hurricane Ike.

#### **Location Description:**

Construction shall take place within Mercer Park as part of the Cypress Creek Drainage Project located at 22306 Aldine Westfield Drive, Houston, Texas.

#### **Activity Progress Narrative:**

Salary Allocations

### **Accomplishments Performance Measures**

	This Report Period	Cumulative Actual Total / Expected
	Total	Total
# of Properties	0	0/1



	Beneficiaries	Beneficiaries - Area Benefit Census Method		
	Low	Mod	Total	Low/Mod
# of Persons	0	201469	519959	38.75
LMI%:				38.7

### **Activity Locations**

No Activity Locations found.

### **Other Funding Sources Budgeted - Detail**

### No Other Match Funding Sources Found

#### **Other Funding Sources**

No Other Funding Sources Found Total Other Funding Sources Amount

142



Grantee Activity Number: Activity Title:

### DRS010099-4-HGAC-GLO#11-316-000-5075

Activitiy Category:	Activity Status:
Construction/reconstruction of streets	Under Way
Project Number:	Project Title:
0003	NON-HOUSING
Projected Start Date:	Projected End Date:
09/01/2010	12/31/2018
<b>Benefit Type:</b> Area Benefit (Census)	Completed Activity Actual End Date:
National Objective:	Responsible Organization:
Low/Mod	Liberty County

Overall	Apr 1 thru Jun 30, 2018	To Date
Total Projected Budget from All Sources	N/A	\$909,195.68
Total Budget	\$0.00	\$909,195.68
Total Obligated	\$0.00	\$909,195.68
Total Funds Drawdown	(\$1,600.00)	\$842,208.58
Program Funds Drawdown	(\$1,600.00)	\$842,208.58
Program Income Drawdown	\$0.00	\$0.00
Program Income Received	\$0.00	\$0.00
Total Funds Expended	\$0.00	\$843,808.58
Most Impacted and Distressed Expended	\$0.00	\$0.00
Match Contributed	\$0.00	\$0.00

#### **Activity Description:**

Contractor shall refurbish and redirect a county road away from an encroaching river by constructing a new road. Contractor shall conduct three thousand two hundred thirty-nine square yards (3,239 s.y.) of earthwork and sub-grade preparation, and two thousand eight hundred fifty-four square yards (2,854 s.y.) of new paving with ditches. Contractor shall refurbish approximately nine hundred sixty-five square yards (965 s.y.) of the existing roadway approaches and perform site work associated with the construction. Construction shall take place on County Road 2331 from the City of Dayton Lakes entrance to one thousand linear feet (1,000 l.f.) west. Improvements will address a failure to function caused by Hurricane Ike.

#### **Location Description:**

Construction shall take place on County Road 2331 from the City of Dayton Lakes entrance to one thousand linear feet (1,000 l.f.) west.

### **Activity Progress Narrative:**

During the reporting period, the grant closeout was submitted to GLO for review

### **Accomplishments Performance Measures**

This Report Period Total Cumulative Actual Total / Expected Total



	Beneficiarie	Beneficiaries - Area Benefit Census Method		
	Low	Mod	Total	Low/Mod
# of Persons	0	69	103	66.99
LMI%:				66.99

### **Activity Locations**

No Activity Locations found.

### **Other Funding Sources Budgeted - Detail**

### No Other Match Funding Sources Found

#### **Other Funding Sources**

No Other Funding Sources Found Total Other Funding Sources Amount



144



# DRS010164-10-DETCOG-GLO#10-5192-000-5175

Activitiy Category:
Acquisition, construction, reconstruction of public facilities
Project Number:
0003
Projected Start Date:
06/01/2010
<b>Benefit Type:</b> Area Benefit (Census)
National Objective:

Low/Mod

Activity Status: Under Way Project Title: NON-HOUSING Projected End Date: 12/31/2018 Completed Activity Actual End Date:

Responsible Organization:

San Jacinto County

Overall	Apr 1 thru Jun 30, 2018	To Date
Total Projected Budget from All Sources	N/A	\$340,737.51
Total Budget	\$0.00	\$340,737.51
Total Obligated	\$0.00	\$340,737.51
Total Funds Drawdown	\$0.00	\$322,378.91
Program Funds Drawdown	\$0.00	\$322,378.91
Program Income Drawdown	\$0.00	\$0.00
Program Income Received	\$0.00	\$0.00
Total Funds Expended	\$703.36	\$322,378.91
San Jacinto County	\$703.36	\$322,378.91
Most Impacted and Distressed Expended	\$0.00	\$0.00
Match Contributed	\$0.00	\$0.00

#### **Activity Description:**

Contractor shall purchase and install at each of six (6) locations, a permanently-affixed generator with manual or automatic transfer switches and associated appurtenances. Contractor shall construct concrete pads for generator mounting and perform site work associated with construction. Construction shall take place at the following locations: one (1) forty kilowatt (40 kW) permanently-affixed, diesel-fueled generator with manuel transfer switch at the Shepherd VFD located at 3101 US Highway 59 in Shepherd, Texas; one (1) forty kilowatt (40 kW) permanently-affixed, propane-fueled generator with automatic transfer switch at the Camilla VFD located at 609 F.M. 3278 in Coldspring, Texas; one (1) thirty kilowatt (30 kW) permanently-affixed, propane-fueled generator with automatic transfer switch at the Cape Royale VFD located at 8 Sales Drive in Coldspring, Texas; one (1) forty kilowatt (40 kW) permanently-affixed, propane-fueled generator with manual transfer switch at the Oakhurst VFD located at 990 U.S. Highway 990 West in Oakhurst, Texas; one (1) forty kilowatt (40 kW) permanently-affixed, propane-fueled generator with automatic transfer switch at the Point Blank VFD located at 30 Cove Drive in Point Blank, Texas; and one (1) forty kilowatt (40 kW) permanently-affixed, propane-fueled generator with manual transfer switch at the Waterwood VFD located at 24520 Pecan Tree Lane in Huntsville, Texas. Improvements will address a failure to function caused by Hurricane lke.

## **Location Description:**

Construction shall take place at the following 6 locations: at the Shepherd VFD located at 3101 US Highway 59 in Shepherd, Texas; at the Camilla VFD located at 609 F.M. 3278 in Coldspring, Texas; at the Cape Royale VFD located at 8 Sales Drive in Coldspring, Texas; at the Oakhurst VFD located at 990 U.S. Highway 990 West in Oakhurst, Texas; at the Point Blank VFD located at 30 Cove Drive in Point Blank, Texas; and at the Waterwood VFD located at 24520 Pecan Tree Lane in Huntsville, Texas.



#### Activity Progress Narrative:

Salary Allocations

## **Accomplishments Performance Measures**

	This Report Period	<b>Cumulative Actual Total / Expected</b>
	Total	Total
# of public facilities	0	7/6

#### **Beneficiaries Performance Measures**

	Beneficiarie	Beneficiaries - Area Benefit Census Method		
	Low	Mod	Total	Low/Mod
# of Persons	0	12212	22102	55.25
LMI%:				

# **Activity Locations**

No Activity Locations found.

# **Other Funding Sources Budgeted - Detail**

## No Other Match Funding Sources Found

#### **Other Funding Sources**

No Other Funding Sources Found Total Other Funding Sources Amount



146



# DRS010164-1b-DETCOG-GLO#10-5192-000-5175

Activitiy Category:
Construction/reconstruction of water/sewer lines or systems
Project Number:
0003
Projected Start Date:
06/01/2010
<b>Benefit Type:</b> Area Benefit (Census)
National Objective:

Low/Mod

Activity Status: Under Way Project Title: NON-HOUSING Projected End Date: 12/31/2018 Completed Activity Actual End Date:

**Responsible Organization:** San Jacinto County

Overall	Apr 1 thru Jun 30, 2018	To Date
Total Projected Budget from All Sources	N/A	\$128,962.11
Total Budget	\$0.00	\$128,962.11
Total Obligated	\$0.00	\$128,962.11
Total Funds Drawdown	\$0.00	\$110,603.51
Program Funds Drawdown	\$0.00	\$110,603.51
Program Income Drawdown	\$0.00	\$0.00
Program Income Received	\$0.00	\$0.00
Total Funds Expended	\$703.36	\$110,603.51
San Jacinto County	\$703.36	\$110,603.51
Most Impacted and Distressed Expended	\$0.00	\$0.00
Match Contributed	\$0.00	\$0.00

#### **Activity Description:**

Contractor shall purchase and install a permanently-affixed thirty-five kilowatt (35 kW) propane-fueled generator with automatic transfer switch and associated appurtenances. Contractor shall construct a concrete pad for generator mounting and perform site work associated with construction. Construction shall take place at Lake Oak Landing Sewer Treatment Plant located in Reserve F of Lake Oak Landing Subdivision, between 301 and 311 Lake Oak Boulevard in Coldspring, Texas. Improvements will address a failure to function caused by Hurricane Ike.

#### **Location Description:**

Construction shall take place at Lake Oak Landing Sewer Treatment Plant located in Reserve F of Lake Oak Landing Subdivision, between 301 and 311 Lake Oak Boulevard in Coldspring, Texas.

#### **Activity Progress Narrative:**

Salary Allocations

## **Accomplishments Performance Measures**

	This Report Period	Cumulative Actual Total / Expected
	Total	Total
# of public facilities	0	1/1



	Beneficiaries - Area Benefit Census Method			
	Low	Mod	Total	Low/Mod
# of Persons	0	12212	22102	55.25

LMI%:

# **Activity Locations**

No Activity Locations found.

# **Other Funding Sources Budgeted - Detail**

# No Other Match Funding Sources Found

#### **Other Funding Sources**

No Other Funding Sources Found Total Other Funding Sources



Activitiy Category:
Acquisition, construction, reconstruction of public facilities
Project Number:
0003
Projected Start Date:
06/01/2010
Benefit Type:

Area Benefit (Census)

# National Objective:

Low/Mod

. . .

Activity Status: Under Way Project Title: NON-HOUSING Projected End Date: 12/31/2018 Completed Activity Actual End Date:

#### **Responsible Organization:** San Jacinto County

,

Overall	Apr 1 thru Jun 30, 2018	To Date
Total Projected Budget from All Sources	N/A	\$3,574,319.60
Total Budget	\$0.00	\$3,574,319.60
Total Obligated	\$0.00	\$3,574,319.60
Total Funds Drawdown	\$135,316.23	\$3,128,708.28
Program Funds Drawdown	\$135,316.23	\$3,128,708.28
Program Income Drawdown	\$0.00	\$0.00
Program Income Received	\$0.00	\$0.00
Total Funds Expended	\$329,596.73	\$3,128,708.28
San Jacinto County	\$329,596.73	\$3,077,054.91
Most Impacted and Distressed Expended	\$0.00	\$0.00
Match Contributed	\$0.00	\$0.00

## **Activity Description:**

Contractor shall harden approximately ten thousand square feet (10,000 s.f.) of a new emergency shelter building to include new interior finish out; necessary plumbing system; apply new paint; electrical systems; telecommunications systems; Heating, Ventilating, and Air Conditioning (energy star-HVAC) system; ADA compliant kitchen and restroom facilities; and perform site work associated with construction. In addition, Contractor shall purchase and install a one hundred seventy-five to two hundred fifty kilowatt (175 kW - 250 kW) permanently-affixed, diesel-fueled generator with automatic transfer switch and associated appurtenances. Contractor shall construct concrete pad for generator mounting and perform site work associated with construction shall take place at the community center at 51 East Pine Avenue, in Coldspring, Texas on property owned by the County of San Jacinto. Hardening of the facility will ensure an adequate public shelter for the county. Improvements will address a failure to function of the shelter system due to Hurricane Ike.

## **Location Description:**

Construction shall take place south of W. Pine Street between Live Oak Street and S.H.150 in Coldspring, Texas, on property owned by the County of San Jacinto.

## **Activity Progress Narrative:**

Salary Allocations



## **Accomplishments Performance Measures**

	This Report Period	<b>Cumulative Actual Total / Expected</b>
	Total	Total
# of public facilities	0	1/1

## **Beneficiaries Performance Measures**

	Beneficiaries - Area Benefit Census Method			
	Low	Mod	Total	Low/Mod
# of Persons	0	12212	22102	55.25

LMI%:	55.25
-------	-------

## **Activity Locations**

No Activity Locations found.

# **Other Funding Sources Budgeted - Detail**

# No Other Match Funding Sources Found

**Other Funding Sources** 

No Other Funding Sources Found Total Other Funding Sources



Ame 4 them. Iven 20, 2040

Activitiy Category:	Activity Status:
Acquisition, construction, reconstruction of public facilities	Under Way
Project Number:	Project Title:
0003	NON-HOUSING
Projected Start Date:	Projected End Date:
11/01/2009	12/31/2018
Benefit Type: Area Benefit (Census)	Completed Activity Actual End Date:
National Objective:	Responsible Organization:
Urgent Need	Trinity County

**Program Income Account:** newacct04112013

#### 

Overall	Apr 1 thru Jun 30, 2018	To Date
Total Projected Budget from All Sources	N/A	\$144,377.19
Total Budget	\$0.00	\$144,377.19
Total Obligated	\$0.00	\$144,377.19
Total Funds Drawdown	\$0.00	\$143,053.99
Program Funds Drawdown	\$0.00	\$143,053.99
Program Income Drawdown	\$0.00	\$0.00
Program Income Received	\$0.00	\$0.00
Total Funds Expended	\$14.69	\$143,053.99
Trinity County	\$14.69	\$143,053.99
Most Impacted and Distressed Expended	\$0.00	\$0.00
Match Contributed	\$0.00	\$0.00

#### **Activity Description:**

Contractor shall purchase and install a 35 kW propane generator at the Apple Springs Volunteer Fire Department on Highway 94 in Apple Springs, Texas (Latitude: 31.2202\Longitude: -94.9863), and a 50 kW propane generator at the Carlisle Volunteer Fire Department on FM 356 in Carlisle, Texas (Latitude: 30.8704\Longitude: -95.2042). Each generator will have an automatic transfer switch. Improvements will address a failure to function caused by Hurricane Ike.

#### **Location Description:**

Construction for 35 kW propane generator at the Apple Springs Volunteer Fire Department on Highway 94, one mile west of Apple Springs, Texas (Latitude: 31.2202\Longitude: -94.9863), and for 50 kW propane generator at the Carlisle Volunteer Fire Department on FM 356 in Carlisle, Texas (Latitude: 30.8704\Longitude: -95.2042).

#### **Activity Progress Narrative:**

Salary Allocations

#### **Accomplishments Performance Measures**

This Report Period

**Total** 

**Cumulative Actual Total / Expected** Total

To Date



	Beneficiario	Beneficiaries - Area Benefit Census Method		
	Low	Mod	Total	Low/Mod
# of Persons	0	4020	9886	40.66
LMI%:				40.66

## **Activity Locations**

No Activity Locations found.

# **Other Funding Sources Budgeted - Detail**

## No Other Match Funding Sources Found

#### **Other Funding Sources**

No Other Funding Sources Found Total Other Funding Sources



# DRS010189-14-DETCOG-GLO#10-5136-000-5117

Activitiy Category:	Activity Status:
Acquisition, construction, reconstruction of public facilities	Under Way
Project Number:	Project Title:
0003	NON-HOUSING
Projected Start Date:	Projected End Date:
11/01/2009	12/31/2018
Benefit Type: Area Benefit (Census)	Completed Activity Actual End Date:
National Objective:	Responsible Organization:
Urgent Need	Trinity County

Overall	Apr 1 thru Jun 30, 2018	To Date
Total Projected Budget from All Sources	N/A	\$139,088.46
Total Budget	\$0.00	\$139,088.46
Total Obligated	\$0.00	\$139,088.46
Total Funds Drawdown	\$0.00	\$128,836.67
Program Funds Drawdown	\$0.00	\$128,836.67
Program Income Drawdown	\$0.00	\$0.00
Program Income Received	\$0.00	\$0.00
Total Funds Expended	\$14.70	\$126,661.29
Trinity County	\$14.70	\$126,661.29
Most Impacted and Distressed Expended	\$0.00	\$0.00
Match Contributed	\$0.00	\$0.00

#### **Activity Description:**

Contractor shall purchase and install one (1) sixty to two hundred kilowatt (60 kW - 200 kW) permanently-affixed, natural-gas generator with automatic transfer switch and associated appurtenances at the County Jail on Highway 94 in downtown Groveton, Texas. The installation of the backup generator will ensure the continuous operation of the County Jail. Improvements shall address a failure to function caused by Hurricane Ike.

#### **Location Description:**

Construction shall take place at the County Jail on Highway 94 in downtown Groveton, Texas

## **Activity Progress Narrative:**

Salary Allocations

# **Accomplishments Performance Measures**

	This Report Period	<b>Cumulative Actual Total / Expected</b>
	Total	Total
# of public facilities	0	0/1



	Beneficiaries - Area Benefit Census Method			
	Low	Mod	Total	Low/Mod
# of Persons	0	6093	13800	44.15

LMI%:

# **Activity Locations**

No Activity Locations found.

# **Other Funding Sources Budgeted - Detail**

# No Other Match Funding Sources Found

#### **Other Funding Sources**

No Other Funding Sources Found Total Other Funding Sources



Activitiy Category:	Activity S
Construction/reconstruction of water/sewer lines or systems	Under Way
Project Number:	Project Ti
0003	NON-HOUS
Projected Start Date:	Projected
11/01/2009	12/31/2018
<b>Benefit Type:</b> Area Benefit (Census)	Complete
National Objective:	Responsi
Urgent Need	Trinity Cour
Program Income Account:	
newacct04112013	

Status: itle: ISING d End Date: R ed Activity Actual End Date:

# ible Organization:

inty

Overall	Apr 1 thru Jun 30, 2018	To Date
Total Projected Budget from All Sources	N/A	\$572,550.69
Total Budget	\$0.00	\$572,550.69
Total Obligated	\$0.00	\$572,550.69
Total Funds Drawdown	\$0.00	\$571,227.49
Program Funds Drawdown	\$0.00	\$571,227.49
Program Income Drawdown	\$0.00	\$0.00
Program Income Received	\$0.00	\$0.00
Total Funds Expended	\$14.70	\$571,227.49
Trinity County	\$14.70	\$571,227.49
Most Impacted and Distressed Expended	\$0.00	\$0.00
Match Contributed	\$0.00	\$0.00

## **Activity Description:**

Contractor shall purchase and install a 20 kW propane generator at the Trinity Rural WSC located on Thomas Lane, off Lake L Drive, one mile west of FM 356(Latitude: 30.9243\Longitude: -95.3432), a 50 kW diesel-fueled generator at the Nogalus Centralia Water Well No. 1 located on FM 357 (Latitude: 31.2594\Longitude: -95.0397), a 100 kW propane generator at the Woodlake WSC loacted adjacent to Highway 287 (Latitude: 31.0377\Longitude: -95.0767), a 45 kW propane generator at the Glendale WSC located at 231 Walnut Drive (Latitude: 30.9376\Longitude: -95.2717), a 45 kW propane generator at the Nogalus Centralia Water Well No. 2 located on FM 357 (Latitude: 31.2594\Longitude: -95.0397), a 100 kW propane generator at the Nigton/Wakefield WSC loacted south of Highway 94 (Latitude: 31.2759)Longitude: -94.9192), a 100 kW propane generator at the Centerville WSC located north of Highway 94 (Latitude: 31.1859\Longitude: -95.0394), and a 100 kW propane generator at the Trinity Rural WSC Pinecrest Water Plant located on Airline Drive (Latitude: 30.8992\Longitude: -95.3497). Each generator will have an automatic transfer switch. Installation of improvements will address a failure to function caused by Hurricane Ike.

# **Location Description:**

Construction shall take place at Trinity Rural WSC: Lake L Acres located on Thomas Lane, Off Lake L Dr., one mile west of FM 356. at Nogalus Centralia Water Well No.1: Located on FM 357 just west of FM 223 intersection, at Woodlake Josserand WSC: Located adjacent to HWY 287 approximately 3 miles south east of downtown Groveton, at Glendale WSC: Located at 231 Walnut Drive, Trinity, Texas, at Nogalus Centralia Water Well No.2: Located on FM 357, one half mile west of Centralia, at Nigton/Wakefield WSC located south of HWY 94, one and one half mile west of Neches River, Centerville WSC located north of HWY 94 approximately one half mile east of FM 358 intersection, and Trinity Rural WSC located at Pinecrest Water Plant located on Airline Drive, off Pinecrest Dr., south of Trinity,



Texas.

## **Activity Progress Narrative:**

Salary Allocations

#### **Accomplishments Performance Measures**

	This Report Period	Cumulative Actual Total / Expected
	Total	Total
# of public facilities	0	8/8

# **Beneficiaries Performance Measures**

	Beneficiaries - Area Benefit Census Method			
	Low	Mod	Total	Low/Mod
# of Persons	0	4020	9886	40.66
LMI%:				40.66

# **Activity Locations**

No Activity Locations found.

# **Other Funding Sources Budgeted - Detail**

# No Other Match Funding Sources Found

#### **Other Funding Sources**

No Other Funding Sources Found Total Other Funding Sources



Activitiy Category:	Activity Status:
Acquisition, construction, reconstruction of public facilities	Under Way
Project Number:	Project Title:
0003	NON-HOUSING
Projected Start Date:	Projected End Date:
11/01/2009	12/31/2018
Benefit Type: Area Benefit (Census)	Completed Activity Actual End Date:
National Objective:	Responsible Organization:
Urgent Need	Trinity County

**Program Income Account:** newacct04112013

#### 

Overall	Apr 1 thru Jun 30, 2018	To Date
Total Projected Budget from All Sources	N/A	\$401,083.14
Total Budget	\$0.00	\$401,083.14
Total Obligated	\$0.00	\$401,083.14
Total Funds Drawdown	\$0.00	\$399,759.94
Program Funds Drawdown	\$0.00	\$399,759.94
Program Income Drawdown	\$0.00	\$0.00
Program Income Received	\$0.00	\$0.00
Total Funds Expended	\$14.70	\$399,759.94
Trinity County	\$14.70	\$399,759.94
Most Impacted and Distressed Expended	\$0.00	\$0.00
Match Contributed	\$0.00	\$0.00

#### **Activity Description:**

Contractor shall purchase and install one (1) seventy-five kilowatt (75 kW) permanently-affixed, natural gas-fueled generator with automatic transfer switch, generator shelter for hardening purposes, and associated appurtenances located at VFW Post 6899 at 400 West Caroline Street, Trinity, Texas. Contractor shall utilize contract funds to provide decent and safe sheltering for evacuees. Additionally, Contractor shall purchase and install one sixty to two hundred kilowatt (60 kW - 200 kW) permanentlyaffixed, natural gas-fueled generator with automatic transfer switch, and associated appurtenances at the Dorcas Willis Baptist Church at 201 North Robb in Trinity, Texas. Contractor shall utilize contract funds to provide decent and safe sheltering for evacuees. Improvements shall address a failure to function caused by Hurricane Ike.

#### **Location Description:**

Construction shall take place in Trinity County at VFW Post 6899 at 400 West Caroline Street and at the Dorcas Willis Baptist Church at 201 North Robb in Trinity, Texas.

#### **Activity Progress Narrative:**

Salary Allocations





## **Accomplishments Performance Measures**

	This Report Period	Cumulative Actual Total / Expected
	Total	Total
# of public facilities	0	2/2

## **Beneficiaries Performance Measures**

	Beneficiarie	s - Area Benefit	Census Method	k
	Low	Mod	Total	Low/Mod
# of Persons	0	6093	13800	44.15

# **Activity Locations**

LMI%:

No Activity Locations found.

# **Other Funding Sources Budgeted - Detail**

# No Other Match Funding Sources Found

**Other Funding Sources** 

No Other Funding Sources Found Total Other Funding Sources Amount

44.15



Activitiy Category:	Activity Status:
Acquisition, construction, reconstruction of public facilities	Under Way
Project Number:	Project Title:
0003	NON-HOUSING
Projected Start Date:	Projected End Date:
11/01/2009	12/31/2018
Benefit Type: Area Benefit (Census)	Completed Activity Actual End Date:
National Objective:	Responsible Organization:
Urgent Need	Trinity County
<b>_</b>	

#### Program Income Account: newacct04112013

Overall	Apr 1 thru Jun 30, 2018	To Date
Total Projected Budget from All Sources	N/A	\$712,003.40
Total Budget	\$0.00	\$712,003.40
Total Obligated	\$0.00	\$712,003.40
Total Funds Drawdown	\$0.00	\$710,680.20
Program Funds Drawdown	\$0.00	\$710,680.20
Program Income Drawdown	\$0.00	\$0.00
Program Income Received	\$0.00	\$0.00
Total Funds Expended	\$14.70	\$710,680.20
Trinity County	\$14.70	\$710,680.20
Most Impacted and Distressed Expended	\$0.00	\$0.00
Match Contributed	\$0.00	\$0.00

## **Activity Description:**

Contractor shall purchase and install a 180 kW dual-fueled generator at the Groveton Nursing Home located at 1020 West First Street in Groveton, Texas (Latitude: 31.0623\Longitude: -95.1374), a 180 kW and a 60 kW natural gas generator at the Avalon Place Nursing Home and Senior Care Center located at 808 South Robb Street in Trinity, Texas (Latitude: 30.9263\Longitude: -95.3755), a 30 kw natural gas generator at Trinity Loaves and Fishes located at 407 North Robb Street in Trinity, Texas (Latitude: 30.9263\Longitude: -95.3753), a 30 kW natural gas generator at the Martin Senior Citizen Center located at 400 Walker Street in Trinity, Texas (Latitude: 30.9423\Longitude: -95.3809), a 40 kW propane generator at the Apple Springs Senior Citizen Center located at 15840 Highway 94 in Apple Springs, Texas (Latitude: 31.2124\Longitude: -95.0026), and a 80 kW natural gas generator at the Groveton Senior Citizen Center located at 143 West Front Street in Groveton, Texas (Latitude: 31.0557\Longitude: -95.1302). Each generator will have an automatic transfer switch. In addition, Contractor shall purchase and install one (1) commercial grade chest freezer at the Apple Springs Senior Citizen Center located at 15840 Hwy. 94 Apple Springs, Texas and install one (1) walk-in freezer a the Groveton Senior Citizen Center located at 143 W. Front Street Groveton, Texas. Improvements will address a failure to function caused by Hurricane Ike.

#### **Location Description:**

Construction shall take place Countywide at the Groveton Nursing Home located at 1020 West First Street in Groveton, Texas (Latitude: 31.0623\Longitude: -95.1374); at the Avalon Place Nursing Home and Senior Care Center located at 808 South Robb Street in Trinity, Texas (Latitude: 30.9263\Longitude: -95.3755); at Trinity Loaves and Fishes located at 407 North Robb Street in Trinity, Texas (Latitude: 30.9521\Longitude: -95.3753); at the Martin Senior Citizen Center located at 400 Walker Street in Trinity, Texas (Latitude: 30.9423\Longitude: -95.3809); at the Apple Springs Senior Citizen Center located at 15840 Highway 94 in Apple Springs, Texas



(Latitude: 31.2124\Longitude: -95.0026), and at the Groveton Senior Citizen Center located at 143 West Front Street in Groveton, Texas (Latitude: 31.0557\Longitude: -95.1302).

#### **Activity Progress Narrative:**

Salary Allocations

## **Accomplishments Performance Measures**

	This Report Period	Cumulative Actual Total / Expected
	Total	Total
# of public facilities	0	7/6

## **Beneficiaries Performance Measures**

	Beneficiaries - Area Benefit Census Method			
	Low	Mod	Total	Low/Mod
# of Persons	0	6093	13800	44.15
LMI%:				44.15

## **Activity Locations**

No Activity Locations found.

# **Other Funding Sources Budgeted - Detail**

#### No Other Match Funding Sources Found

**Other Funding Sources** 

No Other Funding Sources Found Total Other Funding Sources



DRS010207-1a-**HGAC-complete** 

#### **Activitiy Category:**

Construction/reconstruction of water/sewer lines or systems

**Project Number:** 

0003

# **Projected Start Date:**

12/01/2009

**Benefit Type:** Area Benefit (Survey)

#### National Objective: **Urgent Need**

**Program Income Account:** newacct04112013

**Activity Status:** Completed **Project Title:** NON-HOUSING **Projected End Date:** 11/30/2011 **Completed Activity Actual End Date:** 

#### **Responsible Organization:** Woodbranch Village

Apr 1 thru Jun 30, 2018

#### **Overall**

\$19,233.74
\$19,233.74
\$19,233.74
\$19,233.74
\$19,233.74
\$0.00
\$0.00
\$19,233.74
\$0.00
\$0.00

#### **Activity Description:**

Grantee contract terminated effective 1/18/12.

#### **Location Description:**

Grantee contract terminated effective 1/18/12.

#### **Activity Progress Narrative:**

## **Accomplishments Performance Measures**

	This Report Period	Cumulative Actual Total / Expected
	Total	Total
# of public facilities	0	0/0

**To Date** 



	Beneficiaries - Area Benefit Survey Method			
	Low	Mod	Total	Low/Mod
# of Persons	0	0	0	0
Activity Locations				
No Activity Locations found.				
Other Funding Sources Budgeted - Detail				
No Other Match Funding Sources Found				

**Other Funding Sources** 

No Other Funding Sources Found Total Other Funding Sources



Activitiy Category:	Activity Status:
Econ. development or recovery activity that creates/retains	Under Way
Project Number:	Project Title:
0003	NON-HOUSING
Projected Start Date:	Projected End Date:
08/01/2010	12/31/2018
Benefit Type: Direct Benefit (Persons)	Completed Activity Actual End Date:
National Objective:	Responsible Organization:
Low/Mod	Deep East Texas Council of Governments

Overall	Apr 1 thru Jun 30, 2018	To Date
Total Projected Budget from All Sources	N/A	\$812,592.55
Total Budget	\$0.00	\$812,592.55
Total Obligated	\$0.00	\$812,592.55
Total Funds Drawdown	\$0.00	\$789,898.55
Program Funds Drawdown	\$0.00	\$789,898.55
Program Income Drawdown	\$0.00	\$0.00
Program Income Received	\$0.00	\$0.00
Total Funds Expended	\$68.37	\$789,898.55
Deep East Texas Council of Governments	\$68.37	\$789,898.55
Most Impacted and Distressed Expended	\$0.00	\$0.00
Match Contributed	\$0.00	\$0.00

#### **Activity Description:**

Contractor shall develop a deferred forgivable loan program to support business in the the Deep East Texas Council of Government region that leads to job creation or retention primarily for Low/Moderate Income persons. Loans will be forgiven as long as the business is in compliance with the loan program guidelines. Assistance will address economic hardship due to Hurricane Ike.

#### **Location Description:**

Construction shall take place in Deep East Texas Council of Governments Region - Jasper Texas

## Activity Progress Narrative:

Salary Allocations

# **Accomplishments Performance Measures**

## No Accomplishments Performance Measures

	Thi	This Report Period		Cumulative	Cumulative Actual Total / Expected		
	Low	Mod	Total	Low	Mod	Total	Low/Mod%
# of Permanent Jobs Created	0	0	0	0/9	0/0	38/16	0.00
# of Permanent Jobs Retained	0	0	0	0/9	0/0	0/16	0

	This Report Period		Cumulative Actual Total / Expected		xpected		
	Low	Mod	Total	Low	Mod	Total	Low/Mod
# of Persons	0	0	0	0/0	0/9	0/16	0

# **Activity Locations**

No Activity Locations found.

# Other Funding Sources Budgeted - Detail No Other Match Funding Sources Found

#### **Other Funding Sources**

No Other Funding Sources Found Total Other Funding Sources



DRS010231-6-

Activitiy Category:	Activity Status:
Acquisition, construction, reconstruction of public facilities	Completed
Project Number:	Project Title:
0003	NON-HOUSING
Projected Start Date:	Projected End Date:
08/01/2010	12/31/2014
Benefit Type: Area Benefit (Census)	Completed Activity Actual End Date:
National Objective:	Responsible Organization:
Urgent Need	La Porte

Overall	Apr 1 thru Jun 30, 2018	To Date
Total Projected Budget from All Sources	N/A	\$6,186.71
Total Budget	\$0.00	\$6,186.71
Total Obligated	\$0.00	\$6,186.71
Total Funds Drawdown	\$0.00	\$6,186.71
Program Funds Drawdown	\$0.00	\$6,186.71
Program Income Drawdown	\$0.00	\$0.00
Program Income Received	\$0.00	\$0.00
Total Funds Expended	\$0.00	\$6,186.71
Most Impacted and Distressed Expended	\$0.00	\$0.00
Match Contributed	\$0.00	\$0.00

#### **Activity Description:**

Activity amended out of grantee contract. DRGR status change pending draw adjustments to de-obligate funds and delete all Beneficiary data.

Contractor was to purchase and install one (1) two hundred kilowatt (200 kW) permanently-affixed, natural gas-fueled generator with manual transfer switch and associated appurtenances and construct a five-inch (5 in.) thick concrete pad with canopy for generator mounting and perform site work associated with construction. Improvements were to be located at 9800 Spencer Hwy to address a failure to function caused by Hurricane Ike.

#### **Location Description:**

Activity Project at 9800 Spencer Hwy removed from Performance Statement via contract amendment

#### **Activity Progress Narrative:**

#### **Accomplishments Performance Measures**

This Report Period Total Cumulative Actual Total / Expected Total



	Beneficiaries - Area Benefit Census Met	Beneficiaries - Area Benefit Census Method			
	Low Mod To	al Low/Mod			
# of Persons	0 9236 316	62 29.17			
LMI%:		29.17			

## **Activity Locations**

No Activity Locations found.

# **Other Funding Sources Budgeted - Detail**

## No Other Match Funding Sources Found

#### **Other Funding Sources**

No Other Funding Sources Found Total Other Funding Sources



# DRS210001-1b-CT 223 BG 3 SETRPC-GLO#12-175-000-4970

Under Way **Project Title:** 

12/31/2018

Bridge City

**Activity Status:** 

NON-HOUSING

**Projected End Date:** 

**Responsible Organization:** 

**Completed Activity Actual End Date:** 

#### Activitiy Category:

Construction/reconstruction of water/sewer lines or systems

**Project Number:** 

0003

**Projected Start Date:** 

10/07/2011

**Benefit Type:** Area Benefit (Survey)

#### National Objective: Low/Mod

**Program Income Account:** 

Getunder1000limit\_7.17.2012

#### Overall

Overall	Apr 1 thru Jun 30, 2018	To Date
Total Projected Budget from All Sources	N/A	\$1,094,512.70
Total Budget	\$0.00	\$1,094,512.70
Total Obligated	\$0.00	\$1,094,512.70
Total Funds Drawdown	\$0.00	\$1,094,512.70
Program Funds Drawdown	\$0.00	\$1,094,512.70
Program Income Drawdown	\$0.00	\$0.00
Program Income Received	\$0.00	\$0.00
Total Funds Expended	\$1,926.03	\$1,094,512.70
Bridge City	\$1,926.03	\$1,094,512.70
Most Impacted and Distressed Expended	\$0.00	\$0.00
Match Contributed	\$0.00	\$0.00

#### **Activity Description:**

Contractor shall purchase and install one (1) permanently affixed generator from 35 - 90 kW with associated appurtenances and concrete pad (s) for generator mounting, and make repairs to existing lift stations, including control panels, pumps, piping, new deck, service connection, and driveways at lift station locations. In addition, contractor shall rehabilitate existing sewer system, including point reparis, pipe (ranging in size form 6in.-12in.) bursting, and rehab of existing manholes, all of which failed to function as a result of Hurricane Ike.

#### **Location Description:**

Construction shall take place at the Lift Station on 565 Ferry Lift Station, at the 361 Dobbyn Lift Station, at the 290 Baker Lift Station; and the entire area for Census Tract 223, Block Group 3 in Bridge City Texas.

#### **Activity Progress Narrative:**

Salary Allocations

## **Accomplishments Performance Measures**

	This Report Period	Cumulative Actual Total / Expected
	Total	Total
# of public facilities	0	0/3



	Beneficiaries - Area Benefit Survey Method			
	Low	Mod	Total	Low/Mod
# of Persons	0	592	854	69.32
Activity Locations				
No Activity Locations found.				
Other Funding Sources Budgeted - Detail				
No Other Match Funding Sources Found				
Other Funding Sources				Amount

No Other Funding Sources Found Total Other Funding Sources



# DRS210001-1b-CT 224 BG 4 SETRPC-GLO#12-175-000-4970

Under Way Project Title:

12/31/2018

Bridge City

**Activity Status:** 

NON-HOUSING

**Projected End Date:** 

**Responsible Organization:** 

Apr 1 thru Jun 30 2018

**Completed Activity Actual End Date:** 

#### Activitiy Category:

Construction/reconstruction of water/sewer lines or systems

**Project Number:** 

0003

## **Projected Start Date:**

10/07/2011

Benefit Type: Area Benefit (Census)

#### National Objective: Low/Mod

Program Income Account:

Getunder1000limit\_7.17.2012

#### **Overall**

Overall	Apr 1 thru Juli 30, 2016	TO Date
Total Projected Budget from All Sources	N/A	\$852,014.72
Total Budget	\$0.00	\$852,014.72
Total Obligated	\$0.00	\$852,014.72
Total Funds Drawdown	\$0.00	\$852,014.72
Program Funds Drawdown	\$0.00	\$852,014.72
Program Income Drawdown	\$0.00	\$0.00
Program Income Received	\$0.00	\$0.00
Total Funds Expended	\$1,926.09	\$852,014.72
Bridge City	\$1,926.09	\$852,014.72
Most Impacted and Distressed Expended	\$0.00	\$0.00
Match Contributed	\$0.00	\$0.00

#### **Activity Description:**

Contractor shall purchase and install two (3)permanently-affixed generators, with transfer switch, ranging in size from thirty-five kilowatts to ninety kilowatts (35 kW -90 kW), install concrete pad(s) for generator mounting, associated appurtenances, and perform site work associated with the construction at the Lake Street, the Henry Street, and the Gum Street Lift Station Locations. Contractor shall repair existing lift stations on Gum St. and Strapper, including control panels, pumps, piping, new deck, access lid, service connection, and driveways. Contractor shall also rehabilitate the existing sewer system, including point repairs, pipe bursting ranging in size from six-inches to twelve-inches (6 in. – 12 in.), and rehabilitate existing manholes (total replacement or concrete seal). Construction shall take place at 215 Lake STreet, 402 Henry Street, 405 Gum Street, and 299 Strapper Street. Improvements are to address direct damage caused by Hurricane Ike.

## **Location Description:**

Construction shall take place at the 215 Lake St. Lift Station; at the 402 henry lift Station; at the 405 Gum St. Lift Station; at the 299 Strapper Lift Station; and the entire area for Census Tract 224, Block Group 4 in Bridge City, Texas.

## **Activity Progress Narrative:**

Salary Allocations



To Date

# **Accomplishments Performance Measures**

	This Report Period	<b>Cumulative Actual Total / Expected</b>
	Total	Total
# of public facilities	0	1/4
# of Linear feet of Public	0	5335/6941

#### **Beneficiaries Performance Measures**

	Beneficiaries - A	ficiaries - Area Benefit Census Method		
	Low	Mod	Total	Low/Mod
# of Persons	0	467	892	52.35
LMI%:				

## **Activity Locations**

No Activity Locations found.

# **Other Funding Sources Budgeted - Detail**

# No Other Match Funding Sources Found

#### **Other Funding Sources**

No Other Funding Sources Found Total Other Funding Sources



# DRS210001-31-SETRPC-GLO#12-175-000-4970

Activitiy Category:	Activity Status:
Planning	Under Way
Project Number:	Project Title:
0003	NON-HOUSING
Projected Start Date:	Projected End Date:
10/07/2011	12/31/2018
Benefit Type: Area Benefit (Survey)	Completed Activity Actual End Date:
National Objective:	Responsible Organization:
Low/Mod	Bridge City
Program Income Account:	

Getunder1000limit\_7.17.2012

Overall	Apr 1 thru Jun 30, 2018	To Date
Total Projected Budget from All Sources	N/A	\$97,547.83
Total Budget	\$0.00	\$97,547.83
Total Obligated	\$0.00	\$97,547.83
Total Funds Drawdown	\$0.00	\$97,547.83
Program Funds Drawdown	\$0.00	\$97,547.83
Program Income Drawdown	\$0.00	\$0.00
Program Income Received	\$0.00	\$0.00
Total Funds Expended	\$3,848.29	\$97,547.83
Bridge City	\$3,848.29	\$97,547.83
Most Impacted and Distressed Expended	\$0.00	\$0.00
Match Contributed	\$0.00	\$0.00

#### **Activity Description:**

Grantee shall conduct Fair Housing Planning activities and develop a Fair Housing Plan (If Applicable) and/or perform other activities associated with Affirmatively Further Fair Housing (AFFH) issues. The following is a partial list of possible activities to address AFFH issues: conduct an Analysis of Impediments to Fair Housing study and develop strategies to address impediments; hold meetings or other public forums, including community outreach; review local codes, zoning ordinances, master planning documents, etc. and take steps to enable such policies to Affirmatively Further Fair Housing; Publicize the State's procedures regarding Fair Housing discts; provide training; and perform any other activities as needed to comply with local Fair Housing goals and requirements.

## **Location Description:**

Construction shall take place in the area of Bridge City, TX

#### **Activity Progress Narrative:**

Salary Allocations

## **Accomplishments Performance Measures**

**This Report Period** 

Total

**Cumulative Actual Total / Expected** Total



Total Other Funding Sources

## **Beneficiaries Performance Measures**

	Beneficiaries - Area Benefit Survey Method			
	Low	Mod	Total	Low/Mod
# of Persons	0	1059	1745	60.69
Activity Locations				
No Activity Locations found.				
Other Funding Sources Budgeted - Detail				
No Other Match Funding Sources Found				
Other Funding Sources			А	mount
No Other Funding Sources Found				

Community Development Systems Disaster Recovery Grant Reporting System (DRGR)



# DRS210001-4-CT 223 BG 3 SETRPC-GLO#12-175-000-4970

Activitiy Category:	Activity Status:
Construction/reconstruction of streets	Under Way
Project Number:	Project Title:
0003	NON-HOUSING
Projected Start Date:	Projected End Date:
10/07/2011	12/31/2018
Benefit Type: Area Benefit (Survey)	Completed Activity Actual End Date:
National Objective:	Responsible Organization:
Low/Mod	Bridge City
Program Income Account:	

Getunder1000limit\_7.17.2012

#### Overall

Overall	Apr 1 thru Jun 30, 2018	To Date
Total Projected Budget from All Sources	N/A	\$1,167,121.44
Total Budget	\$0.00	\$1,167,121.44
Total Obligated	\$0.00	\$1,167,121.44
Total Funds Drawdown	\$0.00	\$1,167,121.44
Program Funds Drawdown	\$0.00	\$1,167,121.44
Program Income Drawdown	\$0.00	\$0.00
Program Income Received	\$0.00	\$0.00
Total Funds Expended	\$964.93	\$1,167,121.44
Bridge City	\$964.93	\$1,167,121.44
Most Impacted and Distressed Expended	\$0.00	\$0.00
Match Contributed	\$0.00	\$0.00

## **Activity Description:**

Contractor shall resurface existing roads to match existing widths, approximately fourteen-feet to twenty-two feet (14 ft. - 22 ft.) in width, via application of chip seal or Hot Mix Asphaltic Concrete (HMAC), and repair base, as needed. Work includes installing an additional four inches (4 in.) of base applying two course chip seal, or a two-inch (2 in.) HMAC surface, and performing site work associated with construction. Construction shall take place on Avenue A from West Roundbunch Road to Morris Street, on Avenue B from West Roundbunch Road to Morris Street, on Morris Street from Ferry Drive to North John Street, on Quincy Street from Ferry Drive to North John Street, on Magnolia Street from West Roundbunch Road to End of Street, on Box Street from West Roundbunch Road to End of Street, on Middleton Drive from West Roundbunch Road to End of Street, on Dixie Street from Middleton Drive to End of Street, on Bailey Avenue from Texas Avenue to End of Street, on Caldwell Drive from North John Street to End of Street, on Russell Street from North John Street to End of Street, on Warner Street from North John Street to Ferry Drive, on Warner Extension from Warner Street to End of Street, on Laxon Street from Texas Avenue to North John Street, on Dobbyn Street from North John Street to Ferry Drive, on Herbert Street from North John Street to End of Street, on Hillcrest Street from Texas Avenue to End of Street, on Bell Avenue from Meadowland Street to Bridgeveiw Street, on Paula Avenue from Meadowland Street to Bridgeveiw Street, on Linda Avenue from Meadowland Street to Bridgeveiw Street, on Meadowlawn Street from Martin Street to Ferry Drive, on Bridgeview Street from Martin Street to Ferry Drive, and on Martin Street from Meadowlawn Street to Bridgeview Street in Bridge City, Texas. Improvements are to address direct damage caused by Hurricane Ike.

## **Location Description:**

Construction shall take place on Avenue A from West Roundbunch Road to Morris Street, on Avenue B from West Roundbunch Road to Morris Street, on Morris Street from Ferry Drive to North John Street, on Quincy Street from



Ferry Drive to North John Street, on Magnolia Street from West Roundbunch Road to End of Street, on Box Street from West Roundbunch Road to End of Street, on Dixie Street from Middleton Drive from West Roundbunch Road to End of Street, on Dixie Street from Middleton Drive to End of Street, on Bailey Avenue from Texas Avenue to End of Street, on Caldwell Drive from North John Street to End of Street, on Russell Street from North John Street to End of Street, on Warner Street from North John Street to End of Street, on Warner Extension from Warner Street to End of Street, on Laxon Street from Texas Avenue to North John Street, on Dobbyn Street from North John Street to Ferry Drive, on Herbert Street from North John Street, on Paula Avenue from Texas Avenue to End of Street, on Bell Avenue from Meadowland Street to Bridgeveiw Street, on Bell Avenue from Meadowland Street to Bridgeveiw Street, on Street from Meadowlawn Street from Martin Street to Ferry Drive, on Bridgeview Street from Martin Street to Ferry Drive, on Bridgeview Street from Martin Street to Bridgeveiw Street, on Street from Martin Street to Ferry Drive, on Bridgeview Street from Martin Street to Ferry Drive, and on Martin Street from Meadowlawn Street for Bridgeview Street in Bridge City, Texas.

#### **Activity Progress Narrative:**

Salary Allocations

#### **Accomplishments Performance Measures**

	This Report Period	Cumulative Actual Total / Expected
	Total	Total
# of Linear feet of Public	0	19170/28543

## **Beneficiaries Performance Measures**

	Beneficiaries - A	rea Benefit Sur	vey Method	
	Low	Mod	Total	Low/Mod
# of Persons	0	592	854	69.32

#### **Activity Locations**

No Activity Locations found.

## **Other Funding Sources Budgeted - Detail**

#### No Other Match Funding Sources Found

**Other Funding Sources** 

No Other Funding Sources Found Total Other Funding Sources



# DRS210001-4-Edgerly Dr. SETRPC-GLO#12-175-000-4970

Activitiy Category:	Activity Status:
Construction/reconstruction of streets	Under Way
Project Number:	Project Title:
0003	NON-HOUSING
Projected Start Date:	Projected End Date:
10/07/2011	12/31/2018
<b>Benefit Type:</b> Area Benefit (Survey)	Completed Activity Actual End Date:
National Objective:	Responsible Organization:
Low/Mod	Bridge City
Program Income Account:	
Cotundor1000limit 7 17 2012	

Getunder1000limit\_7.17.2012

Overall	Apr 1 thru Jun 30, 2018	To Date
Total Projected Budget from All Sources	N/A	\$89,057.18
Total Budget	\$0.00	\$89,057.18
Total Obligated	\$0.00	\$89,057.18
Total Funds Drawdown	\$0.00	\$89,057.18
Program Funds Drawdown	\$0.00	\$89,057.18
Program Income Drawdown	\$0.00	\$0.00
Program Income Received	\$0.00	\$0.00
Total Funds Expended	\$963.90	\$89,057.18
Bridge City	\$963.90	\$89,057.18
Most Impacted and Distressed Expended	\$0.00	\$0.00
Match Contributed	\$0.00	\$0.00

## **Activity Description:**

Contractor shall resurface existing roads to match existing widths, approximately fourteen-feet to twenty-two feet (14 ft. - 22 ft.) in width, via application of chip seal or Hot Mix Asphalt Concrete (HMAC), and repair base as needed. Work includes installing an additional four-inches (4 in.) of base applying two course chip seal, or a two-inch (2 in.) HMAC surface, and performing site work associated with construction. Construction shall take place on Edgerly Drive from Henry Street to End of street in Bridge City, Texas. The roadway Improvements will restore and ensure the function of these roads for primary access and emergency vehicle use and are to address direct damage caused by Hurricane Ike.

# **Location Description:**

Construction shall take place on Edgerly Drive from Henry Street to end of street in Bridge City, TX.

## **Activity Progress Narrative:**

Salary Allocations

## **Accomplishments Performance Measures**

**This Report Period** Total

**Cumulative Actual Total / Expected** Total



Total Other Funding Sources

#### **Beneficiaries Performance Measures**

	Beneficiaries - Area Benefit Survey Method			I
	Low	Mod	Total	Low/Mod
# of Persons	0	22	34	64.71
Activity Locations				
No Activity Locations found.				
Other Funding Sources Budgeted - Detail				
No Other Match Funding Sources Found				
Other Funding Sources				Amount
No Other Funding Sources Found				

Community Development Systems Disaster Recovery Grant Reporting System (DRGR)

176



# DRS210001-4-Nitsche St. SETRPC-GLO#12-175-000-4970

Activitiy Category:	Activity Status:
Construction/reconstruction of streets	Under Way
Project Number:	Project Title:
0003	NON-HOUSING
Projected Start Date:	Projected End Date:
10/07/2011	12/31/2018
Benefit Type: Area Benefit (Survey)	Completed Activity Actual End Date:
National Objective:	Responsible Organization:
Low/Mod	Bridge City
Program Income Account:	

Getunder1000limit\_7.17.2012

#### Overall

Overall	Apr 1 thru Jun 30, 2018	To Date
Total Projected Budget from All Sources	N/A	\$111,726.59
Total Budget	\$0.00	\$111,726.59
Total Obligated	\$0.00	\$111,726.59
Total Funds Drawdown	\$0.00	\$111,726.59
Program Funds Drawdown	\$0.00	\$111,726.59
Program Income Drawdown	\$0.00	\$0.00
Program Income Received	\$0.00	\$0.00
Total Funds Expended	\$964.93	\$111,726.59
Bridge City	\$964.93	\$111,726.59
Most Impacted and Distressed Expended	\$0.00	\$0.00
Match Contributed	\$0.00	\$0.00

#### **Activity Description:**

Contractor shall reconstruct roads to match existing widths, approximately fourteen feet to twenty-two feet (14 ft. - 22 ft.) in width, via application of chip seal or Hot Mix Asphalt Concrete (HMAC), and repair base as needed. Work includes an additional four-inches (4 in.) of base applying two course chip seal. or a two inch (2 in.) HMAC surface, and performing site work assocciated with construction. Construction shall take place on Nitsche Street from Rachal Avenue to Gilmer Street in Bridge City, Texas. The roadway improvements will restore and insure the function of these roads for primary access and emergency vehicle use. Improvements are to address direct damage caused by Hurricane Ike.

## **Location Description:**

Construction shall take place on Nitsche Street from Rachal Avenue to Gilmer St. - Bridge City, TX.

#### **Activity Progress Narrative:**

Salary Allocations

## **Accomplishments Performance Measures**

**This Report Period** Total

**Cumulative Actual Total / Expected** Total



# Beneficiaries - Area Benefit Survey Method Low Mod Total Low/Mod # of Persons 0 6 8 75.00 Activity Locations No Activity Locations found. Visual Activity Locations found. Visual Activity Locations found. Visual Activity Locations found. Visual Activity Locations found. Other Funding Sources Budgeted - Detail No Other Match Funding Sources Found Visual Activity Locations found. Visual Activity Locations found.

#### **Other Funding Sources**

No Other Funding Sources Found Total Other Funding Sources





# DRS210001-4-Shady/Forrest SETRPC-GLO#12-175-000-4970

Activitiy Category:	Activity Status:
Construction/reconstruction of streets	Under Way
Project Number:	Project Title:
0003	NON-HOUSING
Projected Start Date:	Projected End Date:
10/07/2011	12/31/2018
<b>Benefit Type:</b> Area Benefit (Survey)	Completed Activity Actual End Date:
National Objective:	Responsible Organization:
Low/Mod	Bridge City
Program Income Account:	
Cotundor 1000 limit 7 17 2012	

Getunder1000limit\_7.17.2012

Apr 1 thru Jun 30, 2018	To Date
N/A	\$160,722.56
\$0.00	\$160,722.56
\$0.00	\$160,722.56
\$0.00	\$160,722.56
\$0.00	\$160,722.56
\$0.00	\$0.00
\$0.00	\$0.00
\$964.93	\$160,722.56
\$964.93	\$160,722.56
\$0.00	\$0.00
\$0.00	\$0.00
	N/A \$0.00 \$0.00 \$0.00 \$0.00 \$0.00 \$0.00 \$964.93 \$964.93 \$964.93 \$0.00

## **Activity Description:**

Contractor shall resurface existing roads to match existing widths, approximately fourteen-feet to twenty-two feet (14 ft. - 22 ft.) in width, via application of chip seal or Hot Mix Asphalt Concrete (HMAC), and repair base as needed. Work includes installing an additional four-inches (4 in.) of base applying two course chip seal, or a two-inch (2 in.) HMAC surface, and performing work associated with construction. The roadway improvements will restore and ensure the function of these roads for primary access and emergency vehicle use. Construction shall take place on Shady Drive from Texas Avenue to Lake Drive and on Forrest Drive from Shady Drive to Lake Drive in Bridge City, Texas. Improvements are to address direct damage caused by Hurricane Ike.

## **Location Description:**

Construction shall take place on Shady Drive from Texas Avenue to Lake Drive and on Forrest Drive from Shady Drive to Lake Drive Bridge City, Texas.

#### **Activity Progress Narrative:**

Salary Allocations



## **Accomplishments Performance Measures**

	This Report Period Cumulative Actual Total / Expected	
	Total	Total
# of Linear feet of Public	0	2306/1626

**Beneficiaries Performance Measures** 

	Beneficiaries - Area Benefit Survey Method			
	Low	Mod	Total	Low/Mod
# of Persons	0	22	42	52.38

## **Activity Locations**

No Activity Locations found.

# **Other Funding Sources Budgeted - Detail**

# No Other Match Funding Sources Found

#### **Other Funding Sources**

No Other Funding Sources Found Total Other Funding Sources





DRS210012-5-

SETRPC

# Grantee Activity Number: Activity Title:

### Activitiy Category:

Construction/reconstruction of streets

Project Number:

0003

# Projected Start Date:

10/04/2011

Benefit Type: Area Benefit (Census)

#### National Objective: Low/Mod

Activity Status: Completed Project Title: NON-HOUSING Projected End Date: 12/31/2018 Completed Activity Actual End Date:

Responsible Organization: Beaumont

Overall	Apr 1 thru Jun 30, 2018	To Date
Total Projected Budget from All Sources	N/A	\$13,747,844.86
Total Budget	\$0.00	\$13,747,844.86
Total Obligated	\$0.00	\$13,747,844.86
Total Funds Drawdown	\$0.00	\$13,747,844.86
Program Funds Drawdown	\$0.00	\$13,747,844.86
Program Income Drawdown	\$0.00	\$0.00
Program Income Received	\$0.00	\$0.00
Total Funds Expended	\$129.38	\$13,747,844.86
Beaumont	\$129.38	\$13,747,844.86
Most Impacted and Distressed Expended	\$0.00	\$0.00
Match Contributed	\$0.00	\$0.00

### **Activity Description:**

The South Park drainage area is located in the Southeast portion of the City of Beaumont and is composed of three major sub areas: Moore Street, South Park, and Threadneedle watersheds. The project will install additional storm sewer boxes and pipes and connect them to the existing system. These interconnects will allow for the re-direction of flow to the Neches River and relieve the current outfall, and allow for the interconnect of the three main sub areas. The existing asphalt roads and ditches will be reconstructed to a concrete road with curb and gutter, including a new storm sewer system. The existing roadway, approximately twenty feet (20 ft.) wide and will be widened to approximately twenty-seven feet (27 ft.). Contractor shall install new a storm sewer system, including concrete box culverts at major road crossings, headwalls, storm sewer pipe, manholes, inlets, adjust manholes and inlets, cement stabilized backfill, and perform excavation. Roadway items include dense graded hot mix asphalt for roadway transitions, concrete paving six inches in depth with curb and gutter, cement stabilized backfill, driveways (repair), sidewalks, removing stabilized base and asphalt, signing, and pavement markings. Other miscellaneous items include preparing right of way, removing concrete and concrete structures, sodding for erosion control, excavation for structures, railroad crossing repair, utility repair, upgrade and relocation, and performing site work associated with construction. Proposed improvements will significantly increase the capacity of the drainage system and reduce flooding. Improvements will address a failure to function caused by Hurricane Ike."(DREF Eligibility: Category C - Individual Mitigation Measure)

## **Location Description:**

Construction shall take place in southeast Beaumont (South Park Drainage Area), including the following roadway corridors: on Reed Street from E. Threadneedle Street to E. Lavaca Street, on Grandberry to E. Lavaca Street to E. Woodrow Street, on Adams Street to Reed Street to MLK Parkway, on MLK Parkway from Adams Street to E. Lavaca



Street, on E. Lavaca Street to MLK Parkway to existing ditch at Olin Road, on E. Woodrow Street from Grandberry Street to Maddox Street, on Maddox Street from E. Woodrow Street to E. Virginia Street, and on E. Lavaca from Grandberry Street to Reed Street, all in Beaumont, Texas. Construction of the culvert crossing will take place at Spur 380 (MLK Parkway) north of Lavaca Street, and at the RR crossing.

#### **Activity Progress Narrative:**

#### **Accomplishments Performance Measures**

	This Report Period	Cumulative Actual Total / Expected
	Total	Total
# of Linear feet of Public	0	0/10270
Activity funds eligible for DREF	0	0/11344458

## **Beneficiaries Performance Measures**

	Beneficiaries - Area Benefit Census Method		b	
	Low	Mod	Total	Low/Mod
# of Persons	0	3667	5660	64.79
LMI%:				]

#### **Activity Locations**

No Activity Locations found.

#### **Other Funding Sources Budgeted - Detail**

#### **No Other Match Funding Sources Found**

#### **Other Funding Sources**

No Other Funding Sources Found Total Other Funding Sources



# DRS210021-5-Drain A LRGVDC-GLO#12-361-000-6127

Activitiy Category:	Activity Status:
Construction/reconstruction of streets	Under Way
Project Number:	Project Title:
0003	NON-HOUSING
Projected Start Date:	Projected End Date:
05/17/2012	12/31/2018
<b>Benefit Type:</b> Area Benefit (Census)	Completed Activity Actual End Date:
National Objective:	Responsible Organization:
Low/Mod	Cameron County
Program Income Account:	
GetUnder1000Limit_7.17.2012	

Overall	Apr 1 thru Jun 30, 2018	To Date
Total Projected Budget from All Sources	N/A	\$2,653,861.10
Total Budget	\$0.00	\$2,653,861.10
Total Obligated	\$0.00	\$2,653,861.10
Total Funds Drawdown	\$13,093.92	\$2,615,084.16
Program Funds Drawdown	\$13,093.92	\$2,615,084.16
Program Income Drawdown	\$0.00	\$0.00
Program Income Received	\$0.00	\$0.00
Total Funds Expended	\$0.00	\$2,601,990.24
Most Impacted and Distressed Expended	\$0.00	\$0.00
Match Contributed	\$0.00	\$0.00

#### **Activity Description:**

Contractor shall widen the existing ten foot (10 ft.) wide channel, Drain "A", to approximately fifty feet (50 ft.) wide. Contractor shall demolish the bridge at CR 596 and widen the bridge at FM 510 and adjust irrigation structures as required. A portion that cannot be widened will be lined with concrete. Work includes excavation and channel lining, and performing site work associated with construction. Construction shall take place on Drain "A" from US 77/83 north approximately 4.3 miles to a point east of the La Paloma Wildlife Area. The interior improvements shall be designed for a 5-year storm frequency, trunk lines shall be designed for a 10-year storm frequency, and the major conveyance channel designed for a 25-year storm frequency. Proposed improvements will significantly increase the capacity of the existing drainage system and reduce flooding. Improvements will address a failure to function caused by Hurricane Dolly. (DREF Eligibility: Category C - Individual Mitigation Measure)

#### **Location Description:**

Construction shall take place on Drain A from US 77/83 North approximately 4.3 Miles to a point east of the La Paloma Wildlife Area in Cameron County, Texas, for approximately 24,219 linear feet.

#### **Activity Progress Narrative:**

During the reporting period, the grant was awaiting  $\ensuremath{\mathsf{DRGR}}$  closeout



	This Report Period	<b>Cumulative Actual Total / Expected</b>
	Total	Total
# of Linear feet of Public	0	18550/24219
Activity funds eligible for DREF	0	0/2822648

## **Beneficiaries Performance Measures**

	Beneficiaries - Area Benefit Census Method		d	
	Low	Mod	Total	Low/Mod
# of Persons	0	7875	13473	58.45
LMI%:				

## **Activity Locations**

No Activity Locations found.

## **Other Funding Sources Budgeted - Detail**

## No Other Match Funding Sources Found

#### **Other Funding Sources**

No Other Funding Sources Found Total Other Funding Sources



Grantee Activity Number: **Activity Title:** 

## DRS210024-5-HGAC-GLO#12-286-000-5634

Activitiy Category:	Activity Status:
Construction/reconstruction of streets	Under Way
Project Number:	Project Title:
0003	NON-HOUSING
Projected Start Date:	Projected End Date:
01/12/2012	12/31/2018
Benefit Type: Area Benefit (Census)	Completed Activity Actual End Date:
National Objective:	Responsible Organization:
Low/Mod	Chambers County
Program Income Account:	

Getunder1000limit\_7.17.2012

#### Overall

Overall	Apr 1 thru Jun 30, 2018	To Date
Total Projected Budget from All Sources	N/A	\$1,964,116.19
Total Budget	\$0.00	\$1,964,116.19
Total Obligated	\$0.00	\$1,964,116.19
Total Funds Drawdown	\$12,500.00	\$382,682.99
Program Funds Drawdown	\$12,500.00	\$382,682.99
Program Income Drawdown	\$0.00	\$0.00
Program Income Received	\$0.00	\$0.00
Total Funds Expended	\$18,943.80	\$382,682.99
Chambers County	\$18,943.80	\$382,682.99
Most Impacted and Distressed Expended	\$0.00	\$0.00
Match Contributed	\$0.00	\$0.00

#### **Activity Description:**

Contractor shall remove and replace culvert crossing, ditch excavation, concrete lining, utility adjustments, minor costs covered under site work and performing site work associated with construction. Construction shall take place at Mayhaw Bayou starting at the downstream side of the FM 1406 crossing located approximately six hundred feet west of the intersection of FM 1406 and SH 124. The project ends approximately two thousand four hundred (2,400) feet downstream at Chestnut Street. Proposed improvements will increase the capacity of the storm sewer system and reduce flooding. Improvements will address a failure to function caused by Hurricane Ike. (DREF Elgible Category C - Individual Mitigation Measure)

### **Location Description:**

Construction shall take place at Mayhaw Bayou starting at the downstream side of the FM 1406 crossing located approximately six hundred feet west of the intersection of FM 1406 and SH 124.

#### **Activity Progress Narrative:**

During the reporting period, the project had engineering design completed.



	This Report Period	Cumulative Actual Total / Expected
	Total	Total
# of Linear feet of Public	0	0/2400
Activity funds eligible for DREF	0	0/1798888

## **Beneficiaries Performance Measures**

	Beneficiarie	Beneficiaries - Area Benefit Census Method		k k
	Low	Mod	Total	Low/Mod
# of Persons	0	1651	2742	60.21
LMI%:				

## **Activity Locations**

No Activity Locations found.

# **Other Funding Sources Budgeted - Detail**

## No Other Match Funding Sources Found

#### **Other Funding Sources**

No Other Funding Sources Found Total Other Funding Sources



Grantee Activity Number: Activity Title:

## DRS210031-5-LRGVDC-GLO#12-200-000-5500

Activitiy Category:	Activity Status:
Construction/reconstruction of streets	Under Way
Project Number:	Project Title:
0003	NON-HOUSING
Projected Start Date:	Projected End Date:
10/08/2011	12/31/2018
Benefit Type: Area Benefit (Census)	Completed Activity Actual End Date:
National Objective:	Responsible Organization:
Low/Mod	Combes

Overall	Apr 1 thru Jun 30, 2018	To Date
Total Projected Budget from All Sources	N/A	\$1,053,983.67
Total Budget	\$0.00	\$1,053,983.67
Total Obligated	\$0.00	\$1,053,983.67
Total Funds Drawdown	\$70,971.30	\$832,057.67
Program Funds Drawdown	\$70,971.30	\$832,057.67
Program Income Drawdown	\$0.00	\$0.00
Program Income Received	\$0.00	\$0.00
Total Funds Expended	\$0.00	\$761,086.37
Most Impacted and Distressed Expended	\$0.00	\$0.00
Match Contributed	\$0.00	\$0.00

#### **Activity Description:**

Contractor shall make drainage improvements, including ditch widening and grading, pavement repair, constructing an outfall structure, remove and replacing culverts at existing crossings, and performing site work associated with construction. The Southwest Drainage Ditch discharges into Cameron county drainage district #5 outfall ditch via outfall pipe. Construction shall take place on the Southwest Drain Ditch (located west of Missouri Pacific RR and Business Hwy.77), from State Highway 107 to Starbuck Subdivision Ditch. Construction shall also take place along the ditch at its crossing with Rio Rancho Raod and Elmore Lane. Proposed improvements will significantly increase the capacity of the drainage system and reduce flooding. Improvements will address a failure to function caused by Hurricane Dolly. (DREF: Category C - Individual Mitigation Measure)

#### **Location Description:**

Construction shall take place on the Southwest Drain Ditch (located west of Missouri PRR and Business HWy.77), from State Highway 107 to Starbuck Subdivision Ditch and along the ditch at its crossing with Rio Rancho Road and Elmore Lane.

#### **Activity Progress Narrative:**

During the reporting period, the Combes flood and drainage facilities had construction underway.





	This Report Period	<b>Cumulative Actual Total / Expected</b>
	Total	Total
# of Linear feet of Public	0	0/11232
Activity funds eligible for DREF	0	0/1009242

## **Beneficiaries Performance Measures**

Beneficiaries - Area Benefit Census Method			
Low	Mod	Total	Low/Mod
0	420	688	61.05
	Low	Low Mod	Low Mod Total

## **Activity Locations**

No Activity Locations found.

# **Other Funding Sources Budgeted - Detail**

## No Other Match Funding Sources Found

#### **Other Funding Sources**

No Other Funding Sources Found Total Other Funding Sources



Grantee Activity Number: Activity Title:

## DRS210051-4-HGAC-GLO#11-337-000-5356

Activitiy Category:	Activity Status:
Construction/reconstruction of streets	Under Way
Project Number:	Project Title:
0003	NON-HOUSING
Projected Start Date:	Projected End Date:
09/01/2011	12/31/2018
<b>Benefit Type:</b> Area Benefit (Survey)	Completed Activity Actual End Date:
National Objective:	Responsible Organization:
Low/Mod	Galveston
Program Income Account:	
Getunder1000limit_7.10.2012	

Overall	Apr 1 thru Jun 30, 2018	To Date
Total Projected Budget from All Sources	N/A	\$24,188,038.37
Total Budget	\$0.00	\$24,188,038.37
Total Obligated	\$0.00	\$24,188,038.37
Total Funds Drawdown	\$1,182,102.24	\$22,223,024.29
Program Funds Drawdown	\$1,182,102.24	\$22,223,024.29
Program Income Drawdown	\$0.00	\$0.00
Program Income Received	\$0.00	\$0.00
Total Funds Expended	\$2,378,092.03	\$22,223,024.29
Galveston	\$2,378,092.03	\$22,223,024.29
Most Impacted and Distressed Expended	\$0.00	\$0.00
Match Contributed	\$0.00	\$0.00

### **Activity Description:**

Contractor shall reconstruct city streets using a stabilized subgrade, construct a base layer, and an asphalt pavement or concrete surface. Grantee shall purchase and install a new storm sewer system including Reinforced Concrete Pipe (RCP) culverts, ranging in size from twenty-four inches to sixty-six inches (24 in. - 66 in.), reinforced concrete boxes, inlets, manholes, and associated appurtenances. Grantee shall purchase and install a new water distribution system, including new water lines ranging in size from two inches to thirty inches (2 in.- 30 in.), gate valves, fire hydrants, and associated appurtenances. Grantee shall remove and salvage existing fire hydrants, cut and plug abandoned water lines, make wet connections and Tapping Sleeve and Valve (TS&V) connections, provide a well pointing system, conduct a field survey, and perform site work associated with the construction. Grantee shall remove and replace sewer lines ranging in size from six inches to thirty-six inches (6 in.-36 in.), manholes, rehabilitate sewer lines using cast in place concrete ranging in size from six inches to thirty-six inches (6 in.-36 in.). In addition, Contractor shall install curb, sidewalks and ramps, reflective pavement markings, and remove and dispose of existing roadway material. In addition, Grantee shall remove and dispose of existing culverts, inlets, and manholes; clean and televise sewer system, conduct a field survey, and perform site work associated with the construction. Contractor shall reconstruct city streets using a stabilized subgrade, construct a base layer, and an asphalt pavement or concrete surface. Contractor shall also install curb, sidewalks and ramps, reflective pavement markings, remove and dispose of existing roadway material, and perform site work associated with construction. Contractor shall purchase and install a new storm sewer system including Reinforced Concrete Pipe (RCP) culverts ranging in size from twenty-four inches to sixty-six inches (24 in. - 66 in.), reinforced concrete boxes, inlets, manholes, and other associated appurtenances. In addition, grantee shall remove and dispose of existing culverts, inlets, manholes, and other miscellaneous items as needed. Grantee shall purchase and install a new water distribution system. Including new water lines ranging in size from two inches to thirty inches (2 in. - 30



in.), gate valves, fire hydrants, and other associated appurtenances. Grantee shall remove and salvage existing fire hydrants, cut and plug abandoned water lines, make wet connections and Tapping Sleeve and Valve (TS & V) connections, and provide a well pointing system. Grantee shall remove and replace sewer lines using cast in place concrete. In addition, grantee shall clean and televise sewer system, conduct a field survey, and perform site work associated with the construction. Construction shall take place concurrently with other activities on the streets listed in the table below. Proposed roadway rehabilitation will restore and ensure the function of the roads for primary access and emergency vehicle use. Improvements shall address direct damage caused by Hurricane Ike.

#### **Location Description:**

Construction shall take place concurrently with other activities on 43rd Street from Broadway Boulevard to Avenue U, on 53rd Street from Broadway Boulevard to Seawall Boulevard and on Market Street from 33rd to 14th Street in Galveston Texas.

### **Activity Progress Narrative:**

1094.94 - Salary Allocations

### **Accomplishments Performance Measures**

	This Report Period	Cumulative Actual Total / Expected
	Total	Total
# of Linear feet of Public	0	0/21220

### **Beneficiaries Performance Measures**

	Beneficiaries - Area Benefit Survey Method			
	Low	Mod	Total	Low/Mod
# of Persons	0	31231	49474	63.13

#### **Activity Locations**

No Activity Locations found.

### **Other Funding Sources Budgeted - Detail**

#### No Other Match Funding Sources Found

#### **Other Funding Sources**

No Other Funding Sources Found Total Other Funding Sources





# DRS210068-5-Delta Area Connector LRGVDC-GLO#12-406-000-6453

Activitiy Category:	Activity Status:
Construction/reconstruction of streets	Under Way
Project Number:	Project Title:
0003	NON-HOUSING
Projected Start Date:	Projected End Date:
04/12/2012	12/31/2018
Benefit Type: Area Benefit (Census)	Completed Activity Actual End Date:
National Objective:	Responsible Organization:
Low/Mod	Hidalgo County
Program Income Account:	

GetUnder1000Limit\_7.17.2012

#### Overall

Overall	Apr 1 thru Jun 30, 2018	To Date
Total Projected Budget from All Sources	N/A	\$12,741,305.28
Total Budget	\$0.00	\$12,741,305.28
Total Obligated	\$0.00	\$12,741,305.28
Total Funds Drawdown	\$317,150.08	\$12,322,757.20
Program Funds Drawdown	\$317,150.08	\$12,322,757.20
Program Income Drawdown	\$0.00	\$0.00
Program Income Received	\$0.00	\$0.00
Total Funds Expended	\$539,673.68	\$12,322,757.20
Hidalgo County	\$539,673.68	\$12,322,757.20
Most Impacted and Distressed Expended	\$0.00	\$0.00
Match Contributed	\$0.00	\$0.00

#### **Activity Description:**

Contractor shall construct new storm sewer collection systems, swales, culverts, and outfalls at Colonias Acre Tract, Bernal Heights #1, Bernal Heights #2, Bar, Chapa North, Chapa South, Olivarez#10, Olivarez#4, Puesta del Sol, Sunrise Subdivision, Olivarez #7, Olivearez #9, Olivarez #18, Tijerina Estates, and Mesquite Acres. Work will include installation of box culverts, a gated box structure, concrete headwalls and weirs, irrigation pipes, and associated appurtenances. In addition, Contractor shall clear and grub existing drainage system, excavate channel, install concrete riprap for erosion protection, and perform pavement repair and other site work associated with the construction. Construction shall take place in Hidalgo County, Texas, from Mile 12 ½ Road to the Hidalgo County Drainage District No. 1 Ditch. Proposed improvements will increase the capacity of the drainage system and reduce flooding. Improvements will address a failure to function caused by Hurricane Dolly. (DREF Eligibility: Category C - Individual Mitigation Measure)

### **Location Description:**

Construction shall take place at various locations throughout Hidalgo County, Texas.

### **Activity Progress Narrative:**

During the reporting period, the Hidalgo County Delta Area Connector flood and drainage facilities had construction underway.



	This Report Period	<b>Cumulative Actual Total / Expected</b>
	Total	Total
# of Linear feet of Public	0	0/36650
Activity funds eligible for DREF	0	0/11542325

## **Beneficiaries Performance Measures**

	Beneficiarie	Beneficiaries - Area Benefit Census Method		
	Low	Mod	Total	Low/Mod
# of Persons	0	44321	64690	68.51
LMI%:				

## **Activity Locations**

No Activity Locations found.

# **Other Funding Sources Budgeted - Detail**

## No Other Match Funding Sources Found

#### **Other Funding Sources**

No Other Funding Sources Found Total Other Funding Sources



# DRS210068-5-Penitas Drain LRGVDC-GLO#12-406-000-6453

Activitiy Category:	Activity Status:
Construction/reconstruction of streets	Under Way
Project Number:	Project Title:
0003	NON-HOUSING
Projected Start Date:	Projected End Date:
04/12/2012	12/31/2018
Benefit Type: Area Benefit (Census)	Completed Activity Actual End Date:
National Objective:	Responsible Organization:
Low/Mod	Hidalgo County
Program Income Account:	

GetUnder1000Limit\_7.17.2012

#### Overall

Overall	Apr 1 thru Jun 30, 2018	To Date
Total Projected Budget from All Sources	N/A	\$5,117,958.90
Total Budget	\$0.00	\$5,117,958.90
Total Obligated	\$0.00	\$5,117,958.90
Total Funds Drawdown	\$1,983,970.98	\$4,311,908.41
Program Funds Drawdown	\$1,983,970.98	\$4,311,908.41
Program Income Drawdown	\$0.00	\$0.00
Program Income Received	\$0.00	\$0.00
Total Funds Expended	\$1,995,301.44	\$4,311,908.41
Hidalgo County	\$1,995,301.44	\$4,311,908.41
Most Impacted and Distressed Expended	\$0.00	\$0.00
Match Contributed	\$0.00	\$0.00

### **Activity Description:**

Contractor shall purchase and install box culverts, reinforced Concrete Pipe (RCP) culverts, headwalls, and associated appurtenances. In addition, Contractor shall jack and bore under roadways, excavate ditches and install concrete riprap for erosion protection, and perform site work associated with the construction. Construction shall take place in the Penitas Drainage Basin, from W. Expressway 83 (US 83) to Tom Gill Road in Penitas, Texas. Proposed improvements will increase the capacity of the drainage system and reduce flooding. Improvements will address direct damage caused by Hurricane Ike. (DREF Eligibility: Category C - Individual Mitigation Measure)

### **Location Description:**

Construction shall take place in the Penitas Drainage Basin, from W. Expressway 83 (US 83) to Tom Gill Road in Penitas, Texas.

#### **Activity Progress Narrative:**

During the reporting period, the Hidalgo County Penitas flood and drainage facilities had construction underway.



	This Report Period	<b>Cumulative Actual Total / Expected</b>
	Total	Total
# of Linear feet of Public	0	0/825
Activity funds eligible for DREF	0	0/5687324

## **Beneficiaries Performance Measures**

	Beneficiaries	Beneficiaries - Area Benefit Census Method		
	Low	Mod	Total	Low/Mod
# of Persons	0	4004	6283	63.73
LMI%:				

## **Activity Locations**

No Activity Locations found.

# **Other Funding Sources Budgeted - Detail**

## No Other Match Funding Sources Found

#### **Other Funding Sources**

No Other Funding Sources Found Total Other Funding Sources



# DRS210068-5-South Fork Drain LRGVDC-GLO#12-406-000-6453

Activitiy Category:	Activity Status:
Construction/reconstruction of streets	Under Way
Project Number:	Project Title:
0003	NON-HOUSING
Projected Start Date:	Projected End Date:
04/12/2012	12/31/2018
Benefit Type: Area Benefit (Census)	Completed Activity Actual End Date:
National Objective:	Responsible Organization:
Low/Mod	Hidalgo County
Program Income Account:	

GetUnder1000Limit\_7.17.2012

Overall	Apr 1 thru Jun 30, 2018	To Date
Total Projected Budget from All Sources	N/A	\$3,779,462.02
Total Budget	\$0.00	\$3,779,462.02
Total Obligated	\$0.00	\$3,779,462.02
Total Funds Drawdown	\$0.00	\$3,779,462.02
Program Funds Drawdown	\$0.00	\$3,779,462.02
Program Income Drawdown	\$0.00	\$0.00
Program Income Received	\$0.00	\$0.00
Total Funds Expended	\$0.00	\$3,779,462.02
Most Impacted and Distressed Expended	\$0.00	\$0.00
Match Contributed	\$0.00	\$0.00

#### **Activity Description:**

Contractor shall purchase and install drain check valves for existing outfall structures in the South Floodwater Channel and provide a new storm lateral of approximately ten thousand six hundred eighty-five linear feet (10,685 l.f.) to drain the South Fork Colonia and surrounding area. The work will also include improvements to the South Floodwater Channel's outfall into the US IBWC Floodway. Work will also include existing ditch clearing/grubbing, channel and trench excavation, riprap, installation of storm and irrigation pipe (box and RCP), headwalls, concrete weir, associated appurtenances, and perform site work associated with the construction. Construction shall take place in Hidalgo County, Texas, from west Cage Boulevard (26° 07' 09.35" N, 98° 12' 03.09" W) to the USIBWC Floodway (26° 07' 05.22" N, 98° 06' 05.60" W). Proposed improvements will increase the capacity of the drainage system and reduce flooding.

Contractor shall purchase and install concrete box culverts, a gated box structure, RCP culverts, concrete headwalls and weirs, irrigation pipes and stand pipes, and associated appurtenances. In addition, Contractor shall clear and grub existing drainage system, excavate channel, install concrete riprap for erosion protection, and perform site work associated with the construction. Construction shall take place in Hidalgo County, Texas, from west Cage Boulevard to the USIBWC Floodway. Proposed improvements will increase the capacity of the drainage system and reduce flooding. Improvements will address direct damage caused by Hurricane Ike. (DREF Eligibility: Category C - Individual Mitigation Measure)

### **Location Description:**

Construction shall take place in Hidalgo County, Texas, from west Cage Boulevard to the USIBWC Floodway in Hidalgo County, Texas.

195



### **Activity Progress Narrative:**

### **Accomplishments Performance Measures**

	This Report Period	<b>Cumulative Actual Total / Expected</b>
	Total	Total
# of Linear feet of Public	0	0/9773
Activity funds eligible for DREF	0	0/3737493

### **Beneficiaries Performance Measures**

	Beneficiaries	Beneficiaries - Area Benefit Census Method		
	Low	Mod	Total I	Low/Mod
# of Persons	0	11375	14625	77.78
LMI%:				

# **Activity Locations**

No Activity Locations found.

### **Other Funding Sources Budgeted - Detail**

### No Other Match Funding Sources Found

#### **Other Funding Sources**

No Other Funding Sources Found Total Other Funding Sources



Grantee Activity Number: Activity Title:

### DRS210069-1b-HGAC-GLO#12-203-000-5503

### Activitiy Category:

Construction/reconstruction of water/sewer lines or systems

**Project Number:** 

0003

**Projected Start Date:** 

11/22/2011

Benefit Type: Area Benefit (Census)

#### National Objective:

Low/Mod

Activity Status: Completed Project Title: NON-HOUSING Projected End Date: 12/31/2018 Completed Activity Actual End Date:

Responsible Organization: Hitchcock

Overall	Apr 1 thru Jun 30, 2018	To Date
Total Projected Budget from All Sources	N/A	\$2,014,908.44
Total Budget	\$0.00	\$2,014,908.44
Total Obligated	\$0.00	\$2,014,908.44
Total Funds Drawdown	\$0.00	\$2,014,908.44
Program Funds Drawdown	\$0.00	\$2,014,908.44
Program Income Drawdown	\$0.00	\$0.00
Program Income Received	\$0.00	\$0.00
Total Funds Expended	\$115.18	\$2,014,908.44
Hitchcock	\$115.18	\$2,014,908.44
Most Impacted and Distressed Expended	\$0.00	\$0.00
Match Contributed	\$0.00	\$0.00

#### **Activity Description:**

Contractor shall rehabilitate and/or replace damaged sewer lines, ranging in size from eight-inches to fifteen-inches (8 in. to 15 in.), manholes, lift stations, and associated appurtenances, reconnect service connections, conduct pavement repairs, and perform site work associated with the construction. Construction shall take place on Lazy Lane from FM 2004 to Greenwood Street, on North Bayou Drive from Greenwood Street to Highland Drive, on Highland Drive from North Bayou Drive to Pecan Park Drive, on Greenwood Street from North Bayou Drive to Highland Drive, on Meadow Lane from North Bayou Drive to Highland Drive, on Sunny Circle from North Bayou Drive to End, on Highway 6 from FM 2004 to Woodacres Street, on Amber Drive from Highway 6 to End, on Tacquaro Drive from Highway 6 to End, on Moss Lane from Tacquaro Drive to End, on Woodacres Street from Highway 6 to End, on Woodlawn Street from Woodacres Street to End, on Wallace Street from Bulldog Lane to 6TH Street, on Highway 6 from Main Street to 6TH Street, on Utility Easement from Bayou Glen Street to Oakridge Drive, on Bayou Glen Street from Oakridge Drive to Crestview Street, on FM 2004 from Highway 6 Highland Bayou to Redwood Drive, Temple Drive, on Crestview Street from Bayou Glen Street to Oakridge Drive, on James Lane from FM 2004 to End, on Acorn Lane from FM 2004 to End, on Temple Drive from FM 2004 to Temple Circle, on Temple Circle from Temple Drive to 700 400 ft. North, on Utility Easement between FM 2004 & Temple Circle from Temple Drive to 400 ft. North, on Dispensary Drive from Pigeon Drive to End, on Pigeon Drive from Dispensary Drive to Blimp Base Road500 ft. SE of Commander Roland Drive, and on Fairwood Road from Highway 6 to 200 ft. NorthRidgecrest Street in Hitchcock, Texas. Improvements will address failure to function caused by Hurricane Ike.

### **Location Description:**

Construction shall take place at various locations in Hitchcock, Texas



### **Activity Progress Narrative:**

## **Accomplishments Performance Measures**

	This Report Period	Cumulative Actual Total / Expected
	Total	Total
# of Linear feet of Public	0	26018/24200

### **Beneficiaries Performance Measures**

	Beneficiaries	Beneficiaries - Area Benefit Census Method		
	Low	Mod	Total	Low/Mod
# of Persons	0	3698	6211	59.54
LMI%:				

## **Activity Locations**

No Activity Locations found.

## **Other Funding Sources Budgeted - Detail**

### No Other Match Funding Sources Found

#### **Other Funding Sources**

No Other Funding Sources Found Total Other Funding Sources



## DRS210086-3-DETCOG-GLO#12-204-000-5504

Activitiy Category:	Activity Status:
Public services	Under Way
Project Number:	Project Title:
0003	NON-HOUSING
Projected Start Date:	Projected End Date:
10/24/2011	12/31/2018
<b>Benefit Type:</b> Area Benefit (Census)	Completed Activity Actual End Date:
National Objective:	Responsible Organization:
Low/Mod	Kirbyville

Overall	Apr 1 thru Jun 30, 2018	To Date
Total Projected Budget from All Sources	N/A	\$389,694.66
Total Budget	\$0.00	\$389,694.66
Total Obligated	\$0.00	\$389,694.66
Total Funds Drawdown	\$3,750.00	\$389,694.66
Program Funds Drawdown	\$3,750.00	\$389,694.66
Program Income Drawdown	\$0.00	\$0.00
Program Income Received	\$0.00	\$0.00
Total Funds Expended	(\$7,183.01)	\$389,694.66
Kirbyville	(\$7,183.01)	\$73,524.14
Most Impacted and Distressed Expended	\$0.00	\$0.00
Match Contributed	\$0.00	\$0.00

#### **Activity Description:**

Contractor shall replace damaged power lines, power poles, transformers, and associated appurtenances, approximately 11450 I.f. of improvement. In addition, Contractor shall provide new service drops and connections, remove the abandoned system, and perform site work associated with the construction. Construction shall take place at the following locations: on W Martin L. King Street from East of Lexie Thomas Street to South Herndon Street; on West Lavelle Street from West of South Vallie Avenue to East of South Barrow Avenue; on south Vallie Avenue from West Main Street to West Lavelle Street, on Lavelle Street from McMillan Street to South Herndon Street, and on South Herndon Street from West Lavelle Street to Martin L. King Street. Improvements will address direct damage caused by Hurricane Ike.

### **Location Description:**

Construction shall take place at various locations throughout the city of Kirbyville, Texas.

### **Activity Progress Narrative:**

GA Allocation adjustment per Cyndie, 13.23 - Salary Allocations



	This Report Period	Cumulative Actual Total / Expected
	Total	Total
# of public facilities	0	9650/7

## **Beneficiaries Performance Measures**

	Beneficiaries - Area Benefit Census Method			
	Low	Mod	Total	Low/Mod
# of Persons	0	630	930	67.74

LMI%:

## **Activity Locations**

No Activity Locations found.

# **Other Funding Sources Budgeted - Detail**

# No Other Match Funding Sources Found

**Other Funding Sources** 

No Other Funding Sources Found Total Other Funding Sources





## DRS210086-31-DETCOG-GLO#12-204-000-5504

Activitiy Category:	Activity Status:
Planning	Under Way
Project Number:	Project Title:
0003	NON-HOUSING
Projected Start Date:	Projected End Date:
10/24/2011	12/31/2018
Benefit Type: Area Benefit (Census)	Completed Activity Actual End Date:
National Objective:	Responsible Organization:
Low/Mod	Kirbyville

Overall	Apr 1 thru Jun 30, 2018	To Date
Total Projected Budget from All Sources	N/A	\$29,119.24
Total Budget	\$0.00	\$29,119.24
Total Obligated	\$0.00	\$29,119.24
Total Funds Drawdown	\$0.00	\$29,119.24
Program Funds Drawdown	\$0.00	\$29,119.24
Program Income Drawdown	\$0.00	\$0.00
Program Income Received	\$0.00	\$0.00
Total Funds Expended	\$13.23	\$29,119.24
Kirbyville	\$13.23	\$29,119.24
Most Impacted and Distressed Expended	\$0.00	\$0.00
Match Contributed	\$0.00	\$0.00

#### **Activity Description:**

Contractor shall develop a City Analysis of Impediments (AI) and other important fair housing planning, training, surveying, and testing activities. The proposed project will affirmatively further fair housing by improving housing conditions for the area, and to undertake baseline fair housing planning to identify and remove barriers to fair housing in the community. This project is being undertaken to fulfill requirements of a Conciliation Agreement reached between complainants and the State of Texas, on May 25, 2010, to ensure that recipients of disaster relief funds and other Housing and Urban Development (HUD) funds fulfill AFFH duties. This project area is city-wide. Improvements will address direct damage caused by Hurricane Ike.

#### **Location Description:**

Construction shall take city-wide for Kirbyville Texas.

#### **Activity Progress Narrative:**

Salary Allocations

#### **Accomplishments Performance Measures**

This Report Period

Total

Cumulative Actual Total / Expected Total



### **Beneficiaries Performance Measures**

	Beneficiaries - Area Benefit Census Method			
	Low	Mod	Total	Low/Mod
# of Persons	0	630	930	67.74
LMI%:				

### **Activity Locations**

No Activity Locations found.

## **Other Funding Sources Budgeted - Detail**

### No Other Match Funding Sources Found

#### **Other Funding Sources**

No Other Funding Sources Found Total Other Funding Sources





## DRS210099-1a-Raywood HGAC-GLO#12-219-000-5519

### Activitiy Category:

Construction/reconstruction of water/sewer lines or systems

Project Number:

0003

Projected Start Date:

10/03/2011

Benefit Type: Area Benefit (Census)

# National Objective:

Low/Mod

Activity Status: Under Way Project Title: NON-HOUSING Projected End Date: 12/31/2018 Completed Activity Actual End Date:

Responsible Organization: Liberty County

Overall	Apr 1 thru Jun 30, 2018	To Date
Total Projected Budget from All Sources	N/A	\$593,338.31
Total Budget	\$0.00	\$593,338.31
Total Obligated	\$0.00	\$593,338.31
Total Funds Drawdown	\$52,247.50	\$495,307.83
Program Funds Drawdown	\$52,247.50	\$495,307.83
Program Income Drawdown	\$0.00	\$0.00
Program Income Received	\$0.00	\$0.00
Total Funds Expended	\$354,080.62	\$495,307.83
Liberty County	\$354,080.62	\$495,307.83
Most Impacted and Distressed Expended	\$0.00	\$0.00
Match Contributed	\$0.00	\$0.00

### **Activity Description:**

Contractor shall purchase and install a new PVC water line, install service connections for households, and provide new fire hydrants. Grantee shall tie into existing water lines (including valves and fittings) and perform site work associated with the construction. Construction shall take place on County Road 166 from a point approximately 2,000 feet West of FM 2830 to the intersection of County Road 166 and County Road 1660, on County Road 1660 from the intersection of County Road 166 and County Road 1660 Westerly dead end of road, on existing easement from County Road 1660 Westerly dead end of road, and on County Road 158 Fasterly dead end of road in the unincorporated Raywood area, Northeast of Liberty, Texas. Improvements will address failure to function caused by Hurricane Ike.

## **Location Description:**

Construction shall take place at various locations throughout Liberty County, Texas: on County Road 166 from a point approximately 2,000 feet West of FM 2830 to the intersection of County Road 166 and County Road 1660; on County Road 1660 from the intersection of County Road 166 and County Road 1660 to County Road 1660 Westerly dead end of road; on existing easement from County Road 1660 Westerly dead end of road to County Road 158 Easterly dead end of road; and on County Road 158 from County Road 158 Easterly dead end of road to 700 feet West of County Road 158 Easterly dead end of road in the unincorporated Raywood area, Northeast of Liberty, Texas.



### **Activity Progress Narrative:**

Salary Allocations

#### **Accomplishments Performance Measures**

	This Report Period	Cumulative Actual Total / Expected
	Total	Total
# of Linear feet of Public	0	0/700

## **Beneficiaries Performance Measures**

	Beneficiaries - Area Benefit Census Method			
	Low	Mod	Total	Low/Mod
# of Persons	0	174	283	61.48
LMI%:				

## **Activity Locations**

No Activity Locations found.

## **Other Funding Sources Budgeted - Detail**

#### No Other Match Funding Sources Found

#### **Other Funding Sources**

No Other Funding Sources Found Total Other Funding Sources





## DRS210099-1a-South Cleveland Fire Protection

## **Activity Title:**

## HGAC-GLO#12-219-000-5519

Activitiy Category:
Construction/reconstruction of water/sewer lines or systems
Project Number:
0003
Projected Start Date:
10/03/2011
Benefit Type: Area Benefit (Census)
National Objective:
Low/Mod

Activity Status: Under Way Project Title: NON-HOUSING Projected End Date: 12/31/2018 Completed Activity Actual End Date:

**Responsible Organization:** 

Liberty County

Overall	Apr 1 thru Jun 30, 2018	To Date
Total Projected Budget from All Sources	N/A	\$385,345.36
Total Budget	\$0.00	\$385,345.36
Total Obligated	\$0.00	\$385,345.36
Total Funds Drawdown	\$0.00	\$379,277.70
Program Funds Drawdown	\$0.00	\$379,277.70
Program Income Drawdown	\$0.00	\$0.00
Program Income Received	\$0.00	\$0.00
Total Funds Expended	\$9,454.76	\$379,277.70
Liberty County	\$9,454.76	\$379,277.70
Most Impacted and Distressed Expended	\$0.00	\$0.00
Match Contributed	\$0.00	\$0.00

## **Activity Description:**

Contractor shall purchase and install a new water system that will include PVC water line, and provide new fire hydrants. In addition, Grantee shall tie into existing water lines (including valves and fittings) and perform site work associated with the construction. Construction shall take place on County Road 3372 from County Road 337 to Trapp property easement (proposed South-North), on Trapp property easement (proposed South-North) from County Road 3372 to Tovar property easement (proposed West-East) from Trapp property easement (proposed West-East) from Trapp property easement (proposed South-North) to County Road 3316B, on county Road 3316B from easement to County Road 3311, on County Road 3311 from County Road 3316B to County Road 3314, and on County Road 3314 from County Road 3311 to existing 6 inch tie in line at County Road 3311A in the unincorporated area located south of Cleveland, Texas. Improvements shall address failure to function caused by Hurricane Ike.

### **Location Description:**

Construction shall take place at various locations throughout Liberty County, Texas: on County Road 3372 from County Road 337 to Trapp property easement (proposed South-North), on Trapp property easement (proposed South-North) from County Road 3372 to Tovar property easement (proposed West-East), on Tovar property easement (proposed West-East) from Trapp property easement (proposed South-North) to County Road 3316B, on county Road 3316B from easement to County Road 3311, on County Road 3311 from County Road 3316B to County Road 3314, and on County Road 3314 from County Road 3311 to existing 6 inch tie in line at County Road 3311A in the unincorporated area located south of Cleveland, Texas.



### Activity Progress Narrative:

Salary Allocations

## **Accomplishments Performance Measures**

	This Report Period	<b>Cumulative Actual Total / Expected</b>
	Total	Total
# of public facilities	0	13/13

### **Beneficiaries Performance Measures**

			Beneficiaries - Area Benefit Census Method			
	Low	Mod	Total	Low/Mod		
# of Persons	0	770	1463	52.63		
LMI%:						

## **Activity Locations**

No Activity Locations found.

## **Other Funding Sources Budgeted - Detail**

### No Other Match Funding Sources Found

#### **Other Funding Sources**

No Other Funding Sources Found Total Other Funding Sources



## DRS210099-31-HGAC-GLO#12-219-000-5519

Activitiy Category:	Activity Status:
Planning	Under Way
Project Number:	Project Title:
0003	NON-HOUSING
Projected Start Date:	Projected End Date:
10/03/2011	12/31/2018
Benefit Type: Area Benefit (Census)	Completed Activity Actual End Date:
National Objective:	Responsible Organization:
Low/Mod	Liberty County

Overall	Apr 1 thru Jun 30, 2018	To Date
Total Projected Budget from All Sources	N/A	\$169,618.88
Total Budget	\$0.00	\$169,618.88
Total Obligated	\$0.00	\$169,618.88
Total Funds Drawdown	\$0.00	\$165,938.18
Program Funds Drawdown	\$0.00	\$165,938.18
Program Income Drawdown	\$0.00	\$0.00
Program Income Received	\$0.00	\$0.00
Total Funds Expended	\$23.61	\$165,938.18
Liberty County	\$23.61	\$165,938.18
Most Impacted and Distressed Expended	\$0.00	\$0.00
Match Contributed	\$0.00	\$0.00

#### **Activity Description:**

Contractor shall perform a drainage improvement evaluation study for Batiste Creek downstream of FM 770 to immediately downstream of the confluence with West End Slough in Liberty County, Texas. This evaluation Planning Study will include hydrologic and hydraulic study to establish baseline flooding conditions along the subject creek and evaluate potential flood protection alternate solutions. potential flood protection alternatives; detailed hydraulic study limits for Batiste Creek; a review of feasibility of easement acquisitions; and shall include an environmental determination to determine the extent of construction and final construction design.

#### **Location Description:**

Planning Study for Batiste Creek downstream of FM 770 to immediately downstream of the confluence with West End Slough in Liberty County, Texas.

#### **Activity Progress Narrative:**

Salary Allocations

#### **Accomplishments Performance Measures**



Cumulative Actual Total / Expected Total



### **Beneficiaries Performance Measures**

	Beneficiaries - Area Benefit Census Method			
	Low	Mod	Total	Low/Mod
# of Persons	0	870	1518	57.31
LMI%:				

### **Activity Locations**

No Activity Locations found.

## **Other Funding Sources Budgeted - Detail**

### No Other Match Funding Sources Found

#### **Other Funding Sources**

No Other Funding Sources Found Total Other Funding Sources





Grantee Activity Number: Activity Title:

## DRS210099-4-HGAC-GLO#12-219-000-5519

Activitiy Category:	Activity Status:
Construction/reconstruction of streets	Under Way
Project Number:	Project Title:
0003	NON-HOUSING
Projected Start Date:	Projected End Date:
10/03/2011	12/31/2018
<b>Benefit Type:</b> Area Benefit (Census)	Completed Activity Actual End Date:
National Objective:	Responsible Organization:
Low/Mod	Liberty County

Overall	Apr 1 thru Jun 30, 2018	To Date
Total Projected Budget from All Sources	N/A	\$386,308.41
Total Budget	\$0.00	\$386,308.41
Total Obligated	\$0.00	\$386,308.41
Total Funds Drawdown	\$0.00	\$381,127.71
Program Funds Drawdown	\$0.00	\$381,127.71
Program Income Drawdown	\$0.00	\$0.00
Program Income Received	\$0.00	\$0.00
Total Funds Expended	\$23.61	\$381,127.71
Liberty County	\$23.61	\$381,127.71
Most Impacted and Distressed Expended	\$0.00	\$0.00
Match Contributed	\$0.00	\$0.00

#### **Activity Description:**

Contractor shall rehabilitate existing streets and clean city's ditch. In addition, Contractor will perform site work associated with the construction. Construction shall take place on the following city streets: on CR 6031 from CR 603 to end of road; on CR 6032 from CR 6031 to end of road; on CR 6033 from CR 6031 to End of road; on CR 6035 from CR 6031 to End of road; on CR 6036 from CR 6031 to End of road; on CR 6031 to End of road; on CR 6038 from CR 6031 to End of road; on CR 6038 from CR 6031 to End of road; on CR 6036 from CR 6031 to End of road; on CR 6038 from CR 6031 to End of road; on CR 6038 from CR 6031 to End of road; on CR 6038 from CR 6031 to End of road; on CR 6038 from CR 6031 to End of road. Proposed roadway rehabilitation will restore and ensure the function of the roads for primary access and emergency vehicle use. Improvements will address failure to function caused by Hurricane Ike.

### **Location Description:**

Construction shall take place along various roadways in Liberty County, Texas.

#### **Activity Progress Narrative:**

Salary Allocations

#### **Accomplishments Performance Measures**

This Report Period

Total

Cumulative Actual Total / Expected Total



#### **Beneficiaries Performance Measures**

	Beneficiaries	Beneficiaries - Area Benefit Census Method		
	Low	Mod	Total	Low/Mod
# of Persons	0	1275	2424	52.60
LMI%:				

### **Activity Locations**

No Activity Locations found.

## **Other Funding Sources Budgeted - Detail**

### No Other Match Funding Sources Found

#### **Other Funding Sources**

No Other Funding Sources Found Total Other Funding Sources





## DRS210125-31-DETCOG-GLO#12-222-000-5522

Activitiy Category:	Activity Status:
Planning	Under Way
Project Number:	Project Title:
0003	NON-HOUSING
Projected Start Date:	Projected End Date:
11/01/2011	12/31/2018
Benefit Type: Area Benefit (Census)	Completed Activity Actual End Date:
National Objective:	Responsible Organization:
Low/Mod	Newton

Overall	Apr 1 thru Jun 30, 2018	To Date
Total Projected Budget from All Sources	N/A	\$58,035.98
Total Budget	\$0.00	\$58,035.98
Total Obligated	\$0.00	\$58,035.98
Total Funds Drawdown	\$620.00	\$58,035.98
Program Funds Drawdown	\$620.00	\$58,035.98
Program Income Drawdown	\$0.00	\$0.00
Program Income Received	\$0.00	\$0.00
Total Funds Expended	\$633.23	\$58,035.98
Newton	\$633.23	\$19,541.57
Most Impacted and Distressed Expended	\$0.00	\$0.00
Match Contributed	\$0.00	\$0.00

#### **Activity Description:**

Contractor shall conduct Fair Housing Planning activities and develop a Fair Housing Plan (If Applicable) and/or perform other activities associated with Affirmatively Further Fair Housing (AFFH) issues. The following is a partial list of possible activities to address AFFH issues: conduct an Analysis of Impediments to Fair Housing study and develop strategies to address impediments; hold meetings or other public forums, including community outreach; review local codes, zoning ordinances, master planning documents, etc. and take steps to enable such policies to Affirmatively Further Fair Housing; Publicize the State's procedures regarding Fair Housing discrimination and develop and implement local procedures to assist individuals in filing complaints; provide training; and perform any other activities as needed to comply with local Fair Housing goals and requirements.

#### **Location Description:**

Construction shall take place all around the City of Newton, Texas

### **Activity Progress Narrative:**

Salary Allocations



	This Report Period	Cumulative Actual Total / Expected
	Total	Total
# of Plans or Planning Products	0	1/1

### **Beneficiaries Performance Measures**

	Beneficiaries - Area Benefit Census Method			
	Low	Mod	Total	Low/Mod
# of Persons	0	604	964	62.66

LMI%:

## **Activity Locations**

No Activity Locations found.

# **Other Funding Sources Budgeted - Detail**

# No Other Match Funding Sources Found

**Other Funding Sources** 

No Other Funding Sources Found Total Other Funding Sources



Grantee Activity Number: Activity Title:

## DRS210125-4-DETCOG-GLO#12-222-000-5522

Activitiy Category:	Activity Status:
Construction/reconstruction of streets	Under Way
Project Number:	Project Title:
0003	NON-HOUSING
Projected Start Date:	Projected End Date:
11/01/2011	12/31/2018
Benefit Type: Area Benefit (Census)	Completed Activity Actual End Date:
National Objective:	Responsible Organization:
Low/Mod	Newton

Overall	Apr 1 thru Jun 30, 2018	To Date
Total Projected Budget from All Sources	N/A	\$935,481.63
Total Budget	\$0.00	\$935,481.63
Total Obligated	(\$1,000.00)	\$935,481.63
Total Funds Drawdown	\$1,970.00	\$935,481.63
Program Funds Drawdown	\$1,970.00	\$935,481.63
Program Income Drawdown	\$0.00	\$0.00
Program Income Received	\$0.00	\$0.00
Total Funds Expended	\$1,983.24	\$935,481.63
Newton	\$1,983.24	\$105,185.10
Most Impacted and Distressed Expended	\$0.00	\$0.00
Match Contributed	\$0.00	\$0.00

#### **Activity Description:**

Contractor shall reclaim and re-compact, or re-grade and re-compact existing roadway; stabilize sub-grade and provide material for stabilization; place a 2" hot mix asphaltic surface and provide a prime coat. In addition, contractor shall replace existing culverts and perform site work associated with the construction. Construction shall take place within the City of Newton on the following roads: on Martin L. King Drive from State Highway 87 to Meek Street – North; on Meek Street from Martin L. King Drive to Fair Park Road; on Fair Park Street from Ward Street to Court Street; on Ward Street from Fair Park Street to Bluebonnet Street; on Bluebonnet Street from Timber Lane to Fair Park Street; and on Pine Lane from Timber Lane to Bluebonnet Street. Proposed improvements will restore and ensure the function of the road for primary access and emergency vehicle use. Improvements will address a failure to function caused by Hurricane Ike.

#### **Location Description:**

Construction shall take place on various streets in Newton, Texas.

#### **Activity Progress Narrative:**

Salary Allocations





	This Report Period	Cumulative Actual Total / Expected
	Total	Total
# of Linear feet of Public	0	0/12620

### **Beneficiaries Performance Measures**

	Beneficiaries - Area Benefit Census Method			
	Low	Mod	Total	Low/Mod
# of Persons	0	604	964	62.66

LMI%:

## **Activity Locations**

No Activity Locations found.

# **Other Funding Sources Budgeted - Detail**

# No Other Match Funding Sources Found

**Other Funding Sources** 

No Other Funding Sources Found Total Other Funding Sources





## DRS210126-31-DETCOG-GLO#12-225-000-5526

Activitiy Category:	Activity Status:
Planning	Under Way
Project Number:	Project Title:
0003	NON-HOUSING
Projected Start Date:	Projected End Date:
11/03/2011	12/31/2018
Benefit Type: Area Benefit (Survey)	Completed Activity Actual End Date:
National Objective:	Responsible Organization:
Low/Mod	Newton County

Overall	Apr 1 thru Jun 30, 2018	To Date
Total Projected Budget from All Sources	N/A	\$137,785.25
Total Budget	\$0.00	\$137,785.25
Total Obligated	\$0.00	\$137,785.25
Total Funds Drawdown	\$0.00	\$132,206.69
Program Funds Drawdown	\$0.00	\$132,206.69
Program Income Drawdown	\$0.00	\$0.00
Program Income Received	\$0.00	\$0.00
Total Funds Expended	\$1.50	\$132,206.69
Newton County	\$1.50	\$132,206.69
Most Impacted and Distressed Expended	\$0.00	\$0.00
Match Contributed	\$0.00	\$0.00

#### **Activity Description:**

Contractor shall conduct Fair Housing Planning activities and develop a Fair Housing Plan (If Applicable) and/or perform other activities associated with Affirmatively Further Fair Housing (AFFH) issues. The following is a partial list of possible activities to address AFFH issues: conduct an Analysis of Impediments to Fair Housing study and develop strategies to address impediments; hold meetings or other public forums, including community outreach; review local codes, zoning ordinances, master planning documents, etc. and take steps to enable such policies to Affirmatively Further Fair Housing; Publicize the State's procedures regarding Fair Housing discrimination and develop and implement local procedures to assist individuals in filing complaints; provide training; and perform any other activities as needed to comply with local Fair Housing goals and requirements.

### **Location Description:**

Construction shall take place all around County.

### **Activity Progress Narrative:**

Salary Allocations





	This Report Period	Cumulative Actual Total / Expected
	Total	Total
# of Plans or Planning Products	0	1/1

**Beneficiaries Performance Measures** 

	Beneficiaries - Area Benefit Survey Method			
	Low	Mod	Total	Low/Mod
# of Persons	0	6745	15072	44.75

### **Activity Locations**

No Activity Locations found.

# **Other Funding Sources Budgeted - Detail**

## No Other Match Funding Sources Found

#### **Other Funding Sources**

No Other Funding Sources Found Total Other Funding Sources



# DRS210126-4-CR 1121/1122 DETCOG-GLO#12-225-000-5526

Activitiy Category:	Activity Status:
Construction/reconstruction of streets	Under Way
Project Number:	Project Title:
0003	NON-HOUSING
Projected Start Date:	Projected End Date:
11/03/2011	12/31/2018
Benefit Type: Area Benefit (Survey)	Completed Activity Actual End Date:
National Objective:	Responsible Organization:
Low/Mod	Newton County

Overall	Apr 1 thru Jun 30, 2018	To Date
Total Projected Budget from All Sources	N/A	\$40,753.92
Total Budget	\$0.00	\$40,753.92
Total Obligated	\$0.00	\$40,753.92
Total Funds Drawdown	\$0.00	\$40,289.02
Program Funds Drawdown	\$0.00	\$40,289.02
Program Income Drawdown	\$0.00	\$0.00
Program Income Received	\$0.00	\$0.00
Total Funds Expended	\$1.50	\$40,289.02
Newton County	\$1.50	\$33,831.44
Most Impacted and Distressed Expended	\$0.00	\$0.00
Match Contributed	\$0.00	\$0.00

# Activity Description:

Contractor shall provide funds for the rental of oil sand mixing equipment and operator, re-grade and compact existing roadway, and construct an oil sand surface. In addition, Contractor shall perform site work associated with the construction. Construction shall take place on CR 1121 from US 190 to CR 1122 and on CR 1122 from US 190 to CR 1121 in Precinct 2 in Newton County, Texas. County workforces will be utilized for repairs and construction. Proposed improvements will restore and ensure the function of the road for primary access and emergency vehicle use. Improvements shall address a failure to function caused by Hurricane Ike.

#### **Location Description:**

Construction shall take place on CR 1121 from US 190 to CR 1122 and on CR 1122 from US 190 to CR 1121 in Precinct 2 in Newton County, Texas.

#### **Activity Progress Narrative:**

Salary Allocations

# **Accomplishments Performance Measures**





	Beneficiaries - Area Benefit Survey Method			
	Low	Mod	Total	Low/Mod
# of Persons	0	20	20	100.00
Activity Locations				
No Activity Locations found.				
Other Funding Sources Budgeted - Detail				
No Other Match Funding Sources Found				

#### **Other Funding Sources**

No Other Funding Sources Found Total Other Funding Sources





# DRS210126-4-CR 3018-3023 DETCOG-GLO#12-225-000-5526

Activitiy Category:	Activity Status:
Construction/reconstruction of streets	Under Way
Project Number:	Project Title:
0003	NON-HOUSING
Projected Start Date:	Projected End Date:
11/03/2011	12/31/2018
Benefit Type: Area Benefit (Survey)	Completed Activity Actual End Date:
National Objective:	Responsible Organization:
Low/Mod	Newton County

Overall	Apr 1 thru Jun 30, 2018	To Date
Total Projected Budget from All Sources	N/A	\$78,266.40
Total Budget	\$0.00	\$78,266.40
Total Obligated	\$0.00	\$78,266.40
Total Funds Drawdown	\$0.00	\$77,801.50
Program Funds Drawdown	\$0.00	\$77,801.50
Program Income Drawdown	\$0.00	\$0.00
Program Income Received	\$0.00	\$0.00
Total Funds Expended	\$1.49	\$77,801.50
Newton County	\$1.49	\$71,343.92
Most Impacted and Distressed Expended	\$0.00	\$0.00
Match Contributed	\$0.00	\$0.00

# **Activity Description:**

Contractor shall provide funds for the rental of oil sand mixing equipment and operator, re-grade and compact existing roadway, and construct an oil sand surface. In addition, Contractor shall perform site work associated with the construction. Construction shall take place on CR 3018 from CR 3017 to end, on CR 3019 from 3018 to end, on CR 3020 from CR 3019 to end, on CR 3021 from CR 3018 to end, on CR 3022 from CR 3021 to end, and on CR 3023 from CR 3018 to end in Precinct 2 in Newtcon County, Texas. County workforces will be utilized for repairs and construction. Proposed improvements will restore and ensure the function of the road for primary access and emergency vehicle use. Improvements shall address a failure to function caused by Hurricane Ike.

#### **Location Description:**

Construction shall take place along various roadways in Precinct 2 in Newton County, Texas.

#### **Activity Progress Narrative:**

Salary Allocations

#### **Accomplishments Performance Measures**

This Report Period

Total



0

#### **Beneficiaries Performance Measures**

	Beneficiaries - Area Benefit Survey Method			
	Low	Mod	Total	Low/Mod
# of Persons	0	26	26	100.00
Activity Locations				
No Activity Locations found.				
Other Funding Sources Budgeted - Detail				
No Other Match Funding Sources Found				

#### **Other Funding Sources**

No Other Funding Sources Found Total Other Funding Sources



# DRS210126-4-CR 3063/3065 DETCOG-GLO#12-225-000-5526

Activitiy Category:	Activity Status:
Construction/reconstruction of streets	Under Way
Project Number:	Project Title:
0003	NON-HOUSING
Projected Start Date:	Projected End Date:
11/03/2011	12/31/2018
Benefit Type: Area Benefit (Survey)	Completed Activity Actual End Date:
National Objective:	Responsible Organization:
Low/Mod	Newton County

Overall	Apr 1 thru Jun 30, 2018	To Date
Total Projected Budget from All Sources	N/A	\$95,164.84
Total Budget	\$0.00	\$95,164.84
Total Obligated	\$0.00	\$95,164.84
Total Funds Drawdown	\$0.00	\$94,699.94
Program Funds Drawdown	\$0.00	\$94,699.94
Program Income Drawdown	\$0.00	\$0.00
Program Income Received	\$0.00	\$0.00
Total Funds Expended	\$1.49	\$94,699.94
Newton County	\$1.49	\$87,778.94
Most Impacted and Distressed Expended	\$0.00	\$0.00
Match Contributed	\$0.00	\$0.00

# Activity Description:

Contractor shall provide funds for the rental of oil sand mixing equipment and operator, re-grade and compact existing roadway, and construct an oil sand surface. In addition, Contractor shall perform site work associated with the construction. Construction shall take place on CR 3063 from CR 3073 to a point approximately 0.62 miles North and on CR 3065 from CR 3063 to a point approximately 0.68 miles North in Precinct 1 in Newton County, Texas. County workforces will be utilized for repairs and construction. Proposed improvements will restore and ensure the function of the road for primary access and emergency vehicle use. Improvements shall address a failure to function caused by Hurricane Ike.

# **Location Description:**

Construction shall take place on CR 3063 from CR 3073 to a point approximately 0.62 miles North and on CR 3065 from CR 3063 to a point approximately 0.68 miles North in Precinct 1 in Newton County, Texas.

#### **Activity Progress Narrative:**

Salary Allocations



# **Accomplishments Performance Measures**

	This Report Period	<b>Cumulative Actual Total / Expected</b>
	Total	Total
# of Linear feet of Public	0	0/6850

# **Beneficiaries Performance Measures**

	Beneficiaries - Area Benefit Survey Method			
	Low	Mod	Total	Low/Mod
# of Persons	0	44	57	77.19

# **Activity Locations**

No Activity Locations found.

# **Other Funding Sources Budgeted - Detail**

# No Other Match Funding Sources Found

#### **Other Funding Sources**

No Other Funding Sources Found Total Other Funding Sources



# DRS210126-4-CR 3068 DETCOG-GLO#12-225-000-5526

Activitiy Category:	Activity Status:
Construction/reconstruction of streets	Under Way
Project Number:	Project Title:
0003	NON-HOUSING
Projected Start Date:	Projected End Date:
11/03/2011	12/31/2018
Benefit Type: Area Benefit (Survey)	Completed Activity Actual End Date:
National Objective:	Responsible Organization:
Low/Mod	Newton County

Overall	Apr 1 thru Jun 30, 2018	To Date
Total Projected Budget from All Sources	N/A	\$105,647.34
Total Budget	\$0.00	\$105,647.34
Total Obligated	\$0.00	\$105,647.34
Total Funds Drawdown	\$0.00	\$105,182.44
Program Funds Drawdown	\$0.00	\$105,182.44
Program Income Drawdown	\$0.00	\$0.00
Program Income Received	\$0.00	\$0.00
Total Funds Expended	\$1.49	\$105,182.44
Newton County	\$1.49	\$98,261.43
Most Impacted and Distressed Expended	\$0.00	\$0.00
Match Contributed	\$0.00	\$0.00

# **Activity Description:**

Contractor shall provide funds for the rental of oil sand mixing equipment and operator, re-grade and compact existing roadway, and construct an oil sand surface. In addition, Contractor shall perform site work associated with the construction. Construction shall take place on County Road 3068 from SH 87 to a point approximately 1.3 miles south in Precinct 1 in Newton County, Texas. County workforces will be utilized for repairs and construction. Proposed improvements will restore and ensure the function of the road for primary access and emergency vehicle use. Improvements shall address a failure to function caused by Hurricane Ike.

#### **Location Description:**

Construction shall take place on County Road 3068 from SH 87 to a point approximately 1.3 miles south in Precinct 1 in Newton County, Texas.

#### **Activity Progress Narrative:**

Salary Allocations

# **Accomplishments Performance Measures**





	Beneficiaries - Area Benefit Survey Method			
	Low	Mod	Total	Low/Mod
# of Persons	0	107	129	82.95
Activity Locations				
No Activity Locations found.				
Other Funding Sources Budgeted - Detail No Other Match Funding Sources Found				

#### **Other Funding Sources**

No Other Funding Sources Found Total Other Funding Sources



# Activitiy Category:

Construction/reconstruction of streets

Project Number: 0003

- -

Projected Start Date:

11/03/2011

Benefit Type: Area Benefit (Survey)

#### National Objective: Low/Mod

DRS210126-4-CR 3089 DETCOG-GLO#12-225-000-5526

> Activity Status: Under Way Project Title: NON-HOUSING Projected End Date: 12/31/2018 Completed Activity Actual End Date:

Responsible Organization: Newton County

Overall	Apr 1 thru Jun 30, 2018	To Date
Total Projected Budget from All Sources	N/A	\$40,908.80
Total Budget	\$0.00	\$40,908.80
Total Obligated	\$0.00	\$40,908.80
Total Funds Drawdown	\$0.00	\$40,593.90
Program Funds Drawdown	\$0.00	\$40,593.90
Program Income Drawdown	\$0.00	\$0.00
Program Income Received	\$0.00	\$0.00
Total Funds Expended	\$1.49	\$40,593.90
Newton County	\$1.49	\$1,466.40
Most Impacted and Distressed Expended	\$0.00	\$0.00
Match Contributed	\$0.00	\$0.00

# **Activity Description:**

Contractor shall provide funds for the rental of oil sand mixing equipment and operator, re-grade and compact existing roadway, and construct an oil sand surface. In addition, Contractor shall perform site work associated with the construction. Construction shall take place on County Road 3089 from FM 1004 to a point approximately 0.5 miles north in Precinct 1 in Newton County, Texas. County workforces will be utilized for repairs and construction. Proposed improvements will restore and ensure the function of the road for primary access and emergency vehicle use. Improvements shall address a failure to function caused by Hurricane Ike.

# **Location Description:**

Construction shall take place on County Road 3089 from FM 1004 to a point approximately 0.5 miles north in Precinct 1 in Newton County, Texas.

#### **Activity Progress Narrative:**

Salary Allocations

# **Accomplishments Performance Measures**





	Beneficiaries - Area Benefit Survey Method			
	Low	Mod	Total	Low/Mod
# of Persons	0	15	20	75.00
Activity Locations				
No Activity Locations found.				
Other Funding Sources Budgeted - Detail				
No Other Match Funding Sources Found				

#### **Other Funding Sources**

No Other Funding Sources Found Total Other Funding Sources



# DRS210126-4-CR 3102 DETCOG-GLO#12-225-000-5526

Activitiy Category:	Activity Status:
Construction/reconstruction of streets	Under Way
Project Number:	Project Title:
0003	NON-HOUSING
Projected Start Date:	Projected End Date:
11/03/2011	12/31/2018
Benefit Type: Area Benefit (Survey)	Completed Activity Actual End Date:
National Objective:	Responsible Organization:
Low/Mod	Newton County

Overall	Apr 1 thru Jun 30, 2018	To Date
Total Projected Budget from All Sources	N/A	\$120,688.86
Total Budget	\$0.00	\$120,688.86
Total Obligated	\$0.00	\$120,688.86
Total Funds Drawdown	\$0.00	\$120,223.96
Program Funds Drawdown	\$0.00	\$120,223.96
Program Income Drawdown	\$0.00	\$0.00
Program Income Received	\$0.00	\$0.00
Total Funds Expended	\$1.49	\$120,223.96
Newton County	\$1.49	\$33,485.21
Most Impacted and Distressed Expended	\$0.00	\$0.00
Match Contributed	\$0.00	\$0.00

# Activity Description:

Contractor shall provide funds for the rental of oil sand mixing equipment and operator, re-grade and compact existing roadway, and construct an oil sand surface. In addition, Contractor shall perform site work associated with the construction. Construction shall take place on County Road 3102 from CR 3094 to a point approximately 1.5 miles east in Precinct 1 in Newton County, Texas. County workforces will be utilized for repairs and construction. Proposed improvements will restore and ensure the function of the road for primary access and emergency vehicle use. Improvements shall address a failure to function caused by Hurricane Ike.

#### **Location Description:**

Construction shall take place on County Road 3102 from CR 3094 to a point approximately 1.5 miles east in Precinct 1 in Newton County, Texas.

#### **Activity Progress Narrative:**

Salary Allocations

# **Accomplishments Performance Measures**





# Beneficiaries - Area Benefit Survey Method Low Mod Total Low/Mod # of Persons 0 40 48 83.33 Activity Locations No Activity Locations found. Volume <t

# No Other Match Funding Sources Found

#### **Other Funding Sources**

No Other Funding Sources Found Total Other Funding Sources





# DRS210126-4-CR 4002/4004/4017 DETCOG-GLO#12-225-000-5526

Activitiy Category:	Activity Status:
Construction/reconstruction of streets	Under Way
Project Number:	Project Title:
0003	NON-HOUSING
Projected Start Date:	Projected End Date:
11/03/2011	12/31/2018
Benefit Type: Area Benefit (Survey)	Completed Activity Actual End Date:
National Objective:	Responsible Organization:
Low/Mod	Newton County

Overall Total Projected Budget from All Sources	<b>Apr 1 thru Jun 30, 2018</b> N/A	<b>To Date</b> \$230,587.85
Total Budget	\$0.00	\$230,587.85
Total Obligated	\$0.00	\$230,587.85
Total Funds Drawdown	\$0.00	\$230,122.95
Program Funds Drawdown	\$0.00	\$230,122.95
Program Income Drawdown	\$0.00	\$0.00
Program Income Received	\$0.00	\$0.00
Total Funds Expended	\$1.49	\$230,122.95
Newton County	\$1.49	\$222,773.94
Most Impacted and Distressed Expended	\$0.00	\$0.00
Match Contributed	\$0.00	\$0.00

# Activity Description:

Contractor shall provide funds for the rental of oil sand mixing equipment and operator, re-grade and compact existing roadway, and construct an oil sand surface. In addition, Contractor shall perform site work associated with the construction. Construction shall take place on CR 4002 from a point approximately 2,100 feet South of the North intersection with CR 4004 to South intersection with CR 4004, on CR 4004 from North intersection with CR 4002 to a point approximately 0.25 miles South, on CR 4004 from South intersection with CR 4002 to CR 4017, and on CR 4017 from CR 4004 to end in Precinct 1 in Newton County, Texas. County workforces will be utilized for repairs and construction. Proposed improvements will restore and ensure the function of the road for primary access and emergency vehicle use. Improvements shall address a failure to function caused by Hurricane Ike.

#### **Location Description:**

Construction shall take place along various roadways in Newton County, Texas.

#### **Activity Progress Narrative:**

Salary Allocations



# **Accomplishments Performance Measures**

	This Report Period	Cumulative Actual Total / Expected
	Total	Total
# of Linear feet of Public	0	0/16280

**Beneficiaries Performance Measures** 

	Beneficiaries - Area Benefit Survey Method			
	Low	Mod	Total	Low/Mod
# of Persons	0	128	140	91.43

# **Activity Locations**

No Activity Locations found.

# **Other Funding Sources Budgeted - Detail**

# No Other Match Funding Sources Found

#### **Other Funding Sources**

No Other Funding Sources Found Total Other Funding Sources



# DRS210126-4-CR 4040 DETCOG-GLO#12-225-000-5526

Activitiy Category:	Activity Status:
Construction/reconstruction of streets	Under Way
Project Number:	Project Title:
0003	NON-HOUSING
Projected Start Date:	Projected End Date:
11/03/2011	12/31/2018
Benefit Type: Area Benefit (Survey)	Completed Activity Actual End Date:
National Objective:	Responsible Organization:
Low/Mod	Newton County

Overall	Apr 1 thru Jun 30, 2018	To Date
Total Projected Budget from All Sources	N/A	\$167,577.85
Total Budget	\$0.00	\$167,577.85
Total Obligated	\$0.00	\$167,577.85
Total Funds Drawdown	\$0.00	\$167,112.95
Program Funds Drawdown	\$0.00	\$167,112.95
Program Income Drawdown	\$0.00	\$0.00
Program Income Received	\$0.00	\$0.00
Total Funds Expended	\$1.49	\$167,112.95
Newton County	\$1.49	\$116,370.25
Most Impacted and Distressed Expended	\$0.00	\$0.00
Match Contributed	\$0.00	\$0.00

# **Activity Description:**

Contractor shall provide funds for the rental of oil sand mixing equipment and operator, re-grade and compact existing roadway, and construct an oil sand surface. In addition, Contractor shall perform site work associated with the construction. Construction shall take place on County Road 4040 from a point approximately 1,000 LF south of FM 363 to a point approximately 2 miles south in Precinct 1 in Newton County, Texas. County workforces will be utilized for repairs and construction. Proposed improvements will restore and ensure the function of the road for primary access and emergency vehicle use. Improvements shall address a failure to function caused by Hurricane Ike.

# **Location Description:**

Construction shall take place on County Road 4040 from a point approximately 1,000 LF south of FM 363 to a point approximately 2 miles south in Precinct 1 in Newton County, Texas.

#### **Activity Progress Narrative:**

Salary Allocations



# **Accomplishments Performance Measures**

	This Report Period	Cumulative Actual Total / Expected
	Total	Total
# of Linear feet of Public	0	0/10100

**Beneficiaries Performance Measures** 

	Beneficiaries - Area Benefit Survey Method			
	Low	Mod	Total	Low/Mod
# of Persons	0	25	30	83.33

# **Activity Locations**

No Activity Locations found.

# **Other Funding Sources Budgeted - Detail**

# No Other Match Funding Sources Found

#### **Other Funding Sources**

No Other Funding Sources Found Total Other Funding Sources



# DETCOG-GLO#12-225-000-5526

DRS210126-4-CR 4056

Activitiy Category:	Activ
Construction/reconstruction of streets	Under
Project Number:	Proje
0003	NON-
Projected Start Date:	Proje
11/03/2011	12/31
<b>Benefit Type:</b> Area Benefit (Survey)	Com
National Objective:	Resp
Low/Mod	Newto

Activity Status: Jnder Way Project Title: NON-HOUSING Projected End Date: 12/31/2018 Completed Activity Actual End Date:

Responsible Organization: Newton County

Overall	Apr 1 thru Jun 30, 2018	To Date
Total Projected Budget from All Sources	N/A	\$274,939.84
Total Budget	\$0.00	\$274,939.84
Total Obligated	\$0.00	\$274,939.84
Total Funds Drawdown	\$0.00	\$274,319.89
Program Funds Drawdown	\$0.00	\$274,319.89
Program Income Drawdown	\$0.00	\$0.00
Program Income Received	\$0.00	\$0.00
Total Funds Expended	\$1.50	\$274,319.89
Newton County	\$1.50	\$274,319.89
Most Impacted and Distressed Expended	\$0.00	\$0.00
Match Contributed	\$0.00	\$0.00

#### **Activity Description:**

Contractor shall reclaim, regrade and compact existing roadway, and construct a crushed limestone surface. In addition, Contractor shall perform site work associated with the construction. Construction shall take place on County Road 4055 from FM 2460 to County Road 4056. Contractor shall provide funds for the rental of oil sand mixing equipment and operator, reclaim, regrade and compact existing roadway, and construct an oil sand surface. In addition, Contractor shall perform site work associated with the construction on County Road 4056 from County Road 4055 to State Highway 87. Improvements will address a failure to function caused by Hurricane Ike.

#### **Location Description:**

Construction shall take place on County Road 4055 from FM 2460 to County Road 4056 and on County Road 4056 from County Road 4055 to State Highway 87 in Newton County, Texas.

#### **Activity Progress Narrative:**

Salary Allocations

# **Accomplishments Performance Measures**





0

#### **Beneficiaries Performance Measures**

	Beneficiaries - Area Benefit Survey Method			
	Low	Mod	Total	Low/Mod
# of Persons	0	78	99	78.79
Activity Locations				
No Activity Locations found.				
Other Funding Sources Budgeted - Detail				
No Other Match Funding Sources Found				

#### **Other Funding Sources**

No Other Funding Sources Found Total Other Funding Sources



# DETCOG-

# Activitiy Category:

Construction/reconstruction of streets

Project Number: 0003

Projected Start Date:

11/03/2011

Benefit Type: Area Benefit (Survey)

#### National Objective: Low/Mod

DRS210126-4-CR 4059 DETCOG-GLO#12-225-000-5526

> Activity Status: Under Way Project Title: NON-HOUSING Projected End Date: 12/31/2018 Completed Activity Actual End Date:

Responsible Organization: Newton County

Overall	Apr 1 thru Jun 30, 2018	To Date
Total Projected Budget from All Sources	N/A	\$48,523.90
Total Budget	\$0.00	\$48,523.90
Total Obligated	\$0.00	\$48,523.90
Total Funds Drawdown	\$0.00	\$48,059.01
Program Funds Drawdown	\$0.00	\$48,059.01
Program Income Drawdown	\$0.00	\$0.00
Program Income Received	\$0.00	\$0.00
Total Funds Expended	\$1.49	\$11,050.84
Newton County	\$1.49	\$11,050.84
Most Impacted and Distressed Expended	\$0.00	\$0.00
Match Contributed	\$0.00	\$0.00

# **Activity Description:**

Contractor shall provide funds for the rental of oil sand mixing equipment and operator, re-grade and compact existing roadway, and construct an oil sand surface. In addition, Contractor shall perform site work associated with the construction. Construction shall take place on County Road 4059 from FM 2460 to a point approximately 0.57 miles north in Precinct 2 in Newton County, Texas. County workforces will be utilized for repairs and construction. Proposed improvements will restore and ensure the function of the road for primary access and emergency vehicle use. Improvements shall address a failure to function caused by Hurricane Ike.

# **Location Description:**

Construction shall take place on County Road 4059 from FM 2460 to a point approximately 0.57 miles north in Precinct 2 in Newton County, Texas.

# **Activity Progress Narrative:**

Salary Allocations

# **Accomplishments Performance Measures**





	Beneficiaries - Area Benefit Survey Method			
	Low	Mod	Total	Low/Mod
# of Persons	0	16	22	72.73
Activity Locations				
No Activity Locations found.				
Other Funding Sources Budgeted - Detail				
No Other Match Funding Sources Found				

#### **Other Funding Sources**

No Other Funding Sources Found Total Other Funding Sources



# DRS210126-4-CR 4065 DETCOG-GLO#12-225-000-5526

Activitiy Category:	Activity Status:
Construction/reconstruction of streets	Under Way
Project Number:	Project Title:
0003	NON-HOUSING
Projected Start Date:	Projected End Date:
11/03/2011	12/31/2018
Benefit Type: Area Benefit (Survey)	Completed Activity Actual End Date:
National Objective:	Responsible Organization:
Low/Mod	Newton County

Overall	Apr 1 thru Jun 30, 2018	To Date
Total Projected Budget from All Sources	N/A	\$50,536.41
Total Budget	\$0.00	\$50,536.41
Total Obligated	\$0.00	\$50,536.41
Total Funds Drawdown	\$0.00	\$50,071.51
Program Funds Drawdown	\$0.00	\$50,071.51
Program Income Drawdown	\$0.00	\$0.00
Program Income Received	\$0.00	\$0.00
Total Funds Expended	\$1.50	\$11,699.01
Newton County	\$1.50	\$11,699.01
Most Impacted and Distressed Expended	\$0.00	\$0.00
Match Contributed	\$0.00	\$0.00

#### **Activity Description:**

Contractor shall provide funds for the rental of oil sand mixing equipment and operator, re-grade and compact existing roadway, and construct an oil sand surface. In addition, Contractor shall perform site work associated with the construction. Construction shall take place on County Road 4065 from FM 1416 to a point approximately 0.63 miles north in Precinct 2 in Newton County, Texas. County workforces will be utilized for repairs and construction. Proposed improvements will restore and ensure the function of the road for primary access and emergency vehicle use. Improvements shall address a failure to function caused by Hurricane Ike.

#### **Location Description:**

Construction shall take place on County Road 4065 from FM 1416 to a point approximately 0.63 miles north in Precinct 2 in Newton County, Texas.

#### **Activity Progress Narrative:**

Salary Allocations

# **Accomplishments Performance Measures**





	Beneficiaries - Area Benefit Survey Method			I.
	Low	Mod	Total	Low/Mod
# of Persons	0	59	70	84.29
Activity Locations				
No Activity Locations found.				
Other Funding Sources Budgeted - Detail				
No Other Match Funding Sources Found				
Other Funding Sources				Amount

No Other Funding Sources Found Total Other Funding Sources



# DRS210126-4-CR 4067 DETCOG-GLO#12-225-000-5526

Activitiy Category:	Activity Status:
Construction/reconstruction of streets	Under Way
Project Number:	Project Title:
0003	NON-HOUSING
Projected Start Date:	Projected End Date:
11/03/2011	12/31/2018
Benefit Type: Area Benefit (Survey)	Completed Activity Actual End Date:
National Objective:	Responsible Organization:
Low/Mod	Newton County

Overall	Apr 1 thru Jun 30, 2018	To Date
Total Projected Budget from All Sources	N/A	\$16,986.39
Total Budget	\$0.00	\$16,986.39
Total Obligated	\$0.00	\$16,986.39
Total Funds Drawdown	\$0.00	\$16,671.49
Program Funds Drawdown	\$0.00	\$16,671.49
Program Income Drawdown	\$0.00	\$0.00
Program Income Received	\$0.00	\$0.00
Total Funds Expended	\$1.49	\$16,671.49
Newton County	\$1.49	\$16,671.49
Most Impacted and Distressed Expended	\$0.00	\$0.00
Match Contributed	\$0.00	\$0.00

# Activity Description:

Contractor shall provide funds for the rental of oil sand mixing equipment and operator, re-grade and compact existing roadway, and construct an oil sand surface. In addition, Grantee shall perform site work associated with the construction. Construction shall take place on County Road 4067 from FM 2460 to End in Precinct 2 in Newton County, Texas. County workforces will be utilized for repairs and construction. Proposed improvements will restore and ensure the function of the road for primary access and emergency vehicle use. Improvements shall address a failure to function caused by Hurricane Ike.

#### **Location Description:**

Construction shall take place on County Road 4067 from FM 2460 to End in Precinct 2 in Newton County, Texas.

#### **Activity Progress Narrative:**

Salary Allocations

#### **Accomplishments Performance Measures**

This Report Period Total



# Beneficiaries - Area Benefit Survey MethodLowModTotalLow/Mod01616100.00

# of Persons

# Activity Locations

No Activity Locations found.

# Other Funding Sources Budgeted - Detail No Other Match Funding Sources Found

#### **Other Funding Sources**

No Other Funding Sources Found Total Other Funding Sources



# DRS210126-4-CR 4089/4094 DETCOG-GLO#12-225-000-5526

Activitiy Category:	Activity Status:
Construction/reconstruction of streets	Under Way
Project Number:	Project Title:
0003	NON-HOUSING
Projected Start Date:	Projected End Date:
11/03/2011	12/31/2018
Benefit Type: Area Benefit (Survey)	Completed Activity Actual End Date:
National Objective:	Responsible Organization:
Low/Mod	Newton County

Overall	Apr 1 thru Jun 30, 2018	To Date
Total Projected Budget from All Sources	N/A	\$105,854.09
Total Budget	\$0.00	\$105,854.09
Total Obligated	\$0.00	\$105,854.09
Total Funds Drawdown	\$0.00	\$105,539.29
Program Funds Drawdown	\$0.00	\$105,539.29
Program Income Drawdown	\$0.00	\$0.00
Program Income Received	\$0.00	\$0.00
Total Funds Expended	\$1.49	\$105,539.29
Newton County	\$1.49	\$105,539.29
Most Impacted and Distressed Expended	\$0.00	\$0.00
Match Contributed	\$0.00	\$0.00

#### **Activity Description:**

Contractor shall provide funds for the rental of oil sand mixing equipment and operator, regrade and compact existing roadway, and construct an oil sand surface. In addition, Contractor shall perform site work associated with the construction. Construction shall take place on County Road 4089 from FM 1416 to FM 1416; and on County Road 4094 from County Road 4089 to FM 1416. Improvements will address a failure to function caused by Hurricane Ike.

#### **Location Description:**

Construction shall take place on County Road 4089 from FM 1416 to FM 1416 and on County Road 4094 from CR 4089 to FM 1416 in Newton County, Texas.

#### **Activity Progress Narrative:**

Salary Allocations

# **Accomplishments Performance Measures**

	This Report Period	<b>Cumulative Actual Total / Expected</b>
	Total	Total
# of Linear feet of Public	0	5500/5250



	Beneficiaries - Area Benefit Survey Method			
	Low	Mod	Total	Low/Mod
# of Persons	0	55	64	85.94
Activity Locations No Activity Locations found.				
Other Funding Sources Budgeted - Detail				

# No Other Match Funding Sources Found

#### **Other Funding Sources**

No Other Funding Sources Found Total Other Funding Sources



# DRS210126-4-CR 4091 DETCOG-GLO#12-225-000-5526

Activitiy Category:	Activity Status:
Construction/reconstruction of streets	Under Way
Project Number:	Project Title:
0003	NON-HOUSING
Projected Start Date:	Projected End Date:
11/03/2011	12/31/2018
Benefit Type: Area Benefit (Survey)	Completed Activity Actual End Date:
National Objective:	Responsible Organization:
Low/Mod	Newton County

Overall	Apr 1 thru Jun 30, 2018	To Date
Total Projected Budget from All Sources	N/A	\$26,023.93
Total Budget	\$0.00	\$26,023.93
Total Obligated	\$0.00	\$26,023.93
Total Funds Drawdown	\$0.00	\$25,402.99
Program Funds Drawdown	\$0.00	\$25,402.99
Program Income Drawdown	\$0.00	\$0.00
Program Income Received	\$0.00	\$0.00
Total Funds Expended	\$1.50	\$8,926.20
Newton County	\$1.50	\$8,926.20
Most Impacted and Distressed Expended	\$0.00	\$0.00
Match Contributed	\$0.00	\$0.00

# **Activity Description:**

Contractor shall provide funds for the rental of oil sand mixing equipment and operator, re-grade and compact existing roadway, and construct an oil sand surface. In addition, Contractor shall perform site work associated with the construction. Construction shall take place on County Road 4091 from FM 1416 to FM 1416 in Precinct 2 in Newton County, Texas. County workforces will be utilized for repairs and construction. Proposed improvements will restore and ensure the function of the road for primary access and emergency vehicle use. Improvements shall address a failure to function caused by Hurricane Ike.

# **Location Description:**

Construction shall take place on County Road 4091 from FM 1416 to FM 1416 in Precinct 2 in Newton County, Texas.

#### **Activity Progress Narrative:**

Salary Allocations

# **Accomplishments Performance Measures**





# Beneficiaries - Area Benefit Survey MethodLowModTotalLow/Mod0060.00

# **Activity Locations**

# of Persons

No Activity Locations found.

# Other Funding Sources Budgeted - Detail No Other Match Funding Sources Found

#### **Other Funding Sources**

No Other Funding Sources Found Total Other Funding Sources



# DRS210126-4-CR 4095 DETCOG-GLO#12-225-000-5526

Activitiy Category:	Activity Status:
Construction/reconstruction of streets	Under Way
Project Number:	Project Title:
0003	NON-HOUSING
Projected Start Date:	Projected End Date:
11/03/2011	12/31/2018
Benefit Type: Area Benefit (Survey)	Completed Activity Actual End Date:
National Objective:	Responsible Organization:
Low/Mod	Newton County

Overall	Apr 1 thru Jun 30, 2018	To Date
Total Projected Budget from All Sources	N/A	\$46,183.82
Total Budget	\$0.00	\$46,183.82
Total Obligated	\$0.00	\$46,183.82
Total Funds Drawdown	\$0.00	\$45,868.92
Program Funds Drawdown	\$0.00	\$45,868.92
Program Income Drawdown	\$0.00	\$0.00
Program Income Received	\$0.00	\$0.00
Total Funds Expended	\$1.49	\$45,808.38
Newton County	\$1.49	\$45,808.38
Most Impacted and Distressed Expended	\$0.00	\$0.00
Match Contributed	\$0.00	\$0.00

#### **Activity Description:**

Contractor shall provide funds for the rental of oil sand mixing equipment and operator, re-grade and compact existing roadway, and construct an oil sand surface. In addition, Contractor shall perform site work associated with the construction. Construction shall take place on County Road 4095 from FM 1416 to a point approximately 0.5 miles east in Precinct 1 in Newton County, Texas. County workforces will be utilized for repairs and construction. Proposed improvements will restore and ensure the function of the road for primary access and emergency vehicle use. Improvements shall address a failure to function caused by Hurricane Ike.

#### **Location Description:**

Construction shall take place on County Road 4095 from FM 1416 to a point approximately 0.5 miles east in Precinct 1 in Newton County, Texas.

#### **Activity Progress Narrative:**

Salary Allocations

# **Accomplishments Performance Measures**





	Beneficiaries - Area Benefit Survey Method			
	Low	Mod	Total	Low/Mod
# of Persons	0	13	18	72.22
Activity Locations				
No Activity Locations found.				
Other Funding Sources Budgeted - Detail				
No Other Match Funding Sources Found				

#### **Other Funding Sources**

No Other Funding Sources Found Total Other Funding Sources



# DRS210126-4-CR 4099 DETCOG-GLO#12-225-000-5526

Activitiy Category:	Activity Status:
Construction/reconstruction of streets	Under Way
Project Number:	Project Title:
0003	NON-HOUSING
Projected Start Date:	Projected End Date:
11/03/2011	12/31/2018
Benefit Type: Area Benefit (Survey)	Completed Activity Actual End Date:
National Objective:	Responsible Organization:
Low/Mod	Newton County

Overall	Apr 1 thru Jun 30, 2018	To Date
Total Projected Budget from All Sources	N/A	\$18,581.42
Total Budget	\$0.00	\$18,581.42
Total Obligated	\$0.00	\$18,581.42
Total Funds Drawdown	\$0.00	\$18,116.52
Program Funds Drawdown	\$0.00	\$18,116.52
Program Income Drawdown	\$0.00	\$0.00
Program Income Received	\$0.00	\$0.00
Total Funds Expended	\$1.50	\$8,476.15
Newton County	\$1.50	\$8,476.15
Most Impacted and Distressed Expended	\$0.00	\$0.00
Match Contributed	\$0.00	\$0.00

# Activity Description:

Contractor shall provide funds for the rental of oil sand mixing equipment and operator, re-grade and compact existing roadway, and construct an oil sand surface. In addition, Contractor shall perform site work associated with the construction. Construction shall take place on County Road 4099 from FM 1416 to End in Precinct 2 in Newton County, Texas. County workforces will be utilized for repairs and construction. Proposed improvements will restore and ensure the function of the road for primary access and emergency vehicle use. Improvements shall address a failure to function caused by Hurricane Ike.

# **Location Description:**

Construction shall take place on County Road 4099 from FM 1416 to End in Precinct 2 in Newton County, Texas.

#### **Activity Progress Narrative:**

Salary Allocations

#### **Accomplishments Performance Measures**

This Report Period Total



# Beneficiaries - Area Benefit Survey MethodLowModTotalLow/Mod01010100.00

# **Activity Locations**

# of Persons

No Activity Locations found.

# Other Funding Sources Budgeted - Detail No Other Match Funding Sources Found

#### **Other Funding Sources**

No Other Funding Sources Found Total Other Funding Sources





# DRS210126-4-CR 4101 DETCOG-GLO#12-225-000-5526

Activitiy Category:	Activity Status:
Construction/reconstruction of streets	Under Way
Project Number:	Project Title:
0003	NON-HOUSING
Projected Start Date:	Projected End Date:
11/03/2011	12/31/2018
Benefit Type: Area Benefit (Survey)	Completed Activity Actual End Date:
National Objective:	Responsible Organization:
Low/Mod	Newton County

Overall Total Projected Budget from All Sources	<b>Apr 1 thru Jun 30, 2018</b> N/A	<b>To Date</b> \$106,309.73
Total Budget	\$0.00	\$106,309.73
Total Obligated	\$0.00	\$106,309.73
Total Funds Drawdown	\$0.00	\$105,689.78
Program Funds Drawdown	\$0.00	\$105,689.78
Program Income Drawdown	\$0.00	\$0.00
Program Income Received	\$0.00	\$0.00
Total Funds Expended	\$1.50	\$105,689.78
Newton County	\$1.50	\$105,689.78
Most Impacted and Distressed Expended	\$0.00	\$0.00
Match Contributed	\$0.00	\$0.00

#### Activity Description:

Contractor shall provide funds for the rental of oil sand mixing equipment and operator, re-grade and compact existing roadway, and construct an oil sand surface. In addition, Contractor shall perform site work associated with the construction. Construction shall take place on County Road 4000 from State Hwy 87 to County Road 4101; and on County Road 4101 from State Highway 87 to State Highway 87 in Precinct 1 in Newton County, Texas. County workforces will be utilized for repairs and construction. Proposed improvements will restore and ensure the function of the road for primary access and emergency vehicle use. Improvements will address a failure to function caused by Hurricane Ike.

# **Location Description:**

Construction shall take place on County Road 4000 from State Hwy 87 to County Road 4101 and on County Road 4101 from State Hwy 87 to State Hwy 87 in Precinct 1, Newton County, Texas.

#### **Activity Progress Narrative:**

Salary Allocations



# **Accomplishments Performance Measures**

	This Report Period	Cumulative Actual Total / Expected
	Total	Total
# of Linear feet of Public	0	10309/5700

**Beneficiaries Performance Measures** 

	Beneficiaries - Area Benefit Survey Method			
	Low	Mod	Total	Low/Mod
# of Persons	0	63	72	87.50

# **Activity Locations**

No Activity Locations found.

# **Other Funding Sources Budgeted - Detail**

# No Other Match Funding Sources Found

#### **Other Funding Sources**

No Other Funding Sources Found Total Other Funding Sources





Grantee Activity Number: Activity Title:

# DRS210126-4-CR 4102 DETCOG-GLO#12-225-000-5526

Activitiy Category:	Activity Status:
Construction/reconstruction of streets	Under Way
Project Number:	Project Title:
0003	NON-HOUSING
Projected Start Date:	Projected End Date:
11/03/2011	12/31/2018
Benefit Type: Area Benefit (Survey)	Completed Activity Actual End Date:
National Objective:	Responsible Organization:
Low/Mod	Newton County

Overall	Apr 1 thru Jun 30, 2018	To Date
Total Projected Budget from All Sources	N/A	\$495,948.38
Total Budget	\$0.00	\$495,948.38
Total Obligated	\$0.00	\$495,948.38
Total Funds Drawdown	\$0.00	\$495,633.38
Program Funds Drawdown	\$0.00	\$495,633.38
Program Income Drawdown	\$0.00	\$0.00
Program Income Received	\$0.00	\$0.00
Total Funds Expended	\$1.49	\$495,633.38
Newton County	\$1.49	\$495,633.38
Most Impacted and Distressed Expended	\$0.00	\$0.00
Match Contributed	\$0.00	\$0.00

## **Activity Description:**

Contractor shall provide funds for the rental of oil sand mixing equipment and operator, regrade and compact existing roadway, and construct an oil sand surface. In addition, Contractor shall perform site work associated with the construction. Construction shall take place on County Road 4102 from State Hwy 87 to Old Salem. Improvements will address a failure to function caused by Hurricane Ike.

#### **Location Description:**

Construction shall take place on County Road 4102 from State Hwy 87 to Old Salem in Newton County, Texas.

#### **Activity Progress Narrative:**

Salary Allocations

# **Accomplishments Performance Measures**

	This Report Period	<b>Cumulative Actual Total / Expected</b>
	Total	Total
# of Linear feet of Public	0	29200/29223



	Beneficiaries - Area Benefit Survey Method			
	Low	Mod	Total	Low/Mod
# of Persons	0	57	84	67.86
Activity Locations				
No Activity Locations found.				
Other Funding Sources Budgeted - Detail				
No Other Match Funding Sources Found				

#### **Other Funding Sources**

No Other Funding Sources Found Total Other Funding Sources



# DRS210126-4-CR 4107 DETCOG-GLO#12-225-000-5526

Activitiy Category:	Activity Status:
Construction/reconstruction of streets	Under Way
Project Number:	Project Title:
0003	NON-HOUSING
Projected Start Date:	Projected End Date:
11/03/2011	12/31/2018
Benefit Type: Area Benefit (Survey)	Completed Activity Actual End Date:
National Objective:	Responsible Organization:
Low/Mod	Newton County

Overall	Apr 1 thru Jun 30, 2018	To Date
Total Projected Budget from All Sources	N/A	\$42,895.35
Total Budget	\$0.00	\$42,895.35
Total Obligated	\$0.00	\$42,895.35
Total Funds Drawdown	\$0.00	\$42,430.45
Program Funds Drawdown	\$0.00	\$42,430.45
Program Income Drawdown	\$0.00	\$0.00
Program Income Received	\$0.00	\$0.00
Total Funds Expended	\$1.49	\$42,369.90
Newton County	\$1.49	\$42,369.90
Most Impacted and Distressed Expended	\$0.00	\$0.00
Match Contributed	\$0.00	\$0.00

# **Activity Description:**

Contractor shall provide funds for the rental of oil sand mixing equipment and operator, re-grade and compact existing roadway, and construct an oil sand surface. In addition, Contractor shall perform site work associated with the construction. Construction shall take place on County Road 4107 from FM 2829 to FM 2829 in Precinct 1 in Newton County, Texas. County workforces will be utilized for repairs and construction. Proposed improvements will restore and ensure the function of the road for primary access and emergency vehicle use. Improvement shall address a failure to function caused by Hurricane Ike.

# **Location Description:**

Construction shall take place on County Road 4107 from FM 2829 to FM 2829 in Precinct 1 in Newton County, Texas

## **Activity Progress Narrative:**

Salary Allocations

# **Accomplishments Performance Measures**



Cumulative Actual Total / Expected Total



No Other Funding Sources Found Total Other Funding Sources

## **Beneficiaries Performance Measures**

	Beneficiaries - Area Benefit Survey Method			
	Low	Mod	Total	Low/Mod
# of Persons	0	20	24	83.33
Activity Locations				
No Activity Locations found.				
Other Funding Sources Budgeted - Detail				
No Other Match Funding Sources Found				
Other Funding Sources				Amount





# DRS210126-4-CR 4115 DETCOG-GLO#12-225-000-5526

Activitiy Category:	Activity Status:
Construction/reconstruction of streets	Under Way
Project Number:	Project Title:
0003	NON-HOUSING
Projected Start Date:	Projected End Date:
11/03/2011	12/31/2018
Benefit Type: Area Benefit (Survey)	Completed Activity Actual End Date:
National Objective:	Responsible Organization:
Low/Mod	Newton County

Overall	Apr 1 thru Jun 30, 2018	To Date
Total Projected Budget from All Sources	N/A	\$150,746.08
Total Budget	\$0.00	\$150,746.08
Total Obligated	\$0.00	\$150,746.08
Total Funds Drawdown	\$0.00	\$150,281.18
Program Funds Drawdown	\$0.00	\$150,281.18
Program Income Drawdown	\$0.00	\$0.00
Program Income Received	\$0.00	\$0.00
Total Funds Expended	\$1.50	\$150,281.18
Newton County	\$1.50	\$150,281.18
Most Impacted and Distressed Expended	\$0.00	\$0.00
Match Contributed	\$0.00	\$0.00

## **Activity Description:**

Contractor shall reclaim, re-grade and compact existing roadway, and construct flexible base layer with hot mix asphaltic concrete surface. In addition, Contractor shall perform site work associated with the construction. Construction shall take place on County Road 4115 from FM 253 to a point 0.70 miles south in Precinct 4 in Newton County, Texas. Proposed improvements will restore and ensure the function of the road for primary access and emergency vehicle use. Improvements shall address a failure to function caused by Hurricane Ike.

## **Location Description:**

Construction shall take place on County Road 4115 from FM 253 to a point 0.70 miles south in Precinct 4 in Newton County, Texas.

## **Activity Progress Narrative:**

Salary Allocations

# **Accomplishments Performance Measures**

	This Report Period	<b>Cumulative Actual Total / Expected</b>
	Total	Total
# of Linear feet of Public	0	2657/3657



# **Beneficiaries Performance Measures**

	Beneficiaries - Area Benefit Survey Method			
	Low	Mod	Total	Low/Mod
# of Persons	0	15	20	75.00
Activity Locations				
No Activity Locations found.				

# **Other Funding Sources Budgeted - Detail**

# No Other Match Funding Sources Found

#### **Other Funding Sources**

No Other Funding Sources Found Total Other Funding Sources



# DRS210126-4-CR 4117 DETCOG-GLO#12-225-000-5526

Activitiy Category:	Activity Status:
Construction/reconstruction of streets	Under Way
Project Number:	Project Title:
0003	NON-HOUSING
Projected Start Date:	Projected End Date:
11/03/2011	12/31/2018
Benefit Type: Area Benefit (Survey)	Completed Activity Actual End Date:
National Objective:	Responsible Organization:
Low/Mod	Newton County

Overall Total Projected Budget from All Sources	<b>Apr 1 thru Jun 30, 2018</b> N/A	<b>To Date</b> \$1,028,976.21
Total Budget	\$0.00	\$1,028,976.21
Total Obligated	\$0.00	\$1,028,976.21
Total Funds Drawdown	\$0.00	\$1,028,356.26
Program Funds Drawdown	\$0.00	\$1,028,356.26
Program Income Drawdown	\$0.00	\$0.00
Program Income Received	\$0.00	\$0.00
Total Funds Expended	\$1.50	\$1,028,356.26
Newton County	\$1.50	\$1,028,356.26
Most Impacted and Distressed Expended	\$0.00	\$0.00
Match Contributed	\$0.00	\$0.00

# **Activity Description:**

Contractor shall apply a prime road base and oil sand surface. In addition, Contractor shall perform site work associated with the construction. Construction shall take place on County Road 4117 from County Road 4118 to FM 253. Proposed improvements will increase the structural strength of the roadways. Improvements will address a failure to function caused by Hurricane Ike.

## **Location Description:**

Construction shall take place on County Road 4117 from County Road 4118 to FM 253 in Newton County, Texas.

## **Activity Progress Narrative:**

Salary Allocations

# **Accomplishments Performance Measures**

	This Report Period	<b>Cumulative Actual Total / Expected</b>
	Total	Total
# of Linear feet of Public	0	18300/18300



# **Beneficiaries Performance Measures**

Beneficiaries - Area Benefit Survey Method			
Low	Mod	Total	Low/Mod
0	123	136	90.44
	Low	Low Mod	Low Mod Total

# **Other Funding Sources Budgeted - Detail**

# No Other Match Funding Sources Found

#### **Other Funding Sources**

No Other Funding Sources Found Total Other Funding Sources



# DRS210126-4-CR 4119/4120 DETCOG-GLO#12-225-000-5526

Activitiy Category:	Activity Status:
Construction/reconstruction of streets	Under Way
Project Number:	Project Title:
0003	NON-HOUSING
Projected Start Date:	Projected End Date:
11/03/2011	12/31/2018
Benefit Type: Area Benefit (Survey)	Completed Activity Actual End Date:
National Objective:	Responsible Organization:
Low/Mod	Newton County

Overall	Apr 1 thru Jun 30, 2018	To Date
Total Projected Budget from All Sources	N/A	\$238,619.92
Total Budget	\$0.00	\$238,619.92
Total Obligated	\$0.00	\$238,619.92
Total Funds Drawdown	\$0.00	\$238,155.02
Program Funds Drawdown	\$0.00	\$238,155.02
Program Income Drawdown	\$0.00	\$0.00
Program Income Received	\$0.00	\$0.00
Total Funds Expended	\$1.50	\$238,155.02
Newton County	\$1.50	\$238,155.02
Most Impacted and Distressed Expended	\$0.00	\$0.00
Match Contributed	\$0.00	\$0.00

## **Activity Description:**

Contractor shall reclaim, re-grade and compact existing roadway, and construct flexible base layer with hot mix asphaltic concrete surface. In addition, Contractor shall perform site work associated with the construction. Construction shall take place on CR 4119 from CR 4117 to a point 0.72 miles South and on CR 4120 from CR 4119 to CR 4117 in Precinct 4 in Newton County, Texas. Proposed improvements will restore and ensure the function of the road for primary access and emergency vehicle use. Improvements shall address a failure to function caused by Hurricane Ike.

# **Location Description:**

Construction shall take place on CR 4119 from CR 4117 to a point 0.72 miles South and on CR 4120 from CR 4119 to CR 4117 in Precinct 4 in Newton County, Texas.

## **Activity Progress Narrative:**

Salary Allocations

# **Accomplishments Performance Measures**



Cumulative Actual Total / Expected Total



0

#### **Beneficiaries Performance Measures**

# Beneficiaries - Area Benefit Survey MethodLowModTotalLow/Mod01414100.00

No Activity Locations found.

**Activity Locations** 

# Other Funding Sources Budgeted - Detail No Other Match Funding Sources Found

#### **Other Funding Sources**

# of Persons

No Other Funding Sources Found Total Other Funding Sources





## Activitiy Category:

Construction/reconstruction of streets

Project Number: 0003

Projected Start Date:

11/03/2011

Benefit Type: Area Benefit (Survey)

#### National Objective: Low/Mod

DRS210126-4-CR3057 DETCOG-GLO#12-225-000-5526

> Activity Status: Under Way Project Title: NON-HOUSING Projected End Date: 12/31/2018 Completed Activity Actual End Date:

Responsible Organization: Newton County

Overall	Apr 1 thru Jun 30, 2018	To Date
Total Projected Budget from All Sources	N/A	\$36,394.84
Total Budget	\$0.00	\$36,394.84
Total Obligated	\$0.00	\$36,394.84
Total Funds Drawdown	\$0.00	\$35,773.90
Program Funds Drawdown	\$0.00	\$35,773.90
Program Income Drawdown	\$0.00	\$0.00
Program Income Received	\$0.00	\$0.00
Total Funds Expended	\$1.50	\$35,713.35
Newton County	\$1.50	\$35,713.35
Most Impacted and Distressed Expended	\$0.00	\$0.00
Match Contributed	\$0.00	\$0.00

# Activity Description:

Contractor shall provide funds for the rental of oil sand mixing equipment and operator, re-grade and compact existing roadway, and construct an oil sand surface. In addition, Contractor shall perform site work associated with the construction. Construction shall take place on County Road 3057 from a point approximately one thousand seventy-five linear feet (1,075 l.f.) south of FM 1004 to CR 3086 in Precinct 1 in Newton County, Texas. County workforces will be utilized for repairs and construction. Proposed improvements will restore and ensure the function of the road for primary access and emergency vehicle use. Improvements shall address a failure to function caused by Hurricane Ike.

# **Location Description:**

Construction shall take place on County Road 3057 from a point approximately one thousand seventy-five linear feet (1,075 l.f.) south of FM 1004 to CR 3086 in Precinct 1 in Newton County, Texas.

# **Activity Progress Narrative:**

Salary Allocations



# **Accomplishments Performance Measures**

	This Report Period	<b>Cumulative Actual Total / Expected</b>
	Total	Total
# of Linear feet of Public	0	0/2350

# **Beneficiaries Performance Measures**

	Beneficiaries - Area Benefit Survey Method			
	Low	Mod	Total	Low/Mod
# of Persons	0	11	14	78.57

# **Activity Locations**

No Activity Locations found.

# **Other Funding Sources Budgeted - Detail**

# No Other Match Funding Sources Found

#### **Other Funding Sources**

No Other Funding Sources Found Total Other Funding Sources



# DRS210126-4-CR3059 DETCOG-GLO#12-225-000-5526

Activitiy Category:	Activity Status:
Construction/reconstruction of streets	Under Way
Project Number:	Project Title:
0003	NON-HOUSING
Projected Start Date:	Projected End Date:
11/03/2011	12/31/2018
Benefit Type: Area Benefit (Survey)	Completed Activity Actual End Date:
National Objective:	Responsible Organization:
Low/Mod	Newton County

Overall	<b>Apr 1 thru Jun 30, 2018</b> N/A	<b>To Date</b> \$24,391.32
Total Projected Budget from All Sources Total Budget	N/A \$0.00	\$24,391.32 \$24,391.32
Total Obligated	\$0.00	\$24,391.32
Total Funds Drawdown	\$0.00	\$23,926.42
Program Funds Drawdown	\$0.00	\$23,926.42
Program Income Drawdown	\$0.00	\$0.00
Program Income Received Total Funds Expended	\$0.00 \$1.50	\$0.00 \$23,865.87
Newton County	\$1.50	\$23,865.87
Most Impacted and Distressed Expended	\$0.00	\$23,005.07 \$0.00
Most impacted and Distressed Expended Match Contributed	\$0.00	\$0.00 \$0.00

# Activity Description:

Contractor shall provide funds for the rental of oil sand mixing equipment and operator, re-grade and compact existing roadway, and construct an oil sand surface. In addition, Contractor shall perform site work associated with the construction. Construction shall take place on County Road 3059 from CR 3061 to End in Precinct 1 in Newton County, Texas. County workforces will be utilized for repairs and construction. Proposed improvements will restore and ensure the function of the road for primary access and emergency vehicle use. Improvements shall address a failure to function caused by Hurricane Ike.

# **Location Description:**

Construction shall take place on County Road 3059 from CR 3061 to End in Precinct 1 in Newton County, Texas.

## **Activity Progress Narrative:**

Salary Allocations

## **Accomplishments Performance Measures**

This Report Period Total Cumulative Actual Total / Expected Total



0

## **Beneficiaries Performance Measures**

	Beneficiaries - Area Benefit Survey Method			
	Low	Mod	Total	Low/Mod
# of Persons	0	14	16	87.50
Activity Locations No Activity Locations found.				
Other Funding Sources Budgeted - Detail				

# No Other Match Funding Sources Found

#### **Other Funding Sources**

No Other Funding Sources Found Total Other Funding Sources





# DRS210148-1a-Sabine Pass SETRPC-GLO#12-449-000-6539

Activitiy Category:
Construction/reconstruction of water/sewer lines or systems
Project Number:
0003
Projected Start Date:
07/30/2012
Benefit Type:
Area Benefit (Survey)

# National Objective:

Low/Mod

Activity Status: Under Way Project Title: NON-HOUSING Projected End Date: 12/31/2018 Completed Activity Actual End Date:

**Responsible Organization:** Port Arthur

Overall	Apr 1 thru Jun 30, 2018	To Date
Total Projected Budget from All Sources	N/A	\$5,529,299.66
Total Budget	\$0.00	\$5,529,299.66
Total Obligated	\$0.00	\$5,529,299.66
Total Funds Drawdown	\$0.00	\$4,821,057.91
Program Funds Drawdown	\$0.00	\$4,821,057.91
Program Income Drawdown	\$0.00	\$0.00
Program Income Received	\$0.00	\$0.00
Total Funds Expended	\$64.02	\$4,821,057.91
Port Arthur	\$64.02	\$4,821,057.91
Most Impacted and Distressed Expended	\$0.00	\$0.00
Match Contributed	\$0.00	\$0.00

# Activity Description:

Contractor shall purchase and install a two (2) ground storage tanks, pump station, one (1) one hundred seventy-five to three hundred twenty-five (175 kW - 325 kW) permanently affixed natural gas or diesel-fueled generator with an automatic transfer switch, new water transmission and distribution lines, ranging in size from four-inches to twenty-four inches (4 in. - 24 in.), all associated appurtenances, and perform all site work associated with construction. Construction of the ground storage tank, pump station, one (1) one hundred seventy-five to three hundred twenty-five (175 kW - 325 kW) permanently affixed natural gas or diesel-fueled generator with an automatic transfer switch, all associated appurtenances, and site work associated with construction of the ground storage tank, pump station, one (1) one hundred seventy-five to three hundred twenty-five (175 kW - 325 kW) permanently affixed natural gas or diesel-fueled generator with an automatic transfer switch, all associated appurtenances, and site work associated with construction shall take place at 2200 South Gulfway Drive. Construction of the water transmission line shall take place along SH 87 from the Gulf Ground Storage Tank to Sabine PassIntracoastal Canal to Keith Lake. Construction of the distribution lines will take place in Sabine Pass, Texas. Improvements are to address direct damage caused by Hurricane Ike.

# **Location Description:**

Construction of the ground storage tank, pump station, generator, and site work associated shall take place at 2200 South Gulfway Drive. Construction of the water transmission line shall take place along SH 87 from the Gulf Ground Storage Tank to Sabine Pass Intracoastal Canal to Keith Lake. Construction of the distribution lines will take place in Sabine Pass, Texas.

# Activity Progress Narrative:

Salary Allocations



# **Accomplishments Performance Measures**

	This Report Period	<b>Cumulative Actual Total / Expected</b>
	Total	Total
# of public facilities	0	0/21
# of Linear feet of Public	0	19095/30280

# **Beneficiaries Performance Measures**

	Beneficiaries - Area Benefit Survey Method			
	Low	Mod	Total	Low/Mod
# of Persons	0	152	290	52.41

# **Activity Locations**

No Activity Locations found.

# **Other Funding Sources Budgeted - Detail**

# No Other Match Funding Sources Found

#### **Other Funding Sources**

No Other Funding Sources Found Total Other Funding Sources



DRS210148-1b-SETRPC-GLO#12-449-000-6539

Activitiy Category:	Activ
Construction/reconstruction of water/sewer lines or systems	Under
Project Number:	Proje
0003	NON
Projected Start Date:	Proje
07/30/2012	12/31
Benefit Type: Area Benefit (Census)	Com
National Objective:	Resp
Low/Mod	Port A

Activity Status: Jnder Way Project Title: NON-HOUSING Projected End Date: 12/31/2018 Completed Activity Actual End Date:

**Responsible Organization:** Port Arthur

Overall	Apr 1 thru Jun 30, 2018	To Date
Total Projected Budget from All Sources	N/A	\$741,196.35
Total Budget	\$0.00	\$741,196.35
Total Obligated	\$0.00	\$741,196.35
Total Funds Drawdown	\$0.00	\$633,781.35
Program Funds Drawdown	\$0.00	\$633,781.35
Program Income Drawdown	\$0.00	\$0.00
Program Income Received	\$0.00	\$0.00
Total Funds Expended	\$64.02	\$633,781.35
Port Arthur	\$64.02	\$485,096.26
Most Impacted and Distressed Expended	\$0.00	\$0.00
Match Contributed	\$0.00	\$0.00

## **Activity Description:**

Contractor shall purchase and install a Waste Water Treatment Plant (WWTP) package, centrifuge with drive system, control panel, sludge feed pump, polymer system, screw conveyor, painted steel frame, and grinder. In addition, Contractor shall perform site work associated with construction. Construction shall take place at 6300 Proctor Street in Port Arthur, Texas. Improvements shall address a failure to function caused by Hurricane Ike.

## **Location Description:**

Construction shall take place at 6300 Proctor Street in Port Arthur, Texas

## **Activity Progress Narrative:**

Salary Allocations

# **Accomplishments Performance Measures**

	This Report Period	Cumulative Actual Total / Expected
	Total	Total
# of public facilities	0	1/1



# **Beneficiaries Performance Measures**

	<b>Beneficiaries - Area Benefit Census Method</b>			
	Low	Mod	Total	Low/Mod
# of Persons	0	31685	57023	55.57

LMI%:

# **Activity Locations**

No Activity Locations found.

# **Other Funding Sources Budgeted - Detail**

# No Other Match Funding Sources Found

#### **Other Funding Sources**

No Other Funding Sources Found Total Other Funding Sources



# DRS210148-4-10th St. SETRPC-GLO#12-449-000-6539

Activitiy Category:	Activity Status:
Construction/reconstruction of streets	Under Way
Project Number:	Project Title:
0003	NON-HOUSING
Projected Start Date:	Projected End Date:
07/30/2012	12/31/2018
Benefit Type: Area Benefit (Survey)	Completed Activity Actual End Date:
National Objective:	Responsible Organization:
Low/Mod	Port Arthur

Overall	Apr 1 thru Jun 30, 2018	To Date
Total Projected Budget from All Sources	N/A	\$825,033.82
Total Budget	\$0.00	\$825,033.82
Total Obligated	\$0.00	\$911,572.32
Total Funds Drawdown	\$0.00	\$747,086.06
Program Funds Drawdown	\$0.00	\$747,086.06
Program Income Drawdown	\$0.00	\$0.00
Program Income Received	\$0.00	\$0.00
Total Funds Expended	\$64.01	\$747,086.06
Port Arthur	\$64.01	\$747,086.06
Most Impacted and Distressed Expended	\$0.00	\$0.00
Match Contributed	\$0.00	\$0.00

## **Activity Description:**

Contractor shall reconstruct 10th Street using cement treated base material and a two-inch (2 in.) thick layer of Hot Mix Asphalt Concrete (HMAC) surface course, apply prime coat, backfill edges, adjust manholes and valves as necessary, reshape ditches as necessary, and perform site work associated with the construction. Street improvements will restore and ensure the function of the road and decrease the required maintenance due to a higher quality construction where reconstruction will occur every ten years or more. Construction shall take place on 10th Street from Stadium Drive to Duff Drive in Port Arthur, Texas. Improvements are to address direct damage caused by Hurricane Ike.

# **Location Description:**

Construction shall take place on 10th Street from Stadium Drive to Duff Drive in Port Arthur, Texas

## **Activity Progress Narrative:**

Salary Allocations

## **Accomplishments Performance Measures**

This Report Period Total Cumulative Actual Total / Expected Total



## **Beneficiaries Performance Measures**

	Beneficiaries - Area Benefit Survey Method			
	Low	Mod	Total	Low/Mod
# of Persons	0	747	1036	72.10
Activity Locations				
No Activity Locations found.				
Other Funding Sources Budgeted - Detail				
No Other Match Funding Sources Found				
Other Funding Sources				Amount

No Other Funding Sources Found Total Other Funding Sources



# DRS210148-5-14th St. SETRPC-GLO#12-449-000-6539

Activitiy Category:	Activity Status:
Construction/reconstruction of streets	Under Way
Project Number:	Project Title:
0003	NON-HOUSING
Projected Start Date:	Projected End Date:
07/30/2012	12/31/2018
<b>Benefit Type:</b> Area Benefit (Census)	Completed Activity Actual End Date:
National Objective:	Responsible Organization:
Low/Mod	Port Arthur

Overall	Apr 1 thru Jun 30, 2018	To Date
Total Projected Budget from All Sources	N/A	\$2,067,999.93
Total Budget	\$0.00	\$2,067,999.93
Total Obligated	\$0.00	\$2,067,999.93
Total Funds Drawdown	\$0.00	\$2,065,591.01
Program Funds Drawdown	\$0.00	\$2,065,591.01
Program Income Drawdown	\$0.00	\$0.00
Program Income Received	\$0.00	\$0.00
Total Funds Expended	\$64.01	\$2,122,578.72
Port Arthur	\$64.01	\$2,122,578.72
Most Impacted and Distressed Expended	\$0.00	\$0.00
Match Contributed	\$0.00	\$0.00

# **Activity Description:**

Contractor shall increase the capacity of the existing storm sewer system by purchasing and installing a new drainage system to include Reinforced Concrete Pipe (RCP) culverts, ranging in size from twelve -inches to forty-eight inches (12 in. – 48 in.), inlets, an outfall structure, and all associated appurtenances. In addition, Contractor shall regrade an alley, repair impacted pavement and driveways, and perform site work associated with the construction. Construction shall take place on 14th street from Woodworth Boulevard to 9th Avenue in Port Arthur, Texas. Improvements are to address a failure to function caused by Hurricane Ike. (DREF Eligibility: Category C - Individual Mitigation Measure)

# **Location Description:**

Construction shall take place on 14th street from Woodworth Boulevard to 9th Avenue in Port Arthur, Texas

## **Activity Progress Narrative:**

Salary Allocations





# **Accomplishments Performance Measures**

	This Report Period	<b>Cumulative Actual Total / Expected</b>
	Total	Total
# of Linear feet of Public	0	4250/4250
Activity funds eligible for DREF	0	0/1932955

# **Beneficiaries Performance Measures**

Beneficiaries - Area Benefit Census Method			
Low	Mod	Total	Low/Mod
0	1349	2059	65.52

# **Activity Locations**

No Activity Locations found.

# **Other Funding Sources Budgeted - Detail**

# No Other Match Funding Sources Found

#### **Other Funding Sources**

No Other Funding Sources Found Total Other Funding Sources



# DRS210148-5-18th St. SETRPC-GLO#12-449-000-6539

Activitiy Category:	Activity Status:
Construction/reconstruction of streets	Under Way
Project Number:	Project Title:
0003	NON-HOUSING
Projected Start Date:	Projected End Date:
07/30/2012	12/31/2018
Benefit Type: Area Benefit (Census)	Completed Activity Actual End Date:
National Objective:	Responsible Organization:
Low/Mod	Port Arthur

Overall	Apr 1 thru Jun 30, 2018	To Date
Total Projected Budget from All Sources	N/A	\$2,517,301.06
Total Budget	\$0.00	\$2,517,301.06
Total Obligated	\$0.00	\$2,517,301.06
Total Funds Drawdown	\$0.00	\$1,030,921.57
Program Funds Drawdown	\$0.00	\$1,030,921.57
Program Income Drawdown	\$0.00	\$0.00
Program Income Received	\$0.00	\$0.00
Total Funds Expended	\$64.02	\$1,030,921.57
Port Arthur	\$64.02	\$1,030,921.57
Most Impacted and Distressed Expended	\$0.00	\$0.00
Match Contributed	\$0.00	\$0.00

## **Activity Description:**

Contractor shall increase the capacity of the existing storm sewer system by purchasing and installing a new drainage system to include Reinforced Concrete Pipe (RCP) culverts, ranging in size from twelve -inches to forty-eight inches (12 in. – 48 in.), inlets, an outfall structure, and all associated appurtenances. In addition, Contractor shall regrade an alley, repair impacted pavement and driveways, and perform site work associated with the construction. Construction shall take place on 18th Street from Fort Worth Avenue to Stillwell Boulevard in Port Arthur, Texas. Improvements are to address a failure to function caused by Hurricane Ike. (DREF Eligibility: Category C - Individual Mitigation Measure)

# **Location Description:**

Construction shall take place on 18th Street from Fort Worth Avenue to Stillwell Boulevard in Port Arthur, Texas

## **Activity Progress Narrative:**

Salary Allocations

# **Accomplishments Performance Measures**

This Report Period Total

Cumulative Actual Total / Expected Total



# of Linear feet of Public	0	0/4150
Activity funds eligible for DREF	0	0/2177957

# **Beneficiaries Performance Measures**

	Beneficiaries - Area Benefit			Census Method		
	Low	Mod	Total	Low/Mod		
# of Persons	0	1410	1889	74.64		
LMI%:						

# **Activity Locations**

No Activity Locations found.

# **Other Funding Sources Budgeted - Detail**

# No Other Match Funding Sources Found

#### **Other Funding Sources**

No Other Funding Sources Found Total Other Funding Sources



# DRS210148-5-5th St. SETRPC-GLO#12-449-000-6539

Activitiy Category:	Activity Status:
Construction/reconstruction of streets	Under Way
Project Number:	Project Title:
0003	NON-HOUSING
Projected Start Date:	Projected End Date:
07/30/2012	12/31/2018
Benefit Type: Area Benefit (Census)	Completed Activity Actual End Date:
National Objective:	Responsible Organization:
Low/Mod	Port Arthur

Overall	Apr 1 thru Jun 30, 2018	To Date
Total Projected Budget from All Sources	N/A	\$2,201,126.66
Total Budget	\$0.00	\$2,201,126.66
Total Obligated	\$0.00	\$2,201,126.66
Total Funds Drawdown	\$0.00	\$1,717,437.79
Program Funds Drawdown	\$0.00	\$1,717,437.79
Program Income Drawdown	\$0.00	\$0.00
Program Income Received	\$0.00	\$0.00
Total Funds Expended	\$64.02	\$1,717,437.79
Port Arthur	\$64.02	\$1,717,437.79
Most Impacted and Distressed Expended	\$0.00	\$0.00
Match Contributed	\$0.00	\$0.00

## **Activity Description:**

Contractor shall increase the capacity of the existing storm sewer system by purchasing and installing a new drainage system to include Reinforced Concrete Pipe (RCP) culverts, ranging in size from twelve -inches to forty-eight inches (12 in. – 48 in.), inlets, an outfall structure, and all associated appurtenances. In addition, Contractor shall regrade an alley, repair impacted pavement and driveways, and perform site work associated with the construction. Construction shall take place on 5th Street from DeQueen Boulevard to 6th Avenue in Port Arthur, Texas. Improvements are to address a failure to function caused by Hurricane Ike. (DREF Eligibility: Category C - Individual Mitigation Measure)

# **Location Description:**

Construction shall take place on 5th Street from DeQueen Boulevard to 6th Avenue in Port Arthur, Texas

## **Activity Progress Narrative:**

Salary Allocations

# **Accomplishments Performance Measures**

This Report Period Total Cumulative Actual Total / Expected Total



# of Linear feet of Public	0	0/4335
Activity funds eligible for DREF	0	0/1728571

# **Beneficiaries Performance Measures**

	Beneficiaries - Area Benefit Census Metho			ł	
	Low	Mod	Total	Low/Mod	
# of Persons	0	2680	4445	60.29	
LMI%:					

# **Activity Locations**

No Activity Locations found.

# **Other Funding Sources Budgeted - Detail**

# No Other Match Funding Sources Found

#### **Other Funding Sources**

No Other Funding Sources Found Total Other Funding Sources



# DRS210148-5-9th St. SETRPC-GLO#12-449-000-6539

Activitiy Category:	Activity Status:
Construction/reconstruction of streets	Under Way
Project Number:	Project Title:
0003	NON-HOUSING
Projected Start Date:	Projected End Date:
07/30/2012	12/31/2018
Benefit Type: Area Benefit (Census)	Completed Activity Actual End Date:
National Objective:	Responsible Organization:
Low/Mod	Port Arthur

Overall	Apr 1 thru Jun 30, 2018	To Date
Total Projected Budget from All Sources	N/A	\$795,976.30
Total Budget	\$0.00	\$795,976.30
Total Obligated	\$0.00	\$795,976.30
Total Funds Drawdown	\$0.00	\$750,586.50
Program Funds Drawdown	\$0.00	\$750,586.50
Program Income Drawdown	\$0.00	\$0.00
Program Income Received	\$0.00	\$0.00
Total Funds Expended	\$64.01	\$750,586.50
Port Arthur	\$64.01	\$750,586.50
Most Impacted and Distressed Expended	\$0.00	\$0.00
Match Contributed	\$0.00	\$0.00

## **Activity Description:**

Contractor shall increase the capacity of the existing storm sewer system by purchasing and installing a new drainage system to include Reinforced Concrete Pipe (RCP) culverts, ranging in size from twelve -inches to forty-eight inches (12 in. – 48 in.), inlets, an outfall structure, and all associated appurtenances. In addition, Contractor shall regrade an alley, repair impacted pavement and driveways, and perform site work associated with the construction. Construction shall take place on 9th Street from Williams Avenue to Duff Drive in Port Arthur, Texas. Improvements are to address a failure to function caused by Hurricane Ike. (DREF Eligibility: Category C - Individual Mitigation Measure)

# **Location Description:**

Construction shall take place on 9th Street from Williams Avenue to Duff Drive in Port Arthur, Texas.

# **Activity Progress Narrative:**

Salary Allocations

# **Accomplishments Performance Measures**

This Report Period Total Cumulative Actual Total / Expected Total



# of Linear feet of Public	0	0/1500
Activity funds eligible for DREF	0	0/861962

# **Beneficiaries Performance Measures**

Beneficiaries - Area			Benefit Census Method	
	Low	Mod	Total	Low/Mod
# of Persons	0	747	1036	72.10
LMI%:				

# **Activity Locations**

No Activity Locations found.

# **Other Funding Sources Budgeted - Detail**

# No Other Match Funding Sources Found

#### **Other Funding Sources**

No Other Funding Sources Found Total Other Funding Sources



# DRS210148-5-Imhoff Ave. SETRPC-INCOMPLETE-GLO#12-449-000-6539

Activitiy Category:	Activity Status:
Construction/reconstruction of streets	Under Way
Project Number:	Project Title:
0003	NON-HOUSING
Projected Start Date:	Projected End Date:
07/30/2012	12/31/2018
<b>Benefit Type:</b> Area Benefit (Census)	Completed Activity Actual End Date:
National Objective:	Responsible Organization:
Low/Mod	Port Arthur

Overall Total Projected Budget from All Sources	<b>Apr 1 thru Jun 30, 2018</b> N/A	<b>To Date</b> \$25,837.84
Total Budget	\$0.00	\$25,837.84
Total Obligated	\$0.00	\$25,837.84
Total Funds Drawdown	\$0.00	\$22,487.23
Program Funds Drawdown	\$0.00	\$22,487.23
Program Income Drawdown	\$0.00	\$0.00
Program Income Received	\$0.00	\$0.00
Total Funds Expended	\$64.01	\$22,487.23
Port Arthur	\$64.01	\$22,487.23
Most Impacted and Distressed Expended	\$0.00	\$0.00
Match Contributed	\$0.00	\$0.00

# **Activity Description:**

Contractor shall increase the capacity of the existing storm sewer system by purchasing and installing a new drainage system to include Reinforced Concrete Pipe (RCP) culverts, ranging in size from twelve -inches to forty-eight inches (12 in. – 48 in.), inlets, an outfall structure, and all associated appurtenances. In addition, Contractor shall regrade an alley, repair impacted pavement and driveways, and perform site work associated with the construction. Improvements are to address a failure to function caused by Hurricane Ike.

# **Location Description:**

Construction shall take place on Imhoff Avenue from Lewis Drive to South Dead End in Port Arthur, Texas.

## **Activity Progress Narrative:**

Salary Allocations



# **Accomplishments Performance Measures**

## **No Accomplishments Performance Measures**

# **Beneficiaries Performance Measures**

	Beneficiaries -	Beneficiaries - Area Benefit Census Method		
	Low	Mod	Total	Low/Mod
# of Persons	0	747	1036	72.10
LMI%:				

# **Activity Locations**

No Activity Locations found.

# **Other Funding Sources Budgeted - Detail**

## No Other Match Funding Sources Found

#### **Other Funding Sources**

No Other Funding Sources Found Total Other Funding Sources



# DRS210148-5-Stillwell Blvd. SETRPC-INCOMPLETE-GLO#12-449-000-6539

Activitiy Category:	Activity Status:
Construction/reconstruction of streets	Under Way
Project Number:	Project Title:
0003	NON-HOUSING
Projected Start Date:	Projected End Date:
09/01/2011	12/31/2018
<b>Benefit Type:</b> Area Benefit (Census)	Completed Activity Actual End Date:
National Objective:	Responsible Organization:
Low/Mod	Port Arthur

Overall Total Projected Budget from All Sources	<b>Apr 1 thru Jun 30, 2018</b> N/A	<b>To Date</b> \$57,126.11
Total Budget	\$0.00	\$57,126.11
Total Obligated	\$0.00	\$57,126.11
Total Funds Drawdown	\$0.00	\$46,346.12
Program Funds Drawdown	\$0.00	\$46,346.12
Program Income Drawdown	\$0.00	\$0.00
Program Income Received	\$0.00	\$0.00
Total Funds Expended	\$64.01	\$46,346.12
Port Arthur	\$64.01	\$46,346.12
Most Impacted and Distressed Expended	\$0.00	\$0.00
Match Contributed	\$0.00	\$0.00

# **Activity Description:**

Contractor shall increase the capacity of the existing storm sewer system by purchasing and installing a new drainage system to include Reinforced Concrete Pipe (RCP) culverts, ranging in size from twelve -inches to forty-eight inches (12 in. – 48 in.), inlets, an outfall structure, and all associated appurtenances. In addition, Contractor shall regrade an alley, repair impacted pavement and driveways, and perform site work associated with the construction. Improvements are to address a failure to function caused by Hurricane Ike. (DREF Eligibility: Category C - Individual Mitigation Measure)

# **Location Description:**

Construction shall take place on Stilwell Boulevard from Proctor Street to 7th Street in Port Arthur, Texas.

# **Activity Progress Narrative:**

Salary Allocations



# **Accomplishments Performance Measures**

	This Report Period	<b>Cumulative Actual Total / Expected</b>
	Total	Total
# of Linear feet of Public	0	0/1
Activity funds eligible for DREF	0	0/520430

# **Beneficiaries Performance Measures**

	Beneficiaries - A	Beneficiaries - Area Benefit Census Method		
	Low	Mod	Total	Low/Mod
# of Persons	0	774	1074	72.07
LMI%:				

# **Activity Locations**

No Activity Locations found.

# **Other Funding Sources Budgeted - Detail**

# No Other Match Funding Sources Found

#### **Other Funding Sources**

No Other Funding Sources Found Total Other Funding Sources



# DRS210148-5-Williams Ave. SETRPC-INCOMPLETE-GLO#12-449-000-6539

Activitiy Category:	Activity Status:
Construction/reconstruction of streets	Under Way
Project Number:	Project Title:
0003	NON-HOUSING
Projected Start Date:	Projected End Date:
07/30/2012	12/31/2018
<b>Benefit Type:</b> Area Benefit (Census)	Completed Activity Actual End Date:
National Objective:	Responsible Organization:
Low/Mod	Port Arthur

Overall	Apr 1 thru Jun 30, 2018	To Date
Total Projected Budget from All Sources	N/A	\$24,812.77
Total Budget	\$0.00	\$24,812.77
Total Obligated	\$0.00	\$24,812.77
Total Funds Drawdown	\$0.00	\$21,462.17
Program Funds Drawdown	\$0.00	\$21,462.17
Program Income Drawdown	\$0.00	\$0.00
Program Income Received	\$0.00	\$0.00
Total Funds Expended	\$64.01	\$21,462.17
Port Arthur	\$64.01	\$21,462.17
Most Impacted and Distressed Expended	\$0.00	\$0.00
Match Contributed	\$0.00	\$0.00

# **Activity Description:**

Contractor shall increase the capacity of the existing storm sewer system by purchasing and installing a new drainage system to include Reinforced Concrete Pipe (RCP) culverts, ranging in size from twelve -inches to forty-eight inches (12 in. – 48 in.), inlets, an outfall structure, and all associated appurtenances. In addition, Contractor shall regrade an alley, repair impacted pavement and driveways, and perform site work associated with the construction. Construction shall take place on Williams Avenue from Lewis Drive to 7th Street in Port Arthur, Texas. Improvements are to address a failure to function caused by Hurricane Ike.

# **Location Description:**

Construction shall take place on Williams Avenue from Lewis Drive to 7th Street in Port Arthur, Texas.

# **Activity Progress Narrative:**

Salary Allocations



# **Accomplishments Performance Measures**

## **No Accomplishments Performance Measures**

# **Beneficiaries Performance Measures**

	Beneficiaries - Area Benefit Census Method			
	Low	Mod	Total	Low/Mod
# of Persons	0	747	1036	72.10
LMI%:				

# **Activity Locations**

No Activity Locations found.

# **Other Funding Sources Budgeted - Detail**

## No Other Match Funding Sources Found

#### **Other Funding Sources**

No Other Funding Sources Found Total Other Funding Sources



## Activitiy Category:

Construction/reconstruction of streets

Project Number: 0003

Projected Start Date:

10/21/2011

Benefit Type: Area Benefit (Census)

#### National Objective: Low/Mod

DRS210151-5-LRGVDC-GLO#12-226-000-5527

> Activity Status: Under Way Project Title: NON-HOUSING Projected End Date: 12/31/2018 Completed Activity Actual End Date:

Responsible Organization: Primera

Overall	Apr 1 thru Jun 30, 2018	To Date
Total Projected Budget from All Sources	N/A	\$1,045,904.63
Total Budget	\$0.00	\$1,045,904.63
Total Obligated	\$0.00	\$1,045,904.63
Total Funds Drawdown	\$0.00	\$990,799.05
Program Funds Drawdown	\$0.00	\$990,799.05
Program Income Drawdown	\$0.00	\$0.00
Program Income Received	\$0.00	\$0.00
Total Funds Expended	\$107.76	\$990,799.05
Primera	\$107.76	\$990,799.05
Most Impacted and Distressed Expended	\$0.00	\$0.00
Match Contributed	\$0.00	\$0.00

# **Activity Description:**

Contractor shall regrade roadside and outfall ditches, adjust and replace culverts at driveway, street, and railroad crossings, and perform pavement repair and site work associated with the construction. Construction shall take place on Stuart Place Road, from State Highway 107 to Wilson Road. Contractor shall regrade roadside ditches, adjust and replace culverts at driveway, street, and railroad crossings, and perform pavement repair and site work associated with the construction. Construction shall take place on West Primera Road, from Wilson Elementary School to Tamm Lane. Contractor shall regrade roadside ditches, adjust culverts at driveway and street crossings, and perform site work associated with the construction. Construction shall take place on Burns Road, from West Primera Road to the railroad tracks. Proposed improvements will increase the capacity of the roadside ditches and reduce flooding. Contractor shall purchase and install a drainage system to include Reinforced Concrete Pipe (RCP) culverts, ranging in size from eighteen to forty-two inches (18 in.-42 in.), inlets, storm sewer manholes, a concrete outfall structure, and all associated appurtenances. In addition, Contractor shall regrade roadside ditches, repair pavement, and perform site work associated with the construction. Construction shall take place from Rio Rancho Road southward to the Wilson Tract Main Drain and along Rio Rancho Road eastward from the intersection of Stuart Place to approximately one thousand feet (1,000 ft.) east of the intersection of Stuart Place Road and Rio Rancho Road. Contractor shall re-grade and clear existing Borchart Avenue Outfall Drainage Ditch, repair the Borchardt Avenue drainage crossing including concreate pavement, and perform site work associated with the construction. Construction shall take place on the Borchardt Avenue Outfall Drainage Ditch between Angel Street and San Miguel Street, Burns Road, from West Primera Road to the railroad tracks. Proposed improvements will reduce flooding by increasing the capacity of the drainage system and will address a failure to function cause by Hurricane Dolly. (DREF Eligibility: Category C - Individual Mitigation Measure)





## **Location Description:**

Construction shall take place on Stuart Place Road, from State Highway 107 to Wilson Road; on West Primera Road, from Wilson Elementary School to Tamm Lane; on Burns Road, from West Primera Road to the railroad tracks; from Rio Rancho Road southward to the Wilson Tract Main Drain and along Rio Rancho Road eastward from the intersection of Stuart Place to approximately one thousand feet (1,000 ft.) east of the intersection of Stuart Place Road and Rio Rancho Road; and on the Borchardt Avenue Outfall Drainage Ditch between Angel Street and San Miguel Street, Burns Road, from West Primera Road to the railroad tracks.

## **Activity Progress Narrative:**

Salary Allocations

## **Accomplishments Performance Measures**

	This Report Period	<b>Cumulative Actual Total / Expected</b>
	Total	Total
# of Linear feet of Public	0	0/34402
Activity funds eligible for DREF	0	0/1028253

## **Beneficiaries Performance Measures**

	Beneficiaries - Area Benefit Census Method			
	Low	Mod	Total	Low/Mod
# of Persons	0	1435	2488	57.68
LMI%:				

## **Activity Locations**

No Activity Locations found.

# **Other Funding Sources Budgeted - Detail**

### No Other Match Funding Sources Found

#### **Other Funding Sources**

No Other Funding Sources Found Total Other Funding Sources



# Activitiy Category:

Construction/reconstruction of streets

Project Number: 0003

Projected Start Date:

10/05/2011

Benefit Type: Area Benefit (Census)

#### National Objective: Low/Mod

DRS210155-5-LRGVDC-GLO#12-207-000-5507

> Activity Status: Under Way Project Title: NON-HOUSING Projected End Date: 12/31/2018 Completed Activity Actual End Date:

Responsible Organization: Rio Hondo

Overall	Apr 1 thru Jun 30, 2018	To Date
Total Projected Budget from All Sources	N/A	\$1,036,835.65
Total Budget	\$0.00	\$1,036,835.65
Total Obligated	\$0.00	\$1,036,835.65
Total Funds Drawdown	\$249,593.19	\$992,471.54
Program Funds Drawdown	\$249,593.19	\$992,471.54
Program Income Drawdown	\$0.00	\$0.00
Program Income Received	\$0.00	\$0.00
Total Funds Expended	\$0.00	\$742,878.35
Most Impacted and Distressed Expended	\$0.00	\$0.00
Match Contributed	\$0.00	\$0.00

# **Activity Description:**

Contractor shall increase the capacity of the existing storm sewer system by purchasing and installing a new drainage system to include Reinforced Concrete Pipe (RCP) culverts, ranging in size from eighteen inches (18 in.) to thirty-six inches (36 in.), inlets, an outfall structure (Arroyo Colorado Outfall), and all associated appurtenances. In addition, grantee shall regrade roadside ditches, repair impacted pavement and driveways, and perform site work associated with the construction. Construction shall take place on Robert Garza Jr. Avenue from the Arroyo Colorado to Arroyo Boulevard. Contractor shall increase the capacity of the existing storm sewer system by purchasing and installing a new drainage system to include Reinforced Concrete Pipe (RCP) culverts, ranging in size from eighteen inches (18 in.) to thirty-six inches (36 in.), inlets, an outfall structure, and all associated appurtenances. In addition, grantee shall regrade an alley, repair impacted pavement and driveways, and perform site work associated with the construction. Construction shall take place within an alley located between Paloma Avenue and Catherine Avenue, from the Arroyo Colorado to Robertson Street, Harrold Street from the alley between Paloma Avenue and Catherine Avenue to Ebony Avenue, Ebony Avenue from Harrold Street to Heywood Street, and Robertson Street from the alley located between Paloma Avenue and Catherine Avenue to Catherine Avenue. Contractor shall increase the capacity of the existing storm sewer system by purchasing and installing a new drainage system to include Reinforced Concrete Pipe (RCP) culverts, ranging in size from eighteen inches (18 in.) to thirty inches (30 in.), inlets, storm sewer manholes, an outfall structure, and all associated appurtenances. In addition, grantee shall regrade and repair street, conduct a bore with steel casing, and perform site work associated with the construction. Construction shall take place on Sam Houston Boulevard, from Colorado Avenue (FM106) to Madero Avenue; and on Madero Avenue, from Sam Houston Boulevard to the drainage ditch (canal). Improvements shall address a failure to function caused by Hurricane Dolly. (DREF Eligibility: Category C - Individual Mitigation Measure)



## **Location Description:**

Construction shall take place on Robert Garza Jr. Avenue from the Arroyo Colorado to Arroyo Boulevard; within an alley located between Paloma Avenue and Catherine Avenue, from the Arroyo Colorado to Robertson Street, Harrold Street from the alley between Paloma Avenue and Catherine Avenue to Ebony Avenue, Ebony Avenue from Harrold Street to Heywood Street, and Robertson Street from the alley located between Paloma Avenue and Catherine Avenue to Ebony Avenue and Catherine Avenue, on Sam Houston Boulevard, from Colorado Avenue (FM106) to Madero Avenue; and on Madero Avenue, from Sam Houston Boulevard to the drainage ditch (canal).

## **Activity Progress Narrative:**

The Rio Hondo flood and drainage project is complete and awaiting final expeinditures.

## **Accomplishments Performance Measures**

	This Report Period Cumulative Actual Total / Exp	
	Total	Total
# of Linear feet of Public	0	5130/2645
Activity funds eligible for DREF	0	0/1023392

# **Beneficiaries Performance Measures**

	Beneficiaries - A	Beneficiaries - Area Benefit Census Method			
	Low	Mod	Total	Low/Mod	
# of Persons	0	1019	1942	52.47	
LMI%:					

# **Activity Locations**

No Activity Locations found.

# Other Funding Sources Budgeted - Detail

## **No Other Match Funding Sources Found**

#### **Other Funding Sources**

No Other Funding Sources Found Total Other Funding Sources



# DRS210166-5-CR60B Drainage CBCOG-GLO#12-290-000-5638

Activitiy Category:	Activity Status:
Construction/reconstruction of streets	Under Way
Project Number:	Project Title:
0003	NON-HOUSING
Projected Start Date:	Projected End Date:
09/01/2011	12/31/2018
Benefit Type: Area Benefit (Survey)	Completed Activity Actual End Date:
National Objective:	Responsible Organization:
Low/Mod	San Patricio County

Overall Total Projected Budget from All Sources	<b>Apr 1 thru Jun 30, 2018</b> N/A	<b>To Date</b> \$1,051,274.69
Total Budget	\$0.00	\$1,051,274.69
Total Obligated	\$0.00	\$1,051,274.69
Total Funds Drawdown	\$0.00	\$1,051,274.69
Program Funds Drawdown	\$0.00	\$1,051,274.69
Program Income Drawdown	\$0.00	\$0.00
Program Income Received	\$0.00	\$0.00
Total Funds Expended	\$8,725.00	\$1,051,274.69
San Patricio County	\$8,725.00	\$1,051,274.69
Most Impacted and Distressed Expended	\$0.00	\$0.00
Match Contributed	\$0.00	\$0.00

#### Activity Description:

Contractor shall construct a new fifty-foot (50 ft.) span concrete bridge, including necessary street surface reconstruction and subgrade, and excavation and embankment. In addition, Contractor shall perform channelization work, and site work associated with the construction. Construction shall take place on County Road 1664 from approximately 2,500 feet west of FM 666 and extending approximately 100 feet to the west, near the Peaceful Valley neighborhood west of San Patricio, Texas. Proposed bridge will allow water to be channelized under the road and reduce flooding. Improvements will address a failure to function caused by Hurricane Ike. (DREF Eligibility: Category C - Individual Mitigation Measure)

#### **Location Description:**

Construction shall take place on County Road 1664 from approximately 2,500 feet west of FM 666 and extending approximately 100 feet to the west, near the Peaceful Valley neighborhood west of San Patricio, Texas.

#### **Activity Progress Narrative:**

The San Patricio County CR 60B flood and drainage project is complete and awaiting final expeinditures.





# **Accomplishments Performance Measures**

	This Report Period	<b>Cumulative Actual Total / Expected</b>
	Total	Total
# of Linear feet of Public	0	0/1500
Activity funds eligible for DREF	0	0/1011399

# **Beneficiaries Performance Measures**

	Beneficiaries - Area Benefit Survey Method			
	Low	Mod	Total	Low/Mod
# of Persons	0	39	41	95.12

#### **Activity Locations**

No Activity Locations found.

# **Other Funding Sources Budgeted - Detail**

# No Other Match Funding Sources Found

#### **Other Funding Sources**

No Other Funding Sources Found Total Other Funding Sources



# DRS210169-5-Southwest Outfall LRGVDC-GLO#12-209-000-5509

Activitiy Category:	Activity Status:
Construction/reconstruction of streets	Under Way
Project Number:	Project Title:
0003	NON-HOUSING
Projected Start Date:	Projected End Date:
10/04/2011	12/31/2018
Benefit Type: Area Benefit (Census)	Completed Activity Actual End Date:
National Objective:	Responsible Organization:
Low/Mod	Santa Rosa

Overall	Apr 1 thru Jun 30, 2018	To Date
Total Projected Budget from All Sources	N/A	\$524,876.93
Total Budget	\$0.00	\$524,876.93
Total Obligated	\$0.00	\$524,876.93
Total Funds Drawdown	\$216,254.52	\$280,331.45
Program Funds Drawdown	\$216,254.52	\$280,331.45
Program Income Drawdown	\$0.00	\$0.00
Program Income Received	\$0.00	\$0.00
Total Funds Expended	\$216,265.41	\$280,331.45
Santa Rosa	\$216,265.41	\$280,331.45
Most Impacted and Distressed Expended	\$0.00	\$0.00
Match Contributed	\$0.00	\$0.00

#### Activity Description:

Contractor shall purchase and install a new storm sewer drainage system including reinforced concrete pipe (RCP) culverts ranging in size from eighteen to forty-eight inches (18 in. – 48 in.), an outfall drainage ditch, inlets, storm sewer manholes, an outfall structure (Tio Cano Main Drain), replacement of an existing culvert crossing, and associated appurtenances. In addition, Contractor shall regrade existing road ditches as needed, perform pavement and driveway repair, conduct a bore under canal, and perform site work associated with the construction. Construction shall occur at the southwest quadrant of the City of Santa Rosa, beginning on 1st Street south of State Highway 107 continuing along the west side of the City to the proposed outfall drainage ditch main then West which will connect to the proposed Tio Cano Main Drain. Construction shall take place on First Street from Los San Antonio Avenue to Jesus T. Avila Avenue, on Fifth Street from Veterans Alamo Avenue to Santa Lorraine Avenue, and on Jesus T. Avila Avenue from Tio Cano Ditch to Seventh Street in Santa Rosa, Texas. Improvements will address a failure to function caused by Hurricane Dolly.

#### **Location Description:**

Construction shall occur at the southwest quadrant of the City of Santa Rosa, beginning on 1st Street south of State Highway 107 continuing along the west side of the City to the proposed outfall drainage ditch main then West which will connect to the proposed Tio Cano Main Drain: on First Street from Los San Antonio Avenue to Jesus T. Avila Avenue, on Fifth Street from Veterans Alamo Avenue to Santa Lorraine Avenue, on Seventh Street from Alamo Avenue to Santa Lorraine Avenue, and on Jesus T. Avila Avenue from Tio Cano Ditch to Seventh Street in Santa Rosa, Texas.

#### **Activity Progress Narrative:**

Salary Allocations

#### **Accomplishments Performance Measures**

	This Report Period	<b>Cumulative Actual Total / Expected</b>
	Total	Total
# of Linear feet of Public	0	0/5660

# **Beneficiaries Performance Measures**

	Beneficiaries - Area Benefit Census Method			
	Low	Mod	Total	Low/Mod
# of Persons	0	669	1047	63.90
LMI%:				

# **Activity Locations**

No Activity Locations found.

# **Other Funding Sources Budgeted - Detail**

#### No Other Match Funding Sources Found

#### **Other Funding Sources**

No Other Funding Sources Found Total Other Funding Sources





DRS210212-1a-HGAC-GLO#12-224-000-5524

#### Activitiy Category:

Construction/reconstruction of water/sewer lines or systems

**Project Number:** 

0003

**Projected Start Date:** 

10/21/2011

Benefit Type: Area Benefit (Census)

#### National Objective:

Low/Mod

# Activity Status: Under Way Project Title: NON-HOUSING Projected End Date: 12/31/2018 Completed Activity Actual End Date:

Responsible Organization: Pasadena

Overall	Apr 1 thru Jun 30, 2018	To Date
Total Projected Budget from All Sources	N/A	\$2,472,856.85
Total Budget	\$0.00	\$2,472,856.85
Total Obligated	\$0.00	\$2,472,856.85
Total Funds Drawdown	\$394,920.24	\$2,472,856.85
Program Funds Drawdown	\$394,920.24	\$2,472,856.85
Program Income Drawdown	\$0.00	\$0.00
Program Income Received	\$0.00	\$0.00
Total Funds Expended	\$0.00	\$2,077,936.61
Most Impacted and Distressed Expended	\$0.00	\$0.00
Match Contributed	\$0.00	\$0.00

#### **Activity Description:**

Contractor shall install one and one-half million gallon (1.5 M gal.) ground storage tank with three (3) one thousand gallons per minute (1,000 gpm) capacity booster pumps, one (1) one seven hundred fifty kilowatt (750 kW) permanently-affixed, diesel-fueled generator with automatic transfer switch and associated appurtenances. Contractor shall construct a concrete pad for generator mounting; perform site work associated with construction and a metal building. Grantee shall construct a water well, provide one (1) one thousand gpm (1,000 gpm) well pump and disinfection system at the Guthrie Water Facility. The new well will be tied to the water storage systems. Construction shall take place at 3705 Guthrie Road in Pasadena, Texas. Contractor shall also build an air gap system by installing an eighteen inch (18 in.) waterline to and from the proposed tank to the existing eighteen inch (18 in.) water line along Red Bluff Road. Construction shall take place at 3609 Red Bluff Road in Pasadena, Texas. The proposed improvements will address the failure of the affected system by increasing available water supply, storage, and maintaining and stabilizing the systems pressure. Improvements shall address failure to function caused by Hurricane Ike.

#### **Location Description:**

Construction shall take place at 3705 Guthrie Road and on 3609 Red Bluff Road in Pasadena, Texas

#### **Activity Progress Narrative:**

During the reporting period, the Pasadena water facilities project is complete and awaiting final expenditures.



# **Accomplishments Performance Measures**

	This Report Period	<b>Cumulative Actual Total / Expected</b>
	Total	Total
# of public facilities	0	5/3

# **Beneficiaries Performance Measures**

	Beneficiaries - Area Benefit Census Method			
	Low	Mod	Total	Low/Mod
# of Persons	0	72059	140680	51.22

LMI%:

# **Activity Locations**

No Activity Locations found.

# **Other Funding Sources Budgeted - Detail**

# No Other Match Funding Sources Found

**Other Funding Sources** 

No Other Funding Sources Found Total Other Funding Sources



# DRS210212-1b-Richey Trunkline HGAC-GLO#12-224-000-5524

Activitiy Category:	Activity Status:
Construction/reconstruction of water/sewer lines or systems	Completed
Project Number:	Project Title:
0003	NON-HOUSING
Projected Start Date:	Projected End Date:
10/21/2011	12/31/2018
Benefit Type: Area Benefit (Census)	Completed Activity Actual End Date:
National Objective:	Responsible Organization:
Low/Mod	Pasadena

Overall	Apr 1 thru Jun 30, 2018	To Date
Total Projected Budget from All Sources	N/A	\$826,701.49
Total Budget	\$0.00	\$826,701.49
Total Obligated	\$0.00	\$826,701.49
Total Funds Drawdown	\$0.00	\$826,701.49
Program Funds Drawdown	\$0.00	\$826,701.49
Program Income Drawdown	\$0.00	\$0.00
Program Income Received	\$0.00	\$0.00
Total Funds Expended	\$0.00	\$826,701.49
Most Impacted and Distressed Expended	\$0.00	\$0.00
Match Contributed	\$0.00	\$0.00

#### **Activity Description:**

Contractor shall rehabilitate sewer lines, manholes, and associate appurtenances, and perform site work associated with the construction. Construction shall take place on Westside from Spencer to Shaver; on Westward from Westside to Shaver; on Perez from Cavalier to Skylark in Pasadena, Texas. Proposed rehabilitation will minimize rain water entry into the system, and ensure continuous operation of the system, and uninterrupted sewage treatment. Improvements are to address a failure to function caused by Hurricane Ike.

#### **Location Description:**

Construction shall take place on Westside from Spencer to Shaver; on Westward from Westside to Shaver; and on Perez from Cavalier to Skylark in Pasadena, Texas.

#### **Activity Progress Narrative:**

#### **Accomplishments Performance Measures**

#### **No Accomplishments Performance Measures**



# **Beneficiaries Performance Measures**

	Beneficiaries - A	Beneficiaries - Area Benefit Census Method		
	Low	Mod	Total	Low/Mod
# of Persons	0	1954	2908	67.19
LMI%:				

# **Activity Locations**

No Activity Locations found.

# **Other Funding Sources Budgeted - Detail**

# No Other Match Funding Sources Found

#### **Other Funding Sources**

No Other Funding Sources Found Total Other Funding Sources



# DRS210212-1b-Shaw Ave. HGAC-GLO#12-224-000-5524

# Activitiy Category:

Construction/reconstruction of water/sewer lines or systems

**Project Number:** 

0003

**Projected Start Date:** 

10/21/2011

Benefit Type: Area Benefit (Census)

# National Objective:

Low/Mod

Activity Status: Completed Project Title: NON-HOUSING Projected End Date: 12/31/2018 Completed Activity Actual End Date:

Responsible Organization: Pasadena

Overall	Apr 1 thru Jun 30, 2018	To Date
Total Projected Budget from All Sources	N/A	\$395,361.78
Total Budget	\$0.00	\$395,361.78
Total Obligated	\$0.00	\$395,361.78
Total Funds Drawdown	\$0.00	\$395,361.78
Program Funds Drawdown	\$0.00	\$395,361.78
Program Income Drawdown	\$0.00	\$0.00
Program Income Received	\$0.00	\$0.00
Total Funds Expended	\$0.00	\$395,361.78
Most Impacted and Distressed Expended	\$0.00	\$0.00
Match Contributed	\$0.00	\$0.00

#### **Activity Description:**

Contractor shall rehabilitate sewer lines, manholes, and associate appurtenances. In addition, Contractor shall provide service connectors, perform surface restoration, and perform site work associated with the construction. Construction shall take place near Red Bluff, State Highway 225, Park and Witter in Pasadena, Texas. Proposed rehabilitation will minimize rain water entry into the system, and ensure continuous operation of the system, and uninterrupted sewage treatment. Improvements are to address a failure to function caused by Hurricane Ike.

#### **Location Description:**

Construction shall take place near Red Bluff, State Highway 225, Park and Witter in Pasadena, Texas

#### **Activity Progress Narrative:**

# **Accomplishments Performance Measures**

#### **No Accomplishments Performance Measures**



# **Beneficiaries Performance Measures**

	Beneficiaries - Area Benefit Census Method			l
	Low	Mod	Total	Low/Mod
# of Persons	0	1394	1895	73.56
LMI%:				

# **Activity Locations**

No Activity Locations found.

# **Other Funding Sources Budgeted - Detail**

# No Other Match Funding Sources Found

#### **Other Funding Sources**

No Other Funding Sources Found Total Other Funding Sources



# DRS210212-1b-South Houston St. HGAC-GLO#12-224-000-5524

Activitiy Category:	Activity Status:
Construction/reconstruction of water/sewer lines or systems	Completed
Project Number:	Project Title:
0003	NON-HOUSING
Projected Start Date:	Projected End Date:
10/21/2011	12/31/2018
Benefit Type: Area Benefit (Census)	Completed Activity Actual End Date:
National Objective:	Responsible Organization:
Low/Mod	Pasadena

Overall	Apr 1 thru Jun 30, 2018	To Date
Total Projected Budget from All Sources	N/A	\$545,425.71
Total Budget	\$0.00	\$545,425.71
Total Obligated	\$0.00	\$545,425.71
Total Funds Drawdown	\$0.00	\$545,425.71
Program Funds Drawdown	\$0.00	\$545,425.71
Program Income Drawdown	\$0.00	\$0.00
Program Income Received	\$0.00	\$0.00
Total Funds Expended	\$0.00	\$545,425.71
Most Impacted and Distressed Expended	\$0.00	\$0.00
Match Contributed	\$0.00	\$0.00

#### **Activity Description:**

Contractor shall rehabilitate sewer lines, manholes, and associate appurtenances, and perform site work associated with the construction. Construction shall take place near Southmore, Allendale, Miami, and Strawberry. Proposed rehabilitation will minimize rain water entry into the system, and ensure continuous operation of the system, and uninterrupted sewage treatment. Improvements are to address a failure to function caused by Hurricane Ike.

#### **Location Description:**

Construction shall take place near Southmore, Allendale, Miami, and Strawberry in Pasadena, Texas.

#### **Activity Progress Narrative:**

#### **Accomplishments Performance Measures**

#### **No Accomplishments Performance Measures**



# **Beneficiaries Performance Measures**

	Beneficiaries - Area Benefit Census Method			
	Low	Mod	Total	Low/Mod
# of Persons	0	2359	3967	59.47

# **Activity Locations**

LMI%:

No Activity Locations found.

# **Other Funding Sources Budgeted - Detail**

# No Other Match Funding Sources Found

#### **Other Funding Sources**

No Other Funding Sources Found **Total Other Funding Sources** 

Amount





DRS210218-1a-SETRPC-GLO#12-227-000-5528

#### Activitiy Category:

Construction/reconstruction of water/sewer lines or systems

**Project Number:** 

0003

**Projected Start Date:** 

10/24/2011

Benefit Type: Area Benefit (Survey)

#### National Objective:

Low/Mod

# Activity Status: Under Way Project Title: NON-HOUSING Projected End Date: 12/31/2018 Completed Activity Actual End Date:

Responsible Organization: Rose City

Overall	Apr 1 thru Jun 30, 2018	To Date
Total Projected Budget from All Sources	N/A	\$205,988.60
Total Budget	\$0.00	\$205,988.60
Total Obligated	\$0.00	\$205,988.60
Total Funds Drawdown	\$0.00	\$205,988.60
Program Funds Drawdown	\$0.00	\$205,988.60
Program Income Drawdown	\$0.00	\$0.00
Program Income Received	\$0.00	\$0.00
Total Funds Expended	\$8.82	\$205,988.60
Rose City	\$8.82	\$205,988.60
Most Impacted and Distressed Expended	\$0.00	\$0.00
Match Contributed	\$0.00	\$0.00

#### **Activity Description:**

Contractor shall rehabilitate the interior of the elevated storage tank, replace the filter media, transfer pump, the valve on the backwash line, and the air compressor, and perform improvements to the Grid mapping of the Water System at the City Water Plant located at 370 Rose City Drive Rose City, Texas. Contractor shall also replace the emergency pump and install a roof on the electrical controls building at the Raw Water Intake Station located approximately six hundred feet (600 ft.) southwest of 1132 Camellia Street Rose City, Texas. Proposed improvements will provide a safe and reliable water system and will restore the function of the water system. Improvements shall address a failure to function caused by Hurricane Ike.

#### **Location Description:**

Construction improvements shall take place at the City Water Plant located at 370 Rose City Drive and at the Raw Water Intake Station located approximately six hundred feet (600 ft.) southwest of 1132 Camellia Street, Rose City, Texas.

#### **Activity Progress Narrative:**

Salary Allocations



# **Accomplishments Performance Measures**

	This Report Period	Cumulative Actual Total / Expected
	Total	Total
# of public facilities	0	0/2

**Beneficiaries Performance Measures** 

	Beneficiaries - Area Benefit Survey Method			
	Low	Mod	Total	Low/Mod
# of Persons	0	320	519	61.66

# **Activity Locations**

No Activity Locations found.

# **Other Funding Sources Budgeted - Detail**

# No Other Match Funding Sources Found

#### **Other Funding Sources**

No Other Funding Sources Found Total Other Funding Sources



# DRS210218-31-SETRPC-GLO#12-227-000-5528

Activitiy Category:	Activity Status:
Planning	Under Way
Project Number:	Project Title:
0003	NON-HOUSING
Projected Start Date:	Projected End Date:
10/24/2011	12/31/2018
Benefit Type: Area Benefit (Census)	Completed Activity Actual End Date:
National Objective:	Responsible Organization:
Low/Mod	Rose City

Overall	Apr 1 thru Jun 30, 2018	To Date
Total Projected Budget from All Sources	N/A	\$92,644.79
Total Budget	\$0.00	\$92,644.79
Total Obligated	\$0.00	\$92,644.79
Total Funds Drawdown	\$0.00	\$92,644.79
Program Funds Drawdown	\$0.00	\$92,644.79
Program Income Drawdown	\$0.00	\$0.00
Program Income Received	\$0.00	\$0.00
Total Funds Expended	(\$39,655.86)	\$92,644.79
Rose City	(\$39,655.86)	\$92,644.79
Most Impacted and Distressed Expended	\$0.00	\$0.00
Match Contributed	\$0.00	\$0.00

#### **Activity Description:**

Contractor shall conduct Fair Housing Planning activities and develop a Fair Housing Plan (If Applicable) and/or perform other activities associated with Affirmatively Further Fair Housing (AFFH) issues. The following is a partial list of possible activities to address AFFH issues: conduct an Analysis of Impediments to Fair Housing study and develop strategies to address impediments; hold meetings or other public forums, including community outreach; review local codes, zoning ordinances, master planning documents, etc. and take steps to enable such policies to Affirmatively Further Fair Housing; Publicize the State's procedures regarding Fair Housing discrimination and develop and implement local procedures to assist individuals in filing complaints; provide training; and perform any other activities as needed to comply with local Fair Housing goals and requirements.

#### **Location Description:**

Construction shall take placeCity wide

#### **Activity Progress Narrative:**

GA Allocation adjustment per Cyndie, 8.82 - Salary Allocations





# **Accomplishments Performance Measures**

	This Report Period	Cumulative Actual Total / Expected
	Total	Total
# of Plans or Planning Products	0	1/1

# **Beneficiaries Performance Measures**

	Beneficiaries - Area Benefit Census Method			
	Low Mod Total Low/Mo			Low/Mod
# of Persons	0	318	519	61.27

LMI%:

# **Activity Locations**

No Activity Locations found.

# **Other Funding Sources Budgeted - Detail**

# No Other Match Funding Sources Found

**Other Funding Sources** 

No Other Funding Sources Found Total Other Funding Sources





#### Activitiy Category:

Construction/reconstruction of streets

Project Number: 0003

Projected Start Date:

10/24/2011

Benefit Type: Area Benefit (Census)

#### National Objective: Low/Mod

DRS210218-4-SETRPC-GLO#12-227-000-5528

> Activity Status: Under Way Project Title: NON-HOUSING Projected End Date: 12/31/2018 Completed Activity Actual End Date:

Responsible Organization: Rose City

Overall	Apr 1 thru Jun 30, 2018	To Date
Total Projected Budget from All Sources	N/A	\$1,611,059.46
Total Budget	\$0.00	\$1,611,059.46
Total Obligated	\$0.00	\$1,611,059.46
Total Funds Drawdown	\$0.00	\$1,611,059.46
Program Funds Drawdown	\$0.00	\$1,611,059.46
Program Income Drawdown	\$0.00	\$0.00
Program Income Received	\$0.00	\$0.00
Total Funds Expended	(\$76,134.30)	\$1,611,059.46
Rose City	(\$76,134.30)	\$1,611,059.46
Most Impacted and Distressed Expended	\$0.00	\$0.00
Match Contributed	\$0.00	\$0.00

#### **Activity Description:**

Contractor shall reclaim, regrade and recompact existing roadways, including stabilizing subgrades with lime, place flexible base, place prime coat, place two-inch (2 in.) Hot Mix Asphalt Surface (HMAC), and regrade and reshape ditches. In addition, Contractor shall construct driveway turn outs, adjust utilities, and perform site work associated with the construction. Construction shall take place on the following roads: on North Peacock Street from West Freeway Boulevard South to Huisache Lane, on South Peacock Street from Old U.S. Highway 90 to West Azalea Street, on South Rose City Drive from West Freeway Boulevard South to North Limit of Railroad Bed, on South Rose City Drive from Old U.S. Highway 90 to Camelia Street, on Cardinal Drive from Birch Street to Camelia Street, on Robin Street from Birch Street to Camelia Street, on Birch Street from Cardinal Street to Robin Street, on Meadowlark Street from Canary Street to North End, on Canary Street from North Limit of Railroad Bed to West Freeway Boulevard South, on Byler Street from Old U.S. Highway 90 to South End, on Swallow Street from Old U.S. Highway 90 to South End, on Westwood Drive from Old U.S. Highway 90 to South End, on Burrus Street from Pence Street to Snyder Street, on Pence Street from Westwood Drive to Burrus Street, on Snyder Street from to Westwood Drive Burrus Street, on East Azalea Street from Robin Street to Cardinal Drive, on Camelia Street from South Rose City Drive to Robin Street, on West Azalea Street from South Peacock Street to South Rose City Drive, on West Birch Street from South Peacock Street to South Rose City Drive, on Birch Street from Old U.S. Highway 90 to Birch Street (East and West), on Huisache Lane from North Peacock Street to North Rose City Drive, and on Primrose Street from North Peacock Street to North Rose City Drive. Improvements shall address a failure to function caused by Hurricane Ike.

#### **Location Description:**



Construction shall take place along various roadways in Rose City, Texas.

#### **Activity Progress Narrative:**

GA Allocation adjustment per Cyndie. 8.82 - Salary Allocations

#### **Accomplishments Performance Measures**

	This Report Period	Cumulative Actual Total / Expected
	Total	Total
# of Linear feet of Public	0	17199/20229

# **Beneficiaries Performance Measures**

	Beneficiarie	Beneficiaries - Area Benefit Census Method		
	Low	Mod	Total	Low/Mod
# of Persons	0	248	384	64.58
LMI%:				

# **Activity Locations**

No Activity Locations found.

# **Other Funding Sources Budgeted - Detail**

#### No Other Match Funding Sources Found

#### **Other Funding Sources**

No Other Funding Sources Found Total Other Funding Sources





#### Activitiy Category:

Construction/reconstruction of streets

Project Number: 0003

Projected Start Date: 10/24/2011

Benefit Type: Area Benefit (Survey)

National Objective: Low/Mod

# DRS210218-4-Bridges SETRPC-GLO#12-227-000-5528

Activity Status: Under Way Project Title: NON-HOUSING Projected End Date: 12/31/2018 Completed Activity Actual End Date:

Responsible Organization: Rose City

Overall	Apr 1 thru Jun 30, 2018	To Date
Total Projected Budget from All Sources	N/A	\$1,459,920.26
Total Budget	\$0.00	\$1,459,920.26
Total Obligated	\$0.00	\$1,459,920.26
Total Funds Drawdown	\$1,160.46	\$1,459,920.26
Program Funds Drawdown	\$1,160.46	\$1,459,920.26
Program Income Drawdown	\$0.00	\$0.00
Program Income Received	\$0.00	\$0.00
Total Funds Expended	\$11,189.65	\$1,459,920.26
Rose City	\$11,189.65	\$1,459,920.26
Most Impacted and Distressed Expended	\$0.00	\$0.00
Match Contributed	\$0.00	\$0.00

#### **Activity Description:**

Contractor shall replace three bridge structures on Old US 90. Construction shall include concrete single span bridge structures on Old US 90 located 900 feet East of the intersection of Old US 90 and Rose City Drive, on Old US 90 located 450 feet West of the intersection of Old US 90 and Mockingbird Drive, and on Old US 90 located 1,100 feet East of the intersection of Old US 90 and Mockingbird Drive, and on Old US 90 located 1,100 feet East of the intersection of Old US 90 and Mockingbird Drive in Rose City, Texas. Improvements shall address a failure to function cause by Hurricane Ike.

#### **Location Description:**

Construction shall take place at concrete single span bridge structures on Old US 90 located 900 feet East of the intersection of Old US 90 and Rose City Drive, on Old US 90 located 450 feet West of the intersection of Old US 90 and Mockingbird Drive, and on Old US 90 located 1,100 feet East of the intersection of Old US 90 and Mockingbird Drive in Rose City, Texas.

#### **Activity Progress Narrative:**

Project complete. Grant pending DRGR closeout



# **Accomplishments Performance Measures**

	This Report Period	Cumulative Actual Total / Expected
	Total	Total
# of Linear feet of Public	0	1480/1680

**Beneficiaries Performance Measures** 

	Beneficiaries - Area Benefit Survey Method			
	Low	Mod	Total	Low/Mod
# of Persons	0	318	519	61.27

# **Activity Locations**

No Activity Locations found.

# **Other Funding Sources Budgeted - Detail**

# No Other Match Funding Sources Found

#### **Other Funding Sources**

No Other Funding Sources Found Total Other Funding Sources



# DRS210231-5-HGAC-GLO#12-218-000-5518

Activitiy Category:	Activity Status:
Construction/reconstruction of streets	Under Way
Project Number:	Project Title:
0003	NON-HOUSING
Projected Start Date:	Projected End Date:
10/13/2011	12/31/2018
Benefit Type: Area Benefit (Survey)	Completed Activity Actual End Date:
National Objective:	Responsible Organization:
Low/Mod	La Porte

Overall	Apr 1 thru Jun 30, 2018	To Date
Total Projected Budget from All Sources	N/A	\$1,560,835.22
Total Budget	\$0.00	\$1,560,835.22
Total Obligated	\$0.00	\$1,560,835.22
Total Funds Drawdown	\$0.00	\$805,541.05
Program Funds Drawdown	\$0.00	\$805,541.05
Program Income Drawdown	\$0.00	\$0.00
Program Income Received	\$0.00	\$0.00
Total Funds Expended	\$137.04	\$805,541.05
La Porte	\$137.04	\$805,541.05
Most Impacted and Distressed Expended	\$0.00	\$0.00
Match Contributed	\$0.00	\$0.00

#### **Activity Description:**

Contractor shall widen the existing Bayou and perform excavation of the existing drainage channel. Work will include relocating pipelines, applying concrete paving on side slopes, constructing concrete low flow section, installing culverts, all weather access road adjacent to the Bayou, and performing site work associated with the construction. Construction shall take place on the northern portion of Little Cedar Bayou, from West Madison Street approximately two thousand five hundred feet (2,500 ft.), to approximately four hundred fifty feet (450 ft.) south of West Main (Spencer Highway)in La Porte, Texas. Proposed improvements will significantly increase the capacity of the drainage system and reduce flooding. Improvements will address failure to function caused by Hurricane Ike. (DREF Eligibility: Category C - Individual Mitigation Measure)

#### **Location Description:**

Construction shall take place on the northern portion of Little Cedar Bayou, from West Madison Street, approximately two thousand five hundred feet (2,500 ft.), to approximately four hundred fifty feet (450 ft.) south of West Main (Spencer Highway) in La Porte, Texas.

#### **Activity Progress Narrative:**

Salary Allocations



# **Accomplishments Performance Measures**

	This Report Period	<b>Cumulative Actual Total / Expected</b>
	Total	Total
# of Linear feet of Public	0	0/2500
Activity funds eligible for DREF	0	0/1536752

# **Beneficiaries Performance Measures**

	Beneficiaries - Area Benefit Survey Method			
	Low	Mod	Total	Low/Mod
# of Persons	0	519	890	58.31

#### **Activity Locations**

No Activity Locations found.

# **Other Funding Sources Budgeted - Detail**

# No Other Match Funding Sources Found

#### **Other Funding Sources**

No Other Funding Sources Found Total Other Funding Sources



# DRS210251-31-SETRPC-GLO#12-210-000-5510

Activitiy Category:	Activity Status:
Planning	Under Way
Project Number:	Project Title:
0003	NON-HOUSING
Projected Start Date:	Projected End Date:
10/04/2011	12/31/2018
Benefit Type: Area Benefit (Census)	Completed Activity Actual End Date:
National Objective:	Responsible Organization:
Low/Mod	Vidor
Program Income Account:	

newacct04112013

Overall	Apr 1 thru Jun 30, 2018	To Date
Total Projected Budget from All Sources	N/A	\$234,447.83
Total Budget	\$0.00	\$234,447.83
Total Obligated	\$0.00	\$234,447.83
Total Funds Drawdown	\$0.00	\$217,963.78
Program Funds Drawdown	\$0.00	\$217,963.78
Program Income Drawdown	\$0.00	\$0.00
Program Income Received	\$0.00	\$0.00
Total Funds Expended	\$57.53	\$217,963.78
Vidor	\$57.53	\$217,963.78
Most Impacted and Distressed Expended	\$0.00	\$0.00
Match Contributed	\$0.00	\$0.00

#### **Activity Description:**

Contractor shall conduct Fair Housing Planning activities and develop a Fair Housing Plan (If Applicable) and/or perform other activities associated with Affirmatively Further Fair Housing (AFFH) issues. The following is a partial list of possible activities to address AFFH issues: conduct an Analysis of Impediments to Fair Housing study and develop strategies to address impediments; hold meetings or other public forums, including community outreach; review local codes, zoning ordinances, master planning documents, etc. and take steps to enable such policies to Affirmatively Further Fair Housing; Publicize the State's procedures regarding Fair Housing discrimination and develop and implement local procedures to assist individuals in filing complaints; provide training; and perform any other activities as needed to comply with local Fair Housing goals and requirements.

#### **Location Description:**

Construction shall take place Citywide, Vidor, Texas.

#### **Activity Progress Narrative:**

Salary Allocations



# **Accomplishments Performance Measures**

	This Report Period	Cumulative Actual Total / Expected
	Total	Total
# of Plans or Planning Products	0	2/1

#### **Beneficiaries Performance Measures**

	Beneficiaries - Area Benefit Census Method			
	Low	Mod	Total	Low/Mod
# of Persons	0	2272	3983	57.04

LMI%:

# **Activity Locations**

No Activity Locations found.

# **Other Funding Sources Budgeted - Detail**

# No Other Match Funding Sources Found

**Other Funding Sources** 

No Other Funding Sources Found Total Other Funding Sources





# DRS210251-4-SETRPC-GLO#12-210-000-5510

Activitiy Category:	Activity Status:
Construction/reconstruction of streets	Under Way
Project Number:	Project Title:
0003	NON-HOUSING
Projected Start Date:	Projected End Date:
04/18/2017	12/31/2018
Benefit Type: Area Benefit (Census)	Completed Activity Actual End Date:
National Objective:	Responsible Organization:
Low/Mod	Vidor

Overall	Apr 1 thru Jun 30, 2018	To Date
Total Projected Budget from All Sources	N/A	\$986,073.97
Total Budget	\$0.00	\$986,073.97
Total Obligated	\$0.00	\$986,073.97
Total Funds Drawdown	\$39,000.00	\$42,680.47
Program Funds Drawdown	\$39,000.00	\$42,680.47
Program Income Drawdown	\$0.00	\$0.00
Program Income Received	\$0.00	\$0.00
Total Funds Expended	\$42,599.03	\$42,680.47
Vidor	\$42,599.03	\$42,680.47
Most Impacted and Distressed Expended	\$0.00	\$0.00
Match Contributed	\$0.00	\$0.00

#### **Activity Description:**

Grantee shall perform street reconstruction and perform other site work associated with construction. Proposed improvements will harden, restore, and ensure the function of the road for primary access and emergency vechicle use.

#### **Location Description:**

Construction shall take place along the following roads in Vidor, Texas: On East Railroad Avenue from FM 105 to Sargent Street for approximately 4,800 l.f.; On Hwy 90 from Interstate 10 to Evangeline Drive for approximately 7,100 l.f. Census Tracts 215.01 215.02 217-220, block groups 1000-1056, 2000-2023,2035-2037,2050-2087, 2089, 2090, 2124, 2132, 2133, 2135, 2136,3000-3015, 3022,3025-3037, 3040, 4012,4013, 5008 5016-5021, 5039, 5040, 5051-5055, 5059, 6001-6002,6007, 6019-6029, 6072-6090,6092,6093,6098.

#### **Activity Progress Narrative:**

Salary Allocations

#### **Accomplishments Performance Measures**

This Report Period

Total

Cumulative Actual Total / Expected Total



#### **Beneficiaries Performance Measures**

	Beneficiaries - Area Benefit Census Method		I	
	Low	Mod	Total	Low/Mod
# of Persons	0	4140	10425	39.71
LMI%:				

# **Activity Locations**

No Activity Locations found.

# **Other Funding Sources Budgeted - Detail**

# No Other Match Funding Sources Found

#### **Other Funding Sources**

No Other Funding Sources Found Total Other Funding Sources





# DRS210251-5-SETRPC-GLO#12-210-000-5510

Activitiy Category:	Activity Status:
Construction/reconstruction of streets	Under Way
Project Number:	Project Title:
0003	NON-HOUSING
Projected Start Date:	Projected End Date:
10/04/2011	12/31/2018
Benefit Type: Area Benefit (Census)	Completed Activity Actual End Date:
National Objective:	Responsible Organization:
Low/Mod	Vidor
Program Income Account: newacct04112013	

Overall	Apr 1 thru Jun 30, 2018	To Date
Total Projected Budget from All Sources	N/A	\$5,955,619.77
Total Budget	\$0.00	\$5,955,619.77
Total Obligated	\$0.00	\$5,955,619.77
Total Funds Drawdown	\$29,395.00	\$2,709,785.81
Program Funds Drawdown	\$29,395.00	\$2,709,785.81
Program Income Drawdown	\$0.00	\$0.00
Program Income Received	\$0.00	\$0.00
Total Funds Expended	\$29,452.54	\$2,709,785.81
Vidor	\$29,452.54	\$2,709,785.81
Most Impacted and Distressed Expended	\$0.00	\$0.00
Match Contributed	\$0.00	\$0.00

#### **Activity Description:**

Contractor shall install drainage improvements in multiple phases due to permitting constraints as follows: Phase 1: Contractor shall replace and install new concrete culverts along the Schoolhouse Ditch at the following locations: Walden Street, Taylor Street. Contractors shall relocate existing sanitary sewer lines and manholes and water lines as needed. Phase 2: Contractor shall replace and install new concrete culverts along Schoolhouse Ditch at FM 105. Relocate existing sanitary sewer lines and manholes and water lines as needed. Contractor shall install drainage improvements in multiple phases due to permitting constraints as follows: Phase 1: Contractor shall clear and grub ditch, perform channel excavation (re-shape side slopes and widen), install concrete liner, perform site work associated with construction, and relocate existing sanitary sewer lines, manholes, and water lines as needed. Contractor shall also replace and install new concrete culverts along Schoolhouse Ditch at the following locations: Orange Street, U.S. 90, Railroad Crossing, East RR Street, East Bolivar Street, Unnamed City Road, and Courtland Street. Construction shall take place within Schoolhouse Ditch from Interstate 10 south side service road to Orange Street. Phase 2: Contractor shall clear and grub ditch, perform channel excavation (re-shape side slopes and widen), install concrete liner, perform site work associated with construction, and relocate existing sanitary sewer lines, and Courtland Street. Construction shall take place within Schoolhouse Ditch from Interstate 10 south side service road to Orange Street. Phase 2: Contractor shall clear and grub ditch, perform channel excavation (re-shape side slopes and widen), install concrete liner, perform site work associated with construction, and relocate existing sanitary sewer lines, manholes, and water lines as needed. Construction shall take place within Schoolhouse Ditch from Orange Street to the railroad south of Alamo Street. The proposed improvements will significantly

#### **Location Description:**

Construction shall take place in various locations along Schoolhouse Ditch in Vidor, Texas.



#### **Activity Progress Narrative:**

Salary Allocations

#### **Accomplishments Performance Measures**

	This Report Period	<b>Cumulative Actual Total / Expected</b>
	Total	Total
# of Linear feet of Public	0	0/1000

# **Beneficiaries Performance Measures**

	Beneficiaries - Area Benefit Census Method		
	Low	Mod	Total Low/Mod
# of Persons	0	2272	3983 57.04
LMI%:			

# **Activity Locations**

No Activity Locations found.

# **Other Funding Sources Budgeted - Detail**

#### No Other Match Funding Sources Found

#### **Other Funding Sources**

No Other Funding Sources Found Total Other Funding Sources





DRS220002-10-SETRPC-GLO#13-130-000-7192

Activitiy Category:	Activity Status:
Acquisition, construction, reconstruction of public facilities	Under Way
Project Number:	Project Title:
0003	NON-HOUSING
Projected Start Date:	Projected End Date:
12/18/2012	12/31/2018
Benefit Type: Area Benefit (Survey)	Completed Activity Actual End Date:
National Objective:	Responsible Organization:
Low/Mod	Hardin County

Overall	Apr 1 thru Jun 30, 2018	To Date
Total Projected Budget from All Sources	N/A	\$242,846.96
Total Budget	\$0.00	\$242,846.96
Total Obligated	\$0.00	\$242,846.96
Total Funds Drawdown	\$0.00	\$237,209.06
Program Funds Drawdown	\$0.00	\$237,209.06
Program Income Drawdown	\$0.00	\$0.00
Program Income Received	\$0.00	\$0.00
Total Funds Expended	\$111.46	\$237,209.06
Hardin County	\$111.46	\$237,209.06
Most Impacted and Distressed Expended	\$0.00	\$0.00
Match Contributed	\$0.00	\$0.00

#### **Activity Description:**

Contractor shall purchase and install two (2) fifty to one hundred fifty kilowatt (50 kW - 150 kW) generators, with transfer switches, pad, and fencing, perform electrical work, provide associated appurtenances, and perform site work associated with construction. Proposed improvements will ensure the fire stations are able to remain fully operational and provide fire protection service to the community during future storm events. Improvements shall address a failure to function caused by Hurricane Ike.

#### **Location Description:**

Construction shall take place at the Saratoga VFD at 16628 FM 770 in Saratoga, Texas and at the Lumberton VFD at 8890 Keith Road in Lumberton, Texas.

#### **Activity Progress Narrative:**

Salary Allocations

#### **Accomplishments Performance Measures**

	This Report Period	<b>Cumulative Actual Total / Expected</b>
	Total	Total
# of public facilities	0	4/2



# **Beneficiaries Performance Measures**

	<b>Beneficiaries - Area Benefit Survey Method</b>			
	Low	Mod	Total	Low/Mod
# of Persons	0	4865	11215	43.38
Activity Locations				
No Activity Locations found.				

# **Other Funding Sources Budgeted - Detail**

# No Other Match Funding Sources Found

#### **Other Funding Sources**

No Other Funding Sources Found Total Other Funding Sources



DRS220002-1a-SETRPC-GLO#13-130-000-7192

#### Activitiy Category:

Construction/reconstruction of water/sewer lines or systems

Project Number:

0003

Projected Start Date:

12/18/2012

Benefit Type: Area Benefit (Survey)

#### National Objective:

Urgent Need

# Activity Status: Under Way Project Title: NON-HOUSING Projected End Date: 12/31/2018 Completed Activity Actual End Date:

**Responsible Organization:** Hardin County

Overall	Apr 1 thru Jun 30, 2018	To Date
Total Projected Budget from All Sources	N/A	\$316,377.98
Total Budget	\$0.00	\$316,377.98
Total Obligated	\$0.00	\$316,377.98
Total Funds Drawdown	\$0.00	\$309,840.08
Program Funds Drawdown	\$0.00	\$309,840.08
Program Income Drawdown	\$0.00	\$0.00
Program Income Received	\$0.00	\$0.00
Total Funds Expended	\$111.46	\$309,840.08
Hardin County	\$111.46	\$309,840.08
Most Impacted and Distressed Expended	\$0.00	\$0.00
Match Contributed	\$0.00	\$0.00

#### **Activity Description:**

Contractor shall purchase and install one (1) one hundred to two hundred kilowatt (100 kW - 200 kW) generator and one (1) three hundred to four hundred kilowatt (300 kW - 400 kW) generator, with transfer switch, pad, associated appurtenances, and perform site work associated with construction. Proposed improvements will ensure continuous operation of the water facilities and uninterrupted potable water supply. Improvements shall address a failure to function caused by Hurricane Ike.

#### **Location Description:**

Construction shall take place at the North Hardin WSC located at the northeast corner of State Highway 92 and Post Plant Road (north of Silsbee) and the Hardin County WCID #2 Pinewood approximately 450 feet from intersection of Woodbine Boulevard and Woodway Boulevard in Hardin County, Texas.

#### **Activity Progress Narrative:**

Salary Allocations

#### **Accomplishments Performance Measures**

This Report Period Total Cumulative Actual Total / Expected Total



#### **Beneficiaries Performance Measures**

# Beneficiaries - Area Benefit Survey Method Low Mod Total Low/Mod # of Persons 0 3450 8525 40.47 Activity Locations No Activity Locations found. Yes Yes Yes Other Funding Sources Budgeted - Detail No Other Match Funding Sources Found Yes Yes Yes

#### **Other Funding Sources**

No Other Funding Sources Found Total Other Funding Sources



#### Activitiy Category:

Construction/reconstruction of streets

Project Number: 0003

Projected Start Date: 12/18/2012

Benefit Type: Area Benefit (Survey)

#### National Objective: Urgent Need

DRS220002-5-SETRPC-GLO#13-130-000-7192

> Activity Status: Under Way Project Title: NON-HOUSING Projected End Date: 12/31/2018 Completed Activity Actual End Date:

**Responsible Organization:** Hardin County

Overall	Apr 1 thru Jun 30, 2018	To Date
Total Projected Budget from All Sources	N/A	\$2,004,703.14
Total Budget	\$0.00	\$2,004,703.14
Total Obligated	\$7,500.00	\$2,004,703.14
Total Funds Drawdown	\$0.00	\$1,730,575.60
Program Funds Drawdown	\$0.00	\$1,730,575.60
Program Income Drawdown	\$0.00	\$0.00
Program Income Received	\$0.00	\$0.00
Total Funds Expended	\$20,523.99	\$1,730,575.60
Hardin County	\$20,523.99	\$1,730,575.60
Most Impacted and Distressed Expended	\$0.00	\$0.00
Match Contributed	\$0.00	\$0.00

#### **Activity Description:**

Contractor shall perform channel improvements to the Coon Marsh Gully to include ditch cleaning and re-grading (widening); new culverts with wing walls at Bonura Road in Country Wood; wing walls and concrete lining of the sides and bottom of the Pinewood Boulevard bridge over Coon Marsh Gulley; two (2) pedestrian creek crossings across Coon Marsh Gulley (replacement of existing crossings per design requirements), provide other associated appurtenances; and perform site work associated with construction. In preparation of Compensatory Mitigation for required Section 404 and pre-application meeting with USACE, it was determined that a Compensatory Mitigation Plan would not be feasible due to excessive cost which is estimated to be \$2,000,000 for Coon Marsh Gully alone; therefore, in agreement with USACE recommendation the project will be scoped as an Avoidance and Minimization Plan. Grantee shall also acquire any additional easements or rights-of-way necessary for the proposed Coon Marsh Gully Improvements. Proposed improvements will ensure proper conveyance of storm water, significantly increase the capacity of the channel, and reduce flooding. Improvements shall address direct damage and a failure to function caused by Hurricane Ike. (DREF Eligibility: Category C - Individual Mitigation Measure)

#### **Location Description:**

Construction shall take place on Coon Marsh Gulley from Bonura Road to Pinewood Boulevard and on Coon Marsh Gulley at the Diversion Channel from Pinewood Blvd to Little Pine Island Bayou in Hardin County, Texas.



#### **Activity Progress Narrative:**

Salary Allocations

# **Accomplishments Performance Measures**

	This Report Period	<b>Cumulative Actual Total / Expected</b>
	Total	Total
# of Linear feet of Public	0	0/11240
Activity funds eligible for DREF	0	0/2037536

#### **Beneficiaries Performance Measures**

	Beneficiaries	s - Area Benefit Su	rvey Method	
	Low	Mod	Total	Low/Mod
# of Persons	0	794	1646	48.24

# Activity Locations

# No Activity Locations found.

# **Other Funding Sources Budgeted - Detail**

# No Other Match Funding Sources Found

#### **Other Funding Sources**

No Other Funding Sources Found Total Other Funding Sources



#### Activitiy Category:

Construction/reconstruction of streets

Project Number: 0003

Projected Start Date: 12/18/2012

Benefit Type: Area Benefit (Census)

National Objective: Urgent Need

# DRS220002-5-Detention Pond SETRPC-GLO#13-130-000-7192

Activity Status: Under Way Project Title: NON-HOUSING Projected End Date: 12/31/2018 Completed Activity Actual End Date:

**Responsible Organization:** Hardin County

Overall	Apr 1 thru Jun 30, 2018	To Date
Total Projected Budget from All Sources	N/A	\$817,557.08
Total Budget	\$0.00	\$817,557.08
Total Obligated	\$3,500.00	\$817,557.08
Total Funds Drawdown	\$41,537.40	\$588,350.36
Program Funds Drawdown	\$41,537.40	\$588,350.36
Program Income Drawdown	\$0.00	\$0.00
Program Income Received	\$0.00	\$0.00
Total Funds Expended	\$75,300.63	\$588,350.36
Hardin County	\$75,300.63	\$588,350.36
Most Impacted and Distressed Expended	\$0.00	\$0.00
Match Contributed	\$0.00	\$0.00

#### **Activity Description:**

Contractor shall perform channel improvements to an existing drainage channel including clearing and grubbing and excavation; and perform site work associated with construction. This will also include replacement of the existing dual thirty-six inch (36 in.) culverts at the intersection of Cravens Camp Road and Mill Creek with five (5) thirty-six inch (36 in.) culverts and excavation from proposed drainage channel No. 1 and No. 2 improvements to construct a base flow diversion channel for the existing drain in Quail Hollow Subdivision to mitigate flooding, in accordance with Section 404 Nationwide Plan. Contractor shall also acquire any additional right-of-way necessary for the proposed channel improvements. Construction shall take place at the Drainage Channel No. 1 from 400 l.f. west of the intersection of Cravens Camp Road and Bob White Drive (western most property line of Quail Hollow Subdivision) to approximately 1,970 l.f. south of the intersection of Cravens Camp Road and Mill Creek to connect to the proposed 10.5 acre Detention pond; and at Drainage Channel No. 2 from Intersection of Bob White Drive and Subdivision lots No. 6 and 7 to approximately 310 l.f. west along a proposed drainage easement between lots No. 6 and 7 to proposed Drainage Channel No. 1. Proposed improvements will increase the capacity of the existing storm system and reduce flooding and will address a failure to function caused by Hurricane (DREF Eligibility: Category C - Individual Mitigation Measure)

#### **Location Description:**

Construction shall take place at the Drainage Channel No. 1 from 400 l.f. west of the intersection of Cravens Camp Road and Bob White Drive (western most property line of Quail Hollow Subdivision) to approximately 1,970 l.f. south of the intersection of Cravens Camp Road and Mill Creek to connect to the proposed 10.5 acre Detention pond; and at Drainage Channel No. 2 from Intersection of Bob White Drive and Subdivision lots No. 6 and 7 to approximately 310 l.f. west along a proposed drainage easement between lots No. 6 and 7 to proposed Drainage



Channel No. 1 in Hardin County, Texas.

#### Activity Progress Narrative:

Salary Allocations

#### **Accomplishments Performance Measures**

	This Report Period	Cumulative Actual Total / Expected
	Total	Total
# of Linear feet of Public	0	0/2280
Activity funds eligible for DREF	0	0/1697640

#### **Beneficiaries Performance Measures**

	Beneficiaries - Area Benefit Cens	sus Method		
	Low	Mod	Total	Low/Mod
# of Persons	0	388	919	42.22
LMI%:				

# **Activity Locations**

No Activity Locations found.

# **Other Funding Sources Budgeted - Detail**

#### No Other Match Funding Sources Found

#### **Other Funding Sources**

No Other Funding Sources Found Total Other Funding Sources



#### Activitiy Category:

Dike/dam/stream-river bank repairs

Project Number: 0003

Projected Start Date: 12/18/2012

Benefit Type: Area Benefit (Census)

National Objective: Urgent Need

### DRS220002-5a-SETRPC-GLO#13-130-000-7192

Activity Status: Under Way Project Title: NON-HOUSING Projected End Date: 12/31/2018 Completed Activity Actual End Date:

**Responsible Organization:** Hardin County

Overall	Apr 1 thru Jun 30, 2018	To Date
Total Projected Budget from All Sources	N/A	\$1,233,230.94
Total Budget	\$0.00	\$1,233,230.94
Total Obligated	\$22,845.15	\$1,233,230.94
Total Funds Drawdown	\$20,127.65	\$616,874.69
Program Funds Drawdown	\$20,127.65	\$616,874.69
Program Income Drawdown	\$0.00	\$0.00
Program Income Received	\$0.00	\$0.00
Total Funds Expended	\$64,479.02	\$616,874.69
Hardin County	\$64,479.02	\$616,874.69
Most Impacted and Distressed Expended	\$0.00	\$0.00
Match Contributed	\$0.00	\$0.00

#### **Activity Description:**

Contractor shall address hurricane flood debris issues by removing approximately forty two thousand linear feet (42,000 l.f.) of organic debris at Drainage Channel No. 1 and grinding it in place. Contractor shall also remove and dispose of approximately forty two thousand linear feet (42,000 l.f.) of any non-grindable, non-organic debris in Drainage Channel No. 1. Work shall start 1,970 l.f. south of the intersection of Cravens Camp Road and Mill Creek (upstream end) and end at the channel's confluence with Village Creek (downstream end). This project will remove debris that prohibits the natural flow of floodwaters and reduce the amount of water that covers roadways, infiltrates septic systems, water wells and damages structures. Improvements will address drainage damage to structures and channels which were overwhelmed by flood waters and large quantities of debris as a result of Hurricane Dolly and Hurricane Ike.

#### **Location Description:**

42,000 I.f. of Debris Removal at Drainage Channel No. 1 for Mill Creek Debris Removal (North of Silsbee) shall start 1,970 I.f. south of the intersection of Cravens Camp Road and Mill Creek (upstream end) and end at the channel's confluence with Village Creek (downstream end).

#### **Activity Progress Narrative:**

Salary Allocations



### **Accomplishments Performance Measures**

	This Report Period	Cumulative Actual Total / Expected
	Total	Total
# of Linear feet of Public	0	0/42000

### **Beneficiaries Performance Measures**

	Beneficiaries - Area Benefit Census Method			
	Low	Mod	Total	Low/Mod
# of Persons	0	4315	12445	34.67

LMI%:

### **Activity Locations**

No Activity Locations found.

# **Other Funding Sources Budgeted - Detail**

# No Other Match Funding Sources Found

**Other Funding Sources** 

No Other Funding Sources Found Total Other Funding Sources





# DRS220014-1a-Surfside Beach HGAC-GLO#12-607-000-6994

# Activitiy Category: Construction/reconstruction of water/sewer lines or systems Project Number: 0003 Projected Start Date: 08/30/2012 Benefit Type: Area Benefit (Census) National Objective: Low/Mod Program Income Account:

Activity Status: Under Way Project Title: NON-HOUSING Projected End Date: 12/31/2018 Completed Activity Actual End Date:

# Responsible Organization:

Brazoria County

Overall	Apr 1 thru Jun 30, 2018	To Date
Total Projected Budget from All Sources	N/A	\$1,544,603.61
Total Budget	\$0.00	\$1,544,603.61
Total Obligated	\$0.00	\$1,544,603.61
Total Funds Drawdown	\$0.00	\$1,518,756.21
Program Funds Drawdown	\$0.00	\$1,518,756.21
Program Income Drawdown	\$0.00	\$0.00
Program Income Received	\$0.00	\$0.00
Total Funds Expended	\$1,872.98	\$1,518,756.21
Brazoria County	\$1,872.98	\$1,518,756.21
Most Impacted and Distressed Expended	\$0.00	\$0.00
Match Contributed	\$0.00	\$0.00

### Activity Description:

GetUnder1000Limit\_7.17.2012

Contractor shall raise the water plants components including pumps and electrical controls above the 100-year BFE and provide emergency power at each location. Contractor shall also purchase and install three (3) permanently-affixed generators ranging in size from fifteen kilowatts to one hundred fifty kilowatts (15 kW - 150 kW) with transfer switch, associated appurtenances and perform site work associated with construction. In addition, at the Swordfish Lane site, Grantee shall extend a new water line to tie into an existing water line, construct an elevated platform for the new controls, a disinfection building and associated equipment, and construct a new water well. At the Oyster Street site, Grantee shall construct an elevated platform for the existing pressure tank. Proposed improvements will ensure a continuous and adequate water supply. Construction shall take place at the Yucca Water Plant located at 202 Yucca Avenue, Oyster Water Plant located at 315 Oyster Street, and Swordfish Water Plant located at 118 Swordfish in Brazoria County, Texas. Improvements shall address a failure to function caused by Hurricane Ike.

### **Location Description:**

Construction shall take place at the Yucca Water Plant located at 202 Yucca Avenue, Oyster Water Plant located at 315 Oyster Street, and Swordfish Water Plant located at 118 Swordfish in Brazoria County, Texas.

### **Activity Progress Narrative:**

The Brazoria County Surfside Beach water facilities project is complete and awaiting final expenditures.



# **Accomplishments Performance Measures**

	This Report Period	Cumulative Actual Total / Expected
	Total	Total
# of public facilities	0	1/3

### **Beneficiaries Performance Measures**

	Beneficiaries - Area Benefit Census Method			
	Low	Mod	Total	Low/Mod
# of Persons	0	214	283	75.62
LMI%:				

### **Activity Locations**

No Activity Locations found.

# **Other Funding Sources Budgeted - Detail**

### No Other Match Funding Sources Found

#### **Other Funding Sources**

No Other Funding Sources Found Total Other Funding Sources





### DRS220014-1b-Pompano HGAC-GLO#12-607-000-6994

#### Activitiy Category:

Construction/reconstruction of water/sewer lines or systems

**Project Number:** 

0003

Projected Start Date:

03/22/2016

Benefit Type: Area Benefit (Census)

# National Objective:

Low/Mod

Activity Status: Under Way Project Title: NON-HOUSING Projected End Date: 12/31/2018 Completed Activity Actual End Date:

#### **Responsible Organization:** Brazoria County

Overall Total Projected Budget from All Sources	<b>Apr 1 thru Jun 30, 2018</b> N/A	<b>To Date</b> \$728,603.90
Total Budget	\$0.00	\$728,603.90
Total Obligated	\$0.00	\$728,603.90
Total Funds Drawdown	\$40,705.57	\$610,015.85
Program Funds Drawdown	\$40,705.57	\$610,015.85
Program Income Drawdown	\$0.00	\$0.00
Program Income Received	\$0.00	\$0.00
Total Funds Expended	\$104,777.18	\$610,015.85
Brazoria County	\$104,777.18	\$610,015.85
Most Impacted and Distressed Expended	\$0.00	\$0.00
Match Contributed	\$0.00	\$0.00

### **Activity Description:**

Contractor shall purchase and install a lift station approximately six hundred fifty linear feet (650 l.f.) of four inch(4 in.) force main, approximately eight thousand and one hundred five linear feet(8,105 l.f.) of eight inch to ten inch (8 in. - 10 in.) sewer line, manholes, service traps, driveway repair, associated appurtenances, and perform site work associated with construction. The sewer improvements will transport waste water to a permitted treatment facility precluding contamination of the environment during storm events. Grantee shall provide first-time sewer service to twenty-three (23) households in the Surfside Shores area. Environmental clearance shall be performed on the entire Surfside Shores area. Contractor shall install twenty-three (23) sewer yard service lines, septic tank mitigation, and all associated appurtenances. Tx-CDBG funds shall not fund a yard service line on private property to a household that does not qualify as low- to moderate-income. Construction shall take place at Sewer Lift Station on Pompano Street approx. 175 ft. northeast of Swordfish; on Pompano from 175 ft. north of Swordfish to west side of FM 332 for approx. 650 l.f.; on Swordfish from Pompano to end of Swordfish for approx. 2970 l.f.; on Pompano from Dolphin to end of Pompano for approx. 1825 I.f.; on Dolphin from Pompano to Shark Lane for approx. 350 I.f.; on Shark Lane from Dolphin to end of Dolphin for approx. 1720 l.f.; on Bonito from Shark Lane to end of Bonito for approx. 865 l.f.; on FM 332 from Pompano to Cobi Lane for approx. 150 l.f.; on Cobi Lane from FM 332 to end of line for approx. 225 l.f.. Construction for first time sewer service shall be at 303 Bonito Lane, 323 Bonito Lane, 335 Bonito Lane, 722 Cobia Lane, 734 Cobia Lane, 738 Cobia Lane, 114 Pompano Lane, 203 Pompano Lane, 307 Pompano Lane, 310 Pompano Lane, 419 Pompano Lane, 118 Shark Lane, 226 Shark Lane, 231 Shark Lane, 303 Shark Lane, 319 Shark Lane, 324 Shark Lane, 331 Shark Lane, 335 Shark Lane, 339 Shark Lane, 227 Swordfish, 605 Swordfish, and 609 Swordfish, all in Freeport, Texas.

### **Location Description:**



Construction shall take place at Sewer Lift Station on Pompano Street approx. 175 ft. northeast of Swordfish; on Pompano from 175 ft. north of Swordfish to west side of FM 332 for approx. 650 l.f.; on Swordfish from Pompano to end of Swordfish for approx. 2970 l.f.; on Pompano from Dolphin to end of Pompano for approx. 1825 l.f.; on Dolphin from Pompano to Shark Lane for approx. 350 l.f.; on Shark Lane from Dolphin to end of Dolphin for approx. 1720 l.f.; on Bonito from Shark Lane to end of Bonito for approx. 865 l.f.; on FM 332 from Pompano to Cobi Lane for approx. 150 l.f.; on Cobi Lane from FM 332 to end of line for approx. 225 l.f.. Construction for first time sewer service shall be at 303 Bonito Lane, 323 Bonito Lane, 335 Bonito Lane, 722 Cobia Lane, 734 Cobia Lane, 738 Cobia Lane, 114 Pompano Lane, 203 Pompano Lane, 307 Pompano Lane, 310 Pompano Lane, 419 Pompano Lane, 118 Shark Lane, 226 Shark Lane, 231 Shark Lane, 303 Shark Lane, 319 Shark Lane, 324 Shark Lane, 331 Shark Lane, 335 Shark Lane, 339 Shark Lane, 227 Swordfish, 605 Swordfish, and 609 Swordfish, all in Freeport, Texas.

#### **Activity Progress Narrative:**

During the reporting period, the Brazoria County Pompano Beach sewer facilities project was underway.

#### **Accomplishments Performance Measures**

	This Report Period	<b>Cumulative Actual Total / Expected</b>
	Total	Total
# of public facilities	0	0/24
# of Linear feet of Public	0	0/8105

### **Beneficiaries Performance Measures**

	Beneficiaries - Area Benefit Census Method			
	Low	Mod	Total	Low/Mod
# of Persons	0	42	53	79.25
LMI%:				

### **Activity Locations**

No Activity Locations found.

# **Other Funding Sources Budgeted - Detail**

#### **No Other Match Funding Sources Found**

#### **Other Funding Sources**

No Other Funding Sources Found Total Other Funding Sources



### DRS220015-31-DETCOG-GLO#12-503-000-6716

Activitiy Category:	Activity Status:
Planning	Under Way
Project Number:	Project Title:
0003	NON-HOUSING
Projected Start Date:	Projected End Date:
07/11/2012	12/31/2018
Benefit Type: Area Benefit (Census)	Completed Activity Actual End Date:
National Objective:	Responsible Organization:
Low/Mod	Broaddus
Program Income Account:	

Program Income Account: Getunder1000limit\_7.10.2012

Overall	Apr 1 thru Jun 30, 2018	To Date
Total Projected Budget from All Sources	N/A	\$16,745.16
Total Budget	\$0.00	\$16,745.16
Total Obligated	\$0.00	\$16,745.16
Total Funds Drawdown	\$0.00	\$15,995.16
Program Funds Drawdown	\$0.00	\$15,995.16
Program Income Drawdown	\$0.00	\$0.00
Program Income Received	\$0.00	\$0.00
Total Funds Expended	\$229.88	\$15,995.16
Broaddus	\$229.88	\$14,120.16
Most Impacted and Distressed Expended	\$0.00	\$0.00
Match Contributed	\$0.00	\$0.00

### **Activity Description:**

Contractor shall conduct Fair Housing Planning activities and develop a Fair Housing Plan (if applicable) and/or perform other activities associated with Affirmatively Further Fair Housing (AFFH) issues. The following is a partial list of possible activities to address AFFH issues: conduct an Analysis of Impediments to Fair Housing study and develop strategies to address impediments; hold meetings or other public forums, including community outreach; review local codes, zoning ordinances, master planning documents, etc. and take steps to enable such policies to Affirmatively Further Fair Housing; publicize the State's procedures regarding Fair Housing discrimination and develop and implement local procedures to assist individuals in filing complaints; provide training; and perform any other activities as needed to comply with local Fair Housing goals and requirements.

### **Location Description:**

Broaddus (AFFH Planning)

### **Activity Progress Narrative:**

Salary Allocations



### **Accomplishments Performance Measures**

	This Report Period	Cumulative Actual Total / Expected
	Total	Total
# of Plans or Planning Products	0	2/1

### **Beneficiaries Performance Measures**

	Beneficiaries - Area Benefit Census Method			
	Low	Mod	Total	Low/Mod
# of Persons	0	99	172	57.56

LMI%:

### **Activity Locations**

No Activity Locations found.

# **Other Funding Sources Budgeted - Detail**

# No Other Match Funding Sources Found

**Other Funding Sources** 

No Other Funding Sources Found Total Other Funding Sources





### DRS220015-4-DETCOG-GLO#12-503-000-6716

Activitiy Category:	Activity Status:
Construction/reconstruction of streets	Under Way
Project Number:	Project Title:
0003	NON-HOUSING
Projected Start Date:	Projected End Date:
07/11/2012	12/31/2018
Benefit Type: Area Benefit (Census)	Completed Activity Actual End Date:
National Objective:	Responsible Organization:
Low/Mod	Broaddus
Program Income Account:	

Getunder1000limit\_7.10.2012

#### Overall

Overall	Apr 1 thru Jun 30, 2018	To Date
Total Projected Budget from All Sources	N/A	\$92,204.22
Total Budget	\$0.00	\$92,204.22
Total Obligated	\$0.00	\$92,204.22
Total Funds Drawdown	\$0.00	\$89,954.22
Program Funds Drawdown	\$0.00	\$89,954.22
Program Income Drawdown	\$0.00	\$0.00
Program Income Received	\$0.00	\$0.00
Total Funds Expended	\$229.89	\$89,954.22
Broaddus	\$229.89	\$75,809.12
Most Impacted and Distressed Expended	\$0.00	\$0.00
Match Contributed	\$0.00	\$0.00

#### **Activity Description:**

Contractor shall reconstruct approximately one thousand one hundred linear feet (1,100 lf) of asphalt roadway to its original width, including scarifying/compacting the roadway, installing a new flexible base layer, install a Hot Mix Asphaltic Concrete (HMAC) surface, apply a prime coat, and perform any additional site work associated with construction. Construction shall take place on Wallace Street from FM 83 to end of street in Broaddus, Texas. Improvements shall address a failure to function and direct damage caused by Hurricane Ike.

#### **Location Description:**

Construction shall take place on the following on Wallace Street from FM 83 to end of street in Broaddus, Texas.

### **Activity Progress Narrative:**

Salary Allocations

# **Accomplishments Performance Measures**

	This Report Period	Cumulative Actual Total / Expected
	Total	Total
# of Linear feet of Public	0	2360/1180



	Beneficiaries - Area Benefit Census Method			
	Low	Mod	Total	Low/Mod
# of Persons	0	99	172	57.56
0				

LMI%:

# **Activity Locations**

No Activity Locations found.

# **Other Funding Sources Budgeted - Detail**

# No Other Match Funding Sources Found

#### **Other Funding Sources**

No Other Funding Sources Found Total Other Funding Sources



### DRS220015-5-DETCOG-GLO#12-503-000-6716

Activitiy Category:	Activity Status:
Construction/reconstruction of streets	Under Way
Project Number:	Project Title:
0003	NON-HOUSING
Projected Start Date:	Projected End Date:
12/01/2015	12/31/2018
Benefit Type: Area Benefit (Census)	Completed Activity Actual End Date:
National Objective:	Responsible Organization:
Low/Mod	Broaddus

Overall	Apr 1 thru Jun 30, 2018	To Date
Total Projected Budget from All Sources	N/A	\$32,815.16
Total Budget	\$0.00	\$32,815.16
Total Obligated	\$0.00	\$32,815.16
Total Funds Drawdown	\$0.00	\$26,077.55
Program Funds Drawdown	\$0.00	\$26,077.55
Program Income Drawdown	\$0.00	\$0.00
Program Income Received	\$0.00	\$0.00
Total Funds Expended	\$15,852.28	\$26,077.55
Broaddus	\$15,852.28	\$26,077.55
Most Impacted and Distressed Expended	\$0.00	\$0.00
Match Contributed	\$0.00	\$0.00

#### **Activity Description:**

Grantee shall construct a berm along the south and east eprimeter of the Wastewater Treatment Plant to prevent flood water from entering facility from nearby system.

Contractor shall construct a berm along the south and east perimeter of the Wastewater Treatment Plant to prevent flood water from entering facility from nearby stream. Location of WTP is the south end of Shippey Street, N31.2994, W94.2757. Berm length to be approximately 730 LF. Improvements will address a failure to function caused by Hurricane.

#### **Location Description:**

Construction shall take place at a location of WTP is the south end of Shippey Street, N31.2994 ,W94.2757 in Broaddus, Texas.

#### **Activity Progress Narrative:**

Salary Allocations

### **Accomplishments Performance Measures**



Cumulative Actual Total / Expected Total



	Beneficiaries - Area Benefit Census Method			
	Low	Mod	Total	Low/Mod
# of Persons	0	99	172	57.56
LMI%:				

### **Activity Locations**

No Activity Locations found.

### **Other Funding Sources Budgeted - Detail**

#### No Other Match Funding Sources Found

#### **Other Funding Sources**

No Other Funding Sources Found Total Other Funding Sources





# DRS220016-5-Drainage Improvement CBCOG-GLO#13-193-000-7332

Activitiy Category:	Activity Status:
Construction/reconstruction of streets	Under Way
Project Number:	Project Title:
0003	NON-HOUSING
Projected Start Date:	Projected End Date:
06/02/2016	12/31/2018
Benefit Type: Area Benefit (Census)	Completed Activity Actual End Date:
National Objective:	Responsible Organization:
Low/Mod	Brooks County

Overall	Apr 1 thru Jun 30, 2018	To Date
Total Projected Budget from All Sources	N/A	\$124,196.19
Total Budget	\$0.00	\$124,196.19
Total Obligated	\$0.00	\$124,196.19
Total Funds Drawdown	\$1,925.00	\$13,469.94
Program Funds Drawdown	\$1,925.00	\$13,469.94
Program Income Drawdown	\$0.00	\$0.00
Program Income Received	\$0.00	\$0.00
Total Funds Expended	\$0.00	\$11,544.94
Most Impacted and Distressed Expended	\$0.00	\$0.00
Match Contributed	\$0.00	\$0.00

#### **Activity Description:**

Grantee shall re-grade existing creek and re-grade, re-align, widen, and lower the flow line of the drainage ditch with related trench safety, traffic control, and perform site work associated with construction

#### **Location Description:**

Proposed improvements will significantly increase the capacity of the existing ditch system at: Palo Blanco Ditch from Hwy 281 northbound frontage road to 950 feet east of Hwy 281 northbound frontage road; US 281 South Drain Ditch from Hwy 281 northbound frontage road to 1250 feet east of Hwy 281 northbound frontage road.

#### **Activity Progress Narrative:**

During the reporting period, the Brooks County 281 South drainage improvements were underway.

### **Accomplishments Performance Measures**

	This Report Period	Cumulative Actual Total / Expected
	Total	Total
# of Linear feet of Public	0	5890/2200



	Beneficiaries - Area Benefit Census Method			
	Low	Mod	Total	Low/Mod
# of Persons	0	669	955	70.05

LMI%:

### **Activity Locations**

No Activity Locations found.

# **Other Funding Sources Budgeted - Detail**

# No Other Match Funding Sources Found

#### **Other Funding Sources**

No Other Funding Sources Found Total Other Funding Sources



# DRS220016-5-Travis Road CBCOG-GLO#13-193-000-7332

Activitiy Category:	Activity Status:
Construction/reconstruction of streets	Under Way
Project Number:	Project Title:
0003	NON-HOUSING
Projected Start Date:	Projected End Date:
06/02/2016	12/31/2018
<b>Benefit Type:</b> Area Benefit (Census)	Completed Activity Actual End Date:
National Objective:	Responsible Organization:
Low/Mod	Brooks County

Overall	Apr 1 thru Jun 30, 2018	To Date
Total Projected Budget from All Sources	N/A	\$26,215.19
Total Budget	\$0.00	\$26,215.19
Total Obligated	\$0.00	\$26,215.19
Total Funds Drawdown	\$280.00	\$8,458.94
Program Funds Drawdown	\$280.00	\$8,458.94
Program Income Drawdown	\$0.00	\$0.00
Program Income Received	\$0.00	\$0.00
Total Funds Expended	\$0.00	\$8,178.94
Most Impacted and Distressed Expended	\$0.00	\$0.00
Match Contributed	\$0.00	\$0.00

#### **Activity Description:**

Grantee shall re-grade existing creek and re-grade, re-align, widen, and lower the flow line of the roadside drainage ditch with related trench safety, traffic control, and removal and replacement of drivewy culverts, and install HDPE drain pipe, safety end treatments and perform site work associated with construction. Grantee shall also construct with headwalls and perform site work associated with construction.

#### **Location Description:**

Proposed improvements will significantly incrase the capacity of the existing ditch system on: East Travis Road (north side) from Hwy 281 southbound frontage road to 420 feet west of Hwy 281 southbound frontage road; East Travis Road (south side) from Hwy 281 southbound frontage road to 420 feet west of Hwy 281 southbound frontage road.

#### **Activity Progress Narrative:**

During the reporting period, the Brooks County Travis Road drainage improvements were underway.

### **Accomplishments Performance Measures**

#### This Report Period

Total

**Cumulative Actual Total / Expected** 

Total



	Beneficiaries - Area Benefit Census Method			
	Low	Mod	Total	Low/Mod
# of Persons	0	1223	1648	74.21
LMI%:				

### **Activity Locations**

No Activity Locations found.

### **Other Funding Sources Budgeted - Detail**

#### No Other Match Funding Sources Found

#### **Other Funding Sources**

No Other Funding Sources Found Total Other Funding Sources





DRS220023-1a-DETCOG-GLO#12-585-000-6883

Activitiy Category:	Activity Status:
Construction/reconstruction of water/sewer lines or systems	Completed
Project Number:	Project Title:
0003	NON-HOUSING
Projected Start Date:	Projected End Date:
08/08/2012	12/31/2018
Benefit Type: Area Benefit (Census)	Completed Activity Actual End Date:
National Objective:	Responsible Organization:
Low/Mod	Center

Overall	Apr 1 thru Jun 30, 2018	To Date
Total Projected Budget from All Sources	N/A	\$71,183.30
Total Budget	\$0.00	\$71,183.30
Total Obligated	\$0.00	\$71,183.30
Total Funds Drawdown	\$0.00	\$71,183.30
Program Funds Drawdown	\$0.00	\$71,183.30
Program Income Drawdown	\$0.00	\$0.00
Program Income Received	\$0.00	\$0.00
Total Funds Expended	\$51.90	\$71,183.30
Center	\$51.90	\$71,183.30
Most Impacted and Distressed Expended	\$0.00	\$0.00
Match Contributed	\$0.00	\$0.00

#### **Activity Description:**

Grantee shall purchase and install one permanently affixed generator and associated appurtenances, pads for generator mounting at site, and perform site work associated with the construction at Lake Pinkston Deep Intake Station on the west side of the lake off of County Road 1510.

#### **Location Description:**

Grantee shall purchase and install one permanently affixed generator and associated appurtenances, pads for generator mounting at site, and perform site work associated with the construction at Lake Pinkston Deep Intake Station on the west side of the lake off of County Road 1510.

#### **Activity Progress Narrative:**

#### **Accomplishments Performance Measures**

	This Report Period	Cumulative Actual Total / Expected
	Total	Total
# of public facilities	0	0/1



	<b>Beneficiaries - Area Benefit Census Method</b>			
	Low	Mod	Total	Low/Mod
# of Persons	0	840	1617	51.95

LMI%:

### **Activity Locations**

No Activity Locations found.

# **Other Funding Sources Budgeted - Detail**

# No Other Match Funding Sources Found

#### **Other Funding Sources**

No Other Funding Sources Found Total Other Funding Sources



### DRS220023-4-DETCOG-GLO#12-585-000-6883

Activitiy Category:	Activity Status:
Construction/reconstruction of streets	Completed
Project Number:	Project Title:
0003	NON-HOUSING
Projected Start Date:	Projected End Date:
08/30/2012	12/31/2018
<b>Benefit Type:</b> Area Benefit (Census)	Completed Activity Actual End Date:
National Objective:	Responsible Organization:
Low/Mod	Center
Program Income Account:	

Getunder1000limit\_7.10.2012

Overall	Apr 1 thru Jun 30, 2018	To Date
Total Projected Budget from All Sources	N/A	\$1,130,608.85
Total Budget	\$0.00	\$1,130,608.85
Total Obligated	\$0.00	\$1,130,608.85
Total Funds Drawdown	\$0.00	\$1,130,608.85
Program Funds Drawdown	\$0.00	\$1,130,608.85
Program Income Drawdown	\$0.00	\$0.00
Program Income Received	\$0.00	\$0.00
Total Funds Expended	\$51.90	\$1,130,608.85
Center	\$51.90	\$1,130,608.85
Most Impacted and Distressed Expended	\$0.00	\$0.00
Match Contributed	\$0.00	\$0.00

### Activity Description:

Contractor shall reconstruct the existing roadway to its original width, including lime stabilize subgrade, concrete pavement surface, miscellaneous drainage grading, and perform site work associated with construction on Martin Luther King Drive. Contractor shall also reconstruct the existing roadway to its original width, including limestone base, Hot Mix Asphalt Concrete (HMAC) pavement surface, miscellaneous drainage grading, and perform site work associated with construction on Holland Street. Proposed improvements will restore and ensure the function of the road for primary access and emergency vehicle use. Construction shall take place on Martin Luther King Drive from Texas 87 (Shelbyville Highway) to Loop 500 and on Holland Street from Greer Street to Garfield Street in Center, Texas. Improvements shall address a failure to function caused by Hurricane Ike.

### **Location Description:**

Construction shall take place on Martin Luther King Drive from Texas 87 (Shelbyville Highway) to Loop 500 and on Holland Street from Greer Street to Garfield Street in Center, Texas.

### Activity Progress Narrative:



### **Accomplishments Performance Measures**

	This Report Period	<b>Cumulative Actual Total / Expected</b>
	Total	Total
# of Linear feet of Public	0	5857/5857

### **Beneficiaries Performance Measures**

	Beneficiaries - Area Benefit Census Method			
	Low Mod Total Low/Mod			Low/Mod
# of Persons	0	840	1617	51.95

LMI%:

### **Activity Locations**

No Activity Locations found.

# **Other Funding Sources Budgeted - Detail**

### No Other Match Funding Sources Found

**Other Funding Sources** 

No Other Funding Sources Found Total Other Funding Sources





DRS220024-1a-

HGAC

### Grantee Activity Number: Activity Title:

#### Activitiy Category:

Construction/reconstruction of water/sewer lines or systems

**Project Number:** 

0003

#### **Projected Start Date:**

05/20/2013

Benefit Type: Area Benefit (Census)

#### National Objective:

Urgent Need

# Activity Status:

Under Way Project Title: NON-HOUSING Projected End Date: 12/31/2018 Completed Activity Actual End Date:

#### Responsible Organization: Chambers County

Overall	Apr 1 thru Jun 30, 2018	To Date
Total Projected Budget from All Sources	N/A	\$320,285.31
Total Budget	\$0.00	\$320,285.31
Total Obligated	\$0.00	\$320,285.31
Total Funds Drawdown	\$0.00	\$320,285.31
Program Funds Drawdown	\$0.00	\$320,285.31
Program Income Drawdown	\$0.00	\$0.00
Program Income Received	\$0.00	\$0.00
Total Funds Expended	\$0.00	\$320,285.31
Most Impacted and Distressed Expended	\$0.00	\$0.00
Match Contributed	\$0.00	\$0.00

### Activity Description:

Contractor shall purchase and install a new Pump Station including a new elevated pump building, pump, piping modifications, pumping equipment, control center, perform electrical work, provide other associated appurtenances, and perform site work associated with construction. Proposed improvements will ensure the County is able to continue to pump and distribute water during future storm events. Construction shall take at the CLCND Pump Station located North of the intersection of Miller Street and Bolivar Avenue in Anahuac, Texas. Improvements shall address a failure to function and direct damage caused by Hurricane Ike.

### **Location Description:**

Construction shall take at the CLCND Pump Station located North of the intersection of Miller Street and Bolivar Avenue in Anahuac, Texas.

#### **Activity Progress Narrative:**

### **Accomplishments Performance Measures**

This Report Period

Total

Cumulative Actual Total / Expected

Total



	Beneficiaries - A	rea Benefit Cer	nsus Method	I
	Low	Mod	Total	Low/Mod
# of Persons	0	3494	7185	48.63
LMI%:				

### **Activity Locations**

No Activity Locations found.

### **Other Funding Sources Budgeted - Detail**

### No Other Match Funding Sources Found

#### **Other Funding Sources**

No Other Funding Sources Found Total Other Funding Sources



DRS220024-5-

# Grantee Activity Number: Activity Title:

HGAC

#### Activitiy Category:

Construction/reconstruction of streets

Project Number:

0003

# Projected Start Date:

05/20/2013

Benefit Type: Area Benefit (Census)

#### National Objective: Low/Mod

Activity Status: Under Way Project Title: NON-HOUSING Projected End Date: 12/31/2018 Completed Activity Actual End Date:

Responsible Organization: Chambers County

Overall	Apr 1 thru Jun 30, 2018	To Date
Total Projected Budget from All Sources	N/A	\$3,039,247.73
Total Budget	\$0.00	\$3,039,247.73
Total Obligated	\$0.00	\$3,039,247.73
Total Funds Drawdown	\$1,040.85	\$2,502,794.09
Program Funds Drawdown	\$1,040.85	\$2,502,794.09
Program Income Drawdown	\$0.00	\$0.00
Program Income Received	\$0.00	\$0.00
Total Funds Expended	\$175,813.65	\$2,502,794.09
Chambers County	\$175,813.65	\$2,502,794.09
Most Impacted and Distressed Expended	\$0.00	\$0.00
Match Contributed	\$0.00	\$0.00

### **Activity Description:**

Contractor shall remove existing structures and reconstruct the salt water barriers with new aluminum structures, repair levee, provide other associated appurtenances, and perform site work associated with construction. Construction items include sheet pile coffer dams, construct by-pass channel, dewatering, and provide barge(s). Proposed improvement will harden the barrier facilities and allow for long term prevention from future storm surge infiltration. Construction shall take place at Canada Gates, Moody Gate, Oyster Bayou Gate and Onion Bayou Gate in Chambers County, Texas. Improvements shall address a failure tofunction caused by Hurricane Ike. (DREF Eligibility: Category C - Individual Mitigation Measure)

### **Location Description:**

Construction shall take place at Canada Gates, Moody Gate, Oyster Bayou Gate and Onion Bayou Gate in Chambers County, Texas.

### **Activity Progress Narrative:**

During the reporting period, the Chambers County drainage facilities project was nearing completion.





### **Accomplishments Performance Measures**

	This Report Period	Cumulative Actual Total / Expected
	Total	Total
# of Linear feet of Public	0	0/800
Activity funds eligible for DREF	0	0/3019077

### **Beneficiaries Performance Measures**

	Beneficiaries	Beneficiaries - Area Benefit Census Method			
	Low	Mod	Total	Low/Mod	
# of Persons	0	3593	6599	54.45	
LMI%:					

### **Activity Locations**

No Activity Locations found.

# **Other Funding Sources Budgeted - Detail**

### No Other Match Funding Sources Found

#### **Other Funding Sources**

No Other Funding Sources Found Total Other Funding Sources



### DRS220039-1a-HGAC-GLO#13-128-000-7190

#### Activitiy Category:

Construction/reconstruction of water/sewer lines or systems

Project Number:

0003

Projected Start Date:

10/22/2012

Benefit Type: Area Benefit (Census)

### National Objective:

Urgent Need

Activity Status: Under Way Project Title: NON-HOUSING Projected End Date: 12/31/2018 Completed Activity Actual End Date:

**Responsible Organization:** Dickinson

Overall	Apr 1 thru Jun 30, 2018	To Date
Total Projected Budget from All Sources	N/A	\$1,217,622.80
Total Budget	\$0.00	\$1,217,622.80
Total Obligated	\$0.00	\$1,217,622.80
Total Funds Drawdown	\$79,256.01	\$420,012.61
Program Funds Drawdown	\$79,256.01	\$420,012.61
Program Income Drawdown	\$0.00	\$0.00
Program Income Received	\$0.00	\$0.00
Total Funds Expended	\$120,649.51	\$420,012.61
Dickinson	\$120,649.51	\$420,012.61
Most Impacted and Distressed Expended	\$0.00	\$0.00
Match Contributed	\$0.00	\$0.00

#### **Activity Description:**

Contractor shall purchase and install two booster pumps, electrical system, provide associated appurtenances, and perform site work associated with the construction. Proposed improvements will replace existing booster pumps and will ensure that the City is able to provide continuous water service to the community during future storm events. Improvements shall address a failure to function caused by Hurricane Ike.

### **Location Description:**

Construction shall take place at the Lobit Water Plant located at 3402 Lobit Street in Dickinson, Texas.

#### **Activity Progress Narrative:**

Salary Allocations

### **Accomplishments Performance Measures**

#### **No Accomplishments Performance Measures**

	Beneficiaries - Area Benefit Census Method			
	Low	Mod	Total	Low/Mod
# of Persons	0	7739	16878	45.85

# **Activity Locations**

LMI%:

No Activity Locations found.

### **Other Funding Sources Budgeted - Detail**

### No Other Match Funding Sources Found

#### **Other Funding Sources**

No Other Funding Sources Found **Total Other Funding Sources** 

Amount





### DRS220039-1b-HGAC-GLO#13-128-000-7190

#### Activitiy Category:

Construction/reconstruction of water/sewer lines or systems

**Project Number:** 

0003

**Projected Start Date:** 

10/22/2012

Benefit Type: Area Benefit (Census)

#### National Objective:

Urgent Need

# Activity Status: Under Way Project Title: NON-HOUSING Projected End Date: 12/31/2018 Completed Activity Actual End Date:

**Responsible Organization:** Dickinson

Overall	Apr 1 thru Jun 30, 2018	To Date
Total Projected Budget from All Sources	N/A	\$4,167,736.26
Total Budget	\$0.00	\$4,167,736.26
Total Obligated	\$0.00	\$4,167,736.26
Total Funds Drawdown	\$0.00	\$4,126,202.12
Program Funds Drawdown	\$0.00	\$4,126,202.12
Program Income Drawdown	\$0.00	\$0.00
Program Income Received	\$0.00	\$0.00
Total Funds Expended	\$77.48	\$4,126,202.12
Dickinson	\$77.48	\$4,126,202.12
Most Impacted and Distressed Expended	\$0.00	\$0.00
Match Contributed	\$0.00	\$0.00

#### **Activity Description:**

Contractor shall purchase and install a sanitary sewer force main, a sanitary sewer gravity line, provide other appurtenances, and perform site work associated with construction. Proposed improvements will ensure proper operation of the wastewater system by reducing I/I, and uninterrupted sewage treatment. Construction shall take on Hughes Lane (Gravity Sewer) from Highway 45 to Lift Station, on Hughes Lane (Force Main) from Lift Station to Highway 45, on Sunset Drive (Force Main) from Highway 45 to Timber Drive and on 27th Street from Timbers Drive to Nichols Avenue in Dickinson, Texas. Improvements shall address a failure to function caused by Hurricane Ike.

#### **Location Description:**

Construction shall take place on Hughes Lane (Gravity Sewer) from Highway 45 to Lift Station, on Hughes Lane (Force Main) from Lift Station to Highway 45, on Sunset Drive (Force Main) from Highway 45 to Timber Drive, on 27th Street from Timbers Drive to Nichols Avenue, and on Nichols Avenue (Force Main) from 27th Street to 1,150 feet south of 27th Street (Manhole) throughout Dickinson, Texas.

### **Activity Progress Narrative:**

Salary Allocations





### **Accomplishments Performance Measures**

	This Report Period	<b>Cumulative Actual Total / Expected</b>
	Total	Total
# of Linear feet of Public	0	15161/15161

### **Beneficiaries Performance Measures**

	Beneficiaries - Area Benefit Census Method			
	Low	Mod	Total	Low/Mod
# of Persons	0	473	1486	31.83

LMI%:

### **Activity Locations**

No Activity Locations found.

# **Other Funding Sources Budgeted - Detail**

# No Other Match Funding Sources Found

**Other Funding Sources** 

No Other Funding Sources Found Total Other Funding Sources



#### Activitiy Category:

Construction/reconstruction of streets

Project Number: 0003

Projected Start Date:

10/22/2012

Benefit Type: Area Benefit (Census)

#### National Objective: Urgent Need

DRS220039-5-HGAC-GLO#13-128-000-7190

> Activity Status: Under Way Project Title: NON-HOUSING Projected End Date: 12/31/2018 Completed Activity Actual End Date:

Responsible Organization: Dickinson

Overall	Apr 1 thru Jun 30, 2018	To Date
Total Projected Budget from All Sources	N/A	\$8,370,055.02
Total Budget	\$0.00	\$8,370,055.02
Total Obligated	\$0.00	\$8,370,055.02
Total Funds Drawdown	\$0.00	\$7,970,170.40
Program Funds Drawdown	\$0.00	\$7,970,170.40
Program Income Drawdown	\$0.00	\$0.00
Program Income Received	\$0.00	\$0.00
Total Funds Expended	\$234,719.31	\$7,970,170.40
Dickinson	\$234,719.31	\$7,970,170.40
Most Impacted and Distressed Expended	\$0.00	\$0.00
Match Contributed	\$0.00	\$0.00

### **Activity Description:**

Contractor shall reconstruct existing streets and make drainage system improvements. Work includes reconstructing existing roadways with stabilized subgrade, installing reinforced concrete pavement; remove existing asphalt, concrete, and other structures; construct new driveways; install curb; replace and relocate utilities as needed; provide other associated appurtenances; and perform site work associated with construction. Drainage improvements include installing new storm pipe/culverts, manholes, inlets, re-grade roadside ditches, remove existing drainage structures as needed, install revetment blocking for erosion control, and provide other related items. Proposed improvements will increase the capacity of the drainage system. Construction shall take place on Manor Lane from FM 517 to end of road, on Palm Drive from Hughes Road to Oleander Drive, on Oleander Drive from Highway 3 to Palm Drive, on 26th Street from Texas Avenue to California Avenue, on 29th Street from Kansas Avenue to California Avenue, on Ecret Street from City Limits to end of road, on Avenue G from 26th Street to 20th Street, on Central Street from Highway 3 to end of street, on Pine Grove from Oak Street to Yupon Street, at Briar Glen Subdivision Drainage from Thistle Drive to Outfall at Gum Bayou, on Pine Manor from FM 517 to end of street, on Live Oak Drive from Old Bayou Drive to Camp Allen Road, on Green Willow Lane from Old Bayou Drive to Camp Allen Road, on Green Willow Lane from Old Bayou Drive to Camp Allen Road, on Green Willow Lane from Old Bayou Drive to Camp Allen Road, and on Blue Water Lane from Old Bayou Drive to Camp Allen Road in Dickinson, Texas. Improvements shall address a failure to function caused by Hurricane Ike. (DREF Eligibility: Category C - Individual Mitigation Measure)

### **Location Description:**

Construction shall take place on Manor Lane from FM 517 to end of road, on Avenue G from 26th Street to 20th Street, on Central Street from Highway 3 to End of Street, on Pine Grove from Oak Street to Yupon Street, on Pine





Manor from Fm 517 to end of street, on Drainage Easement 391 feet east of FM 517 from Pine Manor Lane to outfall, on Oleander Drive from Highway 3 to Palm Drive, on Ecret Street from city limits to end of road, on 26th Street from Texas Avenue to California Avenue, on 29th Street from Kansas Avenue to California Avenue, at Briar Glen Subdivision Drainage from Thistle Drive to Outfall at Gum Bayou, on Live Oak Drive from Old Bayou Drive to 400 feet east of Old Bayou Drive, on Meadowlark Street from Old Bayou Drive, on Green Willow Lane from Old Bayou Drive, on Old Castle Lane from Old Bayou Drive to 450 feet east of Old Bayou Drive, on Old Bayou Drive, on Old Bayou Drive, on Old Bayou Drive from Live Oak Drive, and on Meadow Lane from 70 feet south of Meadow Court to 80 feet north of Meadow Court in Dickinson, Texas.

#### **Activity Progress Narrative:**

Salary Allocations

#### **Accomplishments Performance Measures**

	This Report Period	<b>Cumulative Actual Total / Expected</b>
	Total	Total
# of Linear feet of Public	0	0/18347
Activity funds eligible for DREF	0	0/7671503

**Beneficiaries Performance Measures** 

	Beneficiaries	<b>Beneficiaries - Area Benefit Census Method</b>			
	Low	Mod	Total	Low/Mod	
# of Persons	0	7739	16878	45.85	
LMI%:					

### **Activity Locations**

No Activity Locations found.

### **Other Funding Sources Budgeted - Detail**

#### **No Other Match Funding Sources Found**

**Other Funding Sources** 

No Other Funding Sources Found Total Other Funding Sources





Activitiy Category:	Activity Status:
Construction/reconstruction of water/sewer lines or systems	Under Way
Project Number:	Project Title:
0003	NON-HOUSING
Projected Start Date:	Projected End Date:
10/25/2012	12/31/2018
Benefit Type: Area Benefit (Survey)	Completed Activity Actual End Date:
National Objective:	Responsible Organization:
Low/Mod	Easton

Program Income Account: Getunder1000limit\_7.10.2012

Overall Total Projected Budget from All Sources	<b>Apr 1 thru Jun 30, 2018</b> N/A	<b>To Date</b> \$124,362.63
Total Budget	\$0.00	\$124,362.63
Total Obligated	\$0.00	\$124,362.63
Total Funds Drawdown	\$0.00	\$117,362.63
Program Funds Drawdown	\$0.00	\$117,362.63
Program Income Drawdown	\$0.00	\$0.00
Program Income Received	\$0.00	\$0.00
Total Funds Expended	\$18.77	\$117,362.63
Easton	\$18.77	\$117,362.63
Most Impacted and Distressed Expended	\$0.00	\$0.00
Match Contributed	\$0.00	\$0.00

#### **Activity Description:**

Contractor shall construct a Wastewater Treatment Plant (WWTP), a new lift station both with backup generators and connect 40-homes to the new sewer system. Contractor shall purchase and install one (1) fifteen to twenty-five kilowatt (15 - 25 kW) permanently-affixed generator with transfer switch, pad, and associated appurtenances and perform site work associated with construction. Installation of the backup generator will ensure continuous operation of the lift station and uninterrupted sewage treatment. Construction shall take place on Church Street from South Main Street to Kennedy Avenue on Church Street from end of street to Godfrey Lane, on Allen Street from Timberlake Drive to Church Street, on Short Street from Kennedy Avenue to Allen Street, on North Main Street from Kennedy Avenue to West Drive, on Francis Drive from Kennedy Avenue to West Drive, on Timberlake Drive from Godfrey Lane to West Drive, on Godfrey Lane from Starling Street to Church Street, on Nerth Main Street to Timber Lake Drive on South Main Street from Church Street to 2,050 feet South, on CR 2211 from South Main Street to end of street, on Old Tatum Road from Church Street to 625 feet East, on Old Tatum Road to Lift Station from 625 feet East of Church Street to Lift Station, at Lift Station located 1,500 feet East/Northeast of the intersection of Godfrey Lane and Church Street, at WWTP located 1,500 feet East/Northeast of the intersection of Godfrey Lane and Church Street in Easton, Texas. Improvements shall address a failure to function caused by Hurricane Ike.

### **Location Description:**

Construction shall take place on Church Street from South Main Street to Kennedy Avenue on Church Street from end of street to Godfrey Lane, on Allen Street from Timberlake Drive to Church Street, on Short Street from Kennedy Avenue to Allen Street, on North Main Street from Kennedy Avenue to West Drive, on Francis Drive from Kennedy



Avenue to West Drive, on Timberlake Drive from Godfrey Lane to West Drive, on Godfrey Lane from Starling Street to Church Street, on Kennedy Avenue from Starling Street to Timber Lake Drive on South Main Street from Church Street to 2,050 feet South, on CR 2211 from South Main Street to end of street, on Old Tatum Road from Church Street to 625 feet East, on Old Tatum Road to Lift Station from 625 feet East of Church Street to Lift Station, at Lift Station located 1,500 feet East/Northeast of the intersection of Godfrey Lane and Church Street, at WWTP located 1,500 feet East/Northeast of the intersection of Godfrey Lane and Church Street, at WWTP, from Lift Station to WWTP, and on Watkins Circle from South Main Street to end of street in Easton, Texas.

#### **Activity Progress Narrative:**

Salary Allocations

#### **Accomplishments Performance Measures**

	This Report Period	<b>Cumulative Actual Total / Expected</b>
	Total	Total
# of public facilities	0	0/2
# of Linear feet of Public	0	0/14850

**Beneficiaries Performance Measures** 

	Beneficiaries - Area Benefit Survey Method			
	Low	Mod	Total	Low/Mod
# of Persons	0	81	87	93.10

#### **Activity Locations**

No Activity Locations found.

### **Other Funding Sources Budgeted - Detail**

#### No Other Match Funding Sources Found

**Other Funding Sources** 

No Other Funding Sources Found Total Other Funding Sources



# DRS220041-4-Church Street ETCOG-GLO#13-118-000-7160

Activitiy Category:	Activity Status:
Construction/reconstruction of streets	Under Way
Project Number:	Project Title:
0003	NON-HOUSING
Projected Start Date:	Projected End Date:
09/23/2015	12/31/2018
Benefit Type: Area Benefit (Census)	Completed Activity Actual End Date:
National Objective:	Responsible Organization:
Low/Mod	Easton

Overall	Apr 1 thru Jun 30, 2018	To Date
Total Projected Budget from All Sources	N/A	\$323,611.60
Total Budget	\$0.00	\$323,611.60
Total Obligated	\$0.00	\$323,611.60
Total Funds Drawdown	\$22,808.68	\$214,823.75
Program Funds Drawdown	\$22,808.68	\$214,823.75
Program Income Drawdown	\$0.00	\$0.00
Program Income Received	\$0.00	\$0.00
Total Funds Expended	\$175,440.93	\$214,823.75
Easton	\$175,440.93	\$214,823.75
Most Impacted and Distressed Expended	\$0.00	\$0.00
Match Contributed	\$0.00	\$0.00

#### **Activity Description:**

Grantee shall perform full reconstruction of existing roadway and finish roadway with asphalt pavement. Grantee shall also regrade side slopes and ditches, replace culverts, and perform site work associated with construction. Proposed improvement will restore the capacity of the street side ditches, and will restore and ensure the function of the roadway for primary access and emergency vehicle use.

#### **Location Description:**

Grantee shall perform full reconstruction of existing roadway and finish roadway with asphalt pavement on Church Street from kennedy Avenue to Main Street.

#### **Activity Progress Narrative:**

Salary Allocations

### **Accomplishments Performance Measures**

	This Report Period	<b>Cumulative Actual Total / Expected</b>
	Total	Total
# of Linear feet of Public	0	0/1580



	Beneficiaries - Area Benefit Census Method			
	Low	Mod	Total	Low/Mod
# of Persons	0	15	17	88.24

LMI%:

# **Activity Locations**

No Activity Locations found.

# **Other Funding Sources Budgeted - Detail**

# No Other Match Funding Sources Found

#### **Other Funding Sources**

No Other Funding Sources Found Total Other Funding Sources



# DRS220041-4-Francis Street ETCOG-GLO#13-118-000-7160

Activitiy Category:	Activity Status:
Construction/reconstruction of streets	Under Way
Project Number:	Project Title:
0003	NON-HOUSING
Projected Start Date:	Projected End Date:
09/23/2015	12/31/2018
Benefit Type: Area Benefit (Census)	Completed Activity Actual End Date:
National Objective:	Responsible Organization:
Low/Mod	Easton

Overall	Apr 1 thru Jun 30, 2018	To Date
Total Projected Budget from All Sources	N/A	\$184,947.58
Total Budget	\$0.00	\$184,947.58
Total Obligated	\$0.00	\$184,947.58
Total Funds Drawdown	\$13,410.44	\$127,638.43
Program Funds Drawdown	\$13,410.44	\$127,638.43
Program Income Drawdown	\$0.00	\$0.00
Program Income Received	\$0.00	\$0.00
Total Funds Expended	\$103,337.13	\$127,638.43
Easton	\$103,337.13	\$127,638.43
Most Impacted and Distressed Expended	\$0.00	\$0.00
Match Contributed	\$0.00	\$0.00

#### **Activity Description:**

Grantee shall perform full reconstruction of existing roadway and finish roadway with asphalt pavement. Grantee shall also regrade side slopes and ditches, replace culverts, and perform site work associated with construction. Proposed improvement will restore the capacity of the street side ditches, and will restore and ensure the function of the roadway for primary access and emergency vehicle use.

#### **Location Description:**

Grantee shall perform full reconstruction of existing roadway and finish roadway with asphalt pavement on Francis Street from Kennedy Avenue to West Street.

#### **Activity Progress Narrative:**

Salary Allocations

### **Accomplishments Performance Measures**

	This Report Period	<b>Cumulative Actual Total / Expected</b>
	Total	Total
# of Linear feet of Public	0	0/1055



	Beneficiaries - Area Benefit Census Method			
	Low	Mod	Total	Low/Mod
# of Persons	0	6	6	100.00

LMI%:

# **Activity Locations**

No Activity Locations found.

# **Other Funding Sources Budgeted - Detail**

# No Other Match Funding Sources Found

#### **Other Funding Sources**

No Other Funding Sources Found Total Other Funding Sources



## DRS220041-4-Godfrey Lane ETCOG-GLO#13-118-000-7160

Activitiy Category:	Activity Status:
Construction/reconstruction of streets	Under Way
Project Number:	Project Title:
0003	NON-HOUSING
Projected Start Date:	Projected End Date:
09/23/2015	12/31/2018
Benefit Type: Area Benefit (Census)	Completed Activity Actual End Date:
National Objective:	Responsible Organization:
Low/Mod	Easton

Overall	Apr 1 thru Jun 30, 2018	To Date
Total Projected Budget from All Sources	N/A	\$350,667.62
Total Budget	\$0.00	\$350,667.62
Total Obligated	\$0.00	\$350,667.62
Total Funds Drawdown	\$21,578.84	\$188,110.97
Program Funds Drawdown	\$21,578.84	\$188,110.97
Program Income Drawdown	\$0.00	\$0.00
Program Income Received	\$0.00	\$0.00
Total Funds Expended	\$146,527.88	\$188,110.97
Easton	\$146,527.88	\$188,110.97
Most Impacted and Distressed Expended	\$0.00	\$0.00
Match Contributed	\$0.00	\$0.00

#### **Activity Description:**

Grantee shall perform full reconstruction of existing roadway and finish roadway with asphalt pavement. Grantee shall also regrade side slopes and ditches, replace culverts, and perform site work associated with construction. Proposed improvement will restore the capacity of the street side ditches, and will restore and ensure the function of the roadway for primary access and emergency vehicle use.

#### **Location Description:**

Grantee shall perform full reconstruction of existing roadway and finish roadway with asphalt pavement on Godfrey Lane from Kennedy Avenue to Church Street

#### **Activity Progress Narrative:**

Salary Allocations

### **Accomplishments Performance Measures**

	This Report Period	Cumulative Actual Total / Expected
	Total	Total
# of Linear feet of Public	0	0/1550



### **Beneficiaries Performance Measures**

	Beneficiaries - Area Benefit Census Method			
	Low	Mod	Total	Low/Mod
# of Persons	0	4	4	100.00
LMI%:				

## **Activity Locations**

No Activity Locations found.

## **Other Funding Sources Budgeted - Detail**

## No Other Match Funding Sources Found

#### **Other Funding Sources**

No Other Funding Sources Found Total Other Funding Sources



## DRS220041-4-Main Street ETCOG-GLO#13-118-000-7160

Activitiy Category:	Activity Status:
Construction/reconstruction of streets	Under Way
Project Number:	Project Title:
0003	NON-HOUSING
Projected Start Date:	Projected End Date:
09/23/2015	12/31/2018
Benefit Type: Area Benefit (Census)	Completed Activity Actual End Date:
National Objective:	Responsible Organization:
Low/Mod	Easton

Overall	Apr 1 thru Jun 30, 2018	To Date
Total Projected Budget from All Sources	N/A	\$55,027.06
Total Budget	\$0.00	\$55,027.06
Total Obligated	\$0.00	\$55,027.06
Total Funds Drawdown	\$4,850.08	\$47,245.81
Program Funds Drawdown	\$4,850.08	\$47,245.81
Program Income Drawdown	\$0.00	\$0.00
Program Income Received	\$0.00	\$0.00
Total Funds Expended	\$39,608.93	\$47,245.81
Easton	\$39,608.93	\$47,245.81
Most Impacted and Distressed Expended	\$0.00	\$0.00
Match Contributed	\$0.00	\$0.00

#### **Activity Description:**

Grantee shall perform full reconstruction of existing roadway and finish roadway with asphalt pavement. Grantee shall also regrade side slopes and ditches, replace culverts, and perform site work associated with construction. Proposed improvement will restore the capacity of the street side ditches, and will restore and ensure the function of the roadway for primary access and emergency vehicle use.

#### **Location Description:**

Grantee shall perform full reconstruction of existing roadway and finish roadway with asphalt pavement on Main Street to approximately 500 LF south of Watkins Circle.

### **Activity Progress Narrative:**

Salary Allocations

## **Accomplishments Performance Measures**

	This Report Period	Cumulative Actual Total / Expected
	Total	Total
# of Linear feet of Public	0	0/500



## **Beneficiaries Performance Measures**

	Beneficiaries - Area Benefit Census Method			
	Low	Mod	Total	Low/Mod
# of Persons	0	26	30	86.67

LMI%:

## **Activity Locations**

No Activity Locations found.

## **Other Funding Sources Budgeted - Detail**

## No Other Match Funding Sources Found

#### **Other Funding Sources**

No Other Funding Sources Found Total Other Funding Sources



### DRS220048-4-HGAC-GLO#12-633-000-7039

Activitiy Category:	Activity Status:
Construction/reconstruction of streets	Completed
Project Number:	Project Title:
0003	NON-HOUSING
Projected Start Date:	Projected End Date:
10/01/2012	12/31/2018
<b>Benefit Type:</b> Area Benefit (Census)	Completed Activity Actual End Date:
National Objective:	Responsible Organization:
Urgent Need	Friendswood
Program Income Account:	

Program income Account: Getunder1000limit\_7.10.2012

Overall	Apr 1 thru Jun 30, 2018	To Date
Total Projected Budget from All Sources	N/A	\$4,554,940.72
Total Budget	\$0.00	\$4,554,940.72
Total Obligated	\$0.00	\$4,554,940.72
Total Funds Drawdown	\$0.00	\$4,554,940.72
Program Funds Drawdown	\$0.00	\$4,554,940.72
Program Income Drawdown	\$0.00	\$0.00
Program Income Received	\$0.00	\$0.00
Total Funds Expended	\$204.73	\$4,554,940.72
Friendswood	\$204.73	\$4,554,940.72
Most Impacted and Distressed Expended	\$0.00	\$0.00
Match Contributed	\$0.00	\$0.00

#### **Activity Description:**

Contractor shall add two (2) additional lanes to the existing roads, widen the existing Clear Creek Span Bridge to accommodate the additional lanes, replace the open ditch with a storm sewer system, and raise the roadway profile. Work includes full roadway reconstruction, roadway widening, curb and gutter, sidewalks (other pedestrian elements), installation of a storm sewer system, bridge modifications (widening), utility adjustments (including water line relocation), signing and pavement markings, and perform site work associated with construction on approximately five thousand five hundred linear feet (5,500 lf) of roadway. Bridge modifications also include pedestrian walkway, traffic rail, safety end treatments, and other associated appurtenances. Proposed improvements will harden, restore, and ensure the function of the road for primary access and emergency vehicle use, and provide additional vehicle capacity for residents evacuating the city. Construction shall take place on Friendswood Link Road from Friendswood Road to Blackhawk Boulevard in Friendswood, Texas. Improvements shall address a failure to function caused by Hurricane Ike.

### **Location Description:**

Construction shall take place on Friendswood Link Road from Friendswood Road to Blackhawk Boulevard in Friendswood, Texas

### **Activity Progress Narrative:**



## **Accomplishments Performance Measures**

	This Report Period	Cumulative Actual Total / Expected
	Total	Total
# of Linear feet of Public	0	5660/5500

### **Beneficiaries Performance Measures**

	Beneficiaries - Area Benefit Census Method			
	Low	Mod Tot	al Low/Mod	
# of Persons	0	5097 2849	17.89	
LMI%:				

### **Activity Locations**

No Activity Locations found.

## **Other Funding Sources Budgeted - Detail**

## No Other Match Funding Sources Found

#### **Other Funding Sources**

No Other Funding Sources Found Total Other Funding Sources





DRS220051-10 HGAC-GLO#15-081-000-8748

Activitiy Category:
Acquisition, construction, reconstruction of public facilities
Project Number:
0003
Projected Start Date:
11/23/2015
Benefit Type: Area Benefit (Census)
National Objective:

Low/Mod

Activity Status: Under Way Project Title: NON-HOUSING Projected End Date: 12/31/2018 Completed Activity Actual End Date:

Responsible Organization: Galveston

Overall	Apr 1 thru Jun 30, 2018	To Date
Total Projected Budget from All Sources	N/A	\$11,409,636.69
Total Budget	\$0.00	\$11,409,636.69
Total Obligated	\$0.00	\$11,409,636.69
Total Funds Drawdown	\$274,503.25	\$1,611,065.94
Program Funds Drawdown	\$274,503.25	\$1,611,065.94
Program Income Drawdown	\$0.00	\$0.00
Program Income Received	\$0.00	\$0.00
Total Funds Expended	\$693,548.97	\$1,611,065.94
Galveston	\$693,548.97	\$1,611,065.94
Most Impacted and Distressed Expended	\$0.00	\$0.00
Match Contributed	\$0.00	\$0.00

#### **Activity Description:**

Contractor shall construct a new Fire Station No.1 including site work, on-site and off-site reserved parking, a 200 to 500 kW diesel generator, elevator, materials testing, and will relocate generator transfer switch from Fire Station No.1 Demolition/Clearance and all necessary appurtenances. Construction of the new facility shall take place on the eastern half of the block bounded by Sealy Avenue, 26th Street, Ball Street, and 27th Street. Construction of the reserved off-site parking shall take place on the western half of the block bounded by Sealy Avenue, 26th Street, Ball Street, 25th Street, Ball Street, and 26th Street in Galveston, Texas. Improvements shall address the failure to function due to Hurricane Ike.

#### **Location Description:**

Construction of the new facility shall take place on the eastern half of the block bounded by Sealy Avenue, 26th Street, Ball Street, and 27th Street with the construction of the reserved off-site parking shall take place on the western half of the block bounded by Sealy Avenue, 25th Street, Ball Street, and 26th Street in Galveston, Texas.

#### **Activity Progress Narrative:**

Salary Allocations





### **Accomplishments Performance Measures**

	This Report Period	Cumulative Actual Total / Expected
	Total	Total
# of public facilities	0	0/1

### **Beneficiaries Performance Measures**

	Beneficiaries - Area Benefit Census Method			
Low Mod Total Lo			Low/Mod	
# of Persons	0	26550	47630	55.74

LMI%:

### **Activity Locations**

No Activity Locations found.

## **Other Funding Sources Budgeted - Detail**

## No Other Match Funding Sources Found

**Other Funding Sources** 

No Other Funding Sources Found Total Other Funding Sources



### DRS220051-12-HGAC-GLO#15-081-000-8748

Activitiy Category:	Activity Status:
Construction/reconstruction of streets	Under Way
Project Number:	Project Title:
0003	NON-HOUSING
Projected Start Date:	Projected End Date:
11/23/2015	12/31/2018
Benefit Type: Area Benefit (Census)	Completed Activity Actual End Date:
National Objective:	Responsible Organization:
Low/Mod	Galveston

Overall	Apr 1 thru Jun 30, 2018	To Date
Total Projected Budget from All Sources	N/A	\$741,447.67
Total Budget	\$0.00	\$741,447.67
Total Obligated	\$0.00	\$741,447.67
Total Funds Drawdown	\$6,167.09	\$381,858.67
Program Funds Drawdown	\$6,167.09	\$381,858.67
Program Income Drawdown	\$0.00	\$0.00
Program Income Received	\$0.00	\$0.00
Total Funds Expended	\$287,749.63	\$381,858.67
Galveston	\$287,749.63	\$381,858.67
Most Impacted and Distressed Expended	\$0.00	\$0.00
Match Contributed	\$0.00	\$0.00

#### **Activity Description:**

Contractor shall construct sidewalks, ramps, curbs, and crosswalks, install street lights, transit shelters, fencing, benches, signage, street trees and landscaping, and related appurtenances in the neighborhood surrounding the Galveston Housing Authority's new Cedars at Carver Park mixed-income multifamily community. Construction activities shall take place on the southwestern quarter of the block bounded by Church Street, 28th Street, Post Office Street, and 27th Street and on both 30th Street and 31st Street from Church Street to Ball Street for approximately 260 linear feet each, on 29th Street from Church Street for approximately 650 linear feet, on 28th Street from Post Office Street to Church Street for approximately 130 linear feet, on Sealy Avenue from 29th Street to 28th Street (street lights and crosswalks only), on Ball Street from 31st Street to 27th Street for approximately 1100 linear feet, on Winnie Street from 29th Street to 27th Street (street lights and crosswalks only), and on Church Street from 31st Street for approximately 1200 linear feet, Improvements shall address the failure to function due to Hurricane Ike.

#### **Location Description:**

Construction activities shall take place on the southwestern quarter of the block bounded by Church Street, 28th Street, Post Office Street, and 27th Street and on both 30th Street and 31st Street from Church Street to Ball Street for approximately 260 linear feet each, on 29th Street from Church Street to Sealy Avenue for approximately 650 linear feet, on 28th Street from Post Office Street to Church Street for approximately 130 linear feet, on Sealy Avenue from 29th Street to 28th Street (street lights and crosswalks only), on Ball Street from 31st Street to 27th Street for approximately 1100 linear feet, on Winnie Street for approximately 1200 linear feet, in Galveston, Texas.



#### Activity Progress Narrative:

Salary Allocations

### **Accomplishments Performance Measures**

	This Report Period	Cumulative Actual Total / Expected		
	Total	Total		
# of Linear feet of Public	0	0/3600		

#### **Beneficiaries Performance Measures**

	Beneficiaries - Area Benefit Census Method			
	Low	Mod	Total	Low/Mod
# of Persons	0	1470	2290	64.19
LMI%:				

## **Activity Locations**

No Activity Locations found.

## **Other Funding Sources Budgeted - Detail**

### No Other Match Funding Sources Found

#### **Other Funding Sources**

No Other Funding Sources Found Total Other Funding Sources





### DRS220051-14-HGAC-GLO#15-081-000-8748

#### Activitiy Category:

Acquisition, construction, reconstruction of public facilities

Project Number:

0003

Projected Start Date: 03/13/2015

- - - -

Benefit Type: Area Benefit (Census)

# National Objective:

Low/Mod

Activity Status: Under Way Project Title: NON-HOUSING Projected End Date: 12/31/2018 Completed Activity Actual End Date:

**Responsible Organization:** Galveston

Overall	Apr 1 thru Jun 30, 2018	To Date
Total Projected Budget from All Sources	N/A	\$13,039,915.06
Total Budget	\$0.00	\$13,039,915.06
Total Obligated	\$1,705,867.43	\$13,039,915.06
Total Funds Drawdown	\$412,509.46	\$1,669,007.46
Program Funds Drawdown	\$412,509.46	\$1,669,007.46
Program Income Drawdown	\$0.00	\$0.00
Program Income Received	\$0.00	\$0.00
Total Funds Expended	\$884,923.36	\$1,669,007.46
Galveston	\$884,923.36	\$1,669,007.46
Most Impacted and Distressed Expended	\$0.00	\$0.00
Match Contributed	\$0.00	\$0.00

#### **Activity Description:**

Contractor shall construct upon an existing property a new facility to house the public works department including equipment storage and related city functions to replace existing flood prone facilities that were damaged or failed to function during Hurricane Ike. Improvements will include demolition and clearance of existing structures and construction of a new facility and warehouse with paved access and parking areas, landscaping, fencing, lighting, a 100-500 kW diesel generator with fuel tank, and other ancillary improvements necessary for the proper functioning of the facility. Construction shall take place in the area bounded by Market St. on the north; the southern boundary of the Post Office St. right-of-way on the south including abandoned right-of-way between 30th and 31st Streets; the midpoint of the closed 31st Street right-of-way between Market Street and Post Office Street on the west; and the alleyway between Market Street and Post Office Street on the east. Improvements will address a failure to function caused by Hurricane.

### **Location Description:**

Construction shall take place in the area bounded by Market St. on the north; the southern boundary of the Post Office St. rightof-way on the south including abandoned right-of-way between 30th and 31st Streets; the midpoint of the closed 31st Street right-of-way between Market Street and Post Office Street on the west; and the alleyway between Market Street and Post Office Street on the east.

371

### **Activity Progress Narrative:**

Salary Allocations



## **Accomplishments Performance Measures**

	This Report Period	Cumulative Actual Total / Expected
	Total	Total
# of public facilities	0	0/1

### **Beneficiaries Performance Measures**

	Beneficiari	Beneficiaries - Area Benefit Census Method			
	Low	Mod	Total	Low/Mod	
# of Persons	0	32644	54807	59.56	
LMI%:					

## **Activity Locations**

No Activity Locations found.

## **Other Funding Sources Budgeted - Detail**

## No Other Match Funding Sources Found

#### **Other Funding Sources**

No Other Funding Sources Found Total Other Funding Sources





## DRS220051-14-Station HGAC-GLO#15-081-000-8748

## Activitiy Category: Acquisition, construction,reconstruction of public facilities Project Number: 0003 Projected Start Date: 11/23/2015 Benefit Type: Area Benefit (Census)

# National Objective:

Low/Mod

Activity Status: Under Way Project Title: NON-HOUSING Projected End Date: 12/31/2018 Completed Activity Actual End Date:

**Responsible Organization:** Galveston

Overall	Apr 1 thru Jun 30, 2018	To Date
Total Projected Budget from All Sources	N/A	\$3,156,822.64
Total Budget	\$0.00	\$3,156,822.64
Total Obligated	\$17,808.00	\$3,156,822.64
Total Funds Drawdown	\$131,131.62	\$412,809.46
Program Funds Drawdown	\$131,131.62	\$412,809.46
Program Income Drawdown	\$0.00	\$0.00
Program Income Received	\$0.00	\$0.00
Total Funds Expended	\$131,417.89	\$412,809.46
Galveston	\$131,417.89	\$412,809.46
Most Impacted and Distressed Expended	\$0.00	\$0.00
Match Contributed	\$0.00	\$0.00

### **Activity Description:**

Contractor shall renovate the Galveston Water and Electric Light Station for public use to benefit the neighborhood surrounding the Galveston Housing Authority's new Cedars at Carver Park mixed-income multifamily community. Renovation and demolition activities shall take place in the southernmost quarter of the block bounded by Ball Street, 30th Street, Church Street, and 31st Street in Galveston, Texas. Improvements shall address the failure to function caused by Hurricane Ike.

### **Location Description:**

Renovation and demolition activities shall take place in the southernmost quarter of the block bounded by Ball Street, 30th Street, Church Street, and 31st Street in Galveston, Texas.

#### **Activity Progress Narrative:**

Salary Allocations

### **Accomplishments Performance Measures**

	This Report Period	Cumulative Actual Total / Expected
	Total	Total
# of public facilities	0	0/1



## **Beneficiaries Performance Measures**

	Beneficiaries - Area Benefit Census Method			
	Low	Mod	Total	Low/Mod
# of Persons	0	1470	2290	64.19

LMI%:

## **Activity Locations**

No Activity Locations found.

## **Other Funding Sources Budgeted - Detail**

## No Other Match Funding Sources Found

#### **Other Funding Sources**

No Other Funding Sources Found Total Other Funding Sources



### DRS220051-1a-HGAC-GLO#15-081-000-8748

#### Activitiy Category:

Construction/reconstruction of water/sewer lines or systems

**Project Number:** 

0003

Projected Start Date:

10/06/2014

Benefit Type: Area Benefit (Survey)

### National Objective:

Low/Mod

## Activity Status: Under Way Project Title: NON-HOUSING Projected End Date: 12/31/2018 Completed Activity Actual End Date:

**Responsible Organization:** Galveston

Overall	Apr 1 thru Jun 30, 2018	To Date
Total Projected Budget from All Sources	N/A	\$14,617,142.57
Total Budget	\$0.00	\$14,617,142.57
Total Obligated	\$0.00	\$14,617,142.57
Total Funds Drawdown	\$823,073.19	\$10,771,306.45
Program Funds Drawdown	\$823,073.19	\$10,771,306.45
Program Income Drawdown	\$0.00	\$0.00
Program Income Received	\$0.00	\$0.00
Total Funds Expended	\$1,384,670.72	\$10,771,306.45
Galveston	\$1,384,670.72	\$10,771,306.45
Most Impacted and Distressed Expended	\$0.00	\$0.00
Match Contributed	\$0.00	\$0.00

#### **Activity Description:**

Contractor shall purchase and install a new pump station including a new pump building, pump, piping modifications, pumping equipment, control center, a generator ranging in size from one thousand three hundred to one thousand seven hundred kilowatts (1,300 kW - 1,700 kW), an automatic transfer switch, and provide other associated appurtenances. Contractor will also ensure the performance of electrical and site work associated with construction. Proposed improvements will ensure the City is able to continue to pump and distribute water during future storm events. Construction shall take place at the 59th Street Pump Station located at 59th Street, just south of Harborside Drive. Improvements shall address a failure to function caused by Hurricane Ike.

Contractor shall demolish, remove and dispose of previous pump station. Contractor shall purchase and install a new pump station including a new pump building, pump, piping modifications, pumping equipment, control center, a generator (1.5 megawatt), an automatic transfer switch, water line, and provide other associated appurtenances. Contractor will also ensure the performance of electrical and site work associated with construction. Proposed improvements will ensure the City is able to continue to pump and distribute water during future storm events. Construction shall take place at the 59th Street Pump Station located at 59th Street, just south of Harborside Drive. Improvements shall address a failure to function caused by Hurricane Ike.

### **Location Description:**

Construction shall take place at the 59th Street Pump Station located at 59th Street, just south of Harborside Drive, Galveston, TX.



#### **Activity Progress Narrative:**

Salary Allocations

#### **Accomplishments Performance Measures**

	This Report Period	<b>Cumulative Actual Total / Expected</b>
	Total	Total
# of public facilities	0	0/1

## **Beneficiaries Performance Measures**

	Beneficiaries - Area Benefit Survey Method				
	Low	Mod	Total	Low/Mod	
# of Persons	0	32644	54807	59.56	

## **Activity Locations**

No Activity Locations found.

## **Other Funding Sources Budgeted - Detail**

### No Other Match Funding Sources Found

#### **Other Funding Sources**

No Other Funding Sources Found Total Other Funding Sources





## DRS220051-1a-30th-59th Street HGAC-GLO#15-081-000-8748

#### Activitiy Category:

Construction/reconstruction of water/sewer lines or systems

Project Number:

0003

Projected Start Date:

11/23/2015

Benefit Type: Area Benefit (Census)

## National Objective:

Low/Mod

## Activity Status: Under Way Project Title: NON-HOUSING Projected End Date: 12/31/2018 Completed Activity Actual End Date:

**Responsible Organization:** Galveston

Overall	Apr 1 thru Jun 30, 2018	To Date
Total Projected Budget from All Sources	N/A	\$14,027,519.95
Total Budget	\$0.00	\$14,027,519.95
Total Obligated	(\$1,064,553.74)	\$14,027,519.95
Total Funds Drawdown	\$1,594,745.60	\$3,450,761.43
Program Funds Drawdown	\$1,594,745.60	\$3,450,761.43
Program Income Drawdown	\$0.00	\$0.00
Program Income Received	\$0.00	\$0.00
Total Funds Expended	\$2,275,017.03	\$3,450,761.43
Galveston	\$2,275,017.03	\$3,450,761.43
Most Impacted and Distressed Expended	\$0.00	\$0.00
Match Contributed	\$0.00	\$0.00

#### **Activity Description:**

Contractor shall repair and harden two concrete ground storage tanks and two steel graound storage tanks by abrasive sand blasting, cleaning, and coating the exteriors. Contractor shall also repair and harden two concrete ground storage tanks and two steel ground storage tanks by cleaning, and coating the exteriors and interiors and conversion of the tanks from flow-by to flow-through circulation. Contractor shall construct one new ground storage tank and two flow control stations with related piping, valves, site work, electrical, instrumentation, controls, and appurtenances. Improvements will address a failure to function caused by Hurricane Ike.

### **Location Description:**

Construction shall take place for the 30th Street Ground Storage Tank located on the block bounded by Ball Street, 30th Street, Church Street, and 31st Street, for the 59th Street Ground Storage Tank located at the existing tank site west of the intersection of 59th Street and the Post Office Street-right-of-way, and for the 59th Street New Ground Storage Tank at the existing tank site west of the intersection of 59th Street and the Post Office Street and the Post Office Street right-of-way in Galveston, Texas.

### **Activity Progress Narrative:**

Salary Allocations



### **Accomplishments Performance Measures**

	This Report Period	Cumulative Actual Total / Expected
	Total	Total
# of public facilities	0	0/3

### **Beneficiaries Performance Measures**

	Beneficiaries - Area Benefit Census Method			
	Low Mod Total Lov			
# of Persons	0	26550	47630	55.74

LMI%:

## **Activity Locations**

No Activity Locations found.

## **Other Funding Sources Budgeted - Detail**

## No Other Match Funding Sources Found

**Other Funding Sources** 

No Other Funding Sources Found Total Other Funding Sources





### DRS220051-1b-HGAC-GLO#15-081-000-8748

#### Activitiy Category:

Construction/reconstruction of water/sewer lines or systems

Project Number:

0003

Projected Start Date:

10/06/2015

Benefit Type: Area Benefit (Survey)

### National Objective:

Low/Mod

## Activity Status: Under Way Project Title: NON-HOUSING Projected End Date: 12/31/2018 Completed Activity Actual End Date:

**Responsible Organization:** Galveston

Overall	Apr 1 thru Jun 30, 2018	To Date
Total Projected Budget from All Sources	N/A	\$6,138,376.37
Total Budget	\$0.00	\$6,138,376.37
Total Obligated	\$0.00	\$6,138,376.37
Total Funds Drawdown	\$47,982.10	\$633,588.04
Program Funds Drawdown	\$47,982.10	\$633,588.04
Program Income Drawdown	\$0.00	\$0.00
Program Income Received	\$0.00	\$0.00
Total Funds Expended	\$196,701.07	\$633,588.04
Galveston	\$196,701.07	\$633,588.04
Most Impacted and Distressed Expended	\$0.00	\$0.00
Match Contributed	\$0.00	\$0.00

#### **Activity Description:**

Contractor shall construct repairs and improvements to the Airport Wastewater Treatment Plant including an influent lift station, aeration basins and blowers, secondary clarifiers, activated sludge pump station, thickener, digester, dewatering, disinfection, main control building, electrical, instrumentation, controls, effluent flow meter, gate motor, and miscellaneous pumps, motors, drives, and appurtenances. Construction shall take place at the Airport Wastewater Treatment Plant located at the existing Airport Wastewater Treatment Plant site of approximately 4.25 acres at the northeastern corner of Sky Master Road and Mustang Drive in Galveston, Texas. Improvements shall address a failure to function caused by Hurricane Ike.

### **Location Description:**

Construction shall take place at the existing Airport Wastewater Treatment Plant site of approximately 4.25 acres at the northeastern corner of Sky Master Road and Mustang Drive in Galveston, Texas.

### **Activity Progress Narrative:**

Salary Allocations



### **Accomplishments Performance Measures**

	This Report Period	Cumulative Actual Total / Expected
	Total	Total
# of public facilities	0	0/1

**Beneficiaries Performance Measures** 

	Beneficiaries - Area Benefit Survey Method			
	Low	Mod	Total	Low/Mod
# of Persons	0	6736	12974	51.92

### **Activity Locations**

No Activity Locations found.

## **Other Funding Sources Budgeted - Detail**

## No Other Match Funding Sources Found

#### **Other Funding Sources**

No Other Funding Sources Found Total Other Funding Sources



### DRS220051-20-HGAC-GLO#15-081-000-8748

Activitiy Category:	Activity Status:
Clearance and Demolition	Under Way
Project Number:	Project Title:
0003	NON-HOUSING
Projected Start Date:	Projected End Date:
03/13/2015	12/31/2018
Benefit Type: Area Benefit (Census)	Completed Activity Actual End Date:
National Objective:	Responsible Organization:
Low/Mod	Galveston

Overall	Apr 1 thru Jun 30, 2018	To Date
Total Projected Budget from All Sources	N/A	\$6,202,440.61
Total Budget	\$0.00	\$6,202,440.61
Total Obligated	\$82,805.00	\$6,202,440.61
Total Funds Drawdown	\$0.00	\$233,800.15
Program Funds Drawdown	\$0.00	\$233,800.15
Program Income Drawdown	\$0.00	\$0.00
Program Income Received	\$0.00	\$0.00
Total Funds Expended	\$817.87	\$233,800.15
Galveston	\$817.87	\$233,800.15
Most Impacted and Distressed Expended	\$0.00	\$0.00
Match Contributed	\$0.00	\$0.00

#### **Activity Description:**

Contractor shall demolish and clear the abandoned municipal incinerator facility and dispose of waste material generated through the project. The scope of clean-up activities cannot be precisely defined at this time. Contractor shall implement clean-up activities as described by the Response Action Plan which is currently in progress. Demolition shall take place at the Abandoned municipal incinerator facility located at 700 Lennox Avenue, Galveston, TX. 77551. Improvements will address the failure to function due to hurricane lke.

#### **Location Description:**

Demolition shall take place at the Abandoned municipal incinerator facility located at 700 Lennox Avenue Galveston, TX 77551.

#### **Activity Progress Narrative:**

Salary Allocations

## **Accomplishments Performance Measures**

	This Report Period	<b>Cumulative Actual Total / Expected</b>
	Total	Total
# of public facilities	0	0/1



### **Beneficiaries Performance Measures**

	Beneficiaries - A	Area Benefit Cei	nsus Methoo	1
	Low	Mod	Total	Low/Mod
# of Persons	0	32644	54807	59.56

LMI%:

## **Activity Locations**

No Activity Locations found.

## **Other Funding Sources Budgeted - Detail**

## No Other Match Funding Sources Found

#### **Other Funding Sources**

No Other Funding Sources Found Total Other Funding Sources



## DRS220051-20-30th Street HGAC-GLO#15-081-000-8748

Activitiy Category:	Activity Status:
Clearance and Demolition	Under Way
Project Number:	Project Title:
0003	NON-HOUSING
Projected Start Date:	Projected End Date:
11/23/2015	12/31/2018
Benefit Type: Area Benefit (Census)	Completed Activity Actual End Date:
National Objective:	Responsible Organization:
Low/Mod	Galveston

Overall	Apr 1 thru Jun 30, 2018	To Date
Total Projected Budget from All Sources	N/A	\$250,321.61
Total Budget	\$0.00	\$250,321.61
Total Obligated	\$0.00	\$250,321.61
Total Funds Drawdown	\$10,645.32	\$33,826.60
Program Funds Drawdown	\$10,645.32	\$33,826.60
Program Income Drawdown	\$0.00	\$0.00
Program Income Received	\$0.00	\$0.00
Total Funds Expended	\$10,931.58	\$33,826.60
Galveston	\$10,931.58	\$33,826.60
Most Impacted and Distressed Expended	\$0.00	\$0.00
Match Contributed	\$0.00	\$0.00

#### **Activity Description:**

Contractor shall demolish and clear two unused ground storage tanks located across 30th Street from the Galveston Housing Authority's new Cedars at Carver Park mixed-income multifamily community. Construction shall take place between 30th Street to the east, 31st Street to the west, the existing 30th Street Pump Station (aka Galveston Water and Electric Light Station) to the south and the four in-service ground storage tanks to the north. Improvements will address the failure to function caused by Hurricane Ike.

#### **Location Description:**

Construction shall take place between 30th Street to the east, 31st Street to the west, the existing 30th Street Pump Station (aka Galveston Water and Electric Light Station) to the south and the four in-service ground storage tanks to the north.

#### **Activity Progress Narrative:**

Salary Allocations

#### **Accomplishments Performance Measures**

This Report Period Total Cumulative Actual Total / Expected Total



#### **Beneficiaries Performance Measures**

	Beneficiaries - Area Benefit Census Method			
	Low	Mod	Total	Low/Mod
# of Persons	0	1470	2290	64.19
LMI%:				

### **Activity Locations**

No Activity Locations found.

## **Other Funding Sources Budgeted - Detail**

### No Other Match Funding Sources Found

#### **Other Funding Sources**

No Other Funding Sources Found Total Other Funding Sources





## DRS220051-20-Station HGAC-GLO#15-081-000-8748

Activitiy Category:	Activity Status:
Clearance and Demolition	Under Way
Project Number:	Project Title:
0003	NON-HOUSING
Projected Start Date:	Projected End Date:
12/23/2015	12/31/2018
Benefit Type: Area Benefit (Census)	Completed Activity Actual End Date:
National Objective:	Responsible Organization:
Low/Mod	Galveston

Overall	Apr 1 thru Jun 30, 2018	To Date
Total Projected Budget from All Sources	N/A	\$344,654.65
Total Budget	\$0.00	\$344,654.65
Total Obligated	\$0.00	\$344,654.65
Total Funds Drawdown	\$0.00	\$92,448.29
Program Funds Drawdown	\$0.00	\$92,448.29
Program Income Drawdown	\$0.00	\$0.00
Program Income Received	\$0.00	\$0.00
Total Funds Expended	\$11,231.63	\$92,448.29
Galveston	\$11,231.63	\$92,448.29
Most Impacted and Distressed Expended	\$0.00	\$0.00
Match Contributed	\$0.00	\$0.00

#### Activity Description:

Contractor shall demolish and clear the existing Fire Station No. 1 and associated site improvements, relocate the existing generator transfer switch, repair City Hall wall opening caused by demolition activity, replace sidewalk, curb and gutter along Sealy Avenue affected by demolition of existing driveway, conduct required asbestos abatement and air quality testing and monitoring, and related appurtenances. Demolition shall take place at the existing Fire Station No.1 located on the western two-thirds of the block bounded by Sealy Avenue, 25th Street, Ball Street, and 26th Street in Galveston, Texas. Improvements shall address the failure to function caused by Hurricane Ike.

### **Location Description:**

Demolition shall take place at the existing Fire Station No.1 located on the western two-thirds of the block bounded by Sealy Avenue, 25th Street, Ball Street, and 26th Street in Galveston, Texas.

#### **Activity Progress Narrative:**

Salary Allocations



### **Accomplishments Performance Measures**

	This Report Period	Cumulative Actual Total / Expected
	Total	Total
# of public facilities	0	0/1

### **Beneficiaries Performance Measures**

	Beneficiaries - Area Benefit Census Method			
	Low	Mod	Total	Low/Mod
# of Persons	0	26550	47630	55.74

LMI%:

## **Activity Locations**

No Activity Locations found.

## **Other Funding Sources Budgeted - Detail**

## No Other Match Funding Sources Found

**Other Funding Sources** 

No Other Funding Sources Found Total Other Funding Sources



### DRS220051-31-HGAC-GLO#15-081-000-8748

Activitiy Category:	Activity Status:
Planning	Under Way
Project Number:	Project Title:
0003	NON-HOUSING
Projected Start Date:	Projected End Date:
03/13/2015	12/31/2018
Benefit Type: Area Benefit (Census)	Completed Activity Actual End Date:
National Objective:	Responsible Organization:
Low/Mod	Galveston

Overall	Apr 1 thru Jun 30, 2018	To Date
Total Projected Budget from All Sources	N/A	\$627,863.57
Total Budget	\$0.00	\$627,863.57
Total Obligated	\$0.00	\$627,863.57
Total Funds Drawdown	\$0.00	\$492,774.23
Program Funds Drawdown	\$0.00	\$492,774.23
Program Income Drawdown	\$0.00	\$0.00
Program Income Received	\$0.00	\$0.00
Total Funds Expended	\$59,185.56	\$492,774.23
Galveston	\$59,185.56	\$492,774.23
Most Impacted and Distressed Expended	\$0.00	\$0.00
Match Contributed	\$0.00	\$0.00

#### **Activity Description:**

Contractor shall finalize an Affected Property Assessment Report (APAR) to delineate vertical and horizontal extent of contamination, create a Response Action Plan (RAP) to meet TCEQ Voluntary Cleanup Program requirements for both on-site and off-site affected properties, and secure a site-specific Municipal Setting Designation (MSD) from the Texas Commission on Environmental Quality, subject to the scope and assumptions provided in the proposals from URS/AECOM submitted with the application, which will address failure of the affected system by proposing actions for the remediation of contamination at the site and the affected properties.

#### **Location Description:**

Planning study shall take place in Galveston, Texas.

#### **Activity Progress Narrative:**

Salary Allocations

### **Accomplishments Performance Measures**

This Report Period Total Cumulative Actual Total / Expected Total



#### **Beneficiaries Performance Measures**

	Beneficiaries - Area Benefit Census Method		I	
	Low	Mod	Total	Low/Mod
# of Persons	0	32644	54807	59.56
LMI%:				

#### **Activity Locations**

No Activity Locations found.

## **Other Funding Sources Budgeted - Detail**

#### No Other Match Funding Sources Found

#### **Other Funding Sources**

No Other Funding Sources Found Total Other Funding Sources





#### Activitiy Category:

Construction/reconstruction of streets

Project Number: 0003

Projected Start Date: 03/13/2015

Benefit Type: Area Benefit (Census)

National Objective: Low/Mod

## DRS220051-4-HGAC-GLO#15-081-000-8748

Activity Status: Under Way Project Title: NON-HOUSING Projected End Date: 12/31/2018 Completed Activity Actual End Date:

Responsible Organization: Galveston

Overall	Apr 1 thru Jun 30, 2018	To Date
Total Projected Budget from All Sources	N/A	\$17,357,188.41
Total Budget	\$0.00	\$17,357,188.41
Total Obligated	(\$162,543.43)	\$17,357,188.41
Total Funds Drawdown	\$834,554.09	\$12,912,768.28
Program Funds Drawdown	\$834,554.09	\$12,886,218.81
Program Income Drawdown	\$0.00	\$26,549.47
Program Income Received	\$0.00	\$0.00
Total Funds Expended	\$1,568,989.29	\$12,912,768.28
Galveston	\$1,568,989.29	\$12,912,768.28
Most Impacted and Distressed Expended	\$0.00	\$0.00
Match Contributed	\$0.00	\$0.00

#### **Activity Description:**

Contractor shall reconstruct the existing roadway to its original width, including furnishing and installing sub-grade, concrete surface, curb and gutter, sidewalks, driveways, fire hydrants, remove and replace the existing water, sewer, and storm infrastructure, provide other associated appurtenances, and perform site work associated with construction. Proposed improvements will restore and ensure the function of the road for primary access and emergency vehicle use. Construction shall take place along 69th Street from Steward Road to Seawall Boulevard for approximately 1925 linear feet, along Saladia Street from Heards Lane to Stewart Road for approximately 1395 linear feet, along 65th Street from Heards Lane to Golf Crest Drive for approximately 2525 linear feet, along Avenue S from 61st Street to 53rd Street for approximately 3060 linear feet, along 51st Street from Post Office Street to Broadway Avenue for approximately 1650 linear feet, and along Sealy Street from 33rd Street to 25th Street for approximately 3000 linear feet, on 27th Street from Sealy Street to Sealy/Ball alley for 200 linear feet, and on Sealy/Ball Alley from 27th Street to 180 feet east of Sealy/Ball alley for 200 linear feet in Galveston, Texas. Improvements shall address the failure to function due to hurricane lke.

### **Location Description:**

Construction shall take place along 69th Street from Steward Road to Seawall Boulevard for approximately 1925 linear feet, along Saladia Street from Heards Lane to Stewart Road for approximately 1395 linear feet, along 65th Street from Heards Lane to Golf Crest Drive for approximately 2525 linear feet, along Avenue S from 61st Street to 53rd Street for approximately 3060 linear feet, along 51st Street from Post Office Street to Broadway Avenue for approximately 1650 linear feet, and along Sealy Street from 33rd Street to 25th Street for approximately 3000 linear feet, on 27th Street from Sealy Street to Sealy/Ball Alley for 27th Street to 180 feet east of Sealy/Ball alley for 200 linear feet in Galveston, Texas.



#### **Activity Progress Narrative:**

Salary Allocations

### **Accomplishments Performance Measures**

	This Report Period	<b>Cumulative Actual Total / Expected</b>
	Total	Total
# of Linear feet of Public	0	0/13955

#### **Beneficiaries Performance Measures**

	Beneficiaries	Beneficiaries - Area Benefit Census Method		I
	Low	Mod	Total	Low/Mod
# of Persons	0	32644	54807	59.56
LMI%:				

## **Activity Locations**

No Activity Locations found.

## **Other Funding Sources Budgeted - Detail**

### No Other Match Funding Sources Found

#### **Other Funding Sources**

No Other Funding Sources Found Total Other Funding Sources





### DRS220052-14-HGAC-GLO#13-465-000-7974

Activitiv Cotogony	Activity Statuce
Activitiy Category:	Activity Status:
Acquisition, construction, reconstruction of public facilities	Under Way
Project Number:	Project Title:
0003	NON-HOUSING
Projected Start Date:	Projected End Date:
08/19/2013	12/31/2018
Benefit Type: Area Benefit (Census)	Completed Activity Actual End Date:
National Objective:	Responsible Organization:
Low/Mod	Galveston County

#### **Program Income Account:** GetUnder1000limit04112013

#### Overall

Overall	Apr 1 thru Jun 30, 2018	To Date
Total Projected Budget from All Sources	N/A	\$989,071.81
Total Budget	\$0.00	\$989,071.81
Total Obligated	\$0.00	\$989,071.81
Total Funds Drawdown	\$627.71	\$124,022.39
Program Funds Drawdown	\$627.71	\$124,022.39
Program Income Drawdown	\$0.00	\$0.00
Program Income Received	\$0.00	\$0.00
Total Funds Expended	\$23,908.39	\$124,022.39
Galveston County	\$23,908.39	\$124,022.39
Most Impacted and Distressed Expended	\$0.00	\$0.00
Match Contributed	\$0.00	\$0.00

#### **Activity Description:**

Contractor shall harden the existing San Leon MUD building including elevating and constructing a new building to house the system controls and electrical system. Work also includes installing a new HVAC system, electrical and plumbing work, sprinkler system, associated appurtenances, and site work associated with construction. Proposed improvements will ensure continuous operation of the water and sewer system and prevent flooding of the building and equipment during future storm events. Construction shall take place at the San Leon MUD Operations Building located at 443 24th Street in San Leon, Texas. Improvements shall address a failure to function caused by Hurricane Ike.

Contractor shall purchase and install a new motor control center (MCC). Work includes construction of a second floor mezzanine, build-out of the MCC room, HVAC, automatic emergency power transfer switch, conduits for the MCC and emergency power, associated appurtenances, and work associated with construction. Proposed improvements will ensure continuous operation of the water and sewer system and prevent flooding of the building and equipment during future storm events. The new MCC will be located within the newly constructed elevated water storage tower. Construction shall take place at the following location in San Leon, Texas: San Leon MUD Motor Control Center 450 24th Street San Leon, Tx 77539. Improvements shall address a failure to function caused by Hurricane Ike.

### **Location Description:**

Construction shall take place at the following location in San Leon, Texas. San Leon MUD Motor Control Center 450 24th Street in Galveston County, Texas.



#### **Activity Progress Narrative:**

Salary Allocations

#### **Accomplishments Performance Measures**

	This Report Period	<b>Cumulative Actual Total / Expected</b>
	Total	Total
# of public facilities	0	0/1

### **Beneficiaries Performance Measures**

	Beneficiaries - Area Benefit Census Method			
	Low	Mod	Total Low/Mod	l -
# of Persons	0	2176	4131 52.67	
LMI%:				]

### **Activity Locations**

No Activity Locations found.

### **Other Funding Sources Budgeted - Detail**

#### No Other Match Funding Sources Found

#### **Other Funding Sources**

No Other Funding Sources Found Total Other Funding Sources





## DRS220052-1a-Bayview HGAC-GLO#13-465-000-7974

Activitiy Category:	Activity Statu
Construction/reconstruction of water/sewer lines or systems	Under Way
Project Number:	Project Title:
0003	NON-HOUSIN
Projected Start Date:	Projected En
08/19/2013	12/31/2018
Benefit Type: Area Benefit (Census)	Completed A
National Objective:	Responsible
Low/Mod	Galveston Cou
Program Income Account: GetUnder1000limit04112013	

Activity Status: Inder Way Project Title: NON-HOUSING Projected End Date: 2/31/2018 Completed Activity Actual End Date:

Responsible Organization: Galveston County

Apr 1 thru Jun 30, 2018

GetUnder1000limit04112013

#### **Overall**

Overall	Apr 1 till 0 011 30, 2010	TO Date
Total Projected Budget from All Sources	N/A	\$493,932.29
Total Budget	\$0.00	\$493,932.29
Total Obligated	\$0.00	\$493,932.29
Total Funds Drawdown	\$0.00	\$415,090.38
Program Funds Drawdown	\$0.00	\$415,090.38
Program Income Drawdown	\$0.00	\$0.00
Program Income Received	\$0.00	\$0.00
Total Funds Expended	\$130.25	\$415,090.38
Galveston County	\$130.25	\$415,090.38
Most Impacted and Distressed Expended	\$0.00	\$0.00
Match Contributed	\$0.00	\$0.00

### **Activity Description:**

Contractor shall purchase and install one (1) permanently-affixed enclosed generator ranging in size from one hundred fifty to four hundred kilowatt (150 kW - 400 kW) with separate fuel tank, transfer switch, foundation, associated appurtenances, and perform site work associated with construction. Installation of the backup generator will ensure continuous operation of the water plant and uninterrupted water service to residents. Improvements shall address a failure to function caused by Hurricane Ike.

#### **Location Description:**

Construction shall take place at Bayview MUD Water Plant located at 3206 Highway 146 (South of Miles Road) in Bacliff, Texas.

#### **Activity Progress Narrative:**

Salary Allocations

## **Accomplishments Performance Measures**

	This Report Period	Cumulative Actual Total / Expected
	Total	Total
# of public facilities	0	0/1

To Date



### **Beneficiaries Performance Measures**

	<b>Beneficiaries - Area Benefit Census Method</b>			
	Low	Mod	Total	Low/Mod
# of Persons	0	693	1319	52.54

LMI%:

## **Activity Locations**

No Activity Locations found.

## **Other Funding Sources Budgeted - Detail**

## No Other Match Funding Sources Found

#### **Other Funding Sources**

No Other Funding Sources Found Total Other Funding Sources



## DRS220052-1a-Bolivar HGAC-GLO#13-465-000-7974

Activitiy Category:
Construction/reconstruction of water/sewer lines or systems
Project Number:
0003
Projected Start Date:
08/19/2013
Benefit Type: Area Benefit (Census)
National Objective: Low/Mod
Program Income Account: GetUnder1000limit04112013

Activity Status: Under Way Project Title: NON-HOUSING Projected End Date: 12/31/2018 Completed Activity Actual End Date:

Responsible Organization:

Galveston County

Overall	Apr 1 thru Jun 30, 2018	To Date
Total Projected Budget from All Sources	N/A	\$1,604,302.30
Total Budget	\$0.00	\$1,604,302.30
Total Obligated	\$0.00	\$1,604,302.30
Total Funds Drawdown	\$0.00	\$1,589,484.72
Program Funds Drawdown	\$0.00	\$1,589,484.72
Program Income Drawdown	\$0.00	\$0.00
Program Income Received	\$0.00	\$0.00
Total Funds Expended	\$130.25	\$1,589,484.72
Galveston County	\$130.25	\$1,589,484.72
Most Impacted and Distressed Expended	\$0.00	\$0.00
Match Contributed	\$0.00	\$0.00

#### **Activity Description:**

Contractor shall purchase and install three (3) permanently-affixed generators with transfer switch, elevated platform, associated appurtenances, and perform site work associated with construction. Installation of the backup generators will ensure continuous operation of the water plants and uninterrupted water service to residents. Construction shall take place at the Main Production Plant on 4339 Highway 87 between 4th Street and Boyt Road, at the North Plant on 1957 Guidry Road in High Island, Texas and the Singing Sand Plant on 3597 Highway 87 between Tuna Drive and Hamilton Drive in Galveston County, Texas. Improvements shall address a failure to function caused by Hurricane Ike.

### **Location Description:**

Construction shall take place at the Main Production Plant on 4339 Highway 87 between 4th Street and Boyt Road, at the North Plant on 1957 Guidry Road in High Island, Texas and the Singing Sand Plant on 3597 Highway 87 between Tuna Drive and Hamilton Drive in Galveston County, Texas.

### **Activity Progress Narrative:**

Salary Allocations



### **Accomplishments Performance Measures**

	This Report Period	Cumulative Actual Total / Expected
	Total	Total
# of public facilities	0	3/3

### **Beneficiaries Performance Measures**

	Beneficiaries - Area Benefit Census Method				
	Low	Mod	Total	Low/Mod	
# of Persons	0	1929	3853	50.06	

LMI%:

## **Activity Locations**

No Activity Locations found.

## **Other Funding Sources Budgeted - Detail**

## No Other Match Funding Sources Found

**Other Funding Sources** 

No Other Funding Sources Found Total Other Funding Sources



# DRS220052-1a-Freddiesville HGAC-GLO#13-465-000-7974

**Activity Status:** 

NON-HOUSING

Galveston County

**Projected End Date:** 

**Responsible Organization:** 

Apr 1 thru Jun 30 2018

**Completed Activity Actual End Date:** 

Under Way **Project Title:** 

12/31/2018

# Activitiy Category: Construction/reconstruction of water/sewer lines or systems **Project Number:** 0003 **Projected Start Date:** 08/19/2013 **Benefit Type:**

Area Benefit (Census) National Objective:

Low/Mod

#### **Program Income Account:** GetUnder1000limit04112013

#### Overall

Overall	Apr 1 unu Juli 30, 2016	TO Date
Total Projected Budget from All Sources	N/A	\$3,249,463.25
Total Budget	\$0.00	\$3,249,463.25
Total Obligated	\$0.00	\$3,249,463.25
Total Funds Drawdown	\$131,001.96	\$3,098,737.68
Program Funds Drawdown	\$131,001.96	\$3,098,737.68
Program Income Drawdown	\$0.00	\$0.00
Program Income Received	\$0.00	\$0.00
Total Funds Expended	\$195,987.64	\$3,098,737.68
Galveston County	\$195,987.64	\$3,098,737.68
Most Impacted and Distressed Expended	\$0.00	\$0.00
Match Contributed	\$0.00	\$0.00

### **Activity Description:**

Contractor shall replace old and undersized existing un-looped water line system with a new adequately-sized looped PVC water line system. Contractor shall replace existing water lines, install new fire hydrants and flushing valves, install isolating valves, reconnect service lines, provide other associated appurtenances, and perform site work associated with construction. Proposed improvements will restore the water distribution system and ensure a continuous potable water supply, water for fire protection, and allow for future flushing of the system. Improvements shall address a failure to function caused by Hurricane lke.

### **Location Description:**

Construction shall take place on Schlitz Lane from W. Holiday to end, on Crane Drive from End to Schlitz Lane, on Heron Drive, on Pelican Drive, on Bayou Lane from Crane Drive to end, on E. Midaugh Street from Bayou Lane to end, on Highland Bayou Drive from Swan Drive to Highway 6, on Western Drive from N. Railroad Avenue to Crane Drive, on Helen Drive from Highway 6 to end, on Thompson Drive from Helen Drive to end, on Highway 6 (South Side) from 200 L.F. west of Western Drive to Railroad Tracks, on Highway 6 (North Side) from 500 LF west of Western Drive to 1,500 LF east of Helen Drive/Street, on West Holiday from Swan Drive to Crane Drive, on Warrens Way from Swan Drive to Swan Drive, on Mallard Drive from West Holiday to Bayou Lane, on Swan Drive from Bayou Lane to end, and on N.Railroad Avenue from 200 feet west of Western Drive to Railroad Tracks in Hitchcock, Texas.

### **Activity Progress Narrative:**

Salary Allocations

To Date



# **Accomplishments Performance Measures**

	This Report Period	Cumulative Actual Total / Expected
	Total	Total
# of Linear feet of Public	0	0/29019

# **Beneficiaries Performance Measures**

	Beneficiaries - Area Benefit Census Method			
	Low	Mod	Total Lo	w/Mod
# of Persons	0	347	602	57.64
LMI%:				

## **Activity Locations**

No Activity Locations found.

# **Other Funding Sources Budgeted - Detail**

# No Other Match Funding Sources Found

#### **Other Funding Sources**

No Other Funding Sources Found Total Other Funding Sources





Grantee Activity Number: Activity Title:

# DRS220052-1a-I-45/HWY6 HGAC-GLO#13-465-000-7974

#### Activitiy Category:

Construction/reconstruction of water/sewer lines or systems

Project Number:

0003

Projected Start Date:

08/19/2013

Benefit Type: Area Benefit (Census)

# National Objective:

Low/Mod

Activity Status: Under Way Project Title: NON-HOUSING Projected End Date: 12/31/2018 Completed Activity Actual End Date:

**Responsible Organization:** Galveston County

Overall	Apr 1 thru Jun 30, 2018	To Date
Total Projected Budget from All Sources	N/A	\$4,716,048.09
Total Budget	\$0.00	\$4,716,048.09
Total Obligated	\$0.00	\$4,716,048.09
Total Funds Drawdown	\$57,568.40	\$607,033.72
Program Funds Drawdown	\$57,568.40	\$607,033.72
Program Income Drawdown	\$0.00	\$0.00
Program Income Received	\$0.00	\$0.00
Total Funds Expended	\$86,981.43	\$607,033.72
Galveston County	\$86,981.43	\$607,033.72
Most Impacted and Distressed Expended	\$0.00	\$0.00
Match Contributed	\$0.00	\$0.00

### **Activity Description:**

Contractor shall purchase and install a new adequately sized looped water line system. Work includes installing new water line, air release valves, blow off valves, gate valves, reconnect service lines, provide other associated appurtenances, and perform site work associated with construction. Proposed improvements will restore the water distribution system and ensure a continuous potable water supply, water for fire protection, and allow for future flushing of the system. Improvements shall address a failure to function caused by Hurricane Ike.

### **Location Description:**

Construction shall take place at the I-45/Highway 6 corridor from Avenue L to Surge Facility in Galveston County, Texas.

### **Activity Progress Narrative:**

Salary Allocations

# **Accomplishments Performance Measures**

	This Report Period	Cumulative Actual Total / Expected
	Total	Total
# of Linear feet of Public	0	0/8400

399



	Beneficiaries - Area Benefit Census Method			
	Low	Mod	Total	Low/Mod
# of Persons	0	7278	16298	44.66

LMI%:

# **Activity Locations**

No Activity Locations found.

# **Other Funding Sources Budgeted - Detail**

# No Other Match Funding Sources Found

#### **Other Funding Sources**

No Other Funding Sources Found Total Other Funding Sources



# DRS220052-1a-Moore's HGAC-GLO#13-465-000-7974

Activitiy Category:
Construction/reconstruction of water/sewer lines or systems
Project Number:
0003
Projected Start Date:
08/19/2013
Benefit Type: Area Benefit (Census)
National Objective:
Low/Mod
Program Income Account: GetUnder1000limit04112013

Activity Status: Under Way Project Title: NON-HOUSING Projected End Date: 12/31/2018 Completed Activity Actual End Date:

Responsible Organization:

Galveston County

Overall	Apr 1 thru Jun 30, 2018	To Date
Total Projected Budget from All Sources	N/A	\$1,884,501.47
Total Budget	\$0.00	\$1,884,501.47
Total Obligated	\$0.00	\$1,884,501.47
Total Funds Drawdown	\$59,808.15	\$1,782,149.55
Program Funds Drawdown	\$59,808.15	\$1,782,149.55
Program Income Drawdown	\$0.00	\$0.00
Program Income Received	\$0.00	\$0.00
Total Funds Expended	\$83,445.88	\$1,782,149.55
Galveston County	\$83,445.88	\$1,782,149.55
Most Impacted and Distressed Expended	\$0.00	\$0.00
Match Contributed	\$0.00	\$0.00

### **Activity Description:**

Contractor shall replace old and undersized existing un-looped water line system with a new adequately sized looped PVC water line system. Work includes replacing existing water lines, installing new fire hydrants and flushing valves, installing isolating valves, reconnecting service lines, provide other associated appurtenances, and perform site work associated with construction. Proposed improvements will restore the water distribution system and ensure a continuous potable water supply, water for fire protection, and allow for future flushing of the system. Improvements shall address a failure to function caused by Hurricane Ike.

### **Location Description:**

Construction shall take place on Hill Avenue from 20th Street to 200 L.F. north of 19th Street, on Avenue B from Salvato Street to 200 L.F. north of Rose Street, on 23rd/J O Williams Street from Highway 3 to Avenue C/MLK, on 26th Street from Avenue D to Avenue C/MLK on 27th Street from Avenue C/MLK to Avenue B, on 28th Street from Avenue D to Avenue C/MLK from Salvato Street to 24th Street, on 19th Street from Avenue B to Hill Avenue, on Avenue C/MLK from 20th Street to 19th Street from Highway 3 to Avenue D, on Rose Street from Highway 3 to Avenue B, on Daisy Street from Highway 3 to Avenue C/MLK, on Avenue D from Salvato Street to End, on Avenue B from Deats Road to 23rd/J O Williams Street, and on Highway 3 from Daisy Street to Deats Road in the Moore Addition Community North of Dickinson, Texas.

### **Activity Progress Narrative:**

Salary Allocations



# **Accomplishments Performance Measures**

	This Report Period	Cumulative Actual Total / Expected
	Total	Total
# of Linear feet of Public	0	0/14380

# **Beneficiaries Performance Measures**

	Beneficiaries - Area Benefit Census Method		d	
	Low	Mod	Total	Low/Mod
# of Persons	0	540	781	69.14
				1
LMI%:				

## **Activity Locations**

No Activity Locations found.

# **Other Funding Sources Budgeted - Detail**

# No Other Match Funding Sources Found

#### **Other Funding Sources**

No Other Funding Sources Found Total Other Funding Sources





# DRS220052-1b-Bayview HGAC-GLO#13-465-000-7974

Activitiy Category:	Activity Status:
Construction/reconstruction of water/sewer lines or systems	Under Way
Project Number:	Project Title:
0003	NON-HOUSING
Projected Start Date:	Projected End Date:
08/19/2013	12/31/2018
Benefit Type: Area Benefit (Census)	Completed Activity Actual End Date:
National Objective:	Responsible Organization:
Low/Mod	Galveston County
Program Income Account:	

**Overall** Apr 1 thru Jun 30, 2018 **To Date** \$411,050.81 **Total Projected Budget from All Sources** N/A **Total Budget** \$0.00 \$411,050.81 **Total Obligated** \$0.00 \$411,050.81 **Total Funds Drawdown** \$0.00 \$364,920.54 **Program Funds Drawdown** \$0.00 \$364,920.54 **Program Income Drawdown** \$0.00 \$0.00 **Program Income Received** \$0.00 \$0.00 **Total Funds Expended** \$130.25 \$364,920.54 Galveston County \$130.25 \$364,920.54 \$0.00 Most Impacted and Distressed Expended \$0.00 Match Contributed \$0.00 \$0.00

### **Activity Description:**

GetUnder1000limit04112013

Contractor shall purchase and install one (1) permanently-affixed enclosed generator ranging in size from one hundred to three hundred kilowatt (100 kW - 300 kW) with separate fuel tank, transfer switch, foundation, associated appurtenances, and perform site work associated with construction. Installation of the backup generator will ensure continuous operation of the sewer plant and uninterrupted sewage treatment. Improvements shall address a failure to function caused by Hurricane Ike.

### **Location Description:**

Construction shall take place at the Bayview MUD Plant located at 3208 Highway 146 (south of Miles Road) in Bacliff, Texas.

### **Activity Progress Narrative:**

Salary Allocations

### **Accomplishments Performance Measures**

	This Report Period	<b>Cumulative Actual Total / Expected</b>
	Total	Total
# of public facilities	0	1/1



	<b>Beneficiaries - Area Benefit Census Method</b>			
	Low	Mod	Total	Low/Mod
# of Persons	0	693	1319	52.54

LMI%:

# **Activity Locations**

No Activity Locations found.

# **Other Funding Sources Budgeted - Detail**

# No Other Match Funding Sources Found

#### **Other Funding Sources**

No Other Funding Sources Found Total Other Funding Sources



# DRS220052-1b-Moore's HGAC-GLO#13-465-000-7974

# Activitiy Category: Construction/reconstruction of water/sewer lines or systems **Project Number:** 0003 **Projected Start Date:** 08/19/2013 **Benefit Type:** Area Benefit (Census) National Objective: Low/Mod **Program Income Account:** GetUnder1000limit04112013

**Activity Status:** Under Way **Project Title:** NON-HOUSING **Projected End Date:** 12/31/2018 **Completed Activity Actual End Date:** 

**Responsible Organization:** 

Galveston County

Overall	Apr 1 thru Jun 30, 2018	To Date
Total Projected Budget from All Sources	N/A	\$1,074,833.18
Total Budget	\$0.00	\$1,074,833.18
Total Obligated	\$0.00	\$1,074,833.18
Total Funds Drawdown	\$36,001.79	\$899,963.12
Program Funds Drawdown	\$36,001.79	\$899,963.12
Program Income Drawdown	\$0.00	\$0.00
Program Income Received	\$0.00	\$0.00
Total Funds Expended	\$63,361.77	\$899,963.12
Galveston County	\$63,361.77	\$899,963.12
Most Impacted and Distressed Expended	\$0.00	\$0.00
Match Contributed	\$0.00	\$0.00

### **Activity Description:**

Contractor shall purchase and install one (1) permanently-affixed enclosed generator ranging in size from one hundred to three hundred kilowatt (100 kW - 300 kW) with separate fuel tank, transfer switch, foundation, associated appurtenances, and perform site work associated with construction. Installation of the backup generator will ensure continuous operation of the sewer plant and uninterrupted sewage treatment. Improvements shall address a failure to function caused by Hurricane Ike.

### **Location Description:**

Construction shall take place on Avenue D from 21st Street to 30th Street, on Hill Avenue from Deats Raod to 250 LF North of 23rd /J O Williams Street, on Avenue C/MLK from 21st Street to 30th Street, and on Avenue B from 100 Norht of 23rd Street to 30th Street in the Moore's Addition Community north of the City of Dickinson, Texas.

### **Activity Progress Narrative:**

Salary Allocations

### **Accomplishments Performance Measures**

This Report Period Total

**Cumulative Actual Total / Expected Total** 



	Beneficiaries - Area Benefit Census Method		I	
	Low	Mod	Total	Low/Mod
# of Persons	0	540	781	69.14
LMI%:				

## **Activity Locations**

No Activity Locations found.

# **Other Funding Sources Budgeted - Detail**

### No Other Match Funding Sources Found

#### **Other Funding Sources**

No Other Funding Sources Found Total Other Funding Sources





# DRS220052-4-Freddiesville HGAC-GLO#13-465-000-7974

Activitiy Category:	Activity Status:
Construction/reconstruction of streets	Under Way
Project Number:	Project Title:
0003	NON-HOUSING
Projected Start Date:	Projected End Date:
08/19/2013	12/31/2018
Benefit Type: Area Benefit (Census)	Completed Activity Actual End Date:
National Objective:	Responsible Organization:
	Responsible Organization.
Low/Mod	Galveston County

#### Overall

Overall	Apr 1 thru Jun 30, 2018	To Date
Total Projected Budget from All Sources	N/A	\$3,862,677.92
Total Budget	\$0.00	\$3,862,677.92
Total Obligated	\$0.00	\$3,862,677.92
Total Funds Drawdown	\$181,848.93	\$3,825,613.19
Program Funds Drawdown	\$181,848.93	\$3,825,613.19
Program Income Drawdown	\$0.00	\$0.00
Program Income Received	\$0.00	\$0.00
Total Funds Expended	\$284,530.14	\$3,825,613.19
Galveston County	\$284,530.14	\$3,825,613.19
Most Impacted and Distressed Expended	\$0.00	\$0.00
Match Contributed	\$0.00	\$0.00

### **Activity Description:**

Contractor shall reconstruct/regrade existing roadways to their original width. Contractor shall remove existing asphalt surface and base material, install stabilized base (shell and limestone), install a Hot Mix Asphalt Concrete (HMAC) surface layer, provide other associated appurtenances, and perform site work associated with construction. Proposed improvements will restore and ensure the function of the road for primary access and emergency vehicle use. Improvements shall address a failure to function caused by Hurricane Ike.

#### **Location Description:**

Construction shall take place on Bayou Lane from Crane Drive to end, on Highland Bayou Drive from Swan Drive to Highway 6, on Western Drive from Crane Drive to N. Railroad Avenue, on N., Railroad Avenue from 200 feet west of Western Drive to Railroad Tracks, on Helen Drive from Highway 6 to end, on Warrens Way from Swan Drive to Swan Drive, on Mallard Drive from Bayou Lane to West Holiday, on Swan Drive from Bayou Lane to End, on Thompson Drive from Helen Drive to End, on Pelican Drive from end to end, on Heron Drive from end to end, on Crane Drive from Highland Bayou Drive to End, on Schiltz Lane from West Holiday to End, and on West Holiday from Swan Drive to Crane Drive in Freddiesville (Hitchcock), Texas.

### **Activity Progress Narrative:**

Salary Allocations



# **Accomplishments Performance Measures**

	This Report Period	<b>Cumulative Actual Total / Expected</b>
	Total	Total
# of Linear feet of Public	0	0/22260

### **Beneficiaries Performance Measures**

	Beneficiaries - Area Benefit Census Method			
	Low	Mod	Total	Low/Mod
# of Persons	0	347	602	57.64

LMI%:

# **Activity Locations**

No Activity Locations found.

# **Other Funding Sources Budgeted - Detail**

# No Other Match Funding Sources Found

**Other Funding Sources** 

No Other Funding Sources Found Total Other Funding Sources



# DRS220052-4-Lawrence Rd. HGAC-GLO#13-465-000-7974

Activitiy Category:	Activity Status:
Construction/reconstruction of streets	Under Way
Project Number:	Project Title:
0003	NON-HOUSING
Projected Start Date:	Projected End Date:
08/19/2013	12/31/2018
Benefit Type: Area Benefit (Survey)	Completed Activity Actual End Date:
National Objective:	Responsible Organization:
Low/Mod	Galveston County
Program Income Account:	

GetUnder1000limit04112013

#### Overall

Overall	Apr 1 thru Jun 30, 2018	To Date
Total Projected Budget from All Sources	N/A	\$419,379.75
Total Budget	\$0.00	\$419,379.75
Total Obligated	\$0.00	\$419,379.75
Total Funds Drawdown	\$0.00	\$412,477.13
Program Funds Drawdown	\$0.00	\$412,477.13
Program Income Drawdown	\$0.00	\$0.00
Program Income Received	\$0.00	\$0.00
Total Funds Expended	\$130.25	\$412,477.13
Galveston County	\$130.25	\$412,477.13
Most Impacted and Distressed Expended	\$0.00	\$0.00
Match Contributed	\$0.00	\$0.00

### **Activity Description:**

Contractor shall reconstruct/regrade existing roadways to their original width. Contractor shall remove existing asphalt surface and base material, install stabilized base, install a HMAC surface layer, provide other associated appurtenances, and perform site work associated with construction. Proposed improvements will restore and ensure the function of the road for primary access and emergency vehicle use. Improvements shall address a failure to function caused by Hurricane Ike.

### **Location Description:**

Construction shall take place on Doris Street from FM 2094 to Esther Street, on Esther Street from Lawrence Road to Vivian Street, and on Vivian Street from FM 2094 to Esther Street in Kemah, Texas.

### **Activity Progress Narrative:**

Salary Allocations

### **Accomplishments Performance Measures**

	This Report Period	<b>Cumulative Actual Total / Expected</b>
	Total	Total
# of Linear feet of Public	0	1874/1800



	Beneficiaries - Area Benefit Survey Method			
	Low	Mod	Total	Low/Mod
# of Persons	0	45	64	70.31
Activity Locations				
No Activity Locations found.				
Other Funding Sources Budgeted - Detail				

# No Other Match Funding Sources Found

#### **Other Funding Sources**

No Other Funding Sources Found Total Other Funding Sources



# DRS220052-5-Cowart Creek Tributary HGAC-GLO#13-465-000-7974

Activitiy Category:	Activity Status:
Construction/reconstruction of streets	Under Way
Project Number:	Project Title:
0003	NON-HOUSING
Projected Start Date:	Projected End Date:
08/19/2013	12/31/2018
Benefit Type: Area Benefit (Census)	Completed Activity Actual End Date:
National Objective:	Responsible Organization:
Urgent Need	Galveston County

Overall	Apr 1 thru Jun 30, 2018	To Date
Total Projected Budget from All Sources	N/A	\$4,077,843.44
Total Budget	\$0.00	\$4,077,843.44
Total Obligated	\$0.00	\$4,077,843.44
Total Funds Drawdown	\$18,298.87	\$369,431.78
Program Funds Drawdown	\$18,298.87	\$369,431.78
Program Income Drawdown	\$0.00	\$0.00
Program Income Received	\$0.00	\$0.00
Total Funds Expended	\$38,459.74	\$369,431.78
Galveston County	\$38,459.74	\$369,431.78
Most Impacted and Distressed Expended	\$0.00	\$0.00
Match Contributed	\$0.00	\$0.00

### **Activity Description:**

Contractor shall enclose Tributary Two by purchasing and installing new storm drain culverts of various sizes drain inlets, junction boxes, manholes, and concrete rip-rap. Work also includes adjusting utilities, cut and repair roadways and driveways, and performing site work associated with construction. Improvements will significantly increase capacity of the existing system. Improvements shall address a failure to function caused by Hurricane Ike. (DREF Eligibility: Category C - Individual Mitigation Measure).

### **Location Description:**

Construction shall take place on Cowards Creek Tributary Two from FM 2351 to Cowards Creek in Galveston County, Texas.

### **Activity Progress Narrative:**

Salary Allocations

### **Accomplishments Performance Measures**

	This Report Period	Cumulative Actual Total / Expected
	Total	Total
# of Linear feet of Public	0	0/2875



0

#### **Beneficiaries Performance Measures**

	<b>Beneficiaries - Area Benefit Census Method</b>			
	Low	Mod	Total	Low/Mod
# of Persons	0	951	3253	29.23
LMI%:				

## **Activity Locations**

No Activity Locations found.

# **Other Funding Sources Budgeted - Detail**

### No Other Match Funding Sources Found

#### **Other Funding Sources**

No Other Funding Sources Found Total Other Funding Sources





# DRS220052-5-Gum Bayou Channel HGAC-GLO#13-465-000-7974

Activitiy Category:	Activity Status:
Construction/reconstruction of streets	Under Way
Project Number:	Project Title:
0003	NON-HOUSING
Projected Start Date:	Projected End Date:
08/19/2013	12/31/2018
Benefit Type: Area Benefit (Census)	Completed Activity Actual End Date:
National Objective:	Responsible Organization:
Urgent Need	Galveston County

Overall	Apr 1 thru Jun 30, 2018	To Date
Total Projected Budget from All Sources	N/A	\$3,755,992.36
Total Budget	\$0.00	\$3,755,992.36
Total Obligated	\$0.00	\$3,755,992.36
Total Funds Drawdown	\$27,889.97	\$362,365.03
Program Funds Drawdown	\$27,889.97	\$362,365.03
Program Income Drawdown	\$0.00	\$0.00
Program Income Received	\$0.00	\$0.00
Total Funds Expended	\$43,043.88	\$362,365.03
Galveston County	\$43,043.88	\$362,365.03
Most Impacted and Distressed Expended	\$0.00	\$0.00
Match Contributed	\$0.00	\$0.00

### **Activity Description:**

Contractor shall restore and increase the capacity of the Gum Bayou Channel. Work includes clearing, de-snagging and regrading of the channel banks to a stable slope, providing erosion protection, removing two (2) existing wooden bridges, constructing two (2) low-water crossings, providing maintenance berms, planting vegetation, and performing site work associated with construction. Improvements shall address a failure to function caused by Hurricane Ike.

### **Location Description:**

Construction shall take place on Gum Bayou M15 from 600 l.f. south of FM 646 to southeast of Mackery Road, on Gum Bayou N10 from Riley Wood Bridge #2 to Road Crossing, and on Gum Bayou M3 from Road Crossing to Meander.

### **Activity Progress Narrative:**

Salary Allocations

### **Accomplishments Performance Measures**

This Report Period Total Cumulative Actual Total / Expected Total



	Beneficiarie	<b>Beneficiaries - Area Benefit Census Method</b>		
	Low	Mod	Total	Low/Mod
# of Persons	0	4784	9823	48.70
LMI%:				

## **Activity Locations**

No Activity Locations found.

# **Other Funding Sources Budgeted - Detail**

### No Other Match Funding Sources Found

#### **Other Funding Sources**

No Other Funding Sources Found Total Other Funding Sources Amount

Disaster Recovery Grant Reporting System (DRGR)



# DRS220052-5-Gum Bayou Tributary HGAC-GLO#13-465-000-7974

Activitiy Category:	Activity Status:
Construction/reconstruction of streets	Under Way
Project Number:	Project Title:
0003	NON-HOUSING
Projected Start Date:	Projected End Date:
08/19/2013	12/31/2018
Benefit Type: Area Benefit (Census)	Completed Activity Actual End Date:
National Objective:	Responsible Organization:
Low/Mod	Galveston County

Overall Total Projected Budget from All Sources	<b>Apr 1 thru Jun 30, 2018</b> N/A	<b>To Date</b> \$3,381,347.94
Total Budget	\$0.00	\$3,381,347.94
Total Obligated	\$0.00	\$3,381,347.94
Total Funds Drawdown	\$13,621.88	\$417,070.93
Program Funds Drawdown	\$13,621.88	\$417,070.93
Program Income Drawdown	\$0.00	\$0.00
Program Income Received	\$0.00	\$0.00
Total Funds Expended	\$16,481.72	\$417,070.93
Galveston County	\$16,481.72	\$417,070.93
Most Impacted and Distressed Expended	\$0.00	\$0.00
Match Contributed	\$0.00	\$0.00

### **Activity Description:**

Contractor shall restore and the capacity of the Gum Bayou Channel. Work includes clearing and re-grading of the channel and performing site work associated with construction. Construction shall take place on West Gum Bayou Channel from East corner of landfill to Deats Road in Galveston County, Texas. Improvements shall address a failure to function caused by Hurricane Ike. (DREF Eligibility: Category C - Individual Mitigation Measure)

Contractor shall restore and the capacity of the Gum Bayou Channel. Work includes clearing and re-grading of the channel and performing site work associated with construction. Construction shall take place on Gum Bayou Channel Tributary N9 from South of Landfill to Deats Road in Galveston County, Texas. Improvements shall address a failure to function caused by Hurricane Ike. (DREF Eligibility: Category C - Individual Mitigation Measure)

### **Location Description:**

Contractor shall restore and increase the capacity of the Gum Bayou Tributary Channel. Work includes clearing and re-grading of the channel, repairing channel slopes, building maintenance berms, planting vegetation, and performing site work associated with construction. Improvements shall address a failure to function caused by Hurricane Ike. (DREF Eligibility: Category C - Individual Mitigation Measure).

### **Activity Progress Narrative:**

Salary Allocations



# **Accomplishments Performance Measures**

	This Report Period	Cumulative Actual Total / Expected
	Total	Total
# of Linear feet of Public	0	0/4000
Activity funds eligible for DREF	0	0/4475221

# **Beneficiaries Performance Measures**

	Beneficiari	Beneficiaries - Area Benefit Census Method		
	Low	Mod	Total	Low/Mod
# of Persons	0	296	444	66.67
LMI%:				

# **Activity Locations**

No Activity Locations found.

# **Other Funding Sources Budgeted - Detail**

# No Other Match Funding Sources Found

#### **Other Funding Sources**

No Other Funding Sources Found Total Other Funding Sources



# DRS220052-5-Highland Bayou HGAC-GLO#13-465-000-7974

Activitiy Category:	Activity Status:
Construction/reconstruction of streets	Under Way
Project Number:	Project Title:
0003	NON-HOUSING
Projected Start Date:	Projected End Date:
12/03/2015	12/31/2018
<b>Benefit Type:</b> Area Benefit (Census)	Completed Activity Actual End Date:
National Objective:	Responsible Organization:
Urgent Need	Galveston County

Overall Total Projected Budget from All Sources	<b>Apr 1 thru Jun 30, 2018</b> N/A	<b>To Date</b> \$1,769,076.40
Total Budget	\$0.00	\$1,769,076.40
Total Obligated	\$0.00	\$1,769,076.40
Total Funds Drawdown	\$10,024.10	\$258,601.66
Program Funds Drawdown	\$10,024.10	\$258,601.66
Program Income Drawdown	\$0.00	\$0.00
Program Income Received	\$0.00	\$0.00
Total Funds Expended	\$14,117.73	\$258,601.66
Galveston County	\$14,117.73	\$258,601.66
Most Impacted and Distressed Expended	\$0.00	\$0.00
Match Contributed	\$0.00	\$0.00

### Activity Description:

Contractor shall provide drainage of the properties north of FM 1764 and bounded by Avenue Q and Avenue S. Work includes clearing and installing underground storm water boxes, pipes, and junction boxes; connecting to an existing storm water crossing under FM 1764 (installed in anticipation of these proposed drainage improvements); removing temporary brick walls in an existing headwall at FM 1764; relocating an existing water line; removing and replacing fence, and performing site work associated with construction. Proposed improvements will provide drainage to areas that lack a well-defined outfall drainage system. Improvements are to address a failure to function caused by Hurricane Ike.

### **Location Description:**

Construction shall take place at Highland Bayou from FM 1764 to Avenue Q and Avenue S in Galveston County, Texas.

### **Activity Progress Narrative:**

Salary Allocations



# **Accomplishments Performance Measures**

	This Report Period	Cumulative Actual Total / Expected
	Total	Total
# of Linear feet of Public	0	0/4172

### **Beneficiaries Performance Measures**

	Beneficiaries - Area Benefit Census Method			
	Low Mod Total Low/Mo			Low/Mod
# of Persons	0	275	1300	21.15

LMI%:

# **Activity Locations**

No Activity Locations found.

# **Other Funding Sources Budgeted - Detail**

# No Other Match Funding Sources Found

**Other Funding Sources** 

No Other Funding Sources Found Total Other Funding Sources





Grantee Activity Number: **Activity Title:** 

Activitiy Category:	Activity Status:
Acquisition, construction, reconstruction of public facilities	Under Way
Project Number:	Project Title:
0003	NON-HOUSING
Projected Start Date:	Projected End Date:
06/15/2012	12/31/2018
Benefit Type: Area Benefit (Census)	Completed Activity Actual End Date:
National Objective:	Responsible Organization:
Low/Mod	Harris County

#### **Program Income Account:** Getunder1000limit\_7.10.2012

#### Overall

Overall	Apr 1 thru Jun 30, 2018	To Date
Total Projected Budget from All Sources	N/A	\$534,723.91
Total Budget	\$0.00	\$534,723.91
Total Obligated	\$0.00	\$534,723.91
Total Funds Drawdown	\$8,011.59	\$534,723.91
Program Funds Drawdown	\$8,011.59	\$534,723.91
Program Income Drawdown	\$0.00	\$0.00
Program Income Received	\$0.00	\$0.00
Total Funds Expended	\$8,029.32	\$534,723.91
Harris County	\$8,029.32	\$534,723.91
Most Impacted and Distressed Expended	\$0.00	\$0.00
Match Contributed	\$0.00	\$0.00

### **Activity Description:**

Contractor shall purchase and install two (2) two hundred fifty to five hundred kilowatt (250 - 500 kW) permanently-affixed generators with transfer switches, foundation, enclosure, associated appurtenances, and any other site work associated with construction. Installation of the backup generators will provide an emergency power source to the health clinics during future storm events and allow the clinics to provide continuous health services. Construction shall take place at the Northwest Clinic located at 3737 Dacoma Street and Southeast Clinic located at 5901 Long Drive in Houston, Texas. Improvements shall address a failure to function caused by Hurricane.

### **Location Description:**

Construction shall take place at the Northwest Clinic located at 3737 Dacoma Street and Southeast Clinic located at 5901 Long Drive in Houston, Texas.

### **Activity Progress Narrative:**

Salary Allocations



# **Accomplishments Performance Measures**

	This Report Period	<b>Cumulative Actual Total / Expected</b>
	Total	Total
# of public facilities	0	2/2

# **Beneficiaries Performance Measures**

	Beneficiaries - Area Benefit Census Method			
	Low Mod Total Low/Mod			Low/Mod
# of Persons	0	8384	9316	90.00

LMI%:

# **Activity Locations**

No Activity Locations found.

# **Other Funding Sources Budgeted - Detail**

# No Other Match Funding Sources Found

**Other Funding Sources** 

No Other Funding Sources Found Total Other Funding Sources



Grantee Activity Number: Activity Title:

Act	ivit	iy (	Cate	gory:	
-					

Construction/reconstruction of water/sewer lines or systems

Project Number:

0003

Projected Start Date:

06/15/2012

Benefit Type: Area Benefit (Survey)

National Objective: Urgent Need

Program Income Account: Getunder1000limit\_7.10.2012 Activity Status: Under Way Project Title: NON-HOUSING Projected End Date: 12/31/2018 Completed Activity Actual End Date:

Responsible Organization:

Harris County

Overall	Apr 1 thru Jun 30, 2018	To Date
Total Projected Budget from All Sources	N/A	\$1,945,784.95
Total Budget	\$0.00	\$1,945,784.95
Total Obligated	(\$9,600.00)	\$1,945,784.95
Total Funds Drawdown	\$104,064.95	\$1,661,266.97
Program Funds Drawdown	\$104,064.95	\$1,661,266.97
Program Income Drawdown	\$0.00	\$0.00
Program Income Received	\$0.00	\$0.00
Total Funds Expended	\$247,930.41	\$1,661,266.97
Harris County	\$247,930.41	\$1,661,266.97
Most Impacted and Distressed Expended	\$0.00	\$0.00
Match Contributed	\$0.00	\$0.00

### **Activity Description:**

Contractor shall purchase and install one (1) five hundred to seven hundred fifty kilowatt (500 - 750 kW) permanently-affixed generator with transfer switches, foundation, driveway, awning, and associated appurtenances. Contractor shall also purchase and install one (1) seven hundred to one thousand kilowatt (700 - 1,000 kW) permanently-affixed generator with transfer switches, foundation, driveway, awning, and associated appurtenances, as well as sand blasting and re-coating an existing five hundred thousand gallon (500,000 gal) storage tank, and performing any other site work associated with construction. Installation of the backup generators and rehabilitation of the storage tank will ensure continuous operation of the water plant facilities and uninterrupted water service. Construction shall take place at the following water facility locations in Deer Park, Texas: At the Pasadena Boulevard Storage Tank located at 2200 E. Pasadena Blvd., at the P Street Water Plant located at 427 P Street, and at the Coy Street Water Plant located at 2702 Coy Street. Improvements shall address a failure to function and direct damage caused by Hurricane Ike.

### **Location Description:**

Construction shall take place at the following water facility locations in Deer Park, Texas: At the Pasadena Boulevard Storage Tank located at 2200 E. Pasadena Blvd., at the P Street Water Plant located at 427 P Street, and at the Coy Street Water Plant located at 2702 Coy Street.

### **Activity Progress Narrative:**

Salary Allocations



# **Accomplishments Performance Measures**

	This Report Period	<b>Cumulative Actual Total / Expected</b>
	Total	Total
# of public facilities	0	1/3

# **Beneficiaries Performance Measures**

	Beneficiaries - Area Benefit Survey Method			
	Low	Mod	Total	Low/Mod
# of Persons	0	6889	28115	24.50

## **Activity Locations**

No Activity Locations found.

# Other Funding Sources Budgeted - Detail

### No Other Match Funding Sources Found

#### **Other Funding Sources**

No Other Funding Sources Found Total Other Funding Sources



# DRS220064-1a-McNair HGAC-GLO#12-468-000-6624

#### Activitiy Category:

Construction/reconstruction of water/sewer lines or systems

**Project Number:** 

0003

**Projected Start Date:** 

06/15/2012

**Benefit Type:** Area Benefit (Census)

National Objective: Low/Mod

**Program Income Account:** Getunder1000limit\_7.10.2012

**Activity Status:** Under Way **Project Title:** NON-HOUSING **Projected End Date:** 12/31/2018 **Completed Activity Actual End Date:** 

**Responsible Organization:** Harris County

Overall	Apr 1 thru Jun 30, 2018	To Date
Total Projected Budget from All Sources	N/A	\$177,766.62
Total Budget	\$0.00	\$177,766.62
Total Obligated	(\$21,245.28)	\$177,766.62
Total Funds Drawdown	\$2,485.72	\$177,765.87
Program Funds Drawdown	\$2,485.72	\$177,765.87
Program Income Drawdown	\$0.00	\$0.00
Program Income Received	\$0.00	\$0.00
Total Funds Expended	\$2,503.45	\$177,765.87
Harris County	\$2,503.45	\$177,765.87
Most Impacted and Distressed Expended	\$0.00	\$0.00
Match Contributed	\$0.00	\$0.00

### **Activity Description:**

Contractor shall purchase and install one (1) one hundred to two hundred kilowatt (100 - 200 kW) permanently-affixed generator with transfer switch, enclosure, foundation, associated appurtenances, and perform other site work associated with construction. Installation of the backup generator will ensure continuous operation of the water facility and uninterrupted water service. Construction shall take place at the McNair 1-A Broad Street Water Facility located at 2310 Broad Street in Baytown, Texas. Improvements shall address a failure to function caused by Hurricane Ike.

### **Location Description:**

Construction shall take place at the McNair 1-A Broad Street Water Facility located at 2310 Broad Street in Baytown, Texas.

### **Activity Progress Narrative:**

Salary Allocations

### **Accomplishments Performance Measures**

**This Report Period** Total

**Cumulative Actual Total / Expected** Total





	Beneficiaries - Area Benefit Census Method			l
	Low	Mod	Total	Low/Mod
# of Persons	0	2018	3409	59.20
LMI%:				

# **Activity Locations**

No Activity Locations found.

# **Other Funding Sources Budgeted - Detail**

### No Other Match Funding Sources Found

#### **Other Funding Sources**

No Other Funding Sources Found Total Other Funding Sources





# DRS220064-1b-Southside Place HGAC-GLO#12-468-000-6624

Ame 4 them. Iven 20, 2040

Activitiy Category:	Activity Status:
Construction/reconstruction of water/sewer lines or systems	Under Way
Project Number:	Project Title:
0003	NON-HOUSING
Projected Start Date:	Projected End Date:
06/15/2012	12/31/2018
Benefit Type: Area Benefit (Census)	Completed Activity Actual End Date:
National Objective:	Responsible Organization:
Urgent Need	Harris County

Program Income Account: Getunder1000limit\_7.10.2012

Overall

Overall	Apr 1 thru Jun 30, 2018	To Date
Total Projected Budget from All Sources	N/A	\$331,660.91
Total Budget	\$0.00	\$331,660.91
Total Obligated	\$0.00	\$331,660.91
Total Funds Drawdown	\$4,080.00	\$331,660.91
Program Funds Drawdown	\$4,080.00	\$331,660.91
Program Income Drawdown	\$0.00	\$0.00
Program Income Received	\$0.00	\$0.00
Total Funds Expended	\$4,097.73	\$331,660.91
Harris County	\$4,097.73	\$331,660.91
Most Impacted and Distressed Expended	\$0.00	\$0.00
Match Contributed	\$0.00	\$0.00

### **Activity Description:**

Contractor shall purchase and install one (1) two hundred fifty to five hundred kilowatt (250 - 500 kW) permanently-affixed generator with transfer switch, enclosure, foundation, associated appurtenances, and perform other site work associated with construction. Installation of the backup generator will ensure continuous operation of the wastewater treatment plant and uninterrupted sewage treatment. Construction shall take place at the Southside Place Wastewater Treatment Plant located at 3701 Bellaire Boulevard in Houston, Texas. Improvements shall address a failure to function caused by Hurricane Ike.

### **Location Description:**

Construction shall take place at the Southside Place Wastewater Treatment Plant located at 3701 Bellaire Boulevard in Houston, Texas.

### **Activity Progress Narrative:**

Salary Allocations

### **Accomplishments Performance Measures**

This Report Period Total

Cumulative Actual Total / Expected Total

To Date



	Beneficiaries - Area Benefit Census Method		ł	
	Low	Mod	Total	Low/Mod
# of Persons	0	326	1541	21.16
LMI%:				

## **Activity Locations**

No Activity Locations found.

# **Other Funding Sources Budgeted - Detail**

### No Other Match Funding Sources Found

#### **Other Funding Sources**

No Other Funding Sources Found Total Other Funding Sources



# DRS220064-1b-Sunbelt HGAC-GLO#12-468-000-6624

### Activitiy Category:

Construction/reconstruction of water/sewer lines or systems

**Project Number:** 

0003

Projected Start Date:

06/15/2012

Benefit Type: Area Benefit (Census)

National Objective: Low/Mod

Program Income Account: Getunder1000limit\_7.10.2012 Activity Status: Under Way Project Title: NON-HOUSING Projected End Date: 12/31/2018 Completed Activity Actual End Date:

**Responsible Organization:** Harris County

Harris Cour

Overall	Apr 1 thru Jun 30, 2018	To Date
Total Projected Budget from All Sources	N/A	\$140,324.69
Total Budget	\$0.00	\$140,324.69
Total Obligated	(\$50,556.23)	\$140,324.69
Total Funds Drawdown	\$2,815.77	\$140,324.69
Program Funds Drawdown	\$2,815.77	\$140,324.69
Program Income Drawdown	\$0.00	\$0.00
Program Income Received	\$0.00	\$0.00
Total Funds Expended	\$2,833.50	\$140,324.69
Harris County	\$2,833.50	\$140,324.69
Most Impacted and Distressed Expended	\$0.00	\$0.00
Match Contributed	\$0.00	\$0.00

### **Activity Description:**

Contractor shall purchase and install one (1) twenty-five to one hundred five kilowatt (25 kW- 100 kW) permanently-affixed generator with transfer switch, enclosure, foundation, associated appurtenances, and perform other site work associated with construction. Installation of the backup generator will ensure continuous operation of the lift station and uninterrupted sewage treatment. Construction shall take place at the North Houston Heights Lift Station located at 11426 Hartley Road in Houston, Texas. Improvements shall address a failure to function caused by Hurricane Ike.

### **Location Description:**

Construction shall take place at the North Houston Heights Lift Station located at 11426 Hartley Road in Houston, Texas.

### **Activity Progress Narrative:**

Salary Allocations

### **Accomplishments Performance Measures**

This Report Period Total

Cumulative Actual Total / Expected Total



	Beneficiaries - Area Benefit Census Method		I	
	Low	Mod	Total	Low/Mod
# of Persons	0	1344	2024	66.40
LMI%:				

## **Activity Locations**

No Activity Locations found.

# **Other Funding Sources Budgeted - Detail**

### No Other Match Funding Sources Found

#### **Other Funding Sources**

No Other Funding Sources Found Total Other Funding Sources





# DRS220064-4-Channelview HGAC-GLO#12-468-000-6624

Activitiy Category:	Activity Status:
Construction/reconstruction of streets	Under Way
Project Number:	Project Title:
0003	NON-HOUSING
Projected Start Date:	Projected End Date:
06/15/2012	12/31/2018
Benefit Type: Area Benefit (Census)	Completed Activity Actual End Date:
National Objective:	Responsible Organization:
Urgent Need	Harris County
Program Income Account:	

Getunder1000limit\_7.10.2012

#### Overall

Overall	Apr 1 thru Jun 30, 2018	To Date
Total Projected Budget from All Sources	N/A	\$4,925,247.87
Total Budget	\$0.00	\$4,925,247.87
Total Obligated	(\$7,485.08)	\$4,925,247.87
Total Funds Drawdown	\$22,514.92	\$4,578,321.25
Program Funds Drawdown	\$22,514.92	\$4,578,321.25
Program Income Drawdown	\$0.00	\$0.00
Program Income Received	\$0.00	\$0.00
Total Funds Expended	\$22,532.65	\$4,578,321.25
Harris County	\$22,532.65	\$4,578,321.25
Most Impacted and Distressed Expended	\$0.00	\$0.00
Match Contributed	\$0.00	\$0.00

### **Activity Description:**

Contractor shall perform full depth street reconstruction, along with signing and striping, relocation and adjustment of utilities, signals and appurtenances as needed, and any other site work associated with construction. Proposed improvements will harden, restore, and ensure the function of the road for primary access and emergency vehicle use and reduce flooding. Construction shall take place on Oak Lane from Park Street to Red Bud Street, on Avenue D from Avenue C to Cedar Lane, on Avenue C from HCFCD Facility N104-00-00 to IH-10 (North feeder), on Red Bud Street from Woodland Drive to Woodland Drive on Bear Bayou Drive from Sheldon Road to Park Street, on Woodland Street from Avenue D to dead end, on Avenue C from Dell Dale Street to HCFCD Facility N104-00-00, on Ridlon Street from Becker Street to Woodland Drive and on Wood Street from Sheldon Road to 7,250 feet East of Sheldon Road in Channelview, Texas. Improvements shall address direct damage caused by Hurricane Ike.

### **Location Description:**

Construction shall take place along the following roadways in Channelview, Texas: Oak Lane from Park Street to Red Bud Street, on Avenue D from Avenue C to Cedar Lane, on Avenue C from HCFCD Facility N104-00-00 to IH-10 (North feeder), on Red Bud Street from Woodland Drive to Woodland Drive on Bear Bayou Drive from Sheldon Road to Park Street, on Woodland Street from Avenue D to dead end, on Avenue C from Dell Dale Street to HCFCD Facility N104-00-00, on Ridlon Street from Becker Street to Woodland Drive and on Wood Street from Sheldon Road to 7,250 feet East of Sheldon Road in Channelview, Texas

### **Activity Progress Narrative:**



Salary Allocations

# **Accomplishments Performance Measures**

	This Report Period	Cumulative Actual Total / Expected
	Total	Total
# of Linear feet of Public	0	43549/43549

### **Beneficiaries Performance Measures**

	Beneficiaries - Area Benefit Census Method		ł	
	Low	Mod	Total	Low/Mod
# of Persons	0	5164	11854	43.56
LMI%:				

# **Activity Locations**

No Activity Locations found.

# **Other Funding Sources Budgeted - Detail**

### No Other Match Funding Sources Found

#### **Other Funding Sources**

No Other Funding Sources Found Total Other Funding Sources



# DRS220064-4-Cloverleaf HGAC-GLO#12-468-000-6624

Activitiy Category:	Activity Status:
Construction/reconstruction of streets	Under Way
Project Number:	Project Title:
0003	NON-HOUSING
Projected Start Date:	Projected End Date:
06/15/2012	12/31/2018
<b>Benefit Type:</b> Area Benefit (Census)	Completed Activity Actual End Date:
National Objective:	Responsible Organization:
Low/Mod	Harris County
Program Income Account:	

Overall	Apr 1 thru Jun 30, 2018	To Date
Total Projected Budget from All Sources	N/A	\$2,086,825.15
Total Budget	\$0.00	\$2,086,825.15
Total Obligated	(\$1,129,928.82)	\$2,086,825.15
Total Funds Drawdown	\$2,875.04	\$1,999,805.75
Program Funds Drawdown	\$2,875.04	\$1,999,805.75
Program Income Drawdown	\$0.00	\$0.00
Program Income Received	\$0.00	\$0.00
Total Funds Expended	\$2,892.78	\$1,999,805.75
Harris County	\$2,892.78	\$1,999,805.75
Most Impacted and Distressed Expended	\$0.00	\$0.00
Match Contributed	\$0.00	\$0.00

### Activity Description:

Getunder1000limit\_7.10.2012

Contractor shall perform full depth street reconstruction, along with signing and striping, relocation and adjustment of utilities, signals and appurtenances as needed, as well as any other site work associated with construction. Proposed improvements will harden, restore, and ensure the function of the road for primary access and emergency vehicle service. Construction shall take place on Hollywood Street from IH-10 to South intersection of Garber Lane, on Hollywood Street from North intersection of Bandera Street to 200 feet North of Alderson Street, on Beacon Street from IH-10 to South intersection of Bandera Street, on Beacon Street from North intersection of Garber Lane to South intersection of Bandera Street, on Beacon Street from North intersection of Bandera Street, on Nadolney Street from North intersection of Bandera Street, on Nadolney Street from North intersection of Bandera Street, on Nadolney Street from North intersection of Corpus Christi Street to South intersection of Corpus Christi Street, on Nadolney Street from North intersection of Corpus Christi Street, on Street from Market Street to 200 feet North of Alderson Street in Cloverleaf, Texas. Improvements shall address direct damage caused by Hurricane Ike.

### **Location Description:**

Construction shall take place along the following roadways in Cloverleaf, Texas: on Hollywood Street from IH-10 to South intersection of Garber Lane, on Hollywood Street from North intersection of Bandera Street to 200 feet North of Alderson Street, on Beacon Street from IH-10 to South intersection of Garber Lane, on Beacon Street from North intersection of Garber Lane to South intersection of Bandera Street, on Beacon Street from IH-10 to South intersection of Hershe Street, on Nadolney Street from IH-10 to South intersection of Bandera Street, on Nadolney Street from North intersection of Bandera Street from North intersection of Corpus Christi Street, on Nadolney Street from North intersection of Corpus Christi Street to South intersection of Hollypark Drive,



and on Barbara Mae Street from Market Street to 200 feet North of Alderson Street in Cloverleaf, Texas.

### Activity Progress Narrative:

Salary Allocations

### **Accomplishments Performance Measures**

	This Report Period	Cumulative Actual Total / Expected
	Total	Total
# of Linear feet of Public	0	21604/21064

# **Beneficiaries Performance Measures**

	Beneficiari	<b>Beneficiaries - Area Benefit Census Method</b>			
	Low	Mod	Total	Low/Mod	
# of Persons	0	8574	11993	71.49	
LMI%:					

# **Activity Locations**

No Activity Locations found.

# **Other Funding Sources Budgeted - Detail**

### No Other Match Funding Sources Found

#### **Other Funding Sources**

No Other Funding Sources Found Total Other Funding Sources





# DRS220064-4-Cloverleaf Phase II HGAC-GLO#12-468-000-6624

Activitiy Category:	Activity Status:
Construction/reconstruction of streets	Under Way
Project Number:	Project Title:
0003	NON-HOUSING
Projected Start Date:	Projected End Date:
06/15/2012	12/31/2018
<b>Benefit Type:</b> Area Benefit (Survey)	Completed Activity Actual End Date:
National Objective:	Responsible Organization:
Low/Mod	Harris County

Overall Total Projected Budget from All Sources	<b>Apr 1 thru Jun 30, 2018</b> N/A	<b>To Date</b> \$3,795,533.96
Total Budget	\$0.00	\$3,795,533.96
Total Obligated	(\$707,869.01)	\$3,795,533.96
Total Funds Drawdown	\$25,529.99	\$3,795,532.18
Program Funds Drawdown	\$25,529.99	\$3,795,532.18
Program Income Drawdown	\$0.00	\$0.00
Program Income Received	\$0.00	\$0.00
Total Funds Expended	\$25,547.72	\$3,795,532.18
Harris County	\$25,547.72	\$3,795,532.18
Most Impacted and Distressed Expended	\$0.00	\$0.00
Match Contributed	\$0.00	\$0.00

### Activity Description:

Contractor shall perform full depth street reconstruction, along with signing and striping, relocation and adjustment of utilities, signals and appurtenances as needed, as well as any other site work associated with construction. Proposed improvements will harden, restore, and ensure the function of the road for primary access and emergency vechicle use. Construction shall take place along the following locations in Cloverleaf, Texas: Frankie Blvd, Beacon St., Cloverleaf, Nancy Rose, Manor, Nimitz, Muscatine, McNair, Garber. Improvements shall address a failure to function caused by Hurricane.

## **Location Description:**

Construction shall take place along the following locations in Cloverleaf, Texas: Frankie Blvd from IH-10 to 200ft N of Alderson; Beacon St. from Hershe St to Chorpus Christi and from Force to Alderson; Cloverleaf from IH-10 to 200ft N ofAlderson; Nancy Rose from IH-10 to N Alderson; Manor from IH-10 to Channel to 110-00-00; Nimitz from Evanston to 649' East of Manor; Muscatine from Ironwood to 649' East of Manor; McNair from 30' W of Ironwood to 649' East of Manor; Garber from Ironwood to 649' East of Manor.

### **Activity Progress Narrative:**



	This Report Period	Cumulative Actual Total / Expected
	Total	Total
# of Linear feet of Public	0	53692/53692

**Beneficiaries Performance Measures** 

Beneficia	Beneficiaries - Area Benefit Survey Method			
Low	/	Mod	Total	Low/Mod
(	)	9825	13920	70.58

# **Activity Locations**

# of Persons

No Activity Locations found.

# **Other Funding Sources Budgeted - Detail**

# No Other Match Funding Sources Found

#### **Other Funding Sources**

No Other Funding Sources Found Total Other Funding Sources



# DRS220064-4-Cloverleaf Phase III HGAC-GLO#12-468-000-6624

Activitiy Category:	Activity Status:
Construction/reconstruction of streets	Under Way
Project Number:	Project Title:
0003	NON-HOUSING
Projected Start Date:	Projected End Date:
04/25/2018	12/18/2018
Benefit Type: Area Benefit (Census)	Completed Activity Actual End Date:
National Objective:	Responsible Organization:
Low/Mod	Harris County

Overall	Apr 1 thru Jun 30, 2018	To Date
Total Projected Budget from All Sources	N/A	\$2,732,263.77
Total Budget	\$2,732,263.77	\$2,732,263.77
Total Obligated	\$2,732,263.77	\$2,732,263.77
Total Funds Drawdown	\$0.00	\$0.00
Program Funds Drawdown	\$0.00	\$0.00
Program Income Drawdown	\$0.00	\$0.00
Program Income Received	\$0.00	\$0.00
Total Funds Expended	\$0.00	\$0.00
Most Impacted and Distressed Expended	\$0.00	\$0.00
Match Contributed	\$0.00	\$0.00

### **Activity Description:**

Grantee shall perform full depth street reconstruction, along with signing and striping, relocation and adjustment of utilities, signals and appurtenances as needed, as well as any other site work associated with construction. Proposed improvements will harden, restore, and ensure the function of the road for primary access and emergency vehicle use. These activities shall benefit thirteen thousand nine hundred twenty (13,920) persons, of which nine thousand eight hundred twenty five (9,825), or seventy percent (70%), are of low to moderate income.

## **Location Description:**

Construction shall take place along the following locations in Cloverleaf, Texas: On: Renault From: Ironwood To: 649' E of Manor - Linear Feet 6653. On: Dancum From: Ironwood To: 649' E of Manor - Linear Feet 6653. On: Bonham From: Ironwood To: 649' E of Manor - Linear Feet 1953. On: Bonham From: Beacon To: 649' E of Manor - Linear Feet 4065. On: Bandera From: Ironwood To: 649' E of Manor - Linear Feet 6494. On: Greenville From: Ironwood To: 649' E of Manor - Linear Feet 6653

## **Activity Progress Narrative:**



	This Report Period	Cumulative Actual Total / Expected
	Total	Total
# of Linear feet of Public	0	0/32471

## **Beneficiaries Performance Measures**

	Beneficiaries - Area Benefit Census Method			
	Low	Mod	Total	Low/Mod
# of Persons	0	9825	13920	70.58

LMI%:

# **Activity Locations**

No Activity Locations found.

# **Other Funding Sources Budgeted - Detail**

# No Other Match Funding Sources Found

**Other Funding Sources** 

No Other Funding Sources Found Total Other Funding Sources



# DRS220064-4-Oakwilde HGAC-GLO#12-468-000-6624

Activitiy Category:	Activity Status:
Construction/reconstruction of streets	Under Way
Project Number:	Project Title:
0003	NON-HOUSING
Projected Start Date:	Projected End Date:
06/15/2012	12/31/2018
Benefit Type: Area Benefit (Survey)	Completed Activity Actual End Date:
National Objective:	Responsible Organization:
Low/Mod	Harris County

**Program Income Account:** Getunder1000limit\_7.10.2012

Apr 1 thru Jun 30, 2018	To Date
N/A	\$3,491,929.51
\$0.00	\$3,491,929.51
(\$6,955.42)	\$3,491,929.51
\$23,044.58	\$3,218,933.56
\$23,044.58	\$3,218,933.56
\$0.00	\$0.00
\$0.00	\$0.00
\$23,062.31	\$3,218,933.56
\$23,062.31	\$3,218,933.56
\$0.00	\$0.00
\$0.00	\$0.00
	N/A \$0.00 (\$6,955.42) \$23,044.58 \$23,044.58 \$0.00 \$0.00 \$23,062.31 \$23,062.31 \$0.00

## **Activity Description:**

Contractor shall perform full depth street reconstruction, along with signing and striping, relocation and adjustment of utilities, signals and other appurtenances as needed, and any other site work associated with construction. Proposed improvements will harden, restore, and ensure the function of the road for primary access and emergency vehicle use and reduce flooding. Construction shall take place on Innsbury Drive from Shady Lane to dead end, on Kowis Street from Somerset Lane to Shady Lane, on Lone Oak Road from Aldine Westfield Road to Somerset Lane, on Maymount Lane from Bea Crest Street to Wardmont Street, on Shady Lane from Kowis Street to Little York Road, on Mohawk Street from Royal Pine Drive to Foy Lane, on Hartwick Road from Ruby Rose Street to Fishel Street, on Hartley Road from Castledale Drive to Mooney Lane, on Cromwell Street from Aldine Westfiled Road to Seven Mile Lane, on Brea Crest Street from Royal Pine Drive to Foy Lane, on Brea Crest Street from Marymount Lane to Somerset Lane, on Mooney Road from Marymount Lane to Somerset Lane, on Seven Mile Lane from Brea Crest Street to Wardmont Street, on Brea Crest Street from Innsbury Drive to Shady Lane, on Bertrand Street from Aldine Westfield Street to Rechelle Street, on Sunny Drive from Marymount Lane to Innsbury Drive, on Hurlington Street from Royal Pine Drive to Foy Lane, on Hopper Street from Seven Mile Lane to Foy Lane, on Somerset Lane from Seven Mile Lane to Wardmont Street, on Somerset Lane from Lone Oak Road to Little York Road, on Mooney Road from Innsbury Drive to Shady Lane, on Trenton Road from Somerset Lane to Shady Lane, on Wardmont Street form Marymount Lane to Shady Lane, and on Warwick Road from Seven Mile Lane to Shady Lane in Oakwilde, Texas. Improvements shall address direct damage caused by Hurricane Ike.

## **Location Description:**

Construction shall take place along the following roadways in Oakwilde, Texas: on Innsbury Drive from Shady Lane to dead end, on Kowis Street from Somerset Lane to Shady Lane, on Lone Oak Road from Aldine Westfield Road to



Somerset Lane, on Maymount Lane from Bea Crest Street to Wardmont Street, on Shady Lane from Kowis Street to Little York Road, on Mohawk Street from Royal Pine Drive to Foy Lane, on Hartwick Road from Ruby Rose Street to Fishel Street, on Hartley Road from Castledale Drive to Mooney Lane, on Cromwell Street from Aldine Westfiled Road to Seven Mile Lane, on Brea Crest Street from Royal Pine Drive to Foy Lane, on Brea Crest Street from Marymount Lane to Somerset Lane, on Mooney Road from Marymount Lane to Somerset Lane, on Seven Mile Lane from Brea Crest Street to Wardmont Street, on Brea Crest Street from Innsbury Drive to Shady Lane, on Bertrand Street from Aldine Westfield Street to Rechelle Street, on Sunny Drive from Marymount Lane to Innsbury Drive, on Hurlington Street from Royal Pine Drive to Foy Lane, on Hopper Street from Seven Mile Lane to Foy Lane, on Somerset Lane from Seven Mile Lane to Wardmont Street, on Somerset Lane from Lone Oak Road to Little York Road, on Mooney Road from Innsbury Drive to Shady Lane, on Trenton Road from Somerset Lane to Shady Lane, on Wardmont Street form Marymount Lane to Shady Lane, and on Warwick Road from Seven Mile Lane to Shady Lane.

#### **Activity Progress Narrative:**

Salary Allocations

### **Accomplishments Performance Measures**

	This Report Period	Cumulative Actual Total / Expected
	Total	Total
# of Linear feet of Public	0	31815/31815

# **Beneficiaries Performance Measures**

	Beneficiaries - Area Benefit Survey Method			
	Low	Mod	Total	Low/Mod
# of Persons	0	8797	12319	71.41

### **Activity Locations**

No Activity Locations found.

## **Other Funding Sources Budgeted - Detail**

### No Other Match Funding Sources Found

**Other Funding Sources** 

No Other Funding Sources Found Total Other Funding Sources



# DRS220064-4-Shoreacres HGAC-GLO#12-468-000-6624

Activitiy Category:	Activity Status:
Construction/reconstruction of streets	Under Way
Project Number:	Project Title:
0003	NON-HOUSING
Projected Start Date:	Projected End Date:
06/15/2012	12/31/2018
Benefit Type: Area Benefit (Census)	Completed Activity Actual End Date:
National Objective:	Responsible Organization:
Urgent Need	Harris County

**Overall** Apr 1 thru Jun 30, 2018 **To Date Total Projected Budget from All Sources** N/A \$2,427,909.47 \$2,427,909.47 **Total Budget** \$0.00 **Total Obligated** (\$6,578.45)\$2,427,909.47 **Total Funds Drawdown** \$44,218.52 \$2,393,291.64 \$44,218.52 \$2,393,291.64 **Program Funds Drawdown Program Income Drawdown** \$0.00 \$0.00 **Program Income Received** \$0.00 \$0.00 **Total Funds Expended** \$44,236.25 \$2,393,291.64 Harris County \$44.236.25 \$2,393,291.64 Most Impacted and Distressed Expended \$0.00 \$0.00 Match Contributed \$0.00 \$0.00

## **Activity Description:**

Program Income Account: Getunder1000limit\_7.10.2012

Contractor shall perform full depth street reconstruction, along with signing and striping, and Contractor shall perform full depth street reconstruction, along with signing and striping, and miscellaneous drainage improvements, relocation and adjustment of utilities, signals and appurtenances as needed, as well as any other site work associated with construction. Proposed improvements will harden, restore, and ensure the function of the road for primary access and emergency vehicle service, and to reduce flooding. Construction shall take place on South Country Club Drive from Bayou Drive to Centre Avenue; on Park Lane from Shadylawn Avenue to Baywood Avenue; on Park Circle from Shoreacres Boulevard to Shadylawn Avenue, on South Country Club Drive from Centre Avenue to Shoreacres Boulevard, on Forest Avenue from North Country Club Drive (also called West Bayou Drive) to Centre Avenue, on Meadowlawn Avenue from Byway Avenue to Broadway Street, on East Country Club Drive from Fairfield Avenue to Forest Avenue, on Centre Avenue from Shoreacres Boulevard to South Country Club Drive from Fairfield Avenue to Forest Avenue, on Meadowlawn Avenue from Byway Avenue to Forest Avenue, on Meadowlawn Avenue from Shoreacres Boulevard to 1,074 feet north of Shoreacres Boulevard in Shoreacres, Texas. Improvements shall address direct damage caused by Hurricane Ike.

## **Location Description:**

Construction shall take place along the following roadways in Shoreacres, Texas: on South Country Club Drive from Bayou Drive to Centre Avenue; on Park Lane from Shadylawn Avenue to Baywood Avenue; on Park Circle from Shoreacres Boulevard to Shadylawn Avenue, on South Country Club Drive from Centre Avenue to Shoreacres Boulevard, on Forest Avenue from Byway Avenue to Westview Street, on Forest Avenue from 261 feet west of Byway Avenue to Byway Avenue, on Forest Avenue from North Country Club Drive (also called West Bayou Drive) to Centre



Avenue, on Meadowlawn Avenue from Westview Street to Byway Avenue, on Meadowlawn Avenue from Byway Avenue to Broadway Street, on East Country Club Drive from Fairfield Avenue to Forest Avenue, on Centre Avenue from Shoreacres Boulevard to South Country Club Drive, and on Byway Avenue from Shoreacres Boulevard to 1,074 feet north of Shoreacres Boulevard.

#### **Activity Progress Narrative:**

Salary Allocations

#### **Accomplishments Performance Measures**

	This Report Period	Cumulative Actual Total / Expected
	Total	Total
# of Linear feet of Public	0	11970/11870

### **Beneficiaries Performance Measures**

	Beneficiaries - Area Benefit Census Method			
	Low	Mod	Total	Low/Mod
# of Persons	0	210	1109	18.94
LMI%:				

## **Activity Locations**

No Activity Locations found.

## **Other Funding Sources Budgeted - Detail**

### No Other Match Funding Sources Found

**Other Funding Sources** 

No Other Funding Sources Found Total Other Funding Sources



# DRS220064-4-Washburn Tunnel HGAC-GLO#12-468-000-6624

Activitiy Category:	Activity Status:
Construction/reconstruction of streets	Under Way
Project Number:	Project Title:
0003	NON-HOUSING
Projected Start Date:	Projected End Date:
06/15/2012	12/31/2018
Benefit Type: Area Benefit (Survey)	Completed Activity Actual End Date:
National Objective:	Responsible Organization:
Low/Mod	Harris County
Program Income Account:	

Apr 1 thru Jun 30, 2018 To Date **Overall Total Projected Budget from All Sources** N/A \$5,706,638.08 **Total Budget** \$0.00 \$5,706,638.08 **Total Obligated** (\$437,874.88) \$5,706,638.08 **Total Funds Drawdown** \$87,498.72 \$5,498,812.25 Program Funds Drawdown \$87,498,72 \$5,498,812.25 **Program Income Drawdown** \$0.00 \$0.00 **Program Income Received** \$0.00 \$0.00 **Total Funds Expended** \$89,046.46 \$5,498,812.25 Harris County \$89.046.46 \$5,498,812.25 \$0.00 Most Impacted and Distressed Expended \$0.00 Match Contributed \$0.00 \$0.00

## **Activity Description:**

Getunder1000limit\_7.10.2012

Contractor shall perform approximately nine thousand four hundred linear feet (9,400 L.F.) of street reconstruction, and perform concrete repairs/patches along the walls of the existing Washburn Tunnel. Construction shall take place along the following roadways in Pasadena, Texas: On North Roundabout at the intersection of Clinton Drive and Federal Road; on South Roundabout at Confluence of Red Bluff Road, North Shaver Street, and Richey Street; on North Shaver Road from South Roundabout to West Pitts Avenue; on North Shaver Access Road from South Roundabout to Ship Channel; on Red Bluff trom Witler to South Roundabout; and at the Washburn Tunnel Facility from South tunnel entrance to North tunnel entrance. Additionally, Contractor shall purchase and install two (2) one hundred to one hundred fifty kilowatt (100 - 150 kW) generators with transfer switch, fuel tank, foundation and enclosure, and perform any other site work associated with construction. Construction shall take place at the North Richey Street Pump House and the Red Bluff Drive Pump House in Pasadena, Texas. Proposed improvements will harden, restore, and ensure the function of the road and tunnel for primary access and emergency vehicle use. Improvements shall address a failure to function and direct damage caused by Hurricane Ike.

## **Location Description:**

Construction shall take place along the following roadways in Pasadena, Texas: On North Roundabout at the intersection of Clinton Drive and Federal Road for approx. 2,009 I.f.; on South Roundabout at Confluence of Red Bluff Road, North Shaver Street, and Richey Street for approx. 2,233 I.f.; on North Shaver Road from South Roundabout to West Pitts Avenue for approx. 950 I.f; on North Shaver Access Road from South Roundabout to Ship Channel for approx.2,000 I.f.; on Red Bluff trom Witler to South Roundabout for approx. 2,200 I.f.; and at the Washburn Tunnel Facility for concrete walls and lighting system repair from South tunnel entrance to North tunnel entrance (1 Public Facility). Additionally, Construction shall take place for generators at the North Richey Street



Pump House and the Red Bluff Drive Pump House (2 Public Facilities) in Pasadena, Texas.

### Activity Progress Narrative:

Salary Allocations

### **Accomplishments Performance Measures**

	This Report Period	Cumulative Actual Total / Expected
	Total	Total
# of Linear feet of Public	0	9392/9392

# **Beneficiaries Performance Measures**

	Beneficiaries - Area Benefit Survey Method			
	Low	Mod	Total	Low/Mod
# of Persons	0	51890	76102	68.18
Activity Locations				
No Activity Locations found.				

# **Other Funding Sources Budgeted - Detail**

### No Other Match Funding Sources Found

Other Funding Sources No Other Funding Sources Found Total Other Funding Sources





# DRS220064-5-Farrington HGAC-GLO#12-468-000-6624

Activitiy Category:	Activity Status:
Construction/reconstruction of streets	Under Way
Project Number:	Project Title:
0003	NON-HOUSING
Projected Start Date:	Projected End Date:
06/15/2012	12/31/2018
<b>Benefit Type:</b> Area Benefit (Census)	Completed Activity Actual End Date:
National Objective:	Responsible Organization:
Urgent Need	Harris County
Program Income Account:	

Overall	Apr 1 thru Jun 30, 2018	To Date
Total Projected Budget from All Sources	N/A	\$3,482,643.26
Total Budget	\$0.00	\$3,482,643.26
Total Obligated	(\$9,517.67)	\$3,482,643.26
Total Funds Drawdown	\$89,800.13	\$3,481,859.92
Program Funds Drawdown	\$89,800.13	\$3,481,859.92
Program Income Drawdown	\$0.00	\$0.00
Program Income Received	\$0.00	\$0.00
Total Funds Expended	\$89,817.86	\$3,481,859.92
Harris County	\$89,817.86	\$3,481,859.92
Most Impacted and Distressed Expended	\$0.00	\$0.00
Match Contributed	\$0.00	\$0.00

## Activity Description:

Getunder1000limit\_7.10.2012

Contractor shall purchase and install storm sewer pipe, inlets, and manholes associated with Harris County Flood Control District facilities B106-00-00 and B106-02-00. Contractor shall also perform full depth pavement reconstruction, signing and striping, and perform site work associated with construction along approximately four thousand seven hundred fifty linear feet (4,750 LF) of the existing roadway (Farrington Street). Proposed improvements will harden the road, ensure proper conveyance of storm water and reduce flooding. Construction shall take place on Farrington Street from Spencer Highway to Fairmont Parkway in La Porte, Texas. Improvements shall address a failure to function caused by Hurricane Ike. (DREF Eligibility: Category C - Individual Mitigation Measure)

## **Location Description:**

Construction shall take place on Farrington Street from Spencer Highway to Fairmont Parkway in La Porte, Texas.

## **Activity Progress Narrative:**



	This Report Period	Cumulative Actual Total / Expected
	Total	Total
# of Linear feet of Public	0	4750/4750
Activity funds eligible for DREF	0	0/3519134

# **Beneficiaries Performance Measures**

	Beneficiaries - Area Benefit Census Method			
	Low	Mod	Total	Low/Mod
# of Persons	0	2190	12652	17.31
LMI%:				

# **Activity Locations**

No Activity Locations found.

# **Other Funding Sources Budgeted - Detail**

# No Other Match Funding Sources Found

#### **Other Funding Sources**

No Other Funding Sources Found Total Other Funding Sources



#### Activitiy Category:

Construction/reconstruction of streets

Project Number: 0003

Projected Start Date:

06/15/2012

Benefit Type: Area Benefit (Survey)

National Objective: Low/Mod

Program Income Account: Getunder1000limit\_7.10.2012

# DRS220064-5-Freeport HGAC-GLO#12-468-000-6624

Activity Status: Under Way Project Title: NON-HOUSING Projected End Date: 12/31/2018 Completed Activity Actual End Date:

**Responsible Organization:** Harris County

Overall	Apr 1 thru Jun 30, 2018	To Date
Total Projected Budget from All Sources	N/A	\$14,149,440.72
Total Budget	\$0.00	\$14,149,440.72
Total Obligated	(\$1,282,509.24)	\$14,149,440.72
Total Funds Drawdown	\$166,908.86	\$13,988,584.96
Program Funds Drawdown	\$166,908.86	\$13,988,584.96
Program Income Drawdown	\$0.00	\$0.00
Program Income Received	\$0.00	\$0.00
Total Funds Expended	\$166,926.60	\$13,988,584.96
Harris County	\$166,926.60	\$13,988,584.96
Most Impacted and Distressed Expended	\$0.00	\$0.00
Match Contributed	\$0.00	\$0.00

# **Activity Description:**

Contractor shall perform miscellaneous drainage improvements and street reconstruction along Freeport Street, relocation and adjustments of utilities, signals and appurtenances as needed, along with associated striping/signage and traffic signal modifications. Contractor shall re-grade ditches and make channel improvements within the Harris County Flood Control District (HCFCD), along with associated culvert replacement, pavement repair, and any other site work associated with construction. Proposed improvements will ensure proper conveyance of storm water, increase the capacity of the drainage ditches, and reduce flooding. Construction shall take place on Freeport Street from IH-10 to Hollypark Street; on Freeport Street from Woodforest Boulevard to Uvalde Street; on Bandera Street from Freeport Street to Ironwood Boulevard; on Bandera Street from Hollywood Street to Freeport Street; on Foxford Way from Freeport Street to N110-02-00; on Corpus Christi Street from Freeport Street to P103-00-00; on Garber Lane from Hollywood Street to P102-00-00; on Frankie Street from Hershe Street to Nimitz Street; on Beacon Street from Hershe Street to Muscatine Street; on Hollywood Street from Hershe Street to Greenville Street; on Hollywood Street from McNair Street to Muscatine Street; on Brownwood Street from Frankie Street to Four Hundred Linear Feet (400 I.f.) East of Hollywood Street; on Greenville Street from Frankie Street to Hollywood Street; on Duncum Street from Beacon Street to Hollywood Street; on Renault Street from Frankie Street to Four Hundred Linear Feet (400 I.f.) East of Hollywood Street; on McNair Street from Beacon Street to Hollywood Street; on Ironwood Street from Bandera Street to Two Hundred Ninety Linear Feet (290 I.f.) North of Waxahachie Street; on HCFCD Channel P103-00-0from Force Street to Hillsboro Street; on Hollywood Street from Greenville Street to McNair Street: Culvert on HCFCD Stream P102-00-00 at Bonham Street Crossing; Culvert on HCFCD Stream P102-00-00 at Bandera Street Crossing; Culvert on HCFCD Stream P102-00-00 at Greenville Street Crossing; Culvert on HCFCD Stream P102-00-00 at Brownwood Street Crossing; Culvert on HCFCD Stream P102-00-00 at Hershe Street Crossing; Culvert on HCFCD Stream P102-00-00 at Frankie Street Crossing;



Culvert on HCFCD Stream P103-00-00 at Force Street Crossing; Culvert on HCFCD Stream P103-00-00 at Corpus Christi Street Crossing; Culvert on HCFCD Stream N110-02-00 from Woodforest Blvd to Holly Park Drive; Culvert on HCFCD Stream N110-00-00 at Nadolney Street Crossing; Culvert on HCFCD Stream N111-00-00 at Sevenhampton Street Crossing; an Culvert on HCFCD Stream N111-00-00 at St. Finans Way Crossing in Cloverleaf, Texas. Improvements shall address a failure to function caused by Hurricane Ike. (DREF Eligibility: Category C - Individual Mitigation Measure)

### **Location Description:**

Construction shall take place along the following roadways in Cloverleaf, Texas: on Freeport Street from IH-10 to Hollypark Street; on Freeport Street from Woodforest Boulevard to Uvalde Street; on Bandera Street from Freeport Street to Ironwood Boulevard; on Bandera Street from Hollywood Street to Freeport Street; on Foxford Way from Freeport Street to N110-02-00; on Corpus Christi Street from Freeport Street to P103-00-00; on Garber Lane from Hollywood Street to P102-00-00; on Frankie Street from Hershe Street to Nimitz Street; on Beacon Street from Hershe Street to Muscatine Street; on Hollywood Street from Hershe Street to Greenville Street; on Hollywood Street from McNair Street to Muscatine Street; on Brownwood Street from Frankie Street to Four Hundred Linear Feet (400 I.f.) East of Hollywood Street; on Greenville Street from Frankie Street to Hollywood Street; on Duncum Street from Beacon Street to Hollywood Street; on Renault Street from Frankie Street to Four Hundred Linear Feet (400 l.f.) East of Hollywood Street; on McNair Street from Beacon Street to Hollywood Street; on Ironwood Street from Bandera Street to Two Hundred Ninety Linear Feet (290 I.f.) North of Waxahachie Street; on HCFCD Channel P103-00-Ofrom Force Street to Hillsboro Street; on Hollywood Street from Greenville Street to McNair Street; Culvert on HCFCD Stream P102-00-00 at Bonham Street Crossing; Culvert on HCFCD Stream P102-00-00 at Bandera Street Crossing; Culvert on HCFCD Stream P102-00-00 at Greenville Street Crossing; Culvert on HCFCD Stream P102-00-00 at Brownwood Street Crossing; Culvert on HCFCD Stream P102-00-00 at Hershe Street Crossing; Culvert on HCFCD Stream P102-00-00 at Frankie Street Crossing; Culvert on HCFCD Stream P103-00-00 at Force Street Crossing; Culvert on HCFCD Stream P103-00-00 at Corpus Christi Street Crossing; Culvert on HCFCD Stream N110-00-00 at Freeport Street Crossing; Culvert on HCFCD Stream N110-02-00 from Woodforest Blvd to Holly Park Drive; Culvert on HCFCD Stream N110-00-00 at Nadolney Street Crossing; Culvert on HCFCD Stream N111-00-00 at Sevenhampton Street Crossing; an Culvert on HCFCD Stream N111-00-00 at St. Finans Way Crossing.

## **Activity Progress Narrative:**

Salary Allocations

## Accomplishments Performance Measures

	This Report Period	Cumulative Actual Total / Expected
	Total	Total
# of Linear feet of Public	0	56645/56645
Activity funds eligible for DREF	0	0/16765100

## **Beneficiaries Performance Measures**

	Low	Mod		Low/Mod
# of Persons	0	13001	23504	55.31
Activity Locations				

No Activity Locations found.

# Other Funding Sources Budgeted - Detail

## No Other Match Funding Sources Found

**Beneficiaries - Area Benefit Survey Method** 



#### **Other Funding Sources**

No Other Funding Sources Found Total Other Funding Sources



# DRS220064-5-Galena Park HGAC-GLO#12-468-000-6624

Activitiy Category:	Activity Status:
Construction/reconstruction of streets	Under Way
Project Number:	Project Title:
0003	NON-HOUSING
Projected Start Date:	Projected End Date:
06/15/2012	12/31/2018
<b>Benefit Type:</b> Area Benefit (Census)	Completed Activity Actual End Date:
National Objective:	Responsible Organization:
Low/Mod	Harris County
Program Income Account:	

**Overall** Apr 1 thru Jun 30, 2018 **To Date** \$643,040.39 **Total Projected Budget from All Sources** N/A **Total Budget** \$0.00 \$643,040.39 **Total Obligated** (\$152,383.53) \$643,040.39 **Total Funds Drawdown** \$13,858.52 \$643,040.39 **Program Funds Drawdown** \$13,858.52 \$643,040.39 **Program Income Drawdown** \$0.00 \$0.00 **Program Income Received** \$0.00 \$0.00 **Total Funds Expended** \$13,876.25 \$643,040.39 Harris County \$13,876.25 \$643,040.39 \$0.00 \$0.00 Most Impacted and Distressed Expended Match Contributed \$0.00 \$0.00

### **Activity Description:**

Getunder1000limit\_7.10.2012

Contractor shall install a new storm sewer system, drainage inlets and manholes, repair pavement, modify shoulders, install signing and striping, and perform site work associated with construction on approximately one thousand two hundred linear feet (1,200 LF) of roadway. Proposed improvements will ensure proper conveyance of storm water and significantly reduce flooding. Construction shall take place on Clinton Drive from North Main Street to Keene Street in Galena Park, Texas. Improvements shall address a failure to function caused by Hurricane Ike. (DREF Eligibility: Category C - Individual Mitigation Measure)

### **Location Description:**

Construction shall take place on Clinton Drive from North Main Street to Keene Street in Galena Park, Texas.

#### **Activity Progress Narrative:**

Salary Allocations

### **Accomplishments Performance Measures**

This Report Period Total Cumulative Actual Total / Expected Total



# of Linear feet of Public	0	1200/1200
Activity funds eligible for DREF	0	0/780997

# **Beneficiaries Performance Measures**

	Beneficiaries - Area Benefit Census Method			
	Low	Mod	Total	Low/Mod
# of Persons	0	3989	5731	69.60
LMI%:				

# **Activity Locations**

No Activity Locations found.

# **Other Funding Sources Budgeted - Detail**

# No Other Match Funding Sources Found

#### **Other Funding Sources**

No Other Funding Sources Found Total Other Funding Sources



Activitiy Category:
Acquisition, construction, reconstruction of public facilities
Project Number:
0003
Projected Start Date:
06/15/2012
Benefit Type: Area Benefit (Survey)
National Objective:
Low/Mod
Brogrom Income Accounts

**Activity Status:** Under Way **Project Title:** NON-HOUSING **Projected End Date:** 12/31/2018 **Completed Activity Actual End Date:** 

**Responsible Organization:** Harris County

**Program Income Account:** Getunder1000limit\_7.10.2012

#### Overall

Overall	Apr 1 thru Jun 30, 2018	To Date
Total Projected Budget from All Sources	N/A	\$309,145.09
Total Budget	\$0.00	\$309,145.09
Total Obligated	(\$3,911.82)	\$309,145.09
Total Funds Drawdown	\$19,235.48	\$309,145.09
Program Funds Drawdown	\$19,235.48	\$309,145.09
Program Income Drawdown	\$0.00	\$0.00
Program Income Received	\$0.00	\$0.00
Total Funds Expended	\$19,253.21	\$309,145.09
Harris County	\$19,253.21	\$309,145.09
Most Impacted and Distressed Expended	\$0.00	\$0.00
Match Contributed	\$0.00	\$0.00

### **Activity Description:**

Contractor shall purchase and install wind-rated coiling storm-resistant doors/windows, and associated appurtenances at eight (8) community center locations. Installation of the storm-resistant doors/windows will address a failure of the affected buildings by preventing high winds, rain, and debris from damaging the interiors of the buildings. Construction shall take place at the El Franco Lee Community Center on 9500 Hall Road, the Hardy Community Center on 11901 West Hardy Road, the Deussen Senior Center on 12303 Sonnier Street, the Challenger Seven Learning Center on 2301 West Nasa Parkway, the Barbara Jordan Community Center on 6400 Winfield Road, the Cavalcade Community Center on 3815 Cavalcade Street, the Lincoln Community Center on 979 Grenshaw Street and the Finnigan Community Center on 4900 Providence Street in Houston, Harris County, Texas. Improvements shall address a failure to function caused by Hurricane.

## **Location Description:**

Construction shall take place at the following locations in Houston, Texas: at the El Franco Lee Community Center on 9500 Hall Road, the Hardy Community Center on 11901 West Hardy Road, the Deussen Senior Center on 12303 Sonnier Street, the Challenger Seven Learning Center on 2301 West Nasa Parkway, the Barbara Jordan Community Center on 6400 Winfield Road, the Cavalcade Community Center on 3815 Cavalcade Street, the Lincoln Community Center on 979 Grenshaw Street and the Finnigan Community Center on 4900 Providence Street in Houston, Harris County, Texas.

# **Activity Progress Narrative:**



Salary Allocations

# **Accomplishments Performance Measures**

	This Report Period	Cumulative Actual Total / Expected
	Total	Total
# of public facilities	0	2/8

## **Beneficiaries Performance Measures**

	Beneficiaries - Area Benefit Survey Method			
	Low	Mod	Total	Low/Mod
# of Persons	0	11752	16155	72.75

# **Activity Locations**

No Activity Locations found.

# **Other Funding Sources Budgeted - Detail**

# No Other Match Funding Sources Found

#### **Other Funding Sources**

No Other Funding Sources Found Total Other Funding Sources



#### Activitiy Category: **Activity Status:** Acquisition, construction, reconstruction of public facilities Under Way **Project Number: Project Title:** 0003 NON-HOUSING **Projected Start Date: Projected End Date:** 06/15/2012 12/31/2018 **Completed Activity Actual End Date: Benefit Type:** Area Benefit (Survey) National Objective: **Responsible Organization:** Low/Mod Harris County

**Program Income Account:** Getunder1000limit\_7.10.2012

#### Overall

Overall	Apr 1 thru Jun 30, 2018	To Date
Total Projected Budget from All Sources	N/A	\$540,357.60
Total Budget	\$0.00	\$540,357.60
Total Obligated	(\$5,848.34)	\$540,357.60
Total Funds Drawdown	\$10,433.66	\$412,244.01
Program Funds Drawdown	\$10,433.66	\$412,244.01
Program Income Drawdown	\$0.00	\$0.00
Program Income Received	\$0.00	\$0.00
Total Funds Expended	\$15,467.99	\$412,244.01
Harris County	\$15,467.99	\$412,244.01
Most Impacted and Distressed Expended	\$0.00	\$0.00
Match Contributed	\$0.00	\$0.00

### **Activity Description:**

Contractor shall purchase and install two (2) one hundred twenty-five to two hundred kilowatt (125 - 200 kW) permanentlyaffixed generators with transfer switches, foundation, enclosure, associated appurtenances, and any other site work associated with construction. Installation of the backup generators will provide a continuous power source to the community centers that will be used as shelters during future storm events. Construction shall take place at the JD Walker Center located at 7613 Wade Road, in Baytown, Texas and at the Grayson Center located at 13828 Corpus Chrisit Street in Houston, Texas. Improvements shall address a failure to function caused by Hurricane.

## **Location Description:**

Construction shall take place at the JD Walker Center located at 7613 Wade Road, in Baytown, Texas and at the Grayson Center located at 13828 Corpus Chrisit Street in Houston, Texas.

### **Activity Progress Narrative:**



	This Report Period	Cumulative Actual Total / Expected
	Total	Total
# of public facilities	0	0/2

**Beneficiaries Performance Measures** 

	Beneficiaries - Area Benefit Survey Method			
	Low	Mod	Total	Low/Mod
# of Persons	0	8964	13122	68.31

# **Activity Locations**

No Activity Locations found.

# **Other Funding Sources Budgeted - Detail**

# No Other Match Funding Sources Found

#### **Other Funding Sources**

No Other Funding Sources Found Total Other Funding Sources





# DRS220068-5-Precinct 1 LRGVDC-GLO#12-589-000-6887

Activitiy Category:	Activity Status:
Construction/reconstruction of streets	Under Way
Project Number:	Project Title:
0003	NON-HOUSING
Projected Start Date:	Projected End Date:
09/06/2012	12/31/2018
<b>Benefit Type:</b> Area Benefit (Survey)	Completed Activity Actual End Date:
National Objective:	Responsible Organization:
Low/Mod	Hidalgo County
Program Income Account:	

GetUnder1000Limit\_7.17.2012

#### Overall

Overall	Apr 1 thru Jun 30, 2018	To Date
Total Projected Budget from All Sources	N/A	\$2,198,897.27
Total Budget	\$0.00	\$2,198,897.27
Total Obligated	\$0.00	\$2,198,897.27
Total Funds Drawdown	\$73,459.57	\$1,903,503.26
Program Funds Drawdown	\$73,459.57	\$1,903,503.26
Program Income Drawdown	\$0.00	\$0.00
Program Income Received	\$0.00	\$0.00
Total Funds Expended	\$111,450.70	\$1,903,503.26
Hidalgo County	\$111,450.70	\$1,903,503.26
Most Impacted and Distressed Expended	\$0.00	\$0.00
Match Contributed	\$0.00	\$0.00

## **Activity Description:**

Contractor shall reconstruct an existing drainage system by providing an adequately sized lateral drainage channel to direct storm water to a primary drainage channel, the Hidalgo County Drainage District (HCCD) No. 1 drainage system. Work includes of channel excavation (reshaping and widening), concrete riprap installation, associated utility adjustments, and perform site work associated with construction. Proposed improvements will ensure proper conveyance of storm water and significantly reduce flooding. Construction shall take place at the Existing channel from 1320 ft. south of Mile 13 North Road to 300 ft. north of Mile 14 1/2 in Hidalgo County, Texas (between Edcouch and La Villa). Improvements shall address a failure to function caused by Hurricane Dolly. (DREF Eligibility: Category C - Individual Mitigation Measure)

## **Location Description:**

Construction shall take place at the Existing channel form 1320 ft. south of Mile 13 North Road to 300 ft. north of Mile 14 1/2 in Hidalgo County, Texas (between Edcouch and La Villa).

# **Activity Progress Narrative:**



	This Report Period	<b>Cumulative Actual Total / Expected</b>
	Total	Total
# of Linear feet of Public	0	0/20000
Activity funds eligible for DREF	0	0/2726347

# **Beneficiaries Performance Measures**

	Beneficiaries - Area Benefit Survey Method			
	Low	Mod	Total	Low/Mod
# of Persons	0	33786	50243	67.25

### **Activity Locations**

No Activity Locations found.

# **Other Funding Sources Budgeted - Detail**

# No Other Match Funding Sources Found

#### **Other Funding Sources**

No Other Funding Sources Found Total Other Funding Sources



# DRS220068-5-Precinct 4 LRGVDC-GLO#12-589-000-6887

Activitiy Category:	Activity Status:
Construction/reconstruction of streets	Under Way
Project Number:	Project Title:
0003	NON-HOUSING
Projected Start Date:	Projected End Date:
09/06/2012	12/31/2018
Benefit Type: Area Benefit (Survey)	Completed Activity Actual End Date:
National Objective:	Responsible Organization:
Urgent Need	Hidalgo County
Program Income Account:	

GetUnder1000Limit\_7.17.2012

#### Overall

Overall	Apr 1 thru Jun 30, 2018	To Date
Total Projected Budget from All Sources	N/A	\$1,835,729.24
Total Budget	\$0.00	\$1,835,729.24
Total Obligated	\$0.00	\$1,835,729.24
Total Funds Drawdown	\$5,126.23	\$1,680,993.37
Program Funds Drawdown	\$5,126.23	\$1,680,993.37
Program Income Drawdown	\$0.00	\$0.00
Program Income Received	\$0.00	\$0.00
Total Funds Expended	\$5,150.85	\$1,680,993.37
Hidalgo County	\$5,150.85	\$1,680,993.37
Most Impacted and Distressed Expended	\$0.00	\$0.00
Match Contributed	\$0.00	\$0.00

### **Activity Description:**

Contractor shall construct a new east-west lateral drainage system to outfall into the HCDD drainage system. Grantee shall purchase and install new culverts ranging in size from eighteen inch to seventy-two inch (18 in. - 72 in.), along with associated drainage inlets, junction boxes, manholes, a gated structure, headwalls, and repair pavement as needed. Contractor shall also perform ditch excavation, install concrete riprap, regrade and excavate roadside ditches, make utility and irrigation adjustments, and perform site work associated with construction. Proposed improvements will ensure proper conveyance of storm water and significantly reduce flooding. Construction shall take place at the Drainage channel from an existing channel approximately 0.89 miles east of Tower Road, between Alberta Road and Owassa Road proceeding west to a point approximately 0.25 miles west of Tower Road in Edinburg, Texas. Improvements shall address a direct damage caused by Hurricane Dolly. (DREF Eligibility: Category C - Individual Mitigation Measure)

### **Location Description:**

Construction shall take place at the Drainage channel from an existing channel approximately 0.89 miles east of Tower Road, between Alberta Road and Owassa Road proceeding west to a point approximately 0.25 miles west of Tower Road in Edinburg, Texas.

## **Activity Progress Narrative:**

Salary Allocations



	This Report Period	<b>Cumulative Actual Total / Expected</b>
	Total	Total
# of Linear feet of Public	0	0/6040
Activity funds eligible for DREF	0	0/1782836

# **Beneficiaries Performance Measures**

	Beneficiaries - Area Benefit Survey Method			
	Low	Mod	Total	Low/Mod
# of Persons	0	1669	1861	89.68

# Activity Locations

No Activity Locations found.

# **Other Funding Sources Budgeted - Detail**

# No Other Match Funding Sources Found

#### **Other Funding Sources**

No Other Funding Sources Found Total Other Funding Sources



# DRS220070-5-Gano Street HGAC-GLO#14-236-000-8329

Activitiy Category:	Activity Status:
Construction/reconstruction of streets	Under Way
Project Number:	Project Title:
0003	NON-HOUSING
Projected Start Date:	Projected End Date:
05/05/2014	06/30/2019
Benefit Type: Area Benefit (Census)	Completed Activity Actual End Date:
National Objective:	Responsible Organization:
Low/Mod	Houston

Overall	Apr 1 thru Jun 30, 2018	To Date
Total Projected Budget from All Sources	N/A	\$1,730,201.29
Total Budget	\$0.00	\$1,730,201.29
Total Obligated	\$0.00	\$1,730,201.29
Total Funds Drawdown	\$0.00	\$237,903.96
Program Funds Drawdown	\$0.00	\$237,903.96
Program Income Drawdown	\$0.00	\$0.00
Program Income Received	\$0.00	\$0.00
Total Funds Expended	\$15,349.23	\$237,903.96
Houston	\$15,349.23	\$396,468.08
Most Impacted and Distressed Expended	\$0.00	\$0.00
Match Contributed	\$0.00	\$0.00

### **Activity Description:**

Contractor shall reconstruct its open ditch storm drainage system by excavating and regrading roadside ditches and replacing driveway and sidewalk culverts ranging in size from eighteen to twenty-four inches (18 in. – 24 in.), with associated driveway replacement, sediment removal, sidewalk crossings and appurtenances. Proposed improvements will enable proper conveyance of storm water and reduce flooding. Improvements shall address the failure to function caused by Hurricane Ike.

#### **Location Description:**

Construction shall include the following locations in Houston, Texas: Gano from Noble to Burnett; Common from Pinckney to Brooks; Terry from Brooks to Hogan/Lorraine; Everett from Brooks to Hogan; Chestnut from Brooks to Hogan; Gentry from Brooks to Pinckney; and Harrington from Gentry to Gano.

#### **Activity Progress Narrative:**

Salary Allocations

### **Accomplishments Performance Measures**

This Report Period Total Cumulative Actual Total / Expected Total



#### **Beneficiaries Performance Measures**

	Beneficiaries	Beneficiaries - Area Benefit Census Method		
	Low	Mod	Total	Low/Mod
# of Persons	0	1998	2453	81.45
LMI%:				

# **Activity Locations**

No Activity Locations found.

# **Other Funding Sources Budgeted - Detail**

### No Other Match Funding Sources Found

#### **Other Funding Sources**

No Other Funding Sources Found Total Other Funding Sources





# DRS220070-5-Greater Fifth Ward HGAC-GLO#14-236-000-8329

Activitiy Category:	Activity Status:
Construction/reconstruction of streets	Under Way
Project Number:	Project Title:
0003	NON-HOUSING
Projected Start Date:	Projected End Date:
05/05/2014	06/30/2019
Benefit Type: Area Benefit (Census)	Completed Activity Actual End Date:
National Objective:	Responsible Organization:
Low/Mod	Houston

Overall	Apr 1 thru Jun 30, 2018	To Date
Total Projected Budget from All Sources	N/A	\$7,333,152.35
Total Budget	\$0.00	\$7,333,152.35
Total Obligated	\$0.00	\$7,333,152.35
Total Funds Drawdown	\$0.00	\$745,309.76
Program Funds Drawdown	\$0.00	\$745,309.76
Program Income Drawdown	\$0.00	\$0.00
Program Income Received	\$0.00	\$0.00
Total Funds Expended	\$11,585.41	\$745,309.76
Houston	\$11,585.41	\$745,309.76
Most Impacted and Distressed Expended	\$0.00	\$0.00
Match Contributed	\$0.00	\$0.00

### **Activity Description:**

Contractor shall construct a new storm drainage system with culverts ranging from twenty-four to sixty inches (24 in. to 60 in.), inlets, manholes, detention pond(s), concrete streets and curbs, and related interconnections, railroad crossing, driveway aprons, and removal or relocation of existing infrastructure. Proposed improvements will enable proper conveyance of storm water, reduce flooding and provide improved access for residents. Improvements shall address the failure to function caused by Hurricane Ike.

### **Location Description:**

Construction shallinclude the following locations in Houston, Texas: Bringhurst from Baron to Baer; Baer (new street) from Bringhurst to Frank Teich (new), Cline (new street) from Bringhurst to 50 feet east of raildroad crossing; Hare from Press to Capron; Press from Hare to 150 ft South; Frank Teich (new street) from Hare to Cline (new); Bayou North from Cline to 200 ft south; Capron from Hare to Nance; Nance from Bringhurst to Capron.

### **Activity Progress Narrative:**



	This Report Period	Cumulative Actual Total / Expected
	Total	Total
# of Linear feet of Public	0	0/6700

# **Beneficiaries Performance Measures**

	Beneficiaries - Area Benefit Census Method			
	Low Mod Total Low/			Low/Mod
# of Persons	0	1019	1258	81.00

LMI%:

# **Activity Locations**

No Activity Locations found.

# **Other Funding Sources Budgeted - Detail**

# No Other Match Funding Sources Found

**Other Funding Sources** 

No Other Funding Sources Found Total Other Funding Sources





# DRS220070-5-Near Northside HGAC-GLO#14-236-000-8329

Activitiy Category:	Activity Status:
Construction/reconstruction of streets	Under Way
Project Number:	Project Title:
0003	NON-HOUSING
Projected Start Date:	Projected End Date:
05/22/2012	06/30/2019
Benefit Type: Area Benefit (Census)	Completed Activity Actual End Date:
National Objective:	Responsible Organization:
Low/Mod	Houston

Overall	Apr 1 thru Jun 30, 2018	To Date
Total Projected Budget from All Sources	N/A	\$11,984,320.07
Total Budget	\$0.00	\$11,984,320.07
Total Obligated	\$0.00	\$11,984,320.07
Total Funds Drawdown	\$10,337.13	\$10,462,815.44
Program Funds Drawdown	\$10,337.13	\$10,462,815.44
Program Income Drawdown	\$0.00	\$0.00
Program Income Received	\$0.00	\$0.00
Total Funds Expended	\$68,501.42	\$10,462,815.44
Houston	\$68,501.42	\$10,304,251.32
Most Impacted and Distressed Expended	\$0.00	\$0.00
Match Contributed	\$0.00	\$0.00

### **Activity Description:**

Contractor shall install new storm sewer facilities, curb and gutter, sidewalks, traffic signals, signs and striping, retaining walls, headwalls, drilled shafts, and railings, and perform utility relocations and site work associated with construction. Contractor shall also re-construct and improve existing roadways including lime stabilized sub-grade, concrete pavement, and Hot Mix Asphalt Concrete (HMAC) base, and surface courses. The proposed improvements will restore and ensure the function of the road for primary access and emergency vehicle use. Construction shall take place on Burnett Street from North Main Street to Hardy Street for approximately 2700 linear feet, on North Main Street from Brooks Street to Southern end of Hernandez Tunnel for approximately 800 linear feet, and on Trentham Place from North Main Street to Keene Street for approximately 300 linear feet in Houston, Texas. Improvements shall address a failure to function caused by Hurricane Ike. (DREF Eligibility: Category C - Individual Mitigation Measure)

### **Location Description:**

Construction shall take place on Burnett Street from North Main Street to Hardy Street, on North Main Street from Brooks Street to Southern end of Hernandez Tunnel, and on Trentham Place from North Main Street to Keene Street in Houston, Texas

### **Activity Progress Narrative:**



	This Report Period	Cumulative Actual Total / Expected
	Total	Total
# of Linear feet of Public	0	0/3800
Activity funds eligible for DREF	0	0/11986000

### **Beneficiaries Performance Measures**

Beneficiaries - Area Benefit			it Census Method	Census Method		
	Low	/ Mod	d Total	Low/Mod		
# of Persons	C	) 2852	2 3535	80.68		
LMI%:						

## **Activity Locations**

No Activity Locations found.

# **Other Funding Sources Budgeted - Detail**

# No Other Match Funding Sources Found

#### **Other Funding Sources**

No Other Funding Sources Found Total Other Funding Sources



# DRS220070-5-Nichols Street HGAC-GLO#14-236-000-8329

Activitiy Category:	Activity Status:
Construction/reconstruction of streets	Under Way
Project Number:	Project Title:
0003	NON-HOUSING
Projected Start Date:	Projected End Date:
05/05/2014	06/30/2019
Benefit Type: Area Benefit (Census)	Completed Activity Actual End Date:
National Objective:	Responsible Organization:
Low/Mod	Houston

Overall	Apr 1 thru Jun 30, 2018	To Date
Total Projected Budget from All Sources	N/A	\$1,093,078.30
Total Budget	\$0.00	\$1,093,078.30
Total Obligated	\$0.00	\$1,093,078.30
Total Funds Drawdown	\$0.00	\$165,616.28
Program Funds Drawdown	\$0.00	\$165,616.28
Program Income Drawdown	\$0.00	\$0.00
Program Income Received	\$0.00	\$0.00
Total Funds Expended	\$10,150.33	\$165,616.28
Houston	\$10,150.33	\$165,616.28
Most Impacted and Distressed Expended	\$0.00	\$0.00
Match Contributed	\$0.00	\$0.00

### **Activity Description:**

Contractor shall reconstruct its open ditch storm drainage system by excavating and regrading roadside ditches and replacing driveway and sidewalk culverts ranging in size from eighteen to twenty-four inches (18 in. – 24 in.), with associated driveway replacement, sediment removal, sidewalk crossings and appurtenances. Proposed improvements will enable proper conveyance of storm water and reduce flooding. Improvements shall address the failure to function caused by Hurricane Ike.

### **Location Description:**

Construction shall include the following locations in Houston, Texas: Nichols from 200 feet east of Harlem to Western End; on Oats from St.Elmo to Waco; on Solo from Oats to Nichols; on Noble/Mulvey from Solo to Erastus.

### **Activity Progress Narrative:**

Salary Allocations

## **Accomplishments Performance Measures**

	This Report Period	Cumulative Actual Total / Expected
	Total	Total
# of Linear feet of Public	0	0/6900



# **Beneficiaries Performance Measures**

	Beneficiaries - Area Benefit Census Method			
	Low	Mod	Total	Low/Mod
# of Persons	0	835	1076	77.60

LMI%:

# **Activity Locations**

No Activity Locations found.

# **Other Funding Sources Budgeted - Detail**

# No Other Match Funding Sources Found

#### **Other Funding Sources**

No Other Funding Sources Found Total Other Funding Sources



# DRS220070-5-Old Spanish Trail/South Union HGAC-GLO#14-236-000-8329

Activitiy Category:	Activity Status:
Construction/reconstruction of streets	Under Way
Project Number:	Project Title:
0003	NON-HOUSING
Projected Start Date:	Projected End Date:
05/05/2014	06/30/2019
Benefit Type: Area Benefit (Census)	Completed Activity Actual End Date:
National Objective:	Responsible Organization:
Low/Mod	Houston

Overall	Apr 1 thru Jun 30, 2018	To Date
Total Projected Budget from All Sources	N/A	\$3,693,995.20
Total Budget	\$0.00	\$3,693,995.20
Total Obligated	\$0.00	\$3,693,995.20
Total Funds Drawdown	\$58,173.53	\$479,290.09
Program Funds Drawdown	\$58,173.53	\$479,290.09
Program Income Drawdown	\$0.00	\$0.00
Program Income Received	\$0.00	\$0.00
Total Funds Expended	\$69,818.58	\$479,290.09
Houston	\$69,818.58	\$479,290.09
Most Impacted and Distressed Expended	\$0.00	\$0.00
Match Contributed	\$0.00	\$0.00

### **Activity Description:**

Contractor shall reconstruct its open ditch storm drainage system by excavating and regrading roadside ditches and replacing driveway and sidewalk culverts ranging in size from eighteen to twenty-four inches (18 in. – 24 in.), with associated driveway replacement, sediment removal, sidewalk crossings and appurtenances. Proposed improvements will enable proper conveyance of storm water and reduce flooding. Improvements shall address the failure to function caused by Hurricane Ike.

### **Location Description:**

Construction shall include the following locations in Houston, Texas: Calhoun from Branch to Balkin; Paris from Branch to Balkin; Ward from Weston to London; London from Hull to Idaho; Madrid from Idaho to Balkin; Dumble from Idaho to Balkin; Wayland from Perry to Kingsbury, Liverpool from Branch to Yellowstone, Grance from Griggs to South End; New York from Branch to Yellowstone; Calhoun from Dewberry to Perry.

### **Activity Progress Narrative:**



	This Report Period	Cumulative Actual Total / Expected		
	Total	Total		
# of Linear feet of Public	0	0/22550		

## **Beneficiaries Performance Measures**

	Beneficiaries - Area Benefit Census Method			
	Low	Mod	Total	Low/Mod
# of Persons	0	2360	3127	75.47

LMI%:

# **Activity Locations**

No Activity Locations found.

# **Other Funding Sources Budgeted - Detail**

# No Other Match Funding Sources Found

**Other Funding Sources** 

No Other Funding Sources Found Total Other Funding Sources



# DRS220070-5-West Coke Street HGAC-GLO#14-236-000-8329

Activitiy Category:	Activity Status:		
Construction/reconstruction of streets	Under Way		
Project Number:	Project Title:		
0003	NON-HOUSING		
Projected Start Date:	Projected End Date:		
05/05/2014	06/30/2019		
Benefit Type: Area Benefit (Census)	Completed Activity Actual End Date:		
National Objective:	Responsible Organization:		
Low/Mod	Houston		

Overall	Apr 1 thru Jun 30, 2018	To Date
Total Projected Budget from All Sources	N/A	\$376,220.30
Total Budget	\$0.00	\$376,220.30
Total Obligated	\$0.00	\$376,220.30
Total Funds Drawdown	\$0.00	\$91,848.88
Program Funds Drawdown	\$0.00	\$91,848.88
Program Income Drawdown	\$0.00	\$0.00
Program Income Received	\$0.00	\$0.00
Total Funds Expended	\$5,137.62	\$91,848.88
Houston	\$5,137.62	\$91,848.88
Most Impacted and Distressed Expended	\$0.00	\$0.00
Match Contributed	\$0.00	\$0.00

## Activity Description:

Contractor shall reconstruct its open ditch drainage system by excavating and regrading roadside ditches and replacing driveway and sidewalk culverts ranging in size from eighteen to twenty-four inches (18 in. - 24 in.), with associated driveway replacement, sediment removal, sidewalk crossings and appurtenances. Proposed improvements will enable proper conveyance of storm water and reduce flooding. The project area shall be in Houston, Texas, on West Coke from Waco to eastern end for approximately 570 linear feet, on Nimrod from Cline to Coke for approximately 550 linear feet, on Edmund from Nimrod to Egan for approximately 250 linear feet, and on Egan fro Cline to northern end for approximately 450 linear feet. Improvements shall address the failure to function caused by Hurricane Ike.

## **Location Description:**

Construction shall include the following locations in Houston, Texas: West Coke from Waco to Eastern End; Nimrod from Cline to Coke; Edmund from Nimrod to Egan; Egan from Cline to Northern End.

## Activity Progress Narrative:



	This Report Period	<b>Cumulative Actual Total / Expected</b>
	Total	Total
# of Linear feet of Public	0	0/1820

### **Beneficiaries Performance Measures**

	Beneficiaries - Area Benefit Census Method			
	Low Mod Total Low/Mod			Low/Mod
# of Persons	0	1300	1403	92.66

LMI%:

# **Activity Locations**

No Activity Locations found.

# **Other Funding Sources Budgeted - Detail**

# No Other Match Funding Sources Found

**Other Funding Sources** 

No Other Funding Sources Found Total Other Funding Sources



# DRS220077-4-Bevil Loop Area DETCOG-GLO#12-538-000-6802

Activitiy Category:	Activity Status:
Construction/reconstruction of streets	Completed
Project Number:	Project Title:
0003	NON-HOUSING
Projected Start Date:	Projected End Date:
09/24/2012	12/31/2018
Benefit Type: Area Benefit (Census)	Completed Activity Actual End Date:
National Objective:	Responsible Organization:
Urgent Need	Jasper

Overall	Apr 1 thru Jun 30, 2018	To Date
Total Projected Budget from All Sources	N/A	\$88,284.10
Total Budget	\$0.00	\$88,284.10
Total Obligated	\$0.00	\$88,284.10
Total Funds Drawdown	\$0.00	\$88,284.10
Program Funds Drawdown	\$0.00	\$88,284.10
Program Income Drawdown	\$0.00	\$0.00
Program Income Received	\$0.00	\$0.00
Total Funds Expended	\$5.70	\$88,284.10
Jasper	\$5.70	\$88,284.10
Most Impacted and Distressed Expended	\$0.00	\$0.00
Match Contributed	\$0.00	\$0.00

### **Activity Description:**

Contractor shall reconstruct approximately seventeen thousand eight hundred ninety linear feet (17,890 l.f.) of existing roadways to their original width including new base layer, apply asphalt tack coat, HMAC surface, and perform site work associated with construction. The City shall purchase and install the base material using force account labor and equipment. Contractor shall apply the tack coat and HMAC surface. Proposed improvements will restore and ensure the function of the road for primary access and emergency vehicle use. Construction shall take place in Jasper, Texas, on Hopkins Street from Bevil Loop to Bevil Loop for approximately 3,945 l.f., on Bevil Loop Road from Parker Drive to US 190 for approximately 11,905 l.f., and on Cinnamon Oak Street from Bevil Loop to end of street for approximately 2,040 l.f. Improvements shall address direct damage caused by Hurricane Ike.

### **Location Description:**

Construction shall take place in Jasper, Texas, on Hopkins Street from Bevil Loop to Bevil Loop, on Bevil Loop Road from Parker Drive to US 190, and on Cinnamon Oak Street from Bevil Loop to end of street.

### Activity Progress Narrative:



	This Report Period	<b>Cumulative Actual Total / Expected</b>
	Total	Total
# of Linear feet of Public	0	1600/1600

### **Beneficiaries Performance Measures**

	Beneficiaries - Area Benefit Census Method			
	Low	Mod	Total	Low/Mod
# of Persons	0	655	1648	39.75

LMI%:

### **Activity Locations**

No Activity Locations found.

# **Other Funding Sources Budgeted - Detail**

# No Other Match Funding Sources Found

**Other Funding Sources** 

No Other Funding Sources Found Total Other Funding Sources



# DRS220077-4-Carlton/Fletcher DETCOG-GLO#12-538-000-6802

Activitiy Category:	Activity Status:
Construction/reconstruction of streets	Completed
Project Number:	Project Title:
0003	NON-HOUSING
Projected Start Date:	Projected End Date:
09/24/2012	12/31/2018
Benefit Type: Area Benefit (Census)	Completed Activity Actual End Date:
National Objective:	Responsible Organization:
Urgent Need	Jasper

Overall	Apr 1 thru Jun 30, 2018	To Date
Total Projected Budget from All Sources	N/A	\$246,587.83
Total Budget	\$0.00	\$246,587.83
Total Obligated	\$0.00	\$246,587.83
Total Funds Drawdown	\$0.00	\$246,587.83
Program Funds Drawdown	\$0.00	\$246,587.83
Program Income Drawdown	\$0.00	\$0.00
Program Income Received	\$0.00	\$0.00
Total Funds Expended	\$1,849.37	\$246,587.83
Jasper	\$1,849.37	\$246,587.83
Most Impacted and Distressed Expended	\$0.00	\$1,843.67
Match Contributed	\$0.00	\$0.00

### **Activity Description:**

Contractor shall reconstruct three thousand six hundred fifty five linear feet (3,655 l.f.) of existing roadways to their original width including new base layer, apply asphalt tack coat, HMAC surface, and perform site work associated with construction. The City shall purchase and install the base material using force account labor and equipment. Contractor shall apply the tack coat and HMAC surface. Proposed improvements will restore and ensure the function of the road for primary access and emergency vehicle use. Construction shall take place in Jasper, Texas on Carlton Drive from US Hwy 96 to Graham Street for approximately 705 l.f. and on North Fletcher Street from East Houston Street to Calvert Street for approximately 2,950 l.f. Improvements shall address direct damage caused by Hurricane Ike.

### **Location Description:**

Construction shall take place on Carlton Drive from US Hwy 96 to Graham Street and on North Fletcher Street from East Houston Street to Calvert Street in Jasper, Texas.

### **Activity Progress Narrative:**



	This Report Period	Cumulative Actual Total / Expected
	Total	Total
# of Linear feet of Public	0	4020/4020

### **Beneficiaries Performance Measures**

	Beneficiaries - Area Benefit Census Method			
	Low	Mod	Total	Low/Mod
# of Persons	0	439	790	55.57

LMI%:

# **Activity Locations**

No Activity Locations found.

# **Other Funding Sources Budgeted - Detail**

# No Other Match Funding Sources Found

**Other Funding Sources** 

No Other Funding Sources Found Total Other Funding Sources



# DRS220077-4-Inman DETCOG-GLO#12-538-000-6802

Activitiy Category:	Activity Status:
Construction/reconstruction of streets	Completed
Project Number:	Project Title:
0003	NON-HOUSING
Projected Start Date:	Projected End Date:
09/24/2012	12/31/2018
Benefit Type: Area Benefit (Census)	Completed Activity Actual End Date:
National Objective:	Responsible Organization:
Urgent Need	Jasper

Overall	Apr 1 thru Jun 30, 2018	To Date
Total Projected Budget from All Sources	N/A	\$82,789.02
Total Budget	\$0.00	\$82,789.02
Total Obligated	\$0.00	\$82,789.02
Total Funds Drawdown	\$0.00	\$82,789.02
Program Funds Drawdown	\$0.00	\$82,789.02
Program Income Drawdown	\$0.00	\$0.00
Program Income Received	\$0.00	\$0.00
Total Funds Expended	\$5.69	\$82,789.02
Jasper	\$5.69	\$82,789.02
Most Impacted and Distressed Expended	\$0.00	\$0.00
Match Contributed	\$0.00	\$0.00

### **Activity Description:**

Contractor shall reconstruct one thousand five hundred eighty-five linear feet (1,585 LF) of existing roadway to its original width including new base layer, apply asphalt tack coat, HMAC surface, and perform site work associated with construction. The City shall purchase and install the base material using force account labor and equipment. Contractor shall apply the tack coat and HMAC surface. Proposed improvements will restore and ensure the function of the road for primary access and emergency vehicle use. Construction shall take place on Inman Road from US 190 to end of Road in Jasper, Texas. Improvements shall address direct damage caused by Hurricane Ike.

### **Location Description:**

Construction shall take place on Inman Road from US 190 to end of Road in Jasper, Texas.

### **Activity Progress Narrative:**

### **Accomplishments Performance Measures**

This Report Period Total Cumulative Actual Total / Expected Total



### **Beneficiaries Performance Measures**

	Beneficiaries - A	rea Benefit Cei	nsus Method	I
	Low	Mod	Total	Low/Mod
# of Persons	0	35	235	14.89
LMI%:				

### **Activity Locations**

No Activity Locations found.

# **Other Funding Sources Budgeted - Detail**

### No Other Match Funding Sources Found

#### **Other Funding Sources**

No Other Funding Sources Found Total Other Funding Sources Amount

Disaster Recovery Grant Reporting System (DRGR)





# DRS220077-4-Manual/Pollard/Graham DETCOG-GLO#12-538-000-6802

Activitiy Category:	Activity Status:
Construction/reconstruction of streets	Completed
Project Number:	Project Title:
0003	NON-HOUSING
Projected Start Date:	Projected End Date:
09/24/2012	12/31/2018
Benefit Type: Area Benefit (Census)	Completed Activity Actual End Date:
National Objective:	Responsible Organization:
Urgent Need	Jasper

Overall	Apr 1 thru Jun 30, 2018	To Date
Total Projected Budget from All Sources	N/A	\$426,252.39
Total Budget	\$0.00	\$426,252.39
Total Obligated	\$0.00	\$426,252.39
Total Funds Drawdown	\$0.00	\$426,252.39
Program Funds Drawdown	\$0.00	\$426,252.39
Program Income Drawdown	\$0.00	\$0.00
Program Income Received	\$0.00	\$0.00
Total Funds Expended	\$5.70	\$426,252.39
Jasper	\$5.70	\$426,252.39
Most Impacted and Distressed Expended	\$0.00	\$0.00
Match Contributed	\$0.00	\$0.00

### **Activity Description:**

Contractor shall reconstruct approximately four thousand sixty linear feet (4,060 l.f.) of existing roadways to their original width including spot base repair where required, apply asphalt tack coat, HMAC surface, and perform site work associated. The City shall purchase and install the base material using force account labor and equipment. Contractor shall apply the tack coat and HMAC surface. Proposed improvements will restore and ensure the function of the road for primary access and emergency vehicle use. Construction shall take place in Jasper, Texas on North Manuel Street from F.M. 776 TO F.M. 2799 for approximately 1,410 l.f., on Pollard Street from US Hwy 96 to end of street for approximately 1,360 l.f., on South Graham from US 190 to Pollard Street for approximately 805 l.f., and on South Manuel Street from FM 2799 to end of street for approximately 485 l.f. Improvements shall address direct damage caused by Hurricane Ike.

### **Location Description:**

Construction shall take place in Jasper, Texas North Manuel Street from F.M. 776 TO F.M. 2799, on Pollard Street from US Hwy 96 to end of street, on South Graham from US 190 to Pollard Street, and on South Manuel Street from FM 2799 to end of street.

### **Activity Progress Narrative:**



	This Report Period	Cumulative Actual Total / Expected
	Total	Total
# of Linear feet of Public	0	2650/2650

### **Beneficiaries Performance Measures**

	Beneficiaries - Area Benefit Census Method			
	Low	Mod	Total	Low/Mod
# of Persons	0	536	728	73.63

LMI%:

# **Activity Locations**

No Activity Locations found.

# **Other Funding Sources Budgeted - Detail**

# No Other Match Funding Sources Found

**Other Funding Sources** 

No Other Funding Sources Found Total Other Funding Sources





# DRS220077-4-Woodland/Willow/Bowie DETCOG-GLO#12-538-000-6802

Activitiy Category:	Activity Status:
Construction/reconstruction of streets	Completed
Project Number:	Project Title:
0003	NON-HOUSING
Projected Start Date:	Projected End Date:
09/24/2012	12/31/2018
Benefit Type: Area Benefit (Census)	Completed Activity Actual End Date:
National Objective:	Responsible Organization:
Urgent Need	Jasper

Overall	Apr 1 thru Jun 30, 2018	To Date
Total Projected Budget from All Sources	N/A	\$441,681.27
Total Budget	\$0.00	\$441,681.27
Total Obligated	\$0.00	\$441,681.27
Total Funds Drawdown	\$0.00	\$441,681.27
Program Funds Drawdown	\$0.00	\$441,681.27
Program Income Drawdown	\$0.00	\$0.00
Program Income Received	\$0.00	\$0.00
Total Funds Expended	\$5.70	\$441,681.27
Jasper	\$5.70	\$441,681.27
Most Impacted and Distressed Expended	\$0.00	\$0.00
Match Contributed	\$0.00	\$0.00

### **Activity Description:**

Contractor shall reconstruct approximately six thousand six hundred seventy linear feet (6,670 LF) of existing roadways to their original width including spot base repair where required, apply asphalt tack coat, Hot Mix Asphalt Concrete (HMAC) surface, and perform site work associated with construction on Woodland Park. The City shall purchase and install the base material using force account labor and equipment. Contractor shall apply the tack coat and HMAC surface. On North Bowie, Contractor shall reconstruct existing roadway to their original width including scarifying, reshaping and re-compacting roadway, provide a lime stabilized subgrade, asphaltic base, asphaltic tack coat and Hot Mix Asphalt Concrete (HMAC) surface, and perform site work associated with construction. The City shall purchase and install base materials to correct areas of failure in the subgrade using force account labor and equipment. Contractor shall scarify, reshape and re-compact roadway, apply lime stabilized subgrade, asphaltic base, tack coat and HMAC surface. Proposed improvements will restore and ensure the function of the road for primary access and emergency vehicle use. Construction shall take place on Woodland Park from Live Oak to Coon Creek, on Willow Drive from Verna Street to the end of the street, and on North Bowie from Collier Street to W. Morris in Jasper, Texas. Improvements shall address direct damage caused by Hurricane Ike.

### **Location Description:**

Construction shall take place on Woodland Park from Live Oak to Coon Creek, on Willow Drive from Verna Street to the end of the street, and on North Bowie from Collier Street to W. Morris in Jasper, Texas.



### **Activity Progress Narrative:**

### **Accomplishments Performance Measures**

	This Report Period	<b>Cumulative Actual Total / Expected</b>
	Total	Total
# of Linear feet of Public	0	3150/3150

### **Beneficiaries Performance Measures**

	Beneficiaries - A	rea Benefit Cer	sus Methoo	l
	Low	Mod	Total	Low/Mod
# of Persons	0	290	886	32.73
LMI%:				

# **Activity Locations**

No Activity Locations found.

### **Other Funding Sources Budgeted - Detail**

### No Other Match Funding Sources Found

#### **Other Funding Sources**

No Other Funding Sources Found Total Other Funding Sources





### DRS220077-5a-DETCOG-GLO#12-538-000-6802

Activitiy Category:	Activity Status:
Dike/dam/stream-river bank repairs	Completed
Project Number:	Project Title:
0003	NON-HOUSING
Projected Start Date:	Projected End Date:
09/24/2012	12/31/2018
<b>Benefit Type:</b> Area Benefit (Census)	Completed Activity Actual End Date:
National Objective:	Responsible Organization:
Urgent Need	Jasper

Overall	Apr 1 thru Jun 30, 2018	To Date
Total Projected Budget from All Sources	N/A	\$227,795.54
Total Budget	\$0.00	\$227,795.54
Total Obligated	\$0.00	\$227,795.54
Total Funds Drawdown	\$0.00	\$227,795.54
Program Funds Drawdown	\$0.00	\$227,795.54
Program Income Drawdown	\$0.00	\$0.00
Program Income Received	\$0.00	\$0.00
Total Funds Expended	\$5.70	\$227,795.54
Jasper	\$5.70	\$227,795.54
Most Impacted and Distressed Expended	\$0.00	\$0.00
Match Contributed	\$0.00	\$0.00

### **Activity Description:**

Contractor shall remove storm debris from natural drainage channels. Equipment and labor to be provided and performed by City forces (force account). Proposed improvements will improve drainage flow within the drainage channels and reduce flooding. Construction shall take place in the following tributaries: Coon Creek from FM 2800 to approximately 12,060 linear feet (I.f.) south to an existing creek (Big Sandy Creek), on Sandy Creek Tributary 1 from Old Hwy 8 to approximately 9,450 l.f. south to an existing creek (Big Sandy Creek), on Sandy Creek Tributary 2 from Traylor Street to Carlton Street for approximately 2,710 l.f., on Sandy Creek Tributary #3 from Hale Street to approximately 3,480 l.f. west to an existing creek (Big Sandy Creek), on Walnut Run Tributary 1 from Parker Drive to approximately 6,770 l.f. south to an existing creek, and on Walnut Run Tributary 2 from Vine Street to approximately 18,070 l.f. south to an existing creek in Jasper, Texas. Improvements shall address a failure to function caused by Hurricane Ike.

### **Location Description:**

Construction shall take place in the following tributaries: 1.) Coon Creek from FM 2800 to approximately 12,060 linear feet south to an existing creek (Big Sandy Creek), 2.) on Sandy Creek Tributary 1 from Old Hwy 8 to approximately 9,450 linear feet south to an existing creek (Big Sandy Creek), 3.) on Sandy Creek Tributary 2 from Traylor Street to Carlton Street for approximately 2,710 linear feet, 4.) on Sandy Creek Tributary #3 from Hale Street to approximately 3,480 linear feet west to an existing creek (Big Sandy Creek), 5.) on Walnut Run Tributary 1 from Parker Drive to approximately 6,770 linear feet south to an existing creek, and 6.) on Walnut Run Tributary 2 from Vine Street to approximately 18,070 linear feet south to an existing creek in Jasper, Texas.



### **Activity Progress Narrative:**

### **Accomplishments Performance Measures**

	This Report Period	Cumulative Actual Total / Expected
	Total	Total
# of Linear feet of Public	0	43997/52540

### **Beneficiaries Performance Measures**

	Beneficiaries - A	rea Benefit Cei	nsus Method	
	Low	Mod	Total	Low/Mod
# of Persons	0	3633	7656	47.45
LMI%:				

# **Activity Locations**

No Activity Locations found.

### **Other Funding Sources Budgeted - Detail**

### No Other Match Funding Sources Found

#### **Other Funding Sources**

No Other Funding Sources Found Total Other Funding Sources





Grantee Activity Number: Activity Title:

DRS220078-6-DETCOG-GLO#12-547-000-6828

Activitiy Category:
Acquisition, construction, reconstruction of public facilities
Project Number:
0003
Projected Start Date:
07/24/2012
Benefit Type: Area Benefit (Census)
National Objective:

**Urgent Need** 

Activity Status: Under Way Project Title: NON-HOUSING Projected End Date: 12/31/2018 Completed Activity Actual End Date:

Responsible Organization: Jasper County

Overall	Apr 1 thru Jun 30, 2018	To Date
Total Projected Budget from All Sources	N/A	\$5,150,571.53
Total Budget	\$0.00	\$5,150,571.53
Total Obligated	\$0.00	\$5,150,571.53
Total Funds Drawdown	\$0.00	\$5,150,571.53
Program Funds Drawdown	\$0.00	\$5,150,571.53
Program Income Drawdown	\$0.00	\$0.00
Program Income Received	\$0.00	\$0.00
Total Funds Expended	\$193.40	\$5,150,571.53
Jasper County	\$193.40	\$5,150,571.53
Most Impacted and Distressed Expended	\$0.00	\$0.00
Match Contributed	\$0.00	\$0.00

### **Activity Description:**

Contractor shall renovate a two-story County Annex building and construct an expansion to the facility, with additional improvements consisting of a Heating, Ventilating, and Air Conditioning (energy star-HVAC) system, parking lot, driveways, security lighting, concrete curbing, sidewalks, demolition of existing structures, interior finish out, and other site work associated with construction. Contractor shall also purchase and install one (1) one hundred to two hundred kilowatt (100 kW - 200 kW) generator with transfer switch. The building will be used as a fully functional storm shelter facility. Additional capacity and building improvements of the facility will help to ensure adequate storm protection for the County's citizens. Construction shall take place at the County Annex located at 271 E Lamar Street in Jasper, Texas. Improvements shall address a failure to function caused by Hurricane Ike.

### **Location Description:**

Construction shall take place at the County Annex located at 271 E Lamar Street in Jasper, Texas.

### **Activity Progress Narrative:**

Salary Allocations





	This Report Period	Cumulative Actual Total / Expected
	Total	Total
# of public facilities	0	1/1

### **Beneficiaries Performance Measures**

	Beneficiaries - Area Benefit Census Method			
	Low	Mod	Total	Low/Mod
# of Persons	0	13901	34659	40.11

LMI%:

# **Activity Locations**

No Activity Locations found.

# **Other Funding Sources Budgeted - Detail**

# No Other Match Funding Sources Found

**Other Funding Sources** 

No Other Funding Sources Found Total Other Funding Sources



Grantee Activity Number: Activity Title:

DRS220084-10-DETCOG-GLO#12-601-000-6920

Activitiy Category:	Activity Status:
Acquisition, construction, reconstruction of public facilities	Completed
Project Number:	Project Title:
0003	NON-HOUSING
Projected Start Date:	Projected End Date:
08/06/2012	12/31/2018
Benefit Type: Area Benefit (Census)	Completed Activity Actual End Date:
National Objective:	Responsible Organization:
Low/Mod	Kennard

Overall	Apr 1 thru Jun 30, 2018	To Date
Total Projected Budget from All Sources	N/A	\$90,437.90
Total Budget	\$0.00	\$90,437.90
Total Obligated	\$0.00	\$90,437.90
Total Funds Drawdown	\$0.00	\$90,437.90
Program Funds Drawdown	\$0.00	\$90,437.90
Program Income Drawdown	\$0.00	\$0.00
Program Income Received	\$0.00	\$0.00
Total Funds Expended	\$34.74	\$90,437.90
Kennard	\$34.74	\$90,437.90
Most Impacted and Distressed Expended	\$0.00	\$0.00
Match Contributed	\$0.00	\$0.00

#### **Activity Description:**

Contractor shall purchase and install one (1) fifty to one hundred fifty kilowatt (50 - 150 kW) permanently-affixed generator with transfer switch, pad, associated appurtenances, perform miscellaneous electrical work, and perform site work associated with construction. Installation of the backup generator will ensure continuous operation of the fire station. Construction shall take place in Kennard, Texas, at 305 Welch Street. Improvements shall address a failure to function caused by Hurricane Ike.

#### **Location Description:**

Construction shall take place at the Kennard VFD generator at 305 Welch Street, Kennard, Texas.

### **Activity Progress Narrative:**

### **Accomplishments Performance Measures**

	This Report Period	Cumulative Actual Total / Expected
	Total	Total
# of public facilities	0	1/1



# **Beneficiaries Performance Measures**

	Beneficiaries - Area Benefit Census Method			
	Low	Mod	Total	Low/Mod
# of Persons	0	151	289	52.25

LMI%:

# **Activity Locations**

No Activity Locations found.

# **Other Funding Sources Budgeted - Detail**

# No Other Match Funding Sources Found

#### **Other Funding Sources**

No Other Funding Sources Found Total Other Funding Sources



# DRS220084-31-DETCOG-GLO#12-601-000-6920

Activitiy Category:	Activity Status:
Planning	Completed
Project Number:	Project Title:
0003	NON-HOUSING
Projected Start Date:	Projected End Date:
08/06/2012	12/31/2018
Benefit Type: Area Benefit (Census)	Completed Activity Actual End Date:
National Objective:	Responsible Organization:
Low/Mod	Kennard

Overall	Apr 1 thru Jun 30, 2018	To Date
Total Projected Budget from All Sources	N/A	\$15,431.79
Total Budget	\$0.00	\$15,431.79
Total Obligated	\$0.00	\$15,431.79
Total Funds Drawdown	\$0.00	\$15,431.79
Program Funds Drawdown	\$0.00	\$15,431.79
Program Income Drawdown	\$0.00	\$0.00
Program Income Received	\$0.00	\$0.00
Total Funds Expended	\$34.73	\$15,431.79
Kennard	\$34.73	\$15,431.79
Most Impacted and Distressed Expended	\$0.00	\$0.00
Match Contributed	\$0.00	\$0.00

### **Activity Description:**

Contractor shall conduct Fair Housing Planning activities and develop a Fair Housing Plan (if applicable) and/or perform other activities associated with Affirmatively Further Fair Housing (AFFH) issues. The following is a partial list of possible activities to address AFFH issues: conduct an Analysis of Impediments to Fair Housing study and develop strategies to address impediments; hold meetings or other public forums, including community outreach; review local codes, zoning ordinances, master planning documents, etc. and take steps to enable such policies to Affirmatively Further Fair Housing; publicize the State's procedures regarding Fair Housing discrimination and develop and implement local procedures to assist individuals in filing complaints; provide training; and perform any other activities as needed to comply with local Fair Housing goals and requirements.

### **Location Description:**

Citiywide: Kennard (AFFH Planning), Texas

### **Activity Progress Narrative:**



	This Report Period	Cumulative Actual Total / Expected
	Total	Total
# of Plans or Planning Products	0	1/1

### **Beneficiaries Performance Measures**

	Beneficiaries - Area Benefit Census Method			
	Low	Mod	Total	Low/Mod
# of Persons	0	151	289	52.25

LMI%:

# **Activity Locations**

No Activity Locations found.

# **Other Funding Sources Budgeted - Detail**

# No Other Match Funding Sources Found

**Other Funding Sources** 

No Other Funding Sources Found Total Other Funding Sources





# DRS220087-5-Country Meadows Paisano CBCOG-GLO#13-217-000-7377

Activitiy Category:	Activity Status:
Construction/reconstruction of streets	Under Way
Project Number:	Project Title:
0003	NON-HOUSING
Projected Start Date:	Projected End Date:
12/11/2012	12/31/2018
Benefit Type: Area Benefit (Survey)	Completed Activity Actual End Date:
National Objective:	Responsible Organization:
Low/Mod	Kleberg County

Overall	Apr 1 thru Jun 30, 2018	To Date
Total Projected Budget from All Sources	N/A	\$322,230.12
Total Budget	\$0.00	\$322,230.12
Total Obligated	\$0.00	\$322,230.12
Total Funds Drawdown	\$0.00	\$319,030.12
Program Funds Drawdown	\$0.00	\$319,030.12
Program Income Drawdown	\$0.00	\$0.00
Program Income Received	\$0.00	\$0.00
Total Funds Expended	\$1,681.20	\$319,030.12
Kleberg County	\$1,681.20	\$319,030.12
Most Impacted and Distressed Expended	\$0.00	\$0.00
Match Contributed	\$0.00	\$0.00

### **Activity Description:**

Contractor shall clear and grub, re-grade, and reshape existing roadside ditches, including adding and replacing culverts ranging in size from eighteen to sixty inches (18 in. - 60 in.), headwalls, making driveway and pavement repairs, and performing site work associated with construction. Improvements will ensure proper conveyance of storm water away from residencies and reduce flooding. Proposed improvements will significantly increase the capacity of the existing ditch system and ensure the function of the road for primary access and emergency vehicle use. Construction shall take place on CR 2206 from CR 1065 to Western dead end, and on CR 1060 from FM 772 to Jaboncillos Creek in Kleberg County, Texas. Improvements shall address a failure to function caused by Hurricane Dolly. (DREF Eligibility: Category C - Individual Mitigation Measure)

### **Location Description:**

Construction shall take place on CR 2206 from CR 1065 to Western dead end, on CR 2208 from CR 1065 to Western dead end, and on CR 1060 from FM 772 to Jaboncillos Creek in Kleberg County, Texas.

### **Activity Progress Narrative:**

Salary Allocations



	This Report Period	<b>Cumulative Actual Total / Expected</b>
	Total	Total
# of Linear feet of Public	0	7500/7500
Activity funds eligible for DREF	0	0/268274

### **Beneficiaries Performance Measures**

	Beneficiaries - Area Benefit Survey Method			
	Low	Mod	Total	Low/Mod
# of Persons	0	105	135	77.78

### **Activity Locations**

No Activity Locations found.

# **Other Funding Sources Budgeted - Detail**

### No Other Match Funding Sources Found

#### **Other Funding Sources**

No Other Funding Sources Found Total Other Funding Sources



# DRS220087-5-East Siesta Estates CBCOG-GLO#13-217-000-7377

Activitiy Category:	Activity Status:
Construction/reconstruction of streets	Under Way
Project Number:	Project Title:
0003	NON-HOUSING
Projected Start Date:	Projected End Date:
12/11/2012	12/31/2018
Benefit Type: Area Benefit (Survey)	Completed Activity Actual End Date:
National Objective:	Responsible Organization:
Low/Mod	Kleberg County

Overall	Apr 1 thru Jun 30, 2018	To Date
Total Projected Budget from All Sources	N/A	\$57,833.60
Total Budget	\$0.00	\$57,833.60
Total Obligated	\$0.00	\$57,833.60
Total Funds Drawdown	\$0.00	\$56,540.30
Program Funds Drawdown	\$0.00	\$56,540.30
Program Income Drawdown	\$0.00	\$0.00
Program Income Received	\$0.00	\$0.00
Total Funds Expended	\$4,222.20	\$56,540.30
Kleberg County	\$4,222.20	\$56,540.30
Most Impacted and Distressed Expended	\$0.00	\$0.00
Match Contributed	\$0.00	\$0.00

### **Activity Description:**

Contractor shall install box culverts ranging in size from eighteen to sixty inches (18 in - 60 in), re-grading roadside ditches, headwall, concrete rip rap, pavement repair, applying fill material and performing site work associated with construction. Proposed improvements will increase conveyance capacity of existing culverts at Jaboncillos's Creek Crossing. Improvements shall take place on County Road (CR) 1020 from CR 2170 approximately 860 linear feet north. Improvements shall address a failure to function caused by Hurricane Dolly. (DREF Eligibility: Category C - Individual Mitigation Measure).

### **Location Description:**

Construction shall take place on County Road (CR) 1020 from CR 2170 approximately 860 l.f. north.

### **Activity Progress Narrative:**

Salary Allocations

### **Accomplishments Performance Measures**

This Report Period Total Cumulative Actual Total / Expected Total



# of Linear feet of Public	0	1900/300
Activity funds eligible for DREF	0	0/49319

### **Beneficiaries Performance Measures**

	Beneficiaries - Area Benefit Survey Method			
	Low	Mod	Total	Low/Mod
# of Persons	0	53	58	91.38

# **Activity Locations**

No Activity Locations found.

# **Other Funding Sources Budgeted - Detail**

# No Other Match Funding Sources Found

#### **Other Funding Sources**

No Other Funding Sources Found Total Other Funding Sources



# DRS220087-5-FM 722 Ranchettes CBCOG-GLO#13-217-000-7377

Activitiy Category:	Activity Status:
Construction/reconstruction of streets	Under Way
Project Number:	Project Title:
0003	NON-HOUSING
Projected Start Date:	Projected End Date:
12/11/2012	12/31/2018
Benefit Type: Area Benefit (Survey)	Completed Activity Actual End Date:
National Objective:	Responsible Organization:
Low/Mod	Kleberg County

Overall Total Projected Budget from All Sources	<b>Apr 1 thru Jun 30, 2018</b> N/A	<b>To Date</b> \$167,090.11
Total Budget	\$0.00	\$167,090.11
Total Obligated	\$0.00	\$167,090.11
Total Funds Drawdown	\$0.00	\$162,740.42
Program Funds Drawdown	\$0.00	\$162,740.42
Program Income Drawdown	\$0.00	\$0.00
Program Income Received	\$0.00	\$0.00
Total Funds Expended	\$13.819.40	\$162,740.42
Kleberg County	\$13,819.40	\$162,740.42
Most Impacted and Distressed Expended	\$0.00	\$0.00
Match Contributed	\$0.00	\$0.00

### **Activity Description:**

Contractor shall install driveway culverts ranging in size from twelve to twenty-four inches (12 in - 24 in), re-grading roadside ditches, ditch swale, driveway repair, safety end treatments, installation of hydromulch, and performing site work associated with construction. Proposed improvements will increase the capacity of the drainage system and reduce flooding. Construction shall take place on FM 722 (north-south) from FM 772 (east-west) to Ebanito Creek crossing and on FM 772 (east-west) from 1340 I.f. east of CR 1012 for approximately 1500 I.f. in Kleberg County, Texas. Improvements shall address a failure to function caused by Hurricane Dolly. (DREF Eligibility: Category C - Individual Mitigation Measure)

### **Location Description:**

Construction shall take place on FM 772 (north-south) from FM 772 (east-west) to Ebanito Creek crossing for approximately 3000 l.f of improvements and on FM 772 (east-west) from 1340 l.f. east of CR 1012 for approximately 1500 l.f. of improvement in Kleberg County, Texas.

### **Activity Progress Narrative:**

Salary Allocations



	This Report Period	<b>Cumulative Actual Total / Expected</b>
	Total	Total
# of Linear feet of Public	0	9400/4500
Activity funds eligible for DREF	0	0/156681

### **Beneficiaries Performance Measures**

	Beneficiaries - Area Benefit Survey Method			
	Low	Mod	Total	Low/Mod
# of Persons	0	58	62	93.55

### **Activity Locations**

No Activity Locations found.

# **Other Funding Sources Budgeted - Detail**

### No Other Match Funding Sources Found

#### **Other Funding Sources**

No Other Funding Sources Found Total Other Funding Sources



# DRS220087-5-Ricardo East Chavez CBCOG-GLO#13-217-000-7377

Activitiy Category:	Activity Status:
Construction/reconstruction of streets	Under Way
Project Number:	Project Title:
0003	NON-HOUSING
Projected Start Date:	Projected End Date:
12/11/2012	12/31/2018
Benefit Type: Area Benefit (Survey)	Completed Activity Actual End Date:
National Objective:	Responsible Organization:
Low/Mod	Kleberg County

Overall	Apr 1 thru Jun 30, 2018	To Date
Total Projected Budget from All Sources	N/A	\$223,498.56
Total Budget	\$0.00	\$223,498.56
Total Obligated	\$0.00	\$223,498.56
Total Funds Drawdown	\$0.00	\$220,598.07
Program Funds Drawdown	\$0.00	\$220,598.07
Program Income Drawdown	\$0.00	\$0.00
Program Income Received	\$0.00	\$0.00
Total Funds Expended	\$1,531.20	\$220,598.07
Kleberg County	\$1,531.20	\$220,598.07
Most Impacted and Distressed Expended	\$0.00	\$0.00
Match Contributed	\$0.00	\$0.00

### **Activity Description:**

Contractor shall clear and grub, re-grade, and reshape existing roadside ditches, including adding and replacing culverts ranging in size from twelve to twenty-four inches (12 in. - 24 in.), and perform site work associated with construction. In addition, the Contractor shall elevate and crown the roadway by installing stabilized subgrade, crushed flexible base, prime coat, and Hot Mix Asphalt Concrete (HMAC) surface. Finally, Contractor shall perform driveway and pavement repair as needed. Improvements will ensure proper conveyance of storm water away from residencies and reduce flooding. Proposed improvements will significantly increase the capacity of the existing ditch system and ensure the function of the road for primary access and emergency vehicle use. Construction shall take place on East Chavez from US 77 Eastern dead end and on Garza from East Chavez to 400 feet South just South of Kingsville, Texas in Kleberg County. Improvements shall address a failure to function caused by Hurricane Dolly. (DREF Eligibility: Category C - Individual Mitigation Measure)

### **Location Description:**

Construction shall take place on East Chavez from US 77 Eastern dead end for 1500 l.f. and on Garza from East Chavez to 400 feet South just South of Kingsville, Texas in Kleberg County.

### **Activity Progress Narrative:**

Salary Allocations



	This Report Period	<b>Cumulative Actual Total / Expected</b>
	Total	Total
# of Linear feet of Public	0	1900/1900
Activity funds eligible for DREF	0	0/242561

### **Beneficiaries Performance Measures**

	Beneficiaries - Area Benefit Survey Method			
	Low	Mod	Total	Low/Mod
# of Persons	0	39	50	78.00

### **Activity Locations**

No Activity Locations found.

# **Other Funding Sources Budgeted - Detail**

### No Other Match Funding Sources Found

#### **Other Funding Sources**

No Other Funding Sources Found Total Other Funding Sources



# DRS220087-5-Riviera West Side CBCOG-GLO#13-217-000-7377

Activitiy Category:	Activity Status:
Construction/reconstruction of streets	Under Way
Project Number:	Project Title:
0003	NON-HOUSING
Projected Start Date:	Projected End Date:
12/11/2012	12/31/2018
Benefit Type: Area Benefit (Survey)	Completed Activity Actual End Date:
National Objective:	Responsible Organization:
Low/Mod	Kleberg County

Overall Total Projected Budget from All Sources	<b>Apr 1 thru Jun 30, 2018</b> N/A	<b>To Date</b> \$267,139.62
Total Budget	\$0.00	\$267,139.62
Total Obligated	\$0.00	\$267,139.62
Total Funds Drawdown	\$0.00	\$258,402.22
Program Funds Drawdown	\$0.00	\$258,402.22
Program Income Drawdown	\$0.00	\$0.00
Program Income Received	\$0.00	\$0.00
Total Funds Expended	\$21,058.70	\$258,402.22
Kleberg County	\$21,058.70	\$258,402.22
Most Impacted and Distressed Expended	\$0.00	\$0.00
Match Contributed	\$0.00	\$0.00

### **Activity Description:**

Contractor shall clear and grub, re-grade and re-shape existing roadside ditches, including adding and replacing culverts ranging in size from twelve to twenty-four inches (12 in - 24 in), headwalls, safety end treatments, driveway and pavement repairs. Proposed improvements will restore and ensure the function of the road for primary access and emergency vehicle use. Improvements will ensure proper conveyance of storm water away from residencies and reduce flooding. Construction shall take place on 3rd Street from Maple Street to Olive Street, on 2nd Street from Maple Street, on Olive Street from 1st Street to 3rd Street, on Poplar Avenue from 1st Street to 3rd Street, and on Maple Street from 1st Street to 3rd Street. Improvements shall address a failure to function caused by Hurricane Dolly. (DREF Eligibility: Category C - Individual Mitigation Measure)

### **Location Description:**

Construction shall take place on 3rd Street from Maple Street to Olive Street, on 2nd Street from Maple Street to Olive Street, on Olive Street from 1st Street to 3rd Street, on Poplar Avenue from 1st Street to 3rd Street, and on Maple Street from 1st Street to 3rd Street in Kleberg County, Texas.

### **Activity Progress Narrative:**

Salary Allocations



	This Report Period	<b>Cumulative Actual Total / Expected</b>
	Total	Total
# of Linear feet of Public	0	0/4150
Activity funds eligible for DREF	0	0/289043

# **Beneficiaries Performance Measures**

	Beneficiaries - Area Benefit Survey Method			
	Low	Mod	Total	Low/Mod
# of Persons	0	206	229	89.96

### **Activity Locations**

No Activity Locations found.

# **Other Funding Sources Budgeted - Detail**

### No Other Match Funding Sources Found

#### **Other Funding Sources**

No Other Funding Sources Found Total Other Funding Sources



Grantee Activity Number: Activity Title:

### DRS220094-1a-HGAC-GLO#13-167-000-7268

Activitiy Category:
Construction/reconstruction of water/sewer lines or systems
Project Number:
0003
Projected Start Date:
12/11/2012

Benefit Type: Area Benefit (Census)

# National Objective:

Low/Mod

# Activity Status: Under Way Project Title: NON-HOUSING Projected End Date: 12/31/2018 Completed Activity Actual End Date:

Responsible Organization: La Marque

Overall	Apr 1 thru Jun 30, 2018	To Date
Total Projected Budget from All Sources	N/A	\$2,219,622.12
Total Budget	\$0.00	\$2,219,622.12
Total Obligated	\$0.00	\$2,219,622.12
Total Funds Drawdown	\$0.00	\$1,957,034.32
Program Funds Drawdown	\$0.00	\$1,957,034.32
Program Income Drawdown	\$0.00	\$0.00
Program Income Received	\$0.00	\$0.00
Total Funds Expended	\$53.86	\$1,957,034.32
La Marque	\$53.86	\$1,957,034.32
Most Impacted and Distressed Expended	\$0.00	\$0.00
Match Contributed	\$0.00	\$0.00

# Activity Description:

Contractor shall purchase and install one (1) permanently-affixed generator ranging in size from three hundred to four hundred kilowatts (300 kW - 400 kW) with transfer switch and pad, one (1) five hundred thousand gallon (500,000 gal.) water storage tank, and one (1) booster pump. Contractor shall also construct a building enclosure to house the equipment, rehabilitate existing water well, demolish an existing ground storage tank, provide related appurtenances, and perform any other site work associated with construction. Proposed improvements will address the failure of the existing system by providing additional water storage capacity and a backup power supply. Construction shall take place at the Kirby Street Water Plant on 4353 Kirby Street in La Marque, Texas. Improvements shall address a failure to function caused by Hurricane Ike.

# **Location Description:**

Construction shall take place at the Kirby Street Water Plant on 4353 Kirby Street in La Marque, Texas

# Activity Progress Narrative:

Salary Allocations



	This Report Period	Cumulative Actual Total / Expected
	Total	Total
# of public facilities	0	4/1

### **Beneficiaries Performance Measures**

	Beneficiaries - Area Benefit Census Method			
	Low Mod Total Low/Mod			Low/Mod
# of Persons	0	7460	13781	54.13

LMI%:

# **Activity Locations**

No Activity Locations found.

# **Other Funding Sources Budgeted - Detail**

# No Other Match Funding Sources Found

**Other Funding Sources** 

No Other Funding Sources Found Total Other Funding Sources



# DRS220094-1b-Sewer Improvements HGAC-GLO#13-167-000-7268

### Activitiy Category: Construction/reconstruction of water/sewer lines or systems Project Number: 0003

Projected Start Date: 05/25/2016

Benefit Type: Area Benefit (Census)

# National Objective:

Low/Mod

Activity Status: Under Way Project Title: NON-HOUSING Projected End Date: 12/31/2018 Completed Activity Actual End Date:

Responsible Organization: La Marque

Overall	Apr 1 thru Jun 30, 2018	To Date
Total Projected Budget from All Sources	N/A	\$1,026,787.77
Total Budget	\$0.00	\$1,026,787.77
Total Obligated	\$0.00	\$1,026,787.77
Total Funds Drawdown	\$77,725.46	\$721,305.40
Program Funds Drawdown	\$77,725.46	\$721,305.40
Program Income Drawdown	\$0.00	\$0.00
Program Income Received	\$0.00	\$0.00
Total Funds Expended	\$227,357.27	\$721,305.40
La Marque	\$227,357.27	\$721,305.40
Most Impacted and Distressed Expended	\$0.00	\$0.00
Match Contributed	\$0.00	\$0.00

### Activity Description:

Grantee shall purchase and install sanitary sewer pipe ranging in size from eight inches to ten inches via replacement or pipe bursting. Grantee shall seal and vent existing manholes, purchase and install new manholes, and make service reconnections, along with any other site work associated with construction. Proposed improvements will reduce inflow and infiltration into the sewer collection system and ensure proper operation of the wastewater system and uninterrupted sewage treatment.

### **Location Description:**

Construction shall take place at the following locations in La Marque, Texas: Scott Stree from Ryan Street to Palm Street; Howell Avenue from Scott Street to Dalian Street; Dalian Street from Bayou Road to Howeel Street; Oleander Street from Lowe Street to Howell Street; 12th Avenue from Alley of Dolrece Street and Plum Street to Alley of Plum Street and Prune Street; Alley of Dolrece Street and Plum Street from 12th Avenue to 11th Avenue; Alley of Plum Street and Prune Street from 12th Avenue to 10th Avenue; Hawthorne Street from Hathaway Road to Pear Street; Laurel Street from Orange Street to Main Street/FM519; 4th Avenue from Cherry Street to End of Road; Alley of Apricot Street and Pear Street from 4th Avenue to 3rd Avenue; 3rd Avenue from Franlee Street to Sarlee Street; Sarlee Street from 3rd Avenue to Lee Drive; and Lee Drive from Sarlee Drive to Ruslee Drive.

### **Activity Progress Narrative:**

Salary Allocations



	This Report Period	<b>Cumulative Actual Total / Expected</b>
	Total	Total
# of Linear feet of Public	0	0/9787

### **Beneficiaries Performance Measures**

	Beneficiaries - Area Benefit Census Method			
	Low	Mod	Total	Low/Mod
# of Persons	0	1665	2635	63.19
LMI%:				

### **Activity Locations**

No Activity Locations found.

# **Other Funding Sources Budgeted - Detail**

# No Other Match Funding Sources Found

#### **Other Funding Sources**

No Other Funding Sources Found Total Other Funding Sources





# DRS220094-1b-Sewer Rehabilitation HGAC-GLO#13-167-000-7268

### Activitiy Category:

Construction/reconstruction of water/sewer lines or systems

**Project Number:** 

0003

**Projected Start Date:** 

12/11/2012

Benefit Type: Area Benefit (Census)

### National Objective:

Low/Mod

Activity Status: Under Way Project Title: NON-HOUSING Projected End Date: 12/31/2018 Completed Activity Actual End Date:

Responsible Organization: La Marque

Overall	Apr 1 thru Jun 30, 2018	To Date
Total Projected Budget from All Sources	N/A	\$1,227,810.72
Total Budget	\$0.00	\$1,227,810.72
Total Obligated	\$0.00	\$1,227,810.72
Total Funds Drawdown	\$0.00	\$1,187,702.82
Program Funds Drawdown	\$0.00	\$1,187,702.82
Program Income Drawdown	\$0.00	\$0.00
Program Income Received	\$0.00	\$0.00
Total Funds Expended	\$53.85	\$1,187,702.82
La Marque	\$53.85	\$1,187,702.82
Most Impacted and Distressed Expended	\$0.00	\$0.00
Match Contributed	\$0.00	\$0.00

### **Activity Description:**

Contractor shall purchase and install sanitary sewer pipe ranging in size from six inches to thirty-six inches (6 in. - 36 in.) via replacement or pipe bursting. Contractor shall also seal and vent existing manholes, purchase and install new manholes, and make service reconnections, along with any other site work associated with construction. Proposed improvements will reduce inflow and infiltration into the sewer collection system and ensure proper operation of the wastewater system and uninterrupted sewage treatment. Construction shall take place on Williams Road back lots from FM 519 to end of Williams Road, on Duroux Street from FM 519 to South end of road, on Lazy Lane from South cul-de-sac of Lazy Lane to 200 feet North of Edgewood Drive, on Sanitary back lot easement 700 feet South of Edgewood Drive from Lazy Lane to Fairwood Drive, on Fairwood Drive from 250 feet South of Edgewood Drive to 400 feet South of Pine Circle, on Pine Circle from Fairwood Drive to end of Pine Circle, on Perthius Farm Road from dead end cul-de-sac to Perthius Drive, on back lots off Perthius Farm Road (400 feet West of Perthius Drive) from Perthius Farm Road to 400 feet North of Perthius Farm Road, on back lots off Perthius Farm Road (375 feet West of Perthius Drive) from Perthius Farm Road to 400 feet South of Perthius Farm Road, on Perthius Drive from Perthius Farm Road to dead end cul-de-sac, on FM 519 from Duroux Road to Clark Drive, on Westward Avenue from FM 519 to Perthius Farm Road, on back lots West of Westward Avenue from 150 feet South of Pine Shadows on Westward Avenue to dead end 350 feet West, on back lots West of Westward Avenue from 200 feet North of Pine Shadows on Westward Avenue to dead end 350 feet West, on back lots West of Westward Avenue from 150 feet South of Pine Forest on Westward Avenue to dead end 350 West, on Trinity Drive from Woodland Street to dead end cul-de-sac, on 400 fee East of Trinity Drive from Woodland Street to dead end 750 South, on Lake Road from Woodland Street to Corbett, and on Woodland Street from Wastewater Treatment Plant Road to Lake Road in La Marque, Texas. Improvements shall address a failure to function caused by Hurricane Ike.



### **Location Description:**

Construction shall take place on Williams Road back lots from FM 519 to end of Williams Road, on Duroux Street from FM 519 to South end of road, on Lazy Lane from South cul-de-sac of Lazy Lane to 200 feet North of Edgewood Drive, on Sanitary back lot easement 700 feet South of Edgewood Drive from Lazy Lane to Fairwood Drive, on Fairwood Drive from 250 feet South of Edgewood Drive to 400 feet South of Pine Circle, on Pine Circle from Fairwood Drive to end of Pine Circle, on Perthius Farm Road from dead end cul-de-sac to Perthius Drive, on back lots off Perthius Farm Road (400 feet West of Perthius Drive) from Perthius Farm Road to 400 feet North of Perthius Farm Road, on back lots off Perthius Farm Road (375 feet West of Perthius Drive) from Perthius Farm Road to 400 feet South of Perthius Farm Road, on Perthius Drive from Perthius Farm Road to dead end cul-de-sac, on FM 519 from Duroux Road to Clark Drive, on Westward Avenue from FM 519 to Perthius Farm Road, on back lots West of Westward Avenue from 150 feet South of Pine Shadows on Westward Avenue to dead end 350 feet West, on back lots West of Westward Avenue from 150 feet South of Pine Forest on Westward Avenue to dead end 350 feet West, on back lots West of Westward Avenue from 150 feet South of Pine Forest on Westward Avenue to dead end 350 west, on Trinity Drive from Woodland Street to dead end cul-de-sac, on 400 fee East of Trinity Drive from Woodland Street to dead end 750 South, on Lake Road from Woodland Street to Corbett, and on Woodland Street from Wastewater Treatment Plant Road to Lake Road throughout La Marque, Texas.

#### **Activity Progress Narrative:**

Salary Allocations

### **Accomplishments Performance Measures**

	This Report Period	Cumulative Actual Total / Expected
	Total	Total
# of Linear feet of Public	0	2622/14267

### **Beneficiaries Performance Measures**

	Beneficiaries	Beneficiaries - Area Benefit Census Method		
	Low	Mod	Total	Low/Mod
# of Persons	0	7460	13781	54.13
[]				
LMI%:				

. . .

### **Activity Locations**

No Activity Locations found.

### **Other Funding Sources Budgeted - Detail**

#### No Other Match Funding Sources Found

#### **Other Funding Sources**

No Other Funding Sources Found Total Other Funding Sources Amount

503



Grantee Activity Number: Activity Title:

# DRS220094-4-HGAC-GLO#13-167-000-7268

Activitiy Category:	Activity Status:
Construction/reconstruction of streets	Under Way
Project Number:	Project Title:
0003	NON-HOUSING
Projected Start Date:	Projected End Date:
12/11/2012	12/31/2018
Benefit Type: Area Benefit (Census)	Completed Activity Actual End Date:
National Objective:	Responsible Organization:
Low/Mod	La Marque

Overall	Apr 1 thru Jun 30, 2018	To Date
Total Projected Budget from All Sources	N/A	\$782,797.73
Total Budget	\$0.00	\$782,797.73
Total Obligated	\$0.00	\$782,797.73
Total Funds Drawdown	\$0.00	\$772,790.93
Program Funds Drawdown	\$0.00	\$772,790.93
Program Income Drawdown	\$0.00	\$0.00
Program Income Received	\$0.00	\$0.00
Total Funds Expended	\$53.85	\$772,790.93
La Marque	\$53.85	\$772,790.93
Most Impacted and Distressed Expended	\$0.00	\$0.00
Match Contributed	\$0.00	\$0.00

### **Activity Description:**

Contractor shall reconstruct existing roadway to its original width including milling of the existing roadway surface, preparation of subgrade, and install concrete pavement surface. Contractor shall also perform utility relocation as needed, along with any other site work associated with construction. Proposed improvements will harden, restore, and ensure the function of the road for primary access and emergency vehicle use. Construction shall take place on Woodland Street from Lake Road to Westward Avenue WWTP and on Lake Road from Corbett Street to Woodland Street in La Marque, Texas. Improvements shall address a failure to function caused by Hurricane Ike.

### **Location Description:**

Construction shall take place on Woodland Street from Lake Road to Westward Avenue WWTP and on Lake Road from Corbett Street to Woodland Street in La Marque, Texas

#### **Activity Progress Narrative:**

Salary Allocations

### **Accomplishments Performance Measures**



Cumulative Actual Total / Expected Total



	<b>Beneficiaries - Area Benefit Census Method</b>			
	Low	Mod	Total	Low/Mod
# of Persons	0	7460	13781	54.13
LMI%:				

# **Activity Locations**

No Activity Locations found.

# **Other Funding Sources Budgeted - Detail**

# No Other Match Funding Sources Found

#### **Other Funding Sources**

No Other Funding Sources Found Total Other Funding Sources





# DRS220096-1a-HGAC-GLO#13-179-000-7292

### Activitiy Category:

Construction/reconstruction of water/sewer lines or systems

Project Number:

0003

Projected Start Date:

12/04/2012

Benefit Type: Area Benefit (Census)

### National Objective:

Urgent Need

Activity Status: Under Way Project Title: NON-HOUSING Projected End Date: 12/31/2018 Completed Activity Actual End Date:

Responsible Organization: League City

Overall	Apr 1 thru Jun 30, 2018	To Date
Total Projected Budget from All Sources	N/A	\$2,047,768.44
Total Budget	\$0.00	\$2,047,768.44
Total Obligated	\$0.00	\$2,047,768.44
Total Funds Drawdown	\$39,740.85	\$1,691,256.37
Program Funds Drawdown	\$39,740.85	\$1,691,256.37
Program Income Drawdown	\$0.00	\$0.00
Program Income Received	\$0.00	\$0.00
Total Funds Expended	\$209,885.38	\$1,691,256.37
League City	\$209,885.38	\$1,691,256.37
Most Impacted and Distressed Expended	\$0.00	\$0.00
Match Contributed	\$0.00	\$0.00

### **Activity Description:**

Contractor shall design a three hundred fifty kilowatt (350 kW) generator for the Countryside Water Plant. At the Dickinson Water Plant, grantee shall purchase and install one (1) approximately one thousand to one thousand five hundred gallon-perminute (1,000 gpm - 1,500 gpm) water well, new electrical control system, new well header piping, new disinfection equipment, and perform site work associated with construction. Proposed improvements will provide backup power supplies, additional water supply capacity, and will ensure that the water system is able to provide continuous service to the community during future storm events. The Engineering Design for the Countryside Water Plant site (originally part of this project) will be accomplished with Round 2.2 funds while the construction scope will be moved to utilize funding from the Round 1.0. Construction shall take place at the Dickinson Water Plant located at 2050 Dickinson Avenue in League City, Texas and shall address a failure to function caused by Hurricane Ike.

# **Location Description:**

Construction shall take place at the Dickinson Water Plant at 2050 Dickinson Avenue League City, Texas.

# **Activity Progress Narrative:**

Salary Allocations





# **Accomplishments Performance Measures**

	This Report Period	Cumulative Actual Total / Expected
	Total	Total
# of public facilities	0	0/1

# **Beneficiaries Performance Measures**

	Beneficiaries - Area Benefit Census Method			
	Low Mod Total Low/M			
# of Persons	0	9321	44896	20.76

LMI%:

# **Activity Locations**

No Activity Locations found.

# **Other Funding Sources Budgeted - Detail**

# No Other Match Funding Sources Found

**Other Funding Sources** 

No Other Funding Sources Found Total Other Funding Sources





# DRS220096-4-HGAC-GLO#13-179-000-7292

Activitiy Category:	Activity Status:
Rehabilitation/reconstruction of public facilities	Under Way
Project Number:	Project Title:
0003	NON-HOUSING
Projected Start Date:	Projected End Date:
12/04/2012	12/31/2018
Benefit Type: Area Benefit (Census)	Completed Activity Actual End Date:
National Objective:	Responsible Organization:
Urgent Need	League City

Overall	Apr 1 thru Jun 30, 2018	To Date
Total Projected Budget from All Sources	N/A	\$569,557.99
Total Budget	\$0.00	\$569,557.99
Total Obligated	\$0.00	\$569,557.99
Total Funds Drawdown	\$0.00	\$551,107.99
Program Funds Drawdown	\$0.00	\$551,107.99
Program Income Drawdown	\$0.00	\$0.00
Program Income Received	\$0.00	\$0.00
Total Funds Expended	\$130.48	\$551,107.99
League City	\$130.48	\$551,107.99
Most Impacted and Distressed Expended	\$0.00	\$0.00
Match Contributed	\$0.00	\$0.00

### **Activity Description:**

Contractor shall purchase and install new traffic LED signal lenses in existing traffic signal heads, LED luminaries, traffic signal controllers, re-chargeable backup batteries and surge protection, remote monitoring cameras, wireless communication devices, provide other associated appurtenances, and perform site work associated with construction. Proposed improvements will ensure that the traffic signal system remains fully operational during future storm events and will allow city staff to remotely monitor the signalized intersections. Improvements shall address a failure to function caused by Hurricane Ike.

### **Location Description:**

Construction for installation of 56 traffic signals with or without backup batteries shall take place at various locations throughout League City, Texas: traffic signal with backup battery at FM 518 At Country Lane, at FM 518 at West Bay Area Boulevard, at FM 518 at Palomino Street, at FM 518 at Calder Drive, at FM 518 at Interurban Street, at FM 518 at State Highway 3, at FM 518 at Park Avenue, at FM 518 at lowa Avenue, at FM 2094 at Lighthouse Boulevard, at Fm 2094 at South Shore Boulevard, at FM 2094 at Enterprise Avenue, at FM 2094 at South Compass Rose Boulevard, at FM 2094 at Admiralty Way, at FM 270 at Webster Street, at State Highway 96 at Mar Bella Parkway, at State Highway 96 at Lawrence Road, at State Highway 96 at Columbia Memorial Parkway, at State Highway South Shore Boulevard, at State Highway 96 at Tuscan Lakes Boulevard, at State Highway 96 at Louisiana Avenue, at State Highway 96 at Fm 270, at State Highway 96 at State Highway 3, at State Highway 96 at Walker Street, at Lawrence Road at Village Way, at FM 646 at South Shore Boulevard/Caroline Street, at FM 646 at Tuscan Lakes Boulevard, at FM 646 at FM 270, at FM 646 at State Highway 3, at FM 646 at Walker Street, at FM 517 at Cemetery Road; traffic signals at FM 518 at Magnolia Estates Drive/Claremont Drive, FM 518 at Landing Boulevard, FM 518 at Williams Port/Newport Boulevard, at FM 518 at Hobbs Road/Lafayette Lane, at FM 518 at IH-45, at FM



518 at Wesley Drive, at FM 518 at Texas Avenue, at FM 518 at FM 270/FM 2094, at FM 518 at CCISD Entrance, at FM 818 at Louisiana Avenue, at FM 518 at Pinehurst Drive, at FM 518 at Meadow Bend Drive, at FM 518 at Meadow Parkway, at FM 518 at South Shore Boulevard, at FM 518 at Laguna Pointe, at FM 518 at Columbia Memorial Parkway, at FM 2094 at CCISD Stadium, at FM 2094 at Davis Road, at SH 96 at IH-45, at FM 646 at IH-45 Northbound Frontage Road, at FM 646 at IH-45 Southbound Frontage Road, at FM 646 at Brookport Drive, at FM 646 at Cross Colony Drive, at FM 646 Bay Colony Elementary Drive, at FM 646 at Bay Creek Drive, and at SH 3 at Walker Street.

#### **Activity Progress Narrative:**

Salary Allocations

#### **Accomplishments Performance Measures**

	This Report Period	Cumulative Actual Total / Expected
	Total	Total
# of public facilities	0	0/56

### **Beneficiaries Performance Measures**

	Beneficiaries - Area Benefit Census Method				
	Low	ow Mod Total Lo			
# of Persons	0	9321	44896	20.76	

LMI%:	

# **Activity Locations**

No Activity Locations found.

# **Other Funding Sources Budgeted - Detail**

### No Other Match Funding Sources Found

#### **Other Funding Sources**

No Other Funding Sources Found Total Other Funding Sources





# Activitiy Category:

Construction/reconstruction of water/sewer lines or systems

**Project Number:** 

0003

**Projected Start Date:** 

12/04/2012

Benefit Type: Area Benefit (Census)

### National Objective:

Low/Mod

# Activity Status: Under Way Project Title: NON-HOUSING Projected End Date: 12/31/2018 Completed Activity Actual End Date:

Responsible Organization: League City

Overall	Apr 1 thru Jun 30, 2018	To Date
Total Projected Budget from All Sources	N/A	\$5,897,131.89
Total Budget	\$0.00	\$5,897,131.89
Total Obligated	\$0.00	\$5,897,131.89
Total Funds Drawdown	\$0.00	\$5,807,371.82
Program Funds Drawdown	\$0.00	\$5,807,371.82
Program Income Drawdown	\$0.00	\$0.00
Program Income Received	\$0.00	\$0.00
Total Funds Expended	\$335,263.96	\$5,807,371.82
League City	\$335,263.96	\$5,807,371.82
Most Impacted and Distressed Expended	\$0.00	\$0.00
Match Contributed	\$0.00	\$0.00

### **Activity Description:**

Contractor shall construct an outfall channel with an in-line detention pond facility to drain the target area via re-grading of roadside ditches; install new storm sewer system including storm culverts with inlets and junction boxes; construct outfall structures; repair and replace pavement as needed; make utility adjustments as needed; provide other associated appurtenances and perform site work associated with construction. Proposed improvements will increase the capacity of the drainage system and reduce flooding. Construction shall take place at the Shellside Area Outfall Channel with In-Line Detention Pond located in area bound by Ohio Avenue, FM 646, Wyoming Avenue, and City of Dickinson City Limits and the Shellside Area Storm Sewer located on Olive Street & area bound by Dickinson Avenue, FM 646, FM 270, and League City Parkway in League City, Texas. Improvements shall address a failure to function caused by Hurricane Ike. (DREF Eligibility: Category C - Individual Mitigation Measure)

# **Location Description:**

Construction shall take place at 1) Construction of Shellside Area Outfall Channel (1 Public Facility) with In-Line Detention Pond shall take place at the area bound by Ohio Avenue, FM 646, Wyoming Avenue, and City of Dickinson City Limits in League City, Texas; 2) Construction of the Shellside Area Storm Sewer shall take place at Olive Street and area bound by Dickinson Avenue, FM 646, FM 270, and League City Parkway (21,000 linear feet) in League City, Texas. 2000 Census - County Code 249 - and DR Survey completed on 09/03/2010 - Census Tract 9505, Block Group 3 Census Tract 9505, Block Group 4



### **Activity Progress Narrative:**

Salary Allocations

### **Accomplishments Performance Measures**

	This Report Period	Cumulative Actual Total / Expected
	Total	Total
# of public facilities	0	0/1
# of Linear feet of Public	0	0/21000
Activity funds eligible for DREF	0	0/4797957

# **Beneficiaries Performance Measures**

	Beneficiaries - Area Benefit Census Mo			
	Low	Mod	Total	Low/Mod
# of Persons	0	155	304	50.99
LMI%:				

# **Activity Locations**

No Activity Locations found.

# **Other Funding Sources Budgeted - Detail**

### No Other Match Funding Sources Found

#### **Other Funding Sources**

No Other Funding Sources Found Total Other Funding Sources





# DRS220099-31-Batiste Creek HGAC-GLO#13-314-000-7601

Activitiy Category:	Activity Status:
Planning	Under Way
Project Number:	Project Title:
0003	NON-HOUSING
Projected Start Date:	Projected End Date:
08/06/2015	12/31/2018
Benefit Type: Area Benefit (Census)	Completed Activity Actual End Date:
National Objective:	Responsible Organization:
Low/Mod	Liberty County

Overall	Apr 1 thru Jun 30, 2018	To Date
Total Projected Budget from All Sources	N/A	\$127,601.34
Total Budget	\$0.00	\$127,601.34
Total Obligated	\$0.00	\$127,601.34
Total Funds Drawdown	\$0.00	\$127,601.34
Program Funds Drawdown	\$0.00	\$127,601.34
Program Income Drawdown	\$0.00	\$0.00
Program Income Received	\$0.00	\$0.00
Total Funds Expended	\$23.61	\$127,601.34
Liberty County	\$23.61	\$127,601.34
Most Impacted and Distressed Expended	\$0.00	\$0.00
Match Contributed	\$0.00	\$0.00

### **Activity Description:**

Contractor shall perform a drainage improvement evaluation study for Batiste Creek from the upstream face of FM770 to the downstream face of FM105. This evaluation Planning Study will include hydrologic and hydraulic study to establish baseline flooding conditions along the subject creek and evaluate potential flood protection alternate solutions. potential flood protection alternatives; detailed hydraulic study limits for Batiste Creek; a review of feasibility of easement acquisitions; and shall include an environmental determination to determine the extent of construction and final construction design.

### **Location Description:**

Planning Study limits for Batiste Creek are from the upstream face of FM770 to the downstream face of FM105.

#### **Activity Progress Narrative:**

Salary Allocations

### **Accomplishments Performance Measures**

This Report Period Total Cumulative Actual Total / Expected Total



	Beneficiaries - Area Benefit Census Method			I
	Low	Mod	Total	Low/Mod
# of Persons	0	1764	3167	55.70
LMI%:				

# **Activity Locations**

No Activity Locations found.

# **Other Funding Sources Budgeted - Detail**

### No Other Match Funding Sources Found

#### **Other Funding Sources**

No Other Funding Sources Found Total Other Funding Sources





# DRS220099-31-Long Island Creek HGAC-GLO#13-314-000-7601

Activitiy Category:	Activity Status:
Planning	Under Way
Project Number:	Project Title:
0003	NON-HOUSING
Projected Start Date:	Projected End Date:
08/06/2015	12/31/2018
Benefit Type: Area Benefit (Census)	Completed Activity Actual End Date:
National Objective:	Responsible Organization:
Low/Mod	Liberty County

Overall	Apr 1 thru Jun 30, 2018	To Date
Total Projected Budget from All Sources	N/A	\$207,725.37
Total Budget	\$0.00	\$207,725.37
Total Obligated	\$0.00	\$207,725.37
Total Funds Drawdown	\$0.00	\$207,725.37
Program Funds Drawdown	\$0.00	\$207,725.37
Program Income Drawdown	\$0.00	\$0.00
Program Income Received	\$0.00	\$0.00
Total Funds Expended	\$23.61	\$207,725.37
Liberty County	\$23.61	\$207,725.37
Most Impacted and Distressed Expended	\$0.00	\$0.00
Match Contributed	\$0.00	\$0.00

### **Activity Description:**

Contractor shall perform a drainage improvement evaluation study for Long Island Creek from its confluence with Whites Bayou to the downstream face of FM 105, located in Liberty County, Texas. This evaluation Planning Study will include hydrologic and hydraulic study to establish baseline flooding conditions along the subject creek and evaluate potential flood protection alternate solutions. potential flood protection alternatives; detailed hydraulic study limits for Batiste Creek; a review of feasibility of easement acquisitions; and shall include an environmental determination to determine the extent of construction and final construction design.

### **Location Description:**

Planning Study limits for Long Island Creek are from its confluence with Whites Bayou to the downstream face of FM 105.

### **Activity Progress Narrative:**

Salary Allocations

# **Accomplishments Performance Measures**



Cumulative Actual Total / Expected Total



	Beneficiaries - Area Benefit Census Method			I
	Low	Mod	Total	Low/Mod
# of Persons	0	1764	3167	55.70
LMI%:				

# **Activity Locations**

No Activity Locations found.

# **Other Funding Sources Budgeted - Detail**

### No Other Match Funding Sources Found

#### **Other Funding Sources**

No Other Funding Sources Found Total Other Funding Sources





# DRS220099-4-HGAC-GLO#13-314-000-7601

Activitiy Category:	Activity Status:
Construction/reconstruction of streets	Under Way
Project Number:	Project Title:
0003	NON-HOUSING
Projected Start Date:	Projected End Date:
03/20/2013	12/31/2018
Benefit Type: Area Benefit (Census)	Completed Activity Actual End Date:
National Objective:	Responsible Organization:
Low/Mod	Liberty County

Overall	Apr 1 thru Jun 30, 2018	To Date
Total Projected Budget from All Sources	N/A	\$57,622.09
Total Budget	\$0.00	\$57,622.09
Total Obligated	\$0.00	\$57,622.09
Total Funds Drawdown	\$0.00	\$50,622.09
Program Funds Drawdown	\$0.00	\$50,622.09
Program Income Drawdown	\$0.00	\$0.00
Program Income Received	\$0.00	\$0.00
Total Funds Expended	\$23.61	\$50,622.09
Liberty County	\$23.61	\$50,622.09
Most Impacted and Distressed Expended	\$0.00	\$0.00
Match Contributed	\$0.00	\$0.00

### **Activity Description:**

Contractor shall replace the Winter Valley Estates Bridge, install drill shafts, embankment, abutments, railing, erosion protection, and perform site work associated with construction. Proposed improvement will restore and ensure function of the bridge for primary access and emergency vehicle use. Construction shall take place at the Winter Valley Bridge located on CR 6494- Long John Creek in Liberty County, Texas. Improvements shall address a failure to function caused by Hurricane Ike.

### **Location Description:**

Construction shall take place at the Winter Valley Bridge located on CR 6494-Long John Creek in Liberty County, Texas.

#### **Activity Progress Narrative:**

Salary Allocations

### **Accomplishments Performance Measures**

	This Report Period	Cumulative Actual Total / Expected
	Total	Total
# of Linear feet of Public	0	0/100



	Beneficiaries	<b>Beneficiaries - Area Benefit Census Method</b>		
	Low	Mod	Total	Low/Mod
# of Persons	0	1955	5165	37.85

LMI%:

# **Activity Locations**

No Activity Locations found.

# **Other Funding Sources Budgeted - Detail**

# No Other Match Funding Sources Found

#### **Other Funding Sources**

No Other Funding Sources Found Total Other Funding Sources



# DRS220099-4-Precinct 4 HGAC-GLO#13-314-000-7601

Activitiy Category:	Activity Status:
Construction/reconstruction of streets	Under Way
Project Number:	Project Title:
0003	NON-HOUSING
Projected Start Date:	Projected End Date:
03/20/2013	12/31/2018
<b>Benefit Type:</b> Area Benefit (Census)	Completed Activity Actual End Date:
National Objective:	Responsible Organization:
Low/Mod	Liberty County

Overall	Apr 1 thru Jun 30, 2018	To Date
Total Projected Budget from All Sources	N/A	\$1,598,716.41
Total Budget	\$0.00	\$1,598,716.41
Total Obligated	\$0.00	\$1,598,716.41
Total Funds Drawdown	\$0.00	\$23.62
Program Funds Drawdown	\$0.00	\$23.62
Program Income Drawdown	\$0.00	\$0.00
Program Income Received	\$0.00	\$0.00
Total Funds Expended	\$23.62	\$23.62
Liberty County	\$23.62	\$23.62
Most Impacted and Distressed Expended	\$0.00	\$0.00
Match Contributed	\$0.00	\$0.00

### **Activity Description:**

Contractor shall reconstruct the existing roadway to its original width by replacing base and surface materials on the roads surface. Proposed improvements will harden, restore, and ensure the function of the road for primary access and emergency vehicle use. As a result of Hurricane Ike the County of Liberty sustained flooding that resulted in drainage infrastructure failure.

### **Location Description:**

Construction shall take place on the following roads of Liberty County: County Road 486 from FM 1413 to 3.3 miles south on CR486, on County Road 603 from Union Pacific Railroad to 1.6 miles north on CR 602

### **Activity Progress Narrative:**

Salary Allocations

### **Accomplishments Performance Measures**

This Report Period Total Cumulative Actual Total / Expected Total



	Beneficiarie	Beneficiaries - Area Benefit Census Method		
	Low	Mod	Total	Low/Mod
# of Persons	0	1895	4855	39.03
LMI%:				

# **Activity Locations**

No Activity Locations found.

# **Other Funding Sources Budgeted - Detail**

### No Other Match Funding Sources Found

#### **Other Funding Sources**

No Other Funding Sources Found Total Other Funding Sources



# DRS220099-5-Precinct 1 HGAC-GLO#13-314-000-7601

Activitiy Category:	Activity Status:
Construction/reconstruction of streets	Under Way
Project Number:	Project Title:
0003	NON-HOUSING
Projected Start Date:	Projected End Date:
03/20/2013	12/31/2018
<b>Benefit Type:</b> Area Benefit (Census)	Completed Activity Actual End Date:
National Objective:	Responsible Organization:
Low/Mod	Liberty County

Overall	Apr 1 thru Jun 30, 2018	To Date
Total Projected Budget from All Sources	N/A	\$2,102,306.52
Total Budget	\$0.00	\$2,102,306.52
Total Obligated	\$0.00	\$2,102,306.52
Total Funds Drawdown	\$63,819.70	\$355,466.46
Program Funds Drawdown	\$63,819.70	\$355,466.46
Program Income Drawdown	\$0.00	\$0.00
Program Income Received	\$0.00	\$0.00
Total Funds Expended	\$104,028.12	\$355,466.46
Liberty County	\$104,028.12	\$355,466.46
Most Impacted and Distressed Expended	\$0.00	\$0.00
Match Contributed	\$0.00	\$0.00

# Activity Description:

Contractor shall clear and grub, re-grade, and reshape existing residential roadside ditches and perform site work associated with construction. Improvements will ensure proper conveyance of storm water away from residencies, reduce flooding significantly. Improvements shall address a failure to function caused by Hurricane Ike. (DREF Eligibility: Category C - Individual Mitigation Measure)

# **Location Description:**

Construction shall take place at easement 385 ft W of CR 4700 from CR 470A to 2,300 ft S of CR 470A, easement between CR 4704 and CR 4700 from 400 ft W of CR 4700 to CR 4701, easement at 865 feet east of CR 4700, 300 ft North of CR 4702 to 350 ft South of CR 4704, easement starting at CR 4701 between CR 4700 and CR 4704, east to a point 325 ft, easement 220 ft west of CR 453 from a point 1,300 ft north of CR 454, to CR 454, easement between CR 4535 and Yaupon Street from a point 220 ft west of CR 453 to a point 650 ft east of CR 4536, easement on CR 4536 from a point 40 ft south of the intersection of Yaupon and CR 4536 to a point 700 ft east of CR 4536, easement, on CR 4533 from 80 ft S of the intersection of CR 4533 to 500 ft E of CR 4533, easement between CR 453 and CR 4533 from 80 ft N of CR 4532 to 260 ft S of CR 4531, easement between CR 4531 and CR 451 from CR 453 to 1,200 ft east of CR 453, easement on CR 443 from 710 ft west of the intersection of CR 443 and Westlake Road to 150 ft south and 50 feet north of CR 443, easement at E. Woodhollow Road from 125 ft north of the intersection of CR 4002 and approximately 50 feet north and 100 feet south of CR 4011, easement on CR 4001 (S. Labbit St) approximately 410 feet east of the intersection of CR 4002 and approximately 265 feet east of the intersection of CR 4002 and approximately 265 feet east of the intersection of CR 4002 and approximately 50 feet north and 50 feet east of the intersection of CR 4001, easement on CR 4001 (County Line Road) approximately 265 feet east of the intersection of CR 4002 and approximately 265 feet east of the intersection of CR 4002 and approximately 50 feet north and 50 f



CR 401, easement on CR 4015 approximately 450 feet south of CR 401 and approximately 50 feet east and 50 feet west of CR 4015, easement between CR 4015 and CR 4017 from 300 ft south of the intersection of CR 4017 and CR 4005 extending west 750 feet and then south about 750 ft, easement between CR 4015 and CR 4017 from a point about 860 feet south of the intersection of CR 4017 and CR 4005 to a point about 800 ft west of CR 4017, easement between CR 4015 and 4017 from 300 feet east of the intersection of CR 4017 and CR 4005 to a point about 800 ft west of CR 4017, easement between CR 4015 and 4017 from 300 feet east of the intersection of CR 401 and CR 4015 extending north 900 feet to the intersection of Ditch D12 and D13, easement between CR 1336 and CR 1333 from 200 ft south of intersection of CR 133 and CR 1333 to CR 1333, easement on CR 1333 just north of the intersection with CR 1335 D (Ave. D) and approximately 50 feet east and 100 feet west of CR 1333, easement on CR 129 approximately 180 feet east of the intersection with CR 1302, and approximately 150 feet north and 50 feet south of CR 129, at easement at 1,280 feet east of the intersection of FM 770 and CR 1900, starting from a point about 200 ft. north of CR 1900 to 8,300 feet south of CR 1900

#### **Activity Progress Narrative:**

Salary Allocations

### **Accomplishments Performance Measures**

	This Report Period Cumulative Actual Total / Ex	
	Total	Total
# of Linear feet of Public	0	0/28200
Activity funds eligible for DREF	0	0/1819903

# **Beneficiaries Performance Measures**

	Beneficiari	Beneficiaries - Area Benefit Census Method		
	Low	/ Mod	Total	Low/Mod
# of Persons	0	) 3523	8443	41.73
LMI%:				

# **Activity Locations**

No Activity Locations found.

# **Other Funding Sources Budgeted - Detail**

### No Other Match Funding Sources Found

#### **Other Funding Sources**

No Other Funding Sources Found Total Other Funding Sources



# DRS220099-5a-Reese Bayou HGAC-GLO#13-314-000-7601

Activitiy Category:	Activity Status:
Dike/dam/stream-river bank repairs	Under Way
Project Number:	Project Title:
0003	NON-HOUSING
Projected Start Date:	Projected End Date:
03/28/2016	12/31/2018
Benefit Type: Area Benefit (Census)	Completed Activity Actual End Date:
National Objective:	Responsible Organization:
Low/Mod	Liberty County

Overall	Apr 1 thru Jun 30, 2018	To Date
Total Projected Budget from All Sources	N/A	\$871,351.76
Total Budget	\$0.00	\$871,351.76
Total Obligated	\$0.00	\$871,351.76
Total Funds Drawdown	\$6,564.33	\$226,924.38
Program Funds Drawdown	\$6,564.33	\$226,924.38
Program Income Drawdown	\$0.00	\$0.00
Program Income Received	\$0.00	\$0.00
Total Funds Expended	\$41,155.65	\$226,924.38
Liberty County	\$41,155.65	\$226,924.38
Most Impacted and Distressed Expended	\$0.00	\$0.00
Match Contributed	\$0.00	\$0.00

# Activity Description:

Contractor shall address hurricane flood debris issues by removing approximately five thousand linear feet (5,000 l.f.) of organic debris at Reese Bayou and grinding it in place. Contractor shall also remove and dispose of approximately five thousand linear feet (5,000 l.f.) of any non-grindable, non-organic debris in Reese Bayou. Work shall occur between FM 787 (downstream end) and Ross Avenue (upstream end). This project will remove debris that prohibits the natural flow of floodwaters and reduce the amount of water that covers roadways, infiltrates septic systems, water wells and damages structures.

### **Location Description:**

Construction shall take place between FM 787 (downstream end) and Ross Avenue (upstream end).

### **Activity Progress Narrative:**

Salary Allocations

### **Accomplishments Performance Measures**

This Report Period Total Cumulative Actual Total / Expected Total



	Beneficiaries	Beneficiaries - Area Benefit Census Method		
	Low	Mod	Total	Low/Mod
# of Persons	0	1630	2520	64.68
LMI%:				

# **Activity Locations**

No Activity Locations found.

# **Other Funding Sources Budgeted - Detail**

# No Other Match Funding Sources Found

#### **Other Funding Sources**

No Other Funding Sources Found Total Other Funding Sources



### Activitiy Category:

Construction/reconstruction of water/sewer lines or systems

**Project Number:** 

0003

**Projected Start Date:** 

09/10/2012

Benefit Type: Area Benefit (Survey)

### National Objective:

Low/Mod

Activity Status: Completed Project Title: NON-HOUSING Projected End Date: 12/31/2018 Completed Activity Actual End Date:

Responsible Organization: Madison County

Overall	Apr 1 thru Jun 30, 2018	To Date
Total Projected Budget from All Sources	N/A	\$686,188.08
Total Budget	\$0.00	\$686,188.08
Total Obligated	\$0.00	\$686,188.08
Total Funds Drawdown	\$0.00	\$686,188.08
Program Funds Drawdown	\$0.00	\$686,188.08
Program Income Drawdown	\$0.00	\$0.00
Program Income Received	\$0.00	\$0.00
Total Funds Expended	\$0.00	\$686,188.08
Most Impacted and Distressed Expended	\$0.00	\$0.00
Match Contributed	\$0.00	\$0.00

### **Activity Description:**

Contractor shall install a new water line from an existing water plant, including approximately sixteen thousand nine hundred linear feet (16,900 LF) of six inch (6 in.) water line (waterline to be encased at bored locations) with gate valves, air release valves, fire hydrants, service taps and meters, new service lines, other associated appurtenances, and perform site work associated with construction. Contractor shall also make improvements to the existing Falba Water Plant, consisting of additional pumps, electrical modifications, new starters, tie to existing lines, and provide any other associated appurtenances. Proposed improvements will ensure that county residents who previously obtained water from individual water wells will be able to maintain water service from a central water supply facility, the Walker County Special Utility District (SUD). Construction shall take place at the Walker County SUD Falba Plant located at 2194 FM 247 and on FM 247 from Falba Plant to approximately 16,900 feet north, just south of FM 1428 south of Midway, Texas. Improvements shall address a failure to function caused by lke.

### **Location Description:**

Construction shall take place at the Walker County SUD Falba Plant located at 2194 FM 247 and on FM 247 from Falba Plant to approximately 16,900 feet north, just south of FM 1428 south of Midway, Texas.

### **Activity Progress Narrative:**



# **Accomplishments Performance Measures**

	This Report Period Cumulative Actual Total /	
	Total	Total
# of public facilities	0	0/1
# of Linear feet of Public	0	0/16900

# **Beneficiaries Performance Measures**

	Beneficiaries - Area Benefit Survey Method			
	Low	Mod	Total	Low/Mod
# of Persons	0	27	28	96.43

### **Activity Locations**

No Activity Locations found.

# **Other Funding Sources Budgeted - Detail**

# No Other Match Funding Sources Found

#### **Other Funding Sources**

No Other Funding Sources Found Total Other Funding Sources



DRS220112-1b-Palacios

HGAC

#### Activitiy Category:

Construction/reconstruction of water/sewer lines or systems

**Project Number:** 

0003

**Projected Start Date:** 

02/21/2013

Benefit Type: Area Benefit (Census)

#### National Objective:

Low/Mod

# Activity Status: Under Way Project Title: NON-HOUSING Projected End Date: 12/31/2018 Completed Activity Actual End Date:

# Responsible Organization:

Matagorda County

Overall	Apr 1 thru Jun 30, 2018	To Date
Total Projected Budget from All Sources	N/A	\$1,561,716.47
Total Budget	\$0.00	\$1,561,716.47
Total Obligated	\$0.00	\$1,561,716.47
Total Funds Drawdown	\$0.00	\$576,787.98
Program Funds Drawdown	\$0.00	\$576,787.98
Program Income Drawdown	\$0.00	\$0.00
Program Income Received	\$0.00	\$0.00
Total Funds Expended	\$75,657.90	\$576,787.98
Matagorda County	\$75,657.90	\$576,787.98
Most Impacted and Distressed Expended	\$0.00	\$0.00
Match Contributed	\$0.00	\$0.00

# **Activity Description:**

Contractor shall replace or rehabilitate deteriorated sewer lines with new six-inch to twelve-inch (6 in. - 12 in.) pipe, installed by pipe bursting and open cut, as well as point repairs. Contractor shall also install related service reconnections, service lines clean outs and rehabilitate or replace manholes in an area bounded by South Bay Boulevard, Duson Avenue, 8th Street, Main Street, 12th Street, Henderson Avenue, 1st Street, and East Bay Boulevard; and an area bounded by St. Mary Street, St. Martin Des Porres, Bayshore Drive, Craymer Avenue, and State Highway 35. The sanitary sewer improvements will ensure continuous operation of the wastewater collection system components and uninterrupted sewage treatment. Improvements shall address a failure to function and direct damage caused by Hurricane Ike.

# **Location Description:**

Construction shall take place on Craymer Street from 4th Street to West End of Line, on Green Avenue from 4th Street to Renee Street, on Renee Street from Green Avenue to End of Line, on Rorem Avenue from Alley between 1st Street and 2nd Street to 1st Street, on Second Street from alley between Perryman Avenue and Magnusson Avenue to alley between Magnusson Avenue and Rorem Avenue, on Second Street from alley between Henderson and Rorem to alley between Rorem and Hagnusson Avenue, on Lucas Avenue from alley between 1st Street and 2nd Street to 1st Street, on Lucas Avenue from alley between 1st Street and 2nd Street to 2nd Street, on First Street from Lucas Avenue to Morton Avenue, on Morton Avenue from 1st Street to alley between 1st Street and East Bay Boulevard, on Easement South of 2nd Street from Duson Avenue to South Bay Boulevard, on South Bay Boulevard from alley south of 2nd Street to 1st Street, on 4th Street from alley between Duson Avenue and Commerce Street to alley between Commerce Street and Main Street, and on alley between Commerce Street and Main Street from 4th Street West to end of line.



### **Activity Progress Narrative:**

During the reporting period, the Matagorda County Palacios sewer facilities were underway.

# **Accomplishments Performance Measures**

	This Report Period	Cumulative Actual Total / Expected
	Total	Total
# of Linear feet of Public	0	0/5096

# **Beneficiaries Performance Measures**

	Beneficiarie	Beneficiaries - Area Benefit Census Method		
	Low	Mod	Total	Low/Mod
# of Persons	0	2696	5149	52.36
LMI%:				

# **Activity Locations**

No Activity Locations found.

# **Other Funding Sources Budgeted - Detail**

### No Other Match Funding Sources Found

#### **Other Funding Sources**

No Other Funding Sources Found Total Other Funding Sources



DRS220123-14-DETCOG-GLO#12-488-000-6660

Activitiy Category:	Activity Status:
Acquisition, construction, reconstruction of public facilities	Under Way
Project Number:	Project Title:
0003	NON-HOUSING
Projected Start Date:	Projected End Date:
03/09/2015	12/31/2018
Benefit Type: Area Benefit (Census)	Completed Activity Actual End Date:
National Objective:	Responsible Organization:
Low/Mod	Nacogdoches

Overall	Apr 1 thru Jun 30, 2018	To Date
Total Projected Budget from All Sources	N/A	\$236,812.37
Total Budget	\$0.00	\$236,812.37
Total Obligated	\$0.00	\$236,812.37
Total Funds Drawdown	\$0.00	\$156,224.48
Program Funds Drawdown	\$0.00	\$156,224.48
Program Income Drawdown	\$0.00	\$0.00
Program Income Received	\$0.00	\$0.00
Total Funds Expended	\$69.38	\$156,224.48
Nacogdoches	\$69.38	\$156,224.48
Most Impacted and Distressed Expended	\$0.00	\$0.00
Match Contributed	\$0.00	\$0.00

#### **Activity Description:**

Contractor shall purchase and install one (1) permanently-affixed one hundred to four hundred kilowatt (100 kW-400 kW) generator; all equipped with transfer switches and associated appurtenances. Contractor shall also install generator foundations, site fencing, access drives, and any additional site work associated with construction. Installation of the backup generators will ensure continuous operation of the public works building. Improvements shall address a failure to function caused by Hurricane Ike.

#### **Location Description:**

Construction shall take place at the Public Works Building, 3812 NW Stallings Drive in Nacogdoches, Texas.

### **Activity Progress Narrative:**

Salary Allocations

# **Accomplishments Performance Measures**

	This Report Period	Cumulative Actual Total / Expected
	Total	Total
# of public facilities	0	1/1



	Beneficiaries - Area Benefit Census Method			
	Low	Mod	Total	Low/Mod
# of Persons	0	13400	26197	51.15

LMI%:

# **Activity Locations**

No Activity Locations found.

# **Other Funding Sources Budgeted - Detail**

# No Other Match Funding Sources Found

#### **Other Funding Sources**

No Other Funding Sources Found Total Other Funding Sources



DRS220123-1a-DETCOG-GLO#12-488-000-6660

### Activitiy Category:

Construction/reconstruction of water/sewer lines or systems

**Project Number:** 

0003

**Projected Start Date:** 

06/29/2012

Benefit Type: Area Benefit (Census)

#### National Objective:

Low/Mod

# Activity Status: Under Way Project Title: NON-HOUSING Projected End Date: 12/31/2018 Completed Activity Actual End Date:

#### **Responsible Organization:** Nacogdoches

Overall	Apr 1 thru Jun 30, 2018	To Date
Total Projected Budget from All Sources	N/A	\$1,806,324.35
Total Budget	\$0.00	\$1,806,324.35
Total Obligated	\$0.00	\$1,806,324.35
Total Funds Drawdown	\$0.00	\$1,721,260.35
Program Funds Drawdown	\$0.00	\$1,721,260.35
Program Income Drawdown	\$0.00	\$0.00
Program Income Received	\$0.00	\$0.00
Total Funds Expended	\$69.38	\$1,721,260.35
Nacogdoches	\$69.38	\$1,721,260.35
Most Impacted and Distressed Expended	\$0.00	\$0.00
Match Contributed	\$0.00	\$0.00

### **Activity Description:**

Contractor shall purchase and install three (3) permanently-affixed three hundred to six hundred kilowatt (300 kW-600 kW) generators, three (3) permanently-affixed two hundred to three hundred kilowatt (200 kW-300 kW) generators, one (1) permanently-affixed nine hundred to one thousand two hundred kilowatt (900 kW-1,200 kW) generator, and one (1) permanently-affixed twenty kilowatt to fifty kilowatt (20 kW-50 kW) generator, all equipped with transfer switches and associated appurtenances. Contractor shall also install generator foundations, access drive(s), and perform any additional site work associated with construction. Installation of the backup generators will ensure continuous operation of the water wells/pump stations and uninterrupted water service. Construction shall take place at Water Well No. 9 at 4513 US Highway 59 South, Water Well No. 11 at 5576 US Highway 59 South, Water Well No. 7 at 5001 Old Lufkin Road, Water Well No. 8 at 2240 US Highway 59 South, Martinsville Elevated Tank at 2603 Park Street, Post Oak Pump Station at 427 Shepherd Road, Southwest Pump Station at 3300 FM 225, and Water Well No. 10 at the intersection of Rayburn Drive and FM 1275 in Nacogdoches, Texas. Improvements shall address a failure to function caused by Hurricane Ike.

Contractor shall purchase and install three (3) permanently-affixed three hundred to six hundred kilowatt (300 kW-600 kW) generators, three (3) permanently-affixed two hundred to three hundred kilowatt (200 kW-300 kW) generators, one (1) permanently-affixed nine hundred to one thousand two hundred kilowatt (900 kW-1,200 kW) generator, and six (6) permanently-affixed ten kilowatt to sixty kilowatt (10 kW-60 kW) generator, all equipped with transfer switches and associated appurtenances. Contractor shall also install generator foundations, access drive(s), and perform any additional site work associated with construction. Installation of the backup generators will ensure continuous operation of the water wells/pump stations and uninterrupted water service. Construction shall take place at Water Well No. 9 at 4513 US Highway 59 South, Water Well No. 7 at 5001 Old Lufkin Road, Water Well No. 8 at 2240 US Highway 59 South, Martinsville Elevated



Tank at 2603 Park Street, Post Oak Pump Station at 427 Shepherd Road, Southwest Pump Station at 3300 FM 225, and Water Well No. 10 at the intersection of Rayburn Drive and FM 1275, Elevated Tank-Zula at 120 Zula Street, Elevated Tank-Austin at 225 Parrot Drive, Elevated Tank-SFA at 1928 N University Drive, Elevated Tank-Beulah at 1051 County Road 220, Elevated Tank-Moore at 231 Millard Crossing in Nacogdoches, Texas. Improvements shall address a failure to function caused by Hurricane Ike.

### **Location Description:**

Construction shall take place at Water Well No. 9 at 4513 US Highway 59 South, Water Well No. 11 at 5576 US Highway 59 South, Water Well No. 7 at 5001 Old Lufkin Road, Water Well No. 8 at 2240 US Highway 59 South, Martinsville Elevated Tank at 2603 Park Street, Post Oak Pump Station at 427 Shepherd Road, Southwest Pump Station at 3300 FM 225, and Water Well No. 10 at the intersection of Rayburn Drive and FM 1275, Elevated Tank-Zula at 120 Zula Street, Elevated Tank-Austin at 225 Parrot Drive, Elevated Tank-SFA at 1928 N University Drive, Elevated Tank-Beulah at 1051 County Road 220, Elevated Tank-Moore at 231 Millard Crossing in Nacogdoches, Texas.

#### **Activity Progress Narrative:**

Salary Allocations

### **Accomplishments Performance Measures**

	This Report Period	<b>Cumulative Actual Total / Expected</b>
	Total	Total
# of public facilities	0	13/13

# **Beneficiaries Performance Measures**

	Beneficiaries - Area Benefit Census Method			l i
	Low	Mod	Total	Low/Mod
# of Persons	0	13400	26197	51.15
n				

# **Activity Locations**

LMI%:

No Activity Locations found.

# **Other Funding Sources Budgeted - Detail**

#### **No Other Match Funding Sources Found**

#### **Other Funding Sources**

No Other Funding Sources Found Total Other Funding Sources





DRS220123-1b-DETCOG-GLO#12-488-000-6660

### Activitiy Category:

Construction/reconstruction of water/sewer lines or systems

Project Number:

0003

Projected Start Date:

06/29/2012

Benefit Type: Area Benefit (Census)

# National Objective:

Low/Mod

# Activity Status: Under Way Project Title: NON-HOUSING Projected End Date: 12/31/2018 Completed Activity Actual End Date:

Responsible Organization: Nacogdoches

Overall	Apr 1 thru Jun 30, 2018	To Date
Total Projected Budget from All Sources	N/A	\$386,583.94
Total Budget	\$0.00	\$386,583.94
Total Obligated	\$0.00	\$386,583.94
Total Funds Drawdown	\$4,000.00	\$386,583.94
Program Funds Drawdown	\$4,000.00	\$386,583.94
Program Income Drawdown	\$0.00	\$0.00
Program Income Received	\$0.00	\$0.00
Total Funds Expended	\$4,069.38	\$386,583.94
Nacogdoches	\$4,069.38	\$386,583.94
Most Impacted and Distressed Expended	\$0.00	\$0.00
Match Contributed	\$0.00	\$0.00

### **Activity Description:**

Contractor shall purchase and install one (1) permanently-affixed one hundred to two hundred kilowatt (100 kW - 200 kW) generator, one (1) permanently-affixed fifty to one hundred fifty kilowatt (50 kW - 150 kW) generator, and one (1) permanently-affixed three hundred to five hundred kilowatt (300 kW - 500 kW) generator, all equipped with transfer switches and associated appurtenances. Contractor shall also install generator foundations, site fencing, access drives, and any additional site work associated with construction. Installation of the backup generators will ensure continuous operation of the lift station and uninterrupted sewage treatment. Construction shall take place at the Woden Road Lift Station at 3654 Woden Road, Kingwood Lift Station at 620 Summers Road and the Wastewater Treatment Plant at 2996 FM 1275 in Nacogdoches, Texas. Improvements shall address a failure to function caused by Hurricane Ike.

# **Location Description:**

Construction shall take place at the following locations in Nacogdoches, Texas: Woden Road Lift Station located at 3654 Woden Road (100-200 kW), Kingwood Lift Station located at 620 Summers Road (50-150kW), and Wastewater Treatment Plant located at 2996 FM 1275 (300-500kW).

# **Activity Progress Narrative:**

Salary Allocations



# **Accomplishments Performance Measures**

	This Report Period	Cumulative Actual Total / Expected
	Total	Total
# of public facilities	0	11/3

# **Beneficiaries Performance Measures**

	Beneficiaries - Area Benefit Census Method			
	Low Mod Total Low/Mod			Low/Mod
# of Persons	0	13400	26197	51.15

LMI%:

# **Activity Locations**

No Activity Locations found.

# **Other Funding Sources Budgeted - Detail**

# No Other Match Funding Sources Found

**Other Funding Sources** 

No Other Funding Sources Found Total Other Funding Sources



# DRS220141-4-SETRPC-GLO#13-145-000-7233

Activitiy Category:	Activity Status:
Construction/reconstruction of streets	Under Way
Project Number:	Project Title:
0003	NON-HOUSING
Projected Start Date:	Projected End Date:
05/22/2017	12/31/2018
Benefit Type: Area Benefit (Census)	Completed Activity Actual End Date:
National Objective:	Responsible Organization:
Low/Mod	Pine Forest

Overall	Apr 1 thru Jun 30, 2018	To Date
Total Projected Budget from All Sources	N/A	\$100,398.16
Total Budget	\$0.00	\$100,398.16
Total Obligated	\$0.00	\$100,398.16
Total Funds Drawdown	\$0.00	\$5,254.66
Program Funds Drawdown	\$0.00	\$5,254.66
Program Income Drawdown	\$0.00	\$0.00
Program Income Received	\$0.00	\$0.00
Total Funds Expended	\$817.16	\$5,254.66
Pine Forest	\$817.16	\$5,254.66
Most Impacted and Distressed Expended	\$0.00	\$0.00
Match Contributed	\$0.00	\$0.00

### **Activity Description:**

Grantee shall correct damaged culverts, perform related ditch grading and site work associated with construction. Proposed improvements will restore and ensure the function of the street for primary access and emergency vechicle use.

# **Location Description:**

Construction shall take place at the following location in pine Forest, Texas: Nagel Drive from Lakeview Cutoff Street to 1780 feet southwest census tracts 216-217, census blocks 1000, 1001, 1002, 1003, 1004, 1005, 1006, 1011, 1027, 1041, 1045

### **Activity Progress Narrative:**

Salary Allocations

# **Accomplishments Performance Measures**

	This Report Period	<b>Cumulative Actual Total / Expected</b>
	Total	Total
# of Linear feet of Public	0	0/1780



	Beneficiaries - Area Benefit Census Method			
	Low	Mod	Total	Low/Mod
# of Persons	150	0	385	38.96

LMI%:

# **Activity Locations**

No Activity Locations found.

# **Other Funding Sources Budgeted - Detail**

# No Other Match Funding Sources Found

#### **Other Funding Sources**

No Other Funding Sources Found Total Other Funding Sources



# DRS220141-5-SETRPC-GLO#13-145-000-7233

Activitiy Category:	Activity Status:
Construction/reconstruction of streets	Under Way
Project Number:	Project Title:
0003	NON-HOUSING
Projected Start Date:	Projected End Date:
11/06/2012	12/31/2018
Benefit Type: Area Benefit (Survey)	Completed Activity Actual End Date:
National Objective:	Responsible Organization:
Urgent Need	Pine Forest

Overall	Apr 1 thru Jun 30, 2018	To Date
Total Projected Budget from All Sources	N/A	\$420,554.98
Total Budget	\$0.00	\$420,554.98
Total Obligated	\$0.00	\$420,554.98
Total Funds Drawdown	\$0.00	\$398,805.28
Program Funds Drawdown	\$0.00	\$398,805.28
Program Income Drawdown	\$0.00	\$0.00
Program Income Received	\$0.00	\$0.00
Total Funds Expended	\$67.15	\$398,805.28
Pine Forest	\$67.15	\$398,805.28
Most Impacted and Distressed Expended	\$0.00	\$0.00
Match Contributed	\$0.00	\$0.00

### **Activity Description:**

Contractor shall perform site excavation of approximately thirty-six thousand two hundred fifty cubic yards (36,250 c.y.) for expansion of the existing detention pond, and perform site work including fence clearing of two (2) gates, culvert, and access associated with construction. In addition, Contractor shall seed, water, and fertilize the area at the pond site. Proposed improvements will significantly increase the capacity of the existing drainage system and reduce flooding. Construction shall take place at the following location in Pine Forest, Texas: On: Tiger Creek - West Detention Pond Approximately 600 feet southeast of the intersection of Lakeview Cutoff Street and Kilmer Drive. Improvements shall address a failure to function caused by Hurricane Ike. (DREF Eligibility: Category C - Individual Mitigation Measure)

# **Location Description:**

Construction shall take place at the following location in Pine Forest, Texas: On: Tiger Creek - West Detention Pond Approximately 600 feet southeast of the intersection of Lakeview Cutoff Street and Kilmer Drive.

# Activity Progress Narrative:

Salary Allocations





# **Accomplishments Performance Measures**

	This Report Period	Cumulative Actual Total / Expected
	Total	Total
Activity funds eligible for DREF	0	0/503182

**Beneficiaries Performance Measures** 

	Beneficiaries - Area Benefit Survey Method			
	Low	Mod	Total	Low/Mod
# of Persons	0	193	619	31.18

# **Activity Locations**

No Activity Locations found.

# **Other Funding Sources Budgeted - Detail**

# No Other Match Funding Sources Found

#### **Other Funding Sources**

No Other Funding Sources Found Total Other Funding Sources





# DRS220146-4-Gantry St. DETCOG-GLO#12-526-000-6757

Activitiy Category:	Activity Status:
Construction/reconstruction of streets	Under Way
Project Number:	Project Title:
0003	NON-HOUSING
Projected Start Date:	Projected End Date:
08/01/2012	12/31/2018
Benefit Type: Area Benefit (Census)	Completed Activity Actual End Date:
National Objective:	Responsible Organization:
Urgent Need	Polk County

Overall	Apr 1 thru Jun 30, 2018	To Date
Total Projected Budget from All Sources	N/A	\$287,114.65
Total Budget	\$0.00	\$287,114.65
Total Obligated	\$0.00	\$287,114.65
Total Funds Drawdown	\$0.00	\$287,114.65
Program Funds Drawdown	\$0.00	\$287,114.65
Program Income Drawdown	\$0.00	\$0.00
Program Income Received	\$0.00	\$0.00
Total Funds Expended	\$85.03	\$287,114.65
Polk County	\$85.03	\$287,114.65
Most Impacted and Distressed Expended	\$0.00	\$0.00
Match Contributed	\$0.00	\$0.00

# Activity Description:

Contractor shall re-shape, re-grade, and re-compact an approximately one thousand four hundred linear feet (1,400 LF) of existing county roadway to its original width. Grantee shall furnish and install stabilized subgrade with lime, construct flexible base, apply asphaltic prime coat, construct a two-inch HMAC surface, and perform earthwork for paving. Contractor shall also install new culverts ranging in size from eighteen to thirty-six inches (18 in. – 36 in.), remove debris from drainage ditches, and perform site work associated with construction. Proposed improvements will restore and ensure the function of the road for primary access and emergency vehicle use. Construction shall take place along Gantry Street from FM 356 to Howard Pickens Road in Polk County, Texas. Improvements shall address direct damage caused by Hurricane Ike.

# **Location Description:**

Construction shall take place along Gantry Street from FM 356 to Howard Pickens Road in Polk County, Texas.

# Activity Progress Narrative:

Salary Allocations



# **Accomplishments Performance Measures**

	This Report Period	<b>Cumulative Actual Total / Expected</b>
	Total	Total
# of Linear feet of Public	0	1596/1400

# **Beneficiaries Performance Measures**

	Beneficiaries - Area Benefit Census Method			
Low Mod				Low/Mod
# of Persons	0	344	1265	27.19

LMI%:

# **Activity Locations**

No Activity Locations found.

# **Other Funding Sources Budgeted - Detail**

# No Other Match Funding Sources Found

**Other Funding Sources** 

No Other Funding Sources Found Total Other Funding Sources





# DRS220146-4-Hillbilly Heaven DETCOG-GLO#12-526-000-6757

Activitiy Category:	Activity Status:	
Construction/reconstruction of streets	Under Way	
Project Number:	Project Title:	
0003	NON-HOUSING	
Projected Start Date:	Projected End Date:	
08/01/2012	12/31/2018	
Benefit Type: Area Benefit (Census)	Completed Activity Actual End Date:	
National Objective:	Responsible Organization:	
Urgent Need	Polk County	

Overall	Apr 1 thru Jun 30, 2018	To Date
Total Projected Budget from All Sources	N/A	\$741,347.46
Total Budget	\$0.00	\$741,347.46
Total Obligated	\$0.00	\$741,347.46
Total Funds Drawdown	\$0.00	\$741,347.46
Program Funds Drawdown	\$0.00	\$741,347.46
Program Income Drawdown	\$0.00	\$0.00
Program Income Received	\$0.00	\$0.00
Total Funds Expended	\$85.04	\$741,347.46
Polk County	\$85.04	\$741,347.46
Most Impacted and Distressed Expended	\$0.00	\$0.00
Match Contributed	\$0.00	\$0.00

### **Activity Description:**

Contractor shall remove and replace the existing low water crossing and County Road. Contractor shall construct concrete abutments, bents, pre-stressed concrete pilings, reinforced concrete deck, traffic railing, install metal beam guard fence and end treatments, and install pre-stressed concrete beams. Approximately nine hundred linear feet (900 lf) of existing approach roadway shall be reconstructed with HMAC base and new HMAC surface. Contractor shall also provide erosion protection and perform site work associated with construction. Proposed improvements will restore and ensure the function of the roadway and bridge for primary access and emergency vehicle use. Construction shall take place along Hillbilly Heaven Road from Bob Wills Road to Minnie Pearl Road in Polk County, Texas. Improvements shall address direct damage caused by Hurricane Ike.

# **Location Description:**

Construction shall take place along Hillbilly Heaven Road from Bob Wills Road to Minnie Pearl Road in Polk County, Texas.

# Activity Progress Narrative:

Salary Allocations



#### **Accomplishments Performance Measures**

	This Report Period	<b>Cumulative Actual Total / Expected</b>
	Total	Total
# of Linear feet of Public	0	550/900

#### **Beneficiaries Performance Measures**

	Beneficiaries - Area Benefit Census Method			
	Low Mod Total Low/			Low/Mod
# of Persons	0	477	1272	37.50

LMI%:

## **Activity Locations**

No Activity Locations found.

# **Other Funding Sources Budgeted - Detail**

# No Other Match Funding Sources Found

**Other Funding Sources** 

No Other Funding Sources Found Total Other Funding Sources





## DRS220146-4-Magnum Rd. DETCOG-GLO#12-526-000-6757

Activitiy Category:	Activity Status:
Construction/reconstruction of streets	Under Way
Project Number:	Project Title:
0003	NON-HOUSING
Projected Start Date:	Projected End Date:
08/01/2012	12/31/2018
Benefit Type: Area Benefit (Census)	Completed Activity Actual End Date:
National Objective:	Responsible Organization:
Low/Mod	Polk County

Overall	Apr 1 thru Jun 30, 2018	To Date
Total Projected Budget from All Sources	N/A	\$81,743.68
Total Budget	\$0.00	\$81,743.68
Total Obligated	\$0.00	\$81,743.68
Total Funds Drawdown	\$0.00	\$81,743.68
Program Funds Drawdown	\$0.00	\$81,743.68
Program Income Drawdown	\$0.00	\$0.00
Program Income Received	\$0.00	\$0.00
Total Funds Expended	\$85.03	\$81,743.68
Polk County	\$85.03	\$81,743.68
Most Impacted and Distressed Expended	\$0.00	\$0.00
Match Contributed	\$0.00	\$0.00

#### Activity Description:

Contractor shall remove and replace existing culverts with new box culverts ranging in size from eight foot wide by four foot high to eight foot wide by 6 foot high (8 ft. x 4 ft. - 8 ft. x 6 ft.). Contractor shall construct wing-walls, seal slab, guardrails and develop erosion control measures. Contractor shall also repair approximately four hundred linear feet (400 lf) of pavement and perform site work associated with construction. Proposed improvement will significantly increase the capacity of the culvert crossing and restore and ensure the function of the roadway for primary access and emergency vehicle use. Construction shall take place along Mangum Road 0.9 mi. northwest of the intersection of Mangum Road and FM Highway 350 in Polk County, Texas. Improvements shall address a failure to function caused by Hurricane Ike.

#### **Location Description:**

Construction shall take place along Mangum Road 0.9 mi. northwest of the intersection of Mangum Road and FM Highway 350 in Polk County, Texas.

#### **Activity Progress Narrative:**

Salary Allocations





#### **Accomplishments Performance Measures**

	This Report Period	<b>Cumulative Actual Total / Expected</b>
	Total	Total
# of Linear feet of Public	0	100/400

#### **Beneficiaries Performance Measures**

	Beneficiaries - Area Benefit Census Method			
	Low Mod Total Low/Mo			
# of Persons	0	1260	2269	55.53

LMI%:

## **Activity Locations**

No Activity Locations found.

# **Other Funding Sources Budgeted - Detail**

# No Other Match Funding Sources Found

**Other Funding Sources** 

No Other Funding Sources Found Total Other Funding Sources



# DRS220146-4-Onalaska Loop DETCOG-GLO#12-526-000-6757

Activitiy Category:	Activity Status:
Construction/reconstruction of streets	Under Way
Project Number:	Project Title:
0003	NON-HOUSING
Projected Start Date:	Projected End Date:
08/01/2012	12/31/2018
Benefit Type: Area Benefit (Census)	Completed Activity Actual End Date:
National Objective:	Responsible Organization:
Urgent Need	Polk County

Overall	Apr 1 thru Jun 30, 2018	To Date
Total Projected Budget from All Sources	N/A	\$424,050.46
Total Budget	\$0.00	\$424,050.46
Total Obligated	\$0.00	\$424,050.46
Total Funds Drawdown	\$0.00	\$424,050.46
Program Funds Drawdown	\$0.00	\$424,050.46
Program Income Drawdown	\$0.00	\$0.00
Program Income Received	\$0.00	\$0.00
Total Funds Expended	\$85.03	\$424,050.46
Polk County	\$85.03	\$424,050.46
Most Impacted and Distressed Expended	\$0.00	\$0.00
Match Contributed	\$0.00	\$0.00

#### **Activity Description:**

Contractor shall re-grade, re-construct, re-claim, and re-compact approximately six thousand three hundred linear feet (6,300 lf) of the existing county roadway to its original width. Contractor shall apply asphaltic prime coat, construct a Hot Mix Asphalt Concrete (HMAC) surface, remove debris from drainage ditches and culverts and perform site work associated with construction. Proposed improvements will restore and ensure the function of the road for primary access and emergency vehicle use. Construction shall take place along Onalaska Loop Road from FM 356 to FM 3459 in Polk County, Texas. Improvements shall address direct damage caused by Hurricane Ike.

#### **Location Description:**

Construction shall take place along Onalaska Loop Road from FM 356 to FM 3459 in Polk County, Texas.

#### **Activity Progress Narrative:**

Salary Allocations

#### **Accomplishments Performance Measures**

This Report Period Total Cumulative Actual Total / Expected Total



#### **Beneficiaries Performance Measures**

	<b>Beneficiaries - Area Benefit Census Method</b>			
	Low	Mod	Total	Low/Mod
# of Persons	0	801	1612	49.69
LMI%:				

#### **Activity Locations**

No Activity Locations found.

## **Other Funding Sources Budgeted - Detail**

#### No Other Match Funding Sources Found

#### **Other Funding Sources**

No Other Funding Sources Found Total Other Funding Sources



#### Activitiy Category:

Construction/reconstruction of streets

Project Number: 0003

Projected Start Date: 08/01/2012

Benefit Type: Area Benefit (Census)

#### National Objective: Urgent Need

DRS220146-4-Plant Rd. DETCOG-GLO#12-526-000-6757

> Activity Status: Under Way Project Title: NON-HOUSING Projected End Date: 12/31/2018 Completed Activity Actual End Date:

**Responsible Organization:** Polk County

Overall	Apr 1 thru Jun 30, 2018	To Date
Total Projected Budget from All Sources	N/A	\$1,720,243.14
Total Budget	\$0.00	\$1,720,243.14
Total Obligated	\$0.00	\$1,720,243.14
Total Funds Drawdown	\$0.00	\$1,720,243.14
Program Funds Drawdown	\$0.00	\$1,720,243.14
Program Income Drawdown	\$0.00	\$0.00
Program Income Received	\$0.00	\$0.00
Total Funds Expended	\$85.04	\$1,720,243.14
Polk County	\$85.04	\$1,720,243.14
Most Impacted and Distressed Expended	\$0.00	\$0.00
Match Contributed	\$0.00	\$0.00

#### **Activity Description:**

Contractor shall re-shape, re-grade, and compact approximately five thousand five hundred linear feet (5,500 lf) of the existing county roadway to its original width. Contractor shall stabilize subgrade, construct flexible base, apply prime coat, place hot mix asphaltic surface and construct roadway and driveway turnouts. Contractor shall also replace existing culverts ranging in size from eighteen to thirty inches (18 – 30 in.), and install safety end treatments. In addition, Contractor shall remove and clear debris, provide associated appurtenances, and perform site work associated with construction. Proposed improvements will restore and ensure the function of the road for primary access and emergency vehicle use. Construction shall take place along Plant Road from Hwy 59 (Corrigan City Limits) to Plant entrance in Polk County, Texas. Improvements shall address direct damage caused by Hurricane Ike.

#### **Location Description:**

Construction shall take place along Plant Road from Hwy 59 (Corrigan City Limits) to Plant entrance in Polk County, Texas.

#### **Activity Progress Narrative:**

Salary Allocations



#### **Accomplishments Performance Measures**

	This Report Period	Cumulative Actual Total / Expected
	Total	Total
# of Linear feet of Public	0	4470/5500

#### **Beneficiaries Performance Measures**

	Beneficiaries - Area Benefit Census Method			
	Low Mod Total Lo			Low/Mod
# of Persons	0	270	665	40.60

LMI%:

## **Activity Locations**

No Activity Locations found.

# **Other Funding Sources Budgeted - Detail**

# No Other Match Funding Sources Found

**Other Funding Sources** 

No Other Funding Sources Found Total Other Funding Sources



# DRS220146-4-Road Improvements DETCOG-GLO#12-526-000-6757

Activitiy Category:	Activity Status:
Construction/reconstruction of streets	Under Way
Project Number:	Project Title:
0003	NON-HOUSING
Projected Start Date:	Projected End Date:
08/01/2012	12/31/2018
Benefit Type: Area Benefit (Census)	Completed Activity Actual End Date:
National Objective:	Responsible Organization:
Urgent Need	Polk County

Overall	Apr 1 thru Jun 30, 2018	To Date
Total Projected Budget from All Sources	N/A	\$1,013,981.55
Total Budget	\$0.00	\$1,013,981.55
Total Obligated	\$0.00	\$1,013,981.55
Total Funds Drawdown	\$0.00	\$1,013,981.55
Program Funds Drawdown	\$0.00	\$1,013,981.55
Program Income Drawdown	\$0.00	\$0.00
Program Income Received	\$0.00	\$0.00
Total Funds Expended	\$85.03	\$1,013,981.55
Polk County	\$85.03	\$1,013,981.55
Most Impacted and Distressed Expended	\$0.00	\$0.00
Match Contributed	\$0.00	\$0.00

#### **Activity Description:**

Contractor shall replace and widen two (2) existing thirty-foot (30 ft.) long wooden bridge structure with concrete bridge structure. Bridge shall be widened from eighteen to twenty-six feet (18 - 26 ft.). Contractor shall construct concrete abutments, pre-stressed concrete pilings, concrete deck, approach slab, traffic rail, install metal beam guard fence and end treatments, and install pre-stressed concrete beams. Approximately six hundred linear feet (600 lf) of existing approach roadway shall be reconstructed with HMAC base and new hot mix asphaltic surface. Contractor shall also provide erosion protection and perform site work associated with construction. Proposed improvements will restore and ensure the function of the roadway and bridge for primary access and emergency vehicle use. Construction shall take place along Plantation Road at Turkey Creek Crossing (between Turkey Creek Drive and Boone Road) and along Turkey Creek Drive at Turkey Creek Crossing (between Ole Miss Road and Rhett's Run Road) in Polk County, Texas. Additionally, Contractor shall re-shape, re-grade, and re-compact approximately eighteen thousand linear feet (18,000 l.f.) of existing roadway to its original width. Contractor shall stabilize subgrade, construct HMAC base, apply seal coat, place hot mix asphaltic surface, provide associated appurtenances, and perform site work associated with construction. Proposed improvements will restore and ensure the function of the roadway for primary access and emergency vehicle use. Construction shall take place along Tom Cummings Road from US 190 to S Plant Road/Tom Cummings Road, S Plant Road/Tom Cummings Road from Tom Cummings Rd/Jack Netties Road to Southland Plantation Road, and Southland Plantation Road from S Plant Road/Tom Cummings Road to Stonewall Trail Road in Polk County, Texas. Improvements shall address direct damage caused by Hurricane Ike.

#### **Location Description:**



Construction shall take place along Tom Cummings Road from US 190 to S Plant Road/Tom Cummings Road; on S Plant Road/Tom Cummings Road from Tom Cummings Rd/Jack Netties Road to Southland Plantation Road; and on Southland Plantation Road from S Plant Road/Tom Cummings Road to Stonewall Trail Road in Polk County, Texas. Also, Construction shall take place along Plantation Road at Turkey Creek Crossing (between Turkey Creek Drive and Boone Road) and along Turkey Creek Drive at Turkey Creek Crossing (between Ole Miss Road and Rhett's Run Road) in Polk County, Texas.

#### **Activity Progress Narrative:**

Salary Allocations

#### **Accomplishments Performance Measures**

	This Report Period	Cumulative Actual Total / Expected
	Total	Total
# of Linear feet of Public	0	1400/18600

**Beneficiaries Performance Measures** 

	Beneficiaries - A	rea Benefit Cer	isus Method	l i
	Low	Mod	Total	Low/Mod
# of Persons	0	782	2365	33.07

LMI%:	

#### **Activity Locations**

No Activity Locations found.

#### **Other Funding Sources Budgeted - Detail**

#### **No Other Match Funding Sources Found**

#### **Other Funding Sources**

No Other Funding Sources Found Total Other Funding Sources



# DRS220146-4-Texas Landing/Buffalo DETCOG-GLO#12-526-000-6757

Activitiy Category:	Activity Status:
Construction/reconstruction of streets	Under Way
Project Number:	Project Title:
0003	NON-HOUSING
Projected Start Date:	Projected End Date:
08/01/2012	12/31/2018
Benefit Type: Area Benefit (Census)	Completed Activity Actual End Date:
National Objective:	Responsible Organization:
Urgent Need	Polk County

Overall	Apr 1 thru Jun 30, 2018	To Date
Total Projected Budget from All Sources	N/A	\$52,347.67
Total Budget	\$0.00	\$52,347.67
Total Obligated	\$0.00	\$52,347.67
Total Funds Drawdown	\$0.00	\$52,347.67
Program Funds Drawdown	\$0.00	\$52,347.67
Program Income Drawdown	\$0.00	\$0.00
Program Income Received	\$0.00	\$0.00
Total Funds Expended	\$85.03	\$52,347.67
Polk County	\$85.03	\$52,347.67
Most Impacted and Distressed Expended	\$0.00	\$0.00
Match Contributed	\$0.00	\$0.00

#### **Activity Description:**

Contractor shall remove and replace existing culverts with new culverts ranging in size from eighteen to thirty inches (18 in. – 30 in.). Contractor shall develop erosion control measures, repair pavement, and perform site work associated with construction. Proposed improvement will significantly increase the capacity of the culvert crossing. Improvements will also restore and ensure the function of the roadway for primary access and emergency vehicle use. Construction shall take place along Buffalo Court approximately 120 feet from the intersection of Buffalo Court and Texas Landing in Polk County, Texas. Improvements shall address a failure to function caused by Hurricane Ike.

#### **Location Description:**

Construction shall take place along Buffalo Court approximately 120 feet from the intersection of Buffalo Court and Texas Landing in Polk County, Texas.

#### **Activity Progress Narrative:**

Salary Allocations



## **Accomplishments Performance Measures**

	This Report Period	Cumulative Actual Total / Expected
	Total	Total
# of Linear feet of Public	0	50/150

#### **Beneficiaries Performance Measures**

	Beneficiaries - Area Benefit Census Method			
	Low	Mod	Total	Low/Mod
# of Persons	0	528	1412	37.39

LMI%:

## **Activity Locations**

No Activity Locations found.

# **Other Funding Sources Budgeted - Detail**

## No Other Match Funding Sources Found

**Other Funding Sources** 

No Other Funding Sources Found Total Other Funding Sources





# DRS220146-4-Wobbly Bobbly DETCOG-GLO#12-526-000-6757

Activitiy Category:	Activity Status:
Construction/reconstruction of streets	Under Way
Project Number:	Project Title:
0003	NON-HOUSING
Projected Start Date:	Projected End Date:
08/01/2012	12/31/2018
Benefit Type: Area Benefit (Census)	Completed Activity Actual End Date:
National Objective:	Responsible Organization:
Low/Mod	Polk County

Overall	Apr 1 thru Jun 30, 2018	To Date
Total Projected Budget from All Sources	N/A	\$225,176.23
Total Budget	\$0.00	\$225,176.23
Total Obligated	\$0.00	\$225,176.23
Total Funds Drawdown	\$0.00	\$225,176.23
Program Funds Drawdown	\$0.00	\$225,176.23
Program Income Drawdown	\$0.00	\$0.00
Program Income Received	\$0.00	\$0.00
Total Funds Expended	\$85.03	\$225,176.23
Polk County	\$85.03	\$225,176.23
Most Impacted and Distressed Expended	\$0.00	\$0.00
Match Contributed	\$0.00	\$0.00

#### **Activity Description:**

Contractor shall replace and widen existing twenty-four foot (24 ft.) long wooden bridge structure with concrete box culverts ranging in size from six feet by six feet (6 ft. X 6 ft.) to ten feet by ten feet (10 ft. X 10 ft.). Bridge (box culverts) shall be widened from twenty-four to twenty-six feet (24 - 26 ft.). Contractor shall construct wing-walls, install traffic rail, metal beam guard fence and end treatments, and install a four-inch (4 in.) seal slab. Approximately four hundred linear feet (400 lf) of existing approach roadway shall be scarified, re-shaped and re-compacted and new hot mix asphaltic surface constructed. Contractor shall also provide erosion protection and perform site work associated with construction. Proposed improvements will restore and ensure the function of the road for primary access and emergency vehicle use. Construction shall take place along Wobbly Bobbly Tram Road at Crossing with West Tempe Creek in Polk County, Texas. Improvements shall address a failure to function caused by Hurricane Ike.

#### **Location Description:**

Construction shall take place along Wobbly Bobbly Tram Road at Crossing with West Tempe Creek in Polk County, Texas.

#### **Activity Progress Narrative:**

Salary Allocations





#### **Accomplishments Performance Measures**

	This Report Period	<b>Cumulative Actual Total / Expected</b>
	Total	Total
# of Linear feet of Public	0	1700/400

#### **Beneficiaries Performance Measures**

	Beneficiaries - Area Benefit Census Method			
	Low	Mod	Total	Low/Mod
# of Persons	0	954	1771	53.87

LMI%:

## **Activity Locations**

No Activity Locations found.

# **Other Funding Sources Budgeted - Detail**

# No Other Match Funding Sources Found

**Other Funding Sources** 

No Other Funding Sources Found Total Other Funding Sources



# DRS220146-6-Community Center DETCOG-GLO#12-526-000-6757

Activitiy Category:	Activity Status:
Acquisition, construction, reconstruction of public facilities	Under Way
Project Number:	Project Title:
0003	NON-HOUSING
Projected Start Date:	Projected End Date:
08/01/2012	12/31/2018
Benefit Type: Area Benefit (Census)	Completed Activity Actual End Date:
National Objective:	Responsible Organization:
Urgent Need	Polk County

Overall	Apr 1 thru Jun 30, 2018	To Date
Total Projected Budget from All Sources	N/A	\$1,461,001.19
Total Budget	\$0.00	\$1,461,001.19
Total Obligated	\$0.00	\$1,461,001.19
Total Funds Drawdown	\$0.00	\$1,461,001.19
Program Funds Drawdown	\$0.00	\$1,461,001.19
Program Income Drawdown	\$0.00	\$0.00
Program Income Received	\$0.00	\$0.00
Total Funds Expended	\$85.04	\$1,461,001.19
Polk County	\$85.04	\$1,461,001.19
Most Impacted and Distressed Expended	\$0.00	\$0.00
Match Contributed	\$0.00	\$0.00

#### **Activity Description:**

Contractor shall construct an approximate three thousand square foot (3,000 sq. ft.) addition to the existing shelter. Installation of the additional space will ensure that adequate shelter is provided for county residents during storm events. Construction shall take place at the County Shelter located on US 59 Near Pedigo Park in Polk County, Texas. Improvements shall address a failure to function caused by Hurricane Ike.

#### **Location Description:**

Construction shall take place at the County Shelter located on US 59 Near Pedigo Park in Polk County, Texas.

#### **Activity Progress Narrative:**

Salary Allocations

#### **Accomplishments Performance Measures**

	This Report Period	<b>Cumulative Actual Total / Expected</b>
	Total	Total
# of public facilities	0	1/1



## **Beneficiaries Performance Measures**

	Beneficiarie	<b>Beneficiaries - Area Benefit Census Method</b>		
	Low	Mod	Total	Low/Mod
# of Persons	0	15159	37691	40.22

LMI%:

## **Activity Locations**

No Activity Locations found.

## **Other Funding Sources Budgeted - Detail**

# No Other Match Funding Sources Found

#### **Other Funding Sources**

No Other Funding Sources Found Total Other Funding Sources



DRS220148-1a-SETRPC-GLO#13-339-000-7653

Activitiy Category:
Construction/reconstruction of water/sewer lines or systems
Project Number:
0003
Projected Start Date:
04/09/2013
Benefit Type: Area Benefit (Census)
National Objective:
Low/Mod

Activity Status: Under Way Project Title: NON-HOUSING Projected End Date: 12/31/2018 Completed Activity Actual End Date:

**Responsible Organization:** Port Arthur

Overall	Apr 1 thru Jun 30, 2018	To Date
Total Projected Budget from All Sources	N/A	\$3,201,505.51
Total Budget	\$0.00	\$3,201,505.51
Total Obligated	\$0.00	\$3,201,505.51
Total Funds Drawdown	\$0.00	\$2,994,056.75
Program Funds Drawdown	\$0.00	\$2,994,056.75
Program Income Drawdown	\$0.00	\$0.00
Program Income Received	\$0.00	\$0.00
Total Funds Expended	\$14.06	\$2,994,056.75
Port Arthur	\$14.06	\$2,994,056.75
Most Impacted and Distressed Expended	\$0.00	\$0.00
Match Contributed	\$0.00	\$0.00

#### **Activity Description:**

Contractor shall purchase and install a centrally located 2.5 million gallon elevated water storage tank and a new waterline to tie into the existing water distribution system. The new water storage tank will provide the City with a reliable potable water supply, as well as water for fire protection. Construction shall take place at the Elevated Storage Tank located approximately 450 linear feet (450 l.f.) south of the intersection of Garnet Avenue and 61st Street. in Port Arthur, Texas. Improvements shall address direct damage caused by Hurricane Ike.

#### **Location Description:**

Construction shall take place at the Elevated Storage Tank located approximately 450 linear feet (450 l.f.) south of the intersection of Garnet Avenue and 61st Street. in Port Arthur, Texas.

#### **Activity Progress Narrative:**

Salary Allocations

#### **Accomplishments Performance Measures**

	This Report Period	Cumulative Actual Total / Expected
	Total	Total
# of public facilities	0	0/1



#### **Beneficiaries Performance Measures**

	Beneficiaries - Area Benefit Census Method			
	Low	Mod	Total	Low/Mod
# of Persons	0	335	642	52.18
LMI%:				

#### **Activity Locations**

No Activity Locations found.

## **Other Funding Sources Budgeted - Detail**

#### No Other Match Funding Sources Found

#### **Other Funding Sources**

No Other Funding Sources Found Total Other Funding Sources Amount

Disaster Recovery Grant Reporting System (DRGR)



## DRS220148-20-SETRPC-GLO#13-339-000-7653

Activitiy Category:	Activity Status:
Clearance and Demolition	Under Way
Project Number:	Project Title:
0003	NON-HOUSING
Projected Start Date:	Projected End Date:
04/09/2013	12/31/2018
Benefit Type: Area Benefit (Census)	Completed Activity Actual End Date:
National Objective:	Responsible Organization:
Low/Mod	Port Arthur

Overall	Apr 1 thru Jun 30, 2018	To Date
Total Projected Budget from All Sources	N/A	\$1,511,071.90
Total Budget	\$0.00	\$1,511,071.90
Total Obligated	\$0.00	\$1,511,071.90
Total Funds Drawdown	\$0.00	\$845,954.50
Program Funds Drawdown	\$0.00	\$845,954.50
Program Income Drawdown	\$0.00	\$0.00
Program Income Received	\$0.00	\$0.00
Total Funds Expended	\$14.07	\$845,954.50
Port Arthur	\$14.07	\$845,954.50
Most Impacted and Distressed Expended	\$0.00	\$0.00
Match Contributed	\$0.00	\$0.00

#### **Activity Description:**

Contractor shall remediate hazardous materials, demolish and clear existing commercial buildings. Contractor shall also remediate hazardous materials and demolish existing water plant. Proposed demolition activities will eliminate hazardous conditions and prevent further deterioration and structural damage to the existing buildings. Proposed demolition activities shall take place at 424 E. Procter Street, 436 E. Procter Street, 428 E. Procter Street, 4445-4449 Procter Street, 6427 Procter Street Ext., 435 Procter Street, 2349 Procter Street, 3121 Procter Street, 443 E. Procter Street, 1401 East 19th Street, 7700 Highway 87, 701-709 E. Procter Street, 540-548 E. Rev. Dr. Ransom Howard Street (7th Street), 1048 E. Procter Street, 1101 E. Procter Street, 949 E. Rev. Dr. Ransom Howard Street (7th Street), 445 East Thomas Boulevard, and 733 E. Procter Street in Port Arthur, Texas. Improvements shall address direct damage caused by Hurricane Ike.

#### **Location Description:**

Construction shall be proposed demolition activities shall take place at 424 E. Procter Street, 436 E. Procter Street, 428 E. Procter Street, 4445-4449 Procter Street, 6427 Procter Street Ext., 435 Procter Street, 2349 Procter Street, 3121 Procter Street, 443 E. Procter Street, 1401 East 19th Street, 7700 Highway 87, 701-709 E. Procter Street, 540-548 E. Rev. Dr. Ransom Howard Street (7th Street), 1048 E. Procter Street, 1101 E. Procter Street, 949 E. Rev. Dr. Ransom Howard Street (7th Street), 445 East Thomas Boulevard, and 733 E. Procter Street in Port Arthur, Texas.

#### Activity Progress Narrative:



Salary Allocations

#### **Accomplishments Performance Measures**

	This Report Period	Cumulative Actual Total / Expected
	Total	Total
# of public facilities	0	0/19

#### **Beneficiaries Performance Measures**

	Beneficiaries - Area Benefit Census Method			
	Low	Mod	Total I	_ow/Mod
# of Persons	0	31685	57023	55.57
LMI%:				

#### **Activity Locations**

No Activity Locations found.

# **Other Funding Sources Budgeted - Detail**

#### No Other Match Funding Sources Found

#### **Other Funding Sources**

No Other Funding Sources Found Total Other Funding Sources



## DRS220148-4-19th St. SETRPC-GLO#13-339-000-7653

Activitiy Category:	Activity Status:
Construction/reconstruction of streets	Under Way
Project Number:	Project Title:
0003	NON-HOUSING
Projected Start Date:	Projected End Date:
04/09/2013	12/31/2018
Benefit Type: Area Benefit (Census)	Completed Activity Actual End Date:
National Objective:	Responsible Organization:
Low/Mod	Port Arthur

Overall	Apr 1 thru Jun 30, 2018	To Date
Total Projected Budget from All Sources	N/A	\$747,505.61
Total Budget	\$0.00	\$747,505.61
Total Obligated	\$0.00	\$747,505.61
Total Funds Drawdown	\$0.00	\$738,895.60
Program Funds Drawdown	\$0.00	\$738,895.60
Program Income Drawdown	\$0.00	\$0.00
Program Income Received	\$0.00	\$0.00
Total Funds Expended	\$14.06	\$738,895.60
Port Arthur	\$14.06	\$738,895.60
Most Impacted and Distressed Expended	\$0.00	\$0.00
Match Contributed	\$0.00	\$0.00

#### **Activity Description:**

Contractor shall reconstruct the existing roadway to its original width, including furnishing and installing lime stabilized subgrade, HMAC surface, provide other associated appurtenances, and perform site work associated with construction. Proposed improvements will restore and ensure the function of the road for primary access and emergency vehicle use. Improvements shall address direct damage caused by Hurricane Ike.

#### **Location Description:**

Construction shall take place on 19th Street from Stilwell Boulevard to Blue Bonnet Avenue in Port Arthur, Texas.

#### **Activity Progress Narrative:**

Salary Allocations

#### **Accomplishments Performance Measures**

	This Report Period	Cumulative Actual Total / Expected
	Total	Total
# of Linear feet of Public	0	5065/5065



## **Beneficiaries Performance Measures**

	Beneficiaries - Area Benefit Census Method			
	Low	Mod	Total	Low/Mod
# of Persons	0	1645	2560	64.26

LMI%:

## **Activity Locations**

No Activity Locations found.

## **Other Funding Sources Budgeted - Detail**

## No Other Match Funding Sources Found

#### **Other Funding Sources**

No Other Funding Sources Found Total Other Funding Sources



# DRS220148-4-Blue Bonnet Ave. SETRPC-GLO#13-339-000-7653

Activitiy Category:	Activity Status:
Construction/reconstruction of streets	Under Way
Project Number:	Project Title:
0003	NON-HOUSING
Projected Start Date:	Projected End Date:
04/09/2013	12/31/2018
Benefit Type: Area Benefit (Census)	Completed Activity Actual End Date:
National Objective:	Responsible Organization:
Low/Mod	Port Arthur

Overall	Apr 1 thru Jun 30, 2018	To Date
Total Projected Budget from All Sources	N/A	\$2,018,610.03
Total Budget	\$0.00	\$2,018,610.03
Total Obligated	\$0.00	\$2,018,610.03
Total Funds Drawdown	\$0.00	\$1,830,485.73
Program Funds Drawdown	\$0.00	\$1,830,485.73
Program Income Drawdown	\$0.00	\$0.00
Program Income Received	\$0.00	\$0.00
Total Funds Expended	\$14.07	\$1,830,485.73
Port Arthur	\$14.07	\$1,830,485.73
Most Impacted and Distressed Expended	\$0.00	\$0.00
Match Contributed	\$0.00	\$0.00

#### Activity Description:

Contractor shall reconstruct from Gilham Circle to Gulfway Drive, the existing roadway to its original width, including furnishing and installing lime stabilized sub-grade, Hot Mix Asphaltic Concrete (HMAC), concrete pavement, concrete curb and gutter, new storm sewer pipe, catch basins, junction boxes, provide other associated appurtenances, and perform site work associated with construction. Contractor shall reconstruct from Gulfway Drive to 19th Street, the existing roadway to its original width, including furnishing and Hot Mix Asphaltic Concrete (HMAC), concrete curb and gutter, new storm sewer pipe, catch basins, junction boxes, provide other associated appurtenances, and perform site work associated with construction. Proposed improvements will restore and ensure the function of the road for primary access and emergency vehicle use. Improvements shall address direct damage caused by Hurricane Ike.

#### **Location Description:**

Construction shall take place on Blue Bonnet Avenue from Gilham Circle to 19th Street in Port Arthur, Texas.

#### **Activity Progress Narrative:**

Salary Allocations





#### **Accomplishments Performance Measures**

	This Report Period	Cumulative Actual Total / Expected
	Total	Total
# of Linear feet of Public	0	0/5440

#### **Beneficiaries Performance Measures**

	Beneficiaries - Area Benefit Census Method			
	Low	Mod	Total	Low/Mod
# of Persons	0	1785	2655	67.23

LMI%:

## **Activity Locations**

No Activity Locations found.

# **Other Funding Sources Budgeted - Detail**

## No Other Match Funding Sources Found

**Other Funding Sources** 

No Other Funding Sources Found Total Other Funding Sources



# DRS220148-4-W. 8th St. SETRPC-GLO#13-339-000-7653

Activitiy Category:	Activity Status:
Construction/reconstruction of streets	Under Way
Project Number:	Project Title:
0003	NON-HOUSING
Projected Start Date:	Projected End Date:
04/09/2013	12/31/2018
Benefit Type: Area Benefit (Census)	Completed Activity Actual End Date:
National Objective:	Responsible Organization:
Low/Mod	Port Arthur

Overall	Apr 1 thru Jun 30, 2018	To Date
Total Projected Budget from All Sources	N/A	\$595,044.48
Total Budget	\$0.00	\$595,044.48
Total Obligated	\$0.00	\$595,044.48
Total Funds Drawdown	\$0.00	\$44,629.78
Program Funds Drawdown	\$0.00	\$44,629.78
Program Income Drawdown	\$0.00	\$0.00
Program Income Received	\$0.00	\$0.00
Total Funds Expended	\$14.07	\$44,629.78
Port Arthur	\$14.07	\$44,629.78
Most Impacted and Distressed Expended	\$0.00	\$0.00
Match Contributed	\$0.00	\$0.00

#### **Activity Description:**

Contractor shall reconstruct the existing roadway to its original width, including furnishing and installing lime stabilized subgrade, HMAC surface, provide other associated appurtenances, and perform site work associated with construction. Proposed improvements will restore and ensure the function of the road for primary access and emergency vehicle use. Construction shall take place on West 8th Street from Foley Avenue to Joe Louis Avenue in Port Arthur, Texas. Improvements shall address direct damage caused by Hurricane Ike.

#### **Location Description:**

Construction shall take place on West 8th Street from Foley Avenue to Joe Louis Avenue in Port Arthur, Texas.

#### **Activity Progress Narrative:**

Salary Allocations

## **Accomplishments Performance Measures**

	This Report Period	Cumulative Actual Total / Expected
	Total	Total
# of Linear feet of Public	0	0/4700



## **Beneficiaries Performance Measures**

	Beneficiaries - A	rea Benefit Cer	sus Methoo	l i
	Low	Mod	Total	Low/Mod
# of Persons	0	687	941	73.01

LMI%:

## **Activity Locations**

No Activity Locations found.

## **Other Funding Sources Budgeted - Detail**

## No Other Match Funding Sources Found

#### **Other Funding Sources**

No Other Funding Sources Found Total Other Funding Sources



# DRS220148-4-West Ransom Howard St. SETRPC-GLO#13-339-000-7653

Activitiy Category:	Activity Status:
Construction/reconstruction of streets	Under Way
Project Number:	Project Title:
0003	NON-HOUSING
Projected Start Date:	Projected End Date:
04/09/2013	12/31/2018
Benefit Type: Area Benefit (Census)	Completed Activity Actual End Date:
National Objective:	Responsible Organization:
Low/Mod	Port Arthur

Overall	Apr 1 thru Jun 30, 2018	To Date
Total Projected Budget from All Sources	N/A	\$828,631.73
Total Budget	\$0.00	\$828,631.73
Total Obligated	\$0.00	\$828,631.73
Total Funds Drawdown	\$0.00	\$69,712.88
Program Funds Drawdown	\$0.00	\$69,712.88
Program Income Drawdown	\$0.00	\$0.00
Program Income Received	\$0.00	\$0.00
Total Funds Expended	\$5,576.87	\$69,712.88
Port Arthur	\$5,576.87	\$69,712.88
Most Impacted and Distressed Expended	\$0.00	\$0.00
Match Contributed	\$0.00	\$0.00

#### **Activity Description:**

Contractor shall remove existing asphalt pavement down to the existing concrete roadway and overlay with new hot-mix asphaltic concrete, including furnishing and installing, HMAC, concrete pavement repairs, concrete curb and gutter repairs, provide other associated appurtenances, and perform site work associated with construction. Proposed improvements will restore and ensure the function of the road for primary access and emergency vehicle use. Improvements shall address direct damage caused by Hurricane Ike.

#### **Location Description:**

Construction shall take place on West Rev. Dr. Ransom Howard Street from MLK to Abe Lincoln Avenue in Port Arthur, Texas.

#### **Activity Progress Narrative:**

Salary Allocations

#### **Accomplishments Performance Measures**

	This Report Period	Cumulative Actual Total / Expected
	Total	Total
# of Linear feet of Public	0	0/2950



## **Beneficiaries Performance Measures**

	Beneficiaries - A	rea Benefit Cer	sus Methoo	l i
	Low	Mod	Total	Low/Mod
# of Persons	0	687	941	73.01

LMI%:

## **Activity Locations**

No Activity Locations found.

## **Other Funding Sources Budgeted - Detail**

## No Other Match Funding Sources Found

#### **Other Funding Sources**

No Other Funding Sources Found Total Other Funding Sources



#### Activitiy Category:

Construction/reconstruction of streets

Project Number: 0003

Projected Start Date: 04/09/2013

Benefit Type: Area Benefit (Census)

#### National Objective: Low/Mod

DRS220148-5-SETRPC-GLO#13-339-000-7653

> Activity Status: Under Way Project Title: NON-HOUSING Projected End Date: 12/31/2018 Completed Activity Actual End Date:

**Responsible Organization:** Port Arthur

Overall	Apr 1 thru Jun 30, 2018	To Date
Total Projected Budget from All Sources	N/A	\$1,520,026.52
Total Budget	\$0.00	\$1,520,026.52
Total Obligated	\$0.00	\$1,520,026.52
Total Funds Drawdown	\$0.00	\$365,871.79
Program Funds Drawdown	\$0.00	\$365,871.79
Program Income Drawdown	\$0.00	\$0.00
Program Income Received	\$0.00	\$0.00
Total Funds Expended	\$28,883.55	\$365,871.79
Port Arthur	\$28,883.55	\$365,871.79
Most Impacted and Distressed Expended	\$0.00	\$0.00
Match Contributed	\$0.00	\$0.00

#### **Activity Description:**

Contractor shall construct new underground drainage structures and replace the existing undersized storm pipes with new, larger, reinforced concrete storm pipe ranging in size from eighteen to fifty-four inches (18 in. - 54 in.). Contractor shall also install new catch basins and junction boxes, and provide other associated appurtenances. In addition, grantee shall reconstruct the existing roadways including installing HMAC or concrete pavement surface, install curb and gutter, mill and overlay portions of the existing roadway, apply limestone for base stabilization, provide other associated appurtenances, and perform site work associated with construction. Proposed improvements will significantly increase the capacity of the drainage system and reduce flooding, and restore and ensure the function of the streets for primary access and emergency vehicle use. Construction shall take place on Woodworth Boulevard from 7th Street to Thomas Boulevard for approximately 1,900 linear feet. Improvements shall address a failure to function caused by Hurricane Ike. (DREF Eligibility: Category C - Individual Mitigation Measure)

#### **Location Description:**

Construction shall take place on Woodworth Boulevard from 7th Street to Thomas Boulevard for approximately 1,900 linear feet.

#### **Activity Progress Narrative:**

Salary Allocations



## **Accomplishments Performance Measures**

	This Report Period	Cumulative Actual Total / Expected
	Total	Total
# of Linear feet of Public	0	0/1900
Activity funds eligible for DREF	0	0/3239085

## **Beneficiaries Performance Measures**

	Beneficiarie	s - Area Benefit	Census Method	
	Low	Mod	Total	Low/Mod
# of Persons	0	31685	57023	55.57
LMI%:				

## **Activity Locations**

No Activity Locations found.

## **Other Funding Sources Budgeted - Detail**

## No Other Match Funding Sources Found

#### **Other Funding Sources**

No Other Funding Sources Found Total Other Funding Sources



## DRS220185-1b-LS 15 HGAC-GLO#13-175-000-7287

#### Activitiy Category:

Construction/reconstruction of water/sewer lines or systems

**Project Number:** 

0003

**Projected Start Date:** 

10/29/2012

Benefit Type: Area Benefit (Survey)

#### National Objective:

Low/Mod

# Activity Status: Under Way Project Title: NON-HOUSING Projected End Date: 12/31/2018 Completed Activity Actual End Date:

**Responsible Organization:** Texas City

Overall	Apr 1 thru Jun 30, 2018	To Date
Total Projected Budget from All Sources	N/A	\$282,237.23
Total Budget	\$0.00	\$282,237.23
Total Obligated	\$0.00	\$282,237.23
Total Funds Drawdown	\$0.00	\$278,701.13
Program Funds Drawdown	\$0.00	\$278,701.13
Program Income Drawdown	\$0.00	\$0.00
Program Income Received	\$0.00	\$0.00
Total Funds Expended	\$55.35	\$278,701.13
Texas City	\$55.35	\$278,701.13
Most Impacted and Distressed Expended	\$0.00	\$0.00
Match Contributed	\$0.00	\$0.00

#### **Activity Description:**

Contractor shall purchase and install one (1) one hundred to one hundred fifty kilowatt (100 kW - 150 kW) diesel generator with transfer switch, sub-base diesel fuel tank up to five hundred gallons (500 gal.), concrete foundation, pump improvements, and any associated appurtenances. Contractor shall also construct a site fence and access drive, and shall perform any other site work associated with construction. Proposed improvements will provide a back-up power source and ensure uninterrupted sewer service. Improvements shall address a failure to function caused by Hurricane Ike.

#### **Location Description:**

Construction shall take place at Lift Station No. 15 at 21 Highway 146 in Texas City, Texas.

#### **Activity Progress Narrative:**

Salary Allocations

#### **Accomplishments Performance Measures**

This Report Period Total Cumulative Actual Total / Expected Total



No Other Funding Sources Found Total Other Funding Sources

#### **Beneficiaries Performance Measures**

	Beneficiaries - A	Area Benefit Su	vey Method	
	Low	Mod	Total	Low/Mod
# of Persons	0	457	571	80.04
Activity Locations				
No Activity Locations found.				
Other Funding Sources Budgeted - Detail				
No Other Match Funding Sources Found				
Other Funding Sources				Amount

571



## DRS220185-1b-LS 8 HGAC-GLO#13-175-000-7287

#### Activitiy Category:

Construction/reconstruction of water/sewer lines or systems

**Project Number:** 

0003

**Projected Start Date:** 

10/29/2012

Benefit Type: Area Benefit (Survey)

#### National Objective:

Low/Mod

# Activity Status: Under Way Project Title: NON-HOUSING Projected End Date: 12/31/2018 Completed Activity Actual End Date:

**Responsible Organization:** Texas City

Overall	Apr 1 thru Jun 30, 2018	To Date
Total Projected Budget from All Sources	N/A	\$153,465.07
Total Budget	\$0.00	\$153,465.07
Total Obligated	\$0.00	\$153,465.07
Total Funds Drawdown	\$0.00	\$149,928.97
Program Funds Drawdown	\$0.00	\$149,928.97
Program Income Drawdown	\$0.00	\$0.00
Program Income Received	\$0.00	\$0.00
Total Funds Expended	\$55.34	\$149,928.97
Texas City	\$55.34	\$149,928.97
Most Impacted and Distressed Expended	\$0.00	\$0.00
Match Contributed	\$0.00	\$0.00

#### **Activity Description:**

Contractor shall purchase and install one (1) one hundred to one hundred fifty kilowatt (100 kW - 150 kW) natural gas generator with transfer switch, concrete foundation, pump improvements, and any associated appurtenances. Contractor shall also install a natural gas service line to the site, construct a site fence, and shall perform any other site work associated with construction. Proposed improvements will provide a back-up power source and ensure uninterrupted sewer service. Improvements shall address a failure to function caused by Hurricane Ike.

#### **Location Description:**

Construction shall take place at Lift Station No. 8 at 129 27th Street North in Texas City, Texas

#### **Activity Progress Narrative:**

Salary Allocations

## **Accomplishments Performance Measures**

	This Report Period	Cumulative Actual Total / Expected
	Total	Total
# of public facilities	0	1/1



## **Beneficiaries Performance Measures**

	Beneficiaries - Area Benefit Survey Method			
	Low	Mod	Total	Low/Mod
# of Persons	0	277	331	83.69
Activity Locations				
No Activity Locations found.				

# Other Funding Sources Budgeted - Detail

## No Other Match Funding Sources Found

#### **Other Funding Sources**

No Other Funding Sources Found Total Other Funding Sources



#### Activitiy Category:

Construction/reconstruction of streets

Project Number:

Projected Start Date: 10/29/2012

Benefit Type: Area Benefit (Survey)

#### National Objective: Low/Mod

DRS220185-5-HGAC-GLO#13-175-000-7287

> Activity Status: Under Way Project Title: NON-HOUSING Projected End Date: 12/31/2018 Completed Activity Actual End Date:

**Responsible Organization:** Texas City

Overall	Apr 1 thru Jun 30, 2018	To Date
Total Projected Budget from All Sources	N/A	\$13,039,205.36
Total Budget	\$0.00	\$13,039,205.36
Total Obligated	\$0.00	\$13,039,205.36
Total Funds Drawdown	\$4,775.67	\$12,674,809.15
Program Funds Drawdown	\$4,775.67	\$12,674,809.15
Program Income Drawdown	\$0.00	\$0.00
Program Income Received	\$0.00	\$0.00
Total Funds Expended	\$26,321.53	\$12,674,809.15
Texas City	\$26,321.53	\$12,674,809.15
Most Impacted and Distressed Expended	\$0.00	\$0.00
Match Contributed	\$0.00	\$0.00

#### **Activity Description:**

Contractor shall purchase and install a new storm drain system with culverts ranging in size from eighteen to forty-eight inches (18 in. – 48 in.), Reinforced Concrete Arch Pipe (RCAP), box culverts ranging in bottom width from three to ten feet (3 ft. – 10 ft.) with associated inlets, manholes, and pavement repair and reconstruction. Additionally, Contractor shall adjust and relocate existing water and sanitary sewer utilities as needed, re-grade and replace concrete ditch bottom, and shall construct a drainage outfall structure at the outfall at Bay Street. Contractor shall also rehabilitate and clean and remove debris from the existing storm sewer as necessary, remove the existing corrugated metal arch pipe including associated laterals as needed, as well as performing any additional site work and repair associated with construction. Proposed improvements will ensure proper conveyance of storm water and reduce flooding. Construction shall take place at various locations in Texas City, Texas. Contractor shall purchase and install a new storm drain system with culverts ranging in size from thirty to forty-eight inches (30 in. – 48 in.) Reinforced Concrete Pipe (RCP) and High Density Polyethylene (HDPE) Pipe, manholes slope paving and connection to outfall. Additionally, grantee shall adjust and relocate existing corrugated metal arch pipe including associated laterals as needed, as well as performing any additional site work and repair associated with construction. Proposed improvements will ensure proper concrete ditch bottom. Contractor shall also remove the existing corrugated metal arch pipe including associated laterals as needed, as well as performing any additional site work and repair associated with construction. Proposed improvements will ensure proper concevere ditch bottom. Contractor shall also remove the existing corrugated metal arch pipe including associated laterals as needed, as well as performing any additional site work and repair associated with construction. Proposed improveme

## **Location Description:**

Construction shall take plase in Texas City, Texas, on Bay Street North at outfall on west side between 14th Avenue North and 16th Avenue North for approximately 350 I.f., on 6th Street North from Alley south of 14th Avenue North



to Alley north of 16th Avenue North for approximately 1100 l.f., on 16th Avenue North from 6th Street North to Bay Street for approximately 2,900 l.f., on 15th Avenue North from 10th Street North to 6th Street North for approximately 1,900 l.f., on City Drainage Easement from 70 Feet South of 10th Street/15th Avenue North Intersection to 70 Feet South of 6th Street/15th Avenue North Intersection for approximately 1,900 l.f., on 14th Avenue North from 6th Street North to Bay Street 2,900 l.f., on City Property Bounded by School Property, 16th Avenue North, 14th Avenue North, and Bay Street for approximately 2,000 l.f., on School Property Bounded by 6th Street North, 16th Avenue North, 14th Avenue North, and City Property for approximately 2,750 l.f.

#### **Activity Progress Narrative:**

Salary Allocations

#### **Accomplishments Performance Measures**

	This Report Period	<b>Cumulative Actual Total / Expected</b>
	Total	Total
# of Linear feet of Public	0	14078/15800
Activity funds eligible for DREF	0	0/12859881

**Beneficiaries Performance Measures** 

	Beneficiaries - Area Benefit Survey Method			
	Low	Mod	Total	Low/Mod
# of Persons	0	1597	2213	72.16

#### **Activity Locations**

No Activity Locations found.

## **Other Funding Sources Budgeted - Detail**

#### **No Other Match Funding Sources Found**

#### **Other Funding Sources**

No Other Funding Sources Found Total Other Funding Sources



a 4 Abarry June 20, 2040

Activitiy Category:	Activity Status:
Construction/reconstruction of water/sewer lines or systems	Under Way
Project Number:	Project Title:
0003	NON-HOUSING
Projected Start Date:	Projected End Date:
11/26/2012	12/31/2018
Benefit Type: Area Benefit (Census)	Completed Activity Actual End Date:
National Objective:	Responsible Organization:
Low/Mod	Woodville
Brogrom Incomo Accounti	

**Program Income Account:** newacct04112013

#### 

Overall	Apr 1 thru Jun 30, 2018	To Date
Total Projected Budget from All Sources	N/A	\$913,079.70
Total Budget	\$0.00	\$913,079.70
Total Obligated	\$0.00	\$913,079.70
Total Funds Drawdown	\$0.00	\$910,001.73
Program Funds Drawdown	\$0.00	\$910,001.73
Program Income Drawdown	\$0.00	\$0.00
Program Income Received	\$0.00	\$0.00
Total Funds Expended	\$15,451.51	\$910,001.73
Woodville	\$15,451.51	\$910,001.73
Most Impacted and Distressed Expended	\$0.00	\$0.00
Match Contributed	\$0.00	\$0.00

#### **Activity Description:**

Contractor shall purchase and install a pump, well control electrical panel, casing and pump piping, and a test well for new water well. Contractor shall also install approximately three thousand nine hundred linear feet (3,900 lf) of new raw water line. Proposed improvements will address failure of the affected system by supplementing the declining water production from the existing water well. Construction shall take place on Cross Country Water Line Route from proposed Well Site to Carlow Hill Water Plant in Woodville, Texas. Contractor shall construct Corrosion Inhibitor and Iron Control Chemical feed modifications for the Water Facilities to include piping, storage and control modifications and shed cover for facilities. This requirement will provide for permitting the water facilities under newly revised drinking water requirements. Phase I:

Phase 2: Contractor shall construct supervisory control and data acquisition (SCADA) control system upgrades to bring existing city radio controlled SCADA system into compliance with current FCC regulations and upgrade software and hardware to current programming and operational standards. This modification will provide for dependable operation of utility systems and provide for effective relay of alarm functions to the operating staff.

Improvements shall address direct damage caused by Hurricane Ike.

#### **Location Description:**

Construction for Phase 1 shall take place on Cross Country Water Line Route from proposed Well Site to Carlow Hill Water Plant and the Water Well approximately 0.5 miles east of US 69 and CR 3000 intersection in Woodville, Texas, and the Corrosion Control Well Site. Phase 2 construction shall take place for the SCADA System located at the Water Plants and Lift Stations in Woodville, Texas.

T. D.C.

### **Activity Progress Narrative:**

Salary Allocations

### **Accomplishments Performance Measures**

	This Report Period	<b>Cumulative Actual Total / Expected</b>
	Total	Total
# of Linear feet of Public	0	0/3900
Activity funds eligible for DREF	0	0/3

#### **Beneficiaries Performance Measures**

	Beneficiaries - A	Beneficiaries - Area Benefit Census Method		
	Low	Mod	Total Lo	w/Mod
# of Persons	0	1248	2349	53.13
LMI%:				

# **Activity Locations**

No Activity Locations found.

# **Other Funding Sources Budgeted - Detail**

# No Other Match Funding Sources Found

#### **Other Funding Sources**

No Other Funding Sources Found Total Other Funding Sources



# DRS220210-1b-LS 1 ETCOG-GLO#12-640-000-7060

#### Activitiy Category:

Construction/reconstruction of water/sewer lines or systems

**Project Number:** 

0003

Projected Start Date:

09/13/2012

Benefit Type: Area Benefit (Survey)

# National Objective:

Low/Mod

# Activity Status: Under Way Project Title: NON-HOUSING Projected End Date: 12/31/2018 Completed Activity Actual End Date:

Responsible Organization: New Summerfield

Overall	Apr 1 thru Jun 30, 2018	To Date
Total Projected Budget from All Sources	N/A	\$67,523.95
Total Budget	\$0.00	\$67,523.95
Total Obligated	\$0.00	\$67,523.95
Total Funds Drawdown	\$0.00	\$67,523.95
Program Funds Drawdown	\$0.00	\$67,523.95
Program Income Drawdown	\$0.00	\$0.00
Program Income Received	\$0.00	\$0.00
Total Funds Expended	\$14.71	\$67,523.95
New Summerfield	\$14.71	\$67,523.95
Most Impacted and Distressed Expended	\$0.00	\$0.00
Match Contributed	\$0.00	\$0.00

#### **Activity Description:**

Contractor shall purchase and install one (1) twenty to thirty-five kilowatt (20 - 35 kW) diesel powered emergency generator with transfer switch, pad, associated appurtenances and perform site work associated with construction. Installation of the backup generator will ensure continuous operation of the lift station and uninterrupted sewage treatment. Construction shall take place at Lift Station #1 located North of US 79 approximately 1 mile west of SH 110 in New Summerfield, Texas. Improvements shall address a failure to function caused by Hurricane Ike. GLO#12-640-000-7060

# **Location Description:**

Construction shall take place at Lift Station #1 located North of US 79 approximately 1 mile west of SH 110 in New Summerfield, Texas.

#### **Activity Progress Narrative:**

Salary Allocations

# **Accomplishments Performance Measures**

This Report Period Total

Cumulative Actual Total / Expected Total



#### **Beneficiaries Performance Measures**

# Beneficiaries - Area Benefit Survey MethodLowModTotalLow/Mod04666.67

# **Activity Locations**

# of Persons

No Activity Locations found.

# Other Funding Sources Budgeted - Detail No Other Match Funding Sources Found

#### **Other Funding Sources**

No Other Funding Sources Found Total Other Funding Sources





# DRS220210-1b-LS 2 ETCOG-GLO#12-640-000-7060

#### Activitiy Category:

Construction/reconstruction of water/sewer lines or systems

Project Number:

0003

Projected Start Date:

09/13/2012

Benefit Type: Area Benefit (Survey)

# National Objective:

Low/Mod

# Activity Status: Under Way Project Title: NON-HOUSING Projected End Date: 12/31/2018 Completed Activity Actual End Date:

Responsible Organization: New Summerfield

Overall	Apr 1 thru Jun 30, 2018	To Date
Total Projected Budget from All Sources	N/A	\$70,631.89
Total Budget	\$0.00	\$70,631.89
Total Obligated	\$0.00	\$70,631.89
Total Funds Drawdown	\$0.00	\$70,631.89
Program Funds Drawdown	\$0.00	\$70,631.89
Program Income Drawdown	\$0.00	\$0.00
Program Income Received	\$0.00	\$0.00
Total Funds Expended	\$14.71	\$70,631.89
New Summerfield	\$14.71	\$70,631.89
Most Impacted and Distressed Expended	\$0.00	\$0.00
Match Contributed	\$0.00	\$0.00

# Activity Description:

Contractor shall purchase and install one (1) twenty to thirty-five kilowatt (20 - 35 kW) diesel powered emergency generator with transfer switch, pad, associated appurtenances and perform site work associated with construction. Installation of the backup generator will ensure continuous operation of the lift station and uninterrupted sewage treatment. Construction shall take place at Lift Station #2 located South of US 79 approximately 1/2 mile west of SH 110 in New Summerfield, Texas. Improvements shall address a failure to function caused by Hurricane Ike. GLO#12-640-000-7060

# **Location Description:**

Construction shall take place at Lift Station #2 located South of US 79 approximately 1/2 mile west of SH 110 in New Summerfield, Texas.

#### **Activity Progress Narrative:**

Salary Allocations

# **Accomplishments Performance Measures**

This Report Period Total

Cumulative Actual Total / Expected Total



# **Beneficiaries Performance Measures**

	Beneficiaries - Area Benefit Survey Method			
	Low	Mod	Total	Low/Mod
# of Persons	0	31	43	72.09
Activity Locations				
No Activity Locations found.				
Other Funding Sources Budgeted - Detail				
No Other Match Funding Sources Found				

#### **Other Funding Sources**

No Other Funding Sources Found Total Other Funding Sources





# DRS220210-1b-LS 3 ETCOG-GLO#12-640-000-7060

#### Activitiy Category:

Construction/reconstruction of water/sewer lines or systems

Project Number:

0003

Projected Start Date:

09/13/2012

Benefit Type: Area Benefit (Survey)

# National Objective:

Low/Mod

# Activity Status: Under Way Project Title: NON-HOUSING Projected End Date: 12/31/2018 Completed Activity Actual End Date:

Responsible Organization: New Summerfield

Overall	Apr 1 thru Jun 30, 2018	To Date
Total Projected Budget from All Sources	N/A	\$71,694.88
Total Budget	\$0.00	\$71,694.88
Total Obligated	\$0.00	\$71,694.88
Total Funds Drawdown	\$0.00	\$71,694.88
Program Funds Drawdown	\$0.00	\$71,694.88
Program Income Drawdown	\$0.00	\$0.00
Program Income Received	\$0.00	\$0.00
Total Funds Expended	\$14.71	\$71,694.88
New Summerfield	\$14.71	\$71,694.88
Most Impacted and Distressed Expended	\$0.00	\$0.00
Match Contributed	\$0.00	\$0.00

# **Activity Description:**

Contractor shall purchase and install one (1) twenty-five to fifty kilowatt (25 kW- 50 kW) diesel powered emergency generator with transfer switch, pad, associated appurtenances and perform site work associated with construction. Installation of the backup generator will ensure continuous operation of the lift station and uninterrupted sewage treatment. Construction shall take place at Lift Station #3 located west off SH 110 approximately 1/4 mile south of US 79 in New Summerfield, Texas. Improvements shall address a failure to function caused by Hurricane Ike. GLO#12-640-000-7060

# **Location Description:**

Construction shall take place at Lift Station #3 located west off SH 110 approximately 1/4 mile south of US 79 in New Summerfield, Texas.

#### **Activity Progress Narrative:**

Salary Allocations

# **Accomplishments Performance Measures**

This Report Period Total

Cumulative Actual Total / Expected Total



Total Other Funding Sources

# **Beneficiaries Performance Measures**

	Beneficiaries - Area Benefit Survey Method			I
	Low	Mod	Total	Low/Mod
# of Persons	0	261	367	71.12
Activity Locations				
No Activity Locations found.				
Other Funding Sources Budgeted - Detail				
No Other Match Funding Sources Found				
Other Funding Sources				Amount
No Other Funding Sources Found				





# DRS220210-1b-LS 5 ETCOG-GLO#12-640-000-7060

#### Activitiy Category:

Construction/reconstruction of water/sewer lines or systems

Project Number:

0003

Projected Start Date:

09/13/2012

Benefit Type: Area Benefit (Survey)

# National Objective:

Low/Mod

# Activity Status: Under Way Project Title: NON-HOUSING Projected End Date: 12/31/2018 Completed Activity Actual End Date:

Responsible Organization: New Summerfield

Overall	Apr 1 thru Jun 30, 2018	To Date
Total Projected Budget from All Sources	N/A	\$78,975.95
Total Budget	\$0.00	\$78,975.95
Total Obligated	\$0.00	\$78,975.95
Total Funds Drawdown	\$0.00	\$78,975.95
Program Funds Drawdown	\$0.00	\$78,975.95
Program Income Drawdown	\$0.00	\$0.00
Program Income Received	\$0.00	\$0.00
Total Funds Expended	\$14.71	\$78,975.95
New Summerfield	\$14.71	\$78,975.95
Most Impacted and Distressed Expended	\$0.00	\$0.00
Match Contributed	\$0.00	\$0.00

# **Activity Description:**

Contractor shall purchase and install one (1) thirty to sixty kilowatt (30 - 60 kW) emergency generator with transfer switch, pad, associated appurtenances and perform site work associated with construction. Installation of the backup generator will ensure continuous operation of the lift station and uninterrupted sewage treatment. Construction shall take place at Lift Station #5 located West of Haw's Road approximately 1/4 mile north of US 79 in New Summerfield, Texas. Improvements shall address a failure to function caused by Hurricane Ike. GLO#12-640-000-7060

# **Location Description:**

Construction shall take place at Lift Station #5 located West off Haw's Road approximately 1/4 mile north of US 79 in New Summerfield, Texas.

#### **Activity Progress Narrative:**

Salary Allocations

# **Accomplishments Performance Measures**

This Report Period Total

Cumulative Actual Total / Expected Total



No Other Funding Sources Found Total Other Funding Sources

# **Beneficiaries Performance Measures**

	Beneficiaries - Area Benefit Survey Method			
	Low	Mod	Total	Low/Mod
# of Persons	0	63	83	75.90
Activity Locations				
No Activity Locations found.				
Other Funding Sources Budgeted - Detail				
No Other Match Funding Sources Found				
Other Funding Sources				Amount



# DRS220210-1b-LS 6 ETCOG-GLO#12-640-000-7060

#### Activitiy Category:

Construction/reconstruction of water/sewer lines or systems

Project Number:

0003

Projected Start Date:

09/13/2012

Benefit Type: Area Benefit (Survey)

# National Objective:

Low/Mod

# Activity Status: Under Way Project Title: NON-HOUSING Projected End Date: 12/31/2018 Completed Activity Actual End Date:

Responsible Organization: New Summerfield

Overall	Apr 1 thru Jun 30, 2018	To Date
Total Projected Budget from All Sources	N/A	\$83,174.93
Total Budget	\$0.00	\$83,174.93
Total Obligated	\$0.00	\$83,174.93
Total Funds Drawdown	\$0.00	\$83,174.93
Program Funds Drawdown	\$0.00	\$83,174.93
Program Income Drawdown	\$0.00	\$0.00
Program Income Received	\$0.00	\$0.00
Total Funds Expended	\$14.71	\$83,174.93
New Summerfield	\$14.71	\$83,174.93
Most Impacted and Distressed Expended	\$0.00	\$0.00
Match Contributed	\$0.00	\$0.00

# **Activity Description:**

Contractor shall purchase and install one (1) twenty to forty kilowatt (20 - 40 kW) emergency generator with transfer switch, pad, associated appurtenances and perform site work associated with construction. Installation of the backup generator will ensure continuous operation of the lift station and uninterrupted sewage treatment. Construction shall take place at Lift Station #6 located east off of SH 110 approximately 1/2 mile north of US 79 in New Summerfield, Texas. Improvements shall address a failure to function caused by Hurricane Ike. GLO#12-640-000-7060

# **Location Description:**

Construction shall take place at Lift Station #6 located east off of SH 110 approximately 1/2 mile north of US 79 in New Summerfield, Texas.

#### **Activity Progress Narrative:**

Salary Allocations

# **Accomplishments Performance Measures**

This Report Period Total

Cumulative Actual Total / Expected Total



#### **Beneficiaries Performance Measures**

#### 

#### **Other Funding Sources**

No Other Funding Sources Found Total Other Funding Sources





# DRS220210-4-ETCOG-GLO#12-640-000-7060

Activitiy Category:	Activity Status:
Construction/reconstruction of streets	Under Way
Project Number:	Project Title:
0003	NON-HOUSING
Projected Start Date:	Projected End Date:
05/12/2015	12/31/2018
<b>Benefit Type:</b> Area Benefit (Survey)	Completed Activity Actual End Date:
National Objective:	Responsible Organization:
Low/Mod	New Summerfield

Overall	Apr 1 thru Jun 30, 2018	To Date
Total Projected Budget from All Sources	N/A	\$305,017.90
Total Budget	\$0.00	\$305,017.90
Total Obligated	\$0.00	\$305,017.90
Total Funds Drawdown	\$0.00	\$305,017.90
Program Funds Drawdown	\$0.00	\$305,017.90
Program Income Drawdown	\$0.00	\$0.00
Program Income Received	\$0.00	\$0.00
Total Funds Expended	\$14.70	\$305,017.90
New Summerfield	\$14.70	\$305,017.90
Most Impacted and Distressed Expended	\$0.00	\$0.00
Match Contributed	\$0.00	\$0.00

#### **Activity Description:**

Grantee shall perform full reconstruction of existing roadways including subgrade stabilization, install flexible base and asphalt surface pavement. Construction will also include driveway approaches, re-vegatation of the non-paved ROW, and other site work associated with construction. Proposed improvement will restore the capacity of the street and ensure the function of the roadway for primary access and emergency vechicle use.

#### **Location Description:**

Construction shall take place at the following locations: Haws Road from US HWY 79 to US HWY 110; Gin Road from Intersection of CR 4729 TO South.

#### **Activity Progress Narrative:**

Salary Allocations

# **Accomplishments Performance Measures**

	This Report Period	Cumulative Actual Total / Expected
	Total	Total
# of Linear feet of Public	0	5/3700

588



# **Beneficiaries Performance Measures**

	Beneficiaries - Area Benefit Survey Method			
	Low	Mod	Total	Low/Mod
# of Persons	0	109	132	82.58
Activity Locations				
No Activity Locations found.				

# **Other Funding Sources Budgeted - Detail**

# No Other Match Funding Sources Found

#### **Other Funding Sources**

No Other Funding Sources Found Total Other Funding Sources



DRS220214-1b-SETRPC-GLO#13-139-000-7217

#### Activitiy Category:

Construction/reconstruction of water/sewer lines or systems

Project Number:

0003

Projected Start Date:

04/20/2017

Benefit Type: Area Benefit (Census)

# National Objective:

Low/Mod

# Activity Status: Under Way Project Title: NON-HOUSING Projected End Date: 12/31/2018 Completed Activity Actual End Date:

**Responsible Organization:** Orange County

Overall	Apr 1 thru Jun 30, 2018	To Date
Total Projected Budget from All Sources	N/A	\$112,516.25
Total Budget	\$0.00	\$112,516.25
Total Obligated	\$0.00	\$112,516.25
Total Funds Drawdown	\$69,871.27	\$82,212.52
Program Funds Drawdown	\$69,871.27	\$82,212.52
Program Income Drawdown	\$0.00	\$0.00
Program Income Received	\$0.00	\$0.00
Total Funds Expended	\$78,201.50	\$82,212.52
Orange County	\$78,201.50	\$82,212.52
Most Impacted and Distressed Expended	\$0.00	\$0.00
Match Contributed	\$0.00	\$0.00

#### **Activity Description:**

Contractor shall purchase and install one one hundred thirty kilowatt (130 kW) permanently affixed diesel-fueled emergency backup generator with automatic transfer switch and associated appurtenances. Grantee shall construct a concrete pad for generator mounting and perform site work associated with construction. Installation of the backup generator will ensure continuous operation of the lift station and uninterrupted sewage treatment. This lift station directly supports the Orange County Emergency Shelter facility located at 11475 FM 1442 in Orange, Texas.

#### **Location Description:**

Construction shall take place at the Mauriceville Municipal Utility District lift station locate d South of FM 1136. approximately 1.69 miles southeast of the intersection of Hwy 12 and FM 1136.

#### **Activity Progress Narrative:**

Salary Allocations

# **Accomplishments Performance Measures**

	This Report Period	<b>Cumulative Actual Total / Expected</b>
	Total	Total
# of public facilities	0	0/1



# **Beneficiaries Performance Measures**

	Beneficiaries - Area Benefit Census Method		1	
	Low	Mod	Total	Low/Mod
# of Persons	0	27335	81435	33.57

LMI%:

# **Activity Locations**

No Activity Locations found.

# **Other Funding Sources Budgeted - Detail**

# No Other Match Funding Sources Found

#### **Other Funding Sources**

No Other Funding Sources Found Total Other Funding Sources



# DRS220214-4-Allie Payne/Pine Bluff SETRPC-GLO#13-139-000-7217

Activitiy Category:	Activity Status:
Construction/reconstruction of streets	Under Way
Project Number:	Project Title:
0003	NON-HOUSING
Projected Start Date:	Projected End Date:
11/07/2012	12/31/2018
Benefit Type: Area Benefit (Survey)	Completed Activity Actual End Date:
National Objective:	Responsible Organization:
Low/Mod	Orange County

Overall	Apr 1 thru Jun 30, 2018	To Date
Total Projected Budget from All Sources	N/A	\$855,506.01
Total Budget	\$0.00	\$855,506.01
Total Obligated	\$0.00	\$855,506.01
Total Funds Drawdown	\$0.00	\$837,405.23
Program Funds Drawdown	\$0.00	\$837,405.23
Program Income Drawdown	\$0.00	\$0.00
Program Income Received	\$0.00	\$0.00
Total Funds Expended	\$5.22	\$837,405.23
Orange County	\$5.22	\$837,405.23
Most Impacted and Distressed Expended	\$0.00	\$0.00
Match Contributed	\$0.00	\$0.00

#### **Activity Description:**

Contractor shall remove existing non-conforming tank car structures and replace with conforming pre-cast concrete box culverts. Contractor shall Remove Two (2) eight foot (8 ft.) diameter tank cars and Replace with box culverts or single span bridge structure twenty to twenty six feet (20-26') wide on Allie Payne Street. Contractor shall Remove One (1) six foot (6 ft.) diameter tank car and Replace with box culverts or single span bridge structure twenty to twenty six feet (20-26') wide on Pine Bluff. All structures will include pilings, abutments, road approaches, traffic guardrails, erosion control, safety features and site work associated with construction. These improvements will restore and ensure the function of each bridge/crossing for primary access and emergency vehicle use. Construction shall take place on Allie Payne Street and Pine Bluff in Orange County, Texas. Improvements shall address direct damage caused by Hurricane Ike.

# **Location Description:**

Construction shall take place on Allie Payne Street and Pine Bluff in Orange County, Texas.

#### **Activity Progress Narrative:**

Salary Allocations





# **Accomplishments Performance Measures**

	This Report Period	Cumulative Actual Total / Expected
	Total	Total
# of Linear feet of Public	0	0/500

**Beneficiaries Performance Measures** 

	Beneficiaries - Area Benefit Survey Method			
	Low	Mod	Total	Low/Mod
# of Persons	0	461	2131	21.63

# **Activity Locations**

No Activity Locations found.

# **Other Funding Sources Budgeted - Detail**

# No Other Match Funding Sources Found

#### **Other Funding Sources**

No Other Funding Sources Found Total Other Funding Sources



# DRS220214-4-Bessie Heights-Bridge SETRPC-GLO#13-139-000-7217

Activitiy Category:	Activity Status:
Construction/reconstruction of streets	Under Way
Project Number:	Project Title:
0003	NON-HOUSING
Projected Start Date:	Projected End Date:
11/07/2012	12/31/2018
Benefit Type: Area Benefit (Survey)	Completed Activity Actual End Date:
National Objective:	Responsible Organization:
Urgent Need	Orange County

Overall	Apr 1 thru Jun 30, 2018	To Date
Total Projected Budget from All Sources	N/A	\$2,233,426.37
Total Budget	\$0.00	\$2,233,426.37
Total Obligated	\$0.00	\$2,233,426.37
Total Funds Drawdown	\$0.00	\$2,204,792.82
Program Funds Drawdown	\$0.00	\$2,204,792.82
Program Income Drawdown	\$0.00	\$0.00
Program Income Received	\$0.00	\$0.00
Total Funds Expended	\$5.22	\$2,204,792.82
Orange County	\$5.22	\$2,204,792.82
Most Impacted and Distressed Expended	\$0.00	\$0.00
Match Contributed	\$0.00	\$0.00

# Activity Description:

Contractor shall remove existing non-conforming structures (tank car and concrete) and replace with conforming precast concrete box culverts. Construction shall take place on 9443 Bessie Heights - remove one 15.9 ft. x 21.4 ft. x 8 ft. box culvert and replace with box culverts 20 - 20 ft. wide, on 9258 Bessie Heights - remove two 8 ft. diameter tank cars and replace with box culverts 20 - 26 ft. wide, on 8338 Bessie Heights - remove one 12.3 ft. x 21.5 ft. x 8 ft. concrete structure and replace with box culverts 20 - 26 ft. wide, on Bessie Heights 1.6 miles from the intersection of Bessie Heights and FM 1442, 1.9 mil Bessie Heights - remove one 4 ft. x 21.5 ft. x 3.5 ft. concrete structure and replace with box culverts 20 - 26 ft. wide, on 1.9 mile Bessie Heights - remove two 9 ft. diameter tank cars and replace with box culverts 20 - 26 ft. wide, on 7051 Bessie Heights - remove two 9 ft. diameter tank cars and replace with box culverts 20 - 26 ft. wide, on 7051 Bessie Heights - remove two 9 ft. diameter tank cars and replace with box culverts 20 - 26 ft. wide, on 7051 Bessie Heights - remove two 9 ft. diameter tank cars and replace with box culverts 20 - 26 ft. wide, on Greenbriar Street - remove two 8 ft. diameter tank cars and replace with box culverts 20 - 26 ft. wide, on Yaupon Street - remove two 8 ft. diameter tank cars and replace with box culverts 20 - 26 ft. wide, on 74000 feet East of FM 1442 at drainage ditch - remove 60 ft. x 20 ft. wooden bridge structure and replace with a 75 ft. x 26 ft. reinforced concrete beam structure - in Orange County, Texas. All structures will include pilings, abutments, road approaches, traffic guardrails, erosion control, safety features and site work associated with construction. These improvements will restore and ensure the function of each bridge/crossing for primary access and emergency vehicle use. Improvements shall address direct damage caused by Hurricane Ike.

#### **Location Description:**

Construction shall take place at various locations throughout Orange County, Texas: 443 Bessie Heights, 9258 Bessie Heights, 8338 Bessie Heights, on Bessie Heights 1.6 miles from the intersection of Bessie Heights and FM



1442, 1.9 mil Bessie Heights, 7051 Bessie Heights, Evergreen Street, Greenbriar Street, Yaupon Street, and on Thomas Road approximately 1,000 feet East of FM 1442 at drainage ditch in Orange County, Texas.

#### **Activity Progress Narrative:**

Salary Allocations

# **Accomplishments Performance Measures**

	This Report Period	Cumulative Actual Total / Expected
	Total	Total
# of Linear feet of Public	0	0/2200

#### **Beneficiaries Performance Measures**

	Beneficiaries - Area Benefit Survey Method			
	Low	Mod	Total	Low/Mod
# of Persons	0	738	2840	25.99

#### **Activity Locations**

No Activity Locations found.

# **Other Funding Sources Budgeted - Detail**

#### No Other Match Funding Sources Found

#### **Other Funding Sources**

No Other Funding Sources Found Total Other Funding Sources





# DRS220214-4-Lane of the Oaks-Bridge SETRPC-GLO#13-139-000-7217

Activitiy Category:	Activity Status:
Construction/reconstruction of streets	Under Way
Project Number:	Project Title:
0003	NON-HOUSING
Projected Start Date:	Projected End Date:
11/07/2012	12/31/2018
Benefit Type: Area Benefit (Survey)	Completed Activity Actual End Date:
National Objective:	Responsible Organization:
Low/Mod	Orange County

Overall	Apr 1 thru Jun 30, 2018	To Date
Total Projected Budget from All Sources	N/A	\$382,035.65
Total Budget	\$0.00	\$382,035.65
Total Obligated	\$0.00	\$382,035.65
Total Funds Drawdown	\$0.00	\$377,394.53
Program Funds Drawdown	\$0.00	\$377,394.53
Program Income Drawdown	\$0.00	\$0.00
Program Income Received	\$0.00	\$0.00
Total Funds Expended	\$5.22	\$377,394.53
Orange County	\$5.22	\$377,394.53
Most Impacted and Distressed Expended	\$0.00	\$0.00
Match Contributed	\$0.00	\$0.00

#### **Activity Description:**

Contractor shall remove existing nineteen foot by sixteen foot (19 ft. x 16 ft.) wooden bridge structure and replace with box culverts twenty to twenty six feet (20-26) wide including pilings, abutments, road approaches, traffic guardrails, erosion control, safety features and site work associated with construction. These improvements will restore and ensure the function of the bridge/crossing for primary access and emergency vehicle use. Construction will take place on Lane of the Oaks at Coon's Bayou just east of Hwy 62 in Orange County, Texas. Improvement shall address direct damage caused by Hurricane Ike.

# **Location Description:**

Construction will take place on Lane of the Oaks at Coon's Bayou just east of Hwy 62 in Orange County, Texas

#### **Activity Progress Narrative:**

Salary Allocations

# **Accomplishments Performance Measures**

This Report Period Total Cumulative Actual Total / Expected Total



Total Other Funding Sources

#### **Beneficiaries Performance Measures**

	Beneficiaries - Area Benefit Survey Method			
	Low	Mod	Total	Low/Mod
# of Persons	0	253	478	52.93
Activity Locations				
No Activity Locations found.				
Other Funding Sources Budgeted - Detail				
No Other Match Funding Sources Found				
Other Funding Sources				Amount
No Other Funding Sources Found				

Community Development Systems Disaster Recovery Grant Reporting System (DRGR)



# er: DRS220214-4-Near Bridge City SETRPC-GLO#13-139-000-7217

Activitiy Category:
Construction/reconstruction of streets
Project Number:
0003
Projected Start Date:
11/07/2012
<b>Benefit Type:</b> Area Benefit (Census)

#### National Objective: Urgent Need

Activity Status: Under Way Project Title: NON-HOUSING Projected End Date: 12/31/2018 Completed Activity Actual End Date:

**Responsible Organization:** Orange County

Overall	Apr 1 thru Jun 30, 2018	To Date
Total Projected Budget from All Sources	N/A	\$1,124,309.19
Total Budget	\$0.00	\$1,124,309.19
Total Obligated	\$0.00	\$1,124,309.19
Total Funds Drawdown	\$0.00	\$1,100,405.01
Program Funds Drawdown	\$0.00	\$1,100,405.01
Program Income Drawdown	\$0.00	\$0.00
Program Income Received	\$0.00	\$0.00
Total Funds Expended	\$5.22	\$1,100,405.01
Orange County	\$5.22	\$1,100,405.01
Most Impacted and Distressed Expended	\$0.00	\$0.00
Match Contributed	\$0.00	\$0.00

# **Activity Description:**

Contractor shall reconstruct existing County roadways to their original width; work includes installation of new road base material as required, asphalt prime coat as required, Hot Mix Asphaltic Concrete (HMAC) surface or two-course asphalt surface treatment, associated appurtenances, and any other site work associated with construction. Proposed improvements will harden, restore, and ensure the function of the roadways for primary access and emergency vehicle use. Construction shall take place on Victory Circle from Hwy 87 to Hwy 87, on Gaylynn Drive from Hwy 87 to Patillo Road, on Briggs Drive from Hwy 87 to Patillo Road, on Kingfisher Street from Audobon Street to end of road, on Bob White Street from Country Lane to end of road, on Red Wing Street from Country Lane to end of road, on Meadowlark Street from Audobon Street to end of road, on Country Lane from Round Bunch Road to Fishhook Lane, on Audobon Street from Country Lane to end of road, on Fishhook Lane from County Lane to McKnight Road, on McKnight Road from north end of road to south end of road, on Idylwood Street from Round Bunch Road to end of road, on Flicker Street from Audobon Street to end of road, on Douglas Street from Honeysuckle Street to end of road, on Cottage Lane from Idylwood Street to end of road, on Kay Street from Round Bunch Road to end of road, on Inez Road from South Patillo Road to end of road, on Carpenter Road from South Patillo Road to end of road, on Carpenter Circle from Carpenter Road to Carpenter Road, on West Veazy Street from Highland Drive to South Patillo Street, on Myrtle Street from South Patillo Road to end of road, on Honeysuckle Drive from Idylwood Street to end of road, on Fairview Drive from Patillo Road to West Veazy Street, on South Patillo Road from Patillo Street to West Veazy Street, on Ancar Street from South Patillo Road to end of road, on Briggs Road from South Patillo Road to end of road, on Dearing Road from South Patillo Road to end of road, on Tootie Road from South Patillo Road to end of road, on Patillo Circle from Patillo Road to Patrillo Road, on Berwick Street from Highway 87 to end of road, on Timberlake Drive from Patillo Road to Berwick Street, on Patillo Road from Highway 87 to end of road, on Victory Lane from Patillo Road to end of road, and on Highlander Drive from Patillo



Road to Patillo Circle in Orange County, Texas. Improvements shall address direct damage caused by Hurricane Ike.

# **Location Description:**

Construction shall take place on Victory Circle from Hwy 87 to Hwy 87, on Gaylynn Drive from Hwy 87 to Patillo Road, on Briggs Drive from Hwy 87 to Patillo Road, on Kingfisher Street from Audobon Street to end of road, on Bob White Street from Country Lane to end of road, on Red Wing Street from Country Lane to end of road, on Meadowlark Street from Audobon Street to end of road, on Country Lane from Round Bunch Road to Fishhook Lane, on Audobon Street from Country Lane to end of road, on Fishhook Lane from County Lane to McKnight Road, on McKnight Road from north end of road to south end of road, on Idylwood Street from Round Bunch Road to end of road, on Flicker Street from Audobon Street to end of road, on Douglas Street from Honeysuckle Street to end of road, on Cottage Lane from Idylwood Street to end of road, on Kay Street from Round Bunch Road to end of road, on Inez Road from South Patillo Road to end of road, on Carpenter Road from South Patillo Road to end of road, on Carpenter Circle from Carpenter Road to Carpenter Road, on West Veazy Street from Highland Drive to South Patillo Street, on Myrtle Street from South Patillo Road to end of road, on Honeysuckle Drive from Idylwood Street to end of road, on Fairview Drive from Patillo Road to West Veazy Street, on South Patillo Road from Patillo Street to West Veazy Street, on Ancar Street from South Patillo Road to end of road, on Briggs Road from South Patillo Road to end of road, on Dearing Road from South Patillo Road to end of road, on Tootie Road from South Patillo Road to end of road, on Patillo Circle from Patillo Road to Patrillo Road, on Berwick Street from Highway 87 to end of road, on Timberlake Drive from Patillo Road to Berwick Street, on Patillo Road from Highway 87 to end of road, on Victory Lane from Patillo Road to end of road, and on Highlander Drive from Patillo Road to Patillo Circle in Orange County, Texas.

#### **Activity Progress Narrative:**

Salary Allocations

#### **Accomplishments Performance Measures**

	This Report Period	Cumulative Actual Total / Expected
	Total	Total
# of Linear feet of Public	0	46961/47899

# **Beneficiaries Performance Measures**

	Beneficiaries - Area Benefit Census Method			
	Low	Mod	Total Low/Mod	
# of Persons	0	5692	15830 35.96	
LMI%:				

# **Activity Locations**

No Activity Locations found.

# **Other Funding Sources Budgeted - Detail**

No Other Match Funding Sources Found



#### **Other Funding Sources**

No Other Funding Sources Found Total Other Funding Sources



# DRS220214-4-Near Vidor SETRPC-GLO#13-139-000-7217

Activitiy Category:	Activity Status:
Construction/reconstruction of streets	Under Way
Project Number:	Project Title:
0003	NON-HOUSING
Projected Start Date:	Projected End Date:
11/07/2012	12/31/2018
Benefit Type: Area Benefit (Census)	Completed Activity Actual End Date:
National Objective:	Responsible Organization:
Urgent Need	Orange County

Overall Total Projected Budget from All Sources	<b>Apr 1 thru Jun 30, 2018</b> N/A	<b>To Date</b> \$161,492.68
Total Budget	\$0.00	\$161,492.68
Total Obligated	\$0.00	\$161,492.68
Total Funds Drawdown	\$0.00	\$130,323.21
Program Funds Drawdown	\$0.00	\$130,323.21
Program Income Drawdown	\$0.00	\$0.00
Program Income Received	\$0.00	\$0.00
Total Funds Expended	\$5.23	\$130,323.21
Orange County	\$5.23	\$130,323.21
Most Impacted and Distressed Expended	\$0.00	\$0.00
Match Contributed	\$0.00	\$0.00

#### **Activity Description:**

Contractor shall reconstruct an existing County road to its original width; work includes installation of new limestone road base material as required, asphalt prime coat as required, hot mix asphaltic concrete (HMAC) surface or two-course asphalt surface treatment, associated appurtenances, and any other site work associated with construction. County forces shall install the base and surface material. Proposed improvements will harden, restore, and ensure the function of the roadways for primary access and emergency vehicle use. Construction shall take place on Greathouse Street from FM 105 to end of Greathouse Street Loop in Precinct 3 in Orange County, Texas. Improvements shall address direct damage caused by Hurricane Ike. GLO#13-139-000-7217

# **Location Description:**

Construction shall take place on Greathouse Street from FM 105 to end of Greathouse Street Loop in Precinct 3 in Orange County, Texas.

#### **Activity Progress Narrative:**

Salary Allocations



# **Accomplishments Performance Measures**

	This Report Period	<b>Cumulative Actual Total / Expected</b>
	Total	Total
# of Linear feet of Public	0	6940/6952

# **Beneficiaries Performance Measures**

	Beneficiaries - Area Benefit Census Method				
	Low Mod Total Low/Mod				
# of Persons	0	5523	11004	50.19	

LMI%:

# **Activity Locations**

No Activity Locations found.

# **Other Funding Sources Budgeted - Detail**

# No Other Match Funding Sources Found

**Other Funding Sources** 

No Other Funding Sources Found Total Other Funding Sources



# DRS220214-4-Precinct 1 SETRPC-GLO#13-139-000-7217

Activitiy Category:	Activity Status:
Construction/reconstruction of streets	Under Way
Project Number:	Project Title:
0003	NON-HOUSING
Projected Start Date:	Projected End Date:
11/07/2012	12/31/2018
Benefit Type: Area Benefit (Survey)	Completed Activity Actual End Date:
National Objective:	Responsible Organization:
Urgent Need	Orange County

Overall	Apr 1 thru Jun 30, 2018	To Date
Total Projected Budget from All Sources	N/A	\$371,819.98
Total Budget	\$0.00	\$371,819.98
Total Obligated	\$0.00	\$371,819.98
Total Funds Drawdown	\$0.00	\$364,468.48
Program Funds Drawdown	\$0.00	\$364,468.48
Program Income Drawdown	\$0.00	\$0.00
Program Income Received	\$0.00	\$0.00
Total Funds Expended	\$5.22	\$364,468.48
Orange County	\$5.22	\$364,468.48
Most Impacted and Distressed Expended	\$0.00	\$0.00
Match Contributed	\$0.00	\$0.00

# Activity Description:

Contractor shall reconstruct an existing County road to its original width; work includes installation of new limestone road base material as required, asphalt prime coat as required, hot mix asphaltic concrete (HMAC) surface or two-course asphalt surface treatment, associated appurtenances, and any other site work associated with construction. County forces shall install the base and surface material. Proposed improvements will harden, restore, and ensure the function of the roadways for primary access and emergency vehicle use. Construction shall take place on W. Allie Payne Road from Orange city Limits to end of road and South Tom Teal Road from SH 87 to Hudnall Road in Orange County, Texas. Improvements shall address direct damage caused by Hurricane Ike.

# **Location Description:**

Construction shall take place on W. Allie Payne Road from Orange city Limits to end of road and South Tom Teal Road from SH 87 to Hudnall Road in Orange County, Texas.

#### **Activity Progress Narrative:**

Salary Allocations



# **Accomplishments Performance Measures**

	This Report Period	Cumulative Actual Total / Expected
	Total	Total
# of Linear feet of Public	0	15402/15164

**Beneficiaries Performance Measures** 

	Beneficiaries - Area Benefit Survey Method			
	Low	Mod	Total	Low/Mod
# of Persons	0	2078	7270	28.58

# **Activity Locations**

No Activity Locations found.

# **Other Funding Sources Budgeted - Detail**

# No Other Match Funding Sources Found

#### **Other Funding Sources**

No Other Funding Sources Found Total Other Funding Sources





# : DRS220214-4-Precinct 2 SETRPC-GLO#13-139-000-7217

Activitiy Category:	Activity Status:
Construction/reconstruction of streets	Under Way
Project Number:	Project Title:
0003	NON-HOUSING
Projected Start Date:	Projected End Date:
11/07/2012	12/31/2018
Benefit Type: Area Benefit (Survey)	Completed Activity Actual End Date:
National Objective:	Responsible Organization:
Urgent Need	Orange County

Overall	Apr 1 thru Jun 30, 2018	To Date
Total Projected Budget from All Sources	N/A	\$334,473.56
Total Budget	\$0.00	\$334,473.56
Total Obligated	\$0.00	\$334,473.56
Total Funds Drawdown	\$0.00	\$326,777.96
Program Funds Drawdown	\$0.00	\$326,777.96
Program Income Drawdown	\$0.00	\$0.00
Program Income Received	\$0.00	\$0.00
Total Funds Expended	\$5.22	\$326,777.96
Orange County	\$5.22	\$326,777.96
Most Impacted and Distressed Expended	\$0.00	\$0.00
Match Contributed	\$0.00	\$0.00

# Activity Description:

Contractor shall reconstruct an existing County road to its original width; work includes installation of new limestone road base material as required, asphalt prime coat as required, hot mix asphaltic concrete (HMAC) surface or two-course asphalt surface treatment, associated appurtenances, and any other site work associated with construction. County forces shall install the base and surface material. Proposed improvements will harden, restore, and ensure the function of the roadways for primary access and emergency vehicle use. Construction shall take place on Hamon from Tulane Road to end of road, on J. B Arrington Road from Tulane to end of road, on Mandi Lane from J.B. Arrington Road to end of road, on South Burton from Tulane to end of road, on Albert Drive from Tulane to Stanton Drive, and on Whitman Road from South Burton Road to end of road in Orange County, Texas. Improvements shall address direct damage caused by Hurricane Ike.

# **Location Description:**

Construction shall take place along various roadways throughout Orange County, Texas: on Hamon from Tulane Road to end of road, on J. B Arrington Road from Tulane to end of road, on Mandi Lane from J.B. Arrington Road to end of road, on South Burton from Tulane to end of road, on Stanton from Tulane to end of road, on Albert Drive from Tulane to Stanton Drive, and on Whitman Road from South Burton Road to end of road.

#### **Activity Progress Narrative:**

Salary Allocations



# **Accomplishments Performance Measures**

	This Report Period	Cumulative Actual Total / Expected
	Total	Total
# of Linear feet of Public	0	12363/12518

# **Beneficiaries Performance Measures**

	Beneficiaries - Area Benefit Survey Method			
	Low	Mod	Total	Low/Mod
# of Persons	0	399	1377	28.98

# **Activity Locations**

No Activity Locations found.

# Other Funding Sources Budgeted - Detail

#### No Other Match Funding Sources Found

#### **Other Funding Sources**

No Other Funding Sources Found Total Other Funding Sources



# DRS220214-4-Precinct 4 SETRPC-GLO#13-139-000-7217

Activitiy Category:	Activity Status:
Construction/reconstruction of streets	Under Way
Project Number:	Project Title:
0003	NON-HOUSING
Projected Start Date:	Projected End Date:
11/07/2012	12/31/2018
Benefit Type: Area Benefit (Survey)	Completed Activity Actual End Date:
National Objective:	Responsible Organization:
Low/Mod	Orange County

Overall	Apr 1 thru Jun 30, 2018	To Date
Total Projected Budget from All Sources	N/A	\$313,199.16
Total Budget	\$0.00	\$313,199.16
Total Obligated	\$0.00	\$313,199.16
Total Funds Drawdown	\$0.00	\$305,324.16
Program Funds Drawdown	\$0.00	\$305,324.16
Program Income Drawdown	\$0.00	\$0.00
Program Income Received	\$0.00	\$0.00
Total Funds Expended	\$5.22	\$305,324.16
Orange County	\$5.22	\$305,324.16
Most Impacted and Distressed Expended	\$0.00	\$0.00
Match Contributed	\$0.00	\$0.00

#### **Activity Description:**

Contractor shall reconstruct an existing County road to its original width; work includes installation of new limestone road base material as required, asphalt prime coat as required, hot mix asphaltic concrete (HMAC) surface or two-course asphalt surface treatment, associated appurtenances, and any other site work associated with construction. County forces shall install the base and surface material. Proposed improvements will harden, restore, and ensure the function of the roadways for primary access and emergency vehicle use. Construction shall take place on Four Oaks Ranch Road from 11,297 feet West of FM 1131 to end of road in Orange County, Texas. Improvements shall address direct damage caused by Hurricane Ike.

# **Location Description:**

Construction shall take place on Four Oaks Ranch Road from 11,297 feet West of FM 1131 to end of road in Orange County, Texas.

#### **Activity Progress Narrative:**

Salary Allocations



# **Accomplishments Performance Measures**

	This Report Period	Cumulative Actual Total / Expected
	Total	Total
# of Linear feet of Public	0	12336/12253

**Beneficiaries Performance Measures** 

Bene	Beneficiaries - Area Benefit Survey Method			
	Low	Mod	Total	Low/Mod
	0	596	1084	54.98

# **Activity Locations**

# of Persons

No Activity Locations found.

# **Other Funding Sources Budgeted - Detail**

# No Other Match Funding Sources Found

#### **Other Funding Sources**

No Other Funding Sources Found Total Other Funding Sources



# DRS220215-20-SETRPC-GLO#13-133-000-7195

Activitiy Category: Clearance and Demolition	Activity Status: Under Way
Project Number:	Project Title:
0003	NON-HOUSING
Projected Start Date:	Projected End Date:
10/16/2012	12/31/2018
Benefit Type: Area Benefit (Census)	Completed Activity Actual End Date:
National Objective:	Responsible Organization:
Urgent Need	West Orange
Program Income Account: newacct04112013	

Overall	Apr 1 thru Jun 30, 2018	To Date
Total Projected Budget from All Sources	N/A	\$333,139.58
Total Budget	\$0.00	\$333,139.58
Total Obligated	\$22,255.00	\$333,139.58
Total Funds Drawdown	\$0.00	\$240,528.45
Program Funds Drawdown	\$0.00	\$240,528.45
Program Income Drawdown	\$0.00	\$0.00
Program Income Received	\$0.00	\$0.00
Total Funds Expended	\$4,303.89	\$240,528.45
West Orange	\$4,303.89	\$240,528.45
Most Impacted and Distressed Expended	\$0.00	\$0.00
Match Contributed	\$0.00	\$0.00

#### Activity Description:

Contractor shall demolish, clear, and dispose of residential structures located throughout the city. As a pre-measure to the demolition work, the Contractor shall file liens on the affected properties. Proposed demolition will remove residences that are not structurally sound, thereby removing a health hazard to the surrounding residents. Improvements shall take place at residential structures located at 907 Albany Street, 2218 Bradford Street, 1118 Boston Street, 116 Linda Street, 2019 Bradford Street, 2904 South Avenue, 221 Florence Street, 2431 Smith Street, 1003 Albany Street, 2019 Bonnie Street, 2007 Crabtree Street, 106 Peach Street, 2016 Sims Street, 2314 Bonham Street, 2011 Stakes Avenue, and 1015 Lansing Street within the city limits of West Orange, Texas. Improvements shall address direct damage caused by Hurricane Ike.

#### **Location Description:**

Construction/improvements shall take place at residential structures located at 907 Albany Street, 2218 Bradford Street, 1118 Boston Street, 116 Linda Street, 2019 Bradford Street, 2904 South Avenue, 221 Florence Street, 2431 Smith Street, 1003 Albany Street, 2019 Bonnie Street, 2007 Crabtree Street, 106 Peach Street, 2016 Sims Street, 2314 Bonham Street, 2011 Stakes Avenue, and 1015 Lansing Street within the city limits of West Orange, Texas.

#### **Activity Progress Narrative:**

Salary Allocations



# **Accomplishments Performance Measures**

	This Report Period	<b>Cumulative Actual Total / Expected</b>
	Total	Total
# of public facilities	0	11/16

# **Beneficiaries Performance Measures**

	Beneficiaries - Area Benefit Census Method			
	Low	Mod	Total	Low/Mod
# of Persons	0	1778	4189	42.44

LMI%:

# **Activity Locations**

No Activity Locations found.

# **Other Funding Sources Budgeted - Detail**

# No Other Match Funding Sources Found

**Other Funding Sources** 

No Other Funding Sources Found Total Other Funding Sources



#### Activitiy Category:

Construction/reconstruction of streets

Project Number: 0003

Projected Start Date: 11/21/2015

Benefit Type: Area Benefit (Census)

# National Objective:

DRS220215-4-SETRPC-GLO#13-133-000-7195

> Activity Status: Under Way Project Title: NON-HOUSING Projected End Date: 12/31/2018 Completed Activity Actual End Date:

Responsible Organization: West Orange

Overall	Apr 1 thru Jun 30, 2018	To Date
Total Projected Budget from All Sources	N/A	\$311,532.79
Total Budget	\$0.00	\$311,532.79
Total Obligated	(\$22,255.00)	\$311,532.79
Total Funds Drawdown	\$0.00	\$280,260.89
Program Funds Drawdown	\$0.00	\$280,260.89
Program Income Drawdown	\$0.00	\$0.00
Program Income Received	\$0.00	\$0.00
Total Funds Expended	\$33,442.01	\$280,260.89
West Orange	\$33,442.01	\$280,260.89
Most Impacted and Distressed Expended	\$0.00	\$0.00
Match Contributed	\$0.00	\$0.00

#### **Activity Description:**

Contractor shall scarify and mill the existing roadway, proof roll, repair soft spots, shape, and apply prime coat and 2-course surface treatment, and perform site work associated with construction on Linda Street, from South Avenue to north end of road; on Tanglewood Streey from Linda Street to Gloria Street; on Gloria Street from South Avenue to Tanglewood Street; on Florence Street from South Avenue to Stakes Avenue; on Esther Street from South Avenue to Stakes Avenue; on Stakes Street from Carol Street to Alder Street; on Alder Street from Stakes Avenue to Bradford Street; on Peach Street from Bonnie Avenue to Bradford Street; and on Plum Street from Bonnie Ave. to Bradford Street. Improvements shall address direct damage caused by Hurricane Ike.

#### **Location Description:**

Construction shall take place on the following streets: Linda Street, from South Avennue to north end of road; Tanglewood Streey from Linda Street to Gloria Street; Gloria Street from South Avenue to Tanglewood Street; Florence Street from South Avenue to Stakes Avenue; Esther Street from South Avenue to Stakes Avenue; Stakes Street from Carol Street to Alder Street; Alder Street from Stakes Avenue to Macarthur Drive; Peach Street from Bonnie Avenue to Bradford Street; Mulberry Street from Bonnie Avenue to Bradford Street; Plum Street from Bonnie Ave. to Bradford Street.

#### **Activity Progress Narrative:**

Salary Allocations



# **Accomplishments Performance Measures**

	This Report Period	Cumulative Actual Total / Expected
	Total	Total
# of Linear feet of Public	0	0/7665

# **Beneficiaries Performance Measures**

	Beneficiario	Beneficiaries - Area Benefit Census Method		
	Low	Mod	Total	Low/Mod
# of Persons	0	350	955	36.65
LMI%:				

# **Activity Locations**

No Activity Locations found.

# **Other Funding Sources Budgeted - Detail**

# No Other Match Funding Sources Found

#### **Other Funding Sources**

No Other Funding Sources Found Total Other Funding Sources





# DRS220215-5-Lansing SETRPC-GLO#13-133-000-7195

Activitiy Category:	Activity Status:
Construction/reconstruction of streets	Under Way
Project Number:	Project Title:
0003	NON-HOUSING
Projected Start Date:	Projected End Date:
10/16/2012	12/31/2018
Benefit Type: Area Benefit (Census)	Completed Activity Actual End Date:
National Objective:	Responsible Organization:
Urgent Need	West Orange
Program Income Account: newacct04112013	

Overall	Apr 1 thru Jun 30, 2018	To Date
Total Projected Budget from All Sources	N/A	\$343,914.63
Total Budget	\$0.00	\$343,914.63
Total Obligated	\$0.00	\$343,914.63
Total Funds Drawdown	\$0.00	\$339,493.53
Program Funds Drawdown	\$0.00	\$339,493.53
Program Income Drawdown	\$0.00	\$0.00
Program Income Received	\$0.00	\$0.00
Total Funds Expended	\$22.33	\$339,493.53
West Orange	\$22.33	\$339,493.53
Most Impacted and Distressed Expended	\$0.00	\$0.00
Match Contributed	\$0.00	\$0.00

## Activity Description:

Contractor shall remove existing culverts and replace with approximately one hundred fifty linear feet (150 l.f.) of new culverts, construct concrete headwalls, reconstruct existing roadway crossing, clear and re-grade ditch, perform utility relocation, and any other site work associated with construction. Proposed improvements will ensure proper conveyance of storm water and reduce flooding. Construction shall take place along Newton Street at its channel crossing between Bonham Street and Dowling Street and on Lansing Street at its channel crossing between Bonham Street and King Street in West Orange, Texas. Improvements shall address a failure to function and direct damage caused by Hurricane Ike. (DREF Eligibility: Category C - Individual Mitigation Measure) GLO#13-133-000-7195

### **Location Description:**

Construction shall take place along Newton Street at its channel crossing between Bonham Street and Dowling Street and on Lansing Street at its channel crossing between Bonham Street and King Street in West Orange, Texas.

## **Activity Progress Narrative:**

Salary Allocations



	This Report Period	Cumulative Actual Total / Expected
	Total	Total
# of Linear feet of Public	0	180/75
Activity funds eligible for DREF	0	0/387207

# **Beneficiaries Performance Measures**

	Beneficiaries - Area Benefit Census Method		d	
	Low	Mod	Total	Low/Mod
# of Persons	0	1778	4189	42.44
LMI%:				

# **Activity Locations**

No Activity Locations found.

# **Other Funding Sources Budgeted - Detail**

# No Other Match Funding Sources Found

#### **Other Funding Sources**

No Other Funding Sources Found Total Other Funding Sources



# DRS220215-5-Tanglewood SETRPC-GLO#13-133-000-7195

Activitiy Category:	Activity Status:
Construction/reconstruction of streets	Under Way
Project Number:	Project Title:
0003	NON-HOUSING
Projected Start Date:	Projected End Date:
10/16/2012	12/31/2018
<b>Benefit Type:</b> Area Benefit (Census)	Completed Activity Actual End Date:
National Objective:	Responsible Organization:
Low/Mod	West Orange
Program Income Account: newacct04112013	

Apr 1 thru Jun 30, 2018 **To Date Overall** \$186,045.59 **Total Projected Budget from All Sources** N/A **Total Budget** \$0.00 \$186,045.59 **Total Obligated** \$0.00 \$186,045.59 **Total Funds Drawdown** \$0.00 \$183,700.19 \$0.00 **Program Funds Drawdown** \$183,700.19 **Program Income Drawdown** \$0.00 \$0.00 **Program Income Received** \$0.00 \$0.00 **Total Funds Expended** \$22.33 \$183,700.19 West Orange \$22.33 \$183.700.19 \$0.00 \$0.00 Most Impacted and Distressed Expended Match Contributed \$0.00 \$0.00

### **Activity Description:**

Contractor shall remove existing culverts and replace with approximately one hundred fifty linear feet (150 l.f.) of new culverts, construct concrete headwalls, reconstruct existing roadway crossing, clear and re-grade ditch, perform utility relocation, and any other site work associated with construction. Proposed improvements will ensure proper conveyance of storm water and reduce flooding. Construction shall take place at the Tanglewood Street Culvert Crossing located at the intersection of Katherine Street and Tanglewood Avenue in West Orange, Texas. Improvements shall address a failure to function and direct damage caused by Hurricane Ike. (DREF Eligibility: Category C - Individual Mitigation Measure) GLO#13-133-000-7195

## **Location Description:**

Construction shall take place at the Tanglewood Street Culvert Crossing located at the intersection of Katherine Street and Tanglewood Avenue in West Orange, Texas

### **Activity Progress Narrative:**

Salary Allocations



	This Report Period Cumulative Actual Total / E	
	Total	Total
# of Linear feet of Public	0	165/165
Activity funds eligible for DREF	0	0/212008

# **Beneficiaries Performance Measures**

	Beneficiaries - Area Benefit Census			Method	
	Low	Mod	Total	Low/Mod	
# of Persons	0	473 831 56		56.92	
LMI%:					

# **Activity Locations**

No Activity Locations found.

# **Other Funding Sources Budgeted - Detail**

# No Other Match Funding Sources Found

#### **Other Funding Sources**

No Other Funding Sources Found Total Other Funding Sources



# DRS220218-1a-Concrete Liner SETRPC-GLO#12-597-000-6897

Activitiy Category:	Activity Status:
Construction/reconstruction of water/sewer lines or systems	Under Way
Project Number:	Project Title:
0003	NON-HOUSING
Projected Start Date:	Projected End Date:
08/10/2012	12/31/2018
Benefit Type: Area Benefit (Census)	Completed Activity Actual End Date:
National Objective:	Responsible Organization:
Low/Mod	Rose City

Overall	Apr 1 thru Jun 30, 2018	To Date
Total Projected Budget from All Sources	N/A	\$296,812.10
Total Budget	\$0.00	\$296,812.10
Total Obligated	\$0.00	\$296,812.10
Total Funds Drawdown	\$0.00	\$293,354.60
Program Funds Drawdown	\$0.00	\$293,354.60
Program Income Drawdown	\$0.00	\$0.00
Program Income Received	\$0.00	\$0.00
Total Funds Expended	\$132.74	\$293,354.60
Rose City	\$132.74	\$293,354.60
Most Impacted and Distressed Expended	\$0.00	\$0.00
Match Contributed	\$0.00	\$0.00

### **Activity Description:**

Contractor shall remove and dispose of sludge, modify piping, install a concrete liner, and perform site work, including earthwork, associated with construction. Proposed improvements will harden and armor the settling pond and allow the City to clear the surface water filtration system. Construction shall take place at the Surface Water Plant located at 370 S. Rose City Drive in Rose City, Texas. Improvements shall address direct damage caused by Hurricane Ike. GLO#12-597-000-6897

### **Location Description:**

Construction shall take place at the Surface Water Plant located at 370 S. Rose City Drive in Rose City, Texas.

### **Activity Progress Narrative:**

Salary Allocations

# **Accomplishments Performance Measures**

	This Report Period	<b>Cumulative Actual Total / Expected</b>
	Total	Total
# of public facilities	0	27/1



# **Beneficiaries Performance Measures**

	Beneficiaries - Area Benefit Census Method			
	Low	Mod	Total	Low/Mod
# of Persons	0	320	521	61.42

LMI%:

# **Activity Locations**

No Activity Locations found.

# **Other Funding Sources Budgeted - Detail**

# No Other Match Funding Sources Found

#### **Other Funding Sources**

No Other Funding Sources Found Total Other Funding Sources



# DRS220218-1a-Fire Hydrant SETRPC-GLO#12-597-000-6897

Activitiy Category:
Construction/reconstruction of water/sewer lines or systems
Project Number:
0003
Projected Start Date:
08/10/2012
Benefit Type: Area Benefit (Census)
National Objective:
Low/Mod

Activity Status: Under Way Project Title: NON-HOUSING Projected End Date: 12/31/2018 Completed Activity Actual End Date:

Responsible Organization: Rose City

Overall	Apr 1 thru Jun 30, 2018	To Date
Total Projected Budget from All Sources	N/A	\$193,403.49
Total Budget	\$0.00	\$193,403.49
Total Obligated	\$0.00	\$193,403.49
Total Funds Drawdown	\$0.00	\$190,541.49
Program Funds Drawdown	\$0.00	\$190,541.49
Program Income Drawdown	\$0.00	\$0.00
Program Income Received	\$0.00	\$0.00
Total Funds Expended	\$132.73	\$190,541.49
Rose City	\$132.73	\$190,541.49
Most Impacted and Distressed Expended	\$0.00	\$0.00
Match Contributed	\$0.00	\$0.00

### **Activity Description:**

Contractor shall disconnect/remove existing fire hydrants and install approximately twenty-five (25) new fire hydrant assemblies, install gate valves and boxes, and perform pavement repair. Proposed improvements will allow the city to provide fire protection. In addition, the new fire hydrants will be able to function if infiltrated by salt water. Construction shall take place at the Fire Hydrants' various locations throughout the City in Rose City, Texas. Improvements shall address direct damage caused by Hurricane Ike. GLO#12-597-000-6897

### **Location Description:**

Construction shall take place at the Fire Hydrants' various locations throughout the City in Rose City, Texas.

## **Activity Progress Narrative:**

Salary Allocations

# **Accomplishments Performance Measures**

	This Report Period	Cumulative Actual Total / Expected
	Total	Total
# of public facilities	0	26/25



# **Beneficiaries Performance Measures**

	Beneficiaries - A	rea Benefit Cer	nsus Methoo	l i
	Low	Mod	Total	Low/Mod
# of Persons	0	320	521	61.42

LMI%:

# **Activity Locations**

No Activity Locations found.

# **Other Funding Sources Budgeted - Detail**

# No Other Match Funding Sources Found

#### **Other Funding Sources**

No Other Funding Sources Found Total Other Funding Sources



# DRS220218-4-SETRPC-GLO#12-597-000-6897

Activitiy Category:	Activity Status:
Construction/reconstruction of streets	Under Way
Project Number:	Project Title:
0003	NON-HOUSING
Projected Start Date:	Projected End Date:
08/10/2012	12/31/2018
Benefit Type: Area Benefit (Census)	Completed Activity Actual End Date:
National Objective:	Responsible Organization:
Low/Mod	Rose City

Overall	Apr 1 thru Jun 30, 2018	To Date
Total Projected Budget from All Sources	N/A	\$1,083,694.74
Total Budget	\$0.00	\$1,083,694.74
Total Obligated	\$0.00	\$1,083,694.74
Total Funds Drawdown	\$7,890.00	\$784,136.06
Program Funds Drawdown	\$7,890.00	\$784,136.06
Program Income Drawdown	\$0.00	\$0.00
Program Income Received	\$0.00	\$0.00
Total Funds Expended	\$8,022.74	\$784,136.06
Rose City	\$8,022.74	\$784,136.06
Most Impacted and Distressed Expended	\$0.00	\$0.00
Match Contributed	\$0.00	\$0.00

### **Activity Description:**

Contractor shall re-construct, scarify, re-grade, and re-shape approximately seven thousand linear feet (7,000 lf) of an existing city street to its original width. Contractor shall install flexible base, apply an asphalt prime coat, construct a Hot Mix Asphalt Concrete (HMAC) surface, and perform site work associated with construction. Proposed improvements will restore and ensure the function of the street for primary access and emergency vehicle use. Construction shall take place on Old US 90 (city street) from East city limits to 450 West of Canary Street in Rose City, Texas. Improvements shall address a failure to function caused by Hurricane Ike. GLO#12-597-000-6897

## **Location Description:**

Construction shall take place on Old US 90 (city street) from East city limits to approximately 450 ft. west of Canary Street in Rose City, Texas.

### **Activity Progress Narrative:**

Salary Allocations



	This Report Period	<b>Cumulative Actual Total / Expected</b>
	Total	Total
# of Linear feet of Public	0	0/7000

## **Beneficiaries Performance Measures**

	Beneficiaries - Area Benefit Census Method			
	Low	Mod	Total	Low/Mod
# of Persons	0	320	521	61.42

LMI%:

# **Activity Locations**

No Activity Locations found.

# **Other Funding Sources Budgeted - Detail**

# No Other Match Funding Sources Found

**Other Funding Sources** 

No Other Funding Sources Found Total Other Funding Sources





DRS220219-14-SETRPC-GLO#12-544-000-6819

Activitiy Category:
Acquisition, construction, reconstruction of public facilities
Project Number:
0003
Projected Start Date:
04/19/2018
Benefit Type: Area Benefit (Census)
National Objective:

Low/Mod

Activity Status: Under Way Project Title: NON-HOUSING Projected End Date: 12/31/2018 Completed Activity Actual End Date:

**Responsible Organization:** Jefferson County

Overall	Apr 1 thru Jun 30, 2018	To Date
Total Projected Budget from All Sources	N/A	\$251,708.05
Total Budget	\$251,708.05	\$251,708.05
Total Obligated	\$251,708.05	\$251,708.05
Total Funds Drawdown	\$0.00	\$0.00
Program Funds Drawdown	\$0.00	\$0.00
Program Income Drawdown	\$0.00	\$0.00
Program Income Received	\$0.00	\$0.00
Total Funds Expended	\$0.00	\$0.00
Most Impacted and Distressed Expended	\$0.00	\$0.00
Match Contributed	\$0.00	\$0.00

#### **Activity Description:**

Grantee shall purchase and install one (1) two hundred fifty kilowatt (250kW) permanently affixed diesel-fueled emergency backup generator with automatic transfer switch and associated appurtenances including fuel tank and ten foot (10') platform. Grantee shall construct a concrete pad for generator mounting and perform site work associated with construction. These activities shall benefit the eight thousand two hundred eighty-six (8,286) patients served by the Jefferson County Public Health Department in the Port Arthur Clinic, of which eight thousand two hundred eighty-six (8,286), or one hundred percent (100%), are of low to moderate income. In addition, six thousand forty-five (6,045), or seventy-three percent (73%) of individuals, are eligible to receive indigent health care. Jefferson County Public Health Department Clinic Unit #2.

### **Location Description:**

Construction shall take place at the Jefferson County Public Health Department Clinic Unit #2 located at 860 4th Street in Port Arthur, Texas.

### **Activity Progress Narrative:**



	This Report Period	Cumulative Actual Total / Expected
	Total	Total
# of public facilities	0	0/1

## **Beneficiaries Performance Measures**

	Beneficiaries - Area Benefit Census Method			
	Low	Mod	Total	Low/Mod
# of Persons	0	8286	8286	100.00

LMI%:

# **Activity Locations**

No Activity Locations found.

# **Other Funding Sources Budgeted - Detail**

# No Other Match Funding Sources Found

**Other Funding Sources** 

No Other Funding Sources Found Total Other Funding Sources



# DRS220219-5-SETRPC-GLO#12-544-000-6819

Activitiy Category:	Activity Status:
Construction/reconstruction of streets	Under Way
Project Number:	Project Title:
0003	NON-HOUSING
Projected Start Date:	Projected End Date:
07/26/2012	12/31/2018
Benefit Type: Area Benefit (Census)	Completed Activity Actual End Date:
National Objective:	Responsible Organization:
Urgent Need	Jefferson County

Overall Total Projected Budget from All Sources	<b>Apr 1 thru Jun 30, 2018</b> N/A	<b>To Date</b> \$4,854,277.21
Total Budget	\$0.00	\$4,854,277.21 \$4,854,277.21
Total Obligated Total Funds Drawdown	(\$251,708.05) \$0.00	\$4,854,277.21 \$4,796,677.21
Program Funds Drawdown Program Income Drawdown	\$0.00 \$0.00	\$4,796,677.21 \$0.00
Program Income Received	\$0.00	\$0.00 \$4.706.677.01
Total Funds Expended	\$0.00	\$4,796,677.21
Most Impacted and Distressed Expended Match Contributed	\$0.00 \$0.00	\$0.00 \$0.00

### **Activity Description:**

Contractor shall construct a clay berm at a length of approximately twenty-four thousand sixty linear feet (24,060 l.f.), install select sand fill, and dune vegetation over an approximate project length of seventy-six thousand seven hundred seventy linear feet (76,770 l.f.) (inclusive of the length above) and install drainage structures. Proposed improvements will protect the healthy marshland areas from salt water inundation, slow the rate of shoreline retreat and marshland destruction and protect residents from dangerous storm surges in the future. Construction shall take place on Jefferson County Coastline from Western boundary of McFaddin NWR to Perkins Levee. Improvements shall address a failure to function and direct damage caused by Hurricane lke. (DREF Eligibility: Category C - Individual Mitigation Measure)

### **Location Description:**

Construction shall take place on Jefferson County Coastline from western boundary of McFaddin NWR to Perkins Levee in Jefferson County, Texas.

#### **Activity Progress Narrative:**



	This Report Period	Cumulative Actual Total / Expected
	Total	Total
# of Linear feet of Public	0	0/76770
Activity funds eligible for DREF	0	0/4806995

# **Beneficiaries Performance Measures**

	Beneficiarie	Beneficiaries - Area Benefit Census Method		
	Low	Mod	Total	Low/Mod
# of Persons	0	102478	236912	43.26
LMI%:				

# **Activity Locations**

No Activity Locations found.

# **Other Funding Sources Budgeted - Detail**

# No Other Match Funding Sources Found

#### **Other Funding Sources**

No Other Funding Sources Found Total Other Funding Sources



## DRS220220-1b-HGAC-GLO#13-238-000-7421

### Activitiy Category:

Construction/reconstruction of water/sewer lines or systems

**Project Number:** 

0003

Projected Start Date:

01/02/2013

Benefit Type: Area Benefit (Survey)

## National Objective:

Low/Mod

# Activity Status: Under Way Project Title: NON-HOUSING Projected End Date: 12/31/2018 Completed Activity Actual End Date:

Responsible Organization: Baytown

Overall	Apr 1 thru Jun 30, 2018	To Date
Total Projected Budget from All Sources	N/A	\$16,148,110.45
Total Budget	\$0.00	\$16,148,110.45
Total Obligated	\$0.00	\$16,148,110.45
Total Funds Drawdown	\$0.00	\$15,205,442.10
Program Funds Drawdown	\$0.00	\$15,205,442.10
Program Income Drawdown	\$0.00	\$0.00
Program Income Received	\$0.00	\$0.00
Total Funds Expended	\$175,873.50	\$15,205,442.10
Baytown	\$175,873.50	\$15,205,442.10
Most Impacted and Distressed Expended	\$0.00	\$0.00
Match Contributed	\$0.00	\$0.00

## **Activity Description:**

Contractor shall elevate existing WWTP components and appurtenances currently within floodplain to elevations above floodplain, including the demolition of the administration and blower buildings and the construction of an elevated two thousand seven hundred square foot (2,700 s.f.) administration building, and an elevated two thousand six hundred square foot (2,600 s.f.) blower building, an elevated one thousand nine hundred square fort (1,900 s.f.) disinfection building, an elevated one thousand six hundred square foot (1,600 s.f.) dewatering building, and an elevated four hundred ffty square foot (450 s.f.) primary electic building. Contractor shall provide other associated appurtenances and perform site work associated with construction, including an intricate grit removal system, new thickened sludge pumps, new digested sludge pumps, new non-potable water pump system, new perimeter fencing and security features. Construction shall take place at the Central District Wastewater Treatment Plan on 1601 West Main Street, in Baytown, Texas. Proposed improvements will allow the City to provide continuous monitoring of the wastewater system and uninterrupted sewage treatment. Improvements shall address a failure to function caused by Hurricane Ike.

# **Location Description:**

Construction shall take place at the Central District Wastewater Treatment Plan on 1601 West Main Street, in Baytown, Texas.

## **Activity Progress Narrative:**

During the reporting period, the Baytown Central District Waste Water improvements were underway.



	This Report Period	<b>Cumulative Actual Total / Expected</b>
	Total	Total
# of public facilities	0	0/1

## **Beneficiaries Performance Measures**

	Beneficiaries - Area Benefit Survey Method			
	Low Mod Total Low/Mod			
# of Persons	0	19197	34627	55.44

## **Activity Locations**

No Activity Locations found.

# Other Funding Sources Budgeted - Detail

#### No Other Match Funding Sources Found

#### **Other Funding Sources**

No Other Funding Sources Found Total Other Funding Sources



DRS220224-26-DETCOG-GLO#13-199-000-7349

Activitiy Category:	Ac
Econ. development or recovery activity that creates/retains	Und
Project Number:	Pre
0003	NO
Projected Start Date:	Pro
11/20/2012	12/
Benefit Type: Area Benefit (Census)	Co
National Objective:	Re

Low/Mod

Activity Status: Under Way Project Title: NON-HOUSING Projected End Date: 12/31/2018 Completed Activity Actual End Date:

**Responsible Organization:** Deep East Texas Council of Governments (DETCOG)

Overall	Apr 1 thru Jun 30, 2018	To Date
Total Projected Budget from All Sources	N/A	\$3,592,619.22
Total Budget	\$0.00	\$3,592,619.22
Total Obligated	\$0.00	\$3,592,619.22
Total Funds Drawdown	\$0.00	\$3,469,564.11
Program Funds Drawdown	\$0.00	\$3,469,564.11
Program Income Drawdown	\$0.00	\$0.00
Program Income Received	\$0.00	\$0.00
Total Funds Expended	\$647.07	\$3,469,564.11
Deep East Texas Council of Governments (DETCOG)	\$647.07	\$3,469,564.11
Most Impacted and Distressed Expended	\$0.00	\$0.00
Match Contributed	\$0.00	\$0.00

### **Activity Description:**

Contractor shall develop a deferred forgivable loan program to support business in the the Deep East Texas Council of Government region that leads to job creation or retention primarily for Low/Moderate Income persons. Loans will be forgiven as long as the business is in compliance with the loan program guidelines with a term not to exceed two (2) years; documented by a promissory note; and shall identify specific requirements for job creation/retention and conditions for forgiveness. Assistance will address economic hardship due to Hurricane Ike.

#### **Location Description:**

Construction shall take place all around DETCOG region

### **Activity Progress Narrative:**

Salary Allocations

## **Accomplishments Performance Measures**

## **No Accomplishments Performance Measures**



## **Beneficiaries Performance Measures**

	This	s Report Period		Cumulative	e Actual Total / E	xpected	
	Low	Mod	Total	Low	Mod	Total	Low/Mod%
# of Permanent Jobs Created	0	0	0	0/49	0/0	293/95	51.58
# of Permanent Jobs Retained	0	0	0	0/49	0/0	293/95	51.58

	Beneficiaries -	Beneficiaries - Area Benefit Census Method		
	Low	Mod	Total	Low/Mod
# of Persons	0	49	95	51.58
LMI%:				

## **Activity Locations**

No Activity Locations found.

# **Other Funding Sources Budgeted - Detail**

### No Other Match Funding Sources Found

#### **Other Funding Sources**

No Other Funding Sources Found Total Other Funding Sources



# DRS220225-5-Merilyn Place HGAC-GLO#12-554-000-6838

Activitiy Category:	Activity Status:
Construction/reconstruction of streets	Under Way
Project Number:	Project Title:
0003	NON-HOUSING
Projected Start Date:	Projected End Date:
08/02/2012	12/31/2018
<b>Benefit Type:</b> Area Benefit (Census)	Completed Activity Actual End Date:
National Objective:	Responsible Organization:
Urgent Need	South Houston

Overall	Apr 1 thru Jun 30, 2018	To Date
Total Projected Budget from All Sources	N/A	\$417,127.47
Total Budget	\$0.00	\$417,127.47
Total Obligated	\$0.00	\$417,127.47
Total Funds Drawdown	\$23,431.60	\$402,803.97
Program Funds Drawdown	\$23,431.60	\$402,803.97
Program Income Drawdown	\$0.00	\$0.00
Program Income Received	\$0.00	\$0.00
Total Funds Expended	\$45,773.88	\$402,803.97
South Houston	\$45,773.88	\$402,803.97
Most Impacted and Distressed Expended	\$0.00	\$0.00
Match Contributed	\$0.00	\$0.00

### **Activity Description:**

Contractor shall replace existing roadway intersection storm drains, repair pavement, add hydro mulch seeding, and perform any other site work associated with construction. The proposed improvement will significantly increase the capacity of the existing ditch system and reduce flooding. Construction shall take place on Merilyn Place Ditch (between Kolb Rd and Avenue A) from Allen Genoa Road to Berry Bayou in South Houston, Texas. Improvements shall address a failure to function caused by Hurricane Ike. (DREF Eligibility: Category C - Individual Mitigation Measure)

### **Location Description:**

Construction shall take place on Merilyn Place Ditch (between Kolb Rd and Avenue A) from Allen Genoa Road to Berry Bayou in South Houston, Texas.

### **Activity Progress Narrative:**

Salary Allocations

## **Accomplishments Performance Measures**

This Report Period Total

Cumulative Actual Total / Expected Total



# of Linear feet of Public	0	0/4291
Activity funds eligible for DREF	0	0/863717

## **Beneficiaries Performance Measures**

	Beneficiaries - Area Benefit Census Method			
	Low	Mod	Total	Low/Mod
# of Persons	0	843	1588	53.09
LMI%:				

# **Activity Locations**

No Activity Locations found.

# **Other Funding Sources Budgeted - Detail**

## No Other Match Funding Sources Found

#### **Other Funding Sources**

No Other Funding Sources Found Total Other Funding Sources



# DRS220225-5-Perez Road HGAC-GLO#12-554-000-6838

Activitiy Category:	Activity Status:
Construction/reconstruction of streets	Under Way
Project Number:	Project Title:
0003	NON-HOUSING
Projected Start Date:	Projected End Date:
08/02/2012	12/31/2018
Benefit Type: Area Benefit (Census)	Completed Activity Actual End Date:
National Objective:	Responsible Organization:
Low/Mod	South Houston

Overall	Apr 1 thru Jun 30, 2018	To Date
Total Projected Budget from All Sources	N/A	\$919,379.42
Total Budget	\$0.00	\$919,379.42
Total Obligated	\$0.00	\$919,379.42
Total Funds Drawdown	\$0.00	\$912,702.92
Program Funds Drawdown	\$0.00	\$912,702.92
Program Income Drawdown	\$0.00	\$0.00
Program Income Received	\$0.00	\$0.00
Total Funds Expended	\$45.08	\$912,702.92
South Houston	\$45.08	\$912,702.92
Most Impacted and Distressed Expended	\$0.00	\$0.00
Match Contributed	\$0.00	\$0.00

## **Activity Description:**

Contractor shall replace existing storm pipe with new storm drains ranging from twenty-four to thirty-six inch (24 – 36 in.), and perform any additional site work associated with construction. Proposed improvements will ensure proper conveyance of storm water away from residencies and reduce flooding. Construction shall take place on Perez Road from Kolb Road to Avenue A, on Longley Street from Eastern boundary to Perez Road, on Ammons Street from Eastern boundary to Perez Road, and on Bonnie Street from Eastern boundary to Perez Road in South Houston, Texas. Improvements shall address a failure to function caused by Hurricane Ike. (DREF Eligibility: Category C - Individual Mitigation Measure) GLO#12-554-000-6838

## **Location Description:**

Construction shall take place on Perez Road from Kolb Road to Avenue A, on Longley Street from Eastern boundary to Perez Road, on Ammons Street from Eastern boundary to Perez Road and on Bonnie Street from Eastern boundary to Perez Road in South Houston, Texas.

### **Activity Progress Narrative:**

Salary Allocations



	This Report Period	Cumulative Actual Total / Expected
	Total	Total
# of Linear feet of Public	0	3325/3352
Activity funds eligible for DREF	0	0/422427

# **Beneficiaries Performance Measures**

	Beneficiaries - A	rea Benefit Cer	isus Method	
	Low	Mod	Total	Low/Mod
# of Persons	0	1375	1670	82.34
LMI%:				

# **Activity Locations**

No Activity Locations found.

# **Other Funding Sources Budgeted - Detail**

# No Other Match Funding Sources Found

#### **Other Funding Sources**

No Other Funding Sources Found Total Other Funding Sources



# DRS220226-5-HGAC-GLO#12-564-000-6858

Activitiy Category:	Activity Status:
Construction/reconstruction of streets	Under Way
Project Number:	Project Title:
0003	NON-HOUSING
Projected Start Date:	Projected End Date:
07/27/2012	12/31/2018
Benefit Type: Area Benefit (Census)	Completed Activity Actual End Date:
National Objective:	Responsible Organization:
Urgent Need	Seabrook

Overall Total Projected Budget from All Sources	<b>Apr 1 thru Jun 30, 2018</b> N/A	<b>To Date</b> \$1,184,016.25
Total Budget	\$0.00	\$1,184,016.25
Total Obligated	(\$200,037.33)	\$1,184,016.25
Total Funds Drawdown	\$0.00	\$1,184,016.25
Program Funds Drawdown	\$0.00	\$1,184,016.25
Program Income Drawdown	\$0.00	\$0.00
Program Income Received	\$0.00	\$0.00
Total Funds Expended	\$24,672.26	\$1,184,016.25
Seabrook	\$24,672.26	\$1,184,016.25
Most Impacted and Distressed Expended	\$0.00	\$0.00
Match Contributed	\$0.00	\$0.00

### **Activity Description:**

Contractor shall perform ditch clearing, channel excavation and widening, slope stabilization, and install drainage structures along Pine Gully. Construction shall take place on Pine Gully from approximately 1,600 linear feet West of the Todville Road Bridge/Pine Gully intersection to the Seabrook Fire Training Facility at Red Bluff Road in Seabrook, Texas. Contractor shall replace the Baywood Bridge with a larger and higher structure, install headwall structures, and raise and repair pavement to eliminate the trapping of residents by high flows in the tributary and high tidal flooding from Pine Gully. Construction shall take place on Pine Gully at Baywood Drive Bridge 540 linear feet East of Todville Road in Seabrook, Texas. Contractor shall address channel constrictions at the bay outfall by securing a property in the floodway of the channel that previously supported a private residence. The Surface of the property will be graded lower to improve the conveyance capacity. In addition, maintenance access will be provided by a wooden bridge crossing the gully at the northwest end of the property. Proposed improvements will protect the watershed from replacement of obstructions to flow and reduce flooding. Construction shall take place on Hester's Gully from 250 linear feet downstream from Todville Road to Galveston Bay in Seabrook, Texas. Improvements shall address a failure to function caused by Hurricane Ike. (DREF Eligibility: Category C - Individual Mitigation Measure)

## **Location Description:**

Construction shall take place on Pine Gully from approximately 1,600 linear feet West of the Todville Road Bridge/Pine Gully intersection to the Seabrook Fire Training Facility at Red Bluff Road in Seabrook, Texas, and on Hester's Gully from 250 linear feet downstream from Todville Road to Galveston Bay in Seabrook, Texas.



### **Activity Progress Narrative:**

Salary Allocations

### **Accomplishments Performance Measures**

	This Report Period	<b>Cumulative Actual Total / Expected</b>
	Total	Total
# of Linear feet of Public	0	3000/3280
Activity funds eligible for DREF	0	0/1357281

### **Beneficiaries Performance Measures**

	Beneficiaries - Area Benefit Census Method			
	Low	Mod	Total	Low/Mod
# of Persons	0	1396	4810	29.02
LMI%:				

## **Activity Locations**

No Activity Locations found.

# **Other Funding Sources Budgeted - Detail**

## No Other Match Funding Sources Found

#### **Other Funding Sources**

No Other Funding Sources Found Total Other Funding Sources



a 4 Abarry June 20, 2040

Activitiy Category:	Activity Status:
Construction/reconstruction of water/sewer lines or systems	Under Way
Project Number:	Project Title:
0003	NON-HOUSING
Projected Start Date:	Projected End Date:
11/16/2012	12/31/2018
Benefit Type: Area Benefit (Census)	Completed Activity Actual End Date:
National Objective:	Responsible Organization:
Low/Mod	Freeport
Dreamon Income Accounts	

**Program Income Account:** Getunder1000limit\_7.10.2012

Overall	Apr 1 thru Jun 30, 2018	To Date
Total Projected Budget from All Sources	N/A	\$365,540.14
Total Budget	\$0.00	\$365,540.14
Total Obligated	\$6,500.00	\$365,540.14
Total Funds Drawdown	\$48,916.48	\$345,149.56
Program Funds Drawdown	\$48,916.48	\$345,149.56
Program Income Drawdown	\$0.00	\$0.00
Program Income Received	\$0.00	\$0.00
Total Funds Expended	\$0.00	\$296,233.08
Most Impacted and Distressed Expended	\$0.00	\$0.00
Match Contributed	\$0.00	\$0.00

### **Activity Description:**

Contractor shall purchase and install three (3) permanently-affixed generators ranging in size from one hundred fifty to three hundred kilowatts (150 - 300 kW) with transfer switches, pads, associated appurtenances, and perform site work associated with construction. Installation of the backup generators will ensure continuous operation of the water plants and uninterrupted potable water supply. Construction shall take place at the 8th Street Water Plant at 1223 West 8th Street, the Avenue F Water Plant at 220 South Avenue F, and the Tower Water Plant at 1351 Pine Street in Freeport, Texas. Improvements shall address a failure to function caused by Hurricane Ike. GLO#13-151-000-7243

### **Location Description:**

Construction shall take place at the 8th Street Water Plant at 1223 West 8th Street, the Avenue F Water Plant at 220 South Avenue F, and the Tower Water Plant at 1351 Pine Street in Freeport, Texas

### **Activity Progress Narrative:**

During the reporting period, the Freeport water system improvements were underway.

### **Accomplishments Performance Measures**

**This Report Period** Total

**Cumulative Actual Total / Expected** Total

To Date



### **Beneficiaries Performance Measures**

	Beneficiarie	<b>Beneficiaries - Area Benefit Census Method</b>		
	Low	Mod	Total	Low/Mod
# of Persons	0	8827	12694	69.54
LMI%:				

## **Activity Locations**

No Activity Locations found.

# **Other Funding Sources Budgeted - Detail**

### No Other Match Funding Sources Found

#### **Other Funding Sources**

No Other Funding Sources Found Total Other Funding Sources



## DRS220246-1b-HGAC-GLO#13-151-000-7243

Activitiy Category:	Activity Status:
Construction/reconstruction of water/sewer lines or systems	Under Way
Project Number:	Project Title:
0003	NON-HOUSING
Projected Start Date:	Projected End Date:
11/16/2012	12/31/2018
Benefit Type: Area Benefit (Census)	Completed Activity Actual End Date:
National Objective:	Responsible Organization:
Low/Mod	Freeport
Description description	

Program Income Account: Getunder1000limit\_7.10.2012

Overall Total Projected Budget from All Sources	<b>Apr 1 thru Jun 30, 2018</b> N/A	<b>To Date</b> \$947,785.04
Total Budget	\$0.00	\$947,785.04
Total Obligated	(\$6,500.00)	\$947,785.04
Total Funds Drawdown	\$17,306.42	\$885,105.40
Program Funds Drawdown	\$17,306.42	\$885,105.40
Program Income Drawdown	\$0.00	\$0.00
Program Income Received	\$0.00	\$0.00
Total Funds Expended	\$0.00	\$867,798.98
Most Impacted and Distressed Expended	\$0.00	\$0.00
Match Contributed	\$0.00	\$0.00

### **Activity Description:**

Contractor shall purchase and install one (1) permanently-affixed generator (Slaughter Road Wastewater Treatment Plant (WWTP)) ranging in size from fifty to one hundred kilowatts (50 kW- 100 kW) and one (1) permanently-affixed generator (Riverside Lift Station) ranging in size from two hundred twenty-five to three hundred kilowatts (225 kW - 300 kW) with transfer switches, pads, associated appurtenances, and perform site work associated with construction. Contractor shall also purchase and install approximately thirty (30) emergency generator quick connects, and SCADA equipment to monitor the wastewater lift stations. A receiver will be stationed at the wastewater treatment plant and transmitters will be located at lift stations throughout the City. Installation of the SCADA system will allow the City to provide continuous monitoring of the lift stations and installation of the backup generators will ensure continuous operation of the wastewater facilities and uninterrupted sewage treatment. Construction shall take place at the Kelley Lane Lift Station on 528 Kelley Lane, Lift Station #1 at 401 East 4th Street, Lift Station #2 at 103 Cherry Street #2, Lift Station #3 at 431 West 6th Street, Lift Station #4 at 1002 West 5th Street #3, Lift station #5 at 1103 West 11th Street #2, Lift Station #6 at 1626 West 11th Street, Lift Station #7 at 1931 West 11th Street, Lift station #8 at 508 Dixie Drive, Lift Station #9 at 1607 West 4th Street #2, Lift Station #10 at 402 South Gulf Boulevard, Lift Station #11 on 22nd North Avenue D #2, Lift Station #12 on 602 North Avenue F, Lift Station #13 on 1303 North Avenue O, Lift station #14 on 1824 North Avenue I, Riverside Lift Station on 1205 North Gulf Boulevard, Lift Station #16 on 1902 West 2nd Street, Lift Station # 17 on 226 South Avenue I, Lift Station #18 on 404 South Avenue L, Lift Station #19 on 702 North Avenue J, Lift Station #20 on 300 Brazos Landing, Lift Station #23 on 4227 Highway 332E, Lift Station #24 on 3329 Highway 332E, Lift Station #25 on 1605 Highway 332E, Lift Station #27 on 100 Swordfish Lane, Seamans Center Lift Station on 1123 Cherry Street, Port Lift Station on 331A East 8th Street, Bridge Harbor Lift Station on 325 Martin Street, Gulfview Lift Station on 1129 Marlin Street, Slaughter Road WWTP on 123 Slaughter Street, and Main WWTP on 931 East Floodgate Street in Freeport, Texas. Improvements shall address a failure to function caused by Hurricane Ike. GLO#13-151-000-7243



#### **Location Description:**

Construction shall take place at various locations throughout Freeport. Texas: Construction shall take place at the Kellev Lane Lift Station on 528 Kelley Lane, Lift Station #1 at 401 East 4th Street, Lift Station #2 at 103 Cherry Street #2, Lift Station #3 at 431 West 6th Street, Lift Station #4 at 1002 West 5th Street #3, Lift station #5 at 1103 West 11th Street #2, Lift Station #6 at 1626 West 11th Street, Lift Station #7 at 1931 West 11th Street, Lift station #8 at 508 Dixie Drive, Lift Station #9 at 1607 West 4th Street #2, Lift Station #10 at 402 South Gulf Boulevard, Lift Station #11 on 22nd North Avenue D #2, Lift Station #12 on 602 North Avenue F, Lift Station #13 on 1303 North Avenue O, Lift station #14 on 1824 North Avenue I, Riverside Lift Station on 1205 North Gulf Boulevard, Lift Station #16 on 1902 West 2nd Street, Lift Station # 17 on 226 South Avenue I, Lift Station #18 on 404 South Avenue L, Lift Station #19 on 702 North Avenue J, Lift Station #20 on 300 Brazos Landing, Lift Station #23 on 4227 Highway 332E, Lift Station #24 on 3329 Highway 332E, Lift Station #25 on 1605 Highway 332E, Lift Station #27 on 100 Swordfish Lane, Seamans Center Lift Station on 1123 Cherry Street, Port Lift Station on 331A East 8th Street, Bridge Harbor Lift Station on 325 Martin Street, Gulfview Lift Station on 1129 Marlin Street, Slaughter Road WWTP on 123 Slaughter Street, and Main WWTP on 931 East Floodgate Street in Freeport, Texas.

#### **Activity Progress Narrative:**

During the reporting period, the Freeport sewer system improvements were underway.

### **Accomplishments Performance Measures**

	This Report Period	<b>Cumulative Actual Total / Expected</b>
	Total	Total
# of public facilities	0	0/30

### **Beneficiaries Performance Measures**

	Beneficiaries - Area Benefit Census Method			
	Low	Mod	Total	Low/Mod
# of Persons	0	8827	12694	69.54
LMI%:				

## **Activity Locations**

No Activity Locations found.

## **Other Funding Sources Budgeted - Detail**

### **No Other Match Funding Sources Found**

**Other Funding Sources** 

Amount

No Other Funding Sources Found **Total Other Funding Sources** 

640



# DRS220246-5-HGAC-GLO#13-151-000-7243

Activitiy Category:	Activity Status:
Construction/reconstruction of streets	Under Way
Project Number:	Project Title:
0003	NON-HOUSING
Projected Start Date:	Projected End Date:
11/16/2012	12/31/2018
Benefit Type: Area Benefit (Census)	Completed Activity Actual End Date:
National Objective:	Responsible Organization:
Low/Mod	Freeport

Overall	Apr 1 thru Jun 30, 2018	To Date
Total Projected Budget from All Sources	N/A	\$260,115.57
Total Budget	\$0.00	\$260,115.57
Total Obligated	\$0.00	\$260,115.57
Total Funds Drawdown	\$7,575.75	\$243,860.10
Program Funds Drawdown	\$7,575.75	\$243,860.10
Program Income Drawdown	\$0.00	\$0.00
Program Income Received	\$0.00	\$0.00
Total Funds Expended	\$0.00	\$236,284.35
Most Impacted and Distressed Expended	\$0.00	\$0.00
Match Contributed	\$0.00	\$0.00

### **Activity Description:**

Contractor shall purchase and install two (2) permanently-affixed generators ranging in size from one hundred to two hundred kilowatts (100 - 200 kW) with transfer switches, SCADA system, pads associated appurtenances, and perform site work associated with construction. Installation of the backup generators and SCADA systems will ensure continuous operation of the storm water pumps and reduce flooding. Construction shall take place 300 feet east of the intersection of Britt Bailey and South Avenue A at the South Avenue A (Kouches) Storm Water Pump Station and the West Brazos (Underpass) storm water pump station, 350 feet east of the intersection of Walnut and West Brazos Boulevard. Improvements shall address a failure to function caused by Hurricane Ike. (Proposed Measure is 2 Public Facilities.) (DREF Eligibility: Category C - Individual Mitigation Measure)

### **Location Description:**

Construction shall take place 300 feet east of the intersection of Britt Bailey and South Avenue A at the South Ave. A (Kouches) Storm Water Pump Station and the West Brazos (Underpass) storm water pump station, 350 feet east of the intersection of Walnut and West Brazos Boulevard.

### **Activity Progress Narrative:**

During the reporting period, the Freeport drainage improvements were underway.



	This Report Period	Cumulative Actual Total / Expected
	Total	Total
Activity funds eligible for DREF	0	0/343442

## **Beneficiaries Performance Measures**

	Beneficiaries - Area Benefit Census Method			
	Low Mod Total Low/Mod			Low/Mod
# of Persons	0	8827	12694	69.54

LMI%:

# **Activity Locations**

No Activity Locations found.

# **Other Funding Sources Budgeted - Detail**

# No Other Match Funding Sources Found

**Other Funding Sources** 

No Other Funding Sources Found Total Other Funding Sources



# DRS220259-5-HGAC-GLO#12-520-000-6747

Activitiy Category:	Activity Status:
Construction/reconstruction of streets	Under Way
Project Number:	Project Title:
0003	NON-HOUSING
Projected Start Date:	Projected End Date:
09/30/2015	12/31/2018
Benefit Type: Area Benefit (Census)	Completed Activity Actual End Date:
National Objective:	Responsible Organization:
Low/Mod	Clute

Overall	Apr 1 thru Jun 30, 2018	To Date
Total Projected Budget from All Sources	N/A	\$509,760.36
Total Budget	\$0.00	\$509,760.36
Total Obligated	\$0.00	\$509,760.36
Total Funds Drawdown	\$14,313.12	\$55,131.36
Program Funds Drawdown	\$14,313.12	\$55,131.36
Program Income Drawdown	\$0.00	\$0.00
Program Income Received	\$0.00	\$0.00
Total Funds Expended	\$22,209.80	\$55,131.36
Clute	\$22,209.80	\$55,131.36
Most Impacted and Distressed Expended	\$0.00	\$0.00
Match Contributed	\$0.00	\$0.00

### **Activity Description:**

Grantee shall install a new culvert structure, chanel improvements for diversion and retention, associated drainage work due to "failure to function", and an initial feasibility study for hydraulic and hydrologic analysis of the target are. Installation of the bnew culvert structure and channel improvements will allow water to drain effectively during flooding. Grantee shall also provide other associated appurtenances and perform site work associated with construction.

### **Location Description:**

Grantee shall install a new culvert structure, chanel improvements for diversion and retention, associated drainage work due to "failure to function", and an initial feasibility study for hydraulic and hydrologic analysis of the target are at 305 Cemetary Road, from West Plantation Drive north to Smith Street.

### **Activity Progress Narrative:**

During the reporting period, the Clute drainage improvements were in engineering design.

### **Accomplishments Performance Measures**

This Report Period

Total

Cumulative Actual Total / Expected Total



#### **Beneficiaries Performance Measures**

	<b>Beneficiaries - Area Benefit Census Method</b>			
	Low	Mod	Total	Low/Mod
# of Persons	0	1210	1925	62.86
LMI%:				

## **Activity Locations**

No Activity Locations found.

# **Other Funding Sources Budgeted - Detail**

## No Other Match Funding Sources Found

#### **Other Funding Sources**

No Other Funding Sources Found Total Other Funding Sources





# DRS220268-14-Job Training Center SETRPC-GLO#13-383-000-7772

Activitiy Category:	Activity Status:
Acquisition, construction, reconstruction of public facilities	Under Way
Project Number:	Project Title:
0003	NON-HOUSING
Projected Start Date:	Projected End Date:
07/17/2013	12/31/2018
Benefit Type: Area Benefit (Census)	Completed Activity Actual End Date:
National Objective:	Responsible Organization:
Low/Mod	Lamar University

Overall	Apr 1 thru Jun 30, 2018	To Date
Total Projected Budget from All Sources	N/A	\$487,224.44
Total Budget	\$0.00	\$487,224.44
Total Obligated	\$0.00	\$487,224.44
Total Funds Drawdown	\$0.00	\$169,091.18
Program Funds Drawdown	\$0.00	\$169,091.18
Program Income Drawdown	\$0.00	\$0.00
Program Income Received	\$0.00	\$0.00
Total Funds Expended	\$73.72	\$169,091.18
Lamar University	\$73.72	\$169,091.18
Most Impacted and Distressed Expended	\$0.00	\$0.00
Match Contributed	\$0.00	\$0.00

### **Activity Description:**

Contractor shall, as part of the CIC, shall construct a Commercialization Center. The Commercialization Center shall provide job training, to develop technology businesses, and entrepreneurial endeavors. Construction shall take place on the Lamar University Campus at the CIC Center located on Rolfe Christopher Drive between Jim Gilligan Way and Oregon Avenue is in Beaumont, Texas. Improvements shall address a failure to function caused by Hurricane Ike.

### **Location Description:**

Construction shall take place on the Lamar University Campus at the CIC Center located on Rolfe Christopher Drive between Jim Gilligan Way and Oregon Avenue in Beaumont, TX.

### **Activity Progress Narrative:**

Salary Allocations

## **Accomplishments Performance Measures**

	This Report Period	Cumulative Actual Total / Expected
	Total	Total
# of public facilities	0	1/1



# **Beneficiaries Performance Measures**

	Beneficiarie	Beneficiaries - Area Benefit Census Method			
	Low	Mod	Total	Low/Mod	
# of Persons	0	5	9	55.56	
LMI%:					

# **Activity Locations**

No Activity Locations found.

# **Other Funding Sources Budgeted - Detail**

# No Other Match Funding Sources Found

#### **Other Funding Sources**

No Other Funding Sources Found Total Other Funding Sources



# DRS220268-14-Training Center SETRPC-GLO#13-383-000-7772

# Activitiy Category: Acquisition, construction, reconstruction of public facilities Project Number: 0003 Projected Start Date: 07/17/2013 Benefit Type: Area Benefit (Census) National Objective:

Low/Mod

Activity Status: Under Way Project Title: NON-HOUSING Projected End Date: 12/31/2018 Completed Activity Actual End Date:

Responsible Organization: Lamar University

Overall	Apr 1 thru Jun 30, 2018	To Date
Total Projected Budget from All Sources	N/A	\$9,245,849.50
Total Budget	\$0.00	\$9,245,849.50
Total Obligated	\$0.00	\$9,245,849.50
Total Funds Drawdown	\$0.00	\$9,119,944.97
Program Funds Drawdown	\$0.00	\$9,119,944.97
Program Income Drawdown	\$0.00	\$0.00
Program Income Received	\$0.00	\$0.00
Total Funds Expended	\$215,884.24	\$9,119,944.97
Lamar University	\$215,884.24	\$9,119,944.97
Most Impacted and Distressed Expended	\$0.00	\$0.00
Match Contributed	\$0.00	\$0.00

## **Activity Description:**

Contractor shall construct a Regional CIC to be located on campus. The new facility will house a Technology Business Incubator with space and infrastructure to help develop and grow new technology-based businesses. The center will include training facilities, a Small Business Development Center, the Institute for Entrepreneurial Studies (IES), and several anchor tenants. Proposed building will include training/classrooms, HVAC system, electrical and plumbing system, restroom facilities, telecommunication infrastructure, and other associated appurtenances. Proposed CIC will focus on job training, developing technology businesses and supporting entrepreneurial endeavors. Construction shall take place on the Lamar University Campus at the CIC Center located on Rolfe Christopher Drive between Jim Gilligan Way and Oregan Avenue in Beaumont, Texas. Improvements shall address a failure to function and direct damage caused by Hurricane Ike.

## **Location Description:**

Construction of a Regional CIC shall be located on the Lamar University Campus at the CIC Center located on Rolfe Christopher Drive between Jim Gilligan Way and Oregan Avenue in Beaumont, Texas.

### **Activity Progress Narrative:**

Salary Allocations





	This Report Period	Cumulative Actual Total / Expected
	Total	Total
# of public facilities	0	0/1

## **Beneficiaries Performance Measures**

	Beneficiaries - Area Benefit Census Method			
	Low	Mod	Total	Low/Mod
# of Persons	0	7498	11947	62.76

LMI%:

# **Activity Locations**

No Activity Locations found.

# **Other Funding Sources Budgeted - Detail**

# No Other Match Funding Sources Found

**Other Funding Sources** 

No Other Funding Sources Found Total Other Funding Sources



# DRS220268-15-SETRPC-GLO#13-383-000-7772

Activitiy Category:	Activity Status:
Public services	Under Way
Project Number:	Project Title:
0003	NON-HOUSING
Projected Start Date:	Projected End Date:
07/17/2013	12/31/2018
Benefit Type: Area Benefit (Census)	Completed Activity Actual End Date:
National Objective:	Responsible Organization:
Low/Mod	Lamar University

Overall Total Projected Budget from All Sources	<b>Apr 1 thru Jun 30, 2018</b> N/A	<b>To Date</b> \$1,315,847.17
Total Budget	\$0.00	\$1,315,847.17
Total Obligated	\$0.00	\$1,315,847.17
Total Funds Drawdown	\$0.00	\$653,449.92
Program Funds Drawdown	\$0.00	\$653,449.92
Program Income Drawdown	\$0.00	\$0.00
Program Income Received	\$0.00	\$0.00
Total Funds Expended	\$73.73	\$653,449.92
Lamar University	\$73.73	\$653,449.92
Most Impacted and Distressed Expended	\$0.00	\$0.00
Match Contributed	\$0.00	\$0.00

## **Activity Description:**

Contractor shall provide outreach and training programs. The program will utilize current needs assessments, develop gap analysis, and then curriculum to fill the skill/employment gaps. Programs will also include job training and other related curriculums to promote business development opportunities. Contractor shall also conduct outreach activities to inform the public of the available programs. Proposed improvement will bridge gaps in current skillsets, increase job training and business development opportunities. Public Services shall take place on the Lamar University Campus at the CIC Center located on Rolfe Christopher Drive between Jim Gilligan Way and Oregan Avenue in Beaumont, Texas. Improvements shall address a failure to function and direct damage caused by Hurricane Ike.

## **Location Description:**

Construction shall take place for Public Facility for the public services shall take place at the CIC Center located on Rolfe Christopher Drive between Jim Gilligan Way and Oregan Avenue in Beaumont, Texas.

# Activity Progress Narrative:

Salary Allocations



# **Accomplishments Performance Measures**

	This Report Period	Cumulative Actual Total / Expected
	Total	Total
# of public facilities	0	0/1

# **Beneficiaries Performance Measures**

	Beneficiaries - Area Benefit Census Method			
	Low	Mod	Total	Low/Mod
# of Persons	0	185	360	51.39

LMI%:

# **Activity Locations**

No Activity Locations found.

# **Other Funding Sources Budgeted - Detail**

# No Other Match Funding Sources Found

**Other Funding Sources** 

No Other Funding Sources Found Total Other Funding Sources



DRS220273-1a-SETRPC-GLO#13-194-000-7333

Activitiy Category:	Activity Status:
Construction/reconstruction of water/sewer lines or systems	Completed
Project Number:	Project Title:
0003	NON-HOUSING
Projected Start Date:	Projected End Date:
11/20/2012	12/31/2018
Benefit Type: Area Benefit (Survey)	Completed Activity Actual End Date:
National Objective:	Responsible Organization:
Low/Mod	Nome

Overall	Apr 1 thru Jun 30, 2018	To Date
Total Projected Budget from All Sources	N/A	\$1,295,615.85
Total Budget	\$0.00	\$1,295,615.85
Total Obligated	\$0.00	\$1,295,615.85
Total Funds Drawdown	\$0.00	\$1,295,615.85
Program Funds Drawdown	\$0.00	\$1,295,615.85
Program Income Drawdown	\$0.00	\$0.00
Program Income Received	\$0.00	\$0.00
Total Funds Expended	\$61.75	\$1,295,615.85
Nome	\$61.75	\$1,295,615.85
Most Impacted and Distressed Expended	\$0.00	\$0.00
Match Contributed	\$0.00	\$0.00

## **Activity Description:**

Contractor shall purchase and install new surface water treatment units including the following: filter and head tank concrete foundation and structure; filter and head tank equipment; reactor clarifier concrete structure and foundation; reactor clarifier equipment; miscellaneous yard piping (influent and effluent); new chemical feed piping; secondary access drive and culvert; make electrical modifications; remove and replace fence; and install other associated appurtenances. Proposed improvements will ensure continuous operation of the water plant and uninterrupted water service. Improvements shall address a failure to function caused by Hurricane Ike.

## **Location Description:**

Construction shall take place at the Water Treatment Plant on FM 365 from the intersection of SH 90 and FM 365 to south to Southern City Limits in Nome, Texas.

## **Activity Progress Narrative:**

## **Accomplishments Performance Measures**

This Report Period Total

Cumulative Actual Total / Expected Total



# Beneficiaries - Area Benefit Survey Method Low Mod Total Low/Mod # of Persons 0 289 555 52.07 Activity Locations No Activity Locations found. Yes Yes Yes Other Funding Sources Budgeted - Detail No Other Match Funding Sources Found Yes Yes Yes Other Funding Sources Found Yes Yes Yes Yes Yes Other Funding Sources Found Yes Yes Yes Yes Yes Other Funding Sources Found Yes Yes Yes Yes Yes Other Funding Sources Found Yes Yes</td

No Other Funding Sources Found Total Other Funding Sources

652



DRS220273-1b-SETRPC-GLO#13-194-000-7333

# Activitiy Category:

Construction/reconstruction of water/sewer lines or systems

**Project Number:** 

0003

## **Projected Start Date:**

11/20/2012

Benefit Type: Area Benefit (Survey)

## National Objective:

Low/Mod

# Activity Status: Completed Project Title: NON-HOUSING Projected End Date: 12/31/2018 Completed Activity Actual End Date:

Responsible Organization: Nome

Overall	Apr 1 thru Jun 30, 2018	To Date
Total Projected Budget from All Sources	N/A	\$306,004.84
Total Budget	\$0.00	\$306,004.84
Total Obligated	\$0.00	\$306,004.84
Total Funds Drawdown	\$0.00	\$306,004.84
Program Funds Drawdown	\$0.00	\$306,004.84
Program Income Drawdown	\$0.00	\$0.00
Program Income Received	\$0.00	\$0.00
Total Funds Expended	\$61.74	\$306,004.84
Nome	\$61.74	\$306,004.84
Most Impacted and Distressed Expended	\$0.00	\$0.00
Match Contributed	\$0.00	\$0.00

# **Activity Description:**

Contractor shall purchase and install new sewer lines, remove and replace manholes, reconnect service taps, and install manual transfer switches at existing lift stations located throughout the city. Proposed improvements will ensure continuous operation of the sewer collection system. Construction shall take place on Sewer Line along Kotz Road from Avenue C to FM 365, Kotz Road Lift station located at the intersection of Kotz Road and FM 365, Florida Street Lift Station located at the intersection of Florida Street and FM 365, North Briarwood Lane Lift Station located at the intersection of North Briarwood Lane Lift Station located at the intersection of Carolina Avenue E, Louisiana Street Lift Station located at the intersection of Carolina Avenue and 3rd Street, and the Old Sour Lake Road WWTP Lift Station located at the intersection of Old Sour Lake Road and 777 3rd Street in Nome, Texas. Improvements shall address a failure to function caused by Hurricane Ike.

# **Location Description:**

Construction shall take place at various locations throughout Nome, Texas: on Sewer Line along Kotz Road from Avenue C to FM 365, Kotz Road Lift station located at the intersection of Kotz Road and FM 365, Florida Street Lift Station located at the intersection of Florida Street and FM 365, North Briarwood Lane Lift Station located at the intersection of North Briarwood Lane and Avenue E, Louisiana Street Lift Station located at the intersection of Louisiana Street and 4th Street, Carolina Avenue Lift Station located at the intersection of Carolina Avenue and 3rd Street, and the Old Sour Lake Road WWTP Lift Station located at the intersection of Old Sour Lake Road and 777 3rd Street in Nome, Texas. DRSurvey completed on 11/08/2010 and 2000 Census



## **Activity Progress Narrative:**

# **Accomplishments Performance Measures**

	This Report Period	<b>Cumulative Actual Total / Expected</b>
	Total	Total
# of public facilities	0	0/6
# of Linear feet of Public	0	2883/2768

## **Beneficiaries Performance Measures**

	Beneficiaries - Area Benefit Survey Method			
	Low	Mod	Total	Low/Mod
# of Persons	0	289	555	52.07
Activity Locations				

# No Activity Locations found.

# **Other Funding Sources Budgeted - Detail**

# No Other Match Funding Sources Found

#### **Other Funding Sources**

No Other Funding Sources Found Total Other Funding Sources



# DRS230004-4-ETCOG-GLO#15-272-000-9097

Activitiy Category:	Activity Status:
Construction/reconstruction of streets	Under Way
Project Number:	Project Title:
0003	NON-HOUSING
Projected Start Date:	Projected End Date:
05/18/2015	12/31/2018
Benefit Type: Area Benefit (Survey)	Completed Activity Actual End Date:
National Objective:	Responsible Organization:
Low/Mod	Alto

Overall	Apr 1 thru Jun 30, 2018	To Date
Total Projected Budget from All Sources	N/A	\$752,685.38
Total Budget	\$0.00	\$752,685.38
Total Obligated	\$0.00	\$752,685.38
Total Funds Drawdown	\$0.00	\$638,691.93
Program Funds Drawdown	\$0.00	\$638,691.93
Program Income Drawdown	\$0.00	\$0.00
Program Income Received	\$0.00	\$0.00
Total Funds Expended	\$83,468.58	\$638,691.93
Alto	\$83,468.58	\$638,691.93
Most Impacted and Distressed Expended	\$0.00	\$0.00
Match Contributed	\$0.00	\$0.00

## **Activity Description:**

Contractor shall relocate existing gas lines, perform rectifier work, owned by the City of Alto, and perform site work associated with construction in support of the larger TxDOT project. The proposed improvement will increase the capacity of the roadway and restore the function of the roadway as a primary evacuation route and increased emergency services. Proposed street improvements will take place at the following location in Wells, Texas: on US HWY 69 from county line of Angelina County to 2.9 miles north in Cherokee County; on West Frank Edge from US HWY 69 to End of Road; and 3 (three) Rectifiers at Rectifier on southeast corner of E. Second Street and Bonita Street; at Rectifier on Homer Avenue between W. Fourth Street and First Street; and Rectifier on Forest Road approximately 1,585 feet west of city limits.

#### **Location Description:**

Construction shall take place at proposed street improvements will take place at the following location in Wells, Texas: on US HWY 69 from county line of Angelina County to 2.9 miles north in Cherokee County; on West Frank Edge from US HWY 69 to End of Road; and 3 (three) Rectifiers at Rectifier on southeast corner of E. Second Street and Bonita Street; at Rectifier on Homer Avenue between W. Fourth Street and First Street; and Rectifier on Forest Road approximately 1,585 feet west of city limits.

## **Activity Progress Narrative:**

During the reporting period, the Alto gas line relocation project was underway.



# **Accomplishments Performance Measures**

	This Report Period	Cumulative Actual Total / Expected
	Total	Total
# of Linear feet of Public	0	0/16867

# **Beneficiaries Performance Measures**

	Beneficiaries - Area Benefit Survey Method			
	Low	Mod	Total	Low/Mod
# of Persons	0	830	1605	51.71

# **Activity Locations**

No Activity Locations found.

# Other Funding Sources Budgeted - Detail

## No Other Match Funding Sources Found

#### **Other Funding Sources**

No Other Funding Sources Found Total Other Funding Sources



DRS230052-9-HGAC-GLO#16-209-000-9676

Activitiy Category:
Acquisition, construction, reconstruction of public facilities
Project Number:
0003
Projected Start Date:
02/08/2016
Benefit Type: Area Benefit (Census)
National Objective:

Low/Mod

Activity Status: Under Way Project Title: NON-HOUSING Projected End Date: 12/31/2018 Completed Activity Actual End Date:

**Responsible Organization:** Galveston County

Overall	Apr 1 thru Jun 30, 2018	To Date
Total Projected Budget from All Sources	N/A	\$1,338,230.68
Total Budget	\$0.00	\$1,338,230.68
Total Obligated	\$0.00	\$1,338,230.68
Total Funds Drawdown	\$0.00	\$58,917.47
Program Funds Drawdown	\$0.00	\$58,917.47
Program Income Drawdown	\$0.00	\$0.00
Program Income Received	\$0.00	\$0.00
Total Funds Expended	\$575.84	\$58,917.47
Galveston County	\$575.84	\$58,917.47
Most Impacted and Distressed Expended	\$0.00	\$0.00
Match Contributed	\$0.00	\$0.00

## **Activity Description:**

Contractor shall construct a park north of State Highway 87 (bay side) at the area around Rollover Pass. The site will include a shade pavilion, which will be available for private rentals The site will also include a bird observation tower, picnic tables, trash receptacles, bike racks, educational signage, and gravel parking lot. The remainder of the site will be re-vegetated habitat with ADA compliant decomposed granite walking paths. Along the walking paths exercise equipment will be placed directly into the ground with instructional signage. Three designated viewing areas will serve as trailheads from the parking lot to the walking paths. A pedestrian crossing signal will allow safe crossing of Highway 87 to the gulf-side amenities. Due to environmental sensitivities, a decorative border will be placed along the bay side of the property to limit access to the bay. Improvements shall address the failure to function due to Hurricane Ike.

## **Location Description:**

Construction of a park north of State Highway 87 (bay side) at the area around Rollover Pass shall take place in Galveston County, Texas.

## **Activity Progress Narrative:**

During the reporting period, the Galveston County Bayside improvements were in engineering design.



# **Accomplishments Performance Measures**

	This Report Period	Cumulative Actual Total / Expected
	Total	Total
# of public facilities	0	0/1

# **Beneficiaries Performance Measures**

	Beneficiaries - Area Benefit Census Method			
	Low Mod Total Low/Mod			
# of Persons	0	101075	281780	35.87

LMI%:

# **Activity Locations**

No Activity Locations found.

# **Other Funding Sources Budgeted - Detail**

# No Other Match Funding Sources Found

**Other Funding Sources** 

No Other Funding Sources Found Total Other Funding Sources





# DRS230160-4-DETCOG-GLO#18-202-000-A779

Activitiy Category:	Activity Status:
Construction/reconstruction of streets	Under Way
Project Number:	Project Title:
0003	NON-HOUSING
Projected Start Date:	Projected End Date:
01/24/2018	12/31/2018
<b>Benefit Type:</b> Area Benefit (Survey)	Completed Activity Actual End Date:
National Objective:	Responsible Organization:
Low/Mod	Sabine County

Overall	Apr 1 thru Jun 30, 2018	To Date
Total Projected Budget from All Sources	N/A	\$389,574.00
Total Budget	\$0.00	\$389,574.00
Total Obligated	\$0.00	\$389,574.00
Total Funds Drawdown	\$10,062.50	\$10,062.50
Program Funds Drawdown	\$10,062.50	\$10,062.50
Program Income Drawdown	\$0.00	\$0.00
Program Income Received	\$0.00	\$0.00
Total Funds Expended	\$0.00	\$0.00
Most Impacted and Distressed Expended	\$0.00	\$0.00
Match Contributed	\$0.00	\$0.00

## **Activity Description:**

Contractor shall replace the existing culvert with a more efficient, and higher capacity, concrete box culvert. This work includes, but is not limited to, the mobilization of traffic control with detour, right-of-way preparation, concrete seal slab, a ten foot by seven foot (10'x7') concrete box culvert, concrete wingwall, cement stabilization backfill, scarify, shape and compact roadway with a six inch (6-in) limestone base, traffic rails, metal beam guard fence, rock rip-rap erosion protection, storm water pollution prevention measures, laboratory testing and associated appurtenances. The proposed improvement will increase the capacity of the water flow from the culvert and restore the function of the roadway as the primary route for residents and emergency services personnel.

## **Location Description:**

Construction shall take place for street improvements will take place at the following location in Hemphill, Texas: Davidson Road@ Wilson Branch 31.409568, -93.824802

## **Activity Progress Narrative:**

During the reporting period, the Sabine County street improvements were in engineering design.

659



# **Accomplishments Performance Measures**

	This Report Period	Cumulative Actual Total / Expected
	Total	Total
# of Linear feet of Public	0	0/300

**Beneficiaries Performance Measures** 

	Beneficiaries - Area Benefit Survey Method			
	Low	Mod	Total	Low/Mod
# of Persons	632	0	1567	40.33

# **Activity Locations**

No Activity Locations found.

# **Other Funding Sources Budgeted - Detail**

# No Other Match Funding Sources Found

#### **Other Funding Sources**

No Other Funding Sources Found Total Other Funding Sources



DRS234011-10-BVCOG-GLO#17-231-000-A165

## Activitiy Category:

Acquisition, construction, reconstruction of public facilities

Project Number:

0003

**Projected Start Date:** 

10/08/2016

Benefit Type: Area Benefit (Census)

## National Objective:

Urgent Need

# Activity Status: Under Way Project Title: NON-HOUSING Projected End Date: 08/31/2018 Completed Activity Actual End Date:

## **Responsible Organization:** Brazos Valley Council of Governments

Overall	Apr 1 thru Jun 30, 2018	To Date
Total Projected Budget from All Sources	N/A	\$97,887.09
Total Budget	\$0.00	\$97,887.09
Total Obligated	\$0.00	\$97,887.09
Total Funds Drawdown	\$1,990.38	\$7,988.11
Program Funds Drawdown	\$1,990.38	\$7,988.11
Program Income Drawdown	\$0.00	\$0.00
Program Income Received	\$0.00	\$0.00
Total Funds Expended	\$4,980.06	\$7,988.11
Brazos Valley Council of Governments	\$4,980.06	\$7,988.11
Most Impacted and Distressed Expended	\$0.00	\$0.00
Match Contributed	\$0.00	\$0.00

## **Activity Description:**

Contractor shall purchase and install one (1) permanently-affixed generator ranging in size from seventy-five kilowatts to three hundred kilowatts (75 kW - 300 kW) with transfer switch, pad, associated appurtenances, and perform site work associated with construction. Proposed installation of the backup generator will ensure continuous operation of the fire protection facility. Construction shall take place at the Madisonville Volunteer Fire Department located at 1617 East Main Street, Madisonville, Texas 77864. A generator will be installed to provide resiliency for electrical power that failed to function as a result of Hurricane Ike.

## **Location Description:**

Construction shall take place at the Madisonville Volunteer Fire Department located at 1617 East Main Street, Madisonville, Texas 77864. (GPS Location - Latitude: 30.95761; GPS Location - Longitude: -95.8962320)

## **Activity Progress Narrative:**

Salary Allocations

# **Accomplishments Performance Measures**



Cumulative Actual Total / Expected Total



	Beneficiari	<b>Beneficiaries - Area Benefit Census Method</b>		
	Low	Mod	Total	Low/Mod
# of Persons	0	2820	6200	45.48
LMI%:				

# **Activity Locations**

No Activity Locations found.

# **Other Funding Sources Budgeted - Detail**

# No Other Match Funding Sources Found

#### **Other Funding Sources**

No Other Funding Sources Found Total Other Funding Sources



# DRS234011-14-BVCOG-GLO#17-231-000-A165

## Activitiy Category:

Acquisition, construction, reconstruction of public facilities

Project Number:

0003

Projected Start Date:

10/08/2016

Benefit Type: Area Benefit (Census)

## National Objective:

Urgent Need

# Activity Status: Under Way Project Title: NON-HOUSING Projected End Date: 08/31/2018 Completed Activity Actual End Date:

## **Responsible Organization:** Brazos Valley Council of Governments

Overall	Apr 1 thru Jun 30, 2018	To Date
Total Projected Budget from All Sources	N/A	\$1,214,529.10
Total Budget	\$0.00	\$1,214,529.10
Total Obligated	\$0.00	\$1,214,529.10
Total Funds Drawdown	\$45,417.00	\$159,822.68
Program Funds Drawdown	\$45,417.00	\$159,822.68
Program Income Drawdown	\$0.00	\$0.00
Program Income Received	\$0.00	\$0.00
Total Funds Expended	\$45,421.11	\$159,822.68
Brazos Valley Council of Governments	\$45,421.11	\$159,822.68
Most Impacted and Distressed Expended	\$0.00	\$0.00
Match Contributed	\$0.00	\$0.00

## **Activity Description:**

Contractor shall place 800/VHF cross band or back-to-back repeater systems capable of receiving and transmitting on any combination of frequency bands at ten sites across Burleson, Grimes, Leon, and Robertson Counties as listed with new one hundred ninety (190) foot guyed towers with seven to ten kilowatts (7 kW - 10 kW) permanently affixed generators that failed to function as a result of Hurricane Ike at the tower locations as follows: Grimes County Tower located in Iola, at the intersection of Hwy 39 and Hwy 118; Leon County Tower in Normangee City Park, 410 feet SW of CR 3 and in Oakwood, Hwy 542 near Hwy 831; and Robertson County Tower in Franklin, 704 Cedar Street. Installation of the repeater systems shall take place at the following locations: Burleson County Existing tower 10 miles NNE of Caldwell, East side of CR 360, 4380' north of CR 908 and the Existing tower in Caldwell near intersection of CR 409 and TX 36; Grimes County on the new tower in Iola at the intersection of Hwy 39 and Hwy 118, Existing tower at CR 306 near Navasota, 800' east of Yarboro Cemetary, and Existing tower in Oakwood at the intersection of Hwy 542 and Hwy 831; Robertson County at Existing tower in Thornton at 19574 Sterling Robertson Dam Road, On the new tower in Franklin at 704 Cedar Street, and the Existing tower in Hearne at 9061 FM 391.

# **Location Description:**

Construction shall take place at the following tower locations: Grimes County Tower located in Iola, at the intersection of Hwy 39 and Hwy 118; Leon County Tower in Normangee City Park, 410 feet SW of CR 3 and in Oakwood, Hwy 542 near Hwy 831; and Robertson County Tower in Franklin, 704 Cedar Street. Installation of the repeater systems shall take place at the following locations: Burleson County Existing tower 10 miles NNE of Caldwell, East side of CR 360, 4380' north of CR 908 and the Existing tower in Caldwell near intersection of CR 409



and TX 36; Grimes County on the new tower in Iola at the intersection of Hwy 39 and Hwy 118, Existing tower at CR 306 near Navasota, 800' east of Yarboro Cemetary, and Existing tower in Anderson at 415 Hill Street; Leon County on the new tower in Normangee City Park, 410' SW of CR 3 and On the new tower in Oakwood at the intersection of Hwy 542 and Hwy 831; Robertson County at Existing tower in Thornton at 19574 Sterling Robertson Dam Road, On the new tower in Franklin at 704 Cedar Street, and the Existing tower in Hearne at 9061 FM 391, Hearne, Texas 77845 (GPS Location - Latitude: 30.8843630; GPS Location - Longitude: -96.5402660).

## **Activity Progress Narrative:**

Salary Allocations

## **Accomplishments Performance Measures**

	This Report Period	Cumulative Actual Total / Expected
	Total	Total
# of public facilities	0	0/14

## **Beneficiaries Performance Measures**

	Beneficiaries - Area Benefit Census Method			
	Low	Mod	Total	Low/Mod
# of Persons	0	29635	72245	41.02

L B/10/ -	
LMI%:	

# **Activity Locations**

No Activity Locations found.

# **Other Funding Sources Budgeted - Detail**

## No Other Match Funding Sources Found

#### **Other Funding Sources**

No Other Funding Sources Found Total Other Funding Sources





DRS234011-1a-BVCOG-GLO#17-231-000-A165

## Activitiy Category:

Construction/reconstruction of water/sewer lines or systems

**Project Number:** 

0003

Projected Start Date:

10/08/2016

Benefit Type: Area Benefit (Census)

#### National Objective:

Urgent Need

# Activity Status: Under Way Project Title: NON-HOUSING Projected End Date: 08/31/2018 Completed Activity Actual End Date:

# **Responsible Organization:** Brazos Valley Council of Governments

Overall	Apr 1 thru Jun 30, 2018	To Date
Total Projected Budget from All Sources	N/A	\$98,006.58
Total Budget	\$0.00	\$98,006.58
Total Obligated	\$0.00	\$98,006.58
Total Funds Drawdown	\$5,992.81	\$11,997.84
Program Funds Drawdown	\$5,992.81	\$11,997.84
Program Income Drawdown	\$0.00	\$0.00
Program Income Received	\$0.00	\$0.00
Total Funds Expended	\$8,986.13	\$11,997.84
Brazos Valley Council of Governments	\$8,986.13	\$11,997.84
Most Impacted and Distressed Expended	\$0.00	\$0.00
Match Contributed	\$0.00	\$0.00

## **Activity Description:**

Contractor shall purchase and install one (1) permanently-affixed generator ranging in size from seventyOfive kilowatts to three hundred kilowatts (75 kW - 300 kW) with transfer switch, pad, associated appurtenances, and perform site work associated with construction. Proposed installation of the backup generator will ensure continuous operation of the Water Plan #1. Construction shall take place at the Water Plant #1 located at 703 East St. Mary's Street, Centerville, Texas 75833 (Latitude: 31.258667; Longitude: -95.970697). A generator will be installed to provide resiliency for electrical power that failed to function as a result of Hurricane Ike.

## **Location Description:**

Construction shall take place at the Water Plant #1 located at 703 East St. Mary's Street, Centerville, Texas 75833 (Latitude: 31.258667; Longitude: -95.970697).

#### **Activity Progress Narrative:**

Salary Allocations

## **Accomplishments Performance Measures**



Cumulative Actual Total / Expected Total



	Beneficiaries - Area Benefit Census Method			
	Low	Mod	Total	Low/Mod
# of Persons	0	285	925	30.81
LMI%:				

# **Activity Locations**

No Activity Locations found.

# **Other Funding Sources Budgeted - Detail**

# No Other Match Funding Sources Found

#### **Other Funding Sources**

No Other Funding Sources Found Total Other Funding Sources



# DRS234011-1b-BVCOG-GLO#17-231-000-A165

Activitiy Category:	Activity Status:
Construction/reconstruction of water lift stations	Under Way
Project Number:	Project Title:
0003	NON-HOUSING
Projected Start Date:	Projected End Date:
10/08/2016	08/31/2018
Benefit Type: Area Benefit (Census)	Completed Activity Actual End Date:
National Objective:	Responsible Organization:
Urgent Need	Brazos Valley Council of Governments

Apr 1 thru Jun 30, 2018 **Overall To Date** \$97,806.57 **Total Projected Budget from All Sources** N/A **Total Budget** \$0.00 \$97,806.57 **Total Obligated** \$0.00 \$97,806.57 **Total Funds Drawdown** \$5,988.75 \$12,378.87 **Program Funds Drawdown** \$5,988.75 \$12,378.87 **Program Income Drawdown** \$0.00 \$0.00 **Program Income Received** \$0.00 \$0.00 **Total Funds Expended** \$8,975.97 \$12,378.87 **Brazos Valley Council of Governments** \$8.975.97 \$12.378.87 \$0.00 \$0.00 Most Impacted and Distressed Expended Match Contributed \$0.00 \$0.00

## **Activity Description:**

Contractor shall purchase and install one (1) permanently-affixed generator ranging in size from seventy-five kilowatts to three hundred kilowatts (75 kW - 300 kW) with transfer switch, pad, associated appurtenances, and perform site work associated with construction. Proposed installation of the backup generator will ensure continuous operation of Burleson County Wastewater Lift Station #10. Construction shall take place at the Berleson Wastewater Station #10 located at 1759 FM 975, Caldwell, Texas.A generator will be installed to provide resiliency for electrical power that failed to function as a result of Hurricane Ike.

## **Location Description:**

Construction shall take place at the Berleson Wastewater Station #10 located at 1759 FM 975, Caldwell, Texas. (GPS Location - Latitude: 30.513737; GPS Location - Longitude: -96.6965820)

## **Activity Progress Narrative:**

Salary Allocations

# **Accomplishments Performance Measures**

This Report Period Total

Cumulative Actual Total / Expected Total



	Beneficiarie	Beneficiaries - Area Benefit Census Method		
	Low	Mod	Total	Low/Mod
# of Persons	0	1539	3624	42.47
LMI%:				

# **Activity Locations**

No Activity Locations found.

# **Other Funding Sources Budgeted - Detail**

# No Other Match Funding Sources Found

#### **Other Funding Sources**

No Other Funding Sources Found Total Other Funding Sources



# DRS234011-6-Brazos BVCOG-GLO#17-231-000-A165

Activitiy Category:
Acquisition, construction, reconstruction of public facilities
Project Number:
0003
Projected Start Date:
10/08/2016
Benefit Type: Area Benefit (Census)
National Objective:

Urgent Need

Activity Status: Under Way Project Title: NON-HOUSING Projected End Date: 08/31/2018 Completed Activity Actual End Date:

## **Responsible Organization:** Brazos Valley Council of Governments

Overall	Apr 1 thru Jun 30, 2018	To Date
Total Projected Budget from All Sources	N/A	\$95,026.57
Total Budget	\$0.00	\$95,026.57
Total Obligated	\$0.00	\$95,026.57
Total Funds Drawdown	\$0.00	\$26.57
Program Funds Drawdown	\$0.00	\$26.57
Program Income Drawdown	\$0.00	\$0.00
Program Income Received	\$0.00	\$0.00
Total Funds Expended	\$4.10	\$26.57
Brazos Valley Council of Governments	\$4.10	\$26.57
Most Impacted and Distressed Expended	\$0.00	\$0.00
Match Contributed	\$0.00	\$0.00

## **Activity Description:**

Contractor shall purchase and install one (1) permanently-affixed generator ranging in size from seventy-five kilowatts to seven hundred kilowatts (75 kW - 700 kW) with transfer switch, pad, associated appurtenances, and perform site work associated with construction. Proposed installation of the backup generator will ensure continuous operation of the Brazos Center Shelter. Construction shall take place at the Brazos Center Shelter located at 3232 Briarcrest Drive, Bryan, Texas. A generator will be installed to provide resiliency for electrical power that failed to function as a result of Hurricane Ike.

# **Location Description:**

Construction shall take place at the Brazos Center Shelter located at 3232 Briarcrest Drive, Bryan, Texas 77802. (GPS Location - Latitude: 30.666561; GPS Location - Longitude: -96.320614)

## **Activity Progress Narrative:**

Salary Allocations



# **Accomplishments Performance Measures**

	This Report Period	Cumulative Actual Total / Expected
	Total	Total
# of public facilities	0	0/1

# **Beneficiaries Performance Measures**

	Beneficiaries - Area Benefit Census Method			
	Low Mod Total Low/Mod			Low/Mod
# of Persons	0	82865	171960	48.19

LMI%:

# **Activity Locations**

No Activity Locations found.

# **Other Funding Sources Budgeted - Detail**

# No Other Match Funding Sources Found

**Other Funding Sources** 

No Other Funding Sources Found Total Other Funding Sources



# DRS234011-6-Franklin BVCOG-GLO#17-231-000-A165

# Activitiy Category: Acquisition, construction, reconstruction of public facilities Project Number: 0003 Projected Start Date: 10/08/2016

Benefit Type: Area Benefit (Census)

# National Objective:

Urgent Need

# Activity Status: Under Way Project Title: NON-HOUSING Projected End Date: 08/31/2018 Completed Activity Actual End Date:

# **Responsible Organization:** Brazos Valley Council of Governments

Overall	Apr 1 thru Jun 30, 2018	To Date
Total Projected Budget from All Sources	N/A	\$105,026.60
Total Budget	\$0.00	\$105,026.60
Total Obligated	\$0.00	\$105,026.60
Total Funds Drawdown	\$6,135.59	\$12,568.97
Program Funds Drawdown	\$6,135.59	\$12,568.97
Program Income Drawdown	\$0.00	\$0.00
Program Income Received	\$0.00	\$0.00
Total Funds Expended	\$9,343.09	\$12,568.97
Brazos Valley Council of Governments	\$9,343.09	\$12,568.97
Most Impacted and Distressed Expended	\$0.00	\$0.00
Match Contributed	\$0.00	\$0.00

# Activity Description:

Contractor shall purchase and install one (1) permanently-affixed generator ranging in size from seventy-five kilowatts to four hundred fifty kilowatts (75 kW - 450 kW) with transfer switch, pad, associated appurtenances, and perform site work associated with construction. Proposed installation of the backup generator will ensure continuous operation of the Community Center Shelter. Construction shall take place at the Pridgeon Community Center Shelter located at 351 Cooks Lane, Franklin, Texas. A generator will be installed to provide resiliency for electrical power that failed to function as a result of Hurricane Ike.

# **Location Description:**

Construction shall take place at the Pridgeon Community Center Shelter located at 351 Cooks Lane, Franklin, Texas 77856. (GPS Location - Latitude: 31.019597; GPS Location - Longitude: -96.502016)

# Activity Progress Narrative:

Salary Allocations



# **Accomplishments Performance Measures**

	This Report Period	Cumulative Actual Total / Expected
	Total	Total
# of public facilities	0	0/1

# **Beneficiaries Performance Measures**

	Beneficiaries - Area Benefit Census Method			
	Low	Mod	Total	Low/Mod
# of Persons	0	7260	16285	44.58

LMI%:

# **Activity Locations**

No Activity Locations found.

# **Other Funding Sources Budgeted - Detail**

# No Other Match Funding Sources Found

**Other Funding Sources** 

No Other Funding Sources Found Total Other Funding Sources



GLO

Activitiy Category:	Activity Status:
Planning	Planned
Project Number:	Project Title:
0003	NON-HOUSING
Projected Start Date:	Projected End Date:
02/28/2017	12/31/2018
Benefit Type: Area Benefit (Census)	Completed Activity Actual End Date:
National Objective:	Responsible Organization:
N/A	Texas General Land Office

Overall	Apr 1 thru Jun 30, 2018	To Date
Total Projected Budget from All Sources	N/A	\$12,426,756.94
Total Budget	\$723,499.53	\$12,426,756.94
Total Obligated	\$0.00	\$0.00
Total Funds Drawdown	\$0.00	\$0.00
Program Funds Drawdown	\$0.00	\$0.00
Program Income Drawdown	\$0.00	\$0.00
Program Income Received	\$0.00	\$0.00
Total Funds Expended	\$0.00	\$0.00
Most Impacted and Distressed Expended	\$0.00	\$0.00
Match Contributed	\$0.00	\$0.00

## **Activity Description:**

This budget consists of what is yet to be contracted.

## **Location Description:**

## **Activity Progress Narrative:**

# **Accomplishments Performance Measures**

	This Report Period	<b>Cumulative Actual Total / Expected</b>
	Total	Total
# of Plans or Planning Products	0	0/1



	Beneficiaries - A	rea Benefit Cer	nsus Methoo	ł
	Low	Mod	Total	Low/Mod
# of Persons	0	1	1	100.00

LMI%:

## **Activity Locations**

No Activity Locations found.

# **Other Funding Sources Budgeted - Detail**

## No Other Match Funding Sources Found

Other Funding Sources No Other Funding Sources Found Total Other Funding Sources Amount

# Project # / Title: 0004 / HOUSING

Grantee Activity Number:	72090003-LMI-Rehab-
Activity Title:	HGAC-GLO#10-5271-000-5277
Activitiy Category:	Activity Status:
Rehabilitation/reconstruction of residential stru	ictures Under Way
Project Number:	Project Title:
0004	HOUSING
Projected Start Date:	Projected End Date:
09/01/2009	12/31/2018
Benefit Type: Direct Benefit (Households)	Completed Activity Actual End Date:
National Objective:	Responsible Organization:

Low/Mod

Program Income Account: Getunder1000limit\_7.10.2012

#### **Overall**

**Total Projected Budget from All Sources** 

**Apr 1 thru Jun 30, 2018** N/A

Harris County

**To Date** \$39,621,583.06



Total Budget	\$0.00	\$39,621,583.06
Total Obligated	\$0.00	\$39,621,583.06
Total Funds Drawdown	\$580,216.17	\$39,621,583.06
Program Funds Drawdown	\$580,216.17	\$39,621,583.06
Program Income Drawdown	\$0.00	\$0.00
Program Income Received	\$0.00	\$0.00
Total Funds Expended	\$814,250.78	\$39,621,583.06
Harris County	\$814,250.78	\$39,621,583.06
Most Impacted and Distressed Expended	\$0.00	\$0.00
Match Contributed	\$0.00	\$0.00

## **Activity Description:**

Grantee shall purchase and install provide home rehabilitation, repair and new construction assistance to homeowners of low to moderate income within the county whose primary residence was impacted by Hurricane Ike.

Rehab/Repairs: Rehabilitation and repair assistance will not exceed \$95,000 per unit, with up to an additional \$40,000 for elevation assistance if required. Rehabilitation includes repairs or renovations of a limited specified area or portion of a housing structure. All rehabilitated property will comply with local building codes and standards, local health and safety codes, and Housing Quality Standards (HQS).

Reconstruction/New Construction: Reconstruction and new construction assistance will not exceed \$135,000 per unit, with up to an additional \$40,000 for elevation assistance if required. All reconstructed and newly constructed housing units comply with the universal design features in new construction, established by \$2306.514, Texas Government Code, energy standards as verified by a RESCHECK certification, and the International Residential Codes, as required by Subchapter G, Chapter 214, Local Government Code. All replacement housing including manufactured housing units or modular homes must comply with Housing and Urban Development (HUD) construction standards, and state, local or regional building codes as applicable.

The proposed number of households to receive benefit is 255, of which 100% are of low to moderate income.

## **Location Description:**

Construction shall take place in the area of Countywide - Harris County, Texas

## **Activity Progress Narrative:**

Final closeout activities underway

# **Accomplishments Performance Measures**

	This Report Period	<b>Cumulative Actual Total / Expected</b>
	Total	Total
# of Housing Units	0	314/275
# of Singlefamily Units	0	314/275

## **Beneficiaries Performance Measures**

	Th	is Report Period		Cumulative	Actual Total / E	Expected	
	Low	Mod	Total	Low	Mod	Total	Low/Mod
# of Households	0	0	0	220/0	94/275	314/275	100.00
# Owner Households	0	0	0	220/0	94/275	314/275	100.00



# **Activity Locations**

No Activity Locations found.

# Other Funding Sources Budgeted - Detail No Other Match Funding Sources Found

#### **Other Funding Sources**

No Other Funding Sources Found Total Other Funding Sources



Activitiy Category:	Activity Status:
Rehabilitation/reconstruction of residential structures	Under Way
Project Number:	Project Title:
0004	HOUSING
Projected Start Date:	Projected End Date:
09/01/2009	12/31/2018
<b>Benefit Type:</b> Direct Benefit (Households)	Completed Activity Actual End Date:
National Objective:	Responsible Organization:
Urgent Need	Harris County

Program Income Account: GetUnder1000Limit\_7.17.2012

Apr 1 thru Jun 30, 2018 **Overall To Date Total Projected Budget from All Sources** N/A \$12,157,536.92 **Total Budget** \$0.00 \$12,157,536.92 **Total Obligated** \$0.00 \$12,157,536.92 **Total Funds Drawdown** \$151,077.28 \$12,157,536.92 **Program Funds Drawdown** \$151,077.28 \$12,157,536.92 **Program Income Drawdown** \$0.00 \$0.00 **Program Income Received** \$0.00 \$0.00 **Total Funds Expended** \$12,157,536.92 (\$53,432.43) Harris County (\$53,432.43) \$12,157,536.92 Most Impacted and Distressed Expended \$0.00 \$0.00 Match Contributed \$0.00 \$0.00

## **Activity Description:**

Grantee shall provide home rehabilitation, repair and new construction assistance to homeowners of low to moderate income within the county whose primary residence was impacted by Hurricane Ike.

Rehab/Repairs: Rehabilitation and repair assistance will not exceed \$95,000 per unit, with up to an additional \$40,000 for elevation assistance if required. Rehabilitation includes repairs or renovations of a limited specified area or portion of a housing structure. All rehabilitated property will comply with local building codes and standards, local health and safety codes, and Housing Quality Standards (HQS).

Reconstruction/New Construction: Reconstruction and new construction assistance will not exceed \$135,000 per unit, with up to an additional \$40,000 for elevation assistance if required. All reconstructed and newly constructed housing units comply with the universal design features in new construction, established by §2306.514, Texas Government Code, energy standards as verified by a RESCHECK certification, and the International Residential Codes, as required by Subchapter G, Chapter 214, Local Government Code. All replacement housing including manufactured housing units or modular homes must comply with Housing and Urban Development (HUD) construction standards, and state, local or regional building codes as applicable. The proposed number of households to receive benefit is 245 under the urgent need national objective.

# **Location Description:**

Construction shall take place Countywide - Harris County, Texas

# **Activity Progress Narrative:**



Final closeout activities underway

# **Accomplishments Performance Measures**

	This Report Period	<b>Cumulative Actual Total / Expected</b>
	Total	Total
# of Housing Units	0	199/245
# of Singlefamily Units	0	199/245

## **Beneficiaries Performance Measures**

		This Report Period		Cumula	Cumulative Actual Total / Expected			
	Low	Mod	Total	Low	Mod	Total	Low/Mod	
# of Households	0	0	0	0/0	4/0	199/245	2.01	
# Owner Households	0	0	0	0/0	4/0	199/245	2.01	

# **Activity Locations**

No Activity Locations found.

# **Other Funding Sources Budgeted - Detail**

# No Other Match Funding Sources Found

#### **Other Funding Sources**

No Other Funding Sources Found Total Other Funding Sources



Grantee Activity Number:	7212-HOP-
Activity Title:	Various
Activitiy Category:	Activity Status:
Public services	Under Way
Project Number:	Project Title:
0004	HOUSING
Projected Start Date:	Projected End Date:
07/01/2012	12/31/2018
<b>Benefit Type:</b> Direct Benefit (Persons)	Completed Activity Actual End Date:
National Objective:	Responsible Organization:
Low/Mod	Texas General Land Office

Overall	Apr 1 thru Jun 30, 2018	To Date
Total Projected Budget from All Sources	N/A	\$18,000,000.00
Total Budget	\$0.00	\$18,000,000.00
Total Obligated	\$0.00	\$18,000,000.00
Total Funds Drawdown	\$0.00	\$16,401,488.60
Program Funds Drawdown	\$0.00	\$16,401,488.60
Program Income Drawdown	\$0.00	\$0.00
Program Income Received	\$0.00	\$0.00
Total Funds Expended	\$40,426.21	\$16,401,488.60
Texas General Land Office	\$40,426.21	\$16,401,488.60
Most Impacted and Distressed Expended	\$0.00	\$0.00
Match Contributed	\$0.00	\$0.00

## **Activity Description:**

GLO will provide Homeowner Opportunity Program services for eligible homeowners as defined in the Housing program guidelines. Services will include counseling, relocation, and other homeowner-related services. Proposed beneficiary data will be modified as HOP-eligible homeowners are identified.

# **Location Description:**

HOP-eligible areas as defined by program guidelines.

# Activity Progress Narrative:

Salary Allocations

# **Accomplishments Performance Measures**

# **No Accomplishments Performance Measures**



	Т	This Report Period		Cumulativ	Cumulative Actual Total / Expected			
	Low	Mod	Total	Low	Mod	-	Fotal Lo	ow/Mod%
# of Cases closed	C	0	0	0/0	0 0/1		0/1	0
	Thi	s Report Period		Cumulative	Actual Total / Exp	pected		
	Low	Mod	Total	Low	Mod	Total	Low/Mod	
# of Persons	0	0	0	0/0	0/1	0/1	0	

# **Activity Locations**

No Activity Locations found.

# **Other Funding Sources Budgeted - Detail**

# No Other Match Funding Sources Found

#### **Other Funding Sources**

No Other Funding Sources Found Total Other Funding Sources



72120001-LMI-Rehab-

HGAC

# Grantee Activity Number: Activity Title:

Activitiy Category:
Rehabilitation/reconstruction of residential structures
Project Number:
0004
Projected Start Date:
01/02/2013
Benefit Type: Direct Benefit (Households)
National Objective:

Low/Mod

# Activity Status: Under Way Project Title: HOUSING Projected End Date: 12/31/2018 Completed Activity Actual End Date:

**Responsible Organization:** Houston

Overall	Apr 1 thru Jun 30, 2018	To Date
Total Projected Budget from All Sources	N/A	\$61,003,387.42
Total Budget	\$0.00	\$61,003,387.42
Total Obligated	\$0.00	\$61,003,387.42
Total Funds Drawdown	\$253,433.82	\$56,270,271.07
Program Funds Drawdown	\$253,433.82	\$56,234,804.85
Program Income Drawdown	\$0.00	\$35,466.22
Program Income Received	\$0.00	\$0.00
Total Funds Expended	\$506,667.80	\$56,270,271.07
Houston	\$506,667.80	\$56,270,271.07
Most Impacted and Distressed Expended	\$0.00	\$0.00
Match Contributed	\$0.00	\$0.00

## **Activity Description:**

Subrecipient - City of Houston will provide homeowner repair, reconstruction/rehabilitation assistance activities for two hundred seventy-five (275) households with all of the households served low to moderate income families, as defined by HUD. All replacement housing including manufactured housing units or modular homes must comply with HUD construction standards and state and local or regional building codes, as applicable.

## **Location Description:**

Construction shall take place in the City of Houston

## **Activity Progress Narrative:**

Salary Allocations

# **Accomplishments Performance Measures**

	This Report Period	<b>Cumulative Actual Total / Expected</b>
	Total	Total
# of Properties	0	0/0
#Energy Star Replacement	0	0/0



#Additional Attic/Roof Insulation	0	0/0
#High efficiency heating plants	0	0/0
#Efficient AC added/replaced	0	0/0
#Replaced thermostats	0	0/0
#Replaced hot water heaters	0	0/0
#Light Fixtures (indoors) replaced	0	0/0
#Light fixtures (outdoors)	0	0/0
#Refrigerators replaced	0	0/0
#Clothes washers replaced	0	0/0
#Dishwashers replaced	0	0/0
#Units with solar panels	0	0/0
#Low flow toilets	0	0/0
#Low flow showerheads	0	0/0
#Units with bus/rail access	0	0/0
#Units exceeding Energy Star	0	0/0
#Sites re-used	0	0/0
#Units deconstructed	0	0/0
#Units ? other green	0	0/0
Activity funds eligible for DREF	0	0/0
# ELI Households (0-30% AMI)	0	0/0

	This Report Period	Cumulative Actual Total / Expected
	Total	Total
# of Housing Units	0	280/275
# of Singlefamily Units	0	280/275

		This Report Period		Cumula	Cumulative Actual Total / Expected		
	Low	Mod	Total	Low	Mod	Total	Low/Mod
# of Households	0	0	0	236/231	44/44	280/275	100.00
# Owner Households	0	0	0	236/231	44/44	280/275	100.00

# **Activity Locations**

No Activity Locations found.

# **Other Funding Sources Budgeted - Detail**

# No Other Match Funding Sources Found

#### **Other Funding Sources**

No Other Funding Sources Found Total Other Funding Sources Amount

682



72120004-LMI-Rehab-

# Grantee Activity Number: Activity Title:

SETRPC

# Activitiy Category:

Rehabilitation/reconstruction of residential structures

**Project Number:** 

0004

Projected Start Date:

12/01/2012

Benefit Type: Direct Benefit (Households)

# National Objective:

Low/Mod

# Activity Status: Under Way Project Title: HOUSING Projected End Date: 12/31/2018

Completed Activity Actual End Date:

# Responsible Organization:

Southeast Texas Regional Planning Commission

Overall	Apr 1 thru Jun 30, 2018	To Date
Total Projected Budget from All Sources	N/A	\$136,809,222.02
Total Budget	\$0.00	\$136,809,222.02
Total Obligated	\$0.00	\$136,809,222.02
Total Funds Drawdown	\$971,956.99	\$132,370,422.92
Program Funds Drawdown	\$971,956.99	\$132,281,687.78
Program Income Drawdown	\$0.00	\$88,735.14
Program Income Received	\$0.00	\$0.00
Total Funds Expended	\$1,528,744.90	\$132,370,422.92
Southeast Texas Regional Planning Commission	\$1,528,744.90	\$132,370,422.92
Most Impacted and Distressed Expended	\$0.00	\$0.00
Match Contributed	\$0.00	\$0.00

# **Activity Description:**

The Subrecipient will provide homeowner reconstruction/ehabilitation assistance activities for seven hundred eighty three (783) households, including Homeowner Opportunity Program (HOP) assistance as applicable, with all of the households served through this program must be Low and Moderate Income families in SETRPC area. The Subrecipient must ensure that, upon completion, the rehabilitated portion of each property complies with local building codes, and that the entire structure complies with local health and safety codes and standards, and all applicable federal, state, and local housing quality standards (HQS).

# **Location Description:**

Construction shall take place in the area of South East Texas Regional Planning Commission

# **Activity Progress Narrative:**

Salary Allocations

# **Accomplishments Performance Measures**

This Report Period Total Cumulative Actual Total / Expected Total



# of Properties	0	0/0
#Energy Star Replacement	0	0/0
#Additional Attic/Roof Insulation	0	0/0
#High efficiency heating plants	0	0/0
#Efficient AC added/replaced	0	0/0
#Replaced thermostats	0	0/0
#Replaced hot water heaters	0	0/0
#Light Fixtures (indoors) replaced	0	0/0
#Light fixtures (outdoors)	0	0/0
#Refrigerators replaced	0	0/0
#Clothes washers replaced	0	0/0
#Dishwashers replaced	0	0/0
#Units with solar panels	0	0/0
#Low flow toilets	0	0/0
#Low flow showerheads	0	0/0
#Units with bus/rail access	0	0/0
#Units exceeding Energy Star	0	0/0
#Sites re-used	0	0/0
#Units deconstructed	0	0/0
#Units ? other green	0	0/0
Activity funds eligible for DREF	0	0/0
# ELI Households (0-30% AMI)	0	0/0

	This Report Period	Cumulative Actual Total / Expected		
	Total	Total		
# of Housing Units	0	845/783		
# of Singlefamily Units	0	845/783		

		This Report Period			Cumulative Actual Total / Expected		
	Low	Mod	Total	Low	Mod	Total	Low/Mod
# of Households	0	0	0	724/687	121/96	845/783	100.00
# Owner Households	0	0	0	724/687	121/96	845/783	100.00

# **Activity Locations**

No Activity Locations found.

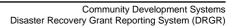
# **Other Funding Sources Budgeted - Detail**

## No Other Match Funding Sources Found

#### **Other Funding Sources**

No Other Funding Sources Found Total Other Funding Sources







72120004-SB-Demo-SETRPC

#### **Activitiy Category:**

Clearance and Demolition Project Number:

0004

# Projected Start Date:

12/01/2012

Benefit Type: Direct Benefit (Households)

#### National Objective: Slums and Blight

Activity Status: Under Way Project Title: HOUSING Projected End Date: 12/31/2018 Completed Activity Actual End Date:

#### **Responsible Organization:** Southeast Texas Regional Planning Commission

Overall	Apr 1 thru Jun 30, 2018	To Date
Total Projected Budget from All Sources	N/A	\$5,207,124.96
Total Budget	\$0.00	\$5,207,124.96
Total Obligated	\$0.00	\$5,207,124.96
Total Funds Drawdown	\$0.00	\$5,160,954.50
Program Funds Drawdown	\$0.00	\$5,160,954.50
Program Income Drawdown	\$0.00	\$0.00
Program Income Received	\$0.00	\$0.00
Total Funds Expended	\$2,230.13	\$5,160,954.50
Southeast Texas Regional Planning Commission	\$2,230.13	\$5,160,954.50
Most Impacted and Distressed Expended	\$0.00	\$0.00
Match Contributed	\$0.00	\$0.00

#### **Activity Description:**

The Southeast Texas Regional Planning Commission Housing Assistance Program will utilize these grant funds for demolition purposes only for nine hundred ten (910) households in slum and blighted areas. All of the households served through this program must be low and moderate income families.

### **Location Description:**

Construction shall take place in the Southeast Texas Regional Planning Commission Area

#### **Activity Progress Narrative:**

Salary Allocations

### **Accomplishments Performance Measures**

	This Report Period	Cumulative Actual Total / Expected
	Total	Total
# of Housing Units	0	509/910

686



# of Singlefamily Units

0

509/910

### **Beneficiaries Performance Measures**

	This Report Period		Cumulative	Cumulative Actual Total / Expected			
	Low	Mod	Total	Low	Mod	Total	Low/Mod
# of Households	0	0	0	0/910	0/0	509/910	0.00

### **Activity Locations**

No Activity Locations found.

### **Other Funding Sources Budgeted - Detail**

### No Other Match Funding Sources Found

#### **Other Funding Sources**

No Other Funding Sources Found Total Other Funding Sources



### Activitiy Category:

Rehabilitation/reconstruction of residential structures

**Project Number:** 

0004

Projected Start Date:

02/21/2013

Benefit Type: Direct Benefit (Households)

National Objective: Low/Mod Activity Status: Under Way Project Title: HOUSING Projected End Date: 12/31/2018 Completed Activity Actual End Date:

Responsible Organization: Liberty County

Overall	Apr 1 thru Jun 30, 2018	To Date
Total Projected Budget from All Sources	N/A	\$16,262,600.93
Total Budget	\$0.00	\$16,262,600.93
Total Obligated	\$0.00	\$16,262,600.93
Total Funds Drawdown	\$0.00	\$16,262,600.93
Program Funds Drawdown	\$0.00	\$16,262,600.93
Program Income Drawdown	\$0.00	\$0.00
Program Income Received	\$0.00	\$0.00
Total Funds Expended	\$13,880.38	\$16,262,600.93
Liberty County	\$13,880.38	\$16,262,600.93
Most Impacted and Distressed Expended	\$0.00	\$0.00
Match Contributed	\$0.00	\$0.00

### **Activity Description:**

The Subrecipient will provide homeowner repair, rehabilitation, reconstruction, and/or new construction activities for one hundred twenty six (126) households, including Homeowner Opportunity Program (HOP) assistance. All of the households served through this program must be low and moderate income families, as defined by HUD, including the categories of very low income HH (<30%). and moderate income HH (51% - 80%). The rehabilitation activities must comply with local building codes and standards, Housing Quality Standards, per U.S. Department of Housing and Urban Development (HUD) as well as local health and safety codes. Improvements shall address a failure to function caused by Hurricanes Dolly and Ike for the Single Family Housing residents in Liberty County.

### **Location Description:**

Construction shall take place in the area of Liberty County-wide

### **Activity Progress Narrative:**

Contract has been closeout & 9037.12 - Salary Allocations



	This Report Period	Cumulative Actual Total / Expected
	Total	Total
# of Housing Units	0	120/126
# of Singlefamily Units	0	120/126

#### **Beneficiaries Performance Measures**

	This Report Period		Cumula	Cumulative Actual Total / Expected			
	Low	Mod	Total	Low	Mod	Total	Low/Mod
# of Households	0	0	0	79/77	41/42	120/126	100.00
# Owner Households	0	0	0	79/77	41/42	120/126	100.00

### **Activity Locations**

No Activity Locations found.

### **Other Funding Sources Budgeted - Detail**

### No Other Match Funding Sources Found

#### **Other Funding Sources**

No Other Funding Sources Found Total Other Funding Sources



72120008-LMI-Rehab-

HGAC

## Grantee Activity Number: Activity Title:

 - <b>y</b> -		

Rehabilitation/reconstruction of residential structures

**Project Number:** 

0004

Projected Start Date:

03/01/2013

Benefit Type: Direct Benefit (Households)

National Objective: Low/Mod Activity Status: Under Way Project Title: HOUSING Projected End Date: 12/31/2018 Completed Activity Actual End Date:

**Responsible Organization:** Texas General Land Office

Overall Total Projected Budget from All Sources	<b>Apr 1 thru Jun 30, 2018</b> N/A	<b>To Date</b> \$78,356,330.99
Total Budget	\$0.00	\$78,356,330.99
Total Obligated	\$0.00	\$78,271,159.03
Total Funds Drawdown	\$4,075.45	\$65,843,097.54
Program Funds Drawdown	\$4,075.45	\$65,819,548.07
Program Income Drawdown	\$0.00	\$23,549.47
Program Income Received	\$0.00	\$85,171.96
Total Funds Expended	(\$330,747.56)	\$65.843.097.54
Texas General Land Office	(\$330,747.56)	\$65,843,097.54
Most Impacted and Distressed Expended	\$0.00	\$0.00
Match Contributed	\$0.00	\$0.00

### **Activity Description:**

Contractor shall perform, or cause to be performed, oversight and guidance services for the CDBG DR Program, as directed by the GLO, for the benefit of the City of Galveston, pursuant to HUD's CDBG program for public disaster recovery activities in the City of Galveston, Galveston County, Texas. Such activities will include, but are not limited to homeowner rehabilitation, reconstruction, new construction; rental rehab/construction; code enforcement; and planning activities for an estimated 793 eligible applicants with construction estimated for 476 units.

Budget reflects \$22,612.22 increase for HOP sales program revenue/income received during 2nd quarter of 2016.

### **Location Description:**

Construction shall take place in the City of Galveston

### **Activity Progress Narrative:**

Final builders need to be reconciled and closeout, 5819.87 - Salary Allocations



	This Report Period	<b>Cumulative Actual Total / Expected</b>
	Total	Total
# of Housing Units	0	318/476

### **Beneficiaries Performance Measures**

		This Report Peri	iod	Cumula	tive Actual Tota	I / Expected	
	Low	Mod	Total	Low	Mod	Total	Low/Mod
# of Households	0	0	0	225/476	92/0	318/476	99.69
# Owner Households	0	0	0	225/476	92/0	318/476	99.69

### **Activity Locations**

No Activity Locations found.

### **Other Funding Sources Budgeted - Detail**

### No Other Match Funding Sources Found

#### **Other Funding Sources**

No Other Funding Sources Found Total Other Funding Sources



72120008-UN-Demo-

### HGAC

Activitiy Category:
Clearance and Demolition
Project Number:
0004

Projected Start Date: 02/26/2015

Benefit Type: Area Benefit (Survey)

#### National Objective: Urgent Need

Activity Status: Under Way Project Title: HOUSING Projected End Date: 12/31/2018 Completed Activity Actual End Date:

#### **Responsible Organization:** Texas General Land Office

Overall	Apr 1 thru Jun 30, 2018	To Date
Total Projected Budget from All Sources	N/A	\$833,657.18
Total Budget	\$0.00	\$833,657.18
Total Obligated	\$0.00	\$833,657.18
Total Funds Drawdown	\$0.00	\$409,290.75
Program Funds Drawdown	\$0.00	\$409,290.75
Program Income Drawdown	\$0.00	\$0.00
Program Income Received	\$0.00	\$0.00
Total Funds Expended	\$136,639.86	\$409,290.75
Texas General Land Office	\$136,639.86	\$409,290.75
Most Impacted and Distressed Expended	\$0.00	\$0.00
Match Contributed	\$0.00	\$0.00

### **Activity Description:**

To address slum and blight on a spot basis, area basis, or urban renewal area with a focus to assist in the removal of vacant, deteriorated, or abandoned buildings. The program will address voluntary and involuntary participation for any dwelling, building, structure, or property that is unfit for human habitation or for commercial, industrial or business use and not in compliance with applicable codes. Vacant structures that could be used in connection with the commission of drug and/or prostitution crimes or constitute an endangerment to the public health or safety as a result of unsanitary or unsafe conditions will be targeted. This is an urgent need activity for removal of blighted properties. which was an executive management decision made at the request of the City of Galveston and which was determined to be the most cost effective delivery of this service.

### **Location Description:**

Demo shall take place in various locations throughout the City of Galveston. This is an urgent need activity for removal of Vacant blighted properties.

### **Activity Progress Narrative:**

Contract has been closeout, 5819.86 - Salary Allocations



	This Report Period	<b>Cumulative Actual Total / Expected</b>
	Total	Total
# of Properties	0	17/22
# of buildings (non-residential)	0	0/0
# of public facilities	0	0/0
# of Businesses	0	0/0

	This Report Period	Cumulative Actual Total / Expected
	Total	Total
# of Housing Units	0	17/22
# of Singlefamily Units	0	17/22

### **Beneficiaries Performance Measures**

	Beneficiaries - Area Benefit Survey Method			
	Low	Mod	Total	Low/Mod
# of Persons	0	910	1205	75.52

### **Activity Locations**

No Activity Locations found.

## **Other Funding Sources Budgeted - Detail**

### No Other Match Funding Sources Found

**Other Funding Sources** 

No Other Funding Sources Found Total Other Funding Sources



### 72120012-LMI-Rehab-DETCOG-GLO#12-475-000-6641

#### Activitiy Category:

Rehabilitation/reconstruction of residential structures

Project Number:

0004

Projected Start Date:

07/13/2012

Benefit Type: Direct Benefit (Households)

# National Objective:

Low/Mod

Activity Status: Under Way Project Title: HOUSING Projected End Date: 12/31/2018 Completed Activity Actual End Date:

# Responsible Organization:

Deep East Texas Council of Governments (DETCOG)

Overall	Apr 1 thru Jun 30, 2018	To Date
Total Projected Budget from All Sources	N/A	\$19,566,709.09
Total Budget	\$0.00	\$19,566,709.09
Total Obligated	\$0.00	\$19,561,594.94
Total Funds Drawdown	(\$1,710.64)	\$19,559,884.30
Program Funds Drawdown	(\$1,710.64)	\$19,550,134.30
Program Income Drawdown	\$0.00	\$9,750.00
Program Income Received	\$0.00	\$5,114.15
Total Funds Expended	\$955.76	\$19,559,884.30
Deep East Texas Council of Governments (DETCOG)	\$955.76	\$19,559,884.30
Most Impacted and Distressed Expended	\$0.00	\$0.00
Match Contributed	\$0.00	\$0.00

### **Activity Description:**

Contractor will provide homeowner repair, rehabilitation, and reconstruction assistance activities for one hundred fifty-three (153) households, of which 100 % will be of Low to Moderate Income, including Homeowner Opportunity Program (HOP) assistance as applicable. Activities shall include property acquisition as needed. Subrecipient must ensure that, upon completion, the rehabilitated portion of each property complies with local building codes, and that the entire structure complies with local health and safety codes and standards, and all applicable federal, state and local housing quality standards (HQS). All replacement housing, including manufactured housing units or modular homes, must comply with HUD construction standards, and state, local or regional building codes, as applicable.

### **Location Description:**

Construction shall take place in the area of Deep East Texas Council of Governments (DETCOG) area

### **Activity Progress Narrative:**

Contract has been closeout they may be pending salary dispursements. 1859.19 is Salary Allocations



	This Report Period	<b>Cumulative Actual Total / Expected</b>
	Total	Total
# of Housing Units	0	125/110
# of Singlefamily Units	0	125/110

#### **Beneficiaries Performance Measures**

	This Report Period		Cumulative	Cumulative Actual Total / Expected			
	Low	Mod	Total	Low	Mod	Total	Low/Mod
# of Households	0	0	0	79/0	46/110	125/110	100.00
# Owner Households	0	0	0	79/0	46/110	125/110	100.00

### **Activity Locations**

No Activity Locations found.

### **Other Funding Sources Budgeted - Detail**

### No Other Match Funding Sources Found

#### **Other Funding Sources**

No Other Funding Sources Found Total Other Funding Sources



72120014-LMI-Rehab-

Activitiy Category: Activities Activities Under

HGAC

Project Number: 0004

Projected Start Date: 03/01/2013

Benefit Type: Direct Benefit (Households)

National Objective:

Low/Mod

Activity Status: Under Way Project Title: HOUSING Projected End Date: 12/31/2018 Completed Activity Actual End Date:

**Responsible Organization:** Galveston County

Overall	Apr 1 thru Jun 30, 2018	To Date
Total Projected Budget from All Sources	N/A	\$97,071,129.86
Total Budget	\$0.00	\$97,071,129.86
Total Obligated	\$0.00	\$97,071,129.86
Total Funds Drawdown	\$0.00	\$97,070,681.41
Program Funds Drawdown	\$0.00	\$96,913,577.22
Program Income Drawdown	\$0.00	\$157,104.19
Program Income Received	\$0.00	\$191,746.36
Total Funds Expended	\$17,786.84	\$97,070,681.41
Galveston County	\$17,786.84	\$97,070,681.41
Most Impacted and Distressed Expended	\$0.00	\$0.00
Match Contributed	\$0.00	\$0.00

### **Activity Description:**

Contractor will provide homeowner repair, rehabilitation, and reconstruction assistance activities for six hundred twenty-two (622) households, including Homeowner Opportunity Program (HOP) assistance, as applicable, with a not-to-exceed budget of ninety million four hundred twenty-eight thousand three hundred seventy-eight dollars and ninety-two cents (\$90,428,378.92). All of the households served through this program must be low and moderate income families, as defined by HUD, including the categories of very low Income HH (<30%), low income HH (31%-50%), and moderate income HH (51%-80%) as noted in the contract.

### **Location Description:**

Construction shall take place in the area of County wide - Galveston County

### **Activity Progress Narrative:**

Contract has been closeout they may be pending salary dispursements. 2494.69 is Salary Allocations





	This Report	This Report Period		Expected
	Total		Total	
# of Housing Units	0		648/622	
# of Multifamily Units	0		0/0	
# of Singlefamily Units	0		648/622	

### **Beneficiaries Performance Measures**

		This Report Period		Cumula	Cumulative Actual Total / Expected		
	Low	Mod	Total	Low	Mod	Total	Low/Mod
# of Households	0	0	0	491/622	157/0	648/622	100.00
# Owner Households	0	0	0	491/622	157/0	648/622	100.00

### **Activity Locations**

No Activity Locations found.

### **Other Funding Sources Budgeted - Detail**

## No Other Match Funding Sources Found

#### **Other Funding Sources**

No Other Funding Sources Found Total Other Funding Sources



Grantee Activity Number: Activity Title:

72120014-SB-Demo-

### HGAC

Activitiy Category:	Activity Status:
Clearance and Demolition	Under Way
Project Number:	Project Title:
0004	HOUSING
Projected Start Date:	Projected End Date:
03/01/2013	12/31/2018
Benefit Type: Area Benefit (Survey)	Completed Activity Actual End Date:
National Objective:	Responsible Organization:
Slums and Blight	Galveston County

Overall	Apr 1 thru Jun 30, 2018	To Date
Total Projected Budget from All Sources	N/A	\$374,602.92
Total Budget	\$0.00	\$374,602.92
Total Obligated	\$0.00	\$374,602.92
Total Funds Drawdown	\$0.00	\$374,602.92
Program Funds Drawdown	\$0.00	\$374,602.92
Program Income Drawdown	\$0.00	\$0.00
Program Income Received	\$0.00	\$0.00
Total Funds Expended	\$2,494.69	\$374,602.92
Galveston County	\$2,494.69	\$374,602.92
Most Impacted and Distressed Expended	\$0.00	\$0.00
Match Contributed	\$0.00	\$0.00

#### **Activity Description:**

The subrecipient will authorize the expenditure of up to two million dollars (\$2,000,000.00) for the removal of two hundred (200) dilapidated structures that contribute to slum and blight conditions in the County. The locations of these structures have not been determined at this time.

#### **Location Description:**

Construction shall take place Countywide - Galveston County

#### **Activity Progress Narrative:**

Contract has been closeout they may be pending salary dispursements. 2494.69 is Salary Allocations

### **Accomplishments Performance Measures**

	This Report Period	Cumulative Actual Total / Expected
	Total	Total
# of Housing Units	0	32/200



### **Beneficiaries Performance Measures**

Beneficiaries - Area Benefit Survey Method			
Low	Mod	Total	Low/Mod
0	0	200	0.00
		Low Mod	Low Mod Total

## **Activity Locations**

No Activity Locations found.

### **Other Funding Sources Budgeted - Detail**

### No Other Match Funding Sources Found

Other Funding Sources No Other Funding Sources Found Total Other Funding Sources Amount

...



### Activitiy Category:

Rehabilitation/reconstruction of residential structures

**Project Number:** 

0004

Projected Start Date:

07/24/2012

Benefit Type: Direct Benefit (Households)

National Objective: Low/Mod Activity Status: Under Way Project Title: HOUSING Projected End Date: 06/30/2018 Completed Activity Actual End Date:

Responsible Organization:

Houston-Galveston Area Council of Governments

Overall	Apr 1 thru Jun 30, 2018	To Date
Total Projected Budget from All Sources	N/A	\$32,868,842.73
Total Budget	\$0.00	\$32,868,842.73
Total Obligated	\$0.00	\$32,868,842.73
Total Funds Drawdown	\$436,694.42	\$31,758,189.92
Program Funds Drawdown	\$436,694.42	\$31,758,189.92
Program Income Drawdown	\$0.00	\$0.00
Program Income Received	\$0.00	\$0.00
Total Funds Expended	\$440,223.88	\$31,758,189.92
Houston-Galveston Area Council of Governments	\$440,223.88	\$31,758,189.92
Most Impacted and Distressed Expended	\$0.00	\$0.00
Match Contributed	\$0.00	\$0.00

### **Activity Description:**

Contractor shall provide homeowner repair, rehabilitation, and reconstruction assistance activities for two hundred one (201) households of which 100% are of Low to Moderate Income. Subrecipient will ensure that all rehabilitated portions of the units meet all applicable local codes, rehabilitation standards, ordinances, including zoning ordinances and building codes, and the entire rehabilitated project complies with local health and safety codes, standards, and Housing Quality Standards (HQS) at project completion.

#### **Location Description:**

Construction shall take place in the area of Houston-Galveston Area Council of Government (HGAC) area

### **Activity Progress Narrative:**

Final closeout activities underway, 1915.04 - Salary Allocations

### **Accomplishments Performance Measures**

This Report Period Total Cumulative Actual Total / Expected Total



# of Housing Units	0	217/201
# of Singlefamily Units	0	217/201

#### **Beneficiaries Performance Measures**

	This Report Period		Cumulati	Cumulative Actual Total / Expected			
	Low	Mod	Total	Low	Mod	Total	Low/Mod
# of Households	0	0	0	161/0	56/201	217/201	100.00
# Owner Households	0	0	0	161/0	56/201	217/201	100.00

### **Activity Locations**

No Activity Locations found.

### **Other Funding Sources Budgeted - Detail**

### No Other Match Funding Sources Found

#### **Other Funding Sources**

No Other Funding Sources Found Total Other Funding Sources



#### Activitiy Category:

Rehabilitation/reconstruction of residential structures

**Project Number:** 

0004

Projected Start Date:

04/01/2013

Benefit Type: Direct Benefit (Households)

# National Objective:

Low/Mod

### Activity Status: Under Way Project Title: HOUSING Projected End Date: 06/30/2018 Completed Activity Actual End Date:

### Responsible Organization:

Houston-Galveston Area Council of Governments

Overall	Apr 1 thru Jun 30, 2018	To Date
Total Projected Budget from All Sources	N/A	\$4,216,932.86
Total Budget	\$0.00	\$4,216,932.86
Total Obligated	\$0.00	\$4,216,932.86
Total Funds Drawdown	\$0.00	\$4,171,938.23
Program Funds Drawdown	\$0.00	\$4,171,938.23
Program Income Drawdown	\$0.00	\$0.00
Program Income Received	\$0.00	\$0.00
Total Funds Expended	\$1,915.04	\$4,171,938.23
Houston-Galveston Area Council of Governments	\$1,915.04	\$4,171,938.23
Most Impacted and Distressed Expended	\$0.00	\$0.00
Match Contributed	\$0.00	\$0.00

### **Activity Description:**

The Subrecipient will participate in the Rapid Housing Recovery Pilot Program (RHRP) and construct up to twenty (20) new units for rapid, efficient, large-scale production of temporary and permanent housing. Subrecipient shall conduct instpections on all housing units.

### **Location Description:**

Construction shall take place in the area of Lower Rio Grande Valley Development Council Area - Cameron County, Hidalgo County, and Willacy County, Texas

### **Activity Progress Narrative:**

Final closeout activities underway, 1915.04 - Salary Allocations

### **Accomplishments Performance Measures**

	This Report Period	<b>Cumulative Actual Total / Expected</b>
	Total	Total
# of Housing Units	0	20/20



0

20/20

### **Beneficiaries Performance Measures**

	This Report Period		Cumulative Actual Total / Expected				
	Low	Mod	Total	Low	Mod	Total	Low/Mod
# of Households	0	0	0	17/0	3/20	20/20	100.00
# Owner Households	0	0	0	17/0	3/20	20/20	100.00

## **Activity Locations**

No Activity Locations found.

## **Other Funding Sources Budgeted - Detail**

#### No Other Match Funding Sources Found

Other Funding Sources No Other Funding Sources Found

**Total Other Funding Sources** 





72120034-LMI-Rehab-

## Grantee Activity Number: Activity Title:

LRGVDC

### Activitiy Category:

Rehabilitation/reconstruction of residential structures

**Project Number:** 

0004

Projected Start Date:

10/12/2012

Benefit Type: Direct Benefit (Households)

## National Objective:

Low/Mod

## Activity Status: Under Way Project Title: HOUSING Projected End Date: 12/31/2018 Completed Activity Actual End Date:

Responsible Organization: LRGVDC

Overall	Apr 1 thru Jun 30, 2018	To Date
Total Projected Budget from All Sources	N/A	\$100,703,818.55
Total Budget	\$0.00	\$100,703,818.55
Total Obligated	\$0.00	\$100,703,818.55
Total Funds Drawdown	\$0.00	\$100,703,818.55
Program Funds Drawdown	\$0.00	\$100,502,846.70
Program Income Drawdown	\$0.00	\$200,971.85
Program Income Received	\$0.00	\$202,466.95
Total Funds Expended	\$17,162.92	\$100,703,818.55
LRGVDC	\$17,162.92	\$100,703,818.55
Most Impacted and Distressed Expended	\$0.00	\$0.00
Match Contributed	\$0.00	\$0.00

### **Activity Description:**

The Subrecipient will provide homeowner Reconstruction/rehabilitation assistance activities for seven hundred seventy-five (775) households in the Lower Rio Grande Valley Area. Subrecipient must ensure that, upon completion, the rehabilitated portion of each property complies with local building codes, and that the entire structure complies with local health and safety codes and standards, and all applicable federal, state, and local housing quality standards (HQS). All of the households served through this program must be low and moderate income families.

### **Location Description:**

Construction shall take place in the area of Lower Rio Grande Valley Area

### **Activity Progress Narrative:**

Contract has been closeout they may be pending salary dispursements. 839.34 is Salary Allocations

### **Accomplishments Performance Measures**

This Report Period Total Cumulative Actual Total / Expected Total



# of Properties	0	81/0
#Energy Star Replacement	0	0/0
	-	
#Additional Attic/Roof Insulation	0	0/0
#High efficiency heating plants	0	0/0
#Efficient AC added/replaced	0	0/0
#Replaced thermostats	0	0/0
#Replaced hot water heaters	0	0/0
#Light Fixtures (indoors) replaced	0	0/0
#Light fixtures (outdoors)	0	0/0
#Refrigerators replaced	0	0/0
#Clothes washers replaced	0	0/0
#Dishwashers replaced	0	0/0
#Units with solar panels	0	0/0
#Low flow toilets	0	0/0
#Low flow showerheads	0	0/0
#Units with bus/rail access	0	0/0
#Units exceeding Energy Star	0	0/0
#Sites re-used	0	0/0
#Units deconstructed	0	0/0
#Units ? other green	0	0/0
Activity funds eligible for DREF	0	0/0
# ELI Households (0-30% AMI)	0	0/0

### **Beneficiaries Performance Measures**

		This Report Period		Cumula	Cumulative Actual Total / Expected		
	Low	Mod	Total	Low	Mod	Total	Low/Mod
# of Households	0	0	0	496/0	261/775	757/775	100.00
# Owner Households	0	0	0	496/0	261/775	757/775	100.00

## **Activity Locations**

No Activity Locations found.

# Other Funding Sources Budgeted - Detail

### No Other Match Funding Sources Found

#### **Other Funding Sources**

No Other Funding Sources Found Total Other Funding Sources



72120034-RHRP-

LRGVDC

### Activitiy Category:

Rehabilitation/reconstruction of residential structures

**Project Number:** 

0004

Projected Start Date:

10/12/2012

Benefit Type: Direct Benefit (Households)

# National Objective:

Low/Mod

Activity Status: Completed Project Title: HOUSING Projected End Date: 12/31/2017 Completed Activity Actual End Date:

Responsible Organization: LRGVDC

Overall	Apr 1 thru Jun 30, 2018	To Date
Total Projected Budget from All Sources	N/A	\$1,599,307.22
Total Budget	\$0.00	\$1,599,307.22
Total Obligated	\$0.00	\$1,599,307.22
Total Funds Drawdown	\$0.00	\$1,599,307.22
Program Funds Drawdown	\$0.00	\$1,599,307.22
Program Income Drawdown	\$0.00	\$0.00
Program Income Received	\$0.00	\$0.00
Total Funds Expended	\$839.33	\$1,599,307.22
LRGVDC	\$839.33	\$1,599,307.22
Most Impacted and Distressed Expended	\$0.00	\$0.00
Match Contributed	\$0.00	\$0.00

## **Activity Description:**

Subrecipient will participate in the Rapid Housing Recovery Pilot program for the Lower Rio Grande Valley Area and construct up to twenty (20) new units for rapid, efficient, large-scale production of temporary and permanent housing. Subrecipient shall conduct inspections on all housing units.

## Location Description:

Lower Rio Grande Valley Area - Cameron County, Hidalgo County, and Willacy County

## Activity Progress Narrative:

# Accomplishments Performance Measures

	This Report Period	Cumulative Actual Total / Expected
	Total	Total
#Energy Star Replacement	0	0/0
#Additional Attic/Roof Insulation	0	0/0



#High efficiency heating plants	0	0/0
#Efficient AC added/replaced	0	0/0
#Replaced thermostats	0	0/0
#Replaced hot water heaters	0	0/0
#Light Fixtures (indoors) replaced	0	0/0
#Light fixtures (outdoors)	0	0/0
#Refrigerators replaced	0	0/0
#Clothes washers replaced	0	0/0
#Dishwashers replaced	0	0/0
#Units with solar panels	0	0/0
#Low flow toilets	0	0/0
#Low flow showerheads	0	0/0
#Units with bus/rail access	0	0/0
#Units exceeding Energy Star	0	0/0
#Sites re-used	0	0/0
#Units deconstructed	0	0/0
#Units ? other green	0	0/0
Activity funds eligible for DREF	0	0/0
# ELI Households (0-30% AMI)	0	0/0

### **Beneficiaries Performance Measures**

	This Report Period		Cumula	<b>Cumulative Actual Total / Expected</b>			
	Low	Mod	Total	Low	Mod	Total	Low/Mod
# of Households	0	0	0	8/8	12/12	20/20	100.00
# Owner Households	0	0	0	8/8	12/12	20/20	100.00

### **Activity Locations**

No Activity Locations found.

### **Other Funding Sources Budgeted - Detail**

#### No Other Match Funding Sources Found

#### **Other Funding Sources**

No Other Funding Sources Found Total Other Funding Sources



## 72121001-LMI-Subsidized Housing-HGAC-GLO#13-181-000-7294

Activitiy Category:	Activity Status:
Affordable Rental Housing	Under Way
Project Number:	Project Title:
0004	HOUSING
Projected Start Date:	Projected End Date:
01/02/2013	12/31/2018
<b>Benefit Type:</b> Direct Benefit (Households)	Completed Activity Actual End Date:
National Objective:	Responsible Organization:
Low/Mod	Houston

Overall	Apr 1 thru Jun 30, 2018	To Date
Total Projected Budget from All Sources	N/A	\$33,581,714.41
Total Budget	\$0.00	\$33,581,714.41
Total Obligated	\$0.00	\$33,581,714.41
Total Funds Drawdown	\$0.00	\$14,439.39
Program Funds Drawdown	\$0.00	\$14,439.39
Program Income Drawdown	\$0.00	\$0.00
Program Income Received	\$0.00	\$0.00
Total Funds Expended	\$1,009.22	\$14,439.39
Houston	\$1,009.22	\$14,439.39
Most Impacted and Distressed Expended	\$0.00	\$0.00
Match Contributed	\$0.00	\$0.00

### **Activity Description:**

The Subrecipient will offer housing assistance to two hundred thirty (230) eligible low-income families (households) within specific site locations of Houston. Eligibility for housing assistance is re-examined annually.

### **Location Description:**

Construction shall take place in the City of Houston area

### **Activity Progress Narrative:**

Salary Allocations

### **Accomplishments Performance Measures**

	This Report Period	Cumulative Actual Total / Expected
	Total	Total
Activity funds eligible for DREF	0	0/0



### **Beneficiaries Performance Measures**

	This Report Period		Cumulative Actual Total / Expected				
	Low	Mod	Total	Low	Mod	Total	Low/Mod
# of Households	0	0	0	0/0	0/230	0/230	0
# Renter Households	0	0	0	0/0	0/230	0/230	0

## **Activity Locations**

No Activity Locations found.

## Other Funding Sources Budgeted - Detail No Other Match Funding Sources Found

#### **Other Funding Sources**

No Other Funding Sources Found Total Other Funding Sources





## 72121001-Rental-LMI-MF-HGAC-GLO#13-181-000-7294

Activitiy Category:	Activity Status:
Affordable Rental Housing	Under Way
Project Number:	Project Title:
0004	HOUSING
Projected Start Date:	Projected End Date:
01/02/2013	12/31/2018
<b>Benefit Type:</b> Direct Benefit (Households)	Completed Activity Actual End Date:
National Objective:	Responsible Organization:
Low/Mod	Houston

Overall Total Projected Budget from All Sources	<b>Apr 1 thru Jun 30, 2018</b> N/A	<b>To Date</b> \$57,544,650.38
Total Budget	\$0.00	\$57,544,650.38
Total Obligated	\$0.00	\$57,544,650.38
Total Funds Drawdown	\$924,037.05	\$52,318,566.72
Program Funds Drawdown	\$924,037.05	\$52,318,566.72
Program Income Drawdown	\$0.00	\$0.00
Program Income Received	\$0.00	\$0.00
Total Funds Expended	\$2,531,030.57	\$52,318,566.72
Houston	\$2,531,030.57	\$52,318,566.72
Most Impacted and Distressed Expended	\$0.00	\$0.00
Match Contributed	\$0.00	\$0.00

#### **Activity Description:**

Subrecipient - City of Houston will construct two hundred ninety-four (294) multi-family rental housing units within specific site locations for LMI residents for the rehabilitation, reconstruction, and new construction of damaged rental housing units.

#### **Location Description:**

Construction shall take place in the City of Houston area

#### **Activity Progress Narrative:**



	This Report Period	Cumulative Actual Total / Expected
	Total	Total
# of Properties	0	0/5
Activity funds eligible for DREF	0	0/0
	This Report Period	Cumulative Actual Total / Expected
	Total	Total
# of Housing Units	0	284/294
# of Multifamily Units	0	284/294

### **Beneficiaries Performance Measures**

		This Report Period		Cumula	Cumulative Actual Total / Expected		
	Low	Mod	Total	Low	Mod	Total	Low/Mod
# of Households	0	0	0	0/0	0/294	284/294	0.00
# Renter Households	0	0	0	0/0	0/294	284/294	0.00

### **Activity Locations**

No Activity Locations found.

### **Other Funding Sources Budgeted - Detail**

### No Other Match Funding Sources Found

#### **Other Funding Sources**

No Other Funding Sources Found Total Other Funding Sources



## 72121003-Rental-LMI-Demo-MF HGAC-GLO#12-494-000-6692

Activitiy Category:	Activity Status:
Affordable Rental Housing	Under Way
Project Number:	Project Title:
0004	HOUSING
Projected Start Date:	Projected End Date:
07/02/2012	12/31/2018
<b>Benefit Type:</b> Direct Benefit (Households)	Completed Activity Actual End Date:
National Objective:	Responsible Organization:
Low/Mod	Harris County

Overall Total Projected Budget from All Sources	<b>Apr 1 thru Jun 30, 2018</b> N/A	<b>To Date</b> \$4,902,165.41
Total Budget	\$0.00	\$4,902,165.41
Total Obligated	\$0.00	\$4,902,165.41
Total Funds Drawdown	\$0.00	\$333,311.15
Program Funds Drawdown	\$0.00	\$333,311.15
Program Income Drawdown	\$0.00	\$0.00
Program Income Received	\$0.00	\$0.00
Total Funds Expended	\$603.10	\$333,311.15
Harris County	\$603.10	\$333,311.15
Most Impacted and Distressed Expended	\$0.00	\$0.00
Match Contributed	\$0.00	\$0.00

#### **Activity Description:**

Contractor will set aside funds for Buyout and Demolition activities consisting of a total of two hundred seventy (270) housing units primarily multi-family units that were damaged by the storm. One (1) bought out and demolished multi-family complex will be under the Low to Moderate Income National Objective, and one (1) bought out and demolished multi-family complex will be under the Slum and Blight National Objective. This program will allow residents to move to an area outside of the hundred-year flood zone and minimize slum and blight conditions.

### **Location Description:**

Construction shall take place in the area of Northline Demo - Harris County

#### **Activity Progress Narrative:**

Salary Allocations

#### **Accomplishments Performance Measures**

This Report Period Total Cumulative Actual Total / Expected Total



0

	This Report Period	Cumulative Actual Total / Expected
	Total	Total
# of Housing Units	0	698/200
# of Multifamily Units	0	698/200

### **Beneficiaries Performance Measures**

		This Report Period		Cumula	Cumulative Actual Total / Expected		
	Low	Mod	Total	Low	Mod	Total	Low/Mod
# of Households	0	0	0	0/0	698/200	698/200	100.00
# Renter Households	0	0	0	0/0	698/200	698/200	100.00

### **Activity Locations**

No Activity Locations found.

### **Other Funding Sources Budgeted - Detail**

### No Other Match Funding Sources Found

#### **Other Funding Sources**

No Other Funding Sources Found Total Other Funding Sources





### 72121003-Rental-LMI-MF-HGAC-GLO#12-494-000-6692

Activitiy Category:	Activity Status:
Affordable Rental Housing	Under Way
Project Number:	Project Title:
0004	HOUSING
Projected Start Date:	Projected End Date:
07/02/2012	12/31/2018
<b>Benefit Type:</b> Direct Benefit (Households)	Completed Activity Actual End Date:
National Objective:	Responsible Organization:
Low/Mod	Harris County

Overall	Apr 1 thru Jun 30, 2018	To Date
Total Projected Budget from All Sources	N/A	\$36,128,565.44
Total Budget	\$0.00	\$36,128,565.44
Total Obligated	\$0.00	\$36,128,565.44
Total Funds Drawdown	\$2,084,072.33	\$13,918,222.37
Program Funds Drawdown	\$2,084,072.33	\$13,918,222.37
Program Income Drawdown	\$0.00	\$0.00
Program Income Received	\$0.00	\$0.00
Total Funds Expended	\$3,608,888.63	\$13,918,222.37
Harris County	\$3,608,888.63	\$13,918,222.37
Most Impacted and Distressed Expended	\$0.00	\$0.00
Match Contributed	\$0.00	\$0.00

#### **Activity Description:**

Contractor shall construct three hundred thirty-five (335) multi-family rental housing units, of which fifty one percent (51%) will be of low to moderate income, for eligible applicants within specific site locations. Funds may be used for the rehabilitiation, reconstruction, and new construction of damaged units or to replace bought out rental housing units or to serve populations who were displaced during the storm, such as the homeless. Projects may involve the acquisition of property. Subrecipient will ensure that all rehabilitated portions of the units meet all applicable local codes, rehabilitation standards, ordinances, including zoning ordinances and building codes, and the entire rehabilitated project complies with local health and safety codes, standards, and Housing Quality Standards (HQS) at project completion.

### **Location Description:**

Construction shall take place in the area of Harris County, Texas

#### **Activity Progress Narrative:**

Salary Allocations



	This Report Period	Cumulative Actual Total / Expected
	Total	Total
# of Housing Units	0	150/335
# of Multifamily Units	0	150/335
# of Singlefamily Units	0	0/0

### **Beneficiaries Performance Measures**

		This Report Period		Cumula	Cumulative Actual Total / Expected		
	Low	Mod	Total	Low	Mod	Total	Low/Mod
# of Households	0	0	0	0/0	0/335	150/335	0.00
# Renter Households	0	0	0	0/0	0/335	150/335	0.00

### **Activity Locations**

No Activity Locations found.

### **Other Funding Sources Budgeted - Detail**

### No Other Match Funding Sources Found

#### **Other Funding Sources**

No Other Funding Sources Found Total Other Funding Sources



## 72121003-Rental-SB-Demo-MF-HGAC-GLO#12-494-000-6692

Activitiy Category:	Activity Status:
Affordable Rental Housing	Under Way
Project Number:	Project Title:
0004	HOUSING
Projected Start Date:	Projected End Date:
07/24/2012	12/31/2018
<b>Benefit Type:</b> Direct Benefit (Households)	Completed Activity Actual End Date:
National Objective:	Responsible Organization:
Slums and Blight	Harris County

Overall	Apr 1 thru Jun 30, 2018	To Date
Total Projected Budget from All Sources	N/A	\$1,197,522.39
Total Budget	\$0.00	\$1,197,522.39
Total Obligated	\$0.00	\$1,197,522.39
Total Funds Drawdown	\$0.00	\$954,595.35
Program Funds Drawdown	\$0.00	\$954,595.35
Program Income Drawdown	\$0.00	\$0.00
Program Income Received	\$0.00	\$0.00
Total Funds Expended	\$603.09	\$954,595.35
Harris County	\$603.09	\$954,595.35
Most Impacted and Distressed Expended	\$0.00	\$0.00
Match Contributed	\$0.00	\$0.00

### **Activity Description:**

Contractor will set aside funds for Buyout and Demolition activities consisting of one (1) multi-family complex that was damaged by the storm, which will allow residents to move to an area outside of the hundred-year flood zone and minimize slum and blight conditions. One (1) bought out and demolished multi-family complex will be under the Elimination of Slum and Blight National Objective.

#### **Location Description:**

Construction shall take place in the area of Brandywood - Harris County, Texas

#### **Activity Progress Narrative:**

Salary Allocations

### **Accomplishments Performance Measures**

	This Report Period	Cumulative Actual Total / Expected
	Total	Total
# of Properties	0	0/1



### **Beneficiaries Performance Measures**

	This	This Report Period		Cumulative Actual Total / Expected			
	Low	Mod	Total	Low	Mod	Total	Low/Mod
# of Households	0	0	0	0/0	0/70	0/70	0

### **Activity Locations**

No Activity Locations found.

## **Other Funding Sources Budgeted - Detail**

### No Other Match Funding Sources Found

#### **Other Funding Sources**

No Other Funding Sources Found Total Other Funding Sources



## 72121004-Rental-LMI-MF-SETRPC-GLO#12-495-000-6693

Activitiy Category:	Activity Status:
Affordable Rental Housing	Under Way
Project Number:	Project Title:
0004	HOUSING
Projected Start Date:	Projected End Date:
12/01/2012	12/31/2018
Benefit Type: Direct Benefit (Households)	Completed Activity Actual End Date:
National Objective:	Responsible Organization:
Low/Mod	Southeast Texas Regional Planning Commission

Overall	Apr 1 thru Jun 30, 2018	To Date
Total Projected Budget from All Sources	N/A	\$31,062,685.32
Total Budget	\$0.00	\$31,062,685.32
Total Obligated	\$0.00	\$31,062,685.32
Total Funds Drawdown	\$0.00	\$31,062,685.32
Program Funds Drawdown	\$0.00	\$31,062,685.32
Program Income Drawdown	\$0.00	\$0.00
Program Income Received	\$0.00	\$0.00
Total Funds Expended	\$872.91	\$31,062,685.32
Southeast Texas Regional Planning Commission	\$872.91	\$31,062,685.32
Most Impacted and Distressed Expended	\$0.00	\$0.00
Match Contributed	\$0.00	\$0.00

#### **Activity Description:**

The Subrecipient will construct two hundred fifty (250) multi-family rental units within specific site locations for the rehabilitation, reconstruction and/or new construction of damaged rental housing units for eligible applicants, of which one hundred percent (100%) are of low and moderate income. Subrecipient must ensure that all rehabilitated portions of the units meet all applicable local codes, rehabilitation standards, ordinances, including zoning ordinances and building codes and the entire rehabilitated project complies with local health and safety codes and standards, and Housing Quality Standards (HQS) at project completion. Improvements shall address a failure to function caused by Hurricanes Dolly and Ike for Multi-Family Housing for the LMI residents in the South East Texas Regional Planning Commssion Area.

### **Location Description:**

Construction shall take place in the South East Texas Regional Planning Commission Area.

#### **Activity Progress Narrative:**

Salary Allocations



	This Report Period	<b>Cumulative Actual Total / Expected</b>		
	Total	Total		
# of Properties	0	5/6		
Activity funds eligible for DREF	0	0/0		

	This Report Period	Cumulative Actual Total / Expected		
	Total	Total		
# of Housing Units	0	410/250		
# of Multifamily Units	0	410/250		

### **Beneficiaries Performance Measures**

	This	This Report Period		<b>Cumulative Actual Total / Expected</b>			
	Low	Mod	Total	Low	Mod	Total	Low/Mod
# of Households	0	0	0	0/0	410/150	410/150	100.00

### **Activity Locations**

No Activity Locations found.

## **Other Funding Sources Budgeted - Detail**

### No Other Match Funding Sources Found

**Other Funding Sources** 

No Other Funding Sources Found Total Other Funding Sources



## 72121004-Rental-LMI-SF-SETRPC-GLO#12-495-000-6693

Activitiy Category:	Activity Status:
Affordable Rental Housing	Under Way
Project Number:	Project Title:
0004	HOUSING
Projected Start Date:	Projected End Date:
12/01/2012	12/31/2018
<b>Benefit Type:</b> Direct Benefit (Households)	Completed Activity Actual End Date:
National Objective:	Responsible Organization:
Low/Mod	Southeast Texas Regional Planning Commission

Overall Total Projected Budget from All Sources	<b>Apr 1 thru Jun 30, 2018</b> N/A	<b>To Date</b> \$7,355,615.96
Total Budget	\$0.00	\$7,355,615.96
Total Obligated	\$0.00	\$7,355,615.96
Total Funds Drawdown	\$0.00	\$7,355,615.96
Program Funds Drawdown	\$0.00	\$7,355,615.96
Program Income Drawdown	\$0.00	\$0.00
Program Income Received	\$0.00	\$0.00
Total Funds Expended	\$872.91	\$7,355,615.96
Southeast Texas Regional Planning Commission	\$872.91	\$7,355,615.96
Most Impacted and Distressed Expended	\$0.00	\$0.00
Match Contributed	\$0.00	\$0.00

#### **Activity Description:**

The Subrecipient will construct fifty-four (54) single-family rental units for the rehabilitation, reconstruction and/or new construction of damaged rental housing units for eligible applicants within specifically defined locations, of which one hundred percent (100%) are of low and moderate income. Subrecipient must ensure that all rehabilitated portions of the units meet all applicable local codes, rehabilitation standards, ordinances, including zoning ordinances and building codes and the entire rehabilitated project complies with local health and safety codes and standards, and Housing Quality Standards (HQS) at project completion. Improvements shall address a failure to function caused by Hurricanes Dolly and Ike for the Single Family Housing LMI residents in the South East Texas Regional Planning Commssion Area.

### **Location Description:**

Construction shall take place around the South East Texas Regional Planning Commission Area

#### **Activity Progress Narrative:**

Salary Allocations



	This Report Period	<b>Cumulative Actual Total / Expected</b>
	Total	Total
Activity funds eligible for DREF	0	0/0
	This Report Period	Cumulative Actual Total / Expected
	Total	Total
# of Housing Units	0	56/54

0

#### **Beneficiaries Performance Measures**

	This Report Period		Cumula	Cumulative Actual Total / Expected			
	Low	Mod	Total	Low	Mod	Total	Low/Mod
# of Households	0	0	0	0/0	6/56	56/56	10.71
# Renter Households	0	0	0	0/0	6/56	56/56	10.71

## **Activity Locations**

# of Singlefamily Units

No Activity Locations found.

# **Other Funding Sources Budgeted - Detail**

# No Other Match Funding Sources Found

**Other Funding Sources** 

No Other Funding Sources Found Total Other Funding Sources Amount

56/54



# 72121006-Rental-LMI-MF-HGAC-GLO#13-308-000-7583

Activitiy Category:	Activity Status:
Affordable Rental Housing	Under Way
Project Number:	Project Title:
0004	HOUSING
Projected Start Date:	Projected End Date:
03/01/2013	12/31/2018
<b>Benefit Type:</b> Direct Benefit (Households)	Completed Activity Actual End Date:
National Objective:	Responsible Organization:
Low/Mod	Liberty County

Overall	Apr 1 thru Jun 30, 2018	To Date
Total Projected Budget from All Sources	N/A	\$1,187,791.57
Total Budget	\$0.00	\$1,187,791.57
Total Obligated	\$0.00	\$1,187,791.57
Total Funds Drawdown	\$0.00	\$1,169,924.97
Program Funds Drawdown	\$0.00	\$1,169,384.44
Program Income Drawdown	\$0.00	\$540.53
Program Income Received	\$0.00	\$0.00
Total Funds Expended	\$2,268.61	\$1,169,924.97
Liberty County	\$2,268.61	\$1,169,924.97
Most Impacted and Distressed Expended	\$0.00	\$0.00
Match Contributed	\$0.00	\$0.00

#### **Activity Description:**

Contractor shall construct ten (10) multi-family housing rental units for eligible

applicants, of which one hundred percent (100%) are of low and moderate income, within specific site locations for the rehabilitation, reconstruction, and new construction of damaged rental housing units in the County of Liberty. The Subrecipient will ensure that all rehabilitated portions of the units meet all applicable local codes, rehabilitation standards, ordinances, including zoning ordinances and building codes, and the entire rehabilitated project complies with local health and safety codes, standards, and Housing Quality Standards (HQS) at project completion. Improvements shall address a failure to function caused by Hurricanes Dolly and Ike.

### **Location Description:**

Construction shall take place in the area of Liberty County-wide

#### **Activity Progress Narrative:**



	This Report Period	Cumulative Actual Total / Expected
	Total	Total
# of Housing Units	0	102/102
# of Multifamily Units	0	102/102

### **Beneficiaries Performance Measures**

	This Report Period		Cumulative Actual Total / Expected				
	Low	Mod	Total	Low	Mod	Total	Low/Mod
# of Households	0	0	0	0/0	102/102	102/102	100.00
# Renter Households	0	0	0	0/0	102/102	102/102	100.00

### **Activity Locations**

No Activity Locations found.

## **Other Funding Sources Budgeted - Detail**

### No Other Match Funding Sources Found

#### **Other Funding Sources**

No Other Funding Sources Found Total Other Funding Sources



#### Activitiy Category:

Affordable Rental Housing **Project Number:** 0004 **Projected Start Date:** 12/09/2016 **Benefit Type:** Direct Benefit (Households)

National Objective: Low/Mod Activity Status: Under Way Project Title: HOUSING Projected End Date: 12/31/2018 Completed Activity Actual End Date:

**Responsible Organization:** Texas General Land Office

Overall	Apr 1 thru Jun 30, 2018	To Date
Total Projected Budget from All Sources	N/A	\$30,625,283.50
Total Budget	\$0.00	\$30,625,283.50
Total Obligated	\$0.00	\$30,625,283.50
Total Funds Drawdown	\$2,469,857.18	\$18,050,960.93
Program Funds Drawdown	\$2,425,215.54	\$17,960,135.48
Program Income Drawdown	\$44,641.64	\$90,825.45
Program Income Received	\$0.00	\$0.00
Total Funds Expended	\$5,389,723.79	\$18,050,960.93
Texas General Land Office	\$5,389,723.79	\$18,050,960.93
Most Impacted and Distressed Expended	\$0.00	\$0.00
Match Contributed	\$0.00	\$0.00

#### **Activity Description:**

Contractor shall help the GLO fulfill CDBG-DR Program legal responsibilities related to recovery in connection with Hurricane Ike damages in Galveston. Providers will assist the GLO, the GHA, and grant subrecipients in completion of CDBG-DR qualified rental housing projects.

#### **Location Description:**

Construction shall take place in the City of Galveston

#### **Activity Progress Narrative:**

Construcition is stll ongoing, the remaining homes will be completed by the end of the year.

### **Accomplishments Performance Measures**

	This Report Period	Cumulative Actual Total / Expected
	Total	Total
# of Properties	0	0/384



	This Report Period	<b>Cumulative Actual Total / Expected</b>
	Total	Total
# of Housing Units	0	0/384
# of Multifamily Units	0	0/384

#### **Beneficiaries Performance Measures**

	This Report Period			<b>Cumulative Actual Total / Expected</b>		xpected		
	Low	Mod	Total	Low	Mod	Total	Low/Mod	
# of Households	0	0	0	0/0	0/384	0/384	0	

# **Activity Locations**

No Activity Locations found.

# Other Funding Sources Budgeted - Detail

# No Other Match Funding Sources Found

#### **Other Funding Sources**

No Other Funding Sources Found Total Other Funding Sources





# 72121014-Rental-LMI-MF-HGAC-GLO#12-511-000-6725

Activitiy Category:	Activity Status:
Affordable Rental Housing	Under Way
Project Number:	Project Title:
0004	HOUSING
Projected Start Date:	Projected End Date:
03/01/2013	12/31/2018
<b>Benefit Type:</b> Direct Benefit (Households)	Completed Activity Actual End Date:
National Objective:	Responsible Organization:
Low/Mod	Galveston County

Overall	Apr 1 thru Jun 30, 2018	To Date
Total Projected Budget from All Sources	N/A	\$6,761,134.88
Total Budget	\$0.00	\$6,761,134.88
Total Obligated	\$0.00	\$6,761,134.88
Total Funds Drawdown	(\$63,161.68)	\$3,447,679.37
Program Funds Drawdown	(\$63,161.68)	\$3,447,679.37
Program Income Drawdown	\$0.00	\$0.00
Program Income Received	\$0.00	\$0.00
Total Funds Expended	\$1,005,599.17	\$3,447,679.37
Galveston County	\$1,005,599.17	\$3,447,679.37
Most Impacted and Distressed Expended	\$0.00	\$0.00
Match Contributed	\$0.00	\$0.00

#### **Activity Description:**

The Subrecipient will provide a rental housing program to include rehabilitation, reconstruction and new construction activities of damaged rental housing units within scattered sites located in the County of Galveston for hundred forty (200) multi-family housing rental units for eligible applicants, of which one hundred percent (100%) are of low and moderate income. Subrecipient must ensure that all rehabilitated portions of the units meet all applicable local codes, rehabilitation standards, ordinances, including zoning ordinances and building codes and the entire rehabilitated project completes with local health and safety codes and standards, and Housing Quality Standards (HQS) at project completion. Improvements shall address a failure to function caused by Hurricanes Dolly and Ike.

Contractor will provide a rental housing program to include rehabilitation, reconstruction and new construction activities of damaged rental housing units within scattered sites located in the County of Galveston for one hundred fifty six (156) multi-family housing rental units for eligible applicants, of which one hundred percent (100%) are of low and moderate income. Contractor must ensure that all rehabilitated portions of the units meet all applicable local codes, rehabilitation standards, ordinances, including zoning ordinances and building codes and the entire rehabilitated project complies with local health and safety codes and standards, and Housing Quality Standards (HQS) at project completion. Improvements shall address a failure to function caused by Hurricanes Dolly and Ike.

### **Location Description:**

Construction shall take place in Scattered sites within Galveston Countywide area

### **Activity Progress Narrative:**

Salary Allocations

### **Accomplishments Performance Measures**

	This Report Period	Cumulative Actual Total / Expected
	Total	Total
# of Properties	0	1/1
	This Report Period	<b>Cumulative Actual Total / Expected</b>
	This Report Period Total	Cumulative Actual Total / Expected Total
# of Housing Units		

### **Beneficiaries Performance Measures**

	This Report Period		Cumula	<b>Cumulative Actual Total / Expected</b>			
	Low	Mod	Total	Low	Mod	Total	Low/Mod
# of Households	0	0	0	0/0	52/52	52/52	100.00
# Renter Households	0	0	0	0/0	52/52	52/52	100.00

# **Activity Locations**

No Activity Locations found.

# **Other Funding Sources Budgeted - Detail**

# No Other Match Funding Sources Found

#### **Other Funding Sources**

No Other Funding Sources Found Total Other Funding Sources





# 72121014-Rental-LMI-SF-HGAC-GLO#12-511-000-6725

Activitiy Category:	Activity Status:
Affordable Rental Housing	Under Way
Project Number:	Project Title:
0004	HOUSING
Projected Start Date:	Projected End Date:
03/01/2013	12/31/2018
Benefit Type: Direct Benefit (Households)	Completed Activity Actual End Date:
National Objective:	Responsible Organization:
Low/Mod	Galveston County

Overall	Apr 1 thru Jun 30, 2018	To Date
Total Projected Budget from All Sources	N/A	\$13,480,360.58
Total Budget	\$0.00	\$13,480,360.58
Total Obligated	\$0.00	\$13,480,360.58
Total Funds Drawdown	\$0.00	\$7,994,134.82
Program Funds Drawdown	\$0.00	\$7,994,134.82
Program Income Drawdown	\$0.00	\$0.00
Program Income Received	\$0.00	\$0.00
Total Funds Expended	\$814.97	\$7,994,134.82
Galveston County	\$814.97	\$7,994,134.82
Most Impacted and Distressed Expended	\$0.00	\$0.00
Match Contributed	\$0.00	\$0.00

#### **Activity Description:**

The Subrecipient will provide a rental housing program to include rehabilitation, reconstruction and new construction activities of damaged rental housing units within scattered sites located in the County of Galveston. Subrecipient will construct forty (40) single family housing rental units for eligible applicants within specific defined locations, of which one hundred percent (100%) are of low and moderate income. Subrecipient must ensure that all rehabilitated portions of the units meet all applicable local codes, rehabilitation standards, ordinances, including zoning ordinances and building codes and the entire rehabilitated project complies with local health and safety codes and standards, and Housing Quality Standards (HQS) at project completion. Improvements shall address a failure to function caused by Hurricanes Dolly and Ike.

### **Location Description:**

Galveston County within specific defined locations

### **Activity Progress Narrative:**





	This Report Period	Cumulative Actual Total / Expected
	Total	Total
# of Properties	0	54/0
	This Report Period	Cumulative Actual Total / Expected
	Total	Total
# of Housing Units	0	54/40
# of Singlefamily Units	0	54/40

#### **Beneficiaries Performance Measures**

	This Report Period		Cumulative Actual Total / Expected				
	Low	Mod	Total	Low	Mod	Total	Low/Mod
# of Households	0	0	0	25/0	19/51	54/51	81.48
# Renter Households	0	0	0	25/0	19/51	54/51	81.48

## **Activity Locations**

No Activity Locations found.

# **Other Funding Sources Budgeted - Detail**

# No Other Match Funding Sources Found

**Other Funding Sources** 

No Other Funding Sources Found Total Other Funding Sources



# 72121016-Rental-LMI-MF-HGAC-GLO#12-505-000-6718

Activitiy Category:	Activity Status:
Affordable Rental Housing	Under Way
Project Number:	Project Title:
0004	HOUSING
Projected Start Date:	Projected End Date:
07/24/2012	12/31/2018
<b>Benefit Type:</b> Direct Benefit (Households)	Completed Activity Actual End Date:
National Objective:	Responsible Organization:
Low/Mod	Houston-Galveston Area Council of Governments

Overall	Apr 1 thru Jun 30, 2018	To Date
Total Projected Budget from All Sources	N/A	\$22,762,647.67
Total Budget	\$0.00	\$22,762,647.67
Total Obligated	\$0.00	\$22,762,647.67
Total Funds Drawdown	\$2,256,810.45	\$13,532,905.22
Program Funds Drawdown	\$2,256,810.45	\$13,532,905.22
Program Income Drawdown	\$0.00	\$0.00
Program Income Received	\$0.00	\$0.00
Total Funds Expended	\$4,099,772.23	\$13,532,905.22
Houston-Galveston Area Council of Governments	\$4,099,772.23	\$13,532,905.22
Most Impacted and Distressed Expended	\$0.00	\$0.00
Match Contributed	\$0.00	\$0.00

#### **Activity Description:**

Contractor shall construct four hundred eight (408) multi-family rental housing units within specific site locations of which 100% will be of Low to Moderate Income. Funds may be used for the rehabilitation, reconstruction, and new construction of damaged rental housing units. Subrecipient will ensure that all rehabilitated portions of the units meet Model Energy Code and all applicable local codes, rehabilitation standards, ordinances, including zoning ordinances and building codes, and the entire rehabilitated project complies with local health and safety codes, standards, and Housing Quality Standards (HQS) at project completion.

#### **Location Description:**

Construction shall take place in the area of Houston-Galveston Area Council of Government (HGAC) area

#### **Activity Progress Narrative:**



	This Report Period	<b>Cumulative Actual Total / Expected</b>
	Total	Total
# of Housing Units	0	0/408
# of Multifamily Units	0	0/408
# of Singlefamily Units	0	0/0

### **Beneficiaries Performance Measures**

	This Report Period		Cumula	Cumulative Actual Total / Expected			
	Low	Mod	Total	Low	Mod	Total	Low/Mod
# of Households	0	0	0	0/0	0/408	0/408	0
# Renter Households	0	0	0	0/0	0/408	0/408	0

# **Activity Locations**

No Activity Locations found.

# **Other Funding Sources Budgeted - Detail**

# No Other Match Funding Sources Found

#### **Other Funding Sources**

No Other Funding Sources Found Total Other Funding Sources



# 72121016-Rental-LMI-SF-HGAC-GLO#12-505-000-6718

Activitiy Category:	Activity Status:
Affordable Rental Housing	Under Way
Project Number:	Project Title:
0004	HOUSING
Projected Start Date:	Projected End Date:
07/24/2012	12/31/2018
Benefit Type: Direct Benefit (Households)	Completed Activity Actual End Date:
National Objective:	Responsible Organization:
Low/Mod	Houston-Galveston Area Council of Governments

Overall	Apr 1 thru Jun 30, 2018	To Date
Total Projected Budget from All Sources	N/A	\$6,796,792.27
Total Budget	\$0.00	\$6,796,792.27
Total Obligated	\$0.00	\$6,796,792.27
Total Funds Drawdown	\$0.00	\$1,590,594.20
Program Funds Drawdown	\$0.00	\$1,590,594.20
Program Income Drawdown	\$0.00	\$0.00
Program Income Received	\$0.00	\$0.00
Total Funds Expended	\$987.50	\$1,590,594.20
Houston-Galveston Area Council of Governments	\$987.50	\$1,590,594.20
Most Impacted and Distressed Expended	\$0.00	\$0.00
Match Contributed	\$0.00	\$0.00

#### **Activity Description:**

Contractor will construction fifty one (51) single family rental housing units of which 100% will be of Low to Moderate Income. Units are located on scattered sites throughout the HGAC area. Funds may be used for the rehabilitation, reconstruction, and new construction of damaged rental housing units. Contractor will ensure that all rehabilitated portions of the units meet all applicable local codes, rehabilitation standards, ordinances, including zoning ordinances and building codes, and the entire rehabilitated project complies with local health and safety codes, standards, and Housing Quality Standards (HQS) at project completion.

#### **Location Description:**

Construction shall take place around the Houston-Galveston County of Government (HGAC) area - scattered sites throughout the Houston-Galveston area.

#### **Activity Progress Narrative:**



	This Report Period	Cumulative Actual Total / Expected
	Total	Total
# of Properties	0	17/51
	This Report Period	Cumulative Actual Total / Expected

	This Report Period	Cumulative Actual Total / Expected
	Total	Total
# of Housing Units	0	17/51
# of Multifamily Units	0	0/0
# of Singlefamily Units	0	17/51

### **Beneficiaries Performance Measures**

	This Report Period		Cumula	Cumulative Actual Total / Expected			
	Low	Mod	Total	Low	Mod	Total	Low/Mod
# of Households	0	0	0	0/0	0/51	8/51	0.00
# Renter Households	0	0	0	0/0	0/51	0/51	0

## **Activity Locations**

No Activity Locations found.

# **Other Funding Sources Budgeted - Detail**

# No Other Match Funding Sources Found

**Other Funding Sources** 

No Other Funding Sources Found Total Other Funding Sources



# 72121034-Rental-LMI-MF-LRGVDC-GLO#12-500-000-6699

Activitiy Category:	Activity Status:
Affordable Rental Housing	Under Way
Project Number:	Project Title:
0004	HOUSING
Projected Start Date:	Projected End Date:
10/12/2012	12/31/2018
<b>Benefit Type:</b> Direct Benefit (Households)	Completed Activity Actual End Date:
National Objective:	Responsible Organization:
Low/Mod	LRGVDC

Overall	Apr 1 thru Jun 30, 2018	To Date
Total Projected Budget from All Sources	N/A	\$16,503,268.11
Total Budget	\$0.00	\$16,503,268.11
Total Obligated	\$0.00	\$16,503,268.11
Total Funds Drawdown	\$156,747.15	\$15,683,520.72
Program Funds Drawdown	\$156,747.15	\$15,683,520.72
Program Income Drawdown	\$0.00	\$0.00
Program Income Received	\$0.00	\$0.00
Total Funds Expended	\$1,292,151.99	\$15,683,520.72
LRGVDC	\$1,292,151.99	\$15,683,520.72
Most Impacted and Distressed Expended	\$0.00	\$0.00
Match Contributed	\$0.00	\$0.00

#### **Activity Description:**

The Subrecipient will construct one hundred fourteen (114) multi-family housing rental units for eligible applicants, of which one hundred percent (100%) are of low and moderate income, within specific site locations for the rehabilitation, reconstruction, and new construction of damaged rental housing units. The Subrecipient will ensure that all rehabilitated portions of the units meet all applicable local codes, rehabilitation standards, ordinances, including zoning ordinances and building codes, and the entire rehabilitated project complies with local health and safety codes, standards, and Housing Quality Standards (HQS) at project completion. Improvements shall address a failure to function caused by Hurricanes Dolly and Ike. (All Project Delivery funds from URS included in this activity.)

### **Location Description:**

Construction shall take place in the Lower Rio Grande Valley

### **Activity Progress Narrative:**



	This Report Period	<b>Cumulative Actual Total / Expected</b>
	Total	Total
# of Properties	0	0/0
Activity funds eligible for DREF	0	0/0

	This Report Period	Cumulative Actual Total / Expected
	Total	Total
# of Housing Units	0	241/114
# of Multifamily Units	0	241/114

### **Beneficiaries Performance Measures**

	This Report Period			Cumula	Cumulative Actual Total / Expected		
	Low	Mod	Total	Low	Mod	Total	Low/Mod
# of Households	0	0	0	0/0	210/212	241/212	87.14
# Renter Households	0	0	0	0/0	210/212	241/212	87.14

### **Activity Locations**

No Activity Locations found.

# **Other Funding Sources Budgeted - Detail**

# No Other Match Funding Sources Found

**Other Funding Sources** 

No Other Funding Sources Found Total Other Funding Sources



# 72121034-Rental-LMI-SF-LRGVDC-GLO#12-500-000-6699

Activitiy Category:	Activity Status:
Affordable Rental Housing	Under Way
Project Number:	Project Title:
0004	HOUSING
Projected Start Date:	Projected End Date:
10/12/2012	12/31/2018
<b>Benefit Type:</b> Direct Benefit (Households)	Completed Activity Actual End Date:
National Objective:	Responsible Organization:
Low/Mod	LRGVDC

Overall	Apr 1 thru Jun 30, 2018	To Date
Total Projected Budget from All Sources	N/A	\$1,622,527.23
Total Budget	\$0.00	\$1,622,527.23
Total Obligated	\$0.00	\$1,622,527.23
Total Funds Drawdown	\$0.00	\$1,318,074.69
Program Funds Drawdown	\$0.00	\$1,318,074.69
Program Income Drawdown	\$0.00	\$0.00
Program Income Received	\$0.00	\$0.00
Total Funds Expended	\$713.99	\$1,318,074.69
LRGVDC	\$713.99	\$1,318,074.69
Most Impacted and Distressed Expended	\$0.00	\$0.00
Match Contributed	\$0.00	\$0.00

#### **Activity Description:**

The Subrecipient will construct thirty-eight (38) single family housing rental units for eligible applicants, of which one hundred percent (100%) are of low and moderate income, within specifically defined locations for the rehabilitation, reconstruction, and new construction of damaged rental housing units in the County of Liberty. The Subrecipient will ensure that all rehabilitated portions of the units meet all applicable local codes, rehabilitation standards, ordinances, including zoning ordinances and building codes, and the entire rehabilitated project complies with local health and safety codes, standards, and Housing Quality Standards (HQS) at project completion. Improvements shall address a failure to function caused by Hurricanes Dolly and Ike.

### **Location Description:**

Construction shall take place in the area of Lower Rio Grande Valley

#### **Activity Progress Narrative:**

Salary Allocations

### **Accomplishments Performance Measures**

This Report Period

Total

Cumulative Actual Total / Expected Total



0

0/0

	This Report Period	Cumulative Actual Total / Expected
	Total	Total
# of Housing Units	0	24/38
# of Singlefamily Units	0	24/38

### **Beneficiaries Performance Measures**

		This Report Period		Cumula	Cumulative Actual Total / Expected		
	Low	Mod	Total	Low	Mod	Total	Low/Mod
# of Households	0	0	0	12/0	12/12	24/12	100.00
# Renter Households	0	0	0	12/0	12/12	24/12	100.00

# **Activity Locations**

No Activity Locations found.

# **Other Funding Sources Budgeted - Detail**

### No Other Match Funding Sources Found

#### **Other Funding Sources**

No Other Funding Sources Found Total Other Funding Sources



# 72121036-Rental-LMI-MF-SETRPC-GLO#12-504-000-6717

Activitiy Category:	Activity Status:
Affordable Rental Housing	Under Way
Project Number:	Project Title:
0004	HOUSING
Projected Start Date:	Projected End Date:
08/17/2012	12/31/2018
<b>Benefit Type:</b> Direct Benefit (Households)	Completed Activity Actual End Date:
National Objective:	Responsible Organization:
Low/Mod	Orange Housing Authority

Overall	Apr 1 thru Jun 30, 2018	To Date
Total Projected Budget from All Sources	N/A	\$10,015,511.74
Total Budget	\$0.00	\$10,015,511.74
Total Obligated	\$0.00	\$10,015,511.74
Total Funds Drawdown	\$0.00	\$10,015,511.74
Program Funds Drawdown	\$0.00	\$10,015,511.74
Program Income Drawdown	\$0.00	\$0.00
Program Income Received	\$0.00	\$0.00
Total Funds Expended	\$782.46	\$10,015,511.74
Orange Housing Authority	\$782.46	\$10,015,511.74
Most Impacted and Distressed Expended	\$0.00	\$0.00
Match Contributed	\$0.00	\$0.00

#### **Activity Description:**

Subrecipient intends to provide a rental housing program to include rehabilitation, reconstruction, and new construction activities for one hundred three (103) multi-family rental housing units, of which one hundred percent (100%) is for low and moderate income families. In addition, six hundred thirty two thousand dollars (\$632,000) will be used for demolition and clearance of the existing structures. Subrecipient will ensure that all rehabilitated portions of the units meet all applicable local codes, rehabilitation standards, ordinances, including zoning ordinances and building codes, and the entire rehabilitated project complies with local health and safety codes, standards, and Housing Quality Standards (HQS) at project completion.

### **Location Description:**

Construction shall take place in the City of Orange, Texas

### **Activity Progress Narrative:**



	This Report Period	<b>Cumulative Actual Total / Expected</b>
	Total	Total
# of Housing Units	0	138/103
# of Multifamily Units	0	138/103

#### **Beneficiaries Performance Measures**

	1	This Report Peri	iod	Cumula	tive Actual Tota	I / Expected	
	Low	Mod	Total	Low	Mod	Total	Low/Mod
# of Households	0	0	0	0/0	138/103	138/103	100.00
# Renter Households	0	0	0	0/0	138/103	138/103	100.00

### **Activity Locations**

No Activity Locations found.

## **Other Funding Sources Budgeted - Detail**

### No Other Match Funding Sources Found

#### **Other Funding Sources**

No Other Funding Sources Found Total Other Funding Sources



# 72121037-Rental-LMI-MF-HGAC-GLO#12-470-000-6634

Activitiy Category:	Activity Status:
Affordable Rental Housing	Under Way
Project Number:	Project Title:
0004	HOUSING
Projected Start Date:	Projected End Date:
09/01/2012	12/31/2018
<b>Benefit Type:</b> Direct Benefit (Households)	Completed Activity Actual End Date:
National Objective:	Responsible Organization:
Low/Mod	Baytown Housing Authority

Overall	Apr 1 thru Jun 30, 2018	To Date
Total Projected Budget from All Sources	N/A	\$1,414,697.96
Total Budget	\$0.00	\$1,414,697.96
Total Obligated	\$0.00	\$1,414,697.96
Total Funds Drawdown	\$0.00	\$10,557.96
Program Funds Drawdown	\$0.00	\$10,557.96
Program Income Drawdown	\$0.00	\$0.00
Program Income Received	\$0.00	\$0.00
Total Funds Expended	\$743.76	\$10,557.96
Baytown Housing Authority	\$743.76	\$10,557.96
Most Impacted and Distressed Expended	\$0.00	\$0.00
Match Contributed	\$0.00	\$0.00

#### **Activity Description:**

Subrecipient will provide a rental housing program to include rehabilitation, reconstruction and new construction activities for two hundred eight (208) households. The Subrecipient will ensure that all rehabilitated portions of the units meet all applicable local codes, rehabilitation standards, ordinances, including zoning ordinances and building codes, and the entire rehabilitated project complies with local health and safety codes, standards, and Housing Quality Standards (HQS) at project completion.

#### **Location Description:**

Construction shall take place in the area of Baytown - Citywide in areas affected by Hurricanes Dolly and Ike.

#### **Activity Progress Narrative:**

Salary Allocations

### **Accomplishments Performance Measures**

	This Report Period	<b>Cumulative Actual Total / Expected</b>
	Total	Total
# of Properties	0	2/5



	This Report Period	<b>Cumulative Actual Total / Expected</b>
	Total	Total
# of Housing Units	0	56/208
# of Multifamily Units	0	56/208

#### **Beneficiaries Performance Measures**

	٦	This Report Per	iod	Cumula	tive Actual Tota	I / Expected	
	Low	Mod	Total	Low	Mod	Total	Low/Mod
# of Households	0	0	0	0/0	0/208	0/208	0
# Renter Households	0	0	0	0/0	0/208	0/208	0

# **Activity Locations**

No Activity Locations found.

### **Other Funding Sources Budgeted - Detail**

# No Other Match Funding Sources Found

#### **Other Funding Sources**

No Other Funding Sources Found Total Other Funding Sources



# 72121037-Rental-LMI-Subsidized-MF-HGAC-GLO#12-470-000-6634

Activitiy Category:	Activity Status:
Affordable Rental Housing	Under Way
Project Number:	Project Title:
0004	HOUSING
Projected Start Date:	Projected End Date:
06/22/2012	12/31/2018
Benefit Type: Direct Benefit (Households)	Completed Activity Actual End Date:
National Objective:	Responsible Organization:
Low/Mod	Baytown Housing Authority

Overall	Apr 1 thru Jun 30, 2018	To Date
Total Projected Budget from All Sources	N/A	\$8,223,013.28
Total Budget	\$0.00	\$8,223,013.28
Total Obligated	\$0.00	\$8,223,013.28
Total Funds Drawdown	\$0.00	\$4,479,009.28
Program Funds Drawdown	\$0.00	\$4,479,009.28
Program Income Drawdown	\$0.00	\$0.00
Program Income Received	\$0.00	\$0.00
Total Funds Expended	\$743.76	\$4,479,009.28
Baytown Housing Authority	\$743.76	\$4,479,009.28
Most Impacted and Distressed Expended	\$0.00	\$0.00
Match Contributed	\$0.00	\$0.00

#### **Activity Description:**

The Subrecipient will offer housing assistance to one hundred (100) eligible low-income families households within specific site locations.

The first step to obtaining federal housing assistance is determining eligibility. Generally, eligibility is based on annual income, disability, age, and legal status in the U.S. The income limit is set by HUD, although eligibility is determined by the public housing agencies (PHA or HA). An elderly person or a disabled individual has an increased chance of receiving aid since they are less likely to have high income sources. Furthermore, it is necessary that the applicant be either a U.S. citizen or possess eligible immigration status. Eligibility for housing assistance is re-examined annually. An individual or a family continues to receive assistance as long as circumstances qualify them for the assistance. Generally, leases are for a period of one year, so after the lease period is up, a family may either qualify for another year of assistance, or lose its eligibility.

### **Location Description:**

Construction shall take place in the Baytown Housing Authority

### **Activity Progress Narrative:**



	This Report Period	Cumulative Actual Total / Expected
	Total	Total
# of Housing Units	0	0/100
# of Multifamily Units	0	0/100

### **Beneficiaries Performance Measures**

	Thi	is Report Period		Cumulative	Actual Total / Ex	cpected	
	Low	Mod	Total	Low	Mod	Total	Low/Mod
# of Households	0	0	0	0/100	0/0	0/100	0
# Renter Households	0	0	0	0/100	0/0	0/100	0

### **Activity Locations**

No Activity Locations found.

### **Other Funding Sources Budgeted - Detail**

### No Other Match Funding Sources Found

#### **Other Funding Sources**

No Other Funding Sources Found Total Other Funding Sources



# 72121038-Rental-LMI-MF-HGAC-GLO#12-472-000-6636

Activitiy Category:	Activity Status:
Affordable Rental Housing	Under Way
Project Number:	Project Title:
0004	HOUSING
Projected Start Date:	Projected End Date:
09/25/2012	12/31/2018
Benefit Type: Direct Benefit (Households)	Completed Activity Actual End Date:
National Objective:	Responsible Organization:
Low/Mod	Houston Housing Authority

Overall	Apr 1 thru Jun 30, 2018	To Date
Total Projected Budget from All Sources	N/A	\$15,093,814.87
Total Budget	\$0.00	\$15,093,814.87
Total Obligated	\$0.00	\$15,093,814.87
Total Funds Drawdown	\$0.00	\$7,626,112.87
Program Funds Drawdown	\$0.00	\$7,626,112.87
Program Income Drawdown	\$0.00	\$0.00
Program Income Received	\$0.00	\$0.00
Total Funds Expended	\$617.99	\$7,626,112.87
Houston Housing Authority	\$617.99	\$7,626,112.87
Most Impacted and Distressed Expended	\$0.00	\$0.00
Match Contributed	\$0.00	\$0.00

#### **Activity Description:**

Contractor will construct multi family rental units for two hundred eleven (211) households of which one hundred percent (100%) are for Low to Moderate Income. Funds may be used for the rehabilitation, reconstruction, and new construction of damaged rental housing units. Subrecipient will ensure that all rehabilitated portions of the units meet all applicable local codes, rehabilitation standards, ordinances, including zoning ordinances and building codes, and the entire rehabilitated project complies with local health and safety codes, standards, and Housing Quality Standards (HQS) at project completion.

#### **Location Description:**

Construction shall take place in the area of Kelly II and the N. Main at the Crosstimbers project in Houston, Texas.

#### **Activity Progress Narrative:**

Salary Allocations

#### **Accomplishments Performance Measures**

This Report Period Total Cumulative Actual Total / Expected Total



0

0/2

	This Report Period	Cumulative Actual Total / Expected
	Total	Total
# of Housing Units	0	0/211
# of Multifamily Units	0	0/211

### **Beneficiaries Performance Measures**

		This Report Per	riod	Cumula	tive Actual Tota	I / Expected	
	Low	Mod	Total	Low	Mod	Total	Low/Mod
# of Households	0	0	0	0/0	0/110	0/211	0
# Renter Households	0	0	0	0/0	0/110	0/211	0

# **Activity Locations**

No Activity Locations found.

# **Other Funding Sources Budgeted - Detail**

# No Other Match Funding Sources Found

#### **Other Funding Sources**

No Other Funding Sources Found Total Other Funding Sources



# 72121038-Rental-LMI-MF-Demo HGAC-GLO#12-472-000-6636

Activitiy Category:	Activity Status:
Affordable Rental Housing	Under Way
Project Number:	Project Title:
0004	HOUSING
Projected Start Date:	Projected End Date:
09/25/2012	12/31/2018
Benefit Type: Direct Benefit (Households)	Completed Activity Actual End Date:
National Objective:	Responsible Organization:
Low/Mod	Houston Housing Authority

Overall	Apr 1 thru Jun 30, 2018	To Date
Total Projected Budget from All Sources	N/A	\$1,611,042.17
Total Budget	\$0.00	\$1,611,042.17
Total Obligated	\$0.00	\$1,611,042.17
Total Funds Drawdown	\$0.00	\$11,042.17
Program Funds Drawdown	\$0.00	\$11,042.17
Program Income Drawdown	\$0.00	\$0.00
Program Income Received	\$0.00	\$0.00
Total Funds Expended	\$617.99	\$11,042.17
Houston Housing Authority	\$617.99	\$11,042.17
Most Impacted and Distressed Expended	\$0.00	\$0.00
Match Contributed	\$0.00	\$0.00

### **Activity Description:**

Demolition and new construction of damaged rental housing untis.

### **Location Description:**

Demolition of Wilmington Place

#### **Activity Progress Narrative:**

Salary Allocations

### **Accomplishments Performance Measures**

	This Report Period	Cumulative Actual Total / Expected
	Total	Total
# of Properties	0	0/1



	This Report Period	<b>Cumulative Actual Total / Expected</b>
	Total	Total
# of Housing Units	0	0/148
# of Multifamily Units	0	0/148

#### **Beneficiaries Performance Measures**

	1	This Report Per	iod	Cumula	tive Actual Tota	I / Expected	
	Low	Mod	Total	Low	Mod	Total	Low/Mod
# of Households	0	0	0	0/0	0/148	0/148	0
# Renter Households	0	0	0	0/0	0/148	0/148	0

# **Activity Locations**

No Activity Locations found.

### **Other Funding Sources Budgeted - Detail**

# No Other Match Funding Sources Found

#### **Other Funding Sources**

No Other Funding Sources Found Total Other Funding Sources



# 72121039-Rental-LMI-MF-GHA-GLO#13-320-000-7621

#### Activitiy Category:

Affordable Rental Housing **Project Number:** 0004 **Projected Start Date:** 04/25/2013

Benefit Type: Direct Benefit (Households)

National Objective: Low/Mod Activity Status: Under Way Project Title: HOUSING Projected End Date: 12/31/2018 Completed Activity Actual End Date:

Responsible Organization:

Galveston Housing Authority

Overall	Apr 1 thru Jun 30, 2018	To Date
Total Projected Budget from All Sources	N/A	\$73,173,867.15
Total Budget	\$0.00	\$73,173,867.15
Total Obligated	\$0.00	\$65,035,389.43
Total Funds Drawdown	\$137,250.00	\$63,920,596.89
Program Funds Drawdown	\$137,250.00	\$63,898,276.07
Program Income Drawdown	\$0.00	\$22,320.82
Program Income Received	\$66,962.46	\$169,168.32
Total Funds Expended	\$283,079.45	\$63,920,596.89
Galveston Housing Authority	\$283,079.45	\$43,033,063.06
Most Impacted and Distressed Expended	\$0.00	\$0.00
Match Contributed	\$0.00	\$0.00

#### **Activity Description:**

The Sub-recipient will provide a rental housing program to include rehabilitation, reconstruction and/or new construction activities for two hundred eighty-two (282) housing units in two developments at a not-to-exceed total amount of forty-five million six hundred fifty-three thousand three hundred thirty-three dollars (\$45,653,333), and each development will meet the LMI National Objective of fifty-one percent (51%) of the units being leased to low and moderate income tenants. Project Delivery and Administration costs shall not exceed five million four hundred ninety-four thousand four hundred dollars (\$5,494,400) or twelve percent (12%) of the total grant award. All of the units in these two housing communities will contain comparable amenities and the unit floor plans and construction materials will be indistinguishable amongst the various income levels. The Cedar Terrace and Magnolia Homes developments must produce tenant integration through a combination of public housing/Section 8 and market rate units. The total units in each development shall be no more than forty-nine percent (49%) market rate and fifty-one percent (51%) public housing/Section 8 units. The units will be interspersed so that no grouping of income types occurs and the public housing/Section 8 units will "float" throughout the developments.

#### **Location Description:**

Construction shall take place at two developments located at the Cedar Terrace (Cedars at Carver Park) site, which consists of 5.85 acres and will include one hundred twenty-two (122) units, and the second development is the Magnolia Homes (Villas on the Strand) site which also consists of 5.85 acres and will include one hundred sixty (160) units in the City of Galveston.



#### **Activity Progress Narrative:**

Salary Allocations

### **Accomplishments Performance Measures**

	This Report Period	<b>Cumulative Actual Total / Expected</b>
	Total	Total
# of Properties	0	2/2
	This Report Period	Cumulative Actual Total / Expected
	This Report Period Total	Cumulative Actual Total / Expected Total
# of Housing Units		

### **Beneficiaries Performance Measures**

		This Report Period		Cumula	<b>Cumulative Actual Total / Expected</b>		
	Low	Mod	Total	Low	Mod	Total	Low/Mod
# of Households	0	0	0	0/0	169/169	282/282	59.93
# Renter Households	0	0	0	0/0	169/169	282/282	59.93

# **Activity Locations**

No Activity Locations found.

# **Other Funding Sources Budgeted - Detail**

# No Other Match Funding Sources Found

#### **Other Funding Sources**

No Other Funding Sources Found Total Other Funding Sources





# 72121040-Rental-LMI-MF-HGAC-GLO#13-446-000-7915

Activitiy Category:	Activity Status:
Affordable Rental Housing	Under Way
Project Number:	Project Title:
0004	HOUSING
Projected Start Date:	Projected End Date:
09/01/2013	12/31/2018
<b>Benefit Type:</b> Direct Benefit (Households)	Completed Activity Actual End Date:
National Objective:	Responsible Organization:
Low/Mod	Harris County Housing Authority

Overall	Apr 1 thru Jun 30, 2018	To Date
Total Projected Budget from All Sources	N/A	\$14,676,046.59
Total Budget	\$0.00	\$14,676,046.59
Total Obligated	\$0.00	\$14,676,046.59
Total Funds Drawdown	\$0.00	\$7,269,754.02
Program Funds Drawdown	\$0.00	\$7,269,754.02
Program Income Drawdown	\$0.00	\$0.00
Program Income Received	\$0.00	\$0.00
Total Funds Expended	\$1,656.48	\$7,269,754.02
Harris County Housing Authority	\$1,656.48	\$7,269,754.02
Most Impacted and Distressed Expended	\$0.00	\$0.00
Match Contributed	\$0.00	\$0.00

#### **Activity Description:**

The Subrecipient will construct two hundred (200) multi-family rental units within two separate locations for the rehabilitation, reconstruction and/or new construction of damaged rental housing units for eligible applicants, of which one hundred percent (100%) are of low and moderate income. Subrecipient must ensure that all rehabilitated portions of the units meet all applicable local codes, rehabilitation standards, ordinances, including zoning ordinances and building codes and the entire rehabilitated project complies with local health and safety codes and standards, and Housing Quality Standards (HQS) at project completion. Improvements shall address a failure to function caused by Hurricanes Dolly and Ike.

### **Location Description:**

Construction shall take place in Harris Countywide within two separate locations, the Fenix Estates and the Retreat at Westlock developments.

#### **Activity Progress Narrative:**



	This Report Period	Cumulative Actual Total / Expected
	Total	Total
# of Properties	0	0/2
	This Report Period	Cumulative Actual Total / Expected
	Total	Total
# of Housing Units	0	0/200

0

#### **Beneficiaries Performance Measures**

	This Report Period		Cumula	Cumulative Actual Total / Expected			
	Low	Mod	Total	Low	Mod	Total	Low/Mod
# of Households	0	0	0	0/0	0/200	0/200	0
# Renter Households	0	0	0	0/0	0/200	0/200	0

## **Activity Locations**

# of Multifamily Units

No Activity Locations found.

# **Other Funding Sources Budgeted - Detail**

# No Other Match Funding Sources Found

#### **Other Funding Sources**

No Other Funding Sources Found Total Other Funding Sources Amount

0/200

# Monitoring, Audit, and Technical Assistance

Event Type	This Report Period	To Date
Monitoring, Audits, and Technical Assistance	0	163
Monitoring Visits	0	14
Audit Visits	0	0
Technical Assistance Visits	0	149
Monitoring/Technical Assistance Visits	0	0
Report/Letter Issued	0	14

