Action Plan

Grantee: Texas - GLO

Grant: P-17-TX-48-HIM1

Total Budget:

Status:	Submitted - Await for Review			
Grant Number	LOCCS Authorized Amount	Grant Award Amount	Estimated PI/RL Funds	Total Budget
B-17-DM-48-0001	\$ 5,024,215,000.00	\$ 5,024,215,000.00	\$ 0.00	\$ 5,024,215,000.00
B-18-DP-48-0001	\$ 652,175,000.00	\$ 652,175,000.00	\$ 0.00	\$ 652,175,000.00
<u>Total:</u>	\$ 5,676,390,000.00	\$ 5,676,390,000.00	\$ 0.00	\$ 5,676,390,000.00

Funding Sources

No Funding Sources Found

Narratives

Disaster Damage:

In 2017, communities that had not yet had a chance to fully recover from the 2015 and 2016 floods were impacted again. Hurricane Harvey, a regenerated tropical depression, made landfall on August 25, 2017, as a Category 4 hurricane, bringing with it extreme wind gusts and, in some places, up to 60 inches of rain in 5 days. The hurricane caused catastrophic flooding and at least 82 human fatalities,due in part to the weather system stalling over the Texas coast. The windspeeds recorded over South Texas may have been underestimated, especially near the coast and close to the eyewall of Hurricane Harvey, as many observation stations were disabled prior to landfall of the eye of the hurricane; however, a peak wind gust of 150 mph was reported near Rockport.

Hurricane Harvey made landfall twice and is viewed by many as three separate events: the initial landfall in Aransas County; unprecedented rainfall in the Houston metroplex and surrounding areas; and the second landfall on August 29, 2017, in southeast Texas near the cities of Orange, Beaumont, and Port Arthur. These events caused not only wind damage but also widespread flooding.

The 49 CDBG-DR eligible counties affected by Hurricane Harvey cover 15 percent or 39,496 square miles of land area in the state and contain approximately 32 percent of the state's population. The land area affected is roughly the size of the state of Kentucky.7 Nearly 8.9 million Texans live in the affected counties.

The two catastrophic characteristics of Hurricane Harvey: (1) hurricane-force winds and (2) a slow-moving storm bringing historic rainfall and flooding.

By the time the rain stopped, Hurricane Harvey had dumped almost a year's worth of rainfall in just a few days. So much rain fell during the hurricane that the National Weather Service had to update the color charts on their graphics in order to effectively map it. Two additional shades of purple were added to represent rainfall totals for 20-30 inches and "greater than 40 inches" ranges.



Recovery Needs:

Recognizing the state's long and well-documented history of flooding, hurricanes, wildfires, and droughts, as well as its ongoing efforts to mitigate future disaster effects in its most vulnerable Page 17 of 213 areas, the GLO continues its commitment to rebuilding while prioritizing resiliency. In assessing unmet needs, it is important to consider the additional costs of safeguarding housing and community infrastructure investments from future disasters. As such, Texas will not only assess projects and consider state-run programs that replace or repair lost property but will also seek to invest resources in efforts that promise to mitigate damage from a wide range future disaster types. Although this can increase costs initially, mitigating efforts can greatly reduce the cost of future damages by a ratio of 6:1. The success of this long-term recovery practice was seen firsthand during Hurricane Harvey. Resilient-enhanced projects from previous CDBG-DR efforts suffered less damage from Hurricane Harvey: construction projects designed to prevent future flooding, mitigate further loss, and decrease evacuation times.

Single family home resiliency solutions are expected to add approximately 10 to 15 percent to the total cost per home; multi-family resiliency solutions add 15 to 20 percent to the total cost per project; and infrastructure resiliency solutions add 15 to 20 percent to the total cost per project. Resiliency solutions are varied and dependent on the respective area's Threat and Hazard Identification and Risk Assessment (THIRA).

Single family home resiliency solutions may include elevating the first floor of habitable area; breakaway ground floor walls; reinforced roofs; storm shutters; use of ENERGY STAR appliances and fixtures; and mold and mildew resistant products. Multi-family resiliency solutions include elevation; retention basins; fire-safe landscaping; firewalls; and landscaped floodwalls.

Buyout programs support hazard mitigation, floodplain management goals, and resiliency by removing homeowners from the floodplain, thus eliminating vulnerability to future flooding situations. After homes are purchased, the structures are demolished or relocated. The land reverts to a natural floodplain, converts into a retention area, or is retained as green space for recreational purposes. The buyout option serves multiple objectives and provides a resiliency option versus rebuilding within a floodplain. Buyouts help prevent repetitive loss and extreme risk to human health and safety. Buyouts conducted sooner rather than later prevent homeowners from making repairs and investing funds in properties that they then may not want to sell.

Project Summary

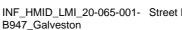
Project #	Project Title	Grantee Activity #	Activity Title	Grantee Program
0001	Administration	ADMIN[INF PD HOLDING]	Administration	
		ADMIN[LBAP PD HOLDING]		
		ADMINISTRATION		
		HCADMIN_DA_NA_19-147- 002-B490 HouADMIN DA NA 21-134-	HOLL Administration	
		000-C788	1100 /tallilliotration	
0002	Planning	HCPLAN_DA_NA_19-147- 002-B490	Harris County Planning	
		HouPLN_DA_NA_21-134- 000-C788	HOU Planning	
		PLANNING	State Planning	
0003	City of Houston	HouBP_DA_LMI_21-134-000- C788_ACQ	HOU Buyout	
		HouBP_DA_LMI_21-134-000- C788 RA	HOU Relocation Assistance	
		HouERP_DA_LMI_21-134- 000-C788	HOU Economic Revitalization	
		HouHBAP_DA_LMI_21-134- 000-C788	HOU Homebuyer Assistance	
		HouHBAP_DA_UN_21-134- 000-C788		
		HouHoAP[CM]_DA_LMI_21-	HOU HAP City Managed	
		134-000-C788	Rehab. and Recon.	
		HouHoAP[CM]_DA_UN_21- 134-000-C788		
		HouHoAP[Reimb]_DA_LMI_2 1-134-000-C788	HOU HAP Reimbursement	
		HouHoAP[Reimb]_DA_UN_2 1-134-000-C788		



HouMFRP_DA_LMI_21-134- HOU Multifamily Rental 000-C788 HouPS_DA_LMI_21-134-000- HOU Public Services C788 HouSFDP_DA_LMI_21-134- HOU Single Family Development 000-C788 HouSRP_DA_LMI_21-134-**HOU Small Rental** 000-C788 HouSRP_DA_LMI_21-134-**HOU Relocation Assistance** 000-C788_RA 0004 Harris County HCARP_DA_LMI_19-147-HC Affordable Rental Program 002-B490 HCARP_DA_LMI_19-147-002-B490_PS HCBP_DA_LMH_19-147-HC Buyout & Acquisition 002-B490_HA HCBP_DA_LMHI_19-147-002-B490 HI HCBP_DA_LMHI_19-147-002-B490_RA HCBP_DA_LMI_19-147-002-B490_ACQ HCBP_DA_UN_19-147-002-B490_HA HCComBP_DA_LMI_19-147- HC Commercial Buyout 002-B490_ACQ HCComBP_DA_LMI_19-147-002-B490_RA HCCompApp_DA_LMI_19-Flood and Drainage Facilities 147-002-B490_F&D HCCompApp_DA_LMI_19-**Public Facilities** 147-002-B490_PF HCCompApp_DA_LMI_19-**Public Services** 147-002-B490_PS HCCompApp_DA_LMI_19-Sewer Facilities 147-002-B490_SF HCCompApp_DA_UN_19-Flood and Drainage 147-002-B490_F&D HCHAP_DA_LMI_19-147-HC HAP 002-B490 HCHAP DA LMI 19-147-002-B490_PS HCHAP_DA_UN_19-147-002-B490 HCHAP_DA_UN_19-147-002-B490_PS HCHRP_DA_LMI_19-147-**HC** Reimbursement 002-B490 HCHRP_DA_UN_19-147-002-B490 Flood and Drainage Facilities HCMOD_DA_LMI_19-147-002-B490_F&D HCMOD_DA_LMI_19-147-**Public Facilities** 002-B490_PF HCMOD_DA_LMI_19-147-Sewer Facilities 002-B490_SF HCMOD_DA_UN_19-147-Flood and Drainage 002-B490_F&D HCMOD_DA_UN_19-147-**Public Facilities** 002-B490_PF HCPS_DA_LMI_19-147-002- Public Services B490 HCSFNC_DA_LMI_19-147-HC Single Family New 002-B490 Construction 0005 Homeowner Assistance Program HAP[AACOG]_SMID_LMI HAP - AACOG HAP[AACOG]_SMID_UN HAP[BVCOG]_SMID_LMI HAP - BVCOG HAP[BVCOG]_SMID_UN HAP[CAPCOG]_HMID_LMI HAP - CAPCOG



HAP[CAPCOG]_SMID_LMI HAP[CAPCOG]_SMID_UN HAP[CBCOG] HMID LMI HAP - CBCOG HAP[CBCOG]_HMID_UN HAP[CBCOG]_SMID_LMI HAP[CBCOG]_SMID_UN HAP[DETCOG]_HMID_LMI HAP - DETCOG HAP[DETCOG]_HMID_UN HAP[DETCOG]_SMID_LMI HAP[DETCOG]_SMID_UN HAP[GCRPC]_HMID_LMI HAP - GCRPC HAP[GCRPC]_HMID_UN HAP[GCRPC]_SMID_LMI HAP[GCRPC]_SMID_UN HAP[HGAC]_HMID_LMI HAP - HGAC HAP[HGAC]_HMID_UN HAP[HGAC]_SMID_LMI HAP[HGAC]_SMID_UN HAP[PUBLIC HAP - PUBLIC SERVICES SERVICES]_HMID_LMI **HAP[PUBLIC** SERVICES]_SMID_LMI HAP[SETRPC]_HMID_LMI HAP - SETRPC HAP[SETRPC]_HMID_UN **INF**[Subrecipient Reserve] Local Infrastructure Program INF_HMID_LMB_20-065-136- Buyout Program C491_MontgomeryCounty_A CQ INF_HMID_LMH_20-065-Buyout Program -136-Homeownership Assistance C491_MontgomeryCounty_H INF HMID LMH 20-065-**Buyout Program - Relocation** 136-Assistance C491_MontgomeryCounty_R INF_HMID_LMHI_20-065-Acquisition - Housing 092-C257_FortBendCounty Incentives INF_HMID_LMHI_20-065-**Buyout Program - Housing** 136-Incentives C491_MontgomeryCounty_HI INF_HMID_LMI_20-065-001- Street Improvements



INF_HMID_LMI_20-065-003- Sewer Facilities B965 Liberty INF_HMID_LMI_20-065-004-

B995_Sinton

INF_HMID_LMI_20-065-006- Flood and Drainage Facilities C004_GalvestonCounty

C010_ChambersCounty

INF_HMID_LMI_20-065-007- Sewer Facilities

INF_HMID_LMI_20-065-008- Flood and Drainage Facilities

C011_lowaColony INF_HMID_LMI_20-065-009-C022_Cleveland_F&D



0006

Local Infrastructure Program

INF_HMID_LMI_20-065-009- Sewer Facilities C022_Cleveland_SF INF_HMID_LMI_20-065-010-C027_Conroe INF_HMID_LMI_20-065-013- Street Improvements C049_JasperCounty INF_HMID_LMI_20-065-014- Sewer Facilities C053_Shepherd INF_HMID_LMI_20-065-017-C058_Anahuac INF_HMID_LMI_20-065-018- Street Improvements C064_PolkCounty INF_HMID_LMI_20-065-022-C079_EastBernard INF_HMID_LMI_20-065-024- Sewer Facilities C083 Angleton INF_HMID_LMI_20-065-025-C086_Mathis INF_HMID_LMI_20-065-026- Flood and Drainage Facilities C093_SantaFe_F&D INF_HMID_LMI_20-065-026- Street Improvements C093_SantaFe_SI INF_HMID_LMI_20-065-027-C092 Nome INF_HMID_LMI_20-065-028- Water Facilities C091_FayetteCounty INF_HMID_LMI_20-065-029- Flood and Drainage Facilities C096_Dickinson INF_HMID_LMI_20-065-031-C101_Jasper INF_HMID_LMI_20-065-034- Sewer Facilities C113_Pinehurst_SF INF_HMID_LMI_20-065-034- Street Improvements C113 Pinehurst SI INF_HMID_LMI_20-065-037-C118_Brookside INF_HMID_LMI_20-065-039-C120_Groves_SI INF_HMID_LMI_20-065-040- Sewer Facilities C121_Woodloch INF_HMID_LMI_20-065-042- Flood and Drainage Facilities C128_Hitchcock_F&D INF_HMID_LMI_20-065-042- Sewer Facilities C128_Hitchcock_SF INF_HMID_LMI_20-065-043- Street Improvements C129_Liverpool INF_HMID_LMI_20-065-045- Flood and Drainage Facilities C131_HolidayLakes INF_HMID_LMI_20-065-046- Sewer Facilities C138_Rosenberg INF_HMID_LMI_20-065-049- Street Improvements C156_China INF_HMID_LMI_20-065-050- Sewer Facilities C158_Freeport INF_HMID_LMI_20-065-054- Flood and Drainage Facilities C164_Fulton INF_HMID_LMI_20-065-055-C165_Victoria INF_HMID_LMI_20-065-057-C169_Refugio_F&D INF_HMID_LMI_20-065-057- Sewer Facilities C169_Refugio_SF INF_HMID_LMI_20-065-057- Street Improvements C169_Refugio_SI INF_HMID_LMI_20-065-057- Water Facilities C169_Refugio_WF INF_HMID_LMI_20-065-060- Public Facilities C175_Alvin_PF INF_HMID_LMI_20-065-060- Sewer Facilities C175_Alvin_SF INF_HMID_LMI_20-065-060- Water Facilities C175_Alvin_WF



INF_HMID_LMI_20-065-061- Sewer Facilities C176_WestColumbia INF HMID LMI 20-065-062- Street Improvements C180_WallerCounty INF_HMID_LMI_20-065-064- Flood and Drainage Facilities C182_CalhounCounty_F&D INF_HMID_LMI_20-065-064- Public Facilities C182_CalhounCounty_PF INF_HMID_LMI_20-065-066-C192_Robstown INF_HMID_LMI_20-065-068- Street Improvements C194_Bayside INF_HMID_LMI_20-065-069- Flood and Drainage Facilities C195 Lumberton INF_HMID_LMI_20-065-070- Street Improvements C196_Woodsboro INF_HMID_LMI_20-065-071- Flood and Drainage Facilities C198_PortLavaca_F&D INF_HMID_LMI_20-065-071- Street Improvements C198_PortLavaca_SI INF_HMID_LMI_20-065-072- Flood and Drainage Facilities C199_VillageofJonesCreek INF_HMID_LMI_20-065-073- Sewer Facilities C200_Kirbyville INF_HMID_LMI_20-065-077- Flood and Drainage Facilities C219_MissouriCity INF_HMID_LMI_20-065-078-C221_SanPatricioCounty INF_HMID_LMI_20-065-080- Sewer Facilities C233_Richwood INF_HMID_LMI_20-065-081- Flood and Drainage Facilities C234_Wharton INF_HMID_LMI_20-065-082- Street Improvements C235_PattonVillage INF_HMID_LMI_20-065-083- Flood and Drainage Facilities C236_TexasCity INF_HMID_LMI_20-065-084- Water Facilities C243 PortNeches INF_HMID_LMI_20-065-086- Flood and Drainage Facilities C247_Ingleside INF_HMID_LMI_20-065-087- Sewer Facilities C248_TylerCounty_SF INF_HMID_LMI_20-065-087- Street Improvements C248_TylerCounty_SI INF_HMID_LMI_20-065-087- Water Facilities C248_TylerCounty_WF INF_HMID_LMI_20-065-088- Sewer Facilities C249_SourLake_SF INF_HMID_LMI_20-065-088- Street Improvements C249_SourLake_SI INF_HMID_LMI_20-065-090- Flood and Drainage Facilities C252_Rockport INF_HMID_LMI_20-065-091- Public Facilities C254_NuecesCounty_PF INF_HMID_LMI_20-065-091- Street Improvements C254_NuecesCounty_SI INF_HMID_LMI_20-065-092- Acquisition General C257_FortBendCounty_ACQ INF_HMID_LMI_20-065-092- Flood and Drainage Facilities C257_FortBendCounty_F&D



INF_HMID_LMI_20-065-093- Street Improvements C261_SanJacintoCounty INF HMID_LMI_20-065-094- Flood and Drainage Facilities C262_VictoriaCounty_F&D INF_HMID_LMI_20-065-094- Street Improvements C262_VictoriaCounty_SI INF HMID LMI 20-065-095-C264_LibertyCounty INF_HMID_LMI_20-065-097-C269_Taft INF_HMID_LMI_20-065-098- Flood and Drainage C270_AransasCounty_F&D INF_HMID_LMI_20-065-098- Street Improvements C270_AransasCounty_SI INF_HMID_LMI_20-065-101-C274 NewtonCounty INF_HMID_LMI_20-065-102- Flood and Drainage Facilities C275_Silsbee INF_HMID_LMI_20-065-105-C287_LaMarque INF_HMID_LMI_20-065-106-C288_Pearland INF_HMID_LMI_20-065-107-C294_WhartonCounty_F&D INF_HMID_LMI_20-065-107- Sewer Facilities C294_WhartonCounty_SF INF_HMID_LMI_20-065-109- Flood and Drainage Facilities C303_AransasPass_F&D INF HMID LMI 20-065-109- Sewer Facilities C303_AransasPass_SF INF_HMID_LMI_20-065-110- Flood and Drainage Facilities C306_RefugioCounty_F&D INF_HMID_LMI_20-065-110- Public Facilities C306_RefugioCounty_PF INF HMID LMI 20-065-110- Sewer Facilities C306_RefugioCounty_SF INF_HMID_LMI_20-065-110- Street Improvements C306_RefugioCounty_SI INF HMID LMI 20-065-110- Water Facilities C306_RefugioCounty_WF INF_HMID_LMI_20-065-113- Flood and Drainage Facilities C310_Baytown INF_HMID_LMI_20-065-114- Sewer Facilities C313_Gregory INF_HMID_LMI_20-065-115- Flood and Drainage Facilities C366_Austwell_F&D INF_HMID_LMI_20-065-115- Public Facilities C366_Austwell_PF INF_HMID_LMI_20-065-115- Sewer Facilities C366_Austwell_SF INF_HMID_LMI_20-065-115- Water Facilities C366 Austwell WF INF_HMID_LMI_20-065-117- Street Improvements C378 PlumGrove INF_HMID_LMI_20-065-118- Flood and Drainage Facilities C388_BrazoriaCounty INF HMID LMI 20-065-119-C390_WestOrange_F&D



INF_HMID_LMI_20-065-119- Public Facilities C390_WestOrange_PF INF HMID LMI 20-065-119- Sewer Facilities C390_WestOrange_SF INF_HMID_LMI_20-065-119- Street Improvements C390_WestOrange_SI INF_HMID_LMI_20-065-120- Flood and Drainage Facilities C407_Vidor_F&D INF_HMID_LMI_20-065-120- Street Improvements C407_Vidor_SI INF_HMID_LMI_20-065-121- Flood and Drainage Facilities C408_JeffersonCounty_F&D INF_HMID_LMI_20-065-123- Street Improvements C430_MatagordaCounty_SI INF_HMID_LMI_20-065-127- Sewer Facilities C438_Danbury INF_HMID_LMI_20-065-135-C481_MontBelvieu INF_HMID_LMI_20-065-136- Flood and Drainage C491_MontgomeryCounty_F &D INF_HMID_LMI_20-065-140-C594_Orange_F&D INF_HMID_LMI_20-065-140- Public Facilities C594_Orange_PF INF_HMID_LMI_20-065-142- Flood and Drainage C782_PortArthur_F&D INF_HMID_LMI_20-065-144- Water Facilities C843 Beaumont WF INF_HMID_LMI_20-065-145- Flood and Drainage C857_HardinCounty_F&D INF_HMID_LMI_20-065-145- Public Facilities C857_HardinCounty_PF INF_HMID_LMI_20-065-145- Street Improvements C857_HardinCounty_SI INF_HMID_LMI_20-065-146- Flood and Drainage C865_RoseCity_F&D INF_HMID_LMI_20-065-152- Sewer Facilities C921_Kountze_SF INF_HMID_LMI_20-065-152- Street Improvements C921_Kountze_SI INF_HMID_NA_20-065-098- Planning Study C270_AransasCounty_PLAN INF_HMID_NA_20-065-107-C294_WhartonCounty_PLAN INF_HMID_NA_20-065-120-C407_Vidor_PLAN INF_HMID_NA_20-065-121-C408_JeffersonCounty_PLA INF_HMID_SB_20-065-120- Clearance and Demolition C407_Vidor_C&D INF_HMID_UN_20-065-013- Street Improvements C049_JasperCounty INF_HMID_UN_20-065-027-C092_Nome INF_HMID_UN_20-065-029- Flood and Drainage Facilities C096_Dickinson INF_HMID_UN_20-065-039- Sewer Facilities C120_Groves_SF



INF_HMID_UN_20-065-039- C120_Groves_SI INF_HMID_UN_20-065-049- C156_China INF_HMID_UN_20-065-069-	Street Improvements
C195_Lumberton INF_HMID_UN_20-065-079- C231_ColoradoCounty	Flood and Drainage Facilities
INF_HMID_UN_20-065-087- C248_TylerCounty_WF	Water Facilities
INF_HMID_UN_20-065-088- C249_SourLake_SI	Street Improvements
INF_HMID_UN_20-065-089- C250_Katy INF_HMID_UN_20-065-090-	Flood and Drainage Facilities
C252_Rockport INF_HMID_UN_20-065-093- C261_SanJacintoCounty	Street Improvements
INF_HMID_UN_20-065-094- C262_VictoriaCounty_F&D	Flood and Drainage Facilities
INF_HMID_UN_20-065-095- C264_LibertyCounty	Street Improvements
INF_HMID_UN_20-065-098- C270_AransasCounty_PF	Public Facilities
INF_HMID_UN_20-065-106- C288_Pearland INF_HMID_UN_20-065-107- C294_WhartonCounty_F&D	Flood and Drainage Facilities
INF_HMID_UN_20-065-107- C294_WhartonCounty_SF	Sewer Facilities
INF_HMID_UN_20-065-107- C294_WhartonCounty_WF	Water Facilities
INF_HMID_UN_20-065-109- C303_AransasPass_F&D	Flood and Drainage Facilities
INF_HMID_UN_20-065-110- C306_RefugioCounty_SI	Street Improvements
INF_HMID_UN_20-065-114- C313_Gregory	Sewer Facilities
INF_HMID_UN_20-065-120- C407_Vidor_F&D	Flood and Drainage Facilities
INF_HMID_UN_20-065-120- C407_Vidor_SI	Street Improvements
INF_HMID_UN_20-065-121- C408_JeffersonCounty_F&D	Flood and Drainage
INF_HMID_UN_20-065-123- C430_MatagordaCounty_SI	Street Improvements
INF_HMID_UN_20-065-125- C436_WoodbranchVillage	Water Facilities
INF_HMID_UN_20-065-126-	Flood and Drainage Facilities
C437_Dayton INF_HMID_UN_20-065-127-	Sewer Facilities
C438_Danbury INF_HMID_UN_20-065-129-	Flood and Drainage
C440_Portland INF_HMID_UN_20-065-130-	Sewer Facilities
C441_Manvel_SF INF_HMID_UN_20-065-	Water Facilities



130-C441_Manvel_WF Water Facilities INF_HMID_UN_20-065-131- Flood and Drainage C442_Simonton INF_HMID_UN_20-065-133-C445_CorpusChristi INF_HMID_UN_20-065-134-C451_Friendswood INF_HMID_UN_20-065-136- Buyout Program C491_MontgomeryCounty_A CQ INF_HMID_UN_20-065-136- Buyout Program - Housing C491_MontgomeryCounty_HI Incentives INF_HMID_UN_20-065-136- Buyout Program - Relocation C491_MontgomeryCounty_R Assistance INF_HMID_UN_20-065-140- Flood and Drainage C594_Orange_F&D INF_HMID_UN_20-065-140- Public Facilities C594_Orange_PF INF_HMID_UN_20-065-141- Flood and Drainage C780_LeagueCity_F&D INF HMID UN 20-065-143-C811_PortAransas_F&D INF_HMID_UN_20-065-145- Public Facilities C857_HardinCounty_PF INF_HMID_UN_20-065-147- Street Improvements C902_BevilOaks_SI INF_HMID_UN_20-065-148-C903_RoseHillAcres_SI INF_HMID_UN_20-065-149- Flood and Drainage C905 Nederland F&D INF_HMID_UN_20-065-150- Flood and Drainage Facilities C911_OrangeCounty_F&D INF_HMID_UN_20-065-151- Street Improvements C916_TaylorLanding_SI INF_HMID_UN_20-065-153- Flood and Drainage Facilities C929_BridgeCity_F&D INF_HMID_UN_20-065-153- Water Facilities C929_BridgeCity_WF INF_HMID_UN_20-065-154- Flood and Drainage C933_PineForest_F&D INF_SMID_LMI_20-065-002- Flood and Drainage Facilities B964 Moulton INF_SMID_LMI_20-065-011- Sewer Facilities C032_EagleLake INF_SMID_LMI_20-065-012- Street Improvements C039_Goliad INF_SMID_LMI_20-065-015- Flood and Drainage Facilities C054_NewWaverly INF_SMID_LMI_20-065-016- Sewer Facilities C056_BeeCounty_SF INF_SMID_LMI_20-065-016- Water Facilities C056_BeeCounty_WF INF_SMID_LMI_20-065-019- Sewer Facilities C065_PrairieView INF_SMID_LMI_20-065-020- Flood and Drainage Facilities C066_CaldwellCounty INF_SMID_LMI_20-065-023- Sewer Facilities C082_Ganado INF_SMID_LMI_20-065-030- Flood and Drainage Facilities C097 Columbus INF_SMID_LMI_20-065-032- Sewer Facilities C109_Edna



INF_SMID_LMI_20-065-033-C111_LaWard_SF INF SMID LMI 20-065-033- Water Facilities C111_LaWard_WF INF_SMID_LMI_20-065-035- Public Facilities C115_Wallis_PF INF_SMID_LMI_20-065-035- Sewer Facilities C115_Wallis_SF INF_SMID_LMI_20-065-036- Flood and Drainage Facilities C116_Hallettsville INF_SMID_LMI_20-065-038-C119_Brookshire_F&D INF_SMID_LMI_20-065-038- Street Improvements C119_Brookshire_SI INF_SMID_LMI_20-065-041- Flood and Drainage Facilities C122 KarnesCounty INF_SMID_LMI_20-065-044- Street Improvements C130_Smiley INF_SMID_LMI_20-065-047- Public Facilities C139_Gonzales INF_SMID_LMI_20-065-048- Flood and Drainage Facilities C142_BayCity INF_SMID_LMI_20-065-051-C160 Nixon INF_SMID_LMI_20-065-052-C162_lola INF_SMID_LMI_20-065-053-C163_Shiner INF_SMID_LMI_20-065-056-C167_Bedias INF_SMID_LMI_20-065-058-C170_Somerville INF_SMID_LMI_20-065-059-C171 ToddMission F&D INF_SMID_LMI_20-065-059- Street Improvements C171_ToddMission_SI INF_SMID_LMI_20-065-063- Flood and Drainage Facilities C181_Cuero_F&D INF_SMID_LMI_20-065-063- Sewer Facilities C181_Cuero_SF INF_SMID_LMI_20-065-063- Street Improvements C181_Cuero_SI INF_SMID_LMI_20-065-063- Water Facilities C181_Cuero_WF INF_SMID_LMI_20-065-064- Flood and Drainage C182_CalhounCounty_F&D INF_SMID_LMI_20-065-065- Street Improvements C184_AustinCounty INF_SMID_LMI_20-065-067- Sewer Facilities C193 Hempstead SF INF_SMID_LMI_20-065-067- Water Facilities C193_Hempstead_WF INF_SMID_LMI_20-065-074- Street Improvements C201_Yorktown INF_SMID_LMI_20-065-075- Sewer Facilities C203_City_of_Gonzales INF SMID LMI 20-065-076- Flood and Drainage Facilities C218_PointComfort_F&D INF_SMID_LMI_20-065-076- Street Improvements C218_PointComfort_SI INF_SMID_LMI_20-065-076- Water Facilities C218_PointComfort_WF INF SMID LMI 20-065-079- Flood and Drainage Facilities C231_ColoradoCounty INF_SMID_LMI_20-065-



085-C246_Yoakum_F&D INF_SMID_LMI_20-065-085- Public Facilities C246_Yoakum_PF INF_SMID_LMI_20-065-085- Sewer Facilities C246_Yoakum_SF INF_SMID_LMI_20-065-085- Street Improvements C246_Yoakum_SI INF_SMID_LMI_20-065-085- Water Facilities C246_Yoakum_WF INF_SMID_LMI_20-065-096- Street Improvements C267_JacksonCounty INF_SMID_LMI_20-065-099-C271_GoliadCounty_SI INF_SMID_LMI_20-065-099- Water Facilities C271_GoliadCounty_WF INF_SMID_LMI_20-065-100- Flood and Drainage Facilities C273_GrimesCounty INF_SMID_LMI_20-065-103- Public Facilities C278_Seadrift_PF INF_SMID_LMI_20-065-103- Sewer Facilities C278_Seadrift_SF INF_SMID_LMI_20-065-103- Water Facilities C278_Seadrift_WF INF_SMID_LMI_20-065-104- Street Improvements C279_WalkerCounty INF_SMID_LMI_20-065-108-C295_Palacios INF_SMID_LMI_20-065-111- Flood and Drainage Facilities C308_MilamCounty INF_SMID_LMI_20-065-112-C309_Waelder_F&D INF_SMID_LMI_20-065-112- Sewer Facilities C309_Waelder_SF INF_SMID_LMI_20-065-123- Flood and Drainage Facilities C430_MatagordaCounty_F& INF_SMID_LMI_20-065-123- Sewer Facilities C430_MatagordaCounty_SF INF_SMID_LMI_20-065-123- Water Facilities C430_MatagordaCounty_WF INF_SMID_LMI_20-065-139- Flood and Drainage C527_BastropCounty_F&D INF SMID NA 20-065-021- Infrastructure Planning Study C076_SabineCounty INF_SMID_NA_20-065-139-Planning Study C527_BastropCounty_PLAN INF_SMID_UN_20-065-047- Water Facilities C139 Gonzales INF_SMID_UN_20-065-064-**Public Facilities** C182_CalhounCounty_PF INF_SMID_UN_20-065-065-Street Improvements C184_AustinCounty INF_SMID_UN_20-065-096-C267_JacksonCounty INF_SMID_UN_20-065-099-Public Facilities C271_GoliadCounty_PF INF_SMID_UN_20-065-104- Street Improvements C279 WalkerCounty INF_SMID_UN_20-065-104-Flood and Drainage Facilities



C279_WalkerCounty_F&D INF_SMID_UN_20-065-111-

C308_MilamCounty

C377_Anderson

Street Improvements

INF_SMID_UN_20-065-116- Flood and Drainage Facilities

INF_SMID_UN_20-065-122-Street Improvements C426_LavacaCounty INF SMID UN 20-065-123-Sewer Facilities C430_MatagordaCounty_SF INF_SMID_UN_20-065-124-Street Improvements C435_LeeCounty INF_SMID_UN_20-065-128-Flood and Drainage

C439_Huntsville_F&D INF_SMID_UN_20-065-128-Street Improvements C439_Huntsville_SI INF_SMID_UN_20-065-132-Water Facilities C443_Sealy INF_SMID_UN_20-065-137-Flood and Drainage C503_Katy INF_SMID_UN_20-065-139-C527_BastropCounty_F&D INF_SMID_UN_20-065-139-Street Improvements

Acquisition - general

C527_BastropCounty_SI LBAP[Subrecipient Reserve]

Local Buyout and Acquisition Program

LBAP_HMID_LMA_20-066-022-C166_RoseCity LBAP_HMID_LMA_20-066-025-C202_BridgeCity LBAP_HMID_LMA_20-066-029-C223_WestOrange LBAP_HMID_LMA_20-066-030-C224_Ingleside LBAP_HMID_LMA_20-066-034-C232_PortArthur_ACQ LBAP_HMID_LMB_20-066-001-B956_MontgomeryCounty LBAP_HMID_LMB_20-066-

Acquisition Program

Buyout Program

004-C033_VictoriaCounty LBAP HMID LMB 20-066-005-C034_Wharton LBAP_HMID_LMB_20-066-006-C038_FortBendCounty

LBAP_HMID_LMB_20-066-007-C041_Victoria LBAP_HMID_LMB_20-066-008-C043_TexasCity LBAP_HMID_LMB_20-066-009-C052_WhartonCounty LBAP HMID LMB 20-066-010-C063_FayetteCounty LBAP_HMID_LMB_20-066-013-C095_LibertyCounty LBAP_HMID_LMB_20-066-015-C108 NewtonCounty LBAP_HMID_LMB_20-066-017-C123_CorpusChristi LBAP_HMID_LMB_20-066-019-C134_Nome LBAP_HMID_LMB_20-066-020-C135_SanJacintoCounty

LBAP HMID LMB 20-066-021-C137_SourLake LBAP_HMID_LMB_20-066-023-C168_Vidor LBAP_HMID_LMB_20-066-024-C178_Silsbee LBAP_HMID_LMB_20-066-031-C225_Jasper LBAP_HMID_LMB_20-066-036-C242_JeffersonCounty LBAP_HMID_LMB_20-066-037-C245_Pearland

0007

Local Buyout/Acquisition Program

LBAP HMID LMB 20-066-040-C259_Dickinson LBAP HMID LMB 20-066-043-C300_JasperCounty LBAP_HMID_LMB_20-066-044-C314 Beaumont LBAP_HMID_LMB_20-066-048-C526_OrangeCounty LBAP_HMID_LMB_20-066-Acquisition Program 049-C772_LeagueCity_ACQ LBAP_HMID_LMH_20-066-**Buyout Program - Relocation** Assistance B956_MontgomeryCounty LBAP_HMID_LMH_20-066-Buyout Program - Down-006-Payment Assistance C038 FortBendCounty DPA LBAP_HMID_LMH_20-066-**Buyout Program - Relocation** 006-Assistance C038_FortBendCounty_RA LBAP_HMID_LMH_20-066-Buyout Program - Down-Payment Assistance C108_NewtonCounty_DPA LBAP_HMID_LMH_20-066-**Buyout Program - Relocation** 015-Assistance C108_NewtonCounty_RA LBAP_HMID_LMH_20-066-Acquisition Program - Down-022-C166_RoseCity_DPA Payment Assistance LBAP_HMID_LMH_20-066-Acquisition Program -022-C166_RoseCity_RA Relocation Assistance Buyout Program - Down-LBAP_HMID_LMH_20-066-023-C168_Vidor_DPA Payment Assistance LBAP HMID LMH 20-066-Buyout Program - Relocation 023-C168_Vidor_RA Assistance LBAP_HMID_LMH_20-066-024-C178_Silsbee LBAP_HMID_LMH_20-066-Acquisition Program -025-C202 BridgeCity Relocation Assistance LBAP_HMID_LMH_20-066-Acquisition Program - Down-029-C223_WestOrange_HA Payment Assistance LBAP_HMID_LMH_20-066-Acquisition Program -029-C223_WestOrange_RA Relocation Assistance LBAP_HMID_LMH_20-066-**Down-Payment Assistance** 034-C232_PortArthur_DPA LBAP HMID LMH 20-066-Relocation Assistance 034-C232_PortArthur_RA LBAP_HMID_LMH_20-066-Acquisition Program - Down-035-C237 PineForest DPA Payment Assistance LBAP_HMID_LMH_20-066-Buyout Program - Down-036-Payment Assistance C242_JeffersonCounty_DPA LBAP_HMID_LMH_20-066-**Buyout Program - Relocation** 036-Assistance C242_JeffersonCounty_RA LBAP_HMID_LMH_20-066-Acquisition Program - Down-038-C251_RoseHill_DPA Payment Assistance LBAP HMID LMH 20-066-Acquisition - general 039-C258_Orange LBAP_HMID_LMH_20-066-Acquisition Program - Down-039-C258_Orange_DPA Payment Assistance LBAP_HMID_LMH_20-066-Acquisition Program -039-C258_Orange_RA Relocation Payments Acquisition Program - Down-LBAP_HMID_LMH_20-066-041-Payment Assistance C266 HardinCounty DPA LBAP_HMID_LMH_20-066-Acquisition Program - Relation 041-C266_HardinCounty_RA Assistance



LBAP_HMID_LMH_20-066-

Buyout Program -

048-C526_OrangeCounty_RA LBAP_HMID_LMH_20-066-049-C772_LeagueCity_HA LBAP_HMID_LMH_20-066-049-C772_LeagueCity_RA LBAP_HMID_LMHI_20-066-004-C033_VictoriaCounty LBAP_HMID_LMHI_20-066-006-C038_FortBendCounty

LBAP_HMID_LMHI_20-066-007-C041_Victoria LBAP HMID LMHI 20-066-008-C043_TexasCity LBAP_HMID_LMHI_20-066-009-C052_WhartonCounty LBAP_HMID_LMHI_20-066-010-C063_FayetteCounty LBAP_HMID_LMHI_20-066-013-C095_LibertyCounty LBAP_HMID_LMHI_20-066-023-C168_Vidor_HI LBAP HMID LMHI 20-066-024-C178_Silsbee LBAP_HMID_LMHI_20-066-029-C223_WestOrange LBAP_HMID_LMHI_20-066-030-C224_Ingleside LBAP_HMID_LMHI_20-066-031-C225_Jasper LBAP HMID LMHI 20-066-034-C232_PortArthur_HI LBAP_HMID_LMHI_20-066-035-C237_PineForest LBAP_HMID_LMHI_20-066-035-C237_PineForest_RA LBAP_HMID_LMHI_20-066-036-C242_JeffersonCounty LBAP_HMID_LMHI_20-066-038-C251_RoseHill LBAP_HMID_LMHI_20-066-038-C251_RoseHill_RA LBAP_HMID_LMHI_20-066-039-C258_Orange LBAP_HMID_LMHI_20-066-040-C259_Dickinson LBAP HMID LMHI 20-066-041-C266_HardinCounty LBAP_HMID_LMHI_20-066-043-C300_JasperCounty LBAP_HMID_LMHI_20-066-044-C314 Beaumont LBAP_HMID_LMHI_20-066-048-C526_OrangeCounty_HI

Acquisition Program - Housing Incentives Buyout Program - Housing Incentives Housing Incentives Acquisition Program - Housing Incentives Acquisition Program -Relocation Assistance **Buyout Program - Housing** Incentives Acquisition Program - Housing Incentives Acquisition Program -Relocation Assistance Acquisition Program - Housing Incentives **Buyout Program - Housing** Incentives

Acquisition Program - Housing

Buyout Program - Housing

Relocation Assistance

Relocation Assistance

Incentives

Homeownership Assistance

Buyout Program - Housing

LBAP_HMID_LMI_20-066-035-C237_PineForest LBAP_HMID_LMI_20-066-037-C245_Pearland LBAP HMID LMI 20-066-038-C251_RoseHill LBAP_HMID_LMI_20-066-040-C259_Dickinson LBAP_HMID_LMI_20-066-041-C266_HardinCounty LBAP_HMID_UN_20-066-001-B956_MontgomeryCounty LBAP_HMID_UN_20-066-001-B956_MontgomeryCounty_R Α

Acquisition - general

Buyout Program

Incentives

Incentives

Acquisition - general

Buyout Program

Buyout Program - Relocation Assistance



LBAP HMID UN 20-066-**Buyout Program** 004-C033_VictoriaCounty LBAP HMID UN 20-066-Buyout Program - Housing 004-C033_VictoriaCounty_HI Incentives LBAP HMID UN 20-066-**Buyout Program** 005-C034_Wharton LBAP_HMID_UN_20-066-006-C038_FortBendCounty LBAP_HMID_UN_20-066-Buyout Program - Down-006-Payment Assistance C038_FortBendCounty_DPA LBAP_HMID_UN_20-066-Buyout Program - Housing Incentives C038 FortBendCounty HI LBAP_HMID_UN_20-066-**Buyout Program - Relocation** Assistance C038_FortBendCounty_RA LBAP_HMID_UN_20-066-**Buyout Program** 007-C041_Victoria LBAP HMID UN 20-066-**Buyout Program - Housing** 007-C041_Victoria_HI Incentives LBAP_HMID_UN_20-066-**Buyout Program** 008-C043_TexasCity LBAP_HMID_UN_20-066-**Buyout Program - Housing** 008-C043_TexasCity_HI Incentives LBAP_HMID_UN_20-066-**Buyout Program** 009-C052_WhartonCounty LBAP_HMID_UN_20-066-Buyout Program - Housing 009-Incentives C052_WhartonCounty_HI LBAP_HMID_UN_20-066-**Buyout Program** 010-C063_FayetteCounty LBAP_HMID_UN_20-066-Buyout Program - Housing 010-C063_FayetteCounty_HI Incentives LBAP_HMID_UN_20-066-**Buyout Program** 013-C095_LibertyCounty LBAP_HMID_UN_20-066-**Buyout Program - Housing** 013-C095_LibertyCounty_HI Incentives LBAP_HMID_UN_20-066-**Buyout Program** 015-C108_NewtonCounty LBAP_HMID_UN_20-066-Buyout Program - Down-Payment Assistance C108_NewtonCounty_DPA LBAP_HMID_UN_20-066-**Buyout Program - Relocation** 015-Assistance C108 NewtonCounty RA LBAP_HMID_UN_20-066-**Buyout Program** 017-C123_CorpusChristi LBAP_HMID_UN_20-066-019-C134_Nome LBAP_HMID_UN_20-066-020-C135_SanJacintoCounty LBAP_HMID_UN_20-066-021-C137 SourLake LBAP_HMID_UN_20-066-023-C168_Vidor LBAP_HMID_UN_20-066-Buyout Program - Down-023-C168_Vidor_DPA Payment Assistance Buyout Program - Housing LBAP_HMID_UN_20-066-023-C168_Vidor_HI Incentives LBAP_HMID_UN_20-066-**Buyout Program - Relocation** 023-C168_Vidor_RA Assistance LBAP_HMID_UN_20-066-**Buyout Program** 024-C178_Silsbee



LBAP_HMID_UN_20-066-024-C178_Silsbee_HI

LBAP_HMID_UN_20-066-

Buyout Program - Housing

Incentives

Buyout Program -

024-C178_Silsbee_RA Relocation Assistance LBAP_HMID_UN_20-066-Acquisition - general 030-C224_Ingleside LBAP_HMID_UN_20-066-Acquisition Program - Housing 030-C224_Ingleside_HI Incentives LBAP_HMID_UN_20-066-**Buyout Program** 031-C225_Jasper LBAP_HMID_UN_20-066-Buyout Program - Housing 031-C225_Jasper_HI Incentives LBAP_HMID_UN_20-066-Acquisition Program - Down-035-C237 PineForest DPA **Payment Assistance** LBAP_HMID_UN_20-066-Acquisition Program - Housing 035-C237_PineForest_HI Incentives LBAP HMID UN 20-066-Acquisition Program -035-C237_PineForest_RA Relocation Assistance LBAP_HMID_UN_20-066-**Buyout Program** 036-C242_JeffersonCounty LBAP_HMID_UN_20-066-Buyout Program - Down-Payment Assistance 036-C242_JeffersonCounty_DPA LBAP_HMID_UN_20-066-Buyout Program - Housing Incentives C242_JeffersonCounty_HI LBAP_HMID_UN_20-066-**Buyout Program - Relocation** Assistance C242_JeffersonCounty_RA LBAP_HMID_UN_20-066-Acquisition - general 038-C251_RoseHill LBAP_HMID_UN_20-066-Acquisition Program - Down-038-C251_RoseHill_DPA Payment Assistance LBAP_HMID_UN_20-066-Acquisition Program - Housing 038-C251_RoseHill_HI Incentives LBAP_HMID_UN_20-066-Acquisition Program -038-C251_RoseHill_RA Relocation Assistance LBAP_HMID_UN_20-066-Acquisition - general 039-C258_Orange LBAP_HMID_UN_20-066-Acquisition Program - Down-039-C258_Orange_DPA Payment Assistance LBAP_HMID_UN_20-066-Acquisition Program - Housing 039-C258_Orange_HI Incentives LBAP_HMID_UN_20-066-Acquisition Program -039-C258 Orange RA **Relocation Payments** LBAP_HMID_UN_20-066-**Buyout Program** 040-C259_Dickinson LBAP_HMID_UN_20-066-**Buyout Program - Housing** 040-C259_Dickinson_HI Incentives LBAP_HMID_UN_20-066-**Buyout Program** 043-C300_JasperCounty LBAP_HMID_UN_20-066-Buyout Program - Housing 043-C300_JasperCounty_HI Incentives LBAP_HMID_UN_20-066-**Buyout Program** 044-C314_Beaumont LBAP_HMID_UN_20-066-**Buyout Program - Housing** 044-C314_Beaumont_HI Incentives LBAP_HMID_UN_20-066-Acquisition - general 045-C444_Friendswood LBAP HMID UN 20-066-Acquisition Program -045-C444_Friendswood_RA Relocation Assistance LBAP_HMID_UN_20-066-Acquisition - general C455_GalvestonCounty_ACQ Acquisition Program -LBAP_HMID_UN_20-066-046-Relocation Assistance C455_GalvestonCounty_RA LBAP HMID UN 20-066-**Buyout Program** 048-C526_OrangeCounty LBAP_HMID_UN_20-066-Buyout Program - Housing



Incentives

048-

C526_OrangeCounty_HI

LBAP_HMID_UN_20-066-048-

C526_OrangeCounty_RA LBAP_SMID_LMA_20-066-033-C229_GonzalesCounty Buyout Program - Housing Incentives

Buyout Program - Relocation

Assistance

Buyout Program

LBAP SMID LMB 20-066-002-B957_AustinCounty LBAP_SMID_LMB_20-066-003-B966_GrimesCounty LBAP_SMID_LMB_20-066-011-C074_WallerCounty LBAP_SMID_LMB_20-066-012-C094_CaldwellCounty LBAP SMID LMB 20-066-014-C106_LeeCounty LBAP_SMID_LMB_20-066-016-C112_TylerCounty LBAP_SMID_LMB_20-066-018-C125_PolkCounty LBAP_SMID_LMB_20-066-026-C215_MilamCounty LBAP_SMID_LMB_20-066-027-C220_GoliadCounty LBAP_SMID_LMB_20-066-028-C222_BastropCounty LBAP_SMID_LMB_20-066-032-C226 KarnesCounty LBAP_SMID_LMH_20-066-003-B966_GrimesCounty_DPA LBAP_SMID_LMH_20-066-

Buyout Program - Down-Payment Assistance

LBAP_SMID_LMH_20-066- Buyout Program - Relocation 003-B966_GrimesCounty_RA Assistance

LBAP_SMID_LMH_20-066-012-C094_CaldwellCounty LBAP_SMID_LMH_20-066-014-C106_LeeCounty_RA LBAP_SMID_LMH_20-066-027-C220_GoliadCounty_RA

LBAP_SMID_LMH_20-066-032-C226_KarnesCounty LBAP_SMID_LMH_20-066-033-C229_GonzalesCounty

LBAP_SMID_LMHI_20-066-002-B957_AustinCounty
LBAP_SMID_LMHI_20-066-011-C074_WallerCounty
LBAP_SMID_LMHI_20-066-026-C215_MilamCounty
LBAP_SMID_LMHI_20-066-028-C222_BastropCounty
LBAP_SMID_UN_20-066-002-B957_AustinCounty
LBAP_SMID_UN_20-066-002-B957_AustinCounty_HI

Buyout Program - Housing Incentives

Buyout Program

Buyout Program - Housing Incentives

LBAP_SMID_UN_20-066-011-C074_WallerCounty LBAP_SMID_UN_20-066-011-C074_WallerCounty_HI

Buyout Program

Buyout Program - Housing

Incentives

LBAP_SMID_UN_20-066-016-C112_TylerCounty LBAP_SMID_UN_20-066-018-C125_PolkCounty LBAP_SMID_UN_20-066-026-C215_MilamCounty LBAP_SMID_UN_20-066-

Buyout Program

Buyout Program - Housing



026-C215_MilamCounty_HI Incentives LBAP SMID UN 20-066-**Buyout Program** 027-C220_GoliadCounty LBAP_SMID_UN_20-066-**Buyout Program - Relocation** 027-C220_GoliadCounty_RA Assistance LBAP_SMID_UN_20-066-**Buyout Program** 028-C222_BastropCounty LBAP_SMID_UN_20-066-**Buyout Program - Housing** 028-C222_BastropCounty_HI Incentives LBAP_SMID_UN_20-066-**Buyout Program** 032-C226_KarnesCounty LBAP_SMID_UN_20-066-Buyout Program - Relocation 032-C226_KarnesCounty_RA Assistance LBAP_SMID_UN_20-066-**Buyout Program** 033-C229_GonzalesCounty LBAP_SMID_UN_20-066-**Buyout Program - Relocation** Assistance C229_GonzalesCounty_RA **Economic Revitalization Program** 8000 ERP_HMID_LMI **Economic Revitalization** Program ERP_SMID_LMI 0009 Homeowner Reimbursement HRP_HMID_LMI Homeowner Reimbursement Program HRP_HMID_UN HRP_SMID_LMI HRP_SMID_UN 0010 PREPS Program PREPS_HMID_UN PREPS Program PREPS_SMID_UN ARP_HMID_LMI 0011 Affordable Rental Program Affordable Rental Program ARP_SMID_LMI HC HAP State Run 0012 State-Managed Harris County HAP[Harris]_HMID_LMI HAP[Harris]_HMID_UN 0013 State-Managed City of Houston HAP[Houston]_HMID_LMI City of Houston HAP HAP[Houston]_HMID_UN 0100 **Empty** No activities in this project 0102 Empty 2 No activities in this project State MI Local Buyout/Acquisition 1111 No activities in this project 1113 State MI Homeowner Assistance No activities in this project 9999 Restricted Balance No activities in this project **DELETED-DELETED-ACTIVITIES (Temporary)** No activities in this project



Activities

Project # / 0001 / Administration

Grantee Activity Number: ADMIN[INF PD HOLDING]

Activity Title: Administration

Activity Type:

Administration

Project Number:

0001

Projected Start Date:

06/24/2018

Project Draw Block by HUD:

Not Blocked

Activity Draw Block by HUD:

Not Blocked

Block Drawdown By Grantee:

Not Blocked

National Objective:

Not Applicable (for Planning/Administration or Unprogrammed

Funds only)

Activity Status:

Under Way

Project Title:

Administration

Projected End Date:

06/24/2024

Project Draw Block Date by HUD:

08/18/2024 by Denise Hall

Activity Draw Block Date by HUD:

08/18/2024 by Denise Hall

Total Budget:

Grant Number Total Budget Most Impacted and Distressed Budget

B-17-DM-48-0001 \$ 15,000,000.00 \$ 15,000,000.00

B-18-DP-48-0001 \$ 0.00 \$ 0.00

<u>Total:</u> **\$15,000,000.00 \$15,000,000.00**

Other Funds: \$ 0.00

Total: \$ 15,000,000.00

Benefit Report Type:

NA



Proposed budgets for organizations carrying out Activity:

Responsible Organization			Organization Type	Proposed Budget
Texas General Land Office			State Agency	\$ 15,000,000.00
Location Description:				
Areas impacted by disaster.				
Activity Description:				
Administration holding for Infrastructure	re programs.			
Environmental Assessment	::			
Environmental Reviews:	None			
Activity Attributes:	None			
Activity Supporting Documents	:	None		



Grantee Activity Number: ADMIN[LBAP PD HOLDING]

Activity Title: Administration

Activity Type:

Administration

Project Number:

0001

Projected Start Date:

06/27/2019

Project Draw Block by HUD:

Not Blocked

Activity Draw Block by HUD:

Not Blocked

Block Drawdown By Grantee:

Not Blocked

National Objective:

Not Applicable (for Planning/Administration or Unprogrammed

Funds only)

Activity Status:

Under Way

Project Title:

Administration

Projected End Date:

06/29/2022

Project Draw Block Date by HUD:

08/18/2024 by Denise Hall

Activity Draw Block Date by HUD:

08/18/2024 by Denise Hall

Total Budget:

Grant Number Total Budget Most Impacted and Distressed Budget

B-17-DM-48-0001 \$ 5,000,000.00 \$ 5,000,000.00

B-18-DP-48-0001 \$ 0.00 \$ 0.00

<u>Total:</u> **\$5,000,000.00 \$5,000,000.00**

Other Funds: \$ 0.00

Total: \$ 5,000,000.00

Benefit Report Type:

NA

Proposed budgets for organizations carrying out Activity:

Responsible Organization Organization Type Proposed Budget

Horne LLP Unknown \$ 0.00

Texas General Land Office State Agency \$ 5,000,000.00



Location Description:			
Areas impacted by disaster.			
Activity Description: Administration holding for Buyout & A	cquisition Program.		
Environmental Assessmen	t:		
Environmental Reviews:	None		
Activity Attributes:	None		
Activity Supporting Documents	:	None	



Grantee Activity Number: ADMINISTRATION

Activity Title: Administration

Activity Type:

Administration

Project Number:

0001

Projected Start Date:

06/22/2018

Project Draw Block by HUD:

Not Blocked

Activity Draw Block by HUD:

Not Blocked

Block Drawdown By Grantee:

Not Blocked

National Objective:

Not Applicable (for Planning/Administration or Unprogrammed Funds only)

Activity Status:

Under Way

Project Title:

Administration

Projected End Date:

06/22/2024

Project Draw Block Date by HUD:

08/18/2024 by Denise Hall

Activity Draw Block Date by HUD:

08/18/2024 by Denise Hall

Total Budget:

Grant Number Total Budget Most Impacted and Distressed Budget

B-17-DM-48-0001 \$ 206,833,794.00 \$ 0.00 B-18-DP-48-0001 \$ 20,000,000.00 \$ 0.00

<u>Total:</u> **\$ 226,833,794.00 \$ 0.00**

Other Funds: \$ 0.00

Total: \$ 226,833,794.00

Benefit Report Type:

NA

Proposed budgets for organizations carrying out Activity:

Responsible Organization

Texas General Land Office

Organization Type

Proposed Budget

State Agency

\$ 226,833,794.00



Location Description:

Areas impacted by disaster.

Activity Description:

State administrative costs including subrecipient administration costs will not exceed five (5) percent, \$251,210,750. Planning and administrative costs combined will not exceed 20 percent. The provisions outlined under 42 U.S.C. 5306(d) and 24 CFR §570.489(a)(1)(i) and (iii) will not apply to the extent that they cap state administration expenditures and require a dollar-fordollar match of state funds for administrative costs exceeding \$100,000. Pursuant to 24 CFR §58.34(a)(3), except for applicable requirements of 24 CFR §58.6, administrative and management activities are exempt activities under this Action Plan. Once contracted, the GLO will allow the drawdown of pre-agreement costs associated with eligible disaster recovery activities dating back to the date of the disaster for subrecipients and the GLO with appropriate documentation. The GLO will retain the full 5% allocated for administrative costs associated with the CDBG-DR allocation for purposes of oversight, management, and reporting. The only exception will be an allowance for up to 2% of program amounts for costs associated with housing activities that require administrative type activities in Harris County and the city of Houston programs. Additionally, Harris County and Houston will be allowed to spend up to 10% of program amounts for costs directly related to implementation of housing activities and 6% for non-housing and infrastructure type activities. Once programs are identified by Harris County and Houston, administrative costs will be outlined in subsequent Action Plan Amendment budgets. Engineering and design activities will be capped at 15% of the total project award unless special services are necessary; subject to GLO approval. The GLO, Harris County, and the city of Houston will limit planning costs to 5% of each respective allocation to complete projects as defined in 24 CFR 570.205.

Environmental Assessment	:		
Environmental Reviews:	None		
Activity Attributes:	None		
Activity Supporting Documents:		None	



Grantee Activity Number: HCADMIN_DA_NA_19-147-002-B490

Activity Title: Administration

Activity Type:

Administration

Project Number:

0001

Projected Start Date:

02/10/2019

Project Draw Block by HUD:

Not Blocked

Activity Draw Block by HUD:

Not Blocked

Block Drawdown By Grantee:

Not Blocked

National Objective:

Not Applicable (for Planning/Administration or Unprogrammed Funds only)

Activity Status:

Under Way

Project Title:

Administration

Projected End Date:

08/15/2024

Project Draw Block Date by HUD:

08/18/2024 by Denise Hall

Activity Draw Block Date by HUD:

08/18/2024 by Denise Hall

Total Budget:

Grant Number Total Budget Most Impacted and Distressed Budget

B-17-DM-48-0001 \$ 21,985,706.00 \$ 21,985,706.00

B-18-DP-48-0001 \$ 0.00 \$ 0.00

<u>Total:</u> **\$21,985,706.00 \$21,985,706.00**

Other Funds: \$ 0.00

Total: \$ 21,985,706.00

Benefit Report Type:

NA

Proposed budgets for organizations carrying out Activity:

Responsible OrganizationOrganization TypeProposed BudgetHarris, CountyLocal Government\$ 21,985,706.00



Location Description:

Activities shall take place in Harris County. Zip Codes 77001 - 77009, 77011-77096, 77098-77099, 77336, 77338-77339, 77345, 77346, 77357, 77375, 77377, 77379, 77383, 77388, 77389, 77396, 77401, 77411, 77413, 77429, 77433, 77447, 77449, 77450, 77477, 77479, 77484, 77489, 77491, 77493, 77494, 77502 - 77508, 77520 - 77521, 77523, 77530, 77532, 77536, 77546, 77547, 77562, 77571, 77572, 77581, 77586, 77587 and 77598.

Activity Description:

Harris County will use funding for administrative activities to utilize, expend and seek reimbursement for pre-award costs, for planning, purchase, and expansion of software systems; standing up of intake and call centers for Housing Programs; Program management; and administrative functions.

Environmental Assessmen	t:		
Environmental Reviews:	None		
Activity Attributes:	None		
Activity Supporting Documents	:	None	



Grantee Activity Number: HouADMIN_DA_NA_21-134-000-C788

Activity Title: HOU Administration

Activity Type:

Administration

Project Number:

0001

Projected Start Date:

01/04/2019

Project Draw Block by HUD:

Not Blocked

Activity Draw Block by HUD:

Not Blocked

Block Drawdown By Grantee:

Not Blocked

National Objective:

Not Applicable (for Planning/Administration or Unprogrammed Funds only)

Activity Status:

Under Way

Project Title:

Administration

Projected End Date:

08/31/2024

Project Draw Block Date by HUD:

08/18/2024 by Denise Hall

Activity Draw Block Date by HUD:

08/18/2024 by Denise Hall

Total Budget:

Grant Number Total Budget Most Impacted and Distressed Budget

B-17-DM-48-0001 \$ 15,000,000.00 \$ 15,000,000.00

B-18-DP-48-0001 \$ 0.00 \$ 0.00

Total: \$15,000,000.00 \$15,000,000.00

Other Funds: \$ 0.00

Total: \$ 15,000,000.00

Benefit Report Type:

NA

Proposed budgets for organizations carrying out Activity:

Responsible Organization Organization Type

Houston, City of Local Government \$15,000,000.00



Proposed Budget

Location Description:

Activities to take place throughout in the City of Houston. Zip Codes 77001 - 77009, 77011 - 77051, 77053 - 77096, 77098, 77099, 77339, 77345, 77373, 77377, 77489 and 77530.

Activity Description:

The City of Houston will use funding for administrative activities to utilize, expand and seek reimbursement for pre-award cost, for planning, purchase, and expansion of software systems, standing up of intake and call centers for housing programs, program management, and administrative functions.

Environmenta	I Assessment:
---------------------	---------------

Environmental Reviews: None

Activity Attributes: None

Activity Supporting Documents: None

Project # / 0002 / Planning



Grantee Activity Number: HCPLAN_DA_NA_19-147-002-B490

Activity Title: Harris County Planning

Activity Type:

Planning

Project Number:

0002

Projected Start Date:

02/09/2019

Project Draw Block by HUD:

Not Blocked

Activity Draw Block by HUD:

Not Blocked

Block Drawdown By Grantee:

Not Blocked

National Objective:

Not Applicable (for Planning/Administration or Unprogrammed Funds only)

Activity Status:

Under Way

Project Title:

Planning

Projected End Date:

08/14/2024

Project Draw Block Date by HUD:

08/18/2024 by Denise Hall

Activity Draw Block Date by HUD:

08/18/2024 by Denise Hall

Total Budget:

Grant Number Total Budget Most Impacted and Distressed Budget

B-17-DM-48-0001 \$ 37,000,000.00 \$ 37,000,000.00

B-18-DP-48-0001 \$ 0.00 \$ 0.00

<u>Total:</u> **\$ 37,000,000.00 \$ 37,000,000.00**

Other Funds: \$ 0.00

Total: \$ 37,000,000.00

Benefit Report Type:

Area Benefit (Survey)

Proposed Beneficiaries Total Low Mod Low/Mod%

of Persons 0.0

Proposed Accomplishments Total

of community engagement meetings/events

of Plans or Planning Products

Activity funds eligible for DREF (Ike Only)



Proposed budgets for organizations carrying out Activity:

Responsible Organization

Organization Type

Proposed Budget

Harris, County Local Government \$37,000,000.00

Location Description:

Activities shall take place in Harris County. Zip Codes 77001 - 77009, 77011-77096, 77098-77099, 77336, 77338-77339, 77345, 77346, 77357, 77373, 77375, 77377, 77379, 77383, 77388, 77389, 77396, 77401, 77411, 77413, 77429, 77433, 77447, 77449, 77450, 77477, 77479, 77484, 77489, 77491, 77493, 77494, 77502 - 77508, 77520 - 77521, 77523, 77530, 77532, 77536, 77546, 77547, 77562, 77571, 77572, 77581, 77586, 77587 and 77598.

Activity Description:

Harris County will invest sufficient planning funds to accurately identify unmet needs, which will ensure that projects are implemented in a manner to achieve successful completion. Planning activities will enhance programs, operations, and knowledge for recovery. Planning activities will be prioritized as activities for planning and operations of disaster response and recovery programs, including policy-planning and management-capacity building and studies or plans for flood control, drainage improvement, affordable housing and fair housing, emergency management/operations, disaster response and recovery, health, infrastructure improvements, or other efforts to further recovery from Hurricane Harvey or mitigate future disasters and establish plans for comprehensive response and recovery efforts.

ent:			
None			
None			
ents:	None		
		None None	None None



Grantee Activity Number: HouPLN_DA_NA_21-134-000-C788

Activity Title: HOU Planning

Activity Type:

Planning

Project Number:

0002

Projected Start Date:

01/17/2019

Project Draw Block by HUD:

Not Blocked

Activity Draw Block by HUD:

Not Blocked

Block Drawdown By Grantee:

Not Blocked

National Objective:

Not Applicable (for Planning/Administration or Unprogrammed Funds only)

Activity Status:

Under Way

Project Title:

Planning

Projected End Date:

08/31/2024

Project Draw Block Date by HUD:

08/18/2024 by Denise Hall

Activity Draw Block Date by HUD:

08/18/2024 by Denise Hall

Total Budget:

Grant Number Total Budget Most Impacted and Distressed Budget

B-17-DM-48-0001 \$ 23,100,000.00 \$ 23,100,000.00

B-18-DP-48-0001 \$ 0.00 \$ 0.00

<u>Total:</u> **\$23,100,000.00 \$23,100,000.00**

Other Funds: \$ 0.00

Total: \$ 23,100,000.00

Benefit Report Type:

NA

Proposed Accomplishments Total

of community engagement meetings/events

of Plans or Planning Products 20

Activity funds eligible for DREF (Ike Only)



Proposed budgets for organizations carrying out Activity:

Responsible Organization

Organization Type

Proposed Budget

Houston, City of

Local Government

\$ 23,100,000.00

Location Description:

Activities to take place throughout in the City of Houston. Zip Codes 77001 - 77009, 77011 - 77051, 77053 - 77096, 77098, 77099, 77339, 77345, 77373, 77377, 77489 and 77530.

Activity Description:

The City of Houston planning activities will include community engagement to inform the City's recovery plan development and to support various city-wide housing activities. The City may also use these funds to study specific topics related to mitigation or resilience or plan for specific projects that could address impacts of Hurricane Harvey or the recurring nature of disasters in Houston. The types of studies or plans could include flood control, drainage improvement, resilient housing solutions, fair housing, homelessness, surge protection, economic development, infrastructure improvements, or other efforts to further recovery from Hurricane Harvey, mitigate future damages and establish plans for comprehensive recovery efforts.

Environmental Assessment:			
Environmental Reviews:	None		
Activity Attributes:	None		
Activity Supporting Documents	:	None	



Grantee Activity Number: PLANNING

Activity Title: State Planning

Activity Type:

Planning

Project Number:

0002

Projected Start Date:

06/24/2018

Project Draw Block by HUD:

Not Blocked

Activity Draw Block by HUD:

Not Blocked

Block Drawdown By Grantee:

Not Blocked

National Objective:

Not Applicable (for Planning/Administration or Unprogrammed Funds only)

Activity Status:

Under Way

Project Title:

Planning

Projected End Date:

06/24/2024

Project Draw Block Date by HUD:

08/18/2024 by Denise Hall

Activity Draw Block Date by HUD:

08/18/2024 by Denise Hall

Total Budget:

Grant Number Total Budget Most Impacted and Distressed Budget

B-17-DM-48-0001 \$ 117,685,446.00 \$ 117,685,446.00 B-18-DP-48-0001 \$ 20,000,000.00 \$ 20,000,000.00

<u>Total:</u> **\$ 137,685,446.00 \$ 137,685,446.00**

Other Funds: \$ 0.00

Total: \$ 137,685,446.00

Benefit Report Type:

Area Benefit (Survey)

Proposed Beneficiaries Total Low Mod Low/Mod%

of Persons 0.0

Proposed Accomplishments Total

of community engagement meetings/events

Proposed budgets for organizations carrying out Activity:

Responsible Organization Organization Type Proposed Budget



Texas General Land Office State Agency \$137,685,446.00

Location Description:

Areas impacted by disaster.

Activity Description:

The GLO has allocated 5 percent for planning activities. Because of the vast nature of Hurricane Harvey disaster and the recurring nature of disasters in the region, the GLO will concentrate on regional approaches in addition to specific local solutions to promote sound longterm recovery.

Environmenta	I Assessment:
--------------	---------------

Environmental Reviews: None

Activity Attributes: None

Activity Supporting Documents: None

Project #/

0003 / City of Houston



Grantee Activity Number: HouBP_DA_LMI_21-134-000-C788_ACQ

Activity Title: HOU Buyout

Activity Type:

Acquisition - buyout of residential properties

Project Number:

0003

Projected Start Date:

01/04/2019

Project Draw Block by HUD:

Not Blocked

Activity Draw Block by HUD:

Not Blocked

Block Drawdown By Grantee:

Not Blocked

National Objective:

Low/Mod: Benefit to low- and moderate-income persons/families

Activity Status:

Under Way

Project Title:

City of Houston

Projected End Date:

08/31/2024

Project Draw Block Date by HUD:

08/18/2024 by Denise Hall

Activity Draw Block Date by HUD:

08/18/2024 by Denise Hall

Total Budget:

Grant Number Total Budget Most Impacted and Distressed Budget

B-17-DM-48-0001 \$ 53,446,133.39 \$ 53,446,133.39

B-18-DP-48-0001 \$ 0.00 \$ 0.00

Total: \$53,446,133.39 \$53,446,133.39

Other Funds: \$ 0.00

Total: \$ 53,446,133.39

Benefit Report Type:

Area Benefit (Census)

Proposed Beneficiaries
Total Low Mod Low/Mod%
Owner Households
0.0

of Persons 37911 31335 82.65

of Households 0.0

Proposed Accomplishments Total

of Singlefamily Units

of Multifamily Units 750
of Housing Units 750

Activity funds eligible for DREF (Ike Only)



Total acquisition compensation to own	ers			
# of Parcels acquired voluntarily				
# of Parcels acquired by admin settlem				
# of Parcels acquired by condemnation				
# of Properties				
LMI%:				
Proposed budgets for orga	anizations carrying o	ut Activity:	:	
Responsible Organization			Organization Type	Proposed Budge
Houston, City of			Local Government	\$ 53,446,133.39
Location Description:				
Activities to take place throughout in t 77099, 77339, 77345, 77373, 77377,		es 77001 - 7700	9, 77011 - 77051, 77053	3 - 77096, 77098,
Activity Description:				
assistance provided for the acquisitio exceed the Program budget. Allowab land to create green spaces and/or do serve to reduce density in vulnerable areas that have been impacted by muintended to reduce the impact of futur space. These activities will meet low to the space of the space.	le costs can be applied to the etention; post-closing costs re areas. The Program is volunt ultiple disasters or are at high re disasters while encouraging	following: Acquiritary and is inter risk of flooding g targeted revit	uisition of existing multifa ing the property; and der nded to assist residents of from future disasters. The	amily properties and molition, which will with moving out of he Program is also
Environmental Assessmen	t: UNDERWAY			
Environmental Reviews:	None			
Activity Attributes:	None			
Activity Supporting Documents	: No	ne		



Grantee Activity Number: HouBP_DA_LMI_21-134-000-C788_RA

Activity Title: HOU Relocation Assistance

Activity Type:

Relocation payments and assistance

Project Number:

0003

Projected Start Date:

12/11/2018

Project Draw Block by HUD:

Not Blocked

Activity Draw Block by HUD:

Not Blocked

Block Drawdown By Grantee:

Not Blocked

National Objective:

Low/Mod: Benefit to low- and moderate-income persons/families

Activity Status:

Under Way

Project Title:

City of Houston

Projected End Date:

08/31/2024

Project Draw Block Date by HUD:

08/18/2024 by Denise Hall

Activity Draw Block Date by HUD:

Total Budget:

Grant Number Total Budget Most Impacted and Distressed Budget

B-17-DM-48-0001 \$ 2,353,866.61 \$ 2,353,866.61

B-18-DP-48-0001 \$ 0.00 \$ 0.00

Total: \$2,353,866.61 \$2,353,866.61

Other Funds: \$ 0.00

Total: \$ 2,353,866.61

Benefit Report Type:

Direct (Households)

Proposed Beneficiaries	Total	Low	Mod	Low/Mod%
# Renter Households	612		612	100.00
# Owner Households				0.0
# of Households	612		612	100.00



Responsible Organization

Organization Type

Proposed Budget

Houston, City of

Local Government

\$ 2,353,866.61

Location Description:

Activities to take place throughout in the City of Houston. Zip Codes 77001 - 77009, 77011 - 77051, 77053 - 77096, 77098, 77099, 77339, 77345, 77373, 77377, 77489 and 77530.

Activity Description:

The City of Houston will offer relocation assistance that will assist multifamily units from areas with high flood risk. The Program is voluntary and is intended to assist residents with moving out of areas that have been impacted by multiple disasters or are at high risk of flooding from future disasters. The Program is also intended to reduce the impact of future disasters while encouraging targeted revitalization efforts and the creation of open space. These activities will meet low to the moderate-income national objective.

national objective.	ons and the creation of the	open space. These activities v	mi meet low to the moderate-income
Environmental Assessment	: UNDERWAY		
Environmental Reviews:	None		
Activity Attributes:	None		
Activity Supporting Documents:		None	



Grantee Activity Number: HouERP DA LMI 21-134-000-C788

HOU Economic Revitalization Activity Title:

Activity Type:

Econ. development or recovery activity that creates/retains jobs

Project Number:

0003

Projected Start Date:

01/18/2019

Project Draw Block by HUD:

Not Blocked

Activity Draw Block by HUD:

Not Blocked

Block Drawdown By Grantee:

Not Blocked

National Objective:

Low/Mod: Benefit to low- and moderate-income persons/families

Activity Status:

Under Way

Project Title:

City of Houston

Projected End Date:

08/31/2024

Project Draw Block Date by HUD:

08/18/2024 by Denise Hall

Activity Draw Block Date by HUD:

08/18/2024 by Denise Hall

Total Budget:

Grant Number Total Budget Most Impacted and Distressed Budget

B-17-DM-48-0001 \$ 30,264,834.00 \$ 30,264,834.00

B-18-DP-48-0001 \$ 0.00 \$ 0.00

\$ 30,264,834.00 \$ 30,264,834.00 Total:

Other Funds: \$ 0.00

Total: \$ 30,264,834.00

Benefit Report Type:

Direct (Person)

Proposed Beneficiaries Total Mod Low Low/Mod% # of Persons 350 350 100.00 # of Permanent Jobs Retained 100.00 350 350 # of Permanent Jobs Created 100.00

Proposed Accomplishments

of Businesses

of buildings (non-residential)

350 350

Total



Responsible Organization

Organization Type

Proposed Budget

Houston, City of

Local Government

\$ 30,264,834.00

Location Description:

Activities to take place throughout in the City of Houston. Zip Codes 77001 - 77009, 77011 - 77051, 77053 - 77096, 77098, 77099, 77339, 77345, 77373, 77377, 77489 and 77530.

Activity Description:

The City of Houston will offer an Economic Revitalization Program, which will support a comprehensive recovery. The Activity will include creation or retention of jobs for LMI persons through the provision of capital, credit, and technical assistance to businesses, including microenterprises. Assistance may be provided through loans or grants, and assistance may be part of a revolving loan fund. Economic revitalization Activities must contribute to the long-term recovery and restoration of housing. These activities will meet low to the moderate-income national objective.

Environmental Assessment	: UNDERWAY		
Environmental Reviews:	None		
Activity Attributes:	None		
Activity Supporting Documents:		None	



Grantee Activity Number: HouHBAP_DA_LMI_21-134-000-C788

Activity Title: HOU Homebuyer Assistance

Activity Type:

Homeownership Assistance to low- and moderate-income

Project Number:

0003

Projected Start Date:

01/04/2019

Project Draw Block by HUD:

Not Blocked

Activity Draw Block by HUD:

Not Blocked

Block Drawdown By Grantee:

Not Blocked

National Objective:

Low/Mod: Benefit to low- and moderate-income persons/families

Activity Status:

Under Way

Project Title:

City of Houston

Projected End Date:

08/31/2024

Project Draw Block Date by HUD:

08/18/2024 by Denise Hall

Activity Draw Block Date by HUD:

08/18/2024 by Denise Hall

Total Budget:

Grant Number Total Budget Most Impacted and Distressed Budget

B-17-DM-48-0001 \$ 23,581,829.00 \$ 23,581,829.00

B-18-DP-48-0001 \$ 0.00 \$ 0.00

<u>Total:</u> **\$23,581,829.00 \$23,581,829.00**

Other Funds: \$ 0.00

Total: \$ 23,581,829.00

Benefit Report Type:

Direct (Households)

Proposed BeneficiariesTotalLowModLow/Mod%# Owner Households708708100.00

Total

of Households 708 708 100.00

Proposed Accomplishments

of Singlefamily Units 708
of Housing Units 708



Responsible Organization

Organization Type

Proposed Budget

Houston, City of Local Government \$23,581,829.00

Location Description:

Activities to take place throughout in the City of Houston. Zip Codes 77001 - 77009, 77011 - 77051, 77053 - 77096, 77098, 77099, 77339, 77345, 77373, 77377, 77489 and 77530.

Activity Description:

The City of Houston will provide a Homebuyer Assistance Program, which will assist eligible applicant households earning up to 120% of the AMI with purchasing a home. The Homebuyer Assistance Program will prioritize households that were impacted by Hurricane Harvey to facilitate the movement of LMI households into new homes after their homes were damaged by Hurricane Harvey. Assistance may include Down-payment Assistance, closing-cost assistance, principal buydowns, and other direct financial assistance to homebuyers to finance the purchase of a home. These activities will meet low to the moderate-income national objective.

national objective.	·		
Environmental Assessment:	UNDERWAY		
Environmental Reviews:	None		
Activity Attributes:	None		
Activity Supporting Documents:	1	None	



Grantee Activity Number: HouHBAP DA UN 21-134-000-C788

Activity Title: HOU Homebuyer Assistance

Activity Type:

Homeownership Assistance (with waiver only)

Project Number:

0003

Projected Start Date:

01/04/2019

Project Draw Block by HUD:

Not Blocked

Activity Draw Block by HUD:

Not Blocked

Block Drawdown By Grantee:

Not Blocked

National Objective:

Urgent Need: A community development need having a particular urgency because existing conditions pose a serious and immediate

threat to the health and welfare of the community

Activity Status:

Under Way

Project Title:

City of Houston

Projected End Date:

08/31/2024

Project Draw Block Date by HUD:

08/18/2024 by Denise Hall

Activity Draw Block Date by HUD:

08/18/2024 by Denise Hall

Total Budget:

Grant Number Total Budget Most Impacted and Distressed Budget

B-17-DM-48-0001 \$ 10,106,499.00 \$ 10,106,499.00

B-18-DP-48-0001 \$ 0.00 \$ 0.00

Total: \$ 10,106,499.00 \$ 10,106,499.00

Other Funds: \$ 0.00

Total: \$ 10,106,499.00

Benefit Report Type:

Direct (Households)

Total Proposed Beneficiaries Mod Low/Mod% Low

Owner Households 303 0.00 # of Households 303 0.00

Proposed Accomplishments Total 303

of Singlefamily Units

of Multifamily Units

of Housing Units 303



Responsible Organization

Organization Type

Proposed Budget

Houston, City of

Local Government

\$ 10,106,499.00

Location Description:

Activities to take place throughout in the City of Houston. Zip Codes 77001 - 77009, 77011 - 77051, 77053 - 77096, 77098, 77099, 77339, 77345, 77373, 77377, 77489 and 77530.

Activity Description:

The City of Houston will provide a Homebuyer Assistance Program, which will assist eligible applicant households earning up to 120% of the AMI with purchasing a home. The Homebuyer Assistance Program will prioritize households that were impacted by Hurricane Harvey to facilitate the movement of LMI households into new homes after their homes were damaged by Hurricane Harvey. Assistance may include Down-payment Assistance, closing-cost assistance, principal buydowns, and other direct financial assistance to homebuyers to finance the purchase of a home. These activities will meet the urgent need national objective.

objective.			
Environmental Assessment:	UNDERWAY		
Environmental Reviews:	None		
Activity Attributes:	None		
Activity Supporting Documents:	I	None	



Grantee Activity Number: HouHoAP[CM]_DA_LMI_21-134-000-C788

Activity Title: HOU HAP City Managed Rehab. and Recon.

Activity Type:

Rehabilitation/reconstruction of residential structures

Project Number:

0003

Projected Start Date:

01/17/2019

Project Draw Block by HUD:

Not Blocked

Activity Draw Block by HUD:

Not Blocked

Block Drawdown By Grantee:

Not Blocked

National Objective:

Low/Mod: Benefit to low- and moderate-income persons/families

Activity Status:

Under Way

Project Title:

City of Houston

Projected End Date:

08/31/2024

Project Draw Block Date by HUD:

08/18/2024 by Denise Hall

Activity Draw Block Date by HUD:

08/18/2024 by Denise Hall

Total Budget:

Grant Number Total Budget Most Impacted and Distressed Budget

B-17-DM-48-0001 \$ 66,018,109.00 \$ 66,018,109.00

B-18-DP-48-0001 \$ 0.00 \$ 0.00

Total: \$66,018,109.00 \$66,018,109.00

Other Funds: \$ 0.00

Total: \$ 66,018,109.00

Benefit Report Type:

Direct (Households)

Proposed Beneficiaries Total Low Mod Low/Mod%

Owner Households 360 360 100.00
of Households 360 360 100.00

Proposed Accomplishments Total

of Singlefamily Units 360
of Housing Units 360

of Targeted Section 3 Labor Hours

of Section 3 Labor Hours

of Total Labor Hours



of Elevated Structures

33

of Substantially Rehabilitated Units

ELI Households (0-30% AMI)

Activity funds eligible for DREF (Ike Only)

#Units with other green

#Units deconstructed

#Sites re-used

#Units exceeding Energy Star

#Units with bus/rail access

#Low flow showerheads

#Low flow toilets

#Units with solar panels

#Dishwashers replaced

#Clothes washers replaced

#Refrigerators replaced

#Light fixtures (outdoors) replaced

#Light Fixtures (indoors) replaced

#Replaced hot water heaters

#Replaced thermostats

#Efficient AC added/replaced

#High efficiency heating plants

#Additional Attic/Roof Insulation

#Energy Star Replacement Windows

of Properties

Proposed budgets for organizations carrying out Activity:

Responsible Organization

Organization Type

Proposed Budget

Houston, City of

Local Government

\$66,018,109.00

Location Description:

Activities to take place throughout in the City of Houston. Zip Codes 77001 - 77009, 77011 - 77051, 77053 - 77096, 77098, 77099, 77339, 77345, 77373, 77377, 77489 and 77530.

Activity Description:

The City of Houston will manage and complete the construction process for the rehabilitation or reconstruction of damaged homes on behalf of homeowners. The City anticipates contracting with a firm(s) to provide design and construction services for the rehabilitation or reconstruction of damaged properties. These activities will meet low to the moderate-income national objective.

Environmental Assessment: UNDERWAY

Environmental Reviews: None

Activity Attributes: None



Environmental Reviews:	None		
Activity Supporting Documents:		None	



Grantee Activity Number: HouHoAP[CM]_DA_UN_21-134-000-C788

Activity Title: HOU HAP City Managed Rehab. and Recon.

Activity Type:

Rehabilitation/reconstruction of residential structures

Project Number:

0003

Projected Start Date:

01/18/2019

Project Draw Block by HUD:

Not Blocked

Activity Draw Block by HUD:

Not Blocked

Block Drawdown By Grantee:

Not Blocked

National Objective:

Urgent Need: A community development need having a particular urgency because existing conditions pose a serious and immediate

threat to the health and welfare of the community

Activity Status:

Under Way

Project Title:

City of Houston

Projected End Date:

08/31/2024

Project Draw Block Date by HUD:

08/18/2024 by Denise Hall

Activity Draw Block Date by HUD:

08/18/2024 by Denise Hall

Total Budget:

Grant Number Total Budget Most Impacted and Distressed Budget

B-17-DM-48-0001 \$ 2,041,798.00 \$ 2,041,798.00

B-18-DP-48-0001 \$ 0.00 \$ 0.00

Total: \$ 2,041,798.00 \$ 2,041,798.00

Other Funds: \$ 0.00

Total: \$ 2,041,798.00

Benefit Report Type:

Direct (Households)

Proposed Beneficiaries	Total	Low	Mod	Low/Mod%
# Renter Households				0.0
# Owner Households	11			0.00

of Households 11 0.00

Proposed Accomplishments Total

of Singlefamily Units 11

of Multifamily Units

of Housing Units 11



of Targeted Section 3 Labor Hours

of Section 3 Labor Hours

of Total Labor Hours

of Elevated Structures

of Substantially Rehabilitated Units

ELI Households (0-30% AMI)

Activity funds eligible for DREF (Ike Only)

#Units with other green

#Units deconstructed

#Sites re-used

#Units exceeding Energy Star

#Units with bus/rail access

#Low flow showerheads

#Low flow toilets

#Units with solar panels

#Dishwashers replaced

#Clothes washers replaced

#Refrigerators replaced

#Light fixtures (outdoors) replaced

#Light Fixtures (indoors) replaced

#Replaced hot water heaters

#Replaced thermostats

#Efficient AC added/replaced

#High efficiency heating plants

#Additional Attic/Roof Insulation

#Energy Star Replacement Windows

of Properties

Proposed budgets for organizations carrying out Activity:

Responsible Organization Organization Type Proposed Budget Houston, City of \$ 2,041,798.00 Local Government

4

Location Description:

Activities to take place throughout in the City of Houston. Zip Codes 77001 - 77009, 77011 - 77051, 77053 - 77096, 77098, 77099, 77339, 77345, 77373, 77377, 77489 and 77530.

Activity Description:

The City of Houston will manage and complete the construction process for the rehabilitation or reconstruction of damaged homes on behalf of homeowners. The City anticipates contracting with a firm(s) to provide design and construction services for the rehabilitation or reconstruction of damaged properties. These activities will meet the urgent need national objective.



Environmental Assessment: UNDERWAY

Environmental Reviews: None

Activity Attributes: None

Activity Supporting Documents: None



Grantee Activity Number: HouHoAP[Reimb]_DA_LMI_21-134-000-C788

Activity Title: HOU HAP Reimbursement

Activity Type:

Rehabilitation/reconstruction of residential structures

Project Number:

0003

Projected Start Date:

01/18/2019

Project Draw Block by HUD:

Not Blocked

Activity Draw Block by HUD:

Not Blocked

Block Drawdown By Grantee:

Not Blocked

National Objective:

Low/Mod: Benefit to low- and moderate-income persons/families

Activity Status:

Under Way

Project Title:

City of Houston

Projected End Date:

08/31/2024

Project Draw Block Date by HUD:

08/18/2024 by Denise Hall

Activity Draw Block Date by HUD:

08/18/2024 by Denise Hall

Total Budget:

Grant Number Total Budget Most Impacted and Distressed Budget

B-17-DM-48-0001 \$ 7,334,262.00 \$ 7,334,262.00

B-18-DP-48-0001 \$ 0.00 \$ 0.00

Total: \$7,334,262.00 \$7,334,262.00

Other Funds: \$ 0.00

Total: \$ 7,334,262.00

Benefit Report Type:

Direct (Households)

Proposed Beneficiaries	Total	Low	Mod	Low/Mod%
# Renter Households				0.0
# Owner Households	221		221	100.00
# of Households	221		221	100.00

Proposed Accomplishments
of Singlefamily Units

221

of Multifamily Units

of Housing Units 221

of Targeted Section 3 Labor Hours



of Section 3 Labor Hours

of Total Labor Hours

of Elevated Structures

aleu Structures

2

Local Government

of Substantially Rehabilitated Units

ELI Households (0-30% AMI)

Activity funds eligible for DREF (Ike Only)

#Units with other green

#Units deconstructed

#Sites re-used

#Units exceeding Energy Star

#Units with bus/rail access

#Low flow showerheads

#Low flow toilets

#Units with solar panels

#Dishwashers replaced

#Clothes washers replaced

#Refrigerators replaced

#Light fixtures (outdoors) replaced

#Light Fixtures (indoors) replaced

#Replaced hot water heaters

#Replaced thermostats

#Efficient AC added/replaced

#High efficiency heating plants

#Additional Attic/Roof Insulation

#Energy Star Replacement Windows

of Properties

Houston, City of

Proposed budgets for organizations carrying out Activity:

Responsible Organization Organization Type Proposed Budget

Location Description:

Activities to take place throughout in the City of Houston. Zip Codes 77001 - 77009, 77011 - 77051, 77053 - 77096, 77098, 77099, 77339, 77345, 77373, 77377, 77489 and 77530.

Activity Description:

The City of Houston will offer a reimbursement option to households will have completed partial or full repairs on their homes before applying to the Program. These activities will meet low to the moderate-income national objective.



\$ 7.334.262.00

Environmental Assessment: UNDERWAY

Environmental Reviews: None

Activity Attributes: None

Activity Supporting Documents: None



Grantee Activity Number: HouHoAP[Reimb] DA UN 21-134-000-C788

Activity Title: HOU HAP Reimbursement

Activity Type:

Rehabilitation/reconstruction of residential structures

Project Number:

0003

Projected Start Date:

01/17/2019

Project Draw Block by HUD:

Not Blocked

Activity Draw Block by HUD:

Not Blocked

Block Drawdown By Grantee:

Not Blocked

National Objective:

Urgent Need: A community development need having a particular urgency because existing conditions pose a serious and immediate

threat to the health and welfare of the community

Activity Status:

Under Way

Project Title:

City of Houston

Projected End Date:

08/31/2024

Project Draw Block Date by HUD:

08/18/2024 by Denise Hall

Activity Draw Block Date by HUD:

08/18/2024 by Denise Hall

Total Budget:

Grant Number Total Budget Most Impacted and Distressed Budget

B-17-DM-48-0001 \$ 6,790,040.00 \$ 6,790,040.00

B-18-DP-48-0001 \$ 0.00 \$ 0.00

Total: \$6,790,040.00 \$6,790,040.00

Other Funds: \$ 0.00

Total: \$ 6,790,040.00

Benefit Report Type:

Direct (Households)

Total Proposed Beneficiaries Mod Low Low/Mod% # Renter Households 0.0

Owner Households 205 0.00

0.00 # of Households 205

Proposed Accomplishments Total

of Singlefamily Units 205

of Multifamily Units

of Housing Units 205



of Targeted Section 3 Labor Hours

of Section 3 Labor Hours

of Total Labor Hours

of Elevated Structures

of Substantially Rehabilitated Units

ELI Households (0-30% AMI)

Activity funds eligible for DREF (Ike Only)

#Units with other green

#Units deconstructed

#Sites re-used

#Units exceeding Energy Star

#Units with bus/rail access

#Low flow showerheads

#Low flow toilets

#Units with solar panels

#Dishwashers replaced

#Clothes washers replaced

#Refrigerators replaced

#Light fixtures (outdoors) replaced

#Light Fixtures (indoors) replaced

#Replaced hot water heaters

#Replaced thermostats

#Efficient AC added/replaced

#High efficiency heating plants

#Additional Attic/Roof Insulation

#Energy Star Replacement Windows

of Properties

Proposed budgets for organizations carrying out Activity:

Responsible OrganizationOrganization TypeProposed BudgetHouston, City ofLocal Government\$ 6,790,040.00

7

Location Description:

Activities to take place throughout in the City of Houston. Zip Codes 77001 - 77009, 77011 - 77051, 77053 - 77096, 77098, 77099, 77339, 77345, 77373, 77377, 77489 and 77530.

Activity Description:

The City of Houston will offer a reimbursement option to households will have completed partial or full repairs on their homes before applying to the Program. These activities will meet the urgent need national objective.



Environmental Assessment: UNDERWAY

Environmental Reviews: None

Activity Attributes: None

Activity Supporting Documents: None



Grantee Activity Number: HouMFRP_DA_LMI_21-134-000-C788

Activity Title: HOU Multifamily Rental

Activity Type:

Affordable Rental Housing

Project Number:

0003

Projected Start Date:

01/04/2019

Project Draw Block by HUD:

Not Blocked

Activity Draw Block by HUD:

Not Blocked

Block Drawdown By Grantee:

Not Blocked

National Objective:

Low/Mod: Benefit to low- and moderate-income persons/families

Activity Status:

Under Way

Project Title:

City of Houston

Projected End Date:

08/31/2024

Project Draw Block Date by HUD:

08/18/2024 by Denise Hall

Activity Draw Block Date by HUD:

08/18/2024 by Denise Hall

Total Budget:

Grant Number Total Budget Most Impacted and Distressed Budget

B-17-DM-48-0001 \$ 225,050,472.00 \$ 225,050,472.00 B-18-DP-48-0001 \$ 225,000,000.00 \$ 225,000,000.00

<u>Total:</u> **\$450,050,472.00 \$450,050,472.00**

Other Funds: \$ 0.00

Total: \$ 450,050,472.00

Benefit Report Type:

Direct (Households)

Proposed Beneficiaries	Total	Low	Mod	Low/Mod%
# Renter Households	1967		1967	100.00
# of Households	1967		1967	100.00

Proposed Accomplishments	Total
# of Multifamily Units	1967
# of Housing Units	1967
# of Targeted Section 3 Labor Hours	1
# of Section 3 Labor Hours	1
# of Total Labor Hours	1



Responsible Organization Organization Type Proposed Budget

Houston, City of Local Government \$450,050,472.00

Location Description:

Activities to take place throughout in the City of Houston. Zip Codes 77001 - 77009, 77011 - 77051, 77053 - 77096, 77098, 77099, 77339, 77345, 77373, 77377, 77489 and 77530.

Activity Description:

The City of Houston will offer a Multifamily Rental Housing Program to LMI households. The Program will include new construction, acquisition, and/or rehabilitation of multifamily rental housing, and strategic land Acquisition for multifamily developments. The Program will address the affordable housing shortage and meet the needs of disaster-impacted rental households, including those in public housing. These activities will meet low to the moderate-income national objective.

 ,	,	,	 	 	 	 	 ,

Environmental Assessment: UNDERWAY

Environmental Reviews: None

Activity Attributes

Subject to Section 3 Requirements: Yes

Activity Supporting Documents: None

Grantee Activity Number: HouPS_DA_LMI_21-134-000-C788

Activity Title: HOU Public Services

Activity Type:

Public services

Project Number:

0003

Projected Start Date:

01/18/2019

Project Draw Block by HUD:

Not Blocked

Activity Draw Block by HUD:

Not Blocked

Block Drawdown By Grantee:

Not Blocked

National Objective:

Low/Mod: Benefit to low- and moderate-income persons/families

Activity Status:

Under Way

Project Title:

City of Houston

Projected End Date:

08/31/2024

Project Draw Block Date by HUD:

08/18/2024 by Denise Hall

Activity Draw Block Date by HUD:

08/18/2024 by Denise Hall

Total Budget:

Grant Number Total Budget Most Impacted and Distressed Budget

B-17-DM-48-0001 \$ 60,000,000.00 \$ 60,000,000.00

B-18-DP-48-0001 \$ 0.00 \$ 0.00

Total: \$60,000,000.00 \$60,000,000.00

Other Funds: \$ 0.00

Total: \$ 60,000,000.00

Benefit Report Type:

Direct (Person)

Proposed Beneficiaries Total Low Mod Low/Mod%

of Persons 300000 150000 150000 100.00

Proposed budgets for organizations carrying out Activity:

Houston, City of Local Government \$60,000,000.00



Location Description:

Activities to take place throughout in the City of Houston. Zip Codes 77001 - 77009, 77011 - 77051, 77053 - 77096, 77098, 77099, 77339, 77345, 77373, 77377, 77489 and 77530.

Activity Description:

The City of Houston will provide public services which will provide a comprehensive approach to recovery for city residents. These services will support city residents in find housing, remedying housing issues, and/or becoming more resilient in future disasters, thus creating a stronger, more prepared community. Services will be made accessible to individuals with wide-ranging barriers through varying outreach strategies, partnerships with organizations serving people with disabilities, and accommodations, as needed. Public services may include housing counseling, legal assistance, transportation services, fair housing services, health/mental health services, employment training, workforce development, and other services to address the needs of those impacted by Hurricane Harvey. These activities will meet low to the moderate-income national objective.

Environmental Assessment	: UNDERWAY		
Environmental Reviews:	None		
Activity Attributes:	None		
Activity Supporting Documents:		None	



Grantee Activity Number: HouSFDP_DA_LMI_21-134-000-C788

Activity Title: HOU Single Family Development

Activity Type:

Construction of new housing

Project Number:

0003

Projected Start Date:

01/04/2019

Project Draw Block by HUD:

Not Blocked

Activity Draw Block by HUD:

Not Blocked

Block Drawdown By Grantee:

Not Blocked

National Objective:

Low/Mod: Benefit to low- and moderate-income persons/families

Activity Status:

Under Way

Project Title:

City of Houston

Projected End Date:

08/31/2024

Project Draw Block Date by HUD:

08/18/2024 by Denise Hall

Activity Draw Block Date by HUD:

08/18/2024 by Denise Hall

Total Budget:

Grant Number Total Budget Most Impacted and Distressed Budget

B-17-DM-48-0001 \$ 60,000,000.00 \$ 60,000,000.00

B-18-DP-48-0001 \$ 0.00 \$ 0.00

Total: \$60,000,000.00 \$60,000,000.00

Other Funds: \$ 0.00

Total: \$ 60,000,000.00

Benefit Report Type:

Direct (Households)

Proposed Beneficiaries	Total	Low	Mod	Low/Mod%
# Owner Households	226		226	100.00
# of Households	226		226	100.00

Proposed Accomplishments	Total
# of Singlefamily Units	226
# of Housing Units	226
# of Targeted Section 3 Labor Hours	1
# of Section 3 Labor Hours	1
# of Total Labor Hours	1



of Elevated Structures

ELI Households (0-30% AMI)

Activity funds eligible for DREF (Ike Only)

#Units with other green

#Sites re-used

#Units exceeding Energy Star

#Units with bus/rail access

#Low flow showerheads

#Low flow toilets

#Units with solar panels

Proposed budgets for organizations carrying out Activity:

Responsible OrganizationOrganization TypeProposed BudgetHouston, City ofLocal Government\$ 60,000,000.00

Location Description:

Activities to take place throughout in the City of Houston. Zip Codes 77001 - 77009, 77011 - 77051, 77053 - 77096, 77098, 77099, 77339, 77345, 77373, 77377, 77489 and 77530.

Activity Description:

The City of Houston will offer a Single Family Development Program to LMI homebuyers. This Program will work in conjunction with other recovery programs to provide housing options for those directly impacted by Hurricane Harvey and those indirectly impacted due to the resulting shortage of available housing. These activities will meet low to the moderate-income national objective.

F!	A	LINIDEDWAY
Environmental	Assessment:	UNDERWAY

Environmental Reviews: None

Activity Attributes

Subject to Section 3 Requirements: Yes

Activity Supporting Documents: None



Grantee Activity Number: HouSRP_DA_LMI_21-134-000-C788

Activity Title: HOU Small Rental

Activity Type:

Affordable Rental Housing

Project Number:

0003

Projected Start Date:

01/04/2019

Project Draw Block by HUD:

Not Blocked

Activity Draw Block by HUD:

Not Blocked

Block Drawdown By Grantee:

Not Blocked

National Objective:

Low/Mod: Benefit to low- and moderate-income persons/families

Activity Status:

Under Way

Project Title:

City of Houston

Projected End Date:

08/31/2024

Project Draw Block Date by HUD:

08/18/2024 by Denise Hall

Activity Draw Block Date by HUD:

08/18/2024 by Denise Hall

Total Budget:

Grant Number Total Budget Most Impacted and Distressed Budget

B-17-DM-48-0001 \$ 24,960,000.00 \$ 24,960,000.00

B-18-DP-48-0001 \$ 0.00 \$ 0.00

Total: \$24,960,000.00 \$24,960,000.00

Other Funds: \$ 0.00

Total: \$ 24,960,000.00

Benefit Report Type:

Direct (Households)

Proposed Beneficiaries	Total	Low	Mod	Low/Mod%
# Renter Households	86		86	100.00
# of Households	86		86	100.00

Proposed Accomplishments	Total
# of Multifamily Units	86
# of Housing Units	86
# of Targeted Section 3 Labor Hours	1
# of Section 3 Labor Hours	1
# of Total Labor Hours	1



Houston, City of Local Government \$24,960,000.00

Location Description:

Activities to take place throughout in the City of Houston. Zip Codes 77001 - 77009, 77011 - 77051, 77053 - 77096, 77098, 77099, 77339, 77345, 77373, 77377, 77489 and 77530.

Activity Description:

The City of Houston will provide a Small Rental Program to rebuild the affordable rental housing stock by rehabilitating small rental properties (defined in this program as individual buildings with no more than 7 residential units) and create new housing stock through infill development of new small rental properties. The Program will provide financial assistance through forgivable loans to property owners and developers who serve an LMI market. These activities will meet low to the moderate-income national objective.

Environmental Assessment: UNDERWAY

Environmental Reviews: None

Activity Attributes

Subject to Section 3 Requirements: Yes

Activity Supporting Documents: None

Grantee Activity Number: HouSRP_DA_LMI_21-134-000-C788_RA

Activity Title: HOU Relocation Assistance

Activity Type:

Relocation payments and assistance

Project Number:

0003

Projected Start Date:

01/03/2019

Project Draw Block by HUD:

Not Blocked

Activity Draw Block by HUD:

Not Blocked

Block Drawdown By Grantee:

Not Blocked

National Objective:

Low/Mod: Benefit to low- and moderate-income persons/families

Activity Status:

Under Way

Project Title:

City of Houston

Projected End Date:

08/31/2024

Project Draw Block Date by HUD:

08/18/2024 by Denise Hall

Activity Draw Block Date by HUD:

Total Budget:

Grant Number Total Budget Most Impacted and Distressed Budget

B-17-DM-48-0001 \$ 40,000.00 \$ 40,000.00

B-18-DP-48-0001 \$ 0.00 \$ 0.00

Total: \$40,000.00 \$40,000.00

Other Funds: \$ 0.00

Total: \$40,000.00

Benefit Report Type:

Direct (Households)

Proposed Beneficiaries	Total	Low	Mod	Low/Mod%
# Renter Households	4		4	100.00
# Owner Households				0.0
# of Households	4		4	100.00



Responsible Organization

Organization Type

Proposed Budget

Houston, City of

Local Government

\$ 40,000.00

Location Description:

Activities to take place throughout in the City of Houston. Zip Codes 77001 - 77009, 77011 - 77051, 77053 - 77096, 77098, 77099, 77339, 77345, 77373, 77377, 77489 and 77530.

Activity Description:

The City of Houston will provide relocation assistance that will assist approximately 4 small rental units. The Program will provide financial assistance through forgivable loans to property owners and developers who serve an LMI market. These activities will meet low to the moderate-income national objective.

Environmental Assessment: UNDERWAY

Environmental Reviews: None

Activity Attributes: None

Activity Supporting Documents: None

Project # / 0004 / Harris County

Grantee Activity Number: HCARP DA LMI 19-147-002-B490

HC Affordable Rental Program Activity Title:

Activity Type:

Affordable Rental Housing

Project Number:

0004

Projected Start Date:

02/09/2019

Project Draw Block by HUD:

Not Blocked

Activity Draw Block by HUD:

Not Blocked

Block Drawdown By Grantee:

Not Blocked

National Objective:

Low/Mod: Benefit to low- and moderate-income persons/families

Activity Status:

Under Way

Project Title:

Harris County

Projected End Date:

08/14/2024

Project Draw Block Date by HUD:

08/18/2024 by Denise Hall

Activity Draw Block Date by HUD:

08/18/2024 by Denise Hall

Total Budget:

Total:

Grant Number Total Budget Most Impacted and Distressed Budget

B-17-DM-48-0001 \$ 76,388,178.00 \$ 76,388,178.00

B-18-DP-48-0001 \$ 168,000,000.00 \$ 168,000,000.00 \$ 244,388,178.00

Other Funds: \$ 0.00

Total: \$ 244,388,178.00

\$ 244,388,178.00

Benefit Report Type:

Direct (Households)

Proposed Beneficiaries Total Mod Low Low/Mod%

Renter Households 1761 1761 100.00 # of Households 1761 1761 100.00

Proposed Accomplishments Total

of Multifamily Units # of Housing Units

of Targeted Section 3 Labor Hours

of Section 3 Labor Hours

of Total Labor Hours

1761 1761



Responsible Organization Organization Proposed Budget

Harris, County Local Government \$ 244,388,178.00

Location Description:

Activities shall take place in Harris County. Zip Codes 77001 - 77009, 77011-77096, 77098-77099, 77336, 77338-77339, 77345, 77346, 77357, 77373, 77375, 77377, 77379, 77383, 77388, 77389, 77396, 77401, 77411, 77413, 77429, 77433, 77447, 77449, 77450, 77477, 77479, 77484, 77489, 77491, 77493, 77494, 77502 - 77508, 77520 - 77521, 77523, 77530, 77532, 77536, 77546, 77547, 77562, 77571, 77572, 77581, 77586, 77587 and 77598.

Activity Description:

Harris County will offer an affordable rental program that will provide affordable housing units for low to moderate income households. The affordable rental program is designed to provide funds for case-management services for displaced renter households and acquisition, rehabilitation, reconstruction, and new construction of affordable multi-family Housing projects in areas impacted by Hurricane Harvey. These activities will meet low to moderate income national objective.

Environmental Assessment:	UNDERWAY		
Environmental Reviews:	None		
Activity Attributes:	lone		
Activity Supporting Documents:		None	

Grantee Activity Number: HCARP_DA_LMI_19-147-002-B490_PS

Activity Title: HC Affordable Rental Program

Activity Type:

Public services

Project Number:

0004

Projected Start Date:

02/08/2019

Project Draw Block by HUD:

Not Blocked

Activity Draw Block by HUD:

Not Blocked

Block Drawdown By Grantee:

Not Blocked

National Objective:

Low/Mod: Benefit to low- and moderate-income persons/families

Activity Status:

Under Way

Project Title:

Harris County

Projected End Date:

08/13/2024

Project Draw Block Date by HUD:

08/18/2024 by Denise Hall

Activity Draw Block Date by HUD:

Total Budget:

Grant Number Total Budget Most Impacted and Distressed Budget

B-17-DM-48-0001 \$ 4,500,000.00 \$ 4,500,000.00

B-18-DP-48-0001 \$ 0.00 \$ 0.00

Total: \$4,500,000.00 \$4,500,000.00

Other Funds: \$ 0.00

Total: \$4,500,000.00

Benefit Report Type:

Direct (Person)

of Cases opened

Proposed Beneficiaries Total Low Mod Low/Mod%

of Persons 500 500 100.00

of Cases closed 0.0

0.0



Responsible Organization

Organization Type

Proposed Budget

Harris, County Local Government \$4,500,000.00

Location Description:

Activities shall take place in Harris County. Zip Codes 77001 - 77009, 77011-77096, 77098-77099, 77336, 77338-77339, 77345, 77346, 77357, 77373, 77375, 77377, 77379, 77383, 77388, 77389, 77396, 77401, 77411, 77413, 77429, 77433, 77447, 77449, 77450, 77477, 77479, 77484, 77489, 77491, 77493, 77494, 77502 - 77508, 77520 - 77521, 77523, 77530, 77532, 77536, 77546, 77547, 77562, 77571, 77572, 77581, 77586, 77587 and 77598.

Activity Description:

Harris County will offer case management services for low to moderate income households of the Affordable Rental Program. The affordable rental program is designed to provide funds for case-management services for displaced renter households and acquisition, rehabilitation, reconstruction, and new construction of affordable multi-family Housing projects in areas impacted by Hurricane Harvey. These activities will meet low to moderate income national objective.

Hurricane Harvey. These activities will n	neet low to moderate income national objective.
Environmental Assessment:	UNDERWAY
Environmental Reviews:	None
Activity Attributes:	one
Activity Supporting Documents:	None



Grantee Activity Number: HCBP_DA_LMH_19-147-002-B490_HA

Activity Title: HC Buyout & Acquisition

Activity Type:

Homeownership Assistance to low- and moderate-income

Project Number:

0004

Projected Start Date:

12/07/2020

Project Draw Block by HUD:

Not Blocked

Activity Draw Block by HUD:

Not Blocked

Block Drawdown By Grantee:

Not Blocked

National Objective:

Low/Mod: Benefit to low- and moderate-income persons/families

Activity Status:

Under Way

Project Title:

Harris County

Projected End Date:

08/15/2024

Project Draw Block Date by HUD:

08/18/2024 by Denise Hall

Activity Draw Block Date by HUD:

Total Budget:

Grant Number Total Budget Most Impacted and Distressed Budget

B-17-DM-48-0001 \$ 1,750,000.00 \$ 1,750,000.00

B-18-DP-48-0001 \$ 0.00 \$ 0.00

Total: \$1,750,000.00 \$1,750,000.00

Other Funds: \$ 0.00

Total: \$ 1,750,000.00

Benefit Report Type:

Direct (Households)

 Proposed Beneficiaries
 Total
 Low
 Mod
 Low/Mod%

 # Owner Households
 40
 40
 100.00

 # of Households
 40
 40
 100.00

Proposed Accomplishments
of Singlefamily Units

40

of Multifamily Units

of Housing Units 40



Responsible OrganizationOrganization TypeProposed BudgetHarris CountyLocal Government\$ 0.00Harris, CountyLocal Government\$ 0.00

Location Description:

Activities shall take place in Harris County. Zip Codes 77001 - 77009, 77011-77096, 77098-77099, 77336, 77338-77339, 77345, 77346, 77357, 77373, 77375, 77377, 77379, 77383, 77388, 77389, 77396, 77401, 77411, 77413, 77429, 77433, 77447, 77449, 77450, 77477, 77479, 77484, 77489, 77491, 77493, 77494, 77502 - 77508, 77520 - 77521, 77523, 77530, 77532, 77536, 77546, 77547, 77562, 77571, 77572, 77581, 77586, 77587 and 77598.

Activity Description:

Harris County will purchase—from voluntarily selling homeowners—homes damaged by Hurricane Harvey and/or located in areas of severe flood risk and remove the homes, which will assist the homeowners in moving out of harm's way of future disasters. These activities will meet low to the moderate-income national objective.

disasters. These activities will meet lo	disasters. These activities will meet low to the moderate-income national objective.		
Environmental Assessment:			
Environmental Reviews:	None		
Activity Attributes:	None		
Activity Supporting Documents	:	None	



Grantee Activity Number: HCBP_DA_LMHI_19-147-002-B490_HI

Activity Title: HC Buyout & Acquisition

Activity Type:

Housing incentives to encourage resettlement

Project Number:

0004

Projected Start Date:

12/07/2020

Project Draw Block by HUD:

Not Blocked

Activity Draw Block by HUD:

Not Blocked

Block Drawdown By Grantee:

Not Blocked

National Objective:

Low/Mod: Benefit to low- and moderate-income persons/families

Activity Status:

Under Way

Project Title:

Harris County

Projected End Date:

08/15/2024

Project Draw Block Date by HUD:

08/18/2024 by Denise Hall

Activity Draw Block Date by HUD:

Total Budget:

Grant Number Total Budget Most Impacted and Distressed Budget

B-17-DM-48-0001 \$ 2,600,000.00 \$ 2,600,000.00

B-18-DP-48-0001 \$ 0.00 \$ 0.00

Total: \$2,600,000.00 \$2,600,000.00

Other Funds: \$ 0.00

Total: \$ 2,600,000.00

Benefit Report Type:

Direct (Households)

Proposed Beneficiaries	Total	Low	Mod	Low/Mod%
# Renter Households				0.0
# Owner Households	130		130	100.00
# of Households	130		130	100.00

Proposed Accomplishments
of Singlefamily Units

130

of Multifamily Units

of Housing Units 130



Responsible Organization Organization Type Proposed Budget Harris County Local Government \$ 0.00 Harris, County Local Government \$ 0.00

Location Description:

Activities shall take place in Harris County. Zip Codes 77001 - 77009, 77011-77096, 77098-77099, 77336, 77338-77339, 77345, 77346, 77357, 77365, 77373, 77375, 77377, 77379, 77383, 77388, 77389, 77396, 77401, 77411, 77413, 77429, 77433, 77447, 77417,77449, 77450, 77477, 77479, 77484, 77489, 77491, 77493, 77494, 77502 - 77508, 77520 - 77521, 77523, 77530, 77532, 77536, 77546, 77547, 77562, 77571, 77572, 77581, 77586, 77587 and 77598.

Activity Description:

from valuate silv colling because we have a demonstrate by the silver and for the silver and silve

areas of severe flood risk and remove disasters. These activities will meet to	the homes, which will assist	t the homeowners in moving out	
Environmental Assessmen	t:		
Environmental Reviews:	None		
Activity Attributes:	None		
Activity Supporting Documents	: No	one	



Grantee Activity Number: HCBP_DA_LMHI_19-147-002-B490_RA

Activity Title: HC Buyout & Acquisition

Activity Type:

Relocation payments and assistance

Project Number:

0004

Projected Start Date:

12/07/2020

Project Draw Block by HUD:

Not Blocked

Activity Draw Block by HUD:

Not Blocked

Block Drawdown By Grantee:

Not Blocked

National Objective:

Low/Mod: Benefit to low- and moderate-income persons/families

Activity Status:

Under Way

Project Title:

Harris County

Projected End Date:

08/15/2024

Project Draw Block Date by HUD:

08/18/2024 by Denise Hall

Activity Draw Block Date by HUD:

Total Budget:

Grant Number Total Budget Most Impacted and Distressed Budget

B-17-DM-48-0001 \$ 120,965,000.00 \$ 120,965,000.00

B-18-DP-48-0001 \$ 0.00 \$ 0.00

<u>Total:</u> **\$ 120,965,000.00 \$ 120,965,000.00**

Other Funds: \$ 0.00

Total: \$ 120,965,000.00

Benefit Report Type:

Direct (Households)

Proposed Beneficiaries	Total	Low	Mod	Low/Mod%
# Renter Households				0.0
# Owner Households	600		600	100.00
# of Households	600		600	100.00



Responsible Organization Organization Type Proposed Budget Harris County Local Government \$ 0.00 Harris, County Local Government \$ 0.00

Location Description:

Activities shall take place in Harris County. Zip Codes 77001 - 77009, 77011-77096, 77098-77099, 77336, 77338-77339, 77345, 77346, 77357, 77365, 77373, 77375, 77377, 77379, 77383, 77388, 77389, 77396, 77401, 77411, 77413, 77429, 77433, 77447, 77410, 77411, 77413, 77429, 77433, 77447, 77410, 77411, 77413, 77429, 77433, 77447, 77410, 77411, 77413, 77429, 77433, 77447, 77410, 77411, 77413, 77429, 77433, 77447, 77411, 77413, 77429, 77431, 77411, 77413, 77429, 77431, 77411, 77413, 77411, 77411, 77413, 774111, 774111, 774177449, 77450, 77477, 77479, 77484, 77489, 77491, 77493, 77494, 77502 - 77508, 77520 - 77521, 77523, 77530, 77532, 77536, 77546, 77547, 77562, 77571, 77572, 77581, 77586, 77587 and 77598.

Activity Description:

Harris County purchase—from voluntarily selling homeowners—homes damaged by Hurricane Harvey and/or located in areas

of severe flood risk and remove the homes, which will assist the homeowners in moving out of harm's way of future disasters. These activities will meet low to the moderate-income national objective.				
Environmental Assessmen	t:			
Environmental Reviews:	None			
Activity Attributes:	None			
Activity Supporting Documents	:	None		



Grantee Activity Number: HCBP_DA_LMI_19-147-002-B490_ACQ

Activity Title: HC Buyout & Acquisition

Activity Type:

Acquisition - buyout of residential properties

Project Number:

0004

Projected Start Date:

02/09/2019

Project Draw Block by HUD:

Not Blocked

Activity Draw Block by HUD:

Not Blocked

Block Drawdown By Grantee:

Not Blocked

National Objective:

Low/Mod: Benefit to low- and moderate-income persons/families

Activity Status:

Under Way

Project Title:

Harris County

Projected End Date:

08/14/2024

Project Draw Block Date by HUD:

08/18/2024 by Denise Hall

Activity Draw Block Date by HUD:

08/18/2024 by Denise Hall

Total Budget:

Grant Number Total Budget Most Impacted and Distressed Budget

B-17-DM-48-0001 \$ 67,279,005.07 \$ 67,279,005.07

B-18-DP-48-0001 \$ 0.00 \$ 0.00

Total: \$67,279,005.07 \$67,279,005.07

Other Funds: \$ 0.00

Total: \$ 67,279,005.07

Benefit Report Type:

Direct (Households)

Proposed BeneficiariesTotalLowModLow/Mod%# Owner Households320320100.00

Owner Households 320 320 100.00 # of Households 320 320 100.00

Proposed Accomplishments

of Singlefamily Units

320

of Housing Units 320

Activity funds eligible for DREF (Ike Only)

Total acquisition compensation to owners

of Parcels acquired voluntarily



of Parcels acquired by admin settlement # of Parcels acquired by condemnation # of Properties

Proposed budgets for organizations carrying out Activity:

Responsible Organization Organization Type Proposed Budget Harris, County Local Government \$ 67,279,005.07

Location Description:

Activities shall take place in Harris County. Zip Codes 77001 - 77009, 77011-77096, 77098-77099, 77336, 77338-77339, 77345, 77346, 77357, 77365, 77373, 77375, 77377, 77379, 77383, 77388, 77389, 77396, 77401, 77411, 77413, 77429, 77433, 77447, 77417,77449, 77450, 77477, 77479, 77484, 77489, 77491, 77493, 77494, 77502 - 77508, 77520 - 77521, 77523, 77530, 77532, 77536, 77546, 77547, 77562, 77571, 77572, 77581, 77586, 77587 and 77598.

Activity Description:

Harris County will offer buyout assistance for households and commercial properties. Assistance will be provided to homeowners and commercial property owners who are located in a floodplain or reside in a repetitive flood area and who agree to relocate to outside the floodplain or a location of reduced flood risk. These activities will meet low to moderate income national objective.

Environmental Assessment:	UNDERWAY
Environmental Reviews:	None
Activity Attributes:	one
Activity Supporting Documents:	None



Grantee Activity Number: HCBP_DA_UN_19-147-002-B490_HA

Activity Title: HC Buyout & Acquisition

Activity Type:

Homeownership Assistance (with waiver only)

Project Number:

0004

Projected Start Date:

12/07/2020

Project Draw Block by HUD:

Not Blocked

Activity Draw Block by HUD:

Not Blocked

Block Drawdown By Grantee:

Not Blocked

National Objective:

Urgent Need: A community development need having a particular urgency because existing conditions pose a serious and immediate

threat to the health and welfare of the community

Activity Status:

Under Way

Project Title:

Harris County

Projected End Date:

08/15/2024

Project Draw Block Date by HUD:

08/18/2024 by Denise Hall

Activity Draw Block Date by HUD:

Total Budget:

Grant Number Total Budget Most Impacted and Distressed Budget

B-17-DM-48-0001 \$ 650,000.00 \$ 650,000.00

B-18-DP-48-0001 \$ 0.00 \$ 0.00

<u>Total:</u> \$ 650,000.00 \$ 650,000.00

Other Funds: \$ 0.00

Total: \$ 650,000.00

Benefit Report Type:

Direct (Households)

Proposed BeneficiariesTotalLowModLow/Mod%# Owner Households150.00

of Households 15 0.00

Proposed Accomplishments Total

of Singlefamily Units 15

of Multifamily Units

of Housing Units 15



Responsible Organization

Organization Type

Proposed Budget

Harris, County

Local Government

\$650,000.00

Location Description:

Activities shall take place in Harris County. Zip Codes 77001 - 77009, 77011-77096, 77098-77099, 77336, 77338-77339, 77345, 77346, 77357, 77365, 77373, 77375, 77377, 77379, 77383, 77388, 77389, 77396, 77401, 77411, 77413, 77429, 77433, 77447, 77410, 77411, 77413, 77429, 77433, 77447, 77410, 77411, 77413, 77429, 77431, 77411, 77413, 77429, 77431, 77411, 77413, 77429, 77431, 77411, 77413, 77429, 77431, 77411, 77413, 77411, 77411, 77413, 774111, 774111, 774177449, 77450, 77477, 77479, 77484, 77489, 77491, 77493, 77494, 77502 - 77508, 77520 - 77521, 77523, 77530, 77532, 77549, 77490, 7749177536, 77546, 77547, 77562, 77571, 77572, 77581, 77586, 77587 and 77598.

Activity Description:

Harris County will purchase—from voluntarily selling homeowners—homes damaged by Hurricane Harvey and/or located in

areas of severe flood risk and remove the homes, which will assist the homeowners in moving out of harm's way of future disasters. These activities will meet the urgent need national objective.				
Environmental Assessmen	::			
Environmental Reviews:	None			
Activity Attributes:	None			
Activity Supporting Documents	None			



Grantee Activity Number: HCComBP_DA_LMI_19-147-002-B490_ACQ

Activity Title: HC Commercial Buyout

Activity Type:

Acquisition - general

Project Number:

0004

Projected Start Date:

02/10/2019

Project Draw Block by HUD:

Not Blocked

Activity Draw Block by HUD:

Not Blocked

Block Drawdown By Grantee:

Not Blocked

National Objective:

Low/Mod: Benefit to low- and moderate-income persons/families

Activity Status:

Under Way

Project Title:

Harris County

Projected End Date:

08/15/2024

Project Draw Block Date by HUD:

08/18/2024 by Denise Hall

Activity Draw Block Date by HUD:

08/18/2024 by Denise Hall

Total Budget:

Grant Number Total Budget Most Impacted and Distressed Budget

B-17-DM-48-0001 \$ 7,512,872.00 \$ 7,512,872.00

B-18-DP-48-0001 \$ 0.00 \$ 0.00

Total: \$7,512,872.00 \$7,512,872.00

Other Funds: \$ 0.00

Total: \$ 7,512,872.00

Benefit Report Type:

Direct (Households)

Proposed Beneficiaries	Total	Low	Mod	Low/Mod%
# Renter Households				0.0
# Owner Households	20		20	100.00
# of Households	20		20	100.00
# of Permanent Jobs Created				0.0

Proposed Accomplishments
of Singlefamily Units

20

of Multifamily Units

of Housing Units 20



Total acquisition compensation to owners # of Parcels acquired voluntarily

of Parcels acquired by admin settlement

of Parcels acquired by condemnation

of buildings (non-residential)

of Properties

Proposed budgets for organizations carrying out Activity:

Responsible Organization Organization Type Proposed Budget Harris, County Local Government \$ 7,512,872.00

Location Description:

Activities shall take place in Harris County. Zip Codes 77001 - 77009, 77011-77096, 77098-77099, 77336, 77338-77339, 77345, 77346, 77357, 77365, 77373, 77375, 77377, 77379, 77383, 77388, 77389, 77396, 77401, 77411, 77413, 77429, 77433, 77447, 77449, 77450, 77477, 77479, 77484, 77489, 77491, 77493, 77494, 77502 - 77508, 77520 - 77521, 77523, 77530, 77532, 77536, 77546, 77547, 77562, 77571, 77572, 77581, 77586, 77587 and 77598.

Activity Description:

Harris County will purchase—from voluntarily selling commercial property owners—commercial properties damaged by

Hurricane Harvey and/or located in ar	eas of severe flood risk	and remove the structure, which will assist the owners in moving et low to the moderate-income national objective.
Environmental Assessmen	::	
Environmental Reviews:	None	
Activity Attributes:	None	
Activity Supporting Documents	:	None



Grantee Activity Number: HCComBP_DA_LMI_19-147-002-B490_RA

Activity Title: HC Commercial Buyout

Activity Type:

Relocation payments and assistance

Project Number:

0004

Projected Start Date:

12/07/2020

Project Draw Block by HUD:

Not Blocked

Activity Draw Block by HUD:

Not Blocked

Block Drawdown By Grantee:

Not Blocked

National Objective:

Low/Mod: Benefit to low- and moderate-income persons/families

Activity Status:

Under Way

Project Title:

Harris County

Projected End Date:

08/15/2024

Project Draw Block Date by HUD:

08/18/2024 by Denise Hall

Activity Draw Block Date by HUD:

Total Budget:

Grant Number Total Budget Most Impacted and Distressed Budget

B-17-DM-48-0001 \$ 5,785,000.00 \$ 5,785,000.00

B-18-DP-48-0001 \$ 0.00 \$ 0.00

Total: \$5,785,000.00 \$5,785,000.00

Other Funds: \$ 0.00

Total: \$ 5,785,000.00

Benefit Report Type:

Direct (Households)

Proposed Beneficiaries	Total	Low	Mod	Low/Mod%
# Renter Households				0.0
# Owner Households	20		20	100.00
# of Households	20		20	100.00



Responsible Organization

Organization Type

Proposed Budget

Harris, County Local Government \$5,785,000.00

Location Description:

Activities shall take place in Harris County. Zip Codes 77001 - 77009, 77011-77096, 77098-77099, 77336, 77338-77339, 77345, 77346, 77357, 77365, 77373, 77375, 77377, 77379, 77383, 77388, 77389, 77396, 77401, 77411, 77413, 77429, 77433, 77447, 77410, 77411, 77413, 77429, 77433, 77447, 77410, 77411, 77413, 77429, 77431, 77411, 77413, 77429, 77431, 77411, 77413, 77429, 77431, 77411, 77413, 77429, 77431, 77411, 77413, 77411, 77411, 77413, 774111, 774111, 774177536, 77546, 77547, 77562, 77571, 77572, 77581, 77586, 77587 and 77598.

Activity Description:

Hurricane Harvey and/or located in an	untarily selling commercial property owners—commercial properties damaged by eas of severe flood risk and remove the structure, which will assist the owners in moving These activities will meet low to the moderate-income national objective.
Environmental Assessmen	t:
Environmental Reviews:	None
Activity Attributes:	None
Activity Supporting Documents	None



Grantee Activity Number: HCCompApp_DA_LMI_19-147-002-B490_F&D

Activity Title: Flood and Drainage Facilities

Activity Type:

Rehabilitation/reconstruction of a public improvement

Project Number:

0004

Projected Start Date:

08/07/2019

Project Draw Block by HUD:

Not Blocked

Activity Draw Block by HUD:

Not Blocked

Block Drawdown By Grantee:

Not Blocked

National Objective:

Low/Mod: Benefit to low- and moderate-income persons/families

Activity Status:

Under Way

Project Title:

Harris County

Projected End Date:

08/16/2024

Project Draw Block Date by HUD:

08/18/2024 by Denise Hall

Activity Draw Block Date by HUD:

08/18/2024 by Denise Hall

Total Budget:

Grant Number Total Budget Most Impacted and Distressed Budget

B-17-DM-48-0001 \$ 21,252,540.43 \$ 21,252,540.43

B-18-DP-48-0001 \$ 0.00 \$ 0.00

Total: \$21,252,540.43 \$21,252,540.43

Other Funds: \$ 0.00

Total: \$ 21,252,540.43

Benefit Report Type:

Area Benefit (Census)

Proposed Beneficiaries Total Low Mod Low/Mod%

of Persons 7600 4520 59.47

Proposed Accomplishments

of Targeted Section 3 Labor Hours

of Section 3 Labor Hours

of Total Labor Hours

of Elevated Structures

Activity funds eligible for DREF (Ike Only)

of cable feet of public utility

Total



LMI%: 59.47

Proposed budgets for organizations carrying out Activity:

Responsible Organization

Organization Type

Proposed Budget

Harris, County

Local Government

\$ 21,252,540.43

Location Description:

Activities to take place in Harris County at Harris County Flood Control District – Lauder Stormwater Detention Basin and Little York and Hopper Detention Basins and Channel - Drainage Improvements.

Activity Description:

Harris County shall make improvements to the P138-01-01 tributary by constructing a new in-line stormwater detention basin for the Greens Bayou watershed, excavating material, and completing associated site work and appurtenances. And will construct 2 new stormwater detention basins, to include excavation of material and reshaping of land; install a culvert; and complete associated site work and appurtenances. These activities will meet low to moderate income national objective.

Environmental Assessment: UNDERWAY	Environmental	Assessment:	UNDERWAY
------------------------------------	----------------------	-------------	----------

Environmental Reviews: None

Activity Attributes: None

Activity Supporting Documents: None



Grantee Activity Number: HCCompApp_DA_LMI_19-147-002-B490_PF

Activity Title: Public Facilities

Activity Type:

Rehabilitation/reconstruction of public facilities

Project Number:

0004

Projected Start Date:

08/07/2019

Project Draw Block by HUD:

Not Blocked

Activity Draw Block by HUD:

Not Blocked

Block Drawdown By Grantee:

Not Blocked

National Objective:

Low/Mod: Benefit to low- and moderate-income persons/families

Activity Status:

Under Way

Project Title:

Harris County

Projected End Date:

08/16/2024

Project Draw Block Date by HUD:

08/18/2024 by Denise Hall

Activity Draw Block Date by HUD:

08/18/2024 by Denise Hall

Total Budget:

Grant Number Total Budget Most Impacted and Distressed Budget

B-17-DM-48-0001 \$ 26,180,794.34 \$ 26,180,794.34

B-18-DP-48-0001 \$ 0.00 \$ 0.00

Total: \$26,180,794.34 \$26,180,794.34

Other Funds: \$ 0.00

Total: \$ 26,180,794.34

Benefit Report Type:

Area Benefit (Census)

Proposed Beneficiaries Total Low Mod Low/Mod%

of Persons 127516 74446 58.38

Proposed Accomplishments Total

of Elevated Structures

of Non-business Organizations benefitting

of public facilities 10

LMI%: 59.49



Responsible Organization

Organization Type

Proposed Budget

Harris, County

Local Government

\$ 26,180,794.34

Location Description:

Activities to take place in Harris County at Today¿s Harbor for Children - Rebuilding Shelter Facilities - 514 Bayridge Road. Precinct2gether, Inc - Channelview Wellness Pod Complex - 16003 Lorenzo Street. HCPH/Precinct 2 - East Harris County Healthcare and Social Services Hub - 15430 East Freeway. Asian American Health Coalition of Greater Houston Area - HOPE Health and Wellness Center - 13800 Bellaire Boulevard. Covenant House Texas - Emergency Shelter - 1111 Lovett Boulevard, 29,743081.

Activity Description:

Harris County shall Today's Harbor for Children - Rebuilding Shelter Facilities - replace replace Today's Harbor for Children facilities with a gymnasium, a cafeteria and office building, and a maintenance and office facility and construct drainage improvements, including swales, headwalls, underground piping, and all associated site work and appurtenances. Precinct2gether, Inc - Channelview Wellness Pod Complex - construct 4 prefabricated, self-contained permanent medical units. Construction will include new utility connections, foundations, canopies, decking with ramps/stairs, signage, fencing, installation of an emergency generator, fencing and associated site work and appurtenances. Harris County Public Health (HCPH)/Precinct 2 - East Harris County Healthcare and Social Services Hub - acquire property and construct a healthcare and service facility. The project will include demolition, construction of parking spaces, a pad for mobile clinic access, installation of an emergency generator, and associated site work and appurtenances. Asian American Health Coalition of Greater Houston Area - HOPE Health and Wellness Center - acquire property and construct a health and wellness center. The project will include construction of an expanded detention pond, site drainage, and all associated site work and appurtenances. Covenant House Texas - Emergency Shelter - demolish the Covenant House Texas shelter facility and construct a new emergency shelter facility, including all associated site work and appurtenances. These activities will meet low to the moderate-income national objective.

Environmental Assessment	: UNDERWAY		
Environmental Reviews:	None		
Activity Attributes:	None		
Activity Supporting Documents:		None	



Grantee Activity Number: HCCompApp_DA_LMI_19-147-002-B490_PS

Activity Title: Public Services

Activity Type:

Public services

Project Number:

0004

Projected Start Date:

08/07/2019

Project Draw Block by HUD:

Not Blocked

Activity Draw Block by HUD:

Not Blocked

Block Drawdown By Grantee:

Not Blocked

National Objective:

Low/Mod: Benefit to low- and moderate-income persons/families

Activity Status:

Under Way

Project Title:

Harris County

Projected End Date:

08/16/2024

Project Draw Block Date by HUD:

08/18/2024 by Denise Hall

Activity Draw Block Date by HUD:

08/18/2024 by Denise Hall

Total Budget:

Grant Number Total Budget Most Impacted and Distressed Budget

B-17-DM-48-0001 \$ 4,097,432.98 \$ 4,097,432.98

B-18-DP-48-0001 \$ 0.00 \$ 0.00

Total: \$4,097,432.98 \$4,097,432.98

Other Funds: \$ 0.00

Total: \$ 4,097,432.98

Benefit Report Type:

Area Benefit (Census)

Proposed Beneficiaries Total Low Mod Low/Mod%

of Persons 159170 93270 58.60 # of Cases closed 0.0

Proposed Accomplishments Total

of Non-business Organizations benefitting

of Businesses

of Cases opened

of public facilities

LMI%: 49.82



0.0

Responsible Organization

Organization Type

Proposed Budget

Harris, County Local Government \$4,097,432.98

Location Description:

Harris County Transit Services - Disaster Recovery Transportation Services- Bus Transportation services offered to the Crosby, Barrett Station, Sheldon, Channelview, Cloverleaf, Parkway and Pine Trails areas of Harris County.

Activity Description:

Harris County shall provide 5 scheduled, fixed routes using 1 bus each to provide bus service to the Crosby, Barrett Station, Sheldon, Channelview, Cloverleaf, Parkway and Pine Trails areas of Harris County. Each route will have stops designed to be serviced at least once per hour or with less headway when possible. Routes will offer transfer connections between proposed routes and the Houston METRO system and with other existing Harris county Transit Services routes. The project will include the purchase of bus service for approximately 51,150 operating hours, approximately 13,090 ADA paratransit trips, bus stop signs and pole installations, and system management. These activities will meet low to moderate income national objective.

signs and pole installations, and system	Thianagement. These activities will meet low to moderate income national objective.
Environmental Assessment	UNDERWAY
Environmental Reviews:	None
Activity Attributes:	None
Activity Supporting Documents:	None



Grantee Activity Number: HCCompApp_DA_LMI_19-147-002-B490_SF

Activity Title: Sewer Facilities

Activity Type:

Construction/reconstruction of water/sewer lines or systems

Project Number:

0004

Projected Start Date:

08/07/2019

Project Draw Block by HUD:

Not Blocked

Activity Draw Block by HUD:

Not Blocked

Block Drawdown By Grantee:

Not Blocked

National Objective:

Low/Mod: Benefit to low- and moderate-income persons/families

Activity Status:

Under Way

Project Title:

Harris County

Projected End Date:

08/16/2024

Project Draw Block Date by HUD:

08/18/2024 by Denise Hall

Activity Draw Block Date by HUD:

08/18/2024 by Denise Hall

Total Budget:

Grant Number Total Budget Most Impacted and Distressed Budget

B-17-DM-48-0001 \$ 2,637,400.00 \$ 2,637,400.00

B-18-DP-48-0001 \$ 0.00 \$ 0.00

Total: \$ 2,637,400.00 \$ 2,637,400.00

Other Funds: \$ 0.00

Total: \$ 2,637,400.00

Benefit Report Type:

Area Benefit (Census)

Proposed Beneficiaries Total Low Mod Low/Mod%

of Persons 12820 8660 67.55

Proposed Accomplishments Total

Activity funds eligible for DREF (Ike Only)

of Linear miles of Public Improvement

of Linear feet of Public Improvement 28700

of public facilities

LMI%: 60.87



Responsible Organization

Organization Type

Proposed Budget

Harris, County

Local Government

\$ 2,637,400.00

Location Description:

Activities to take place in Harris County at Sunbelt FWSD ¿ Fairgreen and Sunbelt FWSD ¿ High Meadows.

Activity Description:

Harris County shall replace approximately 17,600 LF of existing sanitary sewer lines with high-density polyethylene pipes throughout the Fairgreen subdivision. Additionally, shall replace approximately 11,100 LF of existing sanitary sewer lines with high-density polyethylene pipes throughout the High Meadows subdivision. Project shall include replacement of service leads and associated appurtenances. These activities will meet low to moderate income national objective.

Environmental Assessment: UNDERWAY

Environmental Reviews: None

Activity Attributes: None

Activity Supporting Documents: None



Grantee Activity Number: HCCompApp_DA_UN_19-147-002-B490_F&D

Activity Title: Flood and Drainage

Activity Type:

Rehabilitation/reconstruction of a public improvement

Project Number:

0004

Projected Start Date:

08/07/2019

Project Draw Block by HUD:

Not Blocked

Activity Draw Block by HUD:

Not Blocked

Block Drawdown By Grantee:

Not Blocked

National Objective:

Urgent Need: A community development need having a particular urgency because existing conditions pose a serious and immediate

threat to the health and welfare of the community

Activity Status:

Under Way

Project Title:

Harris County

Projected End Date:

08/16/2024

Project Draw Block Date by HUD:

08/18/2024 by Denise Hall

Activity Draw Block Date by HUD:

08/18/2024 by Denise Hall

Total Budget:

Grant Number Total Budget Most Impacted and Distressed Budget

B-17-DM-48-0001 \$ 7,354,597.88 \$ 7,354,597.88

B-18-DP-48-0001 \$ 0.00 \$ 0.00

<u>Total:</u> **\$7,354,597.88 \$7,354,597.88**

Other Funds: \$ 0.00

Total: \$ 7,354,597.88

Benefit Report Type:

Area Benefit (Census)

Proposed Beneficiaries Total Low Mod Low/Mod%

of Persons 5745 0.00

Proposed Accomplishments Total

of Elevated Structures

Activity funds eligible for DREF (Ike Only)

of cable feet of public utility

of Linear miles of Public Improvement

of Linear feet of Public Improvement 19021



Responsible Organization Organization Type Proposed Budget

Harris, County Local Government \$7,354,597.88

Location Description:

Activities to take place in Harris County at City of Southside Place – Drainage Improvements and City of West University Place – Drainage Improvements.

Activity Description:

Harris County shall improve drainage by installing approximately 2,875 LF of reinforced concrete pipe and 2,390 LF of pavement and completing associated appurtenances in the north drainage area. The project will also include installing 2,640 LF of reinforced concrete pipe and 1,985 LF of pavement and completing associated appurtenances in the south drainage area. And increase drainage system conveyance and capacity by installing approximately 13,506 LF of concrete box culverts and completing all associated site work and appurtenances. These activities will meet the urgent need national objective.

Environmental	Assessment:	UNDERWAY
---------------	-------------	----------

Environmental Reviews: None

Activity Attributes: None

Activity Supporting Documents: None



Grantee Activity Number: HCHAP_DA_LMI_19-147-002-B490

Activity Title: HC HAP

Activity Type:

Rehabilitation/reconstruction of residential structures

Project Number:

0004

Projected Start Date:

02/09/2019

Project Draw Block by HUD:

Not Blocked

Activity Draw Block by HUD:

Not Blocked

Block Drawdown By Grantee:

Not Blocked

National Objective:

Low/Mod: Benefit to low- and moderate-income persons/families

Activity Status:

Under Way

Project Title:

Harris County

Projected End Date:

08/14/2024

Project Draw Block Date by HUD:

08/18/2024 by Denise Hall

Activity Draw Block Date by HUD:

08/18/2024 by Denise Hall

Total Budget:

Grant Number Total Budget Most Impacted and Distressed Budget

B-17-DM-48-0001 \$ 30,367,406.20 \$ 30,367,406.20

B-18-DP-48-0001 \$ 0.00 \$ 0.00

Total: \$30,367,406.20 \$30,367,406.20

Other Funds: \$ 0.00

Total: \$ 30,367,406.20

Benefit Report Type:

Direct (Households)

Proposed Beneficiaries Total Low Mod Low/Mod%

Owner Households 105 105.00 # of Households 105 105.00

Proposed Accomplishments Total

of Singlefamily Units 105
of Housing Units 105

of Targeted Section 3 Labor Hours

of Section 3 Labor Hours

of Total Labor Hours



of Elevated Structures 105

of Substantially Rehabilitated Units

ELI Households (0-30% AMI)

Activity funds eligible for DREF (Ike Only)

#Units with other green

#Units deconstructed

#Sites re-used

#Units exceeding Energy Star

#Units with bus/rail access

#Low flow showerheads

#Low flow toilets

#Units with solar panels

#Dishwashers replaced

#Clothes washers replaced

#Refrigerators replaced

#Light fixtures (outdoors) replaced

#Light Fixtures (indoors) replaced

#Replaced hot water heaters

#Replaced thermostats

#Efficient AC added/replaced

#High efficiency heating plants

#Additional Attic/Roof Insulation

#Energy Star Replacement Windows

of Properties

Proposed budgets for organizations carrying out Activity:

Harris, County Local Government \$30,367,406.20

Location Description:

Activities shall take place in Harris County. Zip Codes 77001 - 77009, 77011-77096, 77098-77099, 77336, 77338-77339, 77345, 77346, 77357, 77373, 77375, 77377, 77379, 77383, 77388, 77389, 77396, 77401, 77411, 77413, 77429, 77433, 77447, 77449, 77450, 77477, 77479, 77484, 77489, 77491, 77493, 77494, 77502 - 77508, 77520 - 77521, 77523, 77530, 77532, 77536, 77546, 77547, 77562, 77571, 77572, 77581, 77586, 77587 and 77598.

Activity Description:

Harris County will provide homeowner rehabilitation and reconstruction assistance activities. Assistance will be provided to homeowners located in Harris County and outside the city limits of Houston. These activities will meet low to moderate income national objective.



Environmental Assessment	UNDERWAY			
Environmental Reviews:	None			
Activity Attributes:	None			
Activity Supporting Documents:		None		



Grantee Activity Number: HCHAP_DA_LMI_19-147-002-B490_PS

Activity Title: HC HAP

Activity Type:

Public services

Project Number:

0004

Projected Start Date:

02/08/2019

Project Draw Block by HUD:

Not Blocked

Activity Draw Block by HUD:

Not Blocked

Block Drawdown By Grantee:

Not Blocked

National Objective:

Low/Mod: Benefit to low- and moderate-income persons/families

Activity Status:

Under Way

Project Title:

Harris County

Projected End Date:

08/13/2024

Project Draw Block Date by HUD:

08/18/2024 by Denise Hall

Activity Draw Block Date by HUD:

Total Budget:

Grant Number Total Budget Most Impacted and Distressed Budget

B-17-DM-48-0001 \$ 1,400,000.00 \$ 1,400,000.00

B-18-DP-48-0001 \$ 0.00 \$ 0.00

Total: \$1,400,000.00 \$1,400,000.00

Other Funds: \$ 0.00

Total: \$ 1,400,000.00

Benefit Report Type:

Direct (Person)

Proposed BeneficiariesTotalLowModLow/Mod%# of Persons140140100.00

of Cases closed 0.0

of Cases opened 0.0



Responsible Organization

Organization Type

Proposed Budget

Harris, County Local Government \$ 1,400,000.00

Location Description:

Activities shall take place in Harris County. Zip Codes 77001 - 77009, 77011-77096, 77098-77099, 77336, 77338-77339, 77345, 77346, 77357, 77365, 77373, 77375, 77377, 77379, 77383, 77388, 77389, 77396, 77401, 77411, 77413, 77429, 77433, 77447, 77410, 77411, 77413, 77429, 77433, 77447, 77410, 77411, 77413, 77429, 77431, 77411, 77413, 77429, 77431, 77411, 77413, 77429, 77431, 77411, 77413, 77429, 77431, 77411, 77413, 77411, 77411, 77413, 774111, 774111, 774177536, 77546, 77547, 77562, 77571, 77572, 77581, 77586, 77587 and 77598.

Activity Description:

Harris County will provide homeowner case management services. Assistance will be provided to homeowners located in Harris

	ouston who benefitted from the HAP program. These activities will meet low to moderate
Environmental Assessment	: UNDERWAY
Environmental Reviews:	None
Activity Attributes:	None
Activity Supporting Documents:	None



Grantee Activity Number: HCHAP_DA_UN_19-147-002-B490

Activity Title: HC HAP

Activity Type:

Rehabilitation/reconstruction of residential structures

Project Number:

0004

Projected Start Date:

02/09/2019

Project Draw Block by HUD:

Not Blocked

Activity Draw Block by HUD:

Not Blocked

Block Drawdown By Grantee:

Not Blocked

National Objective:

Urgent Need: A community development need having a particular urgency because existing conditions pose a serious and immediate threat to the health and welfare of the community

Activity Status:

Under Way

Project Title:

Harris County

Projected End Date:

08/14/2024

Project Draw Block Date by HUD:

08/18/2024 by Denise Hall

Activity Draw Block Date by HUD:

08/18/2024 by Denise Hall

Total Budget:

Grant Number Total Budget Most Impacted and Distressed Budget

B-17-DM-48-0001 \$ 12,157,459.80 \$ 12,157,459.80

B-18-DP-48-0001 \$ 0.00 \$ 0.00

<u>Total:</u> **\$12,157,459.80 \$12,157,459.80**

Other Funds: \$ 0.00

Total: \$ 12,157,459.80

Benefit Report Type:

Direct (Households)

Proposed Beneficiaries

Renter Households

Total Low Mod Low/Mod%

0.0

Owner Households 45 0.00 # of Households 45 0.00

Proposed Accomplishments

of Singlefamily Units

45

of Multifamily Units

of Housing Units 45



of Targeted Section 3 Labor Hours

of Section 3 Labor Hours

of Total Labor Hours

of Elevated Structures

45

of Substantially Rehabilitated Units

ELI Households (0-30% AMI)

Activity funds eligible for DREF (Ike Only)

#Units with other green

#Units deconstructed

#Sites re-used

#Units exceeding Energy Star

#Units with bus/rail access

#Low flow showerheads

#Low flow toilets

#Units with solar panels

#Dishwashers replaced

#Clothes washers replaced

#Refrigerators replaced

#Light fixtures (outdoors) replaced

#Light Fixtures (indoors) replaced

#Replaced hot water heaters

#Replaced thermostats

#Efficient AC added/replaced

#High efficiency heating plants

#Additional Attic/Roof Insulation

#Energy Star Replacement Windows

of Properties

Proposed budgets for organizations carrying out Activity:

Responsible Organization

Organization Type

Proposed Budget

Harris, County

Local Government

\$ 12,157,459.80

Location Description:

Activities shall take place in Harris County. Zip Codes 77001 - 77009, 77011-77096, 77098-77099, 77336, 77338-77339, 77345, 77346, 77357, 77365, 77373, 77375, 77377, 77379, 77383, 77388, 77389, 77396, 77401, 77411, 77413, 77429, 77433, 77447, 77449, 77450, 77477, 77479, 77484, 77489, 77491, 77493, 77494, 77502 - 77508, 77520 - 77521, 77523, 77530, 77532, 77536, 77546, 77547, 77562, 77571, 77572, 77581, 77586, 77587 and 77598.

Activity Description:

Harris County will provide homeowner rehabilitation and reconstruction assistance activities. Assistance will be provided to homeowners located in Harris County and outside the city limits of Houston. These activities will meet the urgent need national objective.



Environmental Assessment	: UNDERWAY		
Environmental Reviews:	None		
Activity Attributes:	None		
Activity Supporting Documents	:	None	



Grantee Activity Number: HCHAP_DA_UN_19-147-002-B490_PS

Activity Title: HC HAP

Activity Type:

Public services

Project Number:

0004

Projected Start Date:

02/08/2019

Project Draw Block by HUD:

Not Blocked

Activity Draw Block by HUD:

Not Blocked

Block Drawdown By Grantee:

Not Blocked

National Objective:

Urgent Need: A community development need having a particular urgency because existing conditions pose a serious and immediate

threat to the health and welfare of the community

Activity Status:

Under Way

Project Title:

Harris County

Projected End Date:

08/13/2024

Project Draw Block Date by HUD:

08/18/2024 by Denise Hall

Activity Draw Block Date by HUD:

Total Budget:

Grant Number Total Budget Most Impacted and Distressed Budget

B-17-DM-48-0001 \$ 600,000.00 \$ 600,000.00

B-18-DP-48-0001 \$ 0.00 \$ 0.00

Total: \$600,000.00 \$600,000.00

Other Funds: \$ 0.00

Total: \$ 600,000.00

Benefit Report Type:

Direct (Person)

Proposed BeneficiariesTotalLowModLow/Mod%# of Persons600.00# of Cases closed0.0# of Cases opened0.0



Responsible Organization

Organization Type

Proposed Budget

Harris, County Local Government

\$ 600,000.00

Location Description:

Activities shall take place in Harris County. Zip Codes 77001 - 77009, 77011-77096, 77098-77099, 77336, 77338-77339, 77345, 77346, 77357, 77373, 77375, 77377, 77379, 77383, 77388, 77389, 77396, 77401, 77411, 77413, 77429, 77433, 77447, 77449, 77450, 77477, 77479, 77484, 77489, 77491, 77493, 77494, 77502 - 77508, 77520 - 77521, 77523, 77530, 77532, 77536, 77546, 77547, 77562, 77571, 77572, 77581, 77586, 77587 and 77598.

Activity Description:

Environmental Reviews:

Harris County will provide homeowner case management activities. Assistance will be provided to homeowners located in Harris County and outside the city limits of Houston who benefitted from the HAP program. These activities will meet the urgent need national objective.

need national objective.	
Environmental Assessment:	UNDERWAY

Activity Attributes: None

Activity Supporting Documents: None

None



Grantee Activity Number: HCHRP_DA_LMI_19-147-002-B490

Activity Title: HC Reimbursement

Activity Type:

Rehabilitation/reconstruction of residential structures

Project Number:

0004

Projected Start Date:

02/10/2019

Project Draw Block by HUD:

Not Blocked

Activity Draw Block by HUD:

Not Blocked

Block Drawdown By Grantee:

Not Blocked

National Objective:

Low/Mod: Benefit to low- and moderate-income persons/families

Activity Status:

Under Way

Project Title:

Harris County

Projected End Date:

08/15/2024

Project Draw Block Date by HUD:

08/18/2024 by Denise Hall

Activity Draw Block Date by HUD:

08/18/2024 by Denise Hall

Total Budget:

Grant Number Total Budget Most Impacted and Distressed Budget

B-17-DM-48-0001 \$ 38,041,732.40 \$ 38,041,732.40

B-18-DP-48-0001 \$ 0.00 \$ 0.00

<u>Total:</u> **\$ 38,041,732.40 \$ 38,041,732.40**

Other Funds: \$ 0.00

Total: \$ 38,041,732.40

Benefit Report Type:

Direct (Households)

Proposed Beneficiaries Total Low Mod Low/Mod%

Owner Households 840 840 100.00
of Households 840 840 100.00

106

Proposed Accomplishments Total

of Singlefamily Units 840
of Housing Units 840

of Targeted Section 3 Labor Hours

of Section 3 Labor Hours

of Total Labor Hours

of Elevated Structures

of Substantially Rehabilitated Units

ELI Households (0-30% AMI)

Activity funds eligible for DREF (Ike Only)

#Units with other green

#Units deconstructed

#Sites re-used

#Units exceeding Energy Star

#Units with bus/rail access

#Low flow showerheads

#Low flow toilets

#Units with solar panels

#Dishwashers replaced

#Clothes washers replaced

#Refrigerators replaced

#Light fixtures (outdoors) replaced

#Light Fixtures (indoors) replaced

#Replaced hot water heaters

#Replaced thermostats

#Efficient AC added/replaced

#High efficiency heating plants

#Additional Attic/Roof Insulation

#Energy Star Replacement Windows

of Properties

Proposed budgets for organizations carrying out Activity:

Responsible Organization

Organization Type

Proposed Budget

Harris, County

Local Government

\$ 38,041,732.40

Location Description:

Activities shall take place in Harris County. Zip Codes 77001 - 77009, 77011-77096, 77098-77099, 77336, 77338-77339, 77345, 77346, 77357, 77375, 77377, 77379, 77383, 77388, 77389, 77396, 77401, 77411, 77413, 77429, 77433, 77447, 77449, 77450, 77477, 77479, 77484, 77489, 77491, 77493, 77494, 77502 - 77508, 77520 - 77521, 77523, 77530, 77532, 77536, 77546, 77547, 77562, 77571, 77572, 77581, 77586, 77587 and 77598.

Activity Description:

Harris County will offer a reimbursement program to assist low to moderate income households. Assistance will be provided to homeowners located in Harris County and outside the city limits of Houston. These activities will meet low to moderate income national objective.



Environmental Assessment: UNDERWAY

Environmental Reviews: None

Activity Attributes: None

Activity Supporting Documents: None



Grantee Activity Number: HCHRP_DA_UN_19-147-002-B490

Activity Title: HC Reimbursement

Activity Type:

Rehabilitation/reconstruction of residential structures

Project Number:

0004

Projected Start Date:

02/10/2019

Project Draw Block by HUD:

Not Blocked

Activity Draw Block by HUD:

Not Blocked

Block Drawdown By Grantee:

Not Blocked

National Objective:

Urgent Need: A community development need having a particular urgency because existing conditions pose a serious and immediate threat to the health and welfare of the community

Activity Status:

Under Way

Project Title:

Harris County

Projected End Date:

08/15/2024

Project Draw Block Date by HUD:

08/18/2024 by Denise Hall

Activity Draw Block Date by HUD:

08/18/2024 by Denise Hall

Total Budget:

Grant Number Total Budget Most Impacted and Distressed Budget

B-17-DM-48-0001 \$ 16,303,599.60 \$ 16,303,599.60

B-18-DP-48-0001 \$ 0.00 \$ 0.00

<u>Total:</u> **\$ 16,303,599.60 \$ 16,303,599.60**

Other Funds: \$ 0.00

Total: \$ 16,303,599.60

Benefit Report Type:

Direct (Households)

Proposed Beneficiaries	Total	Low	Mod	Low/Mod%
# Renter Households				0.0
# Owner Households	360			0.00

of Households 360 0.00

Proposed Accomplishments Total

of Singlefamily Units 360

of Multifamily Units

of Housing Units 360



of Targeted Section 3 Labor Hours

of Section 3 Labor Hours

of Total Labor Hours

of Elevated Structures

of Substantially Rehabilitated Units

ELI Households (0-30% AMI)

Activity funds eligible for DREF (Ike Only)

#Units with other green

#Units deconstructed

#Sites re-used

#Units exceeding Energy Star

#Units with bus/rail access

#Low flow showerheads

#Low flow toilets

#Units with solar panels

#Dishwashers replaced

#Clothes washers replaced

#Refrigerators replaced

#Light fixtures (outdoors) replaced

#Light Fixtures (indoors) replaced

#Replaced hot water heaters

#Replaced thermostats

#Efficient AC added/replaced

#High efficiency heating plants

#Additional Attic/Roof Insulation

#Energy Star Replacement Windows

of Properties

Proposed budgets for organizations carrying out Activity:

Responsible Organization

Organization Type

Proposed Budget

Harris, County

Local Government

\$ 16,303,599.60

Location Description:

Activities shall take place in Harris County. Zip Codes 77001 - 77009, 77011-77096, 77098-77099, 77336, 77338-77339, 77345, 77346, 77357, 77365, 77373, 77375, 77377, 77379, 77383, 77388, 77389, 77396, 77401, 77411, 77413, 77429, 77433, 77447, 77449, 77450, 77477, 77479, 77484, 77489, 77491, 77493, 77494, 77502 - 77508, 77520 - 77521, 77523, 77530, 77532, 77536, 77546, 77547, 77562, 77571, 77572, 77581, 77586, 77587 and 77598.

Activity Description:

Harris County will offer a reimbursement program to assist urgent need households. Assistance will be provided to homeowners located in Harris County and outside the city limits of Houston. These activities will meet the urgent need national objective.



Environmental Assessment: UNDERWAY

Environmental Reviews: None

Activity Attributes: None

Activity Supporting Documents: None



Grantee Activity Number: HCMOD_DA_LMI_19-147-002-B490_F&D

Activity Title: Flood and Drainage Facilities

Activity Type:

Rehabilitation/reconstruction of a public improvement

Project Number:

0004

Projected Start Date:

08/07/2019

Project Draw Block by HUD:

Not Blocked

Activity Draw Block by HUD:

Not Blocked

Block Drawdown By Grantee:

Not Blocked

National Objective:

Low/Mod: Benefit to low- and moderate-income persons/families

Activity Status:

Under Way

Project Title:

Harris County

Projected End Date:

08/16/2024

Project Draw Block Date by HUD:

08/18/2024 by Denise Hall

Activity Draw Block Date by HUD:

08/18/2024 by Denise Hall

Total Budget:

Grant Number Total Budget Most Impacted and Distressed Budget

B-17-DM-48-0001 \$ 75,238,785.10 \$ 75,238,785.10

B-18-DP-48-0001 \$ 0.00 \$ 0.00

Total: \$75,238,785.10 \$75,238,785.10

Other Funds: \$ 0.00

Total: \$ 75,238,785.10

Benefit Report Type:

Area Benefit (Census)

Proposed Beneficiaries Total Low Mod Low/Mod%

of Persons 50330 29577 58.77

Proposed Accomplishments

of Targeted Section 3 Labor Hours

of Section 3 Labor Hours

of Total Labor Hours

of Elevated Structures

Activity funds eligible for DREF (Ike Only)

of cable feet of public utility

Total



115355

LMI%: 59.53

Proposed budgets for organizations carrying out Activity:

Responsible Organization Organization Proposed Budget

Harris County Local Government \$ 0.00

Harris, County Local Government \$67,553,764.90

Location Description:

Activities to take place in Harris County. Beaumont Place is located southeast of the intersection of Beltway 8 and Beaumont Highway. The project area is generally bound on the north by Elderberry Lane, south by Flagstaff Lane, west by Hartman Road, and east by Rimwood Road. Kingslake Forest is located west of the intersection of Lockwood Road and N Lake Houston Parkway. The project area is generally bound on the north by Drummond Park Drive, south by N Lake Houston Parkway, east by Currin Forest Drive, and west by Haraldson Forest Drive. High Meadows (West of JFK) is a single-family residential subdivision located west of the intersection of Lauder Road and John F. Kennedy Blvd. The project area is generally bound on the north by Lauder Road, south by Aldine Mail Route Road, east by John F. Kennedy Blvd, and west by Aldine ISD undeveloped parcels. Holderrieth Drainage is generally bound on the east by Huffsmith-Kohrville Rd and west by Hwy 249. City of Deer Park - Bayou Bend regional detention facility and drainage a is generally bound on the north by Pickerton Drive, south by Temperance Lane, east by Center Street, and west by Drainage Ditch B114-00-00. City of La Porte - Northside Neighborhood drainage is generally bound on the east by North 7th Street and west by North 11th Street. Zube Park drainage is located at 17701 Becker Road, Hockley, Texas and the project area is generally bound on the north by Bauer-Hockley Road, south by US-290, east by Becker Road, and west by Roberts Road. City of Pasadena - Armand Bayou Upper reaches drainage area is located along Red Bluff Road and generally bound on the north by Center Street and south by Big Island Slough (Channel B-106). City of South Houston - Drainage Project Site #1 is generally bound to the north by Kolb Road, south by Avenue G, east by Dumont Street, and west by 13th Street. Project Site #2 is generally bound to the north by College Avenue, south by Genoa Street, east by State Street, and west by Austin Street. Project Site #3 is generally bound to the west by Main Street and east by Caniff Ditch. City of Katy -Drainage Improvements bound on the north by Morton Road, on the south by Garden Villa Drive, on the east by Fortuna Drive, and on the west by Patna Drive. Barrett Station - Drainage Improvements in the San Jacinto River watershed. Western Homes - Drainage Improvements located in the Greens Bayou watershed.

Activity Description:

Harris County at Precinct 1- Beaumont Place Drainage Improvements increase drainage system conveyance and capacity by regrading approximately 20,167 CY of existing ditch; installing concrete rip-rap in existing drainage ditch; upsizing existing driveway culverts and street crossings; and completing associated appurtenances. Precinct 1 - Kingslake Forest Drainage Improvements increase drainage system conveyance and capacity by upsizing approximately 7,760 LF of existing storm sewer; replacing 39 inlet grates with bolt-down grates; and completing associated appurtenances. Precinct 2- High Meadows Drainage Improvements excavate and install approximately 292 CY of new ditches; install approximately 5,300 LF of enclosed storm sewer system with reinforced concrete pipes and inlets; and complete associated appurtenances. Precinct 4 - Holderrieth Drainage Improvements improve drainage system conveyance and capacity by installing approximately 7,920 LF of storm sewer, inlets, manholes, associated street improvements, including removing and replacing the existing asphalt road with approximately 42,240 SY of concrete street, curb and gutter, median, sidewalk improvements, traffic signals, and bridge expansion, and complete associated site work and appurtenances. City of Deer Park - Bayou Bend Regional Detention Facility and Drainage Improvements construct a new 35 AF detention pond and associated site work, rehabilitate and install approximately 3,600 LF of storm sewer with concrete pipes, grade ditches, install storm sewer inlets, culverts, and complete associated appurtenances. City of La Porte - Northside Neighborhood Drainage Improvements increase drainage system conveyance and capacity by upsizing approximately 2,650 LF of storm sewer system with concrete pipes, install approximately 400 LF of concrete box, junction boxes, and associated waterline improvements including the installation of approximately 2,000 LF of waterline; and complete associated appurtenances. Zube Park Drainage Improvements increase the storage volume of the Zube Park Stormwater Detention Basin by excavating and disposing of material and completing associated site work and appurtenances. City of Pasadena - Drainage Improvements for Armand Bayou Upper Reaches reduce flooding in the target area north of Fairmont Parkway by constructing an approximately 18,000 LF overflow flood channel. Construction shall consist of excavating and regrading



material, disposing of excavated material, installing manholes and 1,800 LF of storm sewer by tunneling, and completing associated site work and appurtenances. City of South Houston - Drainage Improvements increase drainage system conveyance and capacity by upsizing approximately 32,550 LF of storm sewer, install storm sewer inlets and manholes, and complete associated appurtenances. City of Katy – Drainage Improvements improve sheet flow conveyance of floodwaters from Morton Road and the

surrounding drainage area by installing approximately 3,400 LF of six-inch concrete pavement, approximately 4,400 LF of six-inch concrete curb, approximately 750 LF of six-inch concrete driveways, approximately 2,900 LF of four-foot sidewalks, and approximately 4,000 LF of main storm sewer lines and completing associated appurtenances. Barrett Station - Drainage Improvement increase drainage system conveyance and capacity by regrading approximately 3,000 LF of existing roadside ditches, upsizing driveway culverts, constructing approximately 4,360 LF of roadside

ditches on Jean La Fitte Drive and Paris Drive, and extending roadside ditches along East Broussard Street, Lullaby Lane, and Sandman Avenue. System conveyance and capacity will also

be increased by constructing multi-use detention basins along East Broussard Street, desilting road-crossing culverts and a siphon, installing a trash rack, and constructing a reinforced concrete pipe (RCP) siphon under San Jacinto River Authority (SJRA) canal. Site work will also include

clearing and grubbing approximately 1,800 LF of the Jaeger Gully west of the SJRA irrigation canal, clearing and grubbing approximately 1,800 LF of the SJRA irrigation canal, and completing associated

appurtenances. Western Homes - Drainage Improvements improve drainage systems by installing 7,400 LF of new storm sewer under all roadway ditches and shall restore ditch and pipe culverts. The project will also restore 3,800 LF of existing ditches and construct a new detention facility. These activities will meet low to moderate income national objective.

Environmental Assessment	: UNDERWAY		
Environmental Reviews:	None		
Activity Attributes:	None		
Activity Supporting Documents:		None	



Grantee Activity Number: HCMOD_DA_LMI_19-147-002-B490_PF

Activity Title: Public Facilities

Activity Type:

Rehabilitation/reconstruction of public facilities

Project Number:

0004

Projected Start Date:

08/07/2019

Project Draw Block by HUD:

Not Blocked

Activity Draw Block by HUD:

Not Blocked

Block Drawdown By Grantee:

Not Blocked

National Objective:

Low/Mod: Benefit to low- and moderate-income persons/families

Activity Status:

Under Way

Project Title:

Harris County

Projected End Date:

08/16/2024

Project Draw Block Date by HUD:

08/18/2024 by Denise Hall

Activity Draw Block Date by HUD:

08/18/2024 by Denise Hall

Total Budget:

Grant Number Total Budget Most Impacted and Distressed Budget

B-17-DM-48-0001 \$ 4,812,234.04 \$ 4,812,234.04

B-18-DP-48-0001 \$ 0.00 \$ 0.00

Total: \$4,812,234.04 \$4,812,234.04

Other Funds: \$ 0.00

Total: \$ 4,812,234.04

Benefit Report Type:

Area Benefit (Census)

Proposed Beneficiaries Total Low Mod Low/Mod%

of Persons 15255 9845 64.54

Proposed Accomplishments Total

of Elevated Structures

of Non-business Organizations benefitting

of public facilities 1

LMI%: 51.83



Responsible Organization Organization Type Proposed Budget

Harris, County Local Government \$4,812,234.04

Location Description:

Construction shall take place in Harris County at City of Humble Fire Station South Houston Ave. from north of Cedar Pond Dr. to south of Carpenter Rd.

Activity Description:

Harris County shall construct a new 15,000 sq. ft. fire station on the south side of the City of Humble and shall complete all associated site work and appurtenances. These activities will meet low to moderate income national objective.

Environmental Assessment: UNDERWAY

Environmental Reviews: None

Activity Attributes: None

Activity Supporting Documents: None



Grantee Activity Number: HCMOD_DA_LMI_19-147-002-B490_SF

Activity Title: Sewer Facilities

Activity Type:

Construction/reconstruction of water/sewer lines or systems

Project Number:

0004

Projected Start Date:

08/07/2019

Project Draw Block by HUD:

Not Blocked

Activity Draw Block by HUD:

Not Blocked

Block Drawdown By Grantee:

Not Blocked

National Objective:

Low/Mod: Benefit to low- and moderate-income persons/families

Activity Status:

Under Way

Project Title:

Harris County

Projected End Date:

08/16/2024

Project Draw Block Date by HUD:

08/18/2024 by Denise Hall

Activity Draw Block Date by HUD:

08/18/2024 by Denise Hall

Total Budget:

Grant Number Total Budget Most Impacted and Distressed Budget

B-17-DM-48-0001 \$ 19,743,526.60 \$ 19,743,526.60

B-18-DP-48-0001 \$ 0.00 \$ 0.00

Total: \$19,743,526.60 \$19,743,526.60

Other Funds: \$ 0.00

Total: \$ 19,743,526.60

Benefit Report Type:

Area Benefit (Census)

Proposed Beneficiaries Total Low Mod Low/Mod%

of Persons 41450 24390 58.84

Proposed Accomplishments Total

of Targeted Section 3 Labor Hours

of Section 3 Labor Hours

of Total Labor Hours

Activity funds eligible for DREF (Ike Only)

of Linear miles of Public Improvement

of Linear feet of Public Improvement 170122



of public facilities 5

LMI%: 61.87

Proposed budgets for organizations carrying out Activity:

Responsible Organization Type Proposed Budget

Harris, County Local Government \$19,743,526.60

Location Description:

Activities to take place in Harris County at City of Galena Park Sanitary Sewer Manor Lift Station, High School Lift Station, 3rd and Crown Lift Station and City of Galena Park Sewer Improvements. City of Jacinto City Wastewater Treatment Plant and City of Baytown - East Wastewater Treatment Plant.

Activity Description:

Harris County will provide sewer Infrastructure improvements to City of Galena Park Sanitary Sewer address inflow and infiltration issues within Galena Park by rehabilitating 3 lift stations to include the wet well structures, mechanical pumps, pipes and valves, and electrical motor control centers, and completing associated site work and appurtenances as well as sewer improvements to include replacing approximately 75,000 LF of sanitary sewer line, installing manholes and cleanouts, and completing related street repair and associated appurtenances. City of Jacinto City Wastewater Treatment Plant (WWTP) increase the processing capacity of the Jacinto City WWTP by rehabilitating the headworks and complete associated appurtenances. And City of Baytown - East Waste Water Treatment Plant repair and rehabilitate the Baytown East Waste Water Treatment Plant

(BEWWTP) by elevating and replacing the Plant Operations building; replacing the existing influent lift station (ILS) pumps and pipes with submersible pumps, appropriate piping, and an elevated ILS control panel; installing a Supervisory Control and Data Acquisition (SCADA) system; and completing associated site work and appurtenances. These activities will meet low to moderate income national objective.

Environmental Assessment:	UNDERWAY

None

Activity Attributes: None

Environmental Reviews:

Activity Supporting Documents: None



Grantee Activity Number: HCMOD DA UN 19-147-002-B490 F&D

Flood and Drainage **Activity Title:**

Activity Type:

Rehabilitation/reconstruction of a public improvement

Project Number:

0004

Projected Start Date:

08/07/2019

Project Draw Block by HUD:

Not Blocked

Activity Draw Block by HUD:

Not Blocked

Block Drawdown By Grantee:

Not Blocked

National Objective:

Urgent Need: A community development need having a particular urgency because existing conditions pose a serious and immediate

threat to the health and welfare of the community

Activity Status:

Under Way

Project Title:

Harris County

Projected End Date:

08/16/2024

Project Draw Block Date by HUD:

08/18/2024 by Denise Hall

Activity Draw Block Date by HUD:

08/18/2024 by Denise Hall

Total Budget:

Grant Number Total Budget Most Impacted and Distressed Budget

B-17-DM-48-0001 \$ 15,307,324.48 \$ 15,307,324.48

B-18-DP-48-0001 \$ 0.00 \$ 0.00

Total: \$ 15,307,324.48 \$ 15,307,324.48

Other Funds: \$ 0.00

Total: \$ 15,307,324.48

Benefit Report Type:

Area Benefit (Census)

Total Proposed Beneficiaries Mod Low Low/Mod%

of Persons 21608 0.00

Proposed Accomplishments Total

of Elevated Structures

Activity funds eligible for DREF (Ike Only)

of cable feet of public utility

of Linear miles of Public Improvement

of Linear feet of Public Improvement 10085



LMI%:	14.28

Responsible Organization Organization Type Proposed Budget

Harris, County Local Government \$15,307,324.48

Location Description:

Activities to take place in Harris County. City of Friendswood Forest Bend Detention Pond - 4300 Laura Leigh Drive, and is generally bound by Ravine Drive to the north, FM 528 to the south, Townes Road to the east, and Clear Creek to the west. City of Bellaire Drainage Improvements - Mimosa Street, Chelsea Street, Cedar Street, and Larch Lane. Bernadine Drainage Improvements -project area is generally bound on the north by Craigwood Lane, south by Mile Drive, west by Tall Forest Drive, and east by East Morgan Drive. The project is in the White Oak Bayou watershed.

Activity Description:

Harris County at City of Friendswood Forest Bend Detention Pond will construct a new stormwater detention pond with associated site work, conduct excavation and installation of concrete pad and pipes and landscaping lighting, and complete associated appurtenances at the site of the Forest Bend Homeowners Association Park. City of Bellaire Drainage Improvements improve stormwater collection and drainage by replacing approximately 4,310 LF of pavement, upgrading the associated storm sewer system, and completing associated appurtenances. The streets will be designed to have a lower grade to hold more water and manage water flow. Bernadine Drainage Improvements increase drainage system conveyance and capacity by regrading approximately 14,239 LF of existing ditch; installing approximately 5,775 LF of storm sewer under existing roadside ditches, with 24 Type A inlets; and completing associated appurtenances. These activities will meet the urgent need national objective.

Environmental Assessment	UNDERWAY		
Environmental Reviews:	None		
Activity Attributes:	None		
Activity Supporting Documents:		None	



Grantee Activity Number: HCMOD_DA_UN_19-147-002-B490_PF

Activity Title: Public Facilities

Activity Type:

Rehabilitation/reconstruction of public facilities

Project Number:

0004

Projected Start Date:

08/07/2019

Project Draw Block by HUD:

Not Blocked

Activity Draw Block by HUD:

Not Blocked

Block Drawdown By Grantee:

Not Blocked

National Objective:

Urgent Need: A community development need having a particular urgency because existing conditions pose a serious and immediate

threat to the health and welfare of the community

Activity Status:

Under Way

Project Title:

Harris County

Projected End Date:

08/16/2024

Project Draw Block Date by HUD:

08/18/2024 by Denise Hall

Activity Draw Block Date by HUD:

08/18/2024 by Denise Hall

Total Budget:

Grant Number Total Budget Most Impacted and Distressed Budget

B-17-DM-48-0001 \$ 4,871,604.25 \$ 4,871,604.25

B-18-DP-48-0001 \$ 0.00 \$ 0.00

<u>Total:</u> **\$4,871,604.25 \$4,871,604.25**

Other Funds: \$ 0.00

Total: \$ 4,871,604.25

Benefit Report Type:

Area Benefit (Census)

Proposed Beneficiaries Total Low Mod Low/Mod%

of Persons 160179 0.00

Proposed Accomplishments Total

of Elevated Structures

of Non-business Organizations benefitting

of public facilities 2

LMI%: 36.22



Responsible Organization

Organization Type

Local Government

Proposed Budget

Harris, County

\$ 4,871,604.25

Location Description:

Construction shall take place in Harris County at Precinct 3 - Clay Road Community Center at 18650 Clay Road. City of Friendswood ¿ Blackhawk Property Acquisition and Rehabilitation at 15355 Blackhawk Boulevard.

Activity Description:

Harris County shall replace the Bear Creek Community Center and relocate to a lower risk area by constructing a new approximately 24,500 sq. ft. community center to include completing all associated site work and appurtenances. And in the City of Friendswood acquire and renovate the proposed property to include approximately 7,875 sq. ft. of shelter space. Renovations will include the installation of demising walls, installation of separate entry and exit points, and completion of all associated site work and appurtenances. These activities will meet the urgent need national objective.

Environmental Assessment	: UNDERWAY		
Environmental Reviews:	None		
Activity Attributes:	None		
Activity Supporting Documents:		None	



Grantee Activity Number: HCPS_DA_LMI_19-147-002-B490

Activity Title: Public Services

Activity Type:

Public services

Project Number:

0004

Projected Start Date:

08/06/2019

Project Draw Block by HUD:

Not Blocked

Activity Draw Block by HUD:

Not Blocked

Block Drawdown By Grantee:

Not Blocked

National Objective:

Low/Mod: Benefit to low- and moderate-income persons/families

Activity Status:

Under Way

Project Title:

Harris County

Projected End Date:

08/15/2024

Project Draw Block Date by HUD:

08/18/2024 by Denise Hall

Activity Draw Block Date by HUD:

Total Budget:

Grant Number Total Budget Most Impacted and Distressed Budget

B-17-DM-48-0001 \$ 3,000,000.00 \$ 3,000,000.00

B-18-DP-48-0001 \$ 0.00 \$ 0.00

<u>Total:</u> **\$3,000,000.00 \$3,000,000.00**

Other Funds: \$ 0.00

Total: \$ 3,000,000.00

Benefit Report Type:

Direct (Person)

Proposed BeneficiariesTotalLowModLow/Mod%# of Persons210210100.00

of Cases closed 0.0

of Cases opened 0.0



Responsible Organization

Organization Type

Proposed Budget

Harris, County Local Government \$3,000,000.00

Location Description:

Activities shall take place in Harris County. Zip Codes 77001 - 77009, 77011-77096, 77098-77099, 77336, 77338-77339, 77345, 77346, 77357, 77365, 77373, 77375, 77377, 77379, 77383, 77388, 77389, 77396, 77401, 77411, 77413, 77429, 77433, 77447, 77410, 77411, 77413, 77429, 77431, 77417,77449, 77450, 77477, 77479, 77484, 77489, 77491, 77493, 77494, 77502 - 77508, 77520 - 77521, 77523, 77530, 77532, 77549, 77490, 7749177536, 77546, 77547, 77562, 77571, 77572, 77581, 77586, 77587 and 77598.

Activity Description:

Harris County shall carry out public services under the Public Services Program, in addition public services rendered under

		Subrecipient's Contract and all Attachments, whether attached physically it low to moderate income national objective.
Environmental Assessme	nt:	
Environmental Reviews:	None	
Activity Attributes:	None	
Activity Supporting Document	s:	None



Grantee Activity Number: HCSFNC_DA_LMI_19-147-002-B490

Activity Title: HC Single Family New Construction

Activity Type:

Construction of new housing

Project Number:

0004

Projected Start Date:

02/10/2019

Project Draw Block by HUD:

Not Blocked

Activity Draw Block by HUD:

Not Blocked

Block Drawdown By Grantee:

Not Blocked

National Objective:

Low/Mod: Benefit to low- and moderate-income persons/families

Activity Status:

Under Way

Project Title:

Harris County

Projected End Date:

08/15/2024

Project Draw Block Date by HUD:

08/18/2024 by Denise Hall

Activity Draw Block Date by HUD:

08/18/2024 by Denise Hall

Total Budget:

Grant Number Total Budget Most Impacted and Distressed Budget

B-17-DM-48-0001 \$ 91,060,401.00 \$ 91,060,401.00

B-18-DP-48-0001 \$ 0.00 \$ 0.00

Total: \$91,060,401.00 \$91,060,401.00

Other Funds: \$ 0.00

Total: \$ 91,060,401.00

Benefit Report Type:

Direct (Households)

Proposed Beneficiaries Total Low Mod Low/Mod%

Owner Households 385 385 100.00
of Households 385 385 100.00


Proposed Accomplishments Total

of Singlefamily Units 385
of Housing Units 385

of Targeted Section 3 Labor Hours

of Section 3 Labor Hours

of Total Labor Hours



of Elevated Structures

ELI Households (0-30% AMI)

Activity funds eligible for DREF (Ike Only)

#Units with other green

#Sites re-used

#Units exceeding Energy Star

#Units with bus/rail access

#Low flow showerheads

#Low flow toilets

#Units with solar panels

Proposed budgets for organizations carrying out Activity:

Responsible OrganizationOrganization TypeProposed BudgetHarris, CountyLocal Government\$ 91,060,401.00

Location Description:

Activities shall take place in Harris County. Zip Codes 77001 - 77009, 77011-77096, 77098-77099, 77336, 77338-77339, 77345, 77346, 77357, 77365, 77373, 77375, 77377, 77379, 77383, 77388, 77389, 77396, 77401, 77411, 77413, 77429, 77433, 77447, 77449, 77450, 77477, 77479, 77484, 77489, 77491, 77493, 77494, 77502 - 77508, 77520 - 77521, 77523, 77530, 77532, 77536, 77546, 77547, 77562, 77571, 77572, 77581, 77586, 77587 and 77598.

Activity Description:

Harris County will provide a single family new construction program. The program will replace affordable single-family housing stock by developing new housing in areas of reduced risk of flooding. These activities will meet low to moderate income national objective.

Environmental Assessment: UNDERWAY

Environmental Reviews: None

Activity Attributes: None

Activity Supporting Documents: None

Project # / 0005 / Homeowner Assistance Program



Grantee Activity Number: HAP[AACOG]_SMID_LMI

Activity Title: HAP - AACOG

Activity Type:

Rehabilitation/reconstruction of residential structures

Project Number:

0005

Projected Start Date:

09/13/2018

Project Draw Block by HUD:

Not Blocked

Activity Draw Block by HUD:

Not Blocked

Block Drawdown By Grantee:

Not Blocked

National Objective:

Low/Mod: Benefit to low- and moderate-income persons/families

Activity Status:

Under Way

Project Title:

Homeowner Assistance Program

Projected End Date:

06/30/2022

Project Draw Block Date by HUD:

08/18/2024 by Denise Hall

Activity Draw Block Date by HUD:

08/18/2024 by Denise Hall

Total Budget:

Grant Number Total Budget Most Impacted and Distressed Budget

B-17-DM-48-0001 \$ 2,496,040.09 \$ 0.00 B-18-DP-48-0001 \$ 0.00 \$ 0.00

<u>Total:</u> **\$ 2,496,040.09 \$ 0.00**

Other Funds: \$ 0.00

Total: \$ 2,496,040.09

Benefit Report Type:

Direct (Households)

 Proposed Beneficiaries
 Total
 Low
 Mod
 Low/Mod%

 # Owner Households
 9
 6
 3
 100.00

 # of Households
 9
 6
 3
 100.00

2

Proposed AccomplishmentsTotal# of Singlefamily Units9# of Housing Units9

of Elevated Structures



Responsible OrganizationOrganization TypeProposed BudgetTexas General Land OfficeState Agency\$ 2,496,040.09

Location Description:

Activities to take place throughout the Alamo Area Council of Governments (AACOG) Council of Governments (COG).

Activity Description:

Provider may perform housing implementation services, at the discretion of the GLO, to assist the GLO in the operation of Housing Assistance Program(s) in designated regions for eligible counties. These activities will meet low to moderate income national objective.

Activity Supporting Documents:	N	None	
Activity Attributes: N	lone		
Environmental Reviews:	None		
Environmental Assessment:	UNDERWAY		



Grantee Activity Number: HAP[AACOG]_SMID_UN

Activity Title: HAP - AACOG

Activity Type:

Rehabilitation/reconstruction of residential structures

Project Number:

0005

Projected Start Date:

09/13/2018

Project Draw Block by HUD:

Not Blocked

Activity Draw Block by HUD:

Not Blocked

Block Drawdown By Grantee:

Not Blocked

National Objective:

Urgent Need: A community development need having a particular urgency because existing conditions pose a serious and immediate threat to the health and welfare of the community

Activity Status:

Under Way

Project Title:

Homeowner Assistance Program

Projected End Date:

06/30/2022

Project Draw Block Date by HUD:

08/18/2024 by Denise Hall

Activity Draw Block Date by HUD:

08/18/2024 by Denise Hall

Total Budget:

Grant Number Total Budget Most Impacted and Distressed Budget

B-17-DM-48-0001 \$ 798,302.90 \$ 0.00
B-18-DP-48-0001 \$ 0.00 \$ 0.00

Total: \$ 798,302.90 \$ 0.00

Other Funds: \$ 0.00

Total: \$ 798,302.90

Benefit Report Type:

Direct (Households)

of Elevated Structures

Proposed BeneficiariesTotalLowModLow/Mod%# Renter Households0.0# Owner Households40.00

of Households 4 0.00

Proposed Accomplishments Total

of Singlefamily Units 4
of Housing Units 4



Responsible Organization Organization Type Proposed Budget \$ 798,302.90

Texas General Land Office State Agency

Location Description:

Activities to take place throughout the Alamo Area Council of Governments (AACOG) Council of Governments (COG).

Activity Description:

Provider may perform housing implementation services, at the discretion of the GLO, to assist the GLO in the operation of Housing Assistance Program(s) in designated regions for eligible counties. These activities will meet the urgent need national objective.

Environmental Assessment: UNDERWAY

Environmental Reviews: None

Activity Attributes: None

Activity Supporting Documents: None



Grantee Activity Number: HAP[BVCOG]_SMID_LMI

Activity Title: HAP - BVCOG

Activity Type:

Rehabilitation/reconstruction of residential structures

Project Number:

0005

Projected Start Date:

09/13/2018

Project Draw Block by HUD:

Not Blocked

Activity Draw Block by HUD:

Not Blocked

Block Drawdown By Grantee:

Not Blocked

National Objective:

Low/Mod: Benefit to low- and moderate-income persons/families

Activity Status:

Under Way

Project Title:

Homeowner Assistance Program

Projected End Date:

06/30/2022

Project Draw Block Date by HUD:

08/18/2024 by Denise Hall

Activity Draw Block Date by HUD:

08/18/2024 by Denise Hall

Total Budget:

Grant Number Total Budget Most Impacted and Distressed Budget

B-17-DM-48-0001 \$ 1,441,027.56 \$ 0.00 B-18-DP-48-0001 \$ 0.00 \$ 0.00

\$ 1,441,027.56 Total: \$ 0.00

Other Funds: \$ 0.00

Total: \$ 1,441,027.56

Benefit Report Type:

Direct (Households)

Total **Proposed Beneficiaries** Mod Low Low/Mod% # Owner Households 6 4 2 100.00 # of Households 2 100.00

6

4

2

Proposed Accomplishments Total # of Singlefamily Units 6 # of Housing Units 6

of Elevated Structures



Responsible OrganizationOrganization TypeProposed BudgetTexas General Land OfficeState Agency\$ 1,441,027.56

Location Description:

Activities to take place throughout the Brazos Valley Council of Governments (BVCOG) Council of Governments (COG).

Activity Description:

Provider may perform housing implementation services, at the discretion of the GLO, to assist the GLO in the operation of Housing Assistance Program(s) in designated regions for eligible counties. These activities will meet low to moderate income national objective.

Environmental Assessment:	UNDERWAY		
Environmental Reviews:	None		
Activity Attributes:	None		
Activity Supporting Documents:		None	



Grantee Activity Number: HAP[BVCOG]_SMID_UN

Activity Title: HAP - BVCOG

Activity Type:

Rehabilitation/reconstruction of residential structures

Project Number:

0005

Projected Start Date:

09/13/2018

Project Draw Block by HUD:

Not Blocked

Activity Draw Block by HUD:

Not Blocked

Block Drawdown By Grantee:

Not Blocked

National Objective:

Urgent Need: A community development need having a particular urgency because existing conditions pose a serious and immediate threat to the health and welfare of the community

Activity Status:

Under Way

Project Title:

Homeowner Assistance Program

Projected End Date:

06/30/2022

Project Draw Block Date by HUD:

08/18/2024 by Denise Hall

Activity Draw Block Date by HUD:

08/18/2024 by Denise Hall

Total Budget:

Grant Number Total Budget Most Impacted and Distressed Budget

B-17-DM-48-0001 \$ 617,583.24 \$ 0.00
B-18-DP-48-0001 \$ 0.00 \$ 0.00

Total: \$ 617,583.24 \$ 0.00

Other Funds: \$ 0.00

Total: \$ 617,583.24

Benefit Report Type:

Direct (Households)

Proposed BeneficiariesTotalLowModLow/Mod%# Renter Households0.0# Owner Households210.00

of Households 21 0.00

Proposed Accomplishments
of Singlefamily Units
21

of Multifamily Units

of Housing Units 21



of Targeted Section 3 Labor Hours

of Section 3 Labor Hours

of Total Labor Hours

of Elevated Structures

of Elevated Structures

of Substantially Rehabilitated Units

ELI Households (0-30% AMI)

Activity funds eligible for DREF (Ike Only)

#Units with other green

#Units deconstructed

#Sites re-used

#Units exceeding Energy Star

#Units with bus/rail access

#Low flow showerheads

#Low flow toilets

#Units with solar panels

#Dishwashers replaced

#Clothes washers replaced

#Refrigerators replaced

#Light fixtures (outdoors) replaced

#Light Fixtures (indoors) replaced

#Replaced hot water heaters

#Replaced thermostats

#Efficient AC added/replaced

#High efficiency heating plants

#Additional Attic/Roof Insulation

#Energy Star Replacement Windows

of Properties

Proposed budgets for organizations carrying out Activity:

Responsible OrganizationOrganization TypeProposed BudgetTexas General Land OfficeState Agency\$ 617,583.24

5

Location Description:

Activities to take place throughout the Brazos Valley Council of Governments (BVCOG) Council of Governments (COG).

Activity Description:

Provider may perform housing implementation services, at the discretion of the GLO, to assist the GLO in the operation of Housing Assistance Program(s) in designated regions for eligible counties. These activities will meet the urgent need national objective.



Environmental Assessment: UNDERWAY

Environmental Reviews: None

Activity Attributes: None

Activity Supporting Documents: None



Grantee Activity Number: HAP[CAPCOG]_HMID_LMI

Activity Title: HAP - CAPCOG

Activity Type:

Rehabilitation/reconstruction of residential structures

Project Number:

0005

Projected Start Date:

09/12/2018

Project Draw Block by HUD:

Not Blocked

Activity Draw Block by HUD:

Not Blocked

Block Drawdown By Grantee:

Not Blocked

National Objective:

Low/Mod: Benefit to low- and moderate-income persons/families

Activity Status:

Under Way

Project Title:

Homeowner Assistance Program

Projected End Date:

06/29/2022

Project Draw Block Date by HUD:

08/18/2024 by Denise Hall

Activity Draw Block Date by HUD:

08/18/2024 by Denise Hall

Total Budget:

Grant Number Total Budget Most Impacted and Distressed Budget

B-17-DM-48-0001 \$ 2,385,104.75 \$ 2,385,104.75

B-18-DP-48-0001 \$ 0.00 \$ 0.00

Total: \$2,385,104.75 \$2,385,104.75

Other Funds: \$ 0.00

Total: \$ 2,385,104.75

Benefit Report Type:

Direct (Households)

 Proposed Beneficiaries
 Total
 Low
 Mod
 Low/Mod%

 # Owner Households
 15
 10
 5
 100.00

 # of Households
 15
 10
 5
 100.00

4

Proposed AccomplishmentsTotal# of Singlefamily Units15# of Housing Units15

of Elevated Structures



None

Responsible OrganizationOrganization TypeProposed BudgetTexas General Land OfficeState Agency\$ 2,385,104.75

Location Description:

Activities to take place throughout the Capital Area Council of Governments (CAPCOG) Council of Governments (COG).

Activity Description:

Environmental Reviews:

Provider may perform housing implementation services, at the discretion of the GLO, to assist the GLO in the operation of Housing Assistance Program(s) in designated regions for eligible counties. These activities will meet low to moderate income national objective.

Hattorial objective.	
Environmental Assessment:	UNDERWAY

Activity Attributes: None

Activity Supporting Documents: None



Grantee Activity Number: HAP[CAPCOG]_SMID_LMI

Activity Title: HAP - CAPCOG

Activity Type:

Rehabilitation/reconstruction of residential structures

Project Number:

0005

Projected Start Date:

09/12/2018

Project Draw Block by HUD:

Not Blocked

Activity Draw Block by HUD:

Not Blocked

Block Drawdown By Grantee:

Not Blocked

National Objective:

Low/Mod: Benefit to low- and moderate-income persons/families

Activity Status:

Under Way

Project Title:

Homeowner Assistance Program

Projected End Date:

06/29/2022

Project Draw Block Date by HUD:

08/18/2024 by Denise Hall

Activity Draw Block Date by HUD:

08/18/2024 by Denise Hall

Total Budget:

Grant Number Total Budget Most Impacted and Distressed Budget

B-17-DM-48-0001 \$ 2,592,990.47 \$ 0.00 B-18-DP-48-0001 \$ 0.00 \$ 0.00

<u>Total:</u> **\$ 2,592,990.47 \$ 0.00**

Other Funds: \$ 0.00

Total: \$ 2,592,990.47

Benefit Report Type:

Direct (Households)

 Proposed Beneficiaries
 Total
 Low
 Mod
 Low/Mod%

 # Owner Households
 7
 5
 2
 100.00

 # of Households
 7
 5
 2
 100.00

2

Proposed Accomplishments
of Singlefamily Units
7

of Housing Units 7

of Elevated Structures



None

Responsible Organization Type Proposed Budget

Texas General Land Office State Agency \$ 2,592,990.47

Location Description:

Activities to take place throughout the Capital Area Council of Governments (CAPCOG) Council of Governments (COG).

Activity Description:

Environmental Reviews:

Provider may perform housing implementation services, at the discretion of the GLO, to assist the GLO in the operation of Housing Assistance Program(s) in designated regions for eligible counties. These activities will meet low to moderate income national objective.

Hational objective.	
Environmental Assessment:	UNDERWAY

Activity Attributes: None

Activity Supporting Documents: None



Grantee Activity Number: HAP[CAPCOG]_SMID_UN

Activity Title: HAP - CAPCOG

Activity Type:

Rehabilitation/reconstruction of residential structures

Project Number:

0005

Projected Start Date:

09/13/2018

Project Draw Block by HUD:

Not Blocked

Activity Draw Block by HUD:

Not Blocked

Block Drawdown By Grantee:

Not Blocked

National Objective:

Urgent Need: A community development need having a particular urgency because existing conditions pose a serious and immediate threat to the health and welfare of the community

Activity Status:

Under Way

Project Title:

Homeowner Assistance Program

Projected End Date:

06/30/2022

Project Draw Block Date by HUD:

08/18/2024 by Denise Hall

Activity Draw Block Date by HUD:

08/18/2024 by Denise Hall

Total Budget:

Grant Number Total Budget Most Impacted and Distressed Budget

B-17-DM-48-0001 \$ 682,710.20 \$ 0.00 B-18-DP-48-0001 \$ 0.00 \$ 0.00

<u>Total:</u> \$ 682,710.20 \$ 0.00

Other Funds: \$ 0.00

Total: \$ 682,710.20

Benefit Report Type:

Direct (Households)

Proposed Beneficiaries

Total Low Mod Low/Mod%

Owner Households

3

0.00

of Households 3 0.00

Proposed Accomplishments
of Singlefamily Units

3

of Housing Units 3

of Elevated Structures 1



Responsible Organization Type Proposed Budget

Texas General Land Office

State Agency \$ 682,710.20

Location Description:

Activities to take place throughout the Capital Area Council of Governments (CAPCOG) Council of Governments (COG).

Activity Description:

Provider may perform housing implementation services, at the discretion of the GLO, to assist the GLO in the operation of Housing Assistance Program(s) in designated regions for eligible counties. These activities will meet the urgent need national objective.

Environmental Assessment: UNDERWAY

Environmental Reviews: None

Activity Attributes: None

Activity Supporting Documents: None



Grantee Activity Number: HAP[CBCOG]_HMID_LMI

Activity Title: HAP - CBCOG

Activity Type:

Rehabilitation/reconstruction of residential structures

Project Number:

0005

Projected Start Date:

09/12/2018

Project Draw Block by HUD:

Not Blocked

Activity Draw Block by HUD:

Not Blocked

Block Drawdown By Grantee:

Not Blocked

National Objective:

Low/Mod: Benefit to low- and moderate-income persons/families

Activity Status:

Under Way

Project Title:

Homeowner Assistance Program

Projected End Date:

06/29/2022

Project Draw Block Date by HUD:

08/18/2024 by Denise Hall

Activity Draw Block Date by HUD:

08/18/2024 by Denise Hall

Total Budget:

Grant Number Total Budget Most Impacted and Distressed Budget

B-17-DM-48-0001 \$ 211,758,661.41 \$ 211,758,661.41

B-18-DP-48-0001 \$ 0.00 \$ 0.00

Total: \$211,758,661.41 \$211,758,661.41

Other Funds: \$ 0.00

Total: \$ 211,758,661.41

Benefit Report Type:

Direct (Households)

 Proposed Beneficiaries
 Total
 Low
 Mod
 Low/Mod%

 # Owner Households
 751
 496
 255
 100.00

 # of Households
 751
 496
 255
 100.00

Proposed Accomplishments

of Singlefamily Units

of Housing Units

of Elevated Structures

188



Responsible Organization Organization Type Proposed Budget State Agency

Texas General Land Office

\$ 211,758,661.41

Location Description:

Activities to take place throughout the Coastal Bend Council of Governments (CBCOG) Council of Governments (COG).

Activity Description:

Provider may perform housing implementation services, at the discretion of the GLO, to assist the GLO in the operation of Housing Assistance Program(s) in designated regions for eligible counties. These activities will meet low to moderate income national objective.

Environmental Assessment: UNDERWAY

Environmental Reviews: None

Activity Attributes: None

Activity Supporting Documents: None



Grantee Activity Number: HAP[CBCOG]_HMID_UN

Activity Title: HAP - CBCOG

Activity Type:

Rehabilitation/reconstruction of residential structures

Project Number:

0005

Projected Start Date:

09/12/2018

Project Draw Block by HUD:

Not Blocked

Activity Draw Block by HUD:

Not Blocked

Block Drawdown By Grantee:

Not Blocked

National Objective:

Urgent Need: A community development need having a particular urgency because existing conditions pose a serious and immediate threat to the health and welfare of the community

Activity Status:

Under Way

Project Title:

Homeowner Assistance Program

Projected End Date:

06/29/2022

Project Draw Block Date by HUD:

08/18/2024 by Denise Hall

Activity Draw Block Date by HUD:

08/18/2024 by Denise Hall

Total Budget:

Grant Number Total Budget Most Impacted and Distressed Budget

B-17-DM-48-0001 \$ 67,560,529.53 \$ 67,560,529.53

B-18-DP-48-0001 \$ 0.00 \$ 0.00

<u>Total:</u> **\$ 67,560,529.53 \$ 67,560,529.53**

Other Funds: \$ 0.00

Total: \$ 67,560,529.53

Benefit Report Type:

Direct (Households)

Proposed Beneficiaries Total Low Mod Low/Mod%

Owner Households 322 0.00 # of Households 322 0.00

Proposed Accomplishments Total

of Singlefamily Units 322
of Housing Units 322
of Elevated Structures 81



Responsible Organization Organization Type Proposed Budget State Agency \$ 67,560,529.53

Texas General Land Office

Location Description:

Activities to take place throughout the Coastal Bend Council of Governments (CBCOG) Council of Governments (COG).

Activity Description:

Provider may perform housing implementation services, at the discretion of the GLO, to assist the GLO in the operation of Housing Assistance Program(s) in designated regions for eligible counties. These activities will meet the urgent need national objective.

Environmental Assessment: UNDERWAY

Environmental Reviews: None

Activity Attributes: None

Activity Supporting Documents: None



Grantee Activity Number: HAP[CBCOG]_SMID_LMI

Activity Title: HAP - CBCOG

Activity Type:

Rehabilitation/reconstruction of residential structures

Project Number:

0005

Projected Start Date:

09/12/2018

Project Draw Block by HUD:

Not Blocked

Activity Draw Block by HUD:

Not Blocked

Block Drawdown By Grantee:

Not Blocked

National Objective:

Low/Mod: Benefit to low- and moderate-income persons/families

Activity Status:

Under Way

Project Title:

Homeowner Assistance Program

Projected End Date:

06/29/2022

Project Draw Block Date by HUD:

08/18/2024 by Denise Hall

Activity Draw Block Date by HUD:

08/18/2024 by Denise Hall

Total Budget:

Grant Number Total Budget Most Impacted and Distressed Budget

B-17-DM-48-0001 \$ 15,030,291.63 \$ 0.00 B-18-DP-48-0001 \$ 0.00 \$ 0.00

<u>Total:</u> **\$ 15,030,291.63 \$ 0.00**

Other Funds: \$ 0.00

Total: \$ 15,030,291.63

Benefit Report Type:

Direct (Households)

 Proposed Beneficiaries
 Total
 Low
 Mod
 Low/Mod%

 # Owner Households
 48
 32
 16
 100.00

 # of Households
 48
 32
 16
 100.00

Proposed Accomplishments

of Singlefamily Units

of Housing Units

48

of Elevated Structures

12



Responsible Organization Organization Type Proposed Budget State Agency \$ 15,030,291.63

Texas General Land Office

Location Description:

Activities to take place throughout the Coastal Bend Council of Governments (CBCOG) Council of Governments (COG).

Activity Description:

Provider may perform housing implementation services, at the discretion of the GLO, to assist the GLO in the operation of Housing Assistance Program(s) in designated regions for eligible counties. These activities will meet low to moderate income national objective.

Environmental Assessment: UNDERWAY

Environmental Reviews: None

Activity Attributes: None

Activity Supporting Documents: None



Grantee Activity Number: HAP[CBCOG]_SMID_UN

Activity Title: HAP - CBCOG

Activity Type:

Rehabilitation/reconstruction of residential structures

Project Number:

0005

Projected Start Date:

09/12/2018

Project Draw Block by HUD:

Not Blocked

Activity Draw Block by HUD:

Not Blocked

Block Drawdown By Grantee:

Not Blocked

National Objective:

Urgent Need: A community development need having a particular urgency because existing conditions pose a serious and immediate

threat to the health and welfare of the community

Activity Status:

Under Way

Project Title:

Homeowner Assistance Program

Projected End Date:

06/29/2022

Project Draw Block Date by HUD:

08/18/2024 by Denise Hall

Activity Draw Block Date by HUD:

08/18/2024 by Denise Hall

Total Budget:

Grant Number Total Budget Most Impacted and Distressed Budget

B-17-DM-48-0001 \$ 3,727,267.84 \$ 0.00 B-18-DP-48-0001 \$ 0.00 \$ 0.00

<u>Total:</u> \$ 3,727,267.84 \$ 0.00

Other Funds: \$ 0.00

Total: \$ 3,727,267.84

Benefit Report Type:

Direct (Households)

Proposed BeneficiariesTotalLowModLow/Mod%# Owner Households210.00

of Households 21 0.00

Proposed Accomplishments Total

of Singlefamily Units 21
of Housing Units 21
of Elevated Structures 5



Responsible OrganizationOrganization TypeProposed BudgetTexas General Land OfficeState Agency\$ 3,727,267.84

Location Description:

Activities to take place throughout the Coastal Bend Council of Governments (CBCOG) Council of Governments (COG).

Activity Description:

Provider may perform housing implementation services, at the discretion of the GLO, to assist the GLO in the operation of Housing Assistance Program(s) in designated regions for eligible counties. These activities will meet the urgent need national objective.

Environmental Reviews: Activity Attributes:	None one		
Activity Supporting Documents:	Nor	ne.	



Grantee Activity Number: HAP[DETCOG]_HMID_LMI

Activity Title: HAP - DETCOG

Activity Type:

Rehabilitation/reconstruction of residential structures

Project Number:

0005

Projected Start Date:

09/18/2018

Project Draw Block by HUD:

Not Blocked

Activity Draw Block by HUD:

Not Blocked

Block Drawdown By Grantee:

Not Blocked

National Objective:

Low/Mod: Benefit to low- and moderate-income persons/families

Activity Status:

Under Way

Project Title:

Homeowner Assistance Program

Projected End Date:

06/29/2022

Project Draw Block Date by HUD:

08/18/2024 by Denise Hall

Activity Draw Block Date by HUD:

08/18/2024 by Denise Hall

Total Budget:

Grant Number Total Budget Most Impacted and Distressed Budget

B-17-DM-48-0001 \$ 126,312,872.81 \$ 126,312,872.81

B-18-DP-48-0001 \$ 0.00 \$ 0.00

<u>Total:</u> <u>\$ 126,312,872.81</u> <u>\$ 126,312,872.81</u>

Other Funds: \$ 0.00

Total: \$ 126,312,872.81

Benefit Report Type:

Direct (Households)

 Proposed Beneficiaries
 Total
 Low
 Mod
 Low/Mod%

 # Owner Households
 449
 296
 153
 100.00

 # of Households
 449
 296
 153
 100.00

Proposed AccomplishmentsTotal# of Singlefamily Units449# of Housing Units449# of Elevated Structures112



None

Responsible OrganizationOrganization TypeProposed BudgetTexas General Land OfficeState Agency\$ 126,312,872.81

Location Description:

Activities to take place throughout the Deep East Texas Council of Governments (DETCOG) Council of Governments (COG).

Activity Description:

Environmental Reviews:

Provider may perform housing implementation services, at the discretion of the GLO, to assist the GLO in the operation of Housing Assistance Program(s) in designated regions for eligible counties. These activities will meet low to moderate income national objective.

national objective.	
Environmental Assessment:	UNDERWAY

Activity Attributes: None

Activity Supporting Documents: None



Grantee Activity Number: HAP[DETCOG]_HMID_UN

Activity Title: HAP - DETCOG

Activity Type:

Rehabilitation/reconstruction of residential structures

Project Number:

0005

Projected Start Date:

09/18/2018

Project Draw Block by HUD:

Not Blocked

Activity Draw Block by HUD:

Not Blocked

Block Drawdown By Grantee:

Not Blocked

National Objective:

Urgent Need: A community development need having a particular urgency because existing conditions pose a serious and immediate

threat to the health and welfare of the community

Activity Status:

Under Way

Project Title:

Homeowner Assistance Program

Projected End Date:

06/29/2022

Project Draw Block Date by HUD:

08/18/2024 by Denise Hall

Activity Draw Block Date by HUD:

08/18/2024 by Denise Hall

Total Budget:

Grant Number Total Budget Most Impacted and Distressed Budget

B-17-DM-48-0001 \$ 19,276,945.49 \$ 19,276,945.49

B-18-DP-48-0001 \$ 0.00 \$ 0.00

Total: \$19,276,945.49 \$19,276,945.49

Other Funds: \$ 0.00

Total: \$ 19,276,945.49

Benefit Report Type:

Direct (Households)

Proposed Beneficiaries Total Low Mod Low/Mod%

Owner Households 193 0.00
of Households 193 0.00

Proposed Accomplishments Total

of Singlefamily Units 193
of Housing Units 193
of Elevated Structures 48



Responsible OrganizationOrganization TypeProposed BudgetTexas General Land OfficeState Agency\$ 19,276,945.49

Location Description:

Activities to take place throughout the Deep East Texas Council of Governments (DETCOG) Council of Governments (COG).

Activity Description:

Provider may perform housing implementation services, at the discretion of the GLO, to assist the GLO in the operation of Housing Assistance Program(s) in designated regions for eligible counties. These activities will meet the urgent need national objective.

Activity Supporting Documents:	None
Activity Attributes:	one
Environmental Reviews:	None
Environmental Assessment:	UNDERWAY



Grantee Activity Number: HAP[DETCOG]_SMID_LMI

Activity Title: HAP - DETCOG

Activity Type:

Rehabilitation/reconstruction of residential structures

Project Number:

0005

Projected Start Date:

09/17/2018

Project Draw Block by HUD:

Not Blocked

Activity Draw Block by HUD:

Not Blocked

Block Drawdown By Grantee:

Not Blocked

National Objective:

Low/Mod: Benefit to low- and moderate-income persons/families

Activity Status:

Under Way

Project Title:

Homeowner Assistance Program

Projected End Date:

06/28/2022

Project Draw Block Date by HUD:

08/18/2024 by Denise Hall

Activity Draw Block Date by HUD:

08/18/2024 by Denise Hall

Total Budget:

Grant Number Total Budget Most Impacted and Distressed Budget

B-17-DM-48-0001 \$ 16,325,272.00 \$ 0.00 B-18-DP-48-0001 \$ 0.00 \$ 0.00

<u>Total:</u> **\$ 16,325,272.00 \$ 0.00**

Other Funds: \$ 0.00

Total: \$ 16,325,272.00

Benefit Report Type:

Direct (Households)

 Proposed Beneficiaries
 Total
 Low
 Mod
 Low/Mod%

 # Owner Households
 38
 25
 13
 100.00

 # of Households
 38
 25
 13
 100.00

Proposed Accomplishments

of Singlefamily Units

of Housing Units

of Elevated Structures

10



Responsible Organization Organization Type Proposed Budget Texas General Land Office

State Agency

\$ 16,325,272.00

Location Description:

Activities to take place throughout the Deep East Texas Council of Governments (DETCOG) Council of Governments (COG).

Activity Description:

Provider may perform housing implementation services, at the discretion of the GLO, to assist the GLO in the operation of Housing Assistance Program(s) in designated regions for eligible counties. These activities will meet low to moderate income national objective.

Environmental Assessment: UNDERWAY

Environmental Reviews: None

Activity Attributes: None

Activity Supporting Documents: None



Grantee Activity Number: HAP[DETCOG]_SMID_UN

Activity Title: HAP - DETCOG

Activity Type:

Rehabilitation/reconstruction of residential structures

Project Number:

0005

Projected Start Date:

09/17/2018

Project Draw Block by HUD:

Not Blocked

Activity Draw Block by HUD:

Not Blocked

Block Drawdown By Grantee:

Not Blocked

National Objective:

Urgent Need: A community development need having a particular urgency because existing conditions pose a serious and immediate threat to the health and welfare of the community

Activity Status:

Under Way

Project Title:

Homeowner Assistance Program

Projected End Date:

06/28/2022

Project Draw Block Date by HUD:

08/18/2024 by Denise Hall

Activity Draw Block Date by HUD:

08/18/2024 by Denise Hall

Total Budget:

Grant Number Total Budget Most Impacted and Distressed Budget

B-17-DM-48-0001 \$ 1,282,259.43 \$ 0.00 B-18-DP-48-0001 \$ 0.00 \$ 0.00

Total: **\$ 1,282,259.43 \$ 0.00**

Other Funds: \$ 0.00

Total: \$ 1,282,259.43

Benefit Report Type:

Direct (Households)

Proposed Beneficiaries Total Low Mod Low/Mod%

Owner Households 16 0.00
of Households 16 0.00

Proposed Accomplishments Total

of Singlefamily Units 16
of Housing Units 16
of Elevated Structures 4



Responsible Organization Organization Type Proposed Budget Texas General Land Office

State Agency \$1,282,259.43

Location Description:

Activities to take place throughout the Deep East Texas Council of Governments (DETCOG) Council of Governments (COG).

Activity Description:

Environmental Reviews:

Provider may perform housing implementation services, at the discretion of the GLO, to assist the GLO in the operation of Housing Assistance Program(s) in designated regions for eligible counties. These activities will meet the urgent need national objective.

Environmental Assessment: UNDERWAY

None

Activity Attributes: None

Activity Supporting Documents: None



Grantee Activity Number: HAP[GCRPC]_HMID_LMI

Activity Title: HAP - GCRPC

Activity Type:

Rehabilitation/reconstruction of residential structures

Project Number:

0005

Projected Start Date:

09/12/2018

Project Draw Block by HUD:

Not Blocked

Activity Draw Block by HUD:

Not Blocked

Block Drawdown By Grantee:

Not Blocked

National Objective:

Low/Mod: Benefit to low- and moderate-income persons/families

Activity Status:

Under Way

Project Title:

Homeowner Assistance Program

Projected End Date:

06/29/2022

Project Draw Block Date by HUD:

08/18/2024 by Denise Hall

Activity Draw Block Date by HUD:

08/18/2024 by Denise Hall

Total Budget:

Grant Number Total Budget Most Impacted and Distressed Budget

B-17-DM-48-0001 \$ 57,026,606.04 \$ 57,026,606.04

B-18-DP-48-0001 \$ 0.00 \$ 0.00

<u>Total:</u> **\$ 57,026,606.04 \$ 57,026,606.04**

Other Funds: \$ 0.00

Total: \$ 57,026,606.04

Benefit Report Type:

Direct (Households)

of Elevated Structures

 Proposed Beneficiaries
 Total
 Low
 Mod
 Low/Mod%

 # Owner Households
 167
 110
 57
 100.00

 # of Households
 167
 110
 57
 100.00

42

Proposed AccomplishmentsTotal# of Singlefamily Units167# of Housing Units167



Responsible Organization Organization Type Proposed Budget

Texas General Land Office State Agency \$57,026,606.04

Location Description:

Activities to take place throughout the Golden Crescent Regional Planning Commission (GCRPC) Council of Governments (COG).

Activity Description:

Provider may perform housing implementation services, at the discretion of the GLO, to assist the GLO in the operation of Housing Assistance Program(s) in designated regions for eligible counties. These activities will meet low to moderate income national objective.

Activity Supporting Documents:	None	
Activity Attributes: No	one	
Environmental Reviews:	None	
Environmental Assessment:	UNDERWAY	



Grantee Activity Number: HAP[GCRPC]_HMID_UN

Activity Title: HAP - GCRPC

Activity Type:

Rehabilitation/reconstruction of residential structures

Project Number:

0005

Projected Start Date:

09/12/2018

Project Draw Block by HUD:

Not Blocked

Activity Draw Block by HUD:

Not Blocked

Block Drawdown By Grantee:

Not Blocked

National Objective:

Urgent Need: A community development need having a particular urgency because existing conditions pose a serious and immediate

threat to the health and welfare of the community

Activity Status:

Under Way

Project Title:

Homeowner Assistance Program

Projected End Date:

06/29/2022

Project Draw Block Date by HUD:

08/18/2024 by Denise Hall

Activity Draw Block Date by HUD:

08/18/2024 by Denise Hall

Total Budget:

Grant Number Total Budget Most Impacted and Distressed Budget

\$ 19,468,545.45 B-17-DM-48-0001 \$ 19,468,545.45

B-18-DP-48-0001 \$ 0.00 \$ 0.00

Total: \$ 19,468,545.45 \$ 19,468,545.45

Other Funds: \$ 0.00

Total: \$ 19,468,545.45

Benefit Report Type:

Direct (Households)

Total Proposed Beneficiaries Mod Low/Mod% Low # Owner Households 72 0.00

of Households 72 0.00

Proposed Accomplishments Total

of Singlefamily Units 72 # of Housing Units 72 # of Elevated Structures 18



Responsible Organization Organization Type Proposed Budget State Agency

Texas General Land Office

\$ 19,468,545.45

Location Description:

Activities to take place throughout the Golden Crescent Regional Planning Commission (GCRPC) Council of Governments (COG).

Activity Description:

Activity Attributes:

Provider may perform housing implementation services, at the discretion of the GLO, to assist the GLO in the operation of Housing Assistance Program(s) in designated regions for eligible counties. These activities will meet the urgent need national objective.

objective.	
Environmental Assessment:	UNDERWAY
Environmental Reviews:	None

Activity Supporting Documents: None

None



Grantee Activity Number: HAP[GCRPC]_SMID_LMI

Activity Title: HAP - GCRPC

Activity Type:

Rehabilitation/reconstruction of residential structures

Project Number:

0005

Projected Start Date:

09/12/2018

Project Draw Block by HUD:

Not Blocked

Activity Draw Block by HUD:

Not Blocked

Block Drawdown By Grantee:

Not Blocked

National Objective:

Low/Mod: Benefit to low- and moderate-income persons/families

Activity Status:

Under Way

Project Title:

Homeowner Assistance Program

Projected End Date:

06/29/2022

Project Draw Block Date by HUD:

08/18/2024 by Denise Hall

Activity Draw Block Date by HUD:

08/18/2024 by Denise Hall

Total Budget:

Grant Number Total Budget Most Impacted and Distressed Budget

B-17-DM-48-0001 \$ 13,406,651.51 \$ 0.00 B-18-DP-48-0001 \$ 0.00 \$ 0.00

<u>Total:</u> **\$ 13,406,651.51 \$ 0.00**

Other Funds: \$ 0.00

Total: \$ 13,406,651.51

Benefit Report Type:

Direct (Households)

of Elevated Structures

 Proposed Beneficiaries
 Total
 Low
 Mod
 Low/Mod%

 # Owner Households
 42
 28
 14
 100.00

 # of Households
 42
 28
 14
 100.00

10

Proposed AccomplishmentsTotal# of Singlefamily Units42# of Housing Units42



Responsible Organization Organization Type Proposed Budget

Texas General Land Office State Agency \$ 13,406,651.51

Location Description:

Activities to take place throughout the Golden Crescent Regional Planning Commission (GCRPC) Council of Governments (COG).

Activity Description:

Provider may perform housing implementation services, at the discretion of the GLO, to assist the GLO in the operation of Housing Assistance Program(s) in designated regions for eligible counties. These activities will meet low to moderate income national objective.

Environmental Assessment:	UNDERWAY		
Environmental Reviews:	None		
Activity Attributes:	None		
Activity Supporting Documents:		None	



Grantee Activity Number: HAP[GCRPC]_SMID_UN

Activity Title: HAP - GCRPC

Activity Type:

Rehabilitation/reconstruction of residential structures

Project Number:

0005

Projected Start Date:

09/12/2018

Project Draw Block by HUD:

Not Blocked

Activity Draw Block by HUD:

Not Blocked

Block Drawdown By Grantee:

Not Blocked

National Objective:

Urgent Need: A community development need having a particular urgency because existing conditions pose a serious and immediate threat to the health and welfare of the community

Activity Status:

Under Way

Project Title:

Homeowner Assistance Program

Projected End Date:

06/29/2022

Project Draw Block Date by HUD:

08/18/2024 by Denise Hall

Activity Draw Block Date by HUD:

08/18/2024 by Denise Hall

Total Budget:

Grant Number Total Budget Most Impacted and Distressed Budget

B-17-DM-48-0001 \$ 3,417,136.36 \$ 0.00 B-18-DP-48-0001 \$ 0.00 \$ 0.00

<u>Total:</u> **\$ 3,417,136.36 \$ 0.00**

Other Funds: \$ 0.00

Total: \$ 3,417,136.36

Benefit Report Type:

Direct (Households)

Proposed BeneficiariesTotalLowModLow/Mod%# Renter Households0.0# Owner Households470.00

of Households 47 0.00

Proposed Accomplishments Total

of Singlefamily Units 47

of Multifamily Units

of Housing Units 47



of Targeted Section 3 Labor Hours

of Section 3 Labor Hours

of Total Labor Hours

of Elevated Structures

of Substantially Rehabilitated Units

ELI Households (0-30% AMI)

Activity funds eligible for DREF (Ike Only)

#Units with other green

#Units deconstructed

#Sites re-used

#Units exceeding Energy Star

#Units with bus/rail access

#Low flow showerheads

#Low flow toilets

#Units with solar panels

#Dishwashers replaced

#Clothes washers replaced

#Refrigerators replaced

#Light fixtures (outdoors) replaced

#Light Fixtures (indoors) replaced

#Replaced hot water heaters

#Replaced thermostats

#Efficient AC added/replaced

#High efficiency heating plants

#Additional Attic/Roof Insulation

#Energy Star Replacement Windows

of Properties

Proposed budgets for organizations carrying out Activity:

Responsible Organization Organization Type Proposed Budget Texas General Land Office State Agency \$ 3,417,136.36

12

Location Description:

Activities to take place throughout the Golden Crescent Regional Planning Commission (GCRPC) Council of Governments (COG).

Activity Description:

Provider may perform housing implementation services, at the discretion of the GLO, to assist the GLO in the operation of Housing Assistance Program(s) in designated regions for eligible counties. These activities will meet the urgent need national objective.



Environmental Assessment: UNDERWAY

Environmental Reviews: None

Activity Attributes: None

Activity Supporting Documents: None



Grantee Activity Number: HAP[HGAC]_HMID_LMI

Activity Title: HAP - HGAC

Activity Type:

Rehabilitation/reconstruction of residential structures

Project Number:

0005

Projected Start Date:

09/16/2018

Project Draw Block by HUD:

Not Blocked

Activity Draw Block by HUD:

Not Blocked

Block Drawdown By Grantee:

Not Blocked

National Objective:

Low/Mod: Benefit to low- and moderate-income persons/families

Activity Status:

Under Way

Project Title:

Homeowner Assistance Program

Projected End Date:

06/29/2022

Project Draw Block Date by HUD:

08/18/2024 by Denise Hall

Activity Draw Block Date by HUD:

08/18/2024 by Denise Hall

Total Budget:

Grant Number Total Budget Most Impacted and Distressed Budget

B-17-DM-48-0001 \$ 379,538,127.90 \$ 379,538,127.90

B-18-DP-48-0001 \$ 0.00 \$ 0.00

<u>Total:</u> \$ 379,538,127.90 \$ 379,538,127.90

Other Funds: \$ 0.00

Total: \$ 379,538,127.90

Benefit Report Type:

Direct (Households)

 Proposed Beneficiaries
 Total
 Low
 Mod
 Low/Mod%

 # Owner Households
 1698
 1121
 577
 100.00

 # of Households
 1698
 1121
 577
 100.00

Proposed Accomplishments

of Singlefamily Units

of Housing Units

of Elevated Structures

24



Responsible Organization

Organization Type

Proposed Budget

Texas General Land Office

State Agency

\$ 379,538,127.90

Location Description:

Activities to take place throughout the Houston-Galveston Area Council (H-GAC) Council of Governments (COG).

Activity Description:

Provider may perform housing implementation services, at the discretion of the GLO, to assist the GLO in the operation of Housing Assistance Program(s) in designated regions for eligible counties. These activities will meet low to moderate income national objective.

Environmental Assessment: UNDERWAY

Environmental Reviews: None

Activity Attributes: None

Activity Supporting Documents: None



Grantee Activity Number: HAP[HGAC]_HMID_UN

Activity Title: HAP - HGAC

Activity Type:

Rehabilitation/reconstruction of residential structures

Project Number:

0005

Projected Start Date:

09/16/2018

Project Draw Block by HUD:

Not Blocked

Activity Draw Block by HUD:

Not Blocked

Block Drawdown By Grantee:

Not Blocked

National Objective:

Urgent Need: A community development need having a particular urgency because existing conditions pose a serious and immediate threat to the health and welfare of the community

Activity Status:

Under Way

Project Title:

Homeowner Assistance Program

Projected End Date:

06/29/2022

Project Draw Block Date by HUD:

08/18/2024 by Denise Hall

Activity Draw Block Date by HUD:

08/18/2024 by Denise Hall

Total Budget:

Grant Number Total Budget Most Impacted and Distressed Budget

B-17-DM-48-0001 \$ 85,373,440.53 \$ 85,373,440.53

B-18-DP-48-0001 \$ 0.00 \$ 0.00

<u>Total:</u> **\$85,373,440.53 \$85,373,440.53**

Other Funds: \$ 0.00

Total: \$ 85,373,440.53

Benefit Report Type:

Direct (Households)

Proposed Beneficiaries Total Low Mod Low/Mod%

 # Owner Households
 728
 0.00

 # of Households
 728
 0.00

Proposed Accomplishments Total

of Singlefamily Units 728
of Housing Units 728
of Elevated Structures 182



Texas General Land Office State Agency \$85,373,440.53

Location Description:

Activities to take place throughout the Houston-Galveston Area Council (H-GAC) Council of Governments (COG).

Activity Description:

Provider may perform housing implementation services, at the discretion of the GLO, to assist the GLO in the operation of Housing Assistance Program(s) in designated regions for eligible counties. These activities will meet the urgent need national objective.

Environmental Assessment: UNDERWAY

Environmental Reviews: None

Activity Attributes: None

Activity Supporting Documents: None



Grantee Activity Number: HAP[HGAC]_SMID_LMI

Activity Title: HAP - HGAC

Activity Type:

Rehabilitation/reconstruction of residential structures

Project Number:

0005

Projected Start Date:

09/16/2018

Project Draw Block by HUD:

Not Blocked

Activity Draw Block by HUD:

Not Blocked

Block Drawdown By Grantee:

Not Blocked

National Objective:

Low/Mod: Benefit to low- and moderate-income persons/families

Activity Status:

Under Way

Project Title:

Homeowner Assistance Program

Projected End Date:

06/29/2022

Project Draw Block Date by HUD:

08/18/2024 by Denise Hall

Activity Draw Block Date by HUD:

08/18/2024 by Denise Hall

Total Budget:

Grant Number Total Budget Most Impacted and Distressed Budget

B-17-DM-48-0001 \$ 32,993,072.74 \$ 0.00 B-18-DP-48-0001 \$ 0.00 \$ 0.00

Total: \$32,993,072.74 \$0.00

Other Funds: \$ 0.00

Total: \$ 32,993,072.74

Benefit Report Type:

Direct (Households)

 Proposed Beneficiaries
 Total
 Low
 Mod
 Low/Mod%

 # Owner Households
 143
 94
 49
 100.00

 # of Households
 143
 94
 49
 100.00

Proposed Accomplishments

of Singlefamily Units

of Housing Units

of Elevated Structures

36



Responsible Organization Organization Type Proposed Budget

Texas General Land Office State Agency \$32,993,072.74

Location Description:

Activities to take place throughout the Houston-Galveston Area Council (H-GAC) Council of Governments (COG).

Activity Description:

Provider may perform housing implementation services, at the discretion of the GLO, to assist the GLO in the operation of Housing Assistance Program(s) in designated regions for eligible counties. These activities will meet low to moderate income national objective.

Environmental Assessment: UNDERWAY

Environmental Reviews: None

Activity Attributes: None

Activity Supporting Documents: None



Grantee Activity Number: HAP[HGAC]_SMID_UN

Activity Title: HAP - HGAC

Activity Type:

Rehabilitation/reconstruction of residential structures

Project Number:

0005

Projected Start Date:

09/16/2018

Project Draw Block by HUD:

Not Blocked

Activity Draw Block by HUD:

Not Blocked

Block Drawdown By Grantee:

Not Blocked

National Objective:

Urgent Need: A community development need having a particular urgency because existing conditions pose a serious and immediate

threat to the health and welfare of the community

Activity Status:

Under Way

Project Title:

Homeowner Assistance Program

Projected End Date:

06/29/2022

Project Draw Block Date by HUD:

08/18/2024 by Denise Hall

Activity Draw Block Date by HUD:

08/18/2024 by Denise Hall

Total Budget:

Grant Number Total Budget Most Impacted and Distressed Budget

B-17-DM-48-0001 \$ 9,139,788.32 \$ 0.00 B-18-DP-48-0001 \$ 0.00 \$ 0.00

<u>Total:</u> **\$ 9,139,788.32 \$ 0.00**

Other Funds: \$ 0.00

Total: \$ 9,139,788.32

Benefit Report Type:

Direct (Households)

Proposed BeneficiariesTotalLowModLow/Mod%# Owner Households610.00

of Households 61 0.00
of Households 61 0.00

Proposed Accomplishments
of Singlefamily Units

61

of Housing Units 61

of Elevated Structures 15



Texas General Land Office State Agency \$ 9,139,788.32

Location Description:

Activities to take place throughout the Houston-Galveston Area Council (H-GAC) Council of Governments (COG).

Activity Description:

Provider may perform housing implementation services, at the discretion of the GLO, to assist the GLO in the operation of Housing Assistance Program(s) in designated regions for eligible counties. These activities will meet the urgent need national objective.

Environmental Assessment: UNDERWAY

Environmental Reviews: None

Activity Attributes: None

Activity Supporting Documents: None



Grantee Activity Number: HAP[PUBLIC SERVICES]_HMID_LMI

Activity Title: HAP - PUBLIC SERVICES

Activity Type:

Public services

Project Number:

0005

Projected Start Date:

05/01/2019

Project Draw Block by HUD:

Not Blocked

Activity Draw Block by HUD:

Not Blocked

Block Drawdown By Grantee:

Not Blocked

National Objective:

Low/Mod: Benefit to low- and moderate-income persons/families

Activity Status:

Under Way

Project Title:

Homeowner Assistance Program

Projected End Date:

05/01/2022

Project Draw Block Date by HUD:

08/18/2024 by Denise Hall

Activity Draw Block Date by HUD:

08/18/2024 by Denise Hall

Total	В	ud	g	et:
_	_	_		_

Grant Number	Total Budget	Most Impacted and Distressed Budget
B-17-DM-48-0001	\$ 0.00	\$ 0.00
B-18-DP-48-0001	\$ 0.00	\$ 0.00
<u>Total:</u>	<u>\$ 0.00</u>	<u>\$ 0.00</u>
Other Funds:	\$ 0.00	
Total:	\$ 0.00	

Benefit Report Type:

NA

Proposed budgets for organizations carrying out Activity:

Responsible Organization Organization Type Proposed Budget

Texas General Land Office State Agency \$ 0.00



Location Description:			
HAP Public Service			
Activity Description:			
HAP Public Service			
Environmental Assessment	:		
Environmental Reviews:	None		
Activity Attributes:	None		
Activity Supporting Documents:	:	None	



Grantee Activity Number: HAP[PUBLIC SERVICES]_SMID_LMI

Activity Title: HAP - PUBLIC SERVICES

Activity Type:

Public services

Project Number:

0005

Projected Start Date:

05/01/2019

Project Draw Block by HUD:

Not Blocked

Activity Draw Block by HUD:

Not Blocked

Block Drawdown By Grantee:

Not Blocked

National Objective:

Low/Mod: Benefit to low- and moderate-income persons/families

Activity Status:

Under Way

Project Title:

Homeowner Assistance Program

Projected End Date:

05/01/2022

Project Draw Block Date by HUD:

08/18/2024 by Denise Hall

Activity Draw Block Date by HUD:

08/18/2024 by Denise Hall

Total Budget:

Grant Number Total Budget Most Impacted and Distressed Budget

 B-17-DM-48-0001
 \$ 0.00
 \$ 0.00

 B-18-DP-48-0001
 \$ 0.00
 \$ 0.00

 Total:
 \$ 0.00
 \$ 0.00

Other Funds: \$ 0.00
Total: \$ 0.00

Benefit Report Type:

NA

Proposed Beneficiaries Total Low Mod Low/Mod%

of Cases closed 0.0
of Cases opened 0.0

Proposed Accomplishments Total

of public facilities



Responsible Organization			Organization Type	Proposed Budget
Texas General Land Office			State Agency	\$ 0.00
Location Description:				
Public Services				
Activity Description:				
Public Services				
Environmental Assessmen	t:			
Environmental Reviews:	None			
Activity Attributes:	None			
Activity Supporting Documents	5 :	None		



Grantee Activity Number: HAP[SETRPC]_HMID_LMI

Activity Title: HAP - SETRPC

Activity Type:

Rehabilitation/reconstruction of residential structures

Project Number:

0005

Projected Start Date:

09/16/2018

Project Draw Block by HUD:

Not Blocked

Activity Draw Block by HUD:

Not Blocked

Block Drawdown By Grantee:

Not Blocked

National Objective:

Low/Mod: Benefit to low- and moderate-income persons/families

Activity Status:

Under Way

Project Title:

Homeowner Assistance Program

Projected End Date:

06/29/2022

Project Draw Block Date by HUD:

08/18/2024 by Denise Hall

Activity Draw Block Date by HUD:

08/18/2024 by Denise Hall

453

Total Budget:

Grant Number Total Budget Most Impacted and Distressed Budget

B-17-DM-48-0001 \$ 195,899,697.76 \$ 195,899,697.76

B-18-DP-48-0001 \$ 0.00 \$ 0.00

<u>Total:</u> **\$ 195,899,697.76 \$ 195,899,697.76**

Other Funds: \$ 0.00

Total: \$ 195,899,697.76

Benefit Report Type:

Direct (Households)

of Households

 Proposed Beneficiaries
 Total
 Low
 Mod
 Low/Mod%

 # Owner Households
 686
 453
 233
 100.00

686

Proposed Accomplishments Total

of Singlefamily Units 686
of Housing Units 686
of Elevated Structures 172



233

100.00

Responsible Organization Organization Type Proposed Budget

Texas General Land Office State Agency \$ 195,899,697.76

Location Description:

Activities to take place throughout the South East Texas Regional Planning Commission (SETRPC) Council of Governments (COG).

Activity Description:

Provider may perform housing implementation services, at the discretion of the GLO, to assist the GLO in the operation of Housing Assistance Program(s) in designated regions for eligible counties. These activities will meet low to moderate income national objective.

Environmental Assessment	: UNDERWAY		
Environmental Reviews:	None		
Activity Attributes:	None		
Activity Supporting Documents:		None	

None



Grantee Activity Number: HAP[SETRPC]_HMID_UN

Activity Title: HAP - SETRPC

Activity Type:

Rehabilitation/reconstruction of residential structures

Project Number:

0005

Projected Start Date:

09/16/2018

Project Draw Block by HUD:

Not Blocked

Activity Draw Block by HUD:

Not Blocked

Block Drawdown By Grantee:

Not Blocked

National Objective:

Urgent Need: A community development need having a particular urgency because existing conditions pose a serious and immediate threat to the health and welfare of the community

Activity Status:

Under Way

Project Title:

Homeowner Assistance Program

Projected End Date:

06/29/2022

Project Draw Block Date by HUD:

08/18/2024 by Denise Hall

Activity Draw Block Date by HUD:

08/18/2024 by Denise Hall

Total Budget:

Grant Number Total Budget Most Impacted and Distressed Budget

B-17-DM-48-0001 \$ 65,671,299.04 \$ 65,671,299.04

B-18-DP-48-0001 \$ 0.00 \$ 0.00

Total: \$65,671,299.04 \$65,671,299.04

Other Funds: \$ 0.00

Total: \$ 65,671,299.04

Benefit Report Type:

Direct (Households)

Proposed Beneficiaries Total Low Mod Low/Mod%

 # Owner Households
 294
 0.00

 # of Households
 294
 0.00

Proposed Accomplishments Total

of Singlefamily Units 294
of Housing Units 294
of Elevated Structures 74



Responsible Organization

Organization Type

Proposed Budget

Texas General Land Office

State Agency

\$ 65,671,299.04

Location Description:

Activities to take place throughout the South East Texas Regional Planning Commission (SETRPC) Council of Governments (COG).

Activity Description:

Provider may perform housing implementation services, at the discretion of the GLO, to assist the GLO in the operation of Housing Assistance Program(s) in designated regions for eligible counties. These activities will meet the urgent need national objective.

Environmental Assessment: UNDERWAY

Environmental Reviews: None

Activity Attributes: None

Activity Supporting Documents: None

Project #/

0006 / Local Infrastructure Program



Grantee Activity Number: INF[Subrecipient Reserve]

Activity Title: Local Infrastructure Program

Activity Type:

Rehabilitation/reconstruction of a public improvement

Project Number:

0006

Projected Start Date:

04/29/2019

Project Draw Block by HUD:

Not Blocked

Activity Draw Block by HUD:

Not Blocked

Block Drawdown By Grantee:

Not Blocked

National Objective:

Low/Mod: Benefit to low- and moderate-income persons/families

Activity Status:

Under Way

Project Title:

Local Infrastructure Program

Projected End Date:

12/29/2021

Project Draw Block Date by HUD:

08/18/2024 by Denise Hall

Activity Draw Block Date by HUD:

08/18/2024 by Denise Hall

Total Budget:

Grant Number Total Budget Most Impacted and Distressed Budget

B-17-DM-48-0001 \$ 2,000,000.00 \$ 0.00 B-18-DP-48-0001 \$ 0.00 \$ 0.00

<u>Total:</u> **\$ 2,000,000.00 \$ 0.00**

Other Funds: \$ 0.00

Total: \$ 2,000,000.00

Benefit Report Type:

NA

Proposed budgets for organizations carrying out Activity:

Responsible Organization

Texas General Land Office

Organization Type

Proposed Budget

State Agency

\$ 2,000,000.00



Location Description:				
Local Infrastructure Program				
Activity Description:				
Local Infrastructure Program				
Environmental Assessmen	nt:			
Environmental Reviews:	None			
Activity Attributes:	None			
Activity Supporting Document	S:	None		



Grantee Activity Number: INF HMID LMB 20-065-136-

C491 MontgomeryCounty ACQ

Activity Title: Buyout Program

Activity Type:

Acquisition - general

Project Number:

0006

Projected Start Date:

07/14/2020

Project Draw Block by HUD:

Not Blocked

Activity Draw Block by HUD:

Not Blocked

Block Drawdown By Grantee:

Not Blocked

National Objective:

Low/Mod: Benefit to low- and moderate-income persons/families

Activity Status:

Under Way

Project Title:

Local Infrastructure Program

Projected End Date:

08/30/2022

Project Draw Block Date by HUD:

08/18/2024 by Denise Hall

Activity Draw Block Date by HUD:

Total Budget:

Grant Number Most Impacted and Distressed Budget Total Budget

B-17-DM-48-0001 \$ 3,632,954.65 \$ 3,632,954.65

B-18-DP-48-0001 \$ 0.00 \$ 0.00

Total: \$ 3,632,954.65 \$ 3,632,954.65

Other Funds: \$ 0.00

Total: \$ 3,632,954.65

Benefit Report Type:

Direct (Households)

Proposed Beneficiaries	Total	Low	Mod	Low/Mod%
# Renter Households				0.0
# Owner Households	17		17	100.00
# of Households	17		17	100.00
# of Permanent John Created				0.0

Proposed Accomplishments Total # of Singlefamily Units

of Multifamily Units

17



of Housing Units 17

Total acquisition compensation to owners

- # of Parcels acquired voluntarily
- # of Parcels acquired by admin settlement
- # of Parcels acquired by condemnation
- # of buildings (non-residential)
- # of Properties

Proposed budgets for organizations carrying out Activity:

Responsible OrganizationOrganization TypeProposed BudgetMontgomeryUnknown\$ 3,632,954.65

Montgomery County Local Government \$ 3,632,954.65

Location Description:

Activities shall take place in Montgomery County. Zip Codes 77301 - 77306, 77316, 77318, 77328, 77333, 77339, 77535 - 77538, 77362, 77365, 77372, 77378, 77380 - 77382, 77384 - 77386, 77387 and 77447.

Activity Description:

Montgomery County will provide an acquisition program for residential properties affected by Hurricane Harvey. Assistance will be provided to residential property owners who are located in a floodway or reside in a repetitive flood area and who agree to relocate to outside the floodway or a location of reduced flood risk. These activities will meet low to moderate income national objective.

Environmental Assessment: UNDI	RWAY
--------------------------------	------

Environmental Reviews: None

Activity Attributes: None



Grantee Activity Number: INF_HMID_LMH_20-065-136-

C491_MontgomeryCounty_HA

Activity Title: Buyout Program - Homeownership Assistance

Activity Type:

Homeownership Assistance to low- and moderate-income

Project Number:

0006

Projected Start Date:

07/14/2020

Project Draw Block by HUD:

Not Blocked

Activity Draw Block by HUD:

Not Blocked

Block Drawdown By Grantee:

Not Blocked

National Objective:

Low/Mod: Benefit to low- and moderate-income persons/families

Activity Status:

Under Way

Project Title:

Local Infrastructure Program

Projected End Date:

08/30/2022

Project Draw Block Date by HUD:

08/18/2024 by Denise Hall

Activity Draw Block Date by HUD:

Total Budget:

Grant Number Total Budget Most Impacted and Distressed Budget

B-17-DM-48-0001 \$ 562,461.47 \$ 562,461.47

B-18-DP-48-0001 \$ 0.00 \$ 0.00

<u>Total:</u> **\$ 562,461.47 \$ 562,461.47**

Other Funds: \$ 0.00

Total: \$ 562,461.47

Benefit Report Type:

Direct (Households)

 Proposed Beneficiaries
 Total
 Low
 Mod
 Low/Mod%

 # Owner Households
 17
 17
 100.00

 # of Households
 17
 17
 100.00

Proposed Accomplishments

of Singlefamily Units

17

of Multifamily Units

of Housing Units 17



Responsible Organization

Organization Type

Proposed Budget

Montgomery County

Local Government

\$ 562,461.47

Location Description:

Activities shall take place in Montgomery County. Zip Codes 77301 - 77306, 77316, 77318, 77328, 77333, 77339, 77535 - 77538, 77362, 77365, 77372, 77378, 77380 - 77382, 77384 - 77386, 77387 and 77447.

Activity Description:

Montgomery County will provide an acquisition program for residential properties affected by Hurricane Harvey. Assistance will be provided to residential property owners who are located in a floodway or reside in a repetitive flood area and who agree to relocate to outside the floodway or a location of reduced flood risk. These activities will meet low to moderate income national objective.

objective.	reaction of reacted floor in	SK. THESE delivides will thee	t low to moderate income natio	niai
Environmental Assessment	: UNDERWAY			
Environmental Reviews:	None			
Activity Attributes:	None			
Activity Supporting Documents:	١	None		



Grantee Activity Number: INF_HMID_LMH_20-065-136-

C491 MontgomeryCounty RA

Activity Title: Buyout Program - Relocation Assistance

Activity Type:

Relocation payments and assistance

Project Number:

0006

Projected Start Date:

07/14/2020

Project Draw Block by HUD:

Not Blocked

Activity Draw Block by HUD:

Not Blocked

Block Drawdown By Grantee:

Not Blocked

National Objective:

Low/Mod: Benefit to low- and moderate-income persons/families

Activity Status:

Under Way

Project Title:

Local Infrastructure Program

Projected End Date:

08/30/2022

Project Draw Block Date by HUD:

08/18/2024 by Denise Hall

Activity Draw Block Date by HUD:

Total Budget:

Grant Number Total Budget Most Impacted and Distressed Budget

B-17-DM-48-0001 \$ 610,000.00 \$ 610,000.00

B-18-DP-48-0001 \$ 0.00 \$ 0.00

<u>Total:</u> **\$ 610,000.00 \$ 610,000.00**

Other Funds: \$ 0.00

Total: \$ 610,000.00

Benefit Report Type:

Direct (Households)

Proposed Beneficiaries	Total	Low	Mod	Low/Mod%
# Renter Households				0.0
# Owner Households	17		17	100.00
# of Households	17		17	100.00



Responsible Organization

Organization Type

Proposed Budget

Montgomery County

Local Government

\$ 610,000.00

Location Description:

Activities shall take place in Montgomery County. Zip Codes 77301 - 77306, 77316, 77318, 77328, 77333, 77339, 77535 - 77538, 77362, 77365, 77372, 77378, 77380 - 77382, 77384 - 77386, 77387 and 77447.

Activity Description:

Montgomery County will provide an acquisition program for residential properties affected by Hurricane Harvey. Assistance will be provided to residential property owners who are located in a floodway or reside in a repetitive flood area and who agree to relocate to outside the floodway or a location of reduced flood risk. These activities will meet low to moderate income national objective.

objective.	reduced flood f	isk. These delivities will meet low	io moderate income national
Environmental Assessment	: UNDERWAY		
Environmental Reviews:	None		
Activity Attributes:	None		
Activity Supporting Documents:		None	



Grantee Activity Number: INF HMID LMHI 20-065-092-

C257 FortBendCounty

Activity Title: Acquisition - Housing Incentives

Activity Type:

Acquisition - general

Project Number:

0006

Projected Start Date:

03/11/2020

Project Draw Block by HUD:

Not Blocked

Activity Draw Block by HUD:

Not Blocked

Block Drawdown By Grantee:

Not Blocked

National Objective:

Low/Mod: Benefit to low- and moderate-income persons/families

Activity Status:

Under Way

Project Title:

Local Infrastructure Program

Projected End Date:

05/31/2022

Project Draw Block Date by HUD:

08/18/2024 by Denise Hall

Activity Draw Block Date by HUD:

08/18/2024 by Denise Hall

Total Budget:

Grant Number Most Impacted and Distressed Budget Total Budget

B-17-DM-48-0001 \$ 93,916.00 \$ 93,916.00

B-18-DP-48-0001 \$ 0.00 \$ 0.00

Total: \$ 93,916.00 \$ 93,916.00

Other Funds: \$ 0.00

Total: \$ 93,916.00

Benefit Report Type:

Direct (Households)

Proposed Beneficiaries	Total	Low	Mod	Low/Mod%
# Renter Households				0.0
# Owner Households	19		19	100.00
# of Households	19		19	100.00
# of Permanent John Created				0.0

Proposed Accomplishments Total 19

of Singlefamily Units

of Multifamily Units



of Housing Units 19

Total acquisition compensation to owners

- # of Parcels acquired voluntarily
- # of Parcels acquired by admin settlement
- # of Parcels acquired by condemnation
- # of buildings (non-residential)
- # of Properties

Proposed budgets for organizations carrying out Activity:

Responsible Organization Organization Type Proposed Budget

Fort Bend County Local Government \$ 93,916.00

Location Description:

Activities shall take place in Fort Bend County. Zip Codes 77053, 77083, 77099, 77406, 77407, 77417, 77423, 77435, 77441, 77444, 77450, 77451, 77459, 77461, 77464, 77469, 77471, 77476, 77477, 77478, 77479, 77481, 77485, 77487, 77489, 77494, 77498, 77545, 77583 and 77584.

Activity Description:

Fort Bend County will provide an acquisition program for non-residential properties affected by Hurricane Harvey. Assistance will be provided to non-residential property owners who are located in a floodway or reside in a repetitive flood area and who agree to relocate to outside the floodway or a location of reduced flood risk. These activities will meet low to moderate income national objective.

Environmental	Assessment:	

Environmental Reviews: None

Activity Attributes: None



Grantee Activity Number: INF_HMID_LMHI_20-065-136-

C491_MontgomeryCounty_HI

Activity Title: Buyout Program - Housing Incentives

Activity Type:

Housing incentives to encourage resettlement

Project Number:

0006

Projected Start Date:

07/14/2020

Project Draw Block by HUD:

Not Blocked

Activity Draw Block by HUD:

Not Blocked

Block Drawdown By Grantee:

Not Blocked

National Objective:

Low/Mod: Benefit to low- and moderate-income persons/families

Activity Status:

Under Way

Project Title:

Local Infrastructure Program

Projected End Date:

08/30/2022

Project Draw Block Date by HUD:

08/18/2024 by Denise Hall

Activity Draw Block Date by HUD:

Total Budget:

Grant Number Total Budget Most Impacted and Distressed Budget

B-17-DM-48-0001 \$ 805,000.00 \$ 805,000.00

B-18-DP-48-0001 \$ 0.00 \$ 0.00

<u>Total:</u> \$805,000.00 \$805,000.00

Other Funds: \$ 0.00

Total: \$805,000.00

Benefit Report Type:

Direct (Households)

Proposed Beneficiaries	Total	Low	Mod	Low/Mod%
# Renter Households				0.0
# Owner Households	17		17	100.00
# of Households	17		17	100.00

Proposed Accomplishments
of Singlefamily Units

17

of Multifamily Units

of Housing Units 17



Responsible Organization

Organization Type

Proposed Budget

Montgomery County

Local Government

\$ 805,000.00

Location Description:

Activities shall take place in Montgomery County. Zip Codes 77301 - 77306, 77316, 77318, 77328, 77333, 77339, 77535 - 77538, 77362, 77365, 77372, 77378, 77380 - 77382, 77384 - 77386, 77387 and 77447.

Activity Description:

Montgomery County will provide an acquisition program for residential properties affected by Hurricane Harvey. Assistance will be provided to residential property owners who are located in a floodway or reside in a repetitive flood area and who agree to relocate to outside the floodway or a location of reduced flood risk. These activities will meet low to moderate income national objective.

objective.	odilon of roddood nood	2 Hole. Those delivities will most low to incustate income hational
Environmental Assessment	: UNDERWAY	
Environmental Reviews:	None	
Activity Attributes:	None	
Activity Supporting Documents:		None



Grantee Activity Number: INF_HMID_LMI_20-065-001-B947_Galveston

Activity Title: Street Improvements

Activity Type:

Construction/reconstruction of streets

Project Number:

0006

Projected Start Date:

11/18/2019

Project Draw Block by HUD:

Not Blocked

Activity Draw Block by HUD:

Not Blocked

Block Drawdown By Grantee:

Not Blocked

National Objective:

Low/Mod: Benefit to low- and moderate-income persons/families

Activity Status:

Under Way

Project Title:

Local Infrastructure Program

Projected End Date:

05/31/2022

Project Draw Block Date by HUD:

08/18/2024 by Denise Hall

Activity Draw Block Date by HUD:

08/18/2024 by Denise Hall

Total Budget:

Grant Number Total Budget Most Impacted and Distressed Budget

B-17-DM-48-0001 \$ 848,073.00 \$ 848,073.00

B-18-DP-48-0001 \$ 0.00 \$ 0.00

<u>Total:</u> **\$848,073.00 \$848,073.00**

Other Funds: \$ 0.00

Total: \$ 848,073.00

Benefit Report Type:

Area Benefit (Census)

Proposed Beneficiaries Total Low Mod Low/Mod%

of Persons 47630 26550 55.74

Proposed Accomplishments Total

of Targeted Section 3 Labor Hours

of Section 3 Labor Hours

of Total Labor Hours

Activity funds eligible for DREF (Ike Only)

of Linear miles of Public Improvement

of Linear feet of Public Improvement 4635



Responsible Organization Organization Type Proposed Budget

City of Galveston Local Government \$848,073.00

Location Description:

Construction shall take place in the City of Galveston at 60th Street, Avenue P 1/2 (Heards), 59th Street, Avenue Q 1/2 and Avenue Q.

Activity Description:

The City of Galveston shall repair and reconstruct the driving surface, sub-grade, and road base by milling, applying asphalt, and striping of several streets with incidental repairs to roadside ditches located city-wide. These activities will meet low to moderate income national objective.

Environmental Assessment: UNDERWAY

Environmental Reviews: None

Activity Attributes: None



Grantee Activity Number: INF_HMID_LMI_20-065-003-B965_Liberty

Activity Title: Sewer Facilities

Activity Type:

Construction/reconstruction of water/sewer lines or systems

Project Number:

0006

Projected Start Date:

11/22/2019

Project Draw Block by HUD:

Not Blocked

Activity Draw Block by HUD:

Not Blocked

Block Drawdown By Grantee:

Not Blocked

National Objective:

Low/Mod: Benefit to low- and moderate-income persons/families

Activity Status:

Under Way

Project Title:

Local Infrastructure Program

Projected End Date:

10/31/2021

Project Draw Block Date by HUD:

08/18/2024 by Denise Hall

Activity Draw Block Date by HUD:

08/18/2024 by Denise Hall

Total Budget:

Grant Number Total Budget Most Impacted and Distressed Budget

B-17-DM-48-0001 \$ 420,912.00 \$ 420,912.00

B-18-DP-48-0001 \$ 0.00 \$ 0.00

Total: \$420,912.00 \$420,912.00

Other Funds: \$ 0.00

Total: \$ 420,912.00

Benefit Report Type:

Area Benefit (Census)

Proposed Beneficiaries Total Low Mod Low/Mod%

of Persons 1915 1195 62.40

Proposed Accomplishments Total

of Linear feet of Public Improvement 1810

of public facilities 7

LMI%: 53.54



Responsible Organization Organization Type Proposed Budget

Liberty Unknown \$ 420,912.00

Location Description:

Construction shall take place in the City of Liberty at Site 1 Open Area South of Beaumont Street, Site 2 North Side of MLK Drive (East to West), Site 3 MLK Drive (North to South), Site 4 South Side of MLK Drive, Site 5 Parking Lot of the Tomoe Engineering USA, Inc. and Manhole Cover Replacements (Multiple Locations).

Activity Description:

The City of Liberty shall remove and replace existing sanitary sewer line with new PVC sewer line, replace existing manholes with new pre-cast manholes, and complete associated appurtenances. These activities will meet low to moderate income national objective.

Environmental Assessment:	UNDERWAY		
Environmental Reviews:	None		
Activity Attributes:	None		
Activity Supporting Documents:		None	



Grantee Activity Number: INF_HMID_LMI_20-065-004-B995_Sinton

Activity Title: Sewer Facilities

Activity Type:

Construction/reconstruction of water/sewer lines or systems

Project Number:

0006

Projected Start Date:

10/29/2019

Project Draw Block by HUD:

Not Blocked

Activity Draw Block by HUD:

Not Blocked

Block Drawdown By Grantee:

Not Blocked

National Objective:

Low/Mod: Benefit to low- and moderate-income persons/families

Activity Status:

Under Way

Project Title:

Local Infrastructure Program

Projected End Date:

07/30/2022

Project Draw Block Date by HUD:

08/18/2024 by Denise Hall

Activity Draw Block Date by HUD:

08/18/2024 by Denise Hall

Total Budget:

Grant Number Total Budget Most Impacted and Distressed Budget

B-17-DM-48-0001 \$ 475,228.00 \$ 475,228.00

B-18-DP-48-0001 \$ 0.00 \$ 0.00

<u>Total:</u> **\$ 475,228.00 \$ 475,228.00**

Other Funds: \$ 0.00

Total: \$ 475,228.00

Benefit Report Type:

Area Benefit (Census)

Proposed Beneficiaries Total Low Mod Low/Mod%

of Persons 2145 1467 68.39

Proposed Accomplishments Total

of Targeted Section 3 Labor Hours

of Section 3 Labor Hours

of Total Labor Hours

Activity funds eligible for DREF (Ike Only)

of Linear miles of Public Improvement

of Linear feet of Public Improvement 2748



of public facilities 13

	I MI%	48 26
- 1		40.20

Proposed budgets for organizations carrying out Activity:

Responsible Organization Organization Type Proposed Budget

City of Sinton Local Government \$475,228.00

Location Description:

Construction shall take place in the City of Sinton at Inter. E. Lewis & N. Sunshine to inter. E. Welder & N. Russ, Inter. E. Welder & N. Russ to inter. E. Welder & WWTP Service Road, Inter. E. Welder & WWTP Service Road, then north 925' on WWTP Service Road, From WWTP, south on WWTP Service Road 1,145' and Manhole Cover Replacements (multiple locations).

Activity Description:

The City of Sinton shall rehabilitate approximately 500 linear feet of 10-inch sewer line and approximately 2,500 linear feet of 15-inch sewer line, rehabilitate manholes, and complete associated appurtenances. These activities will meet low to moderate income national objective.

Environmental Assessment: UNDERWAY

Environmental Reviews: None

Activity Attributes: None



Grantee Activity Number: INF_HMID_LMI_20-065-006-

C004 GalvestonCounty

Activity Title: Flood and Drainage Facilities

Activity Type:

Rehabilitation/reconstruction of a public improvement

Project Number:

0006

Projected Start Date:

12/16/2019

Project Draw Block by HUD:

Not Blocked

Activity Draw Block by HUD:

Not Blocked

Block Drawdown By Grantee:

Not Blocked

National Objective:

Low/Mod: Benefit to low- and moderate-income persons/families

Activity Status:

Under Way

Project Title:

Local Infrastructure Program

Projected End Date:

06/30/2023

Project Draw Block Date by HUD:

08/18/2024 by Denise Hall

Activity Draw Block Date by HUD:

08/18/2024 by Denise Hall

Total Budget:

Grant Number Total Budget Most Impacted and Distressed Budget

B-17-DM-48-0001 \$ 3,401,405.00 \$ 3,401,405.00

B-18-DP-48-0001 \$ 0.00 \$ 0.00

<u>Total:</u> **\$ 3,401,405.00 \$ 3,401,405.00**

Other Funds: \$ 0.00

Total: \$ 3,401,405.00

Benefit Report Type:

Area Benefit (Census)

Proposed Beneficiaries Total Low Mod Low/Mod%

of Persons 3075 2065 67.15

Proposed Accomplishments

of Linear feet of Public Improvement

2625

LMI%: 73.06

Proposed budgets for organizations carrying out Activity:

Responsible Organization Organization Type Proposed Budget



Galveston County Local Government \$ 3,401,405.00

Location Description:

Construction shall take place in Galveston County at Jackson Avenue.

Activity Description:

Galveston County shall excavate existing road and drainage system, install reinforced concrete pipe and reinforced concrete boxes with junction box and inlets and outfall structure, repair waterline and sanitary sewer conflicts, replace asphalt surface, base, and geomembrane asphalt, regrade existing ditch, establish turf, restore surface, and complete associated appurtenances. These activities will meet low to moderate income national objective.

Environmental	Assessment:	UNDERWAY

Environmental Reviews: None

Activity Attributes: None



Grantee Activity Number: INF_HMID_LMI_20-065-007-

C010 ChambersCounty

Activity Title: Sewer Facilities

Activity Type:

Construction/reconstruction of water/sewer lines or systems

Project Number:

0006

Projected Start Date:

12/16/2019

Project Draw Block by HUD:

Not Blocked

Activity Draw Block by HUD:

Not Blocked

Block Drawdown By Grantee:

Not Blocked

National Objective:

Low/Mod: Benefit to low- and moderate-income persons/families

Activity Status:

Under Way

Project Title:

Local Infrastructure Program

Projected End Date:

11/30/2022

Project Draw Block Date by HUD:

08/18/2024 by Denise Hall

Activity Draw Block Date by HUD:

08/18/2024 by Denise Hall

Total Budget:

Grant Number Total Budget Most Impacted and Distressed Budget

B-17-DM-48-0001 \$ 2,703,753.00 \$ 2,703,753.00

B-18-DP-48-0001 \$ 0.00 \$ 0.00

<u>Total:</u> **\$ 2,703,753.00 \$ 2,703,753.00**

Other Funds: \$ 0.00

Total: \$ 2,703,753.00

Benefit Report Type:

Area Benefit (Census)

Proposed Beneficiaries Total Low Mod Low/Mod%

of Persons 660 370 56.06

Proposed Accomplishments Total

of public facilities 1

LMI%: 41.1

Proposed budgets for organizations carrying out Activity:

Responsible Organization Organization Type Proposed Budget



Chambers County Unknown \$ 2,703,753.00

Location Description:

Construction shall take place in Chambers County at the Hankamer Wastewater Treatment Plant.

Activity Description:

Chambers County shall install a modular .03 MGD design consisting of four aeration basins, four digestor basins, two clarifiers, one chlorine contact basin, one elevated headworks facility, and one outfall facility and complete all associated appurtenances. These activities will meet low to moderate income national objective.

Environmental Assessment: UNDERWAY

Environmental Reviews: None

Activity Attributes: None



Grantee Activity Number: INF_HMID_LMI_20-065-008-C011_lowaColony

Activity Title: Flood and Drainage Facilities

Activity Type:

Rehabilitation/reconstruction of a public improvement

Project Number:

0006

Projected Start Date:

11/04/2019

Project Draw Block by HUD:

Not Blocked

Activity Draw Block by HUD:

Not Blocked

Block Drawdown By Grantee:

Not Blocked

National Objective:

Low/Mod: Benefit to low- and moderate-income persons/families

Activity Status:

Under Way

Project Title:

Local Infrastructure Program

Projected End Date:

10/31/2022

Project Draw Block Date by HUD:

08/18/2024 by Denise Hall

Activity Draw Block Date by HUD:

08/18/2024 by Denise Hall

Total Budget:

Grant Number Total Budget Most Impacted and Distressed Budget

B-17-DM-48-0001 \$ 131,675.00 \$ 131,675.00

B-18-DP-48-0001 \$ 0.00 \$ 0.00

<u>Total:</u> **\$ 131,675.00 \$ 131,675.00**

Other Funds: \$ 0.00

Total: \$ 131,675.00

Benefit Report Type:

Area Benefit (Census)

Proposed Beneficiaries Total Low Mod Low/Mod%

of Persons 194 127 65.46

Proposed Accomplishments Total

of Linear feet of Public Improvement 220

LMI%: 40.93

Proposed budgets for organizations carrying out Activity:

Responsible Organization Organization Proposed Budget



City of Iowa Colony Local Government \$131,675.00

Location Description:

Construction shall take place at the City of Iowa Colony at Ames Boulevard Crossing of Hayes Creek

Activity Description:

The City of Iowa Colony shall replace storm sewer culverts, regrade roadside ditches, install outfall ditches with associated pavement repair, and complete associated appurtenances. These activities will meet low to moderate income national objective.

Environmental Assessment: UNDERWAY

Environmental Reviews: None

Activity Attributes: None



Grantee Activity Number: INF_HMID_LMI_20-065-009-

C022 Cleveland F&D

Activity Title: Flood and Drainage Facilities

Activity Type:

Rehabilitation/reconstruction of a public improvement

Project Number:

0006

Projected Start Date:

11/06/2019

Project Draw Block by HUD:

Not Blocked

Activity Draw Block by HUD:

Not Blocked

Block Drawdown By Grantee:

Not Blocked

National Objective:

Low/Mod: Benefit to low- and moderate-income persons/families

Activity Status:

Under Way

Project Title:

Local Infrastructure Program

Projected End Date:

01/31/2022

Project Draw Block Date by HUD:

08/18/2024 by Denise Hall

Activity Draw Block Date by HUD:

08/18/2024 by Denise Hall

Total Budget:

Grant Number Total Budget Most Impacted and Distressed Budget

B-17-DM-48-0001 \$ 139,086.00 \$ 139,086.00

B-18-DP-48-0001 \$ 0.00 \$ 0.00

<u>Total:</u> **\$ 139,086.00 \$ 139,086.00**

Other Funds: \$ 0.00

Total: \$ 139,086.00

Benefit Report Type:

Area Benefit (Census)

Proposed Beneficiaries Total Low Mod Low/Mod%

of Persons 7130 5070 71.11

Proposed Accomplishments Total

of Linear feet of Public Improvement 55

LMI%: 53.48

Proposed budgets for organizations carrying out Activity:



Cleveland Unknown \$139,086.00

Location Description:

Construction shall take place in the City of Cleveland at East Houston Street.

Activity Description:

The City of Cleveland shall replace undersized culverts, reset the elevation, and complete associated appurtenances. These activities will meet low to moderate income national objective.

Environmental Assessment: UNDERWAY

Environmental Reviews: None

Activity Attributes: None



Grantee Activity Number: INF_HMID_LMI_20-065-009-

C022 Cleveland SF

Activity Title: Sewer Facilities

Activity Type:

Construction/reconstruction of water/sewer lines or systems

Project Number:

0006

Projected Start Date:

11/06/2019

Project Draw Block by HUD:

Not Blocked

Activity Draw Block by HUD:

Not Blocked

Block Drawdown By Grantee:

Not Blocked

National Objective:

Low/Mod: Benefit to low- and moderate-income persons/families

Activity Status:

Under Way

Project Title:

Local Infrastructure Program

Projected End Date:

01/31/2022

Project Draw Block Date by HUD:

08/18/2024 by Denise Hall

Activity Draw Block Date by HUD:

08/18/2024 by Denise Hall

Total Budget:

Grant Number Total Budget Most Impacted and Distressed Budget

B-17-DM-48-0001 \$ 184,075.00 \$ 184,075.00

B-18-DP-48-0001 \$ 0.00 \$ 0.00

<u>Total:</u> **\$ 184,075.00 \$ 184,075.00**

Other Funds: \$ 0.00

Total: \$ 184,075.00

Benefit Report Type:

Area Benefit (Census)

Proposed Beneficiaries Total Low Mod Low/Mod%

of Persons 7130 5070 71.11

Proposed Accomplishments Total

of public facilities 1

LMI%: 53.48

Proposed budgets for organizations carrying out Activity:

Responsible Organization Organization Proposed Budget



Cleveland Unknown \$184,075.00

Location Description:

Construction shall take place in the City of Cleveland at Water Plant #3.

Activity Description:

The City of Cleveland shall install a new backup generator at a higher elevation and complete all associated appurtenances. These activities will meet low to moderate income national objective.

Environmental Assessment: UNDERWAY

Environmental Reviews: None

Activity Attributes: None



Grantee Activity Number: INF_HMID_LMI_20-065-010-C027_Conroe

Activity Title: Sewer Facilities

Activity Type:

Construction/reconstruction of water/sewer lines or systems

Project Number:

0006

Projected Start Date:

12/09/2019

Project Draw Block by HUD:

Not Blocked

Activity Draw Block by HUD:

Not Blocked

Block Drawdown By Grantee:

Not Blocked

National Objective:

Low/Mod: Benefit to low- and moderate-income persons/families

Activity Status:

Under Way

Project Title:

Local Infrastructure Program

Projected End Date:

10/31/2021

Project Draw Block Date by HUD:

08/18/2024 by Denise Hall

Activity Draw Block Date by HUD:

08/18/2024 by Denise Hall

Total Budget:

Grant Number Total Budget Most Impacted and Distressed Budget

B-17-DM-48-0001 \$ 391,453.00 \$ 391,453.00

B-18-DP-48-0001 \$ 0.00 \$ 0.00

<u>Total:</u> **\$ 391,453.00 \$ 391,453.00**

Other Funds: \$ 0.00

Total: \$ 391,453.00

Benefit Report Type:

Area Benefit (Census)

Proposed Beneficiaries Total Low Mod Low/Mod%

of Persons 1925 1400 72.73

Proposed Accomplishments Total

of Linear feet of Public Improvement 4750
of public facilities 21

LMI%: 74.35



None

Responsible Organization Type Proposed Budget

Conroe Unknown \$ 391,453.00

Location Description:

Construction shall take place in the City of Conroe at Cable Street, McCall Avenue, Lewis Street, Alley between Lewis St. and Austin St., Dallas St., Waco and Manhole Rehabilitation.

Activity Description:

Environmental Reviews:

The City of Conroe shall reconstruct the sanitary sewer lines, rehabilitate manholes, provide 22 service reconnections, and complete all associated appurtenances. These activities will meet low to moderate income national objective.

Environmental Assessment: UNDERWAY

Activity Attributes: None



Grantee Activity Number: INF_HMID_LMI_20-065-013-

C049_JasperCounty

Activity Title: Street Improvements

Activity Type:

Construction/reconstruction of streets

Project Number:

0006

Projected Start Date:

11/05/2019

Project Draw Block by HUD:

Not Blocked

Activity Draw Block by HUD:

Not Blocked

Block Drawdown By Grantee:

Not Blocked

National Objective:

Low/Mod: Benefit to low- and moderate-income persons/families

Activity Status:

Under Way

Project Title:

Local Infrastructure Program

Projected End Date:

02/28/2022

Project Draw Block Date by HUD:

08/18/2024 by Denise Hall

Activity Draw Block Date by HUD:

08/18/2024 by Denise Hall

Total Budget:

Grant Number Total Budget Most Impacted and Distressed Budget

B-17-DM-48-0001 \$ 908,647.64 \$ 908,647.64

B-18-DP-48-0001 \$ 0.00 \$ 0.00

<u>Total:</u> \$ 908,647.64 \$ 908,647.64

Other Funds: \$ 0.00

Total: \$ 908,647.64

Benefit Report Type:

Area Benefit (Census)

Proposed Beneficiaries Total Low Mod Low/Mod%

of Persons 274 156 56.93

Proposed Accomplishments

of Linear feet of Public Improvement

2100

LMI%: 29.49

Proposed budgets for organizations carrying out Activity:

Responsible Organization Organization Proposed Budget



Jasper County Local Government \$ 908,647.64

Location Description:

Construction shall take place in Jasper County at CR 425 Bridge, CR 443 Bridge and CR 715 Road.

Activity Description:

Jasper County shall repair and reconstruct the driving surface, sub-grade, and road base by milling, applying asphalt, and striping; replace a culvert for one street; replace three bridges to include repairs to roadside ditches; and complete all associated appurtenances. These activities will meet low to moderate income national objective.

Environmental Assessment: UNDERWAY

Environmental Reviews: None

Activity Attributes: None



Grantee Activity Number: INF_HMID_LMI_20-065-014-C053_Shepherd

Activity Title: Sewer Facilities

Activity Type:

Construction/reconstruction of water/sewer lines or systems

Project Number:

0006

Projected Start Date:

11/18/2019

Project Draw Block by HUD:

Not Blocked

Activity Draw Block by HUD:

Not Blocked

Block Drawdown By Grantee:

Not Blocked

National Objective:

Low/Mod: Benefit to low- and moderate-income persons/families

Activity Status:

Under Way

Project Title:

Local Infrastructure Program

Projected End Date:

11/18/2021

Project Draw Block Date by HUD:

08/18/2024 by Denise Hall

Activity Draw Block Date by HUD:

08/18/2024 by Denise Hall

Total Budget:

Grant Number Total Budget Most Impacted and Distressed Budget

B-17-DM-48-0001 \$ 109,768.00 \$ 109,768.00

B-18-DP-48-0001 \$ 0.00 \$ 0.00

<u>Total:</u> **\$ 109,768.00 \$ 109,768.00**

Other Funds: \$ 0.00

Total: \$ 109,768.00

Benefit Report Type:

Area Benefit (Census)

Proposed Beneficiaries Total Low Mod Low/Mod%

of Persons 2805 1835 65.42

Proposed Accomplishments Total

of public facilities 1

LMI%: 52.46

Proposed budgets for organizations carrying out Activity:

Responsible Organization Organization Proposed Budget



Shepherd Unknown \$109,768.00

Location Description:

Construction shall take place in the City of Shepherd at City Wastewater Treatment Plant.

Activity Description:

The City of Shepherd shall remove sediment from the main treatment plant unit at the wastewater treatment plant and complete associated appurtenances. These activities will meet low to moderate income national objective.

Environmental Assessment: UNDERWAY

Environmental Reviews: None

Activity Attributes: None



Grantee Activity Number: INF_HMID_LMI_20-065-017-C058_Anahuac

Activity Title: Sewer Facilities

Activity Type:

Construction/reconstruction of water/sewer lines or systems

Project Number:

0006

Projected Start Date:

11/14/2019

Project Draw Block by HUD:

Not Blocked

Activity Draw Block by HUD:

Not Blocked

Block Drawdown By Grantee:

Not Blocked

National Objective:

Low/Mod: Benefit to low- and moderate-income persons/families

Activity Status:

Under Way

Project Title:

Local Infrastructure Program

Projected End Date:

11/30/2021

Project Draw Block Date by HUD:

08/18/2024 by Denise Hall

Activity Draw Block Date by HUD:

08/18/2024 by Denise Hall

Total Budget:

Grant Number Total Budget Most Impacted and Distressed Budget

B-17-DM-48-0001 \$ 193,271.00 \$ 193,271.00

B-18-DP-48-0001 \$ 0.00 \$ 0.00

<u>Total:</u> **\$ 193,271.00 \$ 193,271.00**

Other Funds: \$ 0.00

Total: \$ 193,271.00

Benefit Report Type:

Area Benefit (Census)

Proposed Beneficiaries Total Low Mod Low/Mod%

of Persons 594 400 67.34

Proposed Accomplishments Total

of Linear feet of Public Improvement 1647

of public facilities 6

LMI%: 65.14



Proposed budgets for organizations carrying out Activity:

Responsible OrganizationOrganization TypeProposed BudgetAnahuacUnknown\$ 193,271.00

Location Description:

Construction shall take place in the City of Anahuac at North Texas Avenue and Manhole Replacements.

Activity Description:

The City of Anahuac shall rehabilitate sanitary sewer line with joint-less high-density polyethylene lines, replace or construct manholes, and complete all associated appurtenances. These activities will meet low to moderate income national objective.

Environmental Assessment: UNDERWAY

Environmental Reviews: None

Activity Attributes: None



Grantee Activity Number: INF_HMID_LMI_20-065-018-C064_PolkCounty

Activity Title: Street Improvements

Activity Type:

Construction/reconstruction of streets

Project Number:

0006

Projected Start Date:

11/07/2019

Project Draw Block by HUD:

Not Blocked

Activity Draw Block by HUD:

Not Blocked

Block Drawdown By Grantee:

Not Blocked

National Objective:

Low/Mod: Benefit to low- and moderate-income persons/families

Activity Status:

Under Way

Project Title:

Local Infrastructure Program

Projected End Date:

11/30/2022

Project Draw Block Date by HUD:

08/18/2024 by Denise Hall

Activity Draw Block Date by HUD:

08/18/2024 by Denise Hall

Total Budget:

Grant Number Total Budget Most Impacted and Distressed Budget

B-17-DM-48-0001 \$ 995,241.00 \$ 995,241.00

B-18-DP-48-0001 \$ 0.00 \$ 0.00

<u>Total:</u> \$ 995,241.00 \$ 995,241.00

Other Funds: \$ 0.00

Total: \$ 995,241.00

Benefit Report Type:

of Linear feet of Public Improvement

Area Benefit (Census)

Proposed Beneficiaries Total Low Mod Low/Mod%

1500

of Persons 68 53 77.94

Proposed Accomplishments Total

Proposed budgets for organizations carrying out Activity:

Responsible Organization Organization Proposed Budget



LMI%:

39.27

Polk County Unknown \$995,241.00

Location Description:

Construction shall take place in Polk County at River Road and Taylor Lake Road.

Activity Description:

Polk County shall repair and reconstruct the driving surface, sub-grade, and road base by milling, applying asphalt, and striping of several streets with incidental repairs to roadside ditches located city-wide and complete all associated appurtenances. These activities will meet low to moderate income national objective.

Environmental Assessment: UNDERWAY

Environmental Reviews: None

Activity Attributes: None



Grantee Activity Number: INF_HMID_LMI_20-065-022-C079_EastBernard

Activity Title: Street Improvements

Activity Type:

Construction/reconstruction of streets

Project Number:

0006

Projected Start Date:

11/14/2019

Project Draw Block by HUD:

Not Blocked

Activity Draw Block by HUD:

Not Blocked

Block Drawdown By Grantee:

Not Blocked

National Objective:

Low/Mod: Benefit to low- and moderate-income persons/families

Activity Status:

Under Way

Project Title:

Local Infrastructure Program

Projected End Date:

01/31/2022

Project Draw Block Date by HUD:

08/18/2024 by Denise Hall

Activity Draw Block Date by HUD:

08/18/2024 by Denise Hall

Total Budget:

Grant Number Total Budget Most Impacted and Distressed Budget

B-17-DM-48-0001 \$ 157,563.00 \$ 157,563.00

B-18-DP-48-0001 \$ 0.00 \$ 0.00

<u>Total:</u> **\$ 157,563.00 \$ 157,563.00**

Other Funds: \$ 0.00

Total: \$ 157,563.00

Benefit Report Type:

Area Benefit (Census)

Proposed Beneficiaries Total Low Mod Low/Mod%

of Persons 19 13 68.42

Proposed Accomplishments Total

Activity funds eligible for DREF (Ike Only)
of Linear miles of Public Improvement

of Linear feet of Public Improvement 1000

LMI%: 30.93



Proposed budgets for organizations carrying out Activity:

Responsible Organization

Organization Type

Proposed Budget

East Bernard City Hall

Local Government

\$ 157,563.00

Location Description:

Construction shall take place in the City of East Bernard at Vacek Street and North Urbanec St.

Activity Description:

The City of East Bernard shall repair and reconstruct the driving surface, sub-grade, and road base by scarifying and cement treating the existing street base, installing a lime sub-grade and an asphalt surface, and cleaning and performing incidental repairs to roadside ditches. These activities will meet low to moderate income national objective.

Environmental Assessment: UNDERWAY

Environmental Reviews: None

Activity Attributes: None



Grantee Activity Number: INF_HMID_LMI_20-065-024-C083_Angleton

Activity Title: Sewer Facilities

Activity Type:

Construction/reconstruction of water/sewer lines or systems

Project Number:

0006

Projected Start Date:

11/20/2019

Project Draw Block by HUD:

Not Blocked

Activity Draw Block by HUD:

Not Blocked

Block Drawdown By Grantee:

Not Blocked

National Objective:

Low/Mod: Benefit to low- and moderate-income persons/families

Activity Status:

Under Way

Project Title:

Local Infrastructure Program

Projected End Date:

01/31/2022

Project Draw Block Date by HUD:

08/18/2024 by Denise Hall

Activity Draw Block Date by HUD:

08/18/2024 by Denise Hall

Total Budget:

Grant Number Total Budget Most Impacted and Distressed Budget

B-17-DM-48-0001 \$ 154,439.00 \$ 154,439.00

B-18-DP-48-0001 \$ 0.00 \$ 0.00

<u>Total:</u> **\$ 154,439.00 \$ 154,439.00**

Other Funds: \$ 0.00

Total: \$ 154,439.00

Benefit Report Type:

Area Benefit (Census)

Proposed Beneficiaries Total Low Mod Low/Mod%

of Persons 208 141 67.79

Proposed Accomplishments Total

of Linear feet of Public Improvement 2800

of public facilities 2

LMI%: 19.44



Proposed budgets for organizations carrying out Activity:

Responsible Organization Organization Type Proposed Budget

Angleton Local Government \$ 154,439.00

Location Description:

Construction shall take place in the City of Angleton at North Columbia Street, North Parrish Street, West Magnolia Street and Manholes.

Activity Description:

The City of Angleton shall remove and install new sewer lines, manholes, and sewer service reconnects and complete associated appurtenances. These activities will meet low to moderate income national objective.

Environmental Assessment: UNDERWAY

Environmental Reviews: None

Activity Attributes: None



Grantee Activity Number: INF_HMID_LMI_20-065-025-C086_Mathis

Activity Title: Sewer Facilities

Activity Type:

Construction/reconstruction of water/sewer lines or systems

Project Number:

0006

Projected Start Date:

11/19/2019

Project Draw Block by HUD:

Not Blocked

Activity Draw Block by HUD:

Not Blocked

Block Drawdown By Grantee:

Not Blocked

National Objective:

Low/Mod: Benefit to low- and moderate-income persons/families

Activity Status:

Under Way

Project Title:

Local Infrastructure Program

Projected End Date:

11/30/2021

Project Draw Block Date by HUD:

08/18/2024 by Denise Hall

Activity Draw Block Date by HUD:

08/18/2024 by Denise Hall

Total Budget:

Grant Number Total Budget Most Impacted and Distressed Budget

B-17-DM-48-0001 \$ 100,895.00 \$ 100,895.00

B-18-DP-48-0001 \$ 0.00 \$ 0.00

<u>Total:</u> **\$ 100,895.00 \$ 100,895.00**

Other Funds: \$ 0.00

Total: \$ 100,895.00

Benefit Report Type:

Area Benefit (Census)

Proposed Beneficiaries Total Low Mod Low/Mod%

of Persons 854 651 76.23

Proposed Accomplishments Total

of public facilities 2

LMI%: 63.31

Proposed budgets for organizations carrying out Activity:

Responsible Organization Organization Proposed Budget



Mathis, City of Local Government \$100,895.00

Location Description:

Installation shall take place in the City of Mathis at Campbell Lift Station and Lee Lift Station.

Activity Description:

The City of Mathis shall install 2 emergency generators and complete associated appurtenances. These activities will meet low to moderate income national objective.

Environmental Assessment: UNDERWAY

Environmental Reviews: None

Activity Attributes: None



Grantee Activity Number: INF_HMID_LMI_20-065-026-

C093 SantaFe F&D

Activity Title: Flood and Drainage Facilities

Activity Type:

Rehabilitation/reconstruction of a public improvement

Project Number:

0006

Projected Start Date:

11/11/2019

Project Draw Block by HUD:

Not Blocked

Activity Draw Block by HUD:

Not Blocked

Block Drawdown By Grantee:

Not Blocked

National Objective:

Low/Mod: Benefit to low- and moderate-income persons/families

Activity Status:

Under Way

Project Title:

Local Infrastructure Program

Projected End Date:

05/30/2022

Project Draw Block Date by HUD:

08/18/2024 by Denise Hall

Activity Draw Block Date by HUD:

08/18/2024 by Denise Hall

Total Budget:

Grant Number Total Budget Most Impacted and Distressed Budget

B-17-DM-48-0001 \$ 139,637.00 \$ 139,637.00

B-18-DP-48-0001 \$ 0.00 \$ 0.00

<u>Total:</u> **\$ 139,637.00 \$ 139,637.00**

Other Funds: \$ 0.00

Total: \$ 139,637.00

Benefit Report Type:

Area Benefit (Census)

Proposed Beneficiaries Total Low Mod Low/Mod%

of Persons 329 176 53.50

Proposed Accomplishments

of Linear feet of Public Improvement

5365

LMI%: 57.14

Proposed budgets for organizations carrying out Activity:

Responsible Organization Organization Proposed Budget



Santa Fe Unknown \$139,637.00

Location Description:

Construction shall take place in the City of Santa Fe at 21st Street Site 1, 25th Street Site 2 and Outfall Ditch Upgrade Site 3.

Activity Description:

The City of Santa Fe shall replace storm sewer culverts, regrade roadside ditches, install outfall ditches with associated pavement repair, and complete associated appurtenances. These activities will meet low to moderate income national objective.

Environmental Assessment: UNDERWAY

Environmental Reviews: None

Activity Attributes: None



Grantee Activity Number: INF_HMID_LMI_20-065-026-C093_SantaFe_SI

Activity Title: Street Improvements

Activity Type:

Construction/reconstruction of streets

Project Number:

0006

Projected Start Date:

11/11/2019

Project Draw Block by HUD:

Not Blocked

Activity Draw Block by HUD:

Not Blocked

Block Drawdown By Grantee:

Not Blocked

National Objective:

Low/Mod: Benefit to low- and moderate-income persons/families

Activity Status:

Under Way

Project Title:

Local Infrastructure Program

Projected End Date:

05/30/2022

Project Draw Block Date by HUD:

08/18/2024 by Denise Hall

Activity Draw Block Date by HUD:

08/18/2024 by Denise Hall

Total Budget:

Grant Number Total Budget Most Impacted and Distressed Budget

B-17-DM-48-0001 \$ 1,249,864.00 \$ 1,249,864.00

B-18-DP-48-0001 \$ 0.00 \$ 0.00

Total: \$ 1,249,864.00 \$ 1,249,864.00

Other Funds: \$ 0.00

Total: \$ 1,249,864.00

Benefit Report Type:

Area Benefit (Census)

Proposed Beneficiaries Total Low Mod Low/Mod%

of Persons 329 176 53.50

Proposed Accomplishments Total

of Linear feet of Public Improvement 12281

LMI%: 57.14

Proposed budgets for organizations carrying out Activity:

Responsible Organization Organization Proposed Budget



Santa Fe Unknown \$1,249,864.00

Location Description:

Construction shall take place in the City of Santa Fe at 21st Street Site 1, 22nd Street Site 2, 23rd Street Site 3, 24th Street Site 4, 25th Street Site 5, Avenue I Site 6, Avenue G-1/2 Site 6 and Avenue F Site 8.

Activity Description:

The City of Santa Fe shall repair and reconstruct the driving surface, sub-grade, and road base by milling, applying asphalt, and striping of several streets with incidental repairs to roadside ditches located on the east side of the city and complete all associated appurtenances. These activities will meet low to moderate income national objective.

Environmental Assessment: UNDERWAY

Environmental Reviews: None

Activity Attributes: None



Grantee Activity Number: INF_HMID_LMI_20-065-027-C092_Nome

Activity Title: Street Improvements

Activity Type:

Construction/reconstruction of streets

Project Number:

0006

Projected Start Date:

11/14/2019

Project Draw Block by HUD:

Not Blocked

Activity Draw Block by HUD:

Not Blocked

Block Drawdown By Grantee:

Not Blocked

National Objective:

Low/Mod: Benefit to low- and moderate-income persons/families

Activity Status:

Under Way

Project Title:

Local Infrastructure Program

Projected End Date:

11/30/2021

Project Draw Block Date by HUD:

08/18/2024 by Denise Hall

Activity Draw Block Date by HUD:

08/18/2024 by Denise Hall

Total Budget:

Grant Number Total Budget Most Impacted and Distressed Budget

B-17-DM-48-0001 \$ 428,562.84 \$ 428,562.84

B-18-DP-48-0001 \$ 0.00 \$ 0.00

<u>Total:</u> **\$ 428,562.84 \$ 428,562.84**

Other Funds: \$ 0.00

Total: \$ 428,562.84

Benefit Report Type:

Area Benefit (Census)

Proposed Beneficiaries Total Low Mod Low/Mod%

of Persons 63 45 71.43

Proposed Accomplishments Total

of Linear feet of Public Improvement 6620

LMI%: 31.76

Proposed budgets for organizations carrying out Activity:

Responsible Organization Organization Proposed Budget



Nome Local Government \$428,562.84

Location Description:

Construction shall take place in the City of Nome at 3rd Street, Alabama Street, 4th Street and Carolina Street.

Activity Description:

The City of Nome shall repair and reconstruct the driving surface, sub-grade, and road base by milling, applying 2¿ Hot Mix Asphalt Concrete, striping of several streets with incidental repairs, and completing associated appurtenances. These activities will meet low to moderate income national objective.

Environmental Assessment: UNDERWAY

Environmental Reviews: None

Activity Attributes: None



Grantee Activity Number: INF_HMID_LMI_20-065-028-

C091 FayetteCounty

Activity Title: Water Facilities

Activity Type:

Construction/reconstruction of water/sewer lines or systems

Project Number:

0006

Projected Start Date:

12/11/2019

Project Draw Block by HUD:

Not Blocked

Activity Draw Block by HUD:

Not Blocked

Block Drawdown By Grantee:

Not Blocked

National Objective:

Low/Mod: Benefit to low- and moderate-income persons/families

Activity Status:

Under Way

Project Title:

Local Infrastructure Program

Projected End Date:

03/31/2022

Project Draw Block Date by HUD:

08/18/2024 by Denise Hall

Activity Draw Block Date by HUD:

08/18/2024 by Denise Hall

Total Budget:

Grant Number Total Budget Most Impacted and Distressed Budget

B-17-DM-48-0001 \$ 929,596.13 \$ 929,596.13

B-18-DP-48-0001 \$ 0.00 \$ 0.00

<u>Total:</u> **\$ 929,596.13 \$ 929,596.13**

Other Funds: \$ 0.00

Total: \$ 929,596.13

Benefit Report Type:

Area Benefit (Census)

Proposed Beneficiaries Total Low Mod Low/Mod%

of Persons 885 640 72.32

Proposed Accomplishments Total

Activity funds eligible for DREF (Ike Only)

of Linear miles of Public Improvement

of Linear feet of Public Improvement 4575

of public facilities 9

LMI%: 66.06



Proposed budgets for organizations carrying out Activity:

Responsible Organization

Organization Type

Proposed Budget

Fayette, County of

Local Government

\$ 929,596.13

Location Description:

Construction will take place in Fayette County at W. Northline Street and Fire Hydrant, N. Main Street and Fire Hydrant and W. Colorado and Fire Hydrant.

Activity Description:

Fayette County shall install water distribution lines, bore and case, gate valves, hydrants, utility relocation and reconnections and complete associated appurtenances. These activities will meet low to moderate income national objective.

Environmental Assessment: UNDERWAY

Environmental Reviews: None

Activity Attributes: None



Grantee Activity Number: INF_HMID_LMI_20-065-029-C096_Dickinson

Activity Title: Flood and Drainage Facilities

Activity Type:

Rehabilitation/reconstruction of a public improvement

Project Number:

0006

Projected Start Date:

11/19/2019

Project Draw Block by HUD:

Not Blocked

Activity Draw Block by HUD:

Not Blocked

Block Drawdown By Grantee:

Not Blocked

National Objective:

Low/Mod: Benefit to low- and moderate-income persons/families

Activity Status:

Under Way

Project Title:

Local Infrastructure Program

Projected End Date:

11/30/2022

Project Draw Block Date by HUD:

08/18/2024 by Denise Hall

Activity Draw Block Date by HUD:

08/18/2024 by Denise Hall

Total Budget:

Grant Number Total Budget Most Impacted and Distressed Budget

B-17-DM-48-0001 \$ 7,605,284.00 \$ 7,605,284.00

B-18-DP-48-0001 \$ 0.00 \$ 0.00

Total: \$7,605,284.00 \$7,605,284.00

Other Funds: \$ 0.00

Total: \$ 7,605,284.00

Benefit Report Type:

Area Benefit (Census)

Proposed Beneficiaries Total Low Mod Low/Mod%

of Persons 11550 6050 52.38

Proposed Accomplishments

of Targeted Section 3 Labor Hours

of Section 3 Labor Hours

of Total Labor Hours

of Elevated Structures

Activity funds eligible for DREF (Ike Only)

of cable feet of public utility

Total



of Linear miles of Public Improvement

of Linear feet of Public Improvement 20900

LMI%: 53.64

Proposed budgets for organizations carrying out Activity:

Responsible Organization Organization Type Proposed Budget

 Dickinson
 Unknown
 \$ 7,605,284.00

Location Description:

Construction shall take place in the City of Dickinson at the Tributary to Gum Bayou Widening and Nicholstone Drainage Improvements

Activity Description:

The City of Dickinson shall increase conveyance and storage capacity, excavate a new channel crosssection, replace storm sewer culverts, and complete associated appurtenances for Tributary to Gum Bayou. Subrecipient shall provide improved surface transportation and roadside drainage by clearing roadside ditches, installing culverts with associated pavement repair, and completing associated appurtenances. These activities will meet low to moderate income national objective.

Environmental Assessment: UNDERWAY

Environmental Reviews: None

Activity Attributes: None



Grantee Activity Number: INF_HMID_LMI_20-065-031-C101_Jasper

Activity Title: Flood and Drainage Facilities

Activity Type:

Rehabilitation/reconstruction of a public improvement

Project Number:

0006

Projected Start Date:

11/26/2019

Project Draw Block by HUD:

Not Blocked

Activity Draw Block by HUD:

Not Blocked

Block Drawdown By Grantee:

Not Blocked

National Objective:

Low/Mod: Benefit to low- and moderate-income persons/families

Activity Status:

Under Way

Project Title:

Local Infrastructure Program

Projected End Date:

11/30/2021

Project Draw Block Date by HUD:

08/18/2024 by Denise Hall

Activity Draw Block Date by HUD:

08/18/2024 by Denise Hall

Total Budget:

Grant Number Total Budget Most Impacted and Distressed Budget

B-17-DM-48-0001 \$ 174,304.00 \$ 174,304.00

B-18-DP-48-0001 \$ 0.00 \$ 0.00

<u>Total:</u> **\$ 174,304.00 \$ 174,304.00**

Other Funds: \$ 0.00

Total: \$ 174,304.00

Benefit Report Type:

Area Benefit (Census)

Proposed Beneficiaries Total Low Mod Low/Mod%

of Persons 7440 4305 57.86

Proposed Accomplishments

of Linear feet of Public Improvement

1200

LMI%: 46.35

Proposed budgets for organizations carrying out Activity:

Responsible Organization Organization Type Proposed Budget



Jasper Unknown \$ 174,304.00

Location Description:

Construction shall take place in the City of Jasper at Sandy Creek.

Activity Description:

The City of Jasper shall replace storm sewer culverts, regrade roadside ditches, install outfall ditches with associated pavement repair, and complete associated appurtenances. These activities will meet low to moderate income national objective.

Environmental Assessment: UNDERWAY

Environmental Reviews: None

Activity Attributes: None



Grantee Activity Number: INF HMID LMI 20-065-034-

C113 Pinehurst SF

Activity Title: Sewer Facilities

Activity Type:

Construction/reconstruction of water/sewer lines or systems

Project Number:

0006

Projected Start Date:

01/27/2020

Project Draw Block by HUD:

Not Blocked

Activity Draw Block by HUD:

Not Blocked

Block Drawdown By Grantee:

Not Blocked

National Objective:

Low/Mod: Benefit to low- and moderate-income persons/families

Activity Status:

Under Way

Project Title:

Local Infrastructure Program

Projected End Date:

04/30/2022

Project Draw Block Date by HUD:

08/18/2024 by Denise Hall

Activity Draw Block Date by HUD:

08/18/2024 by Denise Hall

Total Budget:

Grant Number Total Budget Most Impacted and Distressed Budget

B-17-DM-48-0001 \$ 3,782,697.45 \$ 3,782,697.45

B-18-DP-48-0001 \$ 0.00 \$ 0.00

<u>Total:</u> \$ 3,782,697.45 \$ 3,782,697.45

Other Funds: \$ 0.00

Total: \$ 3,782,697.45

Benefit Report Type:

Area Benefit (Survey)

Proposed Beneficiaries Total Low Mod Low/Mod%

Total

71

of Persons 2453 1927 78.56

Proposed Accomplishments

of Linear feet of Public Improvement 20294

of public facilities



Proposed budgets for organizations carrying out Activity:

Responsible Organization

Organization Type

Proposed Budget

Pinehurst Unknown \$ 3,782,697.45

Location Description:

Construction shall take place in the City of Pinehurst at City Wastewater Treatment Plant, Site #1 West Park Avenue, Site #2 Pin Oak Drive, Site #3 Pin Oak Circle, Site #4 30th Street, Site #5 Lancelot Street, Site #6 Camelot Street, Site #7 Old Castle Lane, Site #8 King Arthur Court, Site #9 East Martin Street, Site #10 South of Bayou Bend Drive, Site #11 Bayou Bend Drive, Site #12 South of Somerset Street, Site #13 Somerset Street, Site #14 Enchanted Oaks Street, Site #15 Dal Sasso Drive, Site #16 MacArthur Drive, Site #17 East Harding Circle, Site #18 Elma Ave., Site #19 Between Elma Ave. and East Harding Circle, Site #20 33rd Street, Site #21 Redbird Street, Site #22 Camelot Street, Site #23 Camelot Street, Site #24 King Arthur Court, Site #25 East Martin Street and Project Wide Manhole Rehabilitation - 3461 Nightingale Street.

Activity Description:

The City of Pinehurst shall replace blowers and valves and relocate the electrical controls at the wastewater treatment plant, remove and replace existing manholes, install new manholes, replace sewer collection lines, and complete associated appurtenances. These activities will meet low to moderate income national objective.

Environmental Assessment: UNDERWAY

Environmental Reviews: None

Activity Attributes: None

Activity Supporting Documents:

Document Pinehurst Survey Summary.pdf



Grantee Activity Number: INF_HMID_LMI_20-065-034-C113_Pinehurst_SI

Activity Title: Street Improvements

Activity Type:

Construction/reconstruction of streets

Project Number:

0006

Projected Start Date:

01/27/2020

Project Draw Block by HUD:

Not Blocked

Activity Draw Block by HUD:

Not Blocked

Block Drawdown By Grantee:

Not Blocked

National Objective:

Low/Mod: Benefit to low- and moderate-income persons/families

Activity Status:

Under Way

Project Title:

Local Infrastructure Program

Projected End Date:

04/30/2022

Project Draw Block Date by HUD:

08/18/2024 by Denise Hall

Activity Draw Block Date by HUD:

08/18/2024 by Denise Hall

Total Budget:

Grant Number Total Budget Most Impacted and Distressed Budget

B-17-DM-48-0001 \$ 3,109,703.91 \$ 3,109,703.91

B-18-DP-48-0001 \$ 0.00 \$ 0.00

Total: \$ 3,109,703.91 \$ 3,109,703.91

Other Funds: \$ 0.00

Total: \$ 3,109,703.91

Benefit Report Type:

Area Benefit (Census)

Proposed Beneficiaries Total Low Mod Low/Mod%

of Persons 2453 1927 78.56

Proposed Accomplishments

of Linear feet of Public Improvement

42091

LMI%: 38.72

Proposed budgets for organizations carrying out Activity:

Responsible Organization Organization Type Proposed Budget



Pinehurst Unknown \$3,109,703.91

Location Description:

Construction shall take place in the City of Pinehurst at Site #1 Redbird Street, Site #2 Whippoorwill Street, Site #3 41st Street, Site #4 Peacock Street, Site #5 34th Street, Site #6 Pheasant Street, Site #7 34th Street, Site #8 33rd Street, Site #9 Somerset Street, Site #10 Shadow Wood Lane, Site #11 34th Street, Site #12 Enchanted Oaks Street, Site #13 Unnamed Street, Site #14 Concord Street, Site #15 Lexington Street, Site #16 Cardinal Street, Site #17 40th Street, Site #18 Sparrow Street, Site #19 Starling Street, Site #20 Swallow Street, Site #21 Redbird Street, Site #22 35th Street, Site #23 Warbler Street, Site #24 Raven Street, Site #25 Harding Circle, Site #26 33rd Street, Site #27 Elma Avenue, Site #28 Worley Lane, Site #29 Pheasant Street, Site #30 30th Street, Site #31 30th Street, Site #32 29th Street, Site #33 Bayou Bend Drive, Site #34 W. Park Avenue and Site #35 Lark Street.

Activity Description:

The City of Pinehurst shall repair and reconstruct the driving surface, sub-grade, and road; strip several streets with incidental repairs to roadside ditches located city-wide; and complete associated appurtenances. These activities will meet low to moderate income national objective.

•			
Environmental Assessment	: UNDERWAY		
Environmental Reviews:	None		
Activity Attributes:	None		
Activity Supporting Documents:		None	



Grantee Activity Number: INF_HMID_LMI_20-065-037-C118_Brookside

Activity Title: Street Improvements

Activity Type:

Construction/reconstruction of streets

Project Number:

0006

Projected Start Date:

11/25/2019

Project Draw Block by HUD:

Not Blocked

Activity Draw Block by HUD:

Not Blocked

Block Drawdown By Grantee:

Not Blocked

National Objective:

Low/Mod: Benefit to low- and moderate-income persons/families

Activity Status:

Under Way

Project Title:

Local Infrastructure Program

Projected End Date:

05/31/2022

Project Draw Block Date by HUD:

08/18/2024 by Denise Hall

Activity Draw Block Date by HUD:

08/18/2024 by Denise Hall

Total Budget:

Grant Number Total Budget Most Impacted and Distressed Budget

B-17-DM-48-0001 \$ 999,834.00 \$ 999,834.00

B-18-DP-48-0001 \$ 0.00 \$ 0.00

<u>Total:</u> \$ 999,834.00 \$ 999,834.00

Other Funds: \$ 0.00

Total: \$ 999,834.00

Benefit Report Type:

Area Benefit (Census)

Proposed Beneficiaries Total Low Mod Low/Mod%

of Persons 265 163 61.51

Proposed Accomplishments Total

of Targeted Section 3 Labor Hours

of Section 3 Labor Hours

of Total Labor Hours

Activity funds eligible for DREF (Ike Only)

of Linear miles of Public Improvement

of Linear feet of Public Improvement 8960



LMI%:	54	4.	0	7
-------	----	----	---	---

Proposed budgets for organizations carrying out Activity:

CITY OF BROOKSIDE Local Government \$ 999,834.00

Location Description:

Construction shall take place in the City of Brookside at Woody Drive, Isla Street, Lila Street, and Ella Street.

Activity Description:

The City of Brookside shall repair and reconstruct the driving surface, sub-grade, and road base by milling, applying asphalt, and striping of several streets with incidental repairs to roadside ditches located city-wide and complete all associated appurtenances. These activities will meet low to moderate income national objective.

Environmental Assessment: UNDERWAY

Environmental Reviews: None

Activity Attributes: None



Grantee Activity Number: INF_HMID_LMI_20-065-039-C120_Groves_SI

Activity Title: Street Improvements

Activity Type:

Construction/reconstruction of streets

Project Number:

0006

Projected Start Date:

12/27/2019

Project Draw Block by HUD:

Not Blocked

Activity Draw Block by HUD:

Not Blocked

Block Drawdown By Grantee:

Not Blocked

National Objective:

Low/Mod: Benefit to low- and moderate-income persons/families

Activity Status:

Under Way

Project Title:

Local Infrastructure Program

Projected End Date:

01/31/2023

Project Draw Block Date by HUD:

08/18/2024 by Denise Hall

Activity Draw Block Date by HUD:

08/18/2024 by Denise Hall

Total Budget:

Grant Number Total Budget Most Impacted and Distressed Budget

B-17-DM-48-0001 \$850,166.09 \$850,166.09

B-18-DP-48-0001 \$ 0.00 \$ 0.00

<u>Total:</u> **\$850,166.09 \$850,166.09**

Other Funds: \$ 0.00

Total: \$850,166.09

Benefit Report Type:

Area Benefit (Census)

Proposed Beneficiaries Total Low Mod Low/Mod%

of Persons 345 192 55.65

Proposed Accomplishments Total

of Linear feet of Public Improvement 6613

LMI%: 57.24

Proposed budgets for organizations carrying out Activity:

Responsible Organization Organization Proposed Budget



Groves Unknown \$850,166.09

Location Description:

Construction shall take place in the City of Groves at Pearl Street, Dave Street, East Drive, Curt Drive and Orange Acres.

Activity Description:

The City of Groves shall rework existing base, add additional flexible base, install two-course surface treatment, adjust water valve boxes and manhole tops, and complete all associated appurtenances. These activities will meet low to moderate income national objective.

Environmental Assessment: UNDERWAY

Environmental Reviews: None

Activity Attributes: None



Grantee Activity Number: INF_HMID_LMI_20-065-040-C121_Woodloch

Activity Title: Sewer Facilities

Activity Type:

Construction/reconstruction of water/sewer lines or systems

Project Number:

0006

Projected Start Date:

11/27/2019

Project Draw Block by HUD:

Not Blocked

Activity Draw Block by HUD:

Not Blocked

Block Drawdown By Grantee:

Not Blocked

National Objective:

Low/Mod: Benefit to low- and moderate-income persons/families

Activity Status:

Under Way

Project Title:

Local Infrastructure Program

Projected End Date:

11/30/2022

Project Draw Block Date by HUD:

08/18/2024 by Denise Hall

Activity Draw Block Date by HUD:

08/18/2024 by Denise Hall

Total Budget:

Grant Number Total Budget Most Impacted and Distressed Budget

B-17-DM-48-0001 \$ 249,958.00 \$ 249,958.00

B-18-DP-48-0001 \$ 0.00 \$ 0.00

<u>Total:</u> **\$249,958.00 \$249,958.00**

Other Funds: \$ 0.00

Total: \$ 249,958.00

Benefit Report Type:

Area Benefit (Census)

Proposed Beneficiaries Total Low Mod Low/Mod%

of Persons 689 409 59.36

Proposed Accomplishments Total

of public facilities 1

LMI%: 17.45

Proposed budgets for organizations carrying out Activity:

Responsible Organization Organization Proposed Budget



Woodloch Local Government \$249,958.00

Location Description:

Construction shall take place in the Town of Woodloch at City Wastewater Treatment Plant.

Activity Description:

The Town of Woodloch shall raise the top of the wet well and controls for the treatment plant, install a new bar screen at the headworks, install a new standby generator, and complete associated appurtenances. These activities will meet low to moderate income national objective.

Environmental Assessment: UNDERWAY

Environmental Reviews: None

Activity Attributes: None



Grantee Activity Number: INF_HMID_LMI_20-065-042-

C128 Hitchcock F&D

Activity Title: Flood and Drainage Facilities

Activity Type:

Rehabilitation/reconstruction of a public improvement

Project Number:

0006

Projected Start Date:

12/08/2019

Project Draw Block by HUD:

Not Blocked

Activity Draw Block by HUD:

Not Blocked

Block Drawdown By Grantee:

Not Blocked

National Objective:

Low/Mod: Benefit to low- and moderate-income persons/families

Activity Status:

Under Way

Project Title:

Local Infrastructure Program

Projected End Date:

11/30/2022

Project Draw Block Date by HUD:

08/18/2024 by Denise Hall

Activity Draw Block Date by HUD:

08/18/2024 by Denise Hall

Total Budget:

Grant Number Total Budget Most Impacted and Distressed Budget

B-17-DM-48-0001 \$800,979.00 \$800,979.00

B-18-DP-48-0001 \$ 0.00 \$ 0.00

<u>Total:</u> \$800,979.00 \$800,979.00

Other Funds: \$ 0.00

Total: \$800,979.00

Benefit Report Type:

Area Benefit (Census)

Proposed Beneficiaries Total Low Mod Low/Mod%

of Persons 7325 3990 54.47

Proposed Accomplishments

of Linear feet of Public Improvement

4763

LMI%: 39.77

Proposed budgets for organizations carrying out Activity:

Responsible Organization Organization Type Proposed Budget



Hitchcock Unknown \$800,979.00

Location Description:

Construction shall take place in the City of Hitchcock at 2nd Street/redfish Drive Drainage Area and Hacker and Caldwell Outfall.

Activity Description:

The City of Hitchcock shall replace storm sewer culverts, regrade roadside ditches, install outfall ditches with associated pavement repair, and complete associated appurtenances. These activities will meet low to moderate income national objective.

Environmental Assessment: UNDERWAY

Environmental Reviews: None

Activity Attributes: None



Grantee Activity Number: INF_HMID_LMI_20-065-042-

C128 Hitchcock SF

Activity Title: Sewer Facilities

Activity Type:

Construction/reconstruction of water/sewer lines or systems

Project Number:

0006

Projected Start Date:

12/08/2019

Project Draw Block by HUD:

Not Blocked

Activity Draw Block by HUD:

Not Blocked

Block Drawdown By Grantee:

Not Blocked

National Objective:

Low/Mod: Benefit to low- and moderate-income persons/families

Activity Status:

Under Way

Project Title:

Local Infrastructure Program

Projected End Date:

11/30/2022

Project Draw Block Date by HUD:

08/18/2024 by Denise Hall

Activity Draw Block Date by HUD:

08/18/2024 by Denise Hall

Total Budget:

Grant Number Total Budget Most Impacted and Distressed Budget

B-17-DM-48-0001 \$ 662,170.00 \$ 662,170.00

B-18-DP-48-0001 \$ 0.00 \$ 0.00

<u>Total:</u> \$ 662,170.00 \$ 662,170.00

Other Funds: \$ 0.00

Total: \$ 662,170.00

Benefit Report Type:

Area Benefit (Census)

Proposed Beneficiaries Total Low Mod Low/Mod%

of Persons 7325 3990 54.47

Proposed Accomplishments

of Linear feet of Public Improvement

7462

LMI%: 39.77

Proposed budgets for organizations carrying out Activity:

Responsible Organization Organization Proposed Budget



Hitchcock Unknown \$662,170.00

Location Description:

Construction shall take place in the City of Hitchcock at Schiro Road, Second Street, Blimp Base Blvd., Avenue D, Speaker Street, Alley between Speaker and Backstrom, Avenue E and 5th Street, 10' utility eastment between Mimosa Dr. & Sycamore Dr, 10' utility eastment between Sycamore

Dr. & Cedar Dr, 10' utility eastment between Cedar Dr. and Maple Dr, 10' utility eastment 265' south of Neville Rd. and 10' utility eastment 110' south of Oak Dr.

Activity Description:

The City of Hitchcock shall install sewer lines, rehabilitate existing brick manholes, replace pavement, and complete associated appurtenances. These activities will meet low to moderate income national objective.

appunenances. These activities will in	set low to moderate income national objective.
Environmental Assessment	: UNDERWAY
Environmental Reviews:	None
Activity Attributes:	None
Activity Supporting Documents:	None



Grantee Activity Number: INF_HMID_LMI_20-065-043-C129_Liverpool

Activity Title: Street Improvements

Activity Type:

Construction/reconstruction of streets

Project Number:

0006

Projected Start Date:

12/08/2019

Project Draw Block by HUD:

Not Blocked

Activity Draw Block by HUD:

Not Blocked

Block Drawdown By Grantee:

Not Blocked

National Objective:

Low/Mod: Benefit to low- and moderate-income persons/families

Activity Status:

Under Way

Project Title:

Local Infrastructure Program

Projected End Date:

11/30/2021

Project Draw Block Date by HUD:

08/18/2024 by Denise Hall

Activity Draw Block Date by HUD:

08/18/2024 by Denise Hall

Total Budget:

Grant Number Total Budget Most Impacted and Distressed Budget

B-17-DM-48-0001 \$ 192,061.00 \$ 192,061.00

B-18-DP-48-0001 \$ 0.00 \$ 0.00

<u>Total:</u> **\$ 192,061.00 \$ 192,061.00**

Other Funds: \$ 0.00

Total: \$ 192,061.00

Benefit Report Type:

Area Benefit (Census)

Proposed Beneficiaries Total Low Mod Low/Mod%

Total

of Persons 21 16 76.19

Proposed Accomplishments

of Targeted Section 3 Labor Hours

of Section 3 Labor Hours

of Total Labor Hours

Activity funds eligible for DREF (Ike Only)

of Linear miles of Public Improvement

of Linear feet of Public Improvement 1676



LMI%: 61.62

Proposed budgets for organizations carrying out Activity:

Liverpool, city of Local Government \$192,061.00

Location Description:

Construction shall take place in the City of Liverpool at Avenue H.

Activity Description:

The City of Liverpool shall reconstruct and pave road, regrade and slope shoulders, and complete associated appurtenances. These activities will meet low to moderate income national objective.

Environmental Assessment: UNDERWAY

Environmental Reviews: None

Activity Attributes: None



Grantee Activity Number: INF_HMID_LMI_20-065-045-

C131 HolidayLakes

Activity Title: Flood and Drainage Facilities

Activity Type:

Rehabilitation/reconstruction of a public improvement

Project Number:

0006

Projected Start Date:

12/13/2019

Project Draw Block by HUD:

Not Blocked

Activity Draw Block by HUD:

Not Blocked

Block Drawdown By Grantee:

Not Blocked

National Objective:

Low/Mod: Benefit to low- and moderate-income persons/families

Activity Status:

Under Way

Project Title:

Local Infrastructure Program

Projected End Date:

11/30/2022

Project Draw Block Date by HUD:

08/18/2024 by Denise Hall

Activity Draw Block Date by HUD:

08/18/2024 by Denise Hall

Total Budget:

Grant Number Total Budget Most Impacted and Distressed Budget

B-17-DM-48-0001 \$ 599,008.00 \$ 599,008.00

B-18-DP-48-0001 \$ 0.00 \$ 0.00

<u>Total:</u> \$ 599,008.00 \$ 599,008.00

Other Funds: \$ 0.00

Total: \$ 599,008.00

Benefit Report Type:

Area Benefit (Census)

Proposed Beneficiaries Total Low Mod Low/Mod%

of Persons 950 825 86.84

Proposed Accomplishments

of Linear feet of Public Improvement

10975

LMI%: 68.95

Proposed budgets for organizations carrying out Activity:



Holiday Lake, Town of Local Government \$599,008.00

Location Description:

Construction shall take place in the Town of Holiday Lakes at Casey Lane, Aniak Drive and Duffy Lane.

Activity Description:

The Town of Holiday Lakes shall install drainage pipes, regrade drainage ditches, restore street pavement, and complete associated appurtenances. These activities will meet low to moderate income national objective.

Environmental Assessment: UNDERWAY

Environmental Reviews: None

Activity Attributes: None



Grantee Activity Number: INF_HMID_LMI_20-065-046-C138_Rosenberg

Activity Title: Sewer Facilities

Activity Type:

Construction/reconstruction of water/sewer lines or systems

Project Number:

0006

Projected Start Date:

01/23/2020

Project Draw Block by HUD:

Not Blocked

Activity Draw Block by HUD:

Not Blocked

Block Drawdown By Grantee:

Not Blocked

National Objective:

Low/Mod: Benefit to low- and moderate-income persons/families

Activity Status:

Under Way

Project Title:

Local Infrastructure Program

Projected End Date:

01/31/2022

Project Draw Block Date by HUD:

08/18/2024 by Denise Hall

Activity Draw Block Date by HUD:

08/18/2024 by Denise Hall

Total Budget:

Grant Number Total Budget Most Impacted and Distressed Budget

B-17-DM-48-0001 \$ 298,611.00 \$ 298,611.00

B-18-DP-48-0001 \$ 0.00 \$ 0.00

<u>Total:</u> **\$ 298,611.00 \$ 298,611.00**

Other Funds: \$ 0.00

Total: \$ 298,611.00

Benefit Report Type:

Area Benefit (Census)

Proposed Beneficiaries Total Low Mod Low/Mod%

of Persons 50 42 84.00

Proposed Accomplishments Total

of public facilities 2

LMI%: 72.41

Proposed budgets for organizations carrying out Activity:



Rosenberg Local Government \$298,611.00

Location Description:

Construction shall take place in the City of Rosenberg at Lift Station No. 9 - 2311 Ave B and Lift Station No. 10 - 1911 Ave A.

Activity Description:

The City of Rosenberg shall provide improvements to Lift Stations No. 9 and No. 10, which will include the installation of elevated platforms to house new electrical controls and components and the completion of associated appurtenances. These activities will meet low to moderate income national objective.

Environmental Assessment: UNDERWAY

Environmental Reviews: None

Activity Attributes: None



Grantee Activity Number: INF_HMID_LMI_20-065-049-C156_China

Activity Title: Street Improvements

Activity Type:

Construction/reconstruction of streets

Project Number:

0006

Projected Start Date:

12/20/2019

Project Draw Block by HUD:

Not Blocked

Activity Draw Block by HUD:

Not Blocked

Block Drawdown By Grantee:

Not Blocked

National Objective:

Low/Mod: Benefit to low- and moderate-income persons/families

Activity Status:

Under Way

Project Title:

Local Infrastructure Program

Projected End Date:

01/31/2022

Project Draw Block Date by HUD:

08/18/2024 by Denise Hall

Activity Draw Block Date by HUD:

08/18/2024 by Denise Hall

Total Budget:

Grant Number Total Budget Most Impacted and Distressed Budget

B-17-DM-48-0001 \$ 202,301.58 \$ 202,301.58

B-18-DP-48-0001 \$ 0.00 \$ 0.00

<u>Total:</u> **\$ 202,301.58 \$ 202,301.58**

Other Funds: \$ 0.00

Total: \$ 202,301.58

Benefit Report Type:

of Linear feet of Public Improvement

Area Benefit (Census)

Proposed Beneficiaries Total Low Mod Low/Mod%

3213

of Persons 67 41 61.19

Proposed Accomplishments Total

LMI%: 28.75

Proposed budgets for organizations carrying out Activity:



China Unknown \$202,301.58

Location Description:

Construction shall take place in the City of China at Dallas Street - Site #1 and Site #2, Avenue A and Avenue E.

Activity Description:

The City of China shall repair and reconstruct the driving surface, re-work base material, add additional flexible base, adjust water valve boxes and manhole tops, install surface treatment and striping of several streets, and complete all associated appurtenances. These activities will meet low to moderate income national objective.

Environmental Assessment: UNDERWAY

Environmental Reviews: None

Activity Attributes: None



Grantee Activity Number: INF_HMID_LMI_20-065-050-C158_Freeport

Activity Title: Sewer Facilities

Activity Type:

Construction/reconstruction of water/sewer lines or systems

Project Number:

0006

Projected Start Date:

02/14/2020

Project Draw Block by HUD:

Not Blocked

Activity Draw Block by HUD:

Not Blocked

Block Drawdown By Grantee:

Not Blocked

National Objective:

Low/Mod: Benefit to low- and moderate-income persons/families

Activity Status:

Under Way

Project Title:

Local Infrastructure Program

Projected End Date:

05/31/2022

Project Draw Block Date by HUD:

08/18/2024 by Denise Hall

Activity Draw Block Date by HUD:

08/18/2024 by Denise Hall

Total Budget:

Grant Number Total Budget Most Impacted and Distressed Budget

B-17-DM-48-0001 \$ 193,271.00 \$ 193,271.00

B-18-DP-48-0001 \$ 0.00 \$ 0.00

<u>Total:</u> **\$ 193,271.00 \$ 193,271.00**

Other Funds: \$ 0.00

Total: \$ 193,271.00

Benefit Report Type:

Area Benefit (Census)

Proposed Beneficiaries Total Low Mod Low/Mod%

of Persons 12025 8080 67.19

Proposed Accomplishments Total

of public facilities 1

LMI%: 63.24

Proposed budgets for organizations carrying out Activity:



Freeport Local Government \$193,271.00

Location Description:

Construction shall take place in the City of Freeport at City's Main Wastewater Treatment Plant - 931 East Floodgate Road.

Activity Description:

The City of Freeport shall remove and demolish the existing Parkson Helisieve screen, install and set a new screen, and complete associated appurtenances. These activities will meet low to moderate income national objective.

Environmental Assessment: UNDERWAY

Environmental Reviews: None

Activity Attributes: None



Grantee Activity Number: INF_HMID_LMI_20-065-054-C164_Fulton

Activity Title: Flood and Drainage Facilities

Activity Type:

Rehabilitation/reconstruction of a public improvement

Project Number:

0006

Projected Start Date:

01/27/2020

Project Draw Block by HUD:

Not Blocked

Activity Draw Block by HUD:

Not Blocked

Block Drawdown By Grantee:

Not Blocked

National Objective:

Low/Mod: Benefit to low- and moderate-income persons/families

Activity Status:

Under Way

Project Title:

Local Infrastructure Program

Projected End Date:

04/30/2022

Project Draw Block Date by HUD:

08/18/2024 by Denise Hall

Activity Draw Block Date by HUD:

08/18/2024 by Denise Hall

Total Budget:

Grant Number Total Budget Most Impacted and Distressed Budget

B-17-DM-48-0001 \$ 4,759,465.00 \$ 4,759,465.00

B-18-DP-48-0001 \$ 0.00 \$ 0.00

Total: \$4,759,465.00 \$4,759,465.00

Other Funds: \$ 0.00

Total: \$ 4,759,465.00

Benefit Report Type:

Area Benefit (Census)

Proposed Beneficiaries Total Low Mod Low/Mod%

of Persons 1795 970 54.04

Proposed Accomplishments Total

of Linear feet of Public Improvement 20975

LMI%: 42.93

Proposed budgets for organizations carrying out Activity:



Fulton Unknown \$ 4,759,465.00

Location Description:

Construction shall take place in the Town of Fulton at Chaparral Street, Mesquite Street, Myrtle Street, Lone Star Road, Prairie Road, Railroad R.O.W. Improvements North, Railroad R.O.W. Improvements South, Sandra Lane/Sandra Drive, Dehausa Street, N. 10th Street and Railroad ROW.

Activity Description:

The Town of Fulton shall replace storm sewer culverts, regrade roadside ditches, install area inlets/outfalls, grade ditches with associated pavement repair, and complete associated appurtenances. These activities will meet low to moderate income national objective.

•			
Environmental Assessment	: UNDERWAY		
Environmental Reviews:	None		
Activity Attributes:	None		
Activity Supporting Documents:		None	



Grantee Activity Number: INF_HMID_LMI_20-065-055-C165_Victoria

Activity Title: Flood and Drainage Facilities

Activity Type:

Rehabilitation/reconstruction of a public improvement

Project Number:

0006

Projected Start Date:

01/21/2020

Project Draw Block by HUD:

Not Blocked

Activity Draw Block by HUD:

Not Blocked

Block Drawdown By Grantee:

Not Blocked

National Objective:

Low/Mod: Benefit to low- and moderate-income persons/families

Activity Status:

Under Way

Project Title:

Local Infrastructure Program

Projected End Date:

04/30/2022

Project Draw Block Date by HUD:

08/18/2024 by Denise Hall

Activity Draw Block Date by HUD:

08/18/2024 by Denise Hall

Total Budget:

Grant Number Total Budget Most Impacted and Distressed Budget

B-17-DM-48-0001 \$ 6,058,692.00 \$ 6,058,692.00

B-18-DP-48-0001 \$ 0.00 \$ 0.00

Total: \$6,058,692.00 \$6,058,692.00

Other Funds: \$ 0.00

Total: \$ 6,058,692.00

Benefit Report Type:

Area Benefit (Survey)

Proposed Beneficiaries Total Low Mod Low/Mod%

of Persons 1071 739 69.00

Proposed Accomplishments Total

of Elevated Structures

Proposed budgets for organizations carrying out Activity:



Victoria, City of (INC)

Local Government \$6,058,692.00

Location Description:

Construction shall take place in the City of Victoria at Flood Gate 1 - 4 and Pump Station 1 - 3.

Activity Description:

The City of Victoria shall replace flood gates; construct stormwater pumping stations with generators, pump station force main, storm sewer main, and pump station discharge; and complete associated appurtenances. These activities will meet low to moderate income national objective.

Environmental Assessment: UNDERWAY

Environmental Reviews: None

Activity Attributes: None

Activity Supporting Documents:

Document VictoriaSurvey.pdf



Grantee Activity Number: INF_HMID_LMI_20-065-057-C169_Refugio_F&D

Activity Title: Flood and Drainage Facilities

Activity Type:

Rehabilitation/reconstruction of a public improvement

Project Number:

0006

Projected Start Date:

01/21/2020

Project Draw Block by HUD:

Not Blocked

Activity Draw Block by HUD:

Not Blocked

Block Drawdown By Grantee:

Not Blocked

National Objective:

Low/Mod: Benefit to low- and moderate-income persons/families

Activity Status:

Under Way

Project Title:

Local Infrastructure Program

Projected End Date:

09/30/2023

Project Draw Block Date by HUD:

08/18/2024 by Denise Hall

Activity Draw Block Date by HUD:

08/18/2024 by Denise Hall

Total Budget:

Grant Number Total Budget Most Impacted and Distressed Budget

B-17-DM-48-0001 \$ 886,967.00 \$ 886,967.00

B-18-DP-48-0001 \$ 0.00 \$ 0.00

<u>Total:</u> \$886,967.00 \$886,967.00

Other Funds: \$ 0.00

Total: \$886,967.00

Benefit Report Type:

of Linear feet of Public Improvement

Area Benefit (Census)

Proposed Beneficiaries Total Low Mod Low/Mod%

33525

of Persons 2447 1272 51.98

Proposed Accomplishments Total

Proposed budgets for organizations carrying out Activity:

Responsible Organization Organization Proposed Budget



LMI%:

42.04

Refugio, Town of Local Government \$886,967.00

Location Description:

Construction shall take place in the Town of Refugio at Bayou Street, Oak Street, Mesquite Street, S. Bayou Street, Power Street, Second Street, Third Street, Swift Street, W. Ward Street, E. Commons Street, W. Vance Street, W. Houston Street, E. West Street/W. West Street.

Activity Description:

The Town of Refugio shall replace storm sewer culverts, regrade roadside ditches, install outfall ditches, replace damaged water and sewer lines, install associated pavement repair, and complete associated appurtenances. These activities will meet low to moderate income national objective.

·			
Environmental Assessment	: UNDERWAY		
Environmental Reviews:	None		
Activity Attributes:	None		
Activity Supporting Documents:		None	



Grantee Activity Number: INF_HMID_LMI_20-065-057-C169_Refugio_SF

Activity Title: Sewer Facilities

Activity Type:

Construction/reconstruction of water/sewer lines or systems

Project Number:

0006

Projected Start Date:

01/21/2020

Project Draw Block by HUD:

Not Blocked

Activity Draw Block by HUD:

Not Blocked

Block Drawdown By Grantee:

Not Blocked

National Objective:

Low/Mod: Benefit to low- and moderate-income persons/families

Activity Status:

Under Way

Project Title:

Local Infrastructure Program

Projected End Date:

09/30/2023

Project Draw Block Date by HUD:

08/18/2024 by Denise Hall

Activity Draw Block Date by HUD:

08/18/2024 by Denise Hall

Total Budget:

Grant Number Total Budget Most Impacted and Distressed Budget

B-17-DM-48-0001 \$ 1,498,315.00 \$ 1,498,315.00

B-18-DP-48-0001 \$ 0.00 \$ 0.00

Total: \$1,498,315.00 \$1,498,315.00

Other Funds: \$ 0.00

Total: \$ 1,498,315.00

Benefit Report Type:

Area Benefit (Census)

Proposed Beneficiaries Total Low Mod Low/Mod%

of Persons 2447 1272 51.98

Proposed Accomplishments Total

of Linear feet of Public Improvement 33525

LMI%: 42.04

Proposed budgets for organizations carrying out Activity:



Refugio, Town of Local Government \$1,498,315.00

Location Description:

Construction shall take place in the Town of Refugio at Bayou Street, Oak Street, Mesquite Street, S. Bayou Street, Power Street, Second Street, Third Street, Swift Street, W. Ward Street, E. Commons Street, W. Vance Street, W. Houston Street, E. West Street/W. West Street.

Activity Description:

The Town of Refugio shall remove and replace damaged sanitary sewer lines, damaged clean-outs, and damaged manholes and complete associated appurtenances. These activities will meet low to moderate income national objective.

Environmental Assessment: UNDERWAY

Environmental Reviews: None

Activity Attributes: None

Activity Supporting Documents: None



Grantee Activity Number: INF_HMID_LMI_20-065-057-C169_Refugio_SI

Activity Title: Street Improvements

Activity Type:

Construction/reconstruction of streets

Project Number:

0006

Projected Start Date:

01/21/2020

Project Draw Block by HUD:

Not Blocked

Activity Draw Block by HUD:

Not Blocked

Block Drawdown By Grantee:

Not Blocked

National Objective:

Low/Mod: Benefit to low- and moderate-income persons/families

Activity Status:

Under Way

Project Title:

Local Infrastructure Program

Projected End Date:

09/30/2023

Project Draw Block Date by HUD:

08/18/2024 by Denise Hall

Activity Draw Block Date by HUD:

08/18/2024 by Denise Hall

Total Budget:

Grant Number Total Budget Most Impacted and Distressed Budget

B-17-DM-48-0001 \$ 4,494,787.00 \$ 4,494,787.00

B-18-DP-48-0001 \$ 0.00 \$ 0.00

Total: \$4,494,787.00 \$4,494,787.00

Other Funds: \$ 0.00

Total: \$ 4,494,787.00

Benefit Report Type:

Area Benefit (Census)

Proposed Beneficiaries Total Low Mod Low/Mod%

of Persons 2447 1272 51.98

Proposed Accomplishments Total

of Linear feet of Public Improvement 33525

LMI%: 42.04

Proposed budgets for organizations carrying out Activity:



Refugio, Town of Local Government \$4,494,787.00

Location Description:

Construction shall take place in the Town of Refugio at Bayou Street, Oak Street, Mesquite Street, S. Bayou Street, Power Street, Second Street, Third Street, Swift Street, W. Ward Street, E. Commons Street, W. Vance Street, W. Houston Street and E. West Street/W. West Street.

Activity Description:

The Town of Refugio shall repair and reconstruct the driving surface, sub-grade, and road base by milling, applying asphalt, and striping streets with incidental repairs to roadside ditches and shall complete associated appurtenances. These activities will meet low to moderate income national objective.

Environmental Assessment	: UNDERWAY		
Environmental Reviews:	None		
Activity Attributes:	None		
Activity Supporting Documents:		None	



Grantee Activity Number: INF_HMID_LMI_20-065-057-C169_Refugio_WF

Activity Title: Water Facilities

Activity Type:

Construction/reconstruction of water/sewer lines or systems

Project Number:

0006

Projected Start Date:

01/21/2020

Project Draw Block by HUD:

Not Blocked

Activity Draw Block by HUD:

Not Blocked

Block Drawdown By Grantee:

Not Blocked

National Objective:

Low/Mod: Benefit to low- and moderate-income persons/families

Activity Status:

Under Way

Project Title:

Local Infrastructure Program

Projected End Date:

09/30/2023

Project Draw Block Date by HUD:

08/18/2024 by Denise Hall

Activity Draw Block Date by HUD:

08/18/2024 by Denise Hall

Total Budget:

Grant Number Total Budget Most Impacted and Distressed Budget

B-17-DM-48-0001 \$ 1,539,043.00 \$ 1,539,043.00

B-18-DP-48-0001 \$ 0.00 \$ 0.00

Total: \$1,539,043.00 \$1,539,043.00

Other Funds: \$ 0.00

Total: \$ 1,539,043.00

Benefit Report Type:

Area Benefit (Census)

Proposed Beneficiaries Total Low Mod Low/Mod%

of Persons 2447 1272 51.98

Proposed Accomplishments Total

of Linear feet of Public Improvement 33525

LMI%: 42.04

Proposed budgets for organizations carrying out Activity:



Refugio, Town of Local Government \$1,539,043.00

Location Description:

Construction shall take place in the Town of Refugio at Bayou Street, Oak Street, Mesquite Street, S. Bayou Street, Power Street, Second Street, Third Street, Swift Street, W. Ward Street, E. Commons Street, W. Vance Street, W. Houston Street, E. West Street/W. West Street.

Activity Description:

The Town of Refugio shall replace damaged water lines, connections, and fittings as required and complete associated appurtenances. These activities will meet low to moderate income national objective.

Activity Attributes: None	Environmental Reviews:	None				
---------------------------	------------------------	------	--	--	--	--



Grantee Activity Number: INF_HMID_LMI_20-065-060-C175_Alvin_PF

Activity Title: Public Facilities

Activity Type:

Rehabilitation/reconstruction of public facilities

Project Number:

0006

Projected Start Date:

01/29/2020

Project Draw Block by HUD:

Not Blocked

Activity Draw Block by HUD:

Not Blocked

Block Drawdown By Grantee:

Not Blocked

National Objective:

Low/Mod: Benefit to low- and moderate-income persons/families

Activity Status:

Under Way

Project Title:

Local Infrastructure Program

Projected End Date:

03/31/2022

Project Draw Block Date by HUD:

08/18/2024 by Denise Hall

Activity Draw Block Date by HUD:

08/18/2024 by Denise Hall

Total Budget:

Grant Number Total Budget Most Impacted and Distressed Budget

B-17-DM-48-0001 \$ 126,015.31 \$ 126,015.31

B-18-DP-48-0001 \$ 0.00 \$ 0.00

<u>Total:</u> **\$ 126,015.31 \$ 126,015.31**

Other Funds: \$ 0.00

Total: \$ 126,015.31

Benefit Report Type:

Area Benefit (Census)

Proposed Beneficiaries Total Low Mod Low/Mod%

of Persons 25165 15030 59.73

Proposed Accomplishments Total

of Elevated Structures

of public facilities

LMI%: 40.04



Proposed budgets for organizations carrying out Activity:

Responsible OrganizationOrganization TypeProposed BudgetAlvin, City ofLocal Government\$ 126,015.31

Location Description:

Construction shall take place in the City of Alvin at Public Facilities Building - Public Service Facility at 1100 W. Highway 6, Alvin, TX.

Activity Description:

Environmental Reviews:

The City of Alvin shall install a generator and concrete foundation and complete associated appurtenances. These activities will meet low to moderate income national objective.

Environmental Assessment: UNDERWAY

None

Activity Attributes: None



Grantee Activity Number: INF_HMID_LMI_20-065-060-C175_Alvin_SF

Activity Title: Sewer Facilities

Activity Type:

Construction/reconstruction of water/sewer lines or systems

Project Number:

0006

Projected Start Date:

01/29/2020

Project Draw Block by HUD:

Not Blocked

Activity Draw Block by HUD:

Not Blocked

Block Drawdown By Grantee:

Not Blocked

National Objective:

Low/Mod: Benefit to low- and moderate-income persons/families

Activity Status:

Under Way

Project Title:

Local Infrastructure Program

Projected End Date:

03/31/2022

Project Draw Block Date by HUD:

08/18/2024 by Denise Hall

Activity Draw Block Date by HUD:

08/18/2024 by Denise Hall

Total Budget:

Grant Number Total Budget Most Impacted and Distressed Budget

B-17-DM-48-0001 \$ 408,697.01 \$ 408,697.01

B-18-DP-48-0001 \$ 0.00 \$ 0.00

<u>Total:</u> **\$408,697.01 \$408,697.01**

Other Funds: \$ 0.00

Total: \$ 408,697.01

Benefit Report Type:

Area Benefit (Census)

Proposed Beneficiaries Total Low Mod Low/Mod%

of Persons 25165 15030 59.73

Proposed Accomplishments Total

of public facilities 1

LMI%: 40.04

Proposed budgets for organizations carrying out Activity:



Alvin, City of Local Government \$408,697.01

Location Description:

Construction shall take place in the City of Alvin at Wastewater Treatment Plant - 4328 County Rd. 160 Alvin, TX.

Activity Description:

The City of Alvin shall install a generator and concrete foundation and complete associated appurtenances. These activities will meet low to moderate income national objective.

Environmental Assessment: UNDERWAY

Environmental Reviews: None

Activity Attributes: None



Grantee Activity Number: INF_HMID_LMI_20-065-060-C175_Alvin_WF

Activity Title: Water Facilities

Activity Type:

Construction/reconstruction of water/sewer lines or systems

Project Number:

0006

Projected Start Date:

01/29/2020

Project Draw Block by HUD:

Not Blocked

Activity Draw Block by HUD:

Not Blocked

Block Drawdown By Grantee:

Not Blocked

National Objective:

Low/Mod: Benefit to low- and moderate-income persons/families

Activity Status:

Under Way

Project Title:

Local Infrastructure Program

Projected End Date:

03/31/2022

Project Draw Block Date by HUD:

08/18/2024 by Denise Hall

Activity Draw Block Date by HUD:

08/18/2024 by Denise Hall

Total Budget:

Grant Number Total Budget Most Impacted and Distressed Budget

B-17-DM-48-0001 \$ 478,514.68 \$ 478,514.68

B-18-DP-48-0001 \$ 0.00 \$ 0.00

<u>Total:</u> **\$ 478,514.68 \$ 478,514.68**

Other Funds: \$ 0.00

Total: \$ 478,514.68

Benefit Report Type:

Area Benefit (Census)

Proposed Beneficiaries Total Low Mod Low/Mod%

of Persons 25165 15030 59.73

Proposed Accomplishments Total

of public facilities 2

LMI%: 40.04

Proposed budgets for organizations carrying out Activity:



Alvin, City of Local Government \$478,514.68

Location Description:

Construction shall take place in the City of Alvin at Water Well #4 - 300 S. Durant Street, Alvin, TX and Water Well #8 - 380 Willis Street, Alvin, TX.

Activity Description:

The City of Alvin shall install generators and concrete foundations and complete associated appurtenances. These activities will meet low to moderate income national objective.

Environmental Assessment: UNDERWAY

Environmental Reviews: None

Activity Attributes: None



Grantee Activity Number: INF_HMID_LMI_20-065-061-

C176 WestColumbia

Activity Title: Sewer Facilities

Activity Type:

Construction/reconstruction of water/sewer lines or systems

Project Number:

0006

Projected Start Date:

02/21/2020

Project Draw Block by HUD:

Not Blocked

Activity Draw Block by HUD:

Not Blocked

Block Drawdown By Grantee:

Not Blocked

National Objective:

Low/Mod: Benefit to low- and moderate-income persons/families

Activity Status:

Under Way

Project Title:

Local Infrastructure Program

Projected End Date:

03/31/2022

Project Draw Block Date by HUD:

08/18/2024 by Denise Hall

Activity Draw Block Date by HUD:

08/18/2024 by Denise Hall

Total Budget:

Grant Number Total Budget Most Impacted and Distressed Budget

B-17-DM-48-0001 \$ 159,795.00 \$ 159,795.00

B-18-DP-48-0001 \$ 0.00 \$ 0.00

<u>Total:</u> **\$ 159,795.00 \$ 159,795.00**

Other Funds: \$ 0.00

Total: \$ 159,795.00

Benefit Report Type:

Area Benefit (Census)

Proposed Beneficiaries Total Low Mod Low/Mod%

of Persons 3975 2450 61.64

Proposed Accomplishments

of Linear feet of Public Improvement

715

of public facilities 5

LMI%: 47.14



Proposed budgets for organizations carrying out Activity:

Responsible Organization Organization Type Proposed Budget

West Columbia Unknown \$159,795.00

Location Description:

Construction shall take place in the City of West Columbia at Lee Street - Mattson St. to 11th St and Humble Drive and Manhole Replacement Improvements - Lee Street.

Activity Description:

The City of West Columbia shall replace and install storm sewer pipe and sewer manholes and complete associated appurtenances. These activities will meet low to moderate income national objective.

Environmental Assessment:	UNDERWAY		
Environmental Reviews:	None		
Activity Attributes:	None		
Activity Supporting Documents:		None	



Grantee Activity Number: INF_HMID_LMI_20-065-062-

C180_WallerCounty

Activity Title: Street Improvements

Activity Type:

Construction/reconstruction of streets

Project Number:

0006

Projected Start Date:

02/04/2020

Project Draw Block by HUD:

Not Blocked

Activity Draw Block by HUD:

Not Blocked

Block Drawdown By Grantee:

Not Blocked

National Objective:

Low/Mod: Benefit to low- and moderate-income persons/families

Activity Status:

Under Way

Project Title:

Local Infrastructure Program

Projected End Date:

03/30/2022

Project Draw Block Date by HUD:

08/18/2024 by Denise Hall

Activity Draw Block Date by HUD:

08/18/2024 by Denise Hall

Total Budget:

Grant Number Total Budget Most Impacted and Distressed Budget

B-17-DM-48-0001 \$ 4,036,599.00 \$ 1,828,698.00

B-18-DP-48-0001 \$ 0.00 \$ 0.00

<u>Total:</u> **\$4,036,599.00 \$1,828,698.00**

Other Funds: \$ 0.00

Total: \$ 4,036,599.00

Benefit Report Type:

Area Benefit (Census)

Proposed Beneficiaries Total Low Mod Low/Mod%

of Persons 710 423 59.58

Proposed Accomplishments

of Linear feet of Public Improvement

55932

LMI%: 41.87

Proposed budgets for organizations carrying out Activity:



Waller County Unknown \$4,036,599.00

Location Description:

Construction shall take place in Waller County at Diemer Road and Laneview Road.

Activity Description:

Waller County shall repair and reconstruct the driving surface, sub-grade, and road base by milling, applying asphalt, and striping of several streets with incidental repairs to roadside ditches located area-wide and shall complete associated appurtenances. Subrecipient shall also reroute a section of Diemer Road with use of acquisition, excavation, road base, and asphalt and shall complete associated appurtenances. These activities will meet low to moderate income national objective.

Activity Supporting Documents:	None
Activity Attributes:	one
Environmental Reviews:	None
Environmental Assessment:	UNDERWAY



Grantee Activity Number: INF_HMID_LMI_20-065-064-

C182_CalhounCounty_F&D

Activity Title: Flood and Drainage Facilities

Activity Type:

Rehabilitation/reconstruction of a public improvement

Project Number:

0006

Projected Start Date:

01/20/2020

Project Draw Block by HUD:

Not Blocked

Activity Draw Block by HUD:

Not Blocked

Block Drawdown By Grantee:

Not Blocked

National Objective:

Low/Mod: Benefit to low- and moderate-income persons/families

Activity Status:

Under Way

Project Title:

Local Infrastructure Program

Projected End Date:

04/29/2022

Project Draw Block Date by HUD:

08/18/2024 by Denise Hall

Activity Draw Block Date by HUD:

08/18/2024 by Denise Hall

Total Budget:

Grant Number Total Budget Most Impacted and Distressed Budget

B-17-DM-48-0001 \$ 1,345,500.00 \$ 1,345,500.00

B-18-DP-48-0001 \$ 0.00 \$ 0.00

<u>Total:</u> **\$ 1,345,500.00 \$ 1,345,500.00**

Other Funds: \$ 0.00

Total: \$ 1,345,500.00

Benefit Report Type:

Area Benefit (Census)

Proposed Beneficiaries Total Low Mod Low/Mod%

of Persons 2240 1265 56.47

Proposed Accomplishments

of Linear feet of Public Improvement

56875

LMI%: 43.47

Proposed budgets for organizations carrying out Activity:



CALHOUN COUNTY Local Government \$1,345,500.00

Location Description:

Construction shall take place in Calhoun County at the Alamo Beach Drainage Area 1 - 7.

Activity Description:

Calhoun County shall install storm sewer outfalls, culverts, and end treatments, excavate ditches, and complete associated appurtenances. These activities will meet low to moderate income national objective.

Environmental Assessment: UNDERWAY

Environmental Reviews: None

Activity Attributes: None



Grantee Activity Number: INF_HMID_LMI_20-065-064-

C182_CalhounCounty_PF

Activity Title: Public Facilities

Activity Type:

Rehabilitation/reconstruction of public facilities

Project Number:

0006

Projected Start Date:

01/20/2020

Project Draw Block by HUD:

Not Blocked

Activity Draw Block by HUD:

Not Blocked

Block Drawdown By Grantee:

Not Blocked

National Objective:

Low/Mod: Benefit to low- and moderate-income persons/families

Activity Status:

Under Way

Project Title:

Local Infrastructure Program

Projected End Date:

04/29/2022

Project Draw Block Date by HUD:

08/18/2024 by Denise Hall

Activity Draw Block Date by HUD:

08/18/2024 by Denise Hall

Total Budget:

Grant Number Total Budget Most Impacted and Distressed Budget

B-17-DM-48-0001 \$ 2,139,161.50 \$ 2,139,161.50

B-18-DP-48-0001 \$ 0.00 \$ 0.00

<u>Total:</u> **\$ 2,139,161.50 \$ 2,139,161.50**

Other Funds: \$ 0.00

Total: \$ 2,139,161.50

Benefit Report Type:

Area Benefit (Census)

Proposed Beneficiaries Total Low Mod Low/Mod%

of Persons 6895 3530 51.20

Proposed Accomplishments Total

of public facilities 2

LMI%: 51.2

Proposed budgets for organizations carrying out Activity:



CALHOUN COUNTY Local Government \$ 2,139,161.50

Location Description:

Construction shall take place in Calhoun County at the Magnolia Beach Fire Station and Little Chocolate Bay Park.

Activity Description:

Calhoun County shall demolish and dispose of the existing Magnolia Beach Fire Station, construct a new fire station and new ADA-compliant parking lot, install a generator, and complete associated appurtenances. And furnish and install covered picnic areas, new parking facilities, playground equipment, lighted ADA-compliant walking paths, a drinking fountain, landscaping and trees, and a road bridge and pedestrian bridge; rebuild a fishing pier; and complete associated appurtenances. These activities will meet low to moderate income national objective.

Environmental Assessment:	UNDERWAY		
Environmental Reviews:	None		
Activity Attributes:	None		
Activity Supporting Documents:		None	



Grantee Activity Number: INF_HMID_LMI_20-065-066-C192_Robstown

Activity Title: Public Facilities

Activity Type:

Rehabilitation/reconstruction of public facilities

Project Number:

0006

Projected Start Date:

02/14/2020

Project Draw Block by HUD:

Not Blocked

Activity Draw Block by HUD:

Not Blocked

Block Drawdown By Grantee:

Not Blocked

National Objective:

Low/Mod: Benefit to low- and moderate-income persons/families

Activity Status:

Under Way

Project Title:

Local Infrastructure Program

Projected End Date:

04/30/2022

Project Draw Block Date by HUD:

08/18/2024 by Denise Hall

Activity Draw Block Date by HUD:

08/18/2024 by Denise Hall

Total Budget:

Grant Number Total Budget Most Impacted and Distressed Budget

B-17-DM-48-0001 \$ 100,000.00 \$ 100,000.00

B-18-DP-48-0001 \$ 0.00 \$ 0.00

Total: **\$ 100,000.00 \$ 100,000.00**

Other Funds: \$ 0.00

Total: \$ 100,000.00

Benefit Report Type:

Area Benefit (Census)

Proposed Beneficiaries Total Low Mod Low/Mod%

of Persons 11515 6645 57.71

Proposed Accomplishments Total

of public facilities 3

LMI%: 55.64

Proposed budgets for organizations carrying out Activity:



Robstown, City of Local Government \$100,000.00

Location Description:

Construction shall take place in the City of Robstown at the Fire Department, Police Department and EMS Department.

Activity Description:

The City of Robstown shall install 3 generators and complete associated appurtenances. These activities will meet low to moderate income national objective.

Environmental Assessment: UNDERWAY

Environmental Reviews: None

Activity Attributes: None



Grantee Activity Number: INF_HMID_LMI_20-065-068-C194_Bayside

Activity Title: Street Improvements

Activity Type:

Construction/reconstruction of streets

Project Number:

0006

Projected Start Date:

01/23/2020

Project Draw Block by HUD:

Not Blocked

Activity Draw Block by HUD:

Not Blocked

Block Drawdown By Grantee:

Not Blocked

National Objective:

Low/Mod: Benefit to low- and moderate-income persons/families

Activity Status:

Under Way

Project Title:

Local Infrastructure Program

Projected End Date:

04/30/2022

Project Draw Block Date by HUD:

08/18/2024 by Denise Hall

Activity Draw Block Date by HUD:

08/18/2024 by Denise Hall

Total Budget:

Grant Number Total Budget Most Impacted and Distressed Budget

B-17-DM-48-0001 \$ 720,132.00 \$ 720,132.00

B-18-DP-48-0001 \$ 0.00 \$ 0.00

<u>Total:</u> **\$720,132.00 \$720,132.00**

Other Funds: \$ 0.00

Total: \$ 720,132.00

Benefit Report Type:

of Linear feet of Public Improvement

Area Benefit (Census)

Proposed Beneficiaries Total Low Mod Low/Mod%

of Persons 265 139 52.45

Proposed Accomplishments Total

LMI%: 24.41

16000

Proposed budgets for organizations carrying out Activity:



Bayside Unknown \$720,132.00

Location Description:

Construction shall take place in the Town of Bayside at Division Street, West First Street, Spoonbill Dr., Third Street and East First Street.

Activity Description:

Activity Attributes:

The Town of Bayside shall repair and reconstruct the driving surface, sub-grade, and road base by excavating; applying 4-inch limestone base, geogrid textile subgrade, and two-course asphalt surface; conducting incidental repairs to roadside ditches and culverts located city-wide; and completing all associated appurtenances. These activities will meet low to moderate income national objective.

national objective.	
Environmental Assessment:	UNDERWAY
Environmental Reviews:	None

Activity Supporting Documents: None

None



Grantee Activity Number: INF_HMID_LMI_20-065-069-C195_Lumberton

Activity Title: Flood and Drainage Facilities

Activity Type:

Rehabilitation/reconstruction of a public improvement

Project Number:

0006

Projected Start Date:

01/21/2020

Project Draw Block by HUD:

Not Blocked

Activity Draw Block by HUD:

Not Blocked

Block Drawdown By Grantee:

Not Blocked

National Objective:

Low/Mod: Benefit to low- and moderate-income persons/families

Activity Status:

Under Way

Project Title:

Local Infrastructure Program

Projected End Date:

04/30/2022

Project Draw Block Date by HUD:

08/18/2024 by Denise Hall

Activity Draw Block Date by HUD:

08/18/2024 by Denise Hall

Total Budget:

Grant Number Total Budget Most Impacted and Distressed Budget

B-17-DM-48-0001 \$ 1,753,945.91 \$ 1,753,945.91

B-18-DP-48-0001 \$ 0.00 \$ 0.00

Total: \$ 1,753,945.91 \$ 1,753,945.91

Other Funds: \$ 0.00

Total: \$ 1,753,945.91

Benefit Report Type:

Area Benefit (Census)

Proposed Beneficiaries Total Low Mod Low/Mod%

of Persons 1292 694 53.72

Proposed Accomplishments

of Linear feet of Public Improvement

11980

LMI%: 27.6

Proposed budgets for organizations carrying out Activity:



Lumberton Unknown \$ 1,753,945.91

Location Description:

Construction shall take place in the City of Lumberton at Kent Street, Green Branch, Horn Road, Dan Road and Carolina Street.

Activity Description:

The City of Lumberton shall line the drainage ditch with concrete, reconstruct a detention pond levee, regrade the ditch to the original cross section along 3,800 linear feet of the detention pond, and complete associated appurtenances. These activities will meet low to moderate income national objective.

Environmental Assessment: UNDERWAY

Environmental Reviews: None

Activity Attributes: None



Grantee Activity Number: INF_HMID_LMI_20-065-070-C196_Woodsboro

Activity Title: Street Improvements

Activity Type:

Construction/reconstruction of streets

Project Number:

0006

Projected Start Date:

02/18/2020

Project Draw Block by HUD:

Not Blocked

Activity Draw Block by HUD:

Not Blocked

Block Drawdown By Grantee:

Not Blocked

National Objective:

Low/Mod: Benefit to low- and moderate-income persons/families

Activity Status:

Under Way

Project Title:

Local Infrastructure Program

Projected End Date:

04/30/2022

Project Draw Block Date by HUD:

08/18/2024 by Denise Hall

Activity Draw Block Date by HUD:

08/18/2024 by Denise Hall

Total Budget:

Grant Number Total Budget Most Impacted and Distressed Budget

B-17-DM-48-0001 \$ 1,246,217.00 \$ 1,246,217.00

B-18-DP-48-0001 \$ 0.00 \$ 0.00

Total: \$ 1,246,217.00 \$ 1,246,217.00

Other Funds: \$ 0.00

Total: \$ 1,246,217.00

Benefit Report Type:

Area Benefit (Census)

Proposed Beneficiaries Total Low Mod Low/Mod%

of Persons 1396 826 59.17

Proposed Accomplishments

of Linear feet of Public Improvement

18200

LMI%: 40.56

Proposed budgets for organizations carrying out Activity:



Woodsboro, City of Local Government \$1,246,217.00

Location Description:

Construction shall take place in the Town of Woodsboro at Third Street (Ashby-Pugh), Fifth Street, Terminal Street, Third Street (Johnson-1360), Johnson Street, Arno Street, Driscoll Street, Davis Street, Julia Street and Magnolia Street.

Activity Description:

The Town of Woodsboro shall repair and reconstruct the driving surface, sub-grade, and road base by milling, installing new road base material, installing geogrid textile, and applying 1.5. HMAC pavement on several streets with associated ditch cleaning/regrading and incidental repairs to water and sewer lines and shall complete associated appurtenances. These activities will meet low to moderate income national objective.

Activity Supporting Documents:		None	
Activity Attributes:	one		
Environmental Reviews:	None		
Environmental Assessment:	UNDERWAY		
	no national objective.		



Grantee Activity Number: INF_HMID_LMI_20-065-071-

C198 PortLavaca F&D

Activity Title: Flood and Drainage Facilities

Activity Type:

Rehabilitation/reconstruction of a public improvement

Project Number:

0006

Projected Start Date:

02/10/2020

Project Draw Block by HUD:

Not Blocked

Activity Draw Block by HUD:

Not Blocked

Block Drawdown By Grantee:

Not Blocked

National Objective:

Low/Mod: Benefit to low- and moderate-income persons/families

Activity Status:

Under Way

Project Title:

Local Infrastructure Program

Projected End Date:

04/30/2022

Project Draw Block Date by HUD:

08/18/2024 by Denise Hall

Activity Draw Block Date by HUD:

08/18/2024 by Denise Hall

Total Budget:

Grant Number Total Budget Most Impacted and Distressed Budget

B-17-DM-48-0001 \$ 2,176,194.83 \$ 2,176,194.83

B-18-DP-48-0001 \$ 0.00 \$ 0.00

<u>Total:</u> **\$ 2,176,194.83 \$ 2,176,194.83**

Other Funds: \$ 0.00

Total: \$ 2,176,194.83

Benefit Report Type:

Area Benefit (Census)

Proposed Beneficiaries Total Low Mod Low/Mod%

of Persons 745 465 62.42

Proposed Accomplishments

of Targeted Section 3 Labor Hours

of Section 3 Labor Hours

of Total Labor Hours


of Elevated Structures

Activity funds eligible for DREF (Ike Only)

Total



# of cable feet of public utility		
# of Linear miles of Public Improvement		
# of Linear feet of Public Improvement	17594	
LMI%:		73.08
Proposed budgets for organizations carrying out	Activity:	
Responsible Organization	Organization Type	Proposed Budget
Port Lavaca	Unknown	\$ 2,176,194.83
Location Description:		
Construction shall take place in the City of Port Lavaca at East Chestr Street, Ann Street, Center Street, Center Street Easement, MLK Drive San Antonio Street, Benavides Street, Ann Street, Center Street, MLK	e, West Alice Wilkens Street, Trinity S	Street, Nueces Street,
Activity Description:		
The City of Port Lavaca shall install reinforced concrete pipe, box culv relocation and shall complete associated appurtenances. These activities	· · · · · · · · · · · · · · · · · · ·	· · · · · · · · · · · · · · · · · · ·
Environmental Assessment: UNDERWAY		



None

None



Environmental Reviews:

Activity Attributes:

Grantee Activity Number: INF_HMID_LMI_20-065-071-

C198_PortLavaca_SI

Activity Title: Street Improvements

Activity Type:

Construction/reconstruction of streets

Project Number:

0006

Projected Start Date:

02/10/2020

Project Draw Block by HUD:

Not Blocked

Activity Draw Block by HUD:

Not Blocked

Block Drawdown By Grantee:

Not Blocked

National Objective:

Low/Mod: Benefit to low- and moderate-income persons/families

Activity Status:

Under Way

Project Title:

Local Infrastructure Program

Projected End Date:

04/30/2022

Project Draw Block Date by HUD:

08/18/2024 by Denise Hall

Activity Draw Block Date by HUD:

08/18/2024 by Denise Hall

Total Budget:

Grant Number Total Budget Most Impacted and Distressed Budget

B-17-DM-48-0001 \$ 2,938,095.17 \$ 2,938,095.17

B-18-DP-48-0001 \$ 0.00 \$ 0.00

<u>Total:</u> **\$2,938,095.17 \$2,938,095.17**

Other Funds: \$ 0.00

Total: \$ 2,938,095.17

Benefit Report Type:

Area Benefit (Census)

Proposed Beneficiaries Total Low Mod Low/Mod%

of Persons 745 465 62.42

Proposed Accomplishments

of Linear feet of Public Improvement

16250

LMI%: 73.08

Proposed budgets for organizations carrying out Activity:



Port Lavaca Unknown \$ 2,938,095.17

Location Description:

Construction shall take place in the City of Port Lavaca at East Chestnut Street, South Street, San Antonio Street, Benavides Street, Ann Street, Center Street, MLK Drive, West Alice Wilkens Street, Trinity Street, Nueces Street, San Antonio Street, Benavides Street, Ann Street, Center Street, MLK Drive, Lavaca Street, Juanita Street and Trinity Street.

Activity Description:

The City of Port Lavaca shall repair and reconstruct the driving surface, sub-grade, and road base by milling, applying asphalt, and installing curbs and driveways and shall complete associated appurtenances. These activities will meet low to moderate income national objective.

Activity Supporting Documents:		None	
Activity Attributes:	None		
Environmental Reviews:	None		
Environmental Assessment	: UNDERWAY		
income national objective.			



Grantee Activity Number: INF_HMID_LMI_20-065-072-

C199 VillageofJonesCreek

Activity Title: Flood and Drainage Facilities

Activity Type:

Rehabilitation/reconstruction of a public improvement

Project Number:

0006

Projected Start Date:

02/27/2020

Project Draw Block by HUD:

Not Blocked

Activity Draw Block by HUD:

Not Blocked

Block Drawdown By Grantee:

Not Blocked

National Objective:

Low/Mod: Benefit to low- and moderate-income persons/families

Activity Status:

Under Way

Project Title:

Local Infrastructure Program

Projected End Date:

04/30/2022

Project Draw Block Date by HUD:

08/18/2024 by Denise Hall

Activity Draw Block Date by HUD:

08/18/2024 by Denise Hall

Total Budget:

Grant Number Total Budget Most Impacted and Distressed Budget

B-17-DM-48-0001 \$ 200,859.00 \$ 200,859.00

B-18-DP-48-0001 \$ 0.00 \$ 0.00

<u>Total:</u> **\$ 200,859.00 \$ 200,859.00**

Other Funds: \$ 0.00

Total: \$ 200,859.00

Benefit Report Type:

Area Benefit (Census)

Proposed Beneficiaries Total Low Mod Low/Mod%

of Persons 105 74 70.48

Proposed Accomplishments

of Linear feet of Public Improvement

5625

LMI%: 41.79

Proposed budgets for organizations carrying out Activity:



Jones Creek, Village of Local Government \$ 200,859.00

Location Description:

Construction shall take place in the Village of Jones Creek at Stephen F. Austin Road and Frontier Lane.

Activity Description:

The Village of Jones Creek shall remove and replace deteriorated and/or undersized culverts, clean/regrade ditches, and complete associated appurtenances. These activities will meet low to moderate income national objective.

Environmental Assessment: UNDERWAY

Environmental Reviews: None

Activity Attributes: None



Grantee Activity Number: INF_HMID_LMI_20-065-073-C200_Kirbyville

Activity Title: Sewer Facilities

Activity Type:

Construction/reconstruction of water/sewer lines or systems

Project Number:

0006

Projected Start Date:

01/15/2020

Project Draw Block by HUD:

Not Blocked

Activity Draw Block by HUD:

Not Blocked

Block Drawdown By Grantee:

Not Blocked

National Objective:

Low/Mod: Benefit to low- and moderate-income persons/families

Activity Status:

Under Way

Project Title:

Local Infrastructure Program

Projected End Date:

02/28/2022

Project Draw Block Date by HUD:

08/18/2024 by Denise Hall

Activity Draw Block Date by HUD:

08/18/2024 by Denise Hall

Total Budget:

Grant Number Total Budget Most Impacted and Distressed Budget

B-17-DM-48-0001 \$ 102,597.00 \$ 102,597.00

B-18-DP-48-0001 \$ 0.00 \$ 0.00

<u>Total:</u> **\$ 102,597.00 \$ 102,597.00**

Other Funds: \$ 0.00

Total: \$ 102,597.00

Benefit Report Type:

Area Benefit (Census)

Proposed Beneficiaries Total Low Mod Low/Mod%

of Persons 2330 1505 64.59

Proposed Accomplishments Total

of public facilities 1

LMI%: 41.71

Proposed budgets for organizations carrying out Activity:



Kirbyville Unknown \$102,597.00

Location Description:

Construction shall take place in the City of Kirbyville at City Wastewater Treatment Plant - 304 S. Smith Street.

Activity Description:

The City of Kirbyville shall abandon the damaged main trunk line and the wet well; install new sewer main and manholes, manifold connections to sludge drying beds, and one sludge drying bed filter media; conduct pavement repairs; and complete associated appurtenances. These activities will meet low to moderate income national objective.

Environmental Assessment: UNDERWAY

Environmental Reviews: None

Activity Attributes: None



Grantee Activity Number: INF_HMID_LMI_20-065-077-C219_MissouriCity

Activity Title: Flood and Drainage Facilities

Activity Type:

Rehabilitation/reconstruction of a public improvement

Project Number:

0006

Projected Start Date:

02/18/2020

Project Draw Block by HUD:

Not Blocked

Activity Draw Block by HUD:

Not Blocked

Block Drawdown By Grantee:

Not Blocked

National Objective:

Low/Mod: Benefit to low- and moderate-income persons/families

Activity Status:

Under Way

Project Title:

Local Infrastructure Program

Projected End Date:

04/30/2022

Project Draw Block Date by HUD:

08/18/2024 by Denise Hall

Activity Draw Block Date by HUD:

08/18/2024 by Denise Hall

Total Budget:

Grant Number Total Budget Most Impacted and Distressed Budget

B-17-DM-48-0001 \$ 954,306.00 \$ 954,306.00

B-18-DP-48-0001 \$ 0.00 \$ 0.00

<u>Total:</u> **\$ 954,306.00 \$ 954,306.00**

Other Funds: \$ 0.00

Total: \$ 954,306.00

Benefit Report Type:

Area Benefit (Census)

Proposed Beneficiaries Total Low Mod Low/Mod%

of Persons 4195 2055 48.99

Proposed Accomplishments Total

of Linear feet of Public Improvement 6000

LMI%: 41.57

Proposed budgets for organizations carrying out Activity:



Missouri City Local Government \$954,306.00

Location Description:

Construction shall take place in the City of Missouri City at Cangelosi Ditch.

Activity Description:

The City of Missouri City shall widen the existing Cangelosi Ditch by extending it approximately 6,000 linear feet, widen the channel bottom width, raise the banks, and complete associated appurtenances. These activities will meet low to moderate income national objective.

Environmental Assessment: UNDERWAY

Environmental Reviews: None

Activity Attributes: None



Grantee Activity Number: INF_HMID_LMI_20-065-078-

C221_SanPatricioCounty

Activity Title: Flood and Drainage Facilities

Activity Type:

Rehabilitation/reconstruction of a public improvement

Project Number:

0006

Projected Start Date:

02/03/2020

Project Draw Block by HUD:

Not Blocked

Activity Draw Block by HUD:

Not Blocked

Block Drawdown By Grantee:

Not Blocked

National Objective:

Low/Mod: Benefit to low- and moderate-income persons/families

Activity Status:

Under Way

Project Title:

Local Infrastructure Program

Projected End Date:

04/30/2022

Project Draw Block Date by HUD:

08/18/2024 by Denise Hall

Activity Draw Block Date by HUD:

08/18/2024 by Denise Hall

Total Budget:

Grant Number Total Budget Most Impacted and Distressed Budget

B-17-DM-48-0001 \$ 2,037,215.00 \$ 2,037,215.00

B-18-DP-48-0001 \$ 0.00 \$ 0.00

<u>Total:</u> **\$ 2,037,215.00 \$ 2,037,215.00**

Other Funds: \$ 0.00

Total: \$ 2,037,215.00

Benefit Report Type:

Area Benefit (Census)

Proposed Beneficiaries Total Low Mod Low/Mod%

of Persons 1870 1190 63.64

Proposed Accomplishments

of Linear feet of Public Improvement

11184

LMI%: 45.78

Proposed budgets for organizations carrying out Activity:



San Patricio County Unknown \$ 2,037,215.00

Location Description:

Construction shall take place in San Patricio County at Rancho Chico Site 1 5th St, Rancho Chico Site 2 Gonzalez St, Rancho Chico Site 3 Mary's St., Rancho Chico Site 4 Naranjo St., Rancho Chico Site 5 Villarreal St., Rancho Chico Site 6 Antonia St, Taft SW Site 1 Wilburn St., Taft SW Bravo St. Site 2, Taft SW Site 3 Bravo St., Taft SW Dolores St. Site 4, Taft SW Dolores St. Site 5, Taft SW Walnut St. Site 6, Taft SW Pecan St. Site 7, Taft SW Peach St. Site 8 and Taft SW Rubio St. Site 9.

Activity Description:

San Patricio County shall replace storm sewer culverts, regrade roadside ditches, install outfall ditches with associated pavement repair, and complete associated appurtenances. These activities will meet low to moderate income national objective.

Environmental Assessment: UNDERWAY

Environmental Reviews: None

Activity Attributes: None



Grantee Activity Number: INF_HMID_LMI_20-065-080-C233_Richwood

Activity Title: Sewer Facilities

Activity Type:

Construction/reconstruction of water/sewer lines or systems

Project Number:

0006

Projected Start Date:

02/20/2020

Project Draw Block by HUD:

Not Blocked

Activity Draw Block by HUD:

Not Blocked

Block Drawdown By Grantee:

Not Blocked

National Objective:

Low/Mod: Benefit to low- and moderate-income persons/families

Activity Status:

Under Way

Project Title:

Local Infrastructure Program

Projected End Date:

04/30/2022

Project Draw Block Date by HUD:

08/18/2024 by Denise Hall

Activity Draw Block Date by HUD:

08/18/2024 by Denise Hall

Total Budget:

Grant Number Total Budget Most Impacted and Distressed Budget

B-17-DM-48-0001 \$ 603,153.00 \$ 603,153.00

B-18-DP-48-0001 \$ 0.00 \$ 0.00

<u>Total:</u> \$ 603,153.00 \$ 603,153.00

Other Funds: \$ 0.00

Total: \$ 603,153.00

Benefit Report Type:

Area Benefit (Census)

Proposed Beneficiaries Total Low Mod Low/Mod%

of Persons 95 68 71.58

Proposed Accomplishments Total

of Linear feet of Public Improvement 2816

LMI%: 30.79

Proposed budgets for organizations carrying out Activity:



Richwood, City of Local Government \$603,153.00

Location Description:

Construction shall take place in the City of Richwood at Easement off Briar Creek Dr. - 500 LF Southeast of Magnolia Ln. to manhole 135 LF Northwest, Easement Parallel to Briar Creek Dr. - End point of Site 1 to the manhole off Oyster Creek Dr., Quail Run Dr. - Oyster Creek Dr. to manhole 525 LF East, Easement off Quail Run Dr. - End point of Site 3 to 132 LF South, Easement parallel to Quail Run Dr. - Ending point of Site 4 to 275 LF East, Cypress Ct. - Cypress Dr. to 337 LF North and Cypress Ct. - Sycamore Dr. to 490 LF South.

Activity Description:

The City of Richwood shall replace sewer lines by pipe-bursting, manholes, and reconnections and complete associated appurtenances. These activities will meet low to moderate income national objective.

		•	
Environmental Assessment	: UNDERWAY		
Environmental Reviews:	None		
Activity Attributes:	None		
Activity Supporting Documents:		None	



Grantee Activity Number: INF_HMID_LMI_20-065-081-C234_Wharton

Activity Title: Flood and Drainage Facilities

Activity Type:

Rehabilitation/reconstruction of a public improvement

Project Number:

0006

Projected Start Date:

02/26/2020

Project Draw Block by HUD:

Not Blocked

Activity Draw Block by HUD:

Not Blocked

Block Drawdown By Grantee:

Not Blocked

National Objective:

Low/Mod: Benefit to low- and moderate-income persons/families

Activity Status:

Under Way

Project Title:

Local Infrastructure Program

Projected End Date:

04/30/2022

Project Draw Block Date by HUD:

08/18/2024 by Denise Hall

Activity Draw Block Date by HUD:

08/18/2024 by Denise Hall

Total Budget:

Grant Number Total Budget Most Impacted and Distressed Budget

B-17-DM-48-0001 \$ 1,651,067.00 \$ 1,651,067.00

B-18-DP-48-0001 \$ 0.00 \$ 0.00

Total: \$ 1,651,067.00 \$ 1,651,067.00

Other Funds: \$ 0.00

Total: \$ 1,651,067.00

Benefit Report Type:

Area Benefit (Census)

Proposed Beneficiaries Total Low Mod Low/Mod%

of Persons 1081 674 62.35

Proposed Accomplishments

of Linear feet of Public Improvement

9777

LMI%: 51.91

Proposed budgets for organizations carrying out Activity:



Wharton Local Government \$1,651,067.00

Location Description:

Construction shall take place in the City of Wharton at SH 60, Armstrong Street, FM 102, SH 60, FM 102, N. Walnut Street, N. Bell Street and Speed Street.

Activity Description:

The City of Wharton shall replace storm sewer culverts, regrade roadside ditches, install outfall ditches with associated pavement repair, and complete associated appurtenances. These activities will meet low to moderate income national objective.

Environmental Assessment: UNDERWAY

Environmental Reviews: None

Activity Attributes: None



Grantee Activity Number: INF_HMID_LMI_20-065-082-

C235_PattonVillage

Activity Title: Street Improvements

Activity Type:

Construction/reconstruction of streets

Project Number:

0006

Projected Start Date:

02/10/2020

Project Draw Block by HUD:

Not Blocked

Activity Draw Block by HUD:

Not Blocked

Block Drawdown By Grantee:

Not Blocked

National Objective:

Low/Mod: Benefit to low- and moderate-income persons/families

Activity Status:

Under Way

Project Title:

Local Infrastructure Program

Projected End Date:

04/30/2022

Project Draw Block Date by HUD:

08/18/2024 by Denise Hall

Activity Draw Block Date by HUD:

08/18/2024 by Denise Hall

Total Budget:

Grant Number Total Budget Most Impacted and Distressed Budget

B-17-DM-48-0001 \$ 473,136.00 \$ 473,136.00

B-18-DP-48-0001 \$ 0.00 \$ 0.00

<u>Total:</u> **\$ 473,136.00 \$ 473,136.00**

Other Funds: \$ 0.00

Total: \$ 473,136.00

Benefit Report Type:

Area Benefit (Census)

Proposed Beneficiaries Total Low Mod Low/Mod%

of Persons 1925 1365 70.91

Proposed Accomplishments

of Linear feet of Public Improvement

6702

LMI%: 44.36

Proposed budgets for organizations carrying out Activity:



Patton Village, City of Local Government \$473,136.00

Location Description:

Construction shall take place in the City of Patton Village at 1st Street, Twin Oaks Road, Nomie, Poole Street, Smith Street, Riley Road and Popham/Popha Road.

Activity Description:

The City of Patton Village shall repair and reconstruct the driving surface, sub-grade, and road base by milling, applying asphalt, and striping of several streets with incidental repairs to roadside ditches located city-wide and shall complete all associated appurtenances. These activities will meet low to moderate income national objective.

Environmental Assessment: UNDERWAY

Environmental Reviews: None

Activity Attributes: None



Grantee Activity Number: INF_HMID_LMI_20-065-083-C236_TexasCity

Activity Title: Flood and Drainage Facilities

Activity Type:

Rehabilitation/reconstruction of a public improvement

Project Number:

0006

Projected Start Date:

02/05/2020

Project Draw Block by HUD:

Not Blocked

Activity Draw Block by HUD:

Not Blocked

Block Drawdown By Grantee:

Not Blocked

National Objective:

Low/Mod: Benefit to low- and moderate-income persons/families

Activity Status:

Under Way

Project Title:

Local Infrastructure Program

Projected End Date:

04/30/2022

Project Draw Block Date by HUD:

08/18/2024 by Denise Hall

Activity Draw Block Date by HUD:

08/18/2024 by Denise Hall

Total Budget:

Grant Number Total Budget Most Impacted and Distressed Budget

B-17-DM-48-0001 \$ 2,211,686.00 \$ 2,211,686.00

B-18-DP-48-0001 \$ 0.00 \$ 0.00

<u>Total:</u> **\$ 2,211,686.00 \$ 2,211,686.00**

Other Funds: \$ 0.00

Total: \$ 2,211,686.00

Benefit Report Type:

Area Benefit (Census)

Proposed Beneficiaries Total Low Mod Low/Mod%

of Persons 108 69 63.89

Proposed Accomplishments

of Linear feet of Public Improvement

2600

LMI%: 81.55

Proposed budgets for organizations carrying out Activity:



Texas City Unknown \$ 2,211,686.00

Location Description:

Construction shall take place in the City of Texas City at the Texas Avenue Drainage Improvements.

Activity Description:

The City of Texas City shall install storm sewer culverts, sidewalks, a wheel chair ramp, and two large storm manholes; make associated pavement repairs; and complete associated appurtenances. These activities will meet low to moderate income national objective.

Environmental Assessment: UNDERWAY

Environmental Reviews: None

Activity Attributes: None



Grantee Activity Number: INF_HMID_LMI_20-065-084-C243_PortNeches

Activity Title: Water Facilities

Activity Type:

Construction/reconstruction of water/sewer lines or systems

Project Number:

0006

Projected Start Date:

02/05/2020

Project Draw Block by HUD:

Not Blocked

Activity Draw Block by HUD:

Not Blocked

Block Drawdown By Grantee:

Not Blocked

National Objective:

Low/Mod: Benefit to low- and moderate-income persons/families

Activity Status:

Under Way

Project Title:

Local Infrastructure Program

Projected End Date:

04/30/2022

Project Draw Block Date by HUD:

08/18/2024 by Denise Hall

Activity Draw Block Date by HUD:

08/18/2024 by Denise Hall

Total Budget:

Grant Number Total Budget Most Impacted and Distressed Budget

B-17-DM-48-0001 \$ 2,965,952.56 \$ 2,965,952.56

B-18-DP-48-0001 \$ 0.00 \$ 0.00

Total: \$2,965,952.56 \$2,965,952.56

Other Funds: \$ 0.00

Total: \$ 2,965,952.56

Benefit Report Type:

Area Benefit (Survey)

Proposed Beneficiaries Total Low Mod Low/Mod%

of Persons 3282 1708 52.04

Proposed Accomplishments Total

of Linear feet of Public Improvement 10000

of public facilities



Proposed budgets for organizations carrying out Activity:

Responsible Organization

Organization Type

Proposed Budget

Port Neches Unknown \$ 2,965,952.56

Location Description:

Construction shall take place in the City of Port Neches at Water Tower #2 - 2310 Magnolia Port Neches, Texas, Easement along DD#7 Drainage Channel - DD#7 - Easement North of Twin City Hwy and Little Abbeyville - Georgia Avenue and Mockingbird Lane to Alabama Avenue and Hogaboom Road.

Activity Description:

The City of Port Neches shall demolish and remove the existing 250,000-gal water tower; install a new 300,000-gal elevated water tower with mixing system, piping, and electrical components and complete associated appurtenances. Subrecipient shall replace existing water lines and install 10" water lines by open cut, construct 600 LF of 10" water line by boring, connect new water lines to existing lines, install gate valves and fire hydrants and complete associated appurtenances. These activities will meet low to moderate income national objective.

Environmental Assessment: COMPLETED

Environmental Reviews: None

Activity Attributes: None

Activity Supporting Documents:

Document Port Neches Survey Summary.pdf



Grantee Activity Number: INF_HMID_LMI_20-065-086-C247_Ingleside

Activity Title: Flood and Drainage Facilities

Activity Type:

Rehabilitation/reconstruction of a public improvement

Project Number:

0006

Projected Start Date:

02/05/2020

Project Draw Block by HUD:

Not Blocked

Activity Draw Block by HUD:

Not Blocked

Block Drawdown By Grantee:

Not Blocked

National Objective:

Low/Mod: Benefit to low- and moderate-income persons/families

Activity Status:

Under Way

Project Title:

Local Infrastructure Program

Projected End Date:

04/30/2022

Project Draw Block Date by HUD:

08/18/2024 by Denise Hall

Activity Draw Block Date by HUD:

08/18/2024 by Denise Hall

Total Budget:

Grant Number Total Budget Most Impacted and Distressed Budget

B-17-DM-48-0001 \$ 1,956,296.00 \$ 1,956,296.00

B-18-DP-48-0001 \$ 0.00 \$ 0.00

<u>Total:</u> **\$ 1,956,296.00 \$ 1,956,296.00**

Other Funds: \$ 0.00

Total: \$ 1,956,296.00

Benefit Report Type:

Area Benefit (Census)

Proposed Beneficiaries Total Low Mod Low/Mod%

of Persons 453 290 64.02

Proposed Accomplishments Total

of Elevated Structures

Activity funds eligible for DREF (Ike Only)

of cable feet of public utility

of Linear miles of Public Improvement

of Linear feet of Public Improvement 7645

LMI%: 14.94



Proposed budgets for organizations carrying out Activity:

None

Responsible OrganizationOrganization TypeProposed BudgetInglesideLocal Government\$ 1,956,296.00

Location Description:

Construction shall take place in the City of Ingleside at Humble Street, Amarillo Street, Waco Street and Emory Bellard Drive.

Activity Description:

Environmental Reviews:

The City of Ingleside shall replace storm sewer culverts, regrade roadside ditches, install outfall ditches with associated pavement repair, and complete associated appurtenances. These activities will meet low to moderate income national objective.

Environmental Assessment: UNDERWAY

Activity Attributes: None



Grantee Activity Number: INF_HMID_LMI_20-065-087-

C248 TylerCounty SF

Activity Title: Sewer Facilities

Activity Type:

Construction/reconstruction of water/sewer lines or systems

Project Number:

0006

Projected Start Date:

03/02/2020

Project Draw Block by HUD:

Not Blocked

Activity Draw Block by HUD:

Not Blocked

Block Drawdown By Grantee:

Not Blocked

National Objective:

Low/Mod: Benefit to low- and moderate-income persons/families

Activity Status:

Under Way

Project Title:

Local Infrastructure Program

Projected End Date:

05/30/2022

Project Draw Block Date by HUD:

08/18/2024 by Denise Hall

Activity Draw Block Date by HUD:

08/18/2024 by Denise Hall

Total Budget:

Grant Number Total Budget Most Impacted and Distressed Budget

B-17-DM-48-0001 \$ 103,137.50 \$ 103,137.50

B-18-DP-48-0001 \$ 0.00 \$ 0.00

<u>Total:</u> **\$ 103,137.50 \$ 103,137.50**

Other Funds: \$ 0.00

Total: \$ 103,137.50

Benefit Report Type:

Area Benefit (Census)

Proposed Beneficiaries Total Low Mod Low/Mod%

of Persons 66 52 78.79

Proposed Accomplishments

of Linear feet of Public Improvement

1290

LMI%: 70.65

Proposed budgets for organizations carrying out Activity:



Tyler County Unknown \$103,137.50

Location Description:

Construction shall take place in Tyler County along W. Live Oak Street, along S. Reid Street and Along Johnson Street.

Activity Description:

Tyler County shall rehabilitate sanitary sewer line and manholes, replace manholes, reconnect sewer service taps, remove and replace sewer main line cleanout, and complete associated appurtenances. These activities will meet low to moderate income national objective.

Environmental Assessment: UNDERWAY

Environmental Reviews: None

Activity Attributes: None



Grantee Activity Number: INF_HMID_LMI_20-065-087-

C248_TylerCounty_SI

Activity Title: Street Improvements

Activity Type:

Construction/reconstruction of streets

Project Number:

0006

Projected Start Date:

03/02/2020

Project Draw Block by HUD:

Not Blocked

Activity Draw Block by HUD:

Not Blocked

Block Drawdown By Grantee:

Not Blocked

National Objective:

Low/Mod: Benefit to low- and moderate-income persons/families

Activity Status:

Under Way

Project Title:

Local Infrastructure Program

Projected End Date:

05/30/2022

Project Draw Block Date by HUD:

08/18/2024 by Denise Hall

Activity Draw Block Date by HUD:

08/18/2024 by Denise Hall

Total Budget:

Grant Number Total Budget Most Impacted and Distressed Budget

B-17-DM-48-0001 \$ 249,302.00 \$ 249,302.00

B-18-DP-48-0001 \$ 0.00 \$ 0.00

<u>Total:</u> **\$ 249,302.00 \$ 249,302.00**

Other Funds: \$ 0.00

Total: \$ 249,302.00

Benefit Report Type:

Area Benefit (Census)

Proposed Beneficiaries Total Low Mod Low/Mod%

of Persons 66 57 86.36

Proposed Accomplishments

of Linear feet of Public Improvement

5600

LMI%: 25.67

Proposed budgets for organizations carrying out Activity:



Tyler County Unknown \$249,302.00

Location Description:

Construction shall take place in Tyler County at 16th Street, 17th Street, 19th Street and Lakeview Circle.

Activity Description:

Tyler County shall repair and reconstruct the driving surface, subgrade, and road base by milling, applying asphalt, and striping of several streets with incidental repairs to roadside ditches, and complete all associated appurtenances. These activities will meet low to moderate income national objective.

Environmental Assessment: UNDERWAY

Environmental Reviews: None

Activity Attributes: None



Grantee Activity Number: INF_HMID_LMI_20-065-087-

C248 TylerCounty WF

Activity Title: Water Facilities

Activity Type:

Construction/reconstruction of water/sewer lines or systems

Project Number:

0006

Projected Start Date:

03/02/2020

Project Draw Block by HUD:

Not Blocked

Activity Draw Block by HUD:

Not Blocked

Block Drawdown By Grantee:

Not Blocked

National Objective:

Low/Mod: Benefit to low- and moderate-income persons/families

Activity Status:

Under Way

Project Title:

Local Infrastructure Program

Projected End Date:

05/30/2022

Project Draw Block Date by HUD:

08/18/2024 by Denise Hall

Activity Draw Block Date by HUD:

08/18/2024 by Denise Hall

Total Budget:

Grant Number Total Budget Most Impacted and Distressed Budget

B-17-DM-48-0001 \$ 214,500.00 \$ 214,500.00

B-18-DP-48-0001 \$ 0.00 \$ 0.00

<u>Total:</u> **\$ 214,500.00 \$ 214,500.00**

Other Funds: \$ 0.00

Total: \$ 214,500.00

Benefit Report Type:

Area Benefit (Census)

Proposed Beneficiaries Total Low Mod Low/Mod%

of Persons 1480 945 63.85

Proposed Accomplishments

of Linear feet of Public Improvement

41600

LMI%: 55.33

Proposed budgets for organizations carrying out Activity:



Tyler County Unknown \$214,500.00

Location Description:

Construction shall take place in Tyler County at FM 256.

Activity Description:

Tyler County shall construct an interconnecting water main and complete associated appurtenances. These activities will meet low to moderate income national objective.

Environmental Assessment: UNDERWAY

Environmental Reviews: None

Activity Attributes: None



Grantee Activity Number: INF_HMID_LMI_20-065-088-C249_SourLake_SF

Activity Title: Sewer Facilities

Activity Type:

Construction/reconstruction of water/sewer lines or systems

Project Number:

0006

Projected Start Date:

02/14/2020

Project Draw Block by HUD:

Not Blocked

Activity Draw Block by HUD:

Not Blocked

Block Drawdown By Grantee:

Not Blocked

National Objective:

Low/Mod: Benefit to low- and moderate-income persons/families

Activity Status:

Under Way

Project Title:

Local Infrastructure Program

Projected End Date:

04/30/2022

Project Draw Block Date by HUD:

08/18/2024 by Denise Hall

Activity Draw Block Date by HUD:

08/18/2024 by Denise Hall

Total Budget:

Grant Number Total Budget Most Impacted and Distressed Budget

B-17-DM-48-0001 \$ 1,934,762.96 \$ 1,934,762.96

B-18-DP-48-0001 \$ 0.00 \$ 0.00

Total: \$ 1,934,762.96 \$ 1,934,762.96

Other Funds: \$ 0.00

Total: \$ 1,934,762.96

Benefit Report Type:

Area Benefit (Census)

Proposed Beneficiaries Total Low Mod Low/Mod%

of Persons 1906 983 51.57

Proposed Accomplishments Total

of public facilities 1

LMI%: 35.82

Proposed budgets for organizations carrying out Activity:



Sour Lake Unknown \$1,934,762.96

Location Description:

Construction shall take place in the City of Sour Lake at City Wastewater Treatment Plant.

Activity Description:

The City of Sour Lake shall construct a 3.5-million-gallon earthen wet-weather flow-storage basin with concrete lining; install a floating aerator; construct a bypass return pump station; replace piping; construct an electrical and control system, security fencing, and access driveway; and complete associated appurtenances. These activities will meet low to moderate income national objective.

Environmental Assessment	: UNDERWAY		
Environmental Reviews:	None		
Activity Attributes:	None		
Activity Supporting Documents:		None	



Grantee Activity Number: INF_HMID_LMI_20-065-088-C249_SourLake_SI

Activity Title: Street Improvements

Activity Type:

Construction/reconstruction of streets

Project Number:

0006

Projected Start Date:

02/14/2020

Project Draw Block by HUD:

Not Blocked

Activity Draw Block by HUD:

Not Blocked

Block Drawdown By Grantee:

Not Blocked

National Objective:

Low/Mod: Benefit to low- and moderate-income persons/families

Activity Status:

Under Way

Project Title:

Local Infrastructure Program

Projected End Date:

04/30/2022

Project Draw Block Date by HUD:

08/18/2024 by Denise Hall

Activity Draw Block Date by HUD:

08/18/2024 by Denise Hall

Total Budget:

Grant Number Total Budget Most Impacted and Distressed Budget

B-17-DM-48-0001 \$ 235,560.59 \$ 235,560.59

B-18-DP-48-0001 \$ 0.00 \$ 0.00

Total: \$ 235,560.59 \$ 235,560.59

Other Funds: \$ 0.00

Total: \$ 235,560.59

Benefit Report Type:

of Linear feet of Public Improvement

Area Benefit (Census)

Proposed Beneficiaries Total Low Mod Low/Mod%

of Persons 60 34 56.67

Proposed Accomplishments Total

LMI%: 31.92

4500

Proposed budgets for organizations carrying out Activity:



Sour Lake Unknown \$ 235,560.59

Location Description:

Construction shall take place in the City of Sour Lake at Mowbray Street, Lee Street and Attaway Road.

Activity Description:

The City of Sour Lake shall repair and reconstruct the driving surface, sub-grade, and road base by milling, applying asphalt, and striping of several streets with incidental repairs to roadside and shall complete all associated appurtenances. These activities will meet low to moderate income national objective.

Environmental Assessment: UNDERWAY

Environmental Reviews: None

Activity Attributes: None



Grantee Activity Number: INF_HMID_LMI_20-065-090-C252_Rockport

Activity Title: Flood and Drainage Facilities

Activity Type:

Rehabilitation/reconstruction of a public improvement

Project Number:

0006

Projected Start Date:

01/21/2020

Project Draw Block by HUD:

Not Blocked

Activity Draw Block by HUD:

Not Blocked

Block Drawdown By Grantee:

Not Blocked

National Objective:

Low/Mod: Benefit to low- and moderate-income persons/families

Activity Status:

Under Way

Project Title:

Local Infrastructure Program

Projected End Date:

04/30/2022

Project Draw Block Date by HUD:

08/18/2024 by Denise Hall

Activity Draw Block Date by HUD:

08/18/2024 by Denise Hall

Total Budget:

Grant Number Total Budget Most Impacted and Distressed Budget

B-17-DM-48-0001 \$ 6,156,435.00 \$ 6,156,435.00

B-18-DP-48-0001 \$ 0.00 \$ 0.00

Total: \$6,156,435.00 \$6,156,435.00

Other Funds: \$ 0.00

Total: \$ 6,156,435.00

Benefit Report Type:

Area Benefit (Census)

Proposed Beneficiaries Total Low Mod Low/Mod%

of Persons 5565 3627 65.18

Proposed Accomplishments

of Linear feet of Public Improvement

10450

LMI%: 46.38

Proposed budgets for organizations carrying out Activity:



Rockport Local Government \$ 6,156,435.00

Location Description:

Construction shall take place in the City of Rockport at Market Street, Hackberry Street, Sabinal Street, Ann Street, Orleans Street, Laurel Street and Magnolia Street.

Activity Description:

The City of Rockport shall replace storm sewer culverts; regrade roadside ditches; install outfall ditches, manholes, and junction boxes with associated pavement repair; and complete associated appurtenances. These activities will meet low to moderate income national objective.

Environmental Assessment: UNDERWAY

Environmental Reviews: None

Activity Attributes: None



Grantee Activity Number: INF_HMID_LMI_20-065-091-

C254_NuecesCounty_PF

Activity Title: Public Facilities

Activity Type:

Rehabilitation/reconstruction of public facilities

Project Number:

0006

Projected Start Date:

03/03/2020

Project Draw Block by HUD:

Not Blocked

Activity Draw Block by HUD:

Not Blocked

Block Drawdown By Grantee:

Not Blocked

National Objective:

Low/Mod: Benefit to low- and moderate-income persons/families

Activity Status:

Under Way

Project Title:

Local Infrastructure Program

Projected End Date:

05/31/2022

Project Draw Block Date by HUD:

08/18/2024 by Denise Hall

Activity Draw Block Date by HUD:

08/18/2024 by Denise Hall

Total Budget:

Grant Number Total Budget Most Impacted and Distressed Budget

B-17-DM-48-0001 \$ 385,067.00 \$ 385,067.00

B-18-DP-48-0001 \$ 0.00 \$ 0.00

<u>Total:</u> **\$ 385,067.00 \$ 385,067.00**

Other Funds: \$ 0.00

Total: \$ 385,067.00

Benefit Report Type:

Area Benefit (Census)

Proposed Beneficiaries Total Low Mod Low/Mod%

of Persons 11515 6645 57.71

Proposed Accomplishments Total

of public facilities 1

LMI%: 55.64

Proposed budgets for organizations carrying out Activity:



Nueces County Unknown \$385,067.00

Location Description:

Construction shall take place in Nueces County at Nueces County Emergency Notification Marquee Robstown, Texas.

Activity Description:

Nueces County shall replace and install a new emergency notification marquee sign designed to withstand strong winds and heavy rains and shall complete associated appurtenances. These activities will meet low to moderate income national objective.

Environmental Assessment: UNDERWAY

Environmental Reviews: None

Activity Attributes: None



Grantee Activity Number: INF_HMID_LMI_20-065-091-

C254_NuecesCounty_SI

Activity Title: Street Improvements

Activity Type:

Construction/reconstruction of streets

Project Number:

0006

Projected Start Date:

03/03/2020

Project Draw Block by HUD:

Not Blocked

Activity Draw Block by HUD:

Not Blocked

Block Drawdown By Grantee:

Not Blocked

National Objective:

Low/Mod: Benefit to low- and moderate-income persons/families

Activity Status:

Under Way

Project Title:

Local Infrastructure Program

Projected End Date:

05/31/2022

Project Draw Block Date by HUD:

08/18/2024 by Denise Hall

Activity Draw Block Date by HUD:

08/18/2024 by Denise Hall

Total Budget:

Grant Number Total Budget Most Impacted and Distressed Budget

B-17-DM-48-0001 \$ 4,259,363.59 \$ 4,259,363.59

B-18-DP-48-0001 \$ 0.00 \$ 0.00

<u>Total:</u> **\$4,259,363.59 \$4,259,363.59**

Other Funds: \$ 0.00

Total: \$ 4,259,363.59

Benefit Report Type:

Area Benefit (Census)

Proposed Beneficiaries Total Low Mod Low/Mod%

of Persons 47895 26035 54.36

Proposed Accomplishments

of Linear feet of Public Improvement

56137

LMI%: 49.49

Proposed budgets for organizations carrying out Activity:



Nueces County Unknown \$4,259,363.59

Location Description:

Construction shall take place in Nueces County at County Road 67, County Road 69, Bauer Project and County Road 77 all in Robstown, Texas.

Activity Description:

Activity Supporting Documents:

Nueces County shall repair and reconstruct the driving surface, sub-grade, and road base by milling, applying asphalt, and striping of several streets with incidental repairs to roadside ditches and shall complete all associated appurtenances. These activities will meet low to moderate income national objective.

None

Grantee Activity Number: INF HMID LMI 20-065-092-

C257 FortBendCounty ACQ

Activity Title: Acquisition General

Activity Type:

Acquisition - general

Project Number:

0006

Projected Start Date:

03/10/2020

Project Draw Block by HUD:

Not Blocked

Activity Draw Block by HUD:

Not Blocked

Block Drawdown By Grantee:

Not Blocked

National Objective:

Low/Mod: Benefit to low- and moderate-income persons/families

Activity Status:

Under Way

Project Title:

Local Infrastructure Program

Projected End Date:

05/30/2022

Project Draw Block Date by HUD:

08/18/2024 by Denise Hall

Activity Draw Block Date by HUD:

08/18/2024 by Denise Hall

Total Budget:

Grant Number Most Impacted and Distressed Budget Total Budget

B-17-DM-48-0001 \$ 4,262,381.00 \$ 4,262,381.00

B-18-DP-48-0001 \$ 0.00 \$ 0.00

Total: \$ 4,262,381.00 \$ 4,262,381.00

Other Funds: \$ 0.00

\$ 4,262,381.00 Total:

Benefit Report Type:

Direct (Households)

Proposed Beneficiaries	Total	Low	Mod	Low/Mod%
# Renter Households				0.0
# Owner Households	19		19	100.00
# of Households	19		19	100.00
# of Pormanant John Created				0.0

Proposed Accomplishments Total 19

of Singlefamily Units

of Multifamily Units



of Housing Units 19

Total acquisition compensation to owners

- # of Parcels acquired voluntarily
- # of Parcels acquired by admin settlement
- # of Parcels acquired by condemnation
- # of buildings (non-residential)
- # of Properties

Proposed budgets for organizations carrying out Activity:

Fort Bend County Local Government \$ 4,262,381.00

Location Description:

Activities shall take place in Fort Bend County. Zip Codes 77053, 77083, 77099, 77406, 77407, 77417, 77423, 77435, 77441, 77444, 77450, 77451, 77459, 77461, 77469, 77471, 77476, 77477, 77478, 77479, 77481, 77485, 77487, 77489, 77494, 77498, 77545, 77583 and 77584.

Activity Description:

Fort Bend County will provide an acquisition program for non-residential properties affected by Hurricane Harvey. Assistance will be provided to non-residential property owners who are located in a floodway or reside in a repetitive flood area and who agree to relocate to outside the floodway or a location of reduced flood risk. These activities will meet low to moderate income national objective.

Environmental Assessment: UNDERWAY

Environmental Reviews: None

Activity Attributes: None



Grantee Activity Number: INF_HMID_LMI_20-065-092-

C257_FortBendCounty_F&D

Activity Title: Flood and Drainage Facilities

Activity Type:

Rehabilitation/reconstruction of a public improvement

Project Number:

0006

Projected Start Date:

03/11/2020

Project Draw Block by HUD:

Not Blocked

Activity Draw Block by HUD:

Not Blocked

Block Drawdown By Grantee:

Not Blocked

National Objective:

Low/Mod: Benefit to low- and moderate-income persons/families

Activity Status:

Under Way

Project Title:

Local Infrastructure Program

Projected End Date:

05/31/2022

Project Draw Block Date by HUD:

08/18/2024 by Denise Hall

Activity Draw Block Date by HUD:

08/18/2024 by Denise Hall

Total Budget:

Grant Number Total Budget Most Impacted and Distressed Budget

B-17-DM-48-0001 \$ 13,060,895.00 \$ 13,060,895.00

B-18-DP-48-0001 \$ 0.00 \$ 0.00

<u>Total:</u> **\$ 13,060,895.00 \$ 13,060,895.00**

Other Funds: \$ 0.00

Total: \$ 13,060,895.00

Benefit Report Type:

Area Benefit (Census)

Proposed Beneficiaries Total Low Mod Low/Mod%

of Persons 18680 8800 47.11

Proposed Accomplishments

of Linear feet of Public Improvement

29375

LMI%: 48.06

Proposed budgets for organizations carrying out Activity:



Fort Bend County Local Government \$13,060,895.00

Location Description:

Construction shall take place in Fort Bend County at Big Creek Expansion.

Activity Description:

Fort Bend County shall widen and deepen the existing Big Creek watershed channel. These activities will meet low to moderate income national objective.

Environmental Assessment: UNDERWAY

Environmental Reviews: None

Activity Attributes: None



Grantee Activity Number: INF_HMID_LMI_20-065-093-

C261_SanJacintoCounty

Activity Title: Street Improvements

Activity Type:

Construction/reconstruction of streets

Project Number:

0006

Projected Start Date:

03/07/2020

Project Draw Block by HUD:

Not Blocked

Activity Draw Block by HUD:

Not Blocked

Block Drawdown By Grantee:

Not Blocked

National Objective:

Low/Mod: Benefit to low- and moderate-income persons/families

Activity Status:

Under Way

Project Title:

Local Infrastructure Program

Projected End Date:

04/30/2022

Project Draw Block Date by HUD:

08/18/2024 by Denise Hall

Activity Draw Block Date by HUD:

08/18/2024 by Denise Hall

Total Budget:

Grant Number Total Budget Most Impacted and Distressed Budget

B-17-DM-48-0001 \$ 1,596,139.00 \$ 1,596,139.00

B-18-DP-48-0001 \$ 0.00 \$ 0.00

<u>Total:</u> **\$ 1,596,139.00 \$ 1,596,139.00**

Other Funds: \$ 0.00

Total: \$ 1,596,139.00

Benefit Report Type:

Area Benefit (Census)

Proposed Beneficiaries Total Low Mod Low/Mod%

of Persons 394 228 57.87

Proposed Accomplishments

of Linear feet of Public Improvement

34460

LMI%: 46.37

Proposed budgets for organizations carrying out Activity:



San Jacinto County Unknown \$1,596,139.00

Location Description:

Construction shall take place in San Jacinto County at Butch Arthur Road, Ellis Lovett Road and Jenette Road.

Activity Description:

San Jacinto County shall repair and reconstruct the driving surface, sub-grade, and road base by scarifying and reshaping roadway, adding lime treatment to existing base, and installing HMAC/two-course chip seal surface; replace and install culverts; replace driveway culverts; clean and reshape ditches; install improvements at low water crossing; conduct erosion and sediment control; and complete all associated appurtenances. These activities will meet low to moderate income national objective.

Environmental Assessment	• IINDEDWAY		
Liivii Olillielitai Assessillelit	· UNDERWAT		
Environmental Reviews:	None		
Activity Attributes:	None		
Activity Supporting Documents:		None	



Grantee Activity Number: INF_HMID_LMI_20-065-094-

C262_VictoriaCounty_F&D

Activity Title: Flood and Drainage Facilities

Activity Type:

Rehabilitation/reconstruction of a public improvement

Project Number:

0006

Projected Start Date:

03/11/2020

Project Draw Block by HUD:

Not Blocked

Activity Draw Block by HUD:

Not Blocked

Block Drawdown By Grantee:

Not Blocked

National Objective:

Low/Mod: Benefit to low- and moderate-income persons/families

Activity Status:

Under Way

Project Title:

Local Infrastructure Program

Projected End Date:

04/30/2022

Project Draw Block Date by HUD:

08/18/2024 by Denise Hall

Activity Draw Block Date by HUD:

08/18/2024 by Denise Hall

Total Budget:

Grant Number Total Budget Most Impacted and Distressed Budget

B-17-DM-48-0001 \$ 1,796,513.24 \$ 1,796,513.24

B-18-DP-48-0001 \$ 0.00 \$ 0.00

<u>Total:</u> **\$ 1,796,513.24 \$ 1,796,513.24**

Other Funds: \$ 0.00

Total: \$ 1,796,513.24

Benefit Report Type:

Area Benefit (Census)

Proposed Beneficiaries Total Low Mod Low/Mod%

of Persons 640 414 64.69

Proposed Accomplishments

of Linear feet of Public Improvement

49565

LMI%: 23.88

Proposed budgets for organizations carrying out Activity:



Victoria County Unknown \$1,796,513.24

Location Description:

Construction shall take place in Victoria County at Broadway Street, McFaddin Street, Commerce Street, Drainage Ditch 75 LF NW of Commerce Street, Drainage Ditch 75 LF NW of HWY 87, Preston Street, Drainage Ditch 100 LF NE of HWY 616, Drainage Ditch 150 LF NE of HWY 616, Drainage Ditch 200 LF NW of HWY 87, Houston Street, Ninemile Creek, Drainage Ditch 175 LF NE of Commerce Street, South Shepley Street/HWY 185, Deibel Drive and Nursery Road.

Activity Description:

Victoria County shall clean, elevate, and excavate drainage ditches; install storm sewer pipe; replace culverts, with incidental street improvements; and complete associated appurtenances. And shall clean and excavate drainage ditches, remove and replace driveway culverts, and complete associated appurtenances. These activities will meet low to moderate income national objective.

Environmental Assessment	: UNDERWAY		
Environmental Reviews:	None		
Activity Attributes:	None		
Activity Supporting Documents:		None	



Grantee Activity Number: INF_HMID_LMI_20-065-094-

C262_VictoriaCounty_SI

Activity Title: Street Improvements

Activity Type:

Construction/reconstruction of streets

Project Number:

0006

Projected Start Date:

03/11/2020

Project Draw Block by HUD:

Not Blocked

Activity Draw Block by HUD:

Not Blocked

Block Drawdown By Grantee:

Not Blocked

National Objective:

Low/Mod: Benefit to low- and moderate-income persons/families

Activity Status:

Under Way

Project Title:

Local Infrastructure Program

Projected End Date:

04/30/2022

Project Draw Block Date by HUD:

08/18/2024 by Denise Hall

Activity Draw Block Date by HUD:

08/18/2024 by Denise Hall

Total Budget:

Grant Number Total Budget Most Impacted and Distressed Budget

B-17-DM-48-0001 \$ 1,192,575.52 \$ 1,192,575.52

B-18-DP-48-0001 \$ 0.00 \$ 0.00

<u>Total:</u> **\$ 1,192,575.52 \$ 1,192,575.52**

Other Funds: \$ 0.00

Total: \$ 1,192,575.52

Benefit Report Type:

Area Benefit (Census)

Proposed Beneficiaries Total Low Mod Low/Mod%

of Persons 64 37 57.81

Proposed Accomplishments

of Targeted Section 3 Labor Hours

of Section 3 Labor Hours

of Total Labor Hours

Activity funds eligible for DREF (Ike Only)

of Linear miles of Public Improvement

Total



LMI%: 37.83

Proposed budgets for organizations carrying out Activity:

Responsible Organization Organization Type Proposed Budget

Victoria County Unknown \$1,192,575.52

Location Description:

Construction shall take place in Victoria County at Minatre Road, Hiller Road, Road, Gin Road, Leita Road 1, Leita Road 2, and Midway Road.

Activity Description:

Victoria County shall increase road elevations, rebuild with a crown, and complete associated appurtenances. These activities will meet low to moderate income national objective.

Environmental Assessment: UNDERWAY

Environmental Reviews: None

Activity Attributes: None



Grantee Activity Number: INF_HMID_LMI_20-065-095-

C264_LibertyCounty

Activity Title: Street Improvements

Activity Type:

Construction/reconstruction of streets

Project Number:

0006

Projected Start Date:

02/25/2020

Project Draw Block by HUD:

Not Blocked

Activity Draw Block by HUD:

Not Blocked

Block Drawdown By Grantee:

Not Blocked

National Objective:

Low/Mod: Benefit to low- and moderate-income persons/families

Activity Status:

Under Way

Project Title:

Local Infrastructure Program

Projected End Date:

04/30/2022

Project Draw Block Date by HUD:

08/18/2024 by Denise Hall

Activity Draw Block Date by HUD:

08/18/2024 by Denise Hall

Total Budget:

Grant Number Total Budget Most Impacted and Distressed Budget

B-17-DM-48-0001 \$ 4,822,272.00 \$ 4,822,272.00

B-18-DP-48-0001 \$ 0.00 \$ 0.00

<u>Total:</u> **\$4,822,272.00 \$4,822,272.00**

Other Funds: \$ 0.00

Total: \$ 4,822,272.00

Benefit Report Type:

Area Benefit (Census)

Proposed Beneficiaries Total Low Mod Low/Mod%

of Persons 1453 823 56.64

Proposed Accomplishments

of Linear feet of Public Improvement

93270

LMI%: 43.65

Proposed budgets for organizations carrying out Activity:



Liberty, County of Local Government \$4,822,272.00

Location Description:

Construction shall take place in Liberty County at CR 401, CR 2071, CR 2174, CR 2050, CR 2850, CR 2132, CR 373, CR 3731, CR 3709, CR 3737, CR 3732, CR 3707, CR 4801, CR 4882 N, CR 4882 S, CR 487, CR 4876 and CR 2176.

Activity Description:

Liberty County shall repair and reconstruct the driving surface, sub-grade, and road base by milling, applying asphalt, and striping of several streets with incidental repairs to roadside ditches located city-wide and shall complete associated appurtenances. These activities will meet low to moderate income national objective.

Environmental Assessment	: UNDERWAY		
Environmental Reviews:	None		
Activity Attributes:	None		
Activity Supporting Documents:		None	



Grantee Activity Number: INF_HMID_LMI_20-065-097-C269_Taft

Activity Title: Street Improvements

Activity Type:

Construction/reconstruction of streets

Project Number:

0006

Projected Start Date:

04/30/2020

Project Draw Block by HUD:

Not Blocked

Activity Draw Block by HUD:

Not Blocked

Block Drawdown By Grantee:

Not Blocked

National Objective:

Low/Mod: Benefit to low- and moderate-income persons/families

Activity Status:

Under Way

Project Title:

Local Infrastructure Program

Projected End Date:

05/31/2022

Project Draw Block Date by HUD:

08/18/2024 by Denise Hall

Activity Draw Block Date by HUD:

08/18/2024 by Denise Hall

Total Budget:

Grant Number Total Budget Most Impacted and Distressed Budget

B-17-DM-48-0001 \$ 283,664.00 \$ 283,664.00

B-18-DP-48-0001 \$ 0.00 \$ 0.00

<u>Total:</u> **\$ 283,664.00 \$ 283,664.00**

Other Funds: \$ 0.00

Total: \$ 283,664.00

Benefit Report Type:

Area Benefit (Census)

Proposed Beneficiaries Total Low Mod Low/Mod%

of Persons 1165 730 62.66

Proposed Accomplishments

of Linear feet of Public Improvement

5000

LMI%: 44.81

Proposed budgets for organizations carrying out Activity:



TAFT, CITY OF Local Government \$283,664.00

Location Description:

Construction shall take place in the City of Taft at 1st Street, 2nd Street, 3rd Street and Walnut Street.

Activity Description:

The City of Taft shall repair and reconstruct the driving surface, sub-grade, and road base by milling, applying asphalt, and striping of several streets with incidental repairs to roadside ditches located city-wide and shall complete all associated appurtenances. These activities will meet low to moderate income national objective.

Environmental Assessment: UNDERWAY

Environmental Reviews: None

Activity Attributes: None



Grantee Activity Number: INF_HMID_LMI_20-065-098-

C270_AransasCounty_F&D

Activity Title: Flood and Drainage

Activity Type:

Rehabilitation/reconstruction of a public improvement

Project Number:

0006

Projected Start Date:

06/23/2020

Project Draw Block by HUD:

Not Blocked

Activity Draw Block by HUD:

Not Blocked

Block Drawdown By Grantee:

Not Blocked

National Objective:

Low/Mod: Benefit to low- and moderate-income persons/families

Activity Status:

Under Way

Project Title:

Local Infrastructure Program

Projected End Date:

08/31/2022

Project Draw Block Date by HUD:

08/18/2024 by Denise Hall

Activity Draw Block Date by HUD:

08/18/2024 by Denise Hall

Total Budget:

Grant Number Total Budget Most Impacted and Distressed Budget

B-17-DM-48-0001 \$ 20,049,154.00 \$ 20,049,154.00

B-18-DP-48-0001 \$ 0.00 \$ 0.00

<u>Total:</u> **\$20,049,154.00 \$20,049,154.00**

Other Funds: \$ 0.00

Total: \$ 20,049,154.00

Benefit Report Type:

Area Benefit (Census)

Proposed Beneficiaries Total Low Mod Low/Mod%

of Persons 7058 3732 52.88

Proposed Accomplishments

of Targeted Section 3 Labor Hours

of Section 3 Labor Hours

of Total Labor Hours

of Elevated Structures

Activity funds eligible for DREF (Ike Only)

Total



of cable feet of public utility

of Linear miles of Public Improvement

of Linear feet of Public Improvement 115045

LMI%: 33.48

Proposed budgets for organizations carrying out Activity:

Responsible Organization

Organization Type

Proposed Budget

Aransas, County Of

Local Government

\$ 20,049,154.00

Location Description:

Construction shall take place in Aransas County at E. Linden Street, FM 2165 (Pearl St.) Culvert, Maple Street, Ruby Allen Ditch, Traylor Ditch (Traylor Ave.), Traylor Ruby Allen Ditch Interconnect, Traylor Ditch Culvert #1, A-1 Hill Road, Sawyer Lane, Jocelyn Road, Murphy Road, Armstrong Road, Smith Road, Johnson Road, Holden Road, Kirby Road, FM 1069 Culvert #1-5, Mack Road, S. Walker Road, Lee Road #1, Lee Road #2, Shaver Road, Mohawk Avenue, Rodeo Drive, Arena Road, Longoria Road, Rabbit Run Road, Adolfo Road Channel, Banty Lane, Jacoby Lane, and Railroad Culvert.

Activity Description:

Aransas County shall install new storm sewer pipe; replace storm sewer culverts; regrade roadside ditches; install outfall ditches and inlet boxes; provide fill and embankment work, topsoil, and associated pavement repair; and complete all associated appurtenances. These activities will meet low to moderate income national objective.

Environmental Assessment: UNDERWAY

Environmental Reviews: None

Activity Attributes: None



Grantee Activity Number: INF_HMID_LMI_20-065-098-

C270_AransasCounty_SI

Activity Title: Street Improvements

Activity Type:

Construction/reconstruction of streets

Project Number:

0006

Projected Start Date:

06/23/2020

Project Draw Block by HUD:

Not Blocked

Activity Draw Block by HUD:

Not Blocked

Block Drawdown By Grantee:

Not Blocked

National Objective:

Low/Mod: Benefit to low- and moderate-income persons/families

Activity Status:

Under Way

Project Title:

Local Infrastructure Program

Projected End Date:

08/31/2022

Project Draw Block Date by HUD:

08/18/2024 by Denise Hall

Activity Draw Block Date by HUD:

08/18/2024 by Denise Hall

Total Budget:

Grant Number Total Budget Most Impacted and Distressed Budget

B-17-DM-48-0001 \$ 17,704,320.00 \$ 17,704,320.00

B-18-DP-48-0001 \$ 0.00 \$ 0.00

<u>Total:</u> **\$ 17,704,320.00 \$ 17,704,320.00**

Other Funds: \$ 0.00

Total: \$ 17,704,320.00

Benefit Report Type:

Area Benefit (Survey)

Proposed Beneficiaries Total Low Mod Low/Mod%

of Persons 2472 1362 55.10

Proposed Accomplishments

of Linear feet of Public Improvement

93650

Proposed budgets for organizations carrying out Activity:



Aransas, County Of Local Government \$ 17,704,320.00

Location Description:

Construction shall take place in Aransas County at Copano Heights, Northview Drive, Forest Oak Lane, Palmetto Point Road, Holiday Beach Boulevard, Northwest Drive, Northside Drive, Hillcrest Drive, Mesquite Tree Drive, Southview Drive, Sherwood Drive, Charles Loop West, St. Charles Loop South, St. Charles Loop East, Rattle Snake Point Road/Lido Road, Four way stop, Outfall Channel #1, Outfall Channel #2, and Loop 1781.

Census Tract(s) 9501.00 Block Groups 1 & 3 identified for beneficiary data in Holiday Beach Drainage & Streets and Loop 1781 Drainage & Streets.

Activity Description:

Aransas County shall construct roadway base, subgrade prep, and asphalt pavement; install side drainpipe and embankment; conduct drainage excavation and pipe removal; and complete all associated appurtenances. These activities will meet low to moderate income national objective.

Environmental Assessment: UNDERWAY

Environmental Reviews: None

Activity Attributes: None

Activity Supporting Documents:

Document Aransas County Survey Summary.pdf



Grantee Activity Number: INF_HMID_LMI_20-065-101-

C274_NewtonCounty

Activity Title: Street Improvements

Activity Type:

Construction/reconstruction of streets

Project Number:

0006

Projected Start Date:

02/26/2020

Project Draw Block by HUD:

Not Blocked

Activity Draw Block by HUD:

Not Blocked

Block Drawdown By Grantee:

Not Blocked

National Objective:

Low/Mod: Benefit to low- and moderate-income persons/families

Activity Status:

Under Way

Project Title:

Local Infrastructure Program

Projected End Date:

05/31/2022

Project Draw Block Date by HUD:

08/18/2024 by Denise Hall

Activity Draw Block Date by HUD:

08/18/2024 by Denise Hall

Total Budget:

Grant Number Total Budget Most Impacted and Distressed Budget

B-17-DM-48-0001 \$ 1,610,294.00 \$ 1,610,294.00

B-18-DP-48-0001 \$ 0.00 \$ 0.00

<u>Total:</u> **\$ 1,610,294.00 \$ 1,610,294.00**

Other Funds: \$ 0.00

Total: \$ 1,610,294.00

Benefit Report Type:

Area Benefit (Census)

Proposed Beneficiaries Total Low Mod Low/Mod%

of Persons 179 121 67.60

Proposed Accomplishments

of Linear feet of Public Improvement

26700

LMI%: 28.7

Proposed budgets for organizations carrying out Activity:



Newton County Local Government \$1,610,294.00

Location Description:

Construction shall take place in Newton County at Precinct 1 County Road 3016, Precinct 2 County Road 1022, Precinct 3 County Road 2001 and Precinct 4 County Road 4128 and County Road 4129.

Activity Description:

Newton County shall repair and reconstruct the driving surface by regrading, scarifying, and reshaping roadway sections; placing stabilization material, two-course surface treatment, and hot mix asphalt pavement; installing oil sand; regrading roadside ditches, removing and replacing driveway culverts; and completing associated appurtenances. These activities will meet low to moderate income national objective.

Environmental Assessment:	UNDERWAY		
Environmental Reviews:	None		
Activity Attributes:	lone		
Activity Supporting Documents:		None	



Grantee Activity Number: INF_HMID_LMI_20-065-102-C275_Silsbee

Activity Title: Flood and Drainage Facilities

Activity Type:

Rehabilitation/reconstruction of a public improvement

Project Number:

0006

Projected Start Date:

03/11/2020

Project Draw Block by HUD:

Not Blocked

Activity Draw Block by HUD:

Not Blocked

Block Drawdown By Grantee:

Not Blocked

National Objective:

Low/Mod: Benefit to low- and moderate-income persons/families

Activity Status:

Under Way

Project Title:

Local Infrastructure Program

Projected End Date:

05/31/2022

Project Draw Block Date by HUD:

08/18/2024 by Denise Hall

Activity Draw Block Date by HUD:

08/18/2024 by Denise Hall

Total Budget:

Grant Number Total Budget Most Impacted and Distressed Budget

B-17-DM-48-0001 \$ 718,806.38 \$ 718,806.38

B-18-DP-48-0001 \$ 0.00 \$ 0.00

<u>Total:</u> **\$718,806.38 \$718,806.38**

Other Funds: \$ 0.00

Total: \$ 718,806.38

Benefit Report Type:

Area Benefit (Census)

Proposed Beneficiaries Total Low Mod Low/Mod%

of Persons 110 57 51.82

Proposed Accomplishments

of Linear feet of Public Improvement

4900

LMI%: 41.79

Proposed budgets for organizations carrying out Activity:



Silsbee Unknown \$718,806.38

Location Description:

Construction shall take place in the City of Silsbee at Rainbow Circle, Lee Miller Road, Sunset Blvd. and Twilight Blvd.

Activity Description:

The City of Silsbee shall increase the flow capacity of existing channels by excavating, clearing, and grubbing; installing concrete linings, structural rock backfill, cement stabilized sand, and hydromulch, with associated street and culvert improvements; and completing associated appurtenances. These activities will meet low to moderate income national objective.

Environmental Assessment: UNDERWAY

Environmental Reviews: None

Activity Attributes: None



Grantee Activity Number: INF_HMID_LMI_20-065-105-C287_LaMarque

Activity Title: Flood and Drainage Facilities

Activity Type:

Rehabilitation/reconstruction of a public improvement

Project Number:

0006

Projected Start Date:

04/09/2020

Project Draw Block by HUD:

Not Blocked

Activity Draw Block by HUD:

Not Blocked

Block Drawdown By Grantee:

Not Blocked

National Objective:

Low/Mod: Benefit to low- and moderate-income persons/families

Activity Status:

Under Way

Project Title:

Local Infrastructure Program

Projected End Date:

06/30/2022

Project Draw Block Date by HUD:

08/18/2024 by Denise Hall

Activity Draw Block Date by HUD:

08/18/2024 by Denise Hall

Total Budget:

Grant Number Total Budget Most Impacted and Distressed Budget

B-17-DM-48-0001 \$ 1,447,527.00 \$ 1,447,527.00

B-18-DP-48-0001 \$ 0.00 \$ 0.00

Total: \$ 1,447,527.00 \$ 1,447,527.00

Other Funds: \$ 0.00

Total: \$ 1,447,527.00

Benefit Report Type:

Area Benefit (Census)

Proposed Beneficiaries Total Low Mod Low/Mod%

of Persons 4000 2645 66.13

Proposed Accomplishments Total

of Elevated Structures

of Linear feet of Public Improvement 7617

LMI%: 46.01



Proposed budgets for organizations carrying out Activity:

Responsible Organization

Organization Type

Proposed Budget

La Marque, City of

Local Government

\$ 1,447,527.00

Location Description:

Construction shall take place in the City of La Marque at Site 1 Cedar Dr, Site 2 Westward Ave. (West side), Site 3 Westward Ave. (East side), Site 4 Melody Dr. (North), Site 5 Melody Dr. (South), Site 6 Easement (East & South) off Westward Ave., Site 7 Easement (South & East) off Magnolia Dr., Site 8 Easement (South) off Houston Dr., Site 9 Lamar Dr./ Fannin St., Site 10 Easement (South) off Fannin and Site 11 - 16.

Activity Description:

The City of LaMarque shall replace storm sewer culverts, regrade roadside ditches, install outfall ditches with associated

pavement repair, and complete associ	ated appurtenances. These activities will meet low to moderate income national objective.
Environmental Assessment	: UNDERWAY
Environmental Reviews:	None
Activity Attributes:	None
Activity Supporting Documents:	None



Grantee Activity Number: INF_HMID_LMI_20-065-106-C288_Pearland

Activity Title: Flood and Drainage Facilities

Activity Type:

Rehabilitation/reconstruction of a public improvement

Project Number:

0006

Projected Start Date:

04/26/2020

Project Draw Block by HUD:

Not Blocked

Activity Draw Block by HUD:

Not Blocked

Block Drawdown By Grantee:

Not Blocked

National Objective:

Low/Mod: Benefit to low- and moderate-income persons/families

Activity Status:

Under Way

Project Title:

Local Infrastructure Program

Projected End Date:

05/31/2022

Project Draw Block Date by HUD:

08/18/2024 by Denise Hall

Activity Draw Block Date by HUD:

08/18/2024 by Denise Hall

Total Budget:

Grant Number Total Budget Most Impacted and Distressed Budget

B-17-DM-48-0001 \$ 2,357,154.00 \$ 2,357,154.00

B-18-DP-48-0001 \$ 0.00 \$ 0.00

Total: \$2,357,154.00 \$2,357,154.00

Other Funds: \$ 0.00

Total: \$ 2,357,154.00

Benefit Report Type:

Area Benefit (Census)

Proposed Beneficiaries Total Low Mod Low/Mod%

of Persons 3175 1480 46.61

Proposed Accomplishments Total

of Elevated Structures

of Linear feet of Public Improvement 20011

LMI%: 45.68



Proposed budgets for organizations carrying out Activity:

Responsible Organization

Organization Type

Proposed Budget

PEARLAND, CITY OF

Local Government

\$ 2,357,154.00

Location Description:

Construction shall take place in the City of Pearland at Garden Road, O'Day Road, Scott Lane and Woody Road.

Activity Description:

The City of Pearland shall replace storm sewer culverts, regrade roadside ditches, install outfall ditches with associated pavement repair, and complete associated appurtenances. These activities will meet low to moderate income national objective.

Environmental Assessment: UNDERWAY

Environmental Reviews: None

Activity Attributes: None



Grantee Activity Number: INF_HMID_LMI_20-065-107-

C294 WhartonCounty F&D

Activity Title: Flood and Drainage Facilities

Activity Type:

Rehabilitation/reconstruction of a public improvement

Project Number:

0006

Projected Start Date:

04/29/2020

Project Draw Block by HUD:

Not Blocked

Activity Draw Block by HUD:

Not Blocked

Block Drawdown By Grantee:

Not Blocked

National Objective:

Low/Mod: Benefit to low- and moderate-income persons/families

Activity Status:

Under Way

Project Title:

Local Infrastructure Program

Projected End Date:

07/31/2022

Project Draw Block Date by HUD:

08/18/2024 by Denise Hall

Activity Draw Block Date by HUD:

08/18/2024 by Denise Hall

Total Budget:

Grant Number Total Budget Most Impacted and Distressed Budget

B-17-DM-48-0001 \$ 1,400,708.00 \$ 1,400,708.00

B-18-DP-48-0001 \$ 0.00 \$ 0.00

<u>Total:</u> **\$ 1,400,708.00 \$ 1,400,708.00**

Other Funds: \$ 0.00

Total: \$ 1,400,708.00

Benefit Report Type:

Area Benefit (Census)

Proposed Beneficiaries Total Low Mod Low/Mod%

of Persons 206 111 53.88

Proposed Accomplishments Total

of Elevated Structures

of Linear feet of Public Improvement 12500

LMI%: 43.89



Proposed budgets for organizations carrying out Activity:

Responsible Organization

Organization Type

Proposed Budget

Wharton, County of

Local Government

\$ 1,400,708.00

Location Description:

Construction shall take place in Wharton County at CR 130 Diversion Channel and Lake Nette Ditch.

Activity Description:

Wharton County shall widen an existing 4,500-foot-long diversion channel, construct a new 8,000 LF diversion channel, improve existing culvert channels, and complete associated appurtenances. These activities will meet low to moderate income national objective.

Environmental Assessment: UNDERWAY

Environmental Reviews: None

Activity Attributes: None



Grantee Activity Number: INF_HMID_LMI_20-065-107-

C294 WhartonCounty SF

Activity Title: Sewer Facilities

Activity Type:

Construction/reconstruction of water/sewer lines or systems

Project Number:

0006

Projected Start Date:

04/28/2020

Project Draw Block by HUD:

Not Blocked

Activity Draw Block by HUD:

Not Blocked

Block Drawdown By Grantee:

Not Blocked

National Objective:

Low/Mod: Benefit to low- and moderate-income persons/families

Activity Status:

Under Way

Project Title:

Local Infrastructure Program

Projected End Date:

07/30/2022

Project Draw Block Date by HUD:

08/18/2024 by Denise Hall

Activity Draw Block Date by HUD:

08/18/2024 by Denise Hall

Total Budget:

Grant Number Total Budget Most Impacted and Distressed Budget

B-17-DM-48-0001 \$ 72,954.42 \$ 72,954.42

B-18-DP-48-0001 \$ 0.00 \$ 0.00

<u>Total:</u> **\$72,954.42 \$72,954.42**

Other Funds: \$ 0.00

Total: \$ 72,954.42

Benefit Report Type:

Area Benefit (Census)

Proposed Beneficiaries Total Low Mod Low/Mod%

of Persons 960 505 52.60

Proposed Accomplishments Total

of public facilities 1

LMI%: 44.17

Proposed budgets for organizations carrying out Activity:

Responsible Organization Organization Proposed Budget



Wharton, County of Local Government \$72,954.42

Location Description:

Construction shall take place in Wharton County at Boling WWTP - 315 Gulf Street.

Activity Description:

Wharton County shall install generators and concrete foundations and shall complete associated appurtenances. These activities will meet low to moderate income national objective.

Environmental Assessment: UNDERWAY

Environmental Reviews: None

Activity Attributes: None



Grantee Activity Number: INF_HMID_LMI_20-065-109-

C303_AransasPass_F&D

Activity Title: Flood and Drainage Facilities

Activity Type:

Rehabilitation/reconstruction of a public improvement

Project Number:

0006

Projected Start Date:

05/01/2020

Project Draw Block by HUD:

Not Blocked

Activity Draw Block by HUD:

Not Blocked

Block Drawdown By Grantee:

Not Blocked

National Objective:

Low/Mod: Benefit to low- and moderate-income persons/families

Activity Status:

Under Way

Project Title:

Local Infrastructure Program

Projected End Date:

07/31/2022

Project Draw Block Date by HUD:

08/18/2024 by Denise Hall

Activity Draw Block Date by HUD:

08/18/2024 by Denise Hall

Total Budget:

Grant Number Total Budget Most Impacted and Distressed Budget

B-17-DM-48-0001 \$ 8,602,014.60 \$ 8,602,014.60

B-18-DP-48-0001 \$ 0.00 \$ 0.00

<u>Total:</u> \$ 8,602,014.60 \$ 8,602,014.60

Other Funds: \$ 0.00

Total: \$ 8,602,014.60

Benefit Report Type:

Area Benefit (Census)

Proposed Beneficiaries Total Low Mod Low/Mod%

of Persons 235 148 62.98

Proposed Accomplishments Total

of Elevated Structures

of Linear feet of Public Improvement 16330

LMI%: 40.49



Proposed budgets for organizations carrying out Activity:

Responsible Organization

Organization Type

Proposed Budget

Aransas Pass Local Government

\$ 8,602,014.60

Location Description:

Construction shall take place in the City of Aransas Pass at W. Highland TA, W. Deberry Ave., S. Saunders St., W. Greenwood Ave., W. Nelson Ave., W. Wilson Ave., N. McCampbell St., E. Stapp Ave., N. Rife St. and Unnamed Road.

Activity Description:

The City of Aransas Pass shall replace storm sewer culverts, regrade roadside ditches, install outfall ditches with associated pavement repair, and complete associated appurtenances. These activities will meet low to moderate income national objective.

Environmental Assessment: UNDERWAY

Environmental Reviews: None

Activity Attributes: None



Grantee Activity Number: INF_HMID_LMI_20-065-109-

C303 Aransas Pass SF

Activity Title: Sewer Facilities

Activity Type:

Construction/reconstruction of water/sewer lines or systems

Project Number:

0006

Projected Start Date:

05/01/2020

Project Draw Block by HUD:

Not Blocked

Activity Draw Block by HUD:

Not Blocked

Block Drawdown By Grantee:

Not Blocked

National Objective:

Low/Mod: Benefit to low- and moderate-income persons/families

Activity Status:

Under Way

Project Title:

Local Infrastructure Program

Projected End Date:

07/31/2022

Project Draw Block Date by HUD:

08/18/2024 by Denise Hall

Activity Draw Block Date by HUD:

08/18/2024 by Denise Hall

Total Budget:

Grant Number Total Budget Most Impacted and Distressed Budget

B-17-DM-48-0001 \$ 316,369.24 \$ 316,369.24

B-18-DP-48-0001 \$ 0.00 \$ 0.00

<u>Total:</u> **\$ 316,369.24 \$ 316,369.24**

Other Funds: \$ 0.00

Total: \$ 316,369.24

Benefit Report Type:

Area Benefit (Census)

Proposed Beneficiaries Total Low Mod Low/Mod%

of Persons 44 26 59.09

Proposed Accomplishments

of Linear feet of Public Improvement

2400

LMI%: 41.07

Proposed budgets for organizations carrying out Activity:

Responsible Organization Organization Type Proposed Budget



Aransas Pass Local Government \$ 316,369.24

Location Description:

Construction shall take place in the City of Aransas Pass at Whering Ln., Wheeler (1) and Wheeler (2).

Activity Description:

The City of Aransas Pass shall install sanitary sewer lines, manholes, and service reconnections and shall complete associated appurtenances. These activities will meet low to moderate income national objective.

Environmental Assessment: UNDERWAY

Environmental Reviews: None

Activity Attributes: None



Grantee Activity Number: INF_HMID_LMI_20-065-110-

C306_RefugioCounty_F&D

Activity Title: Flood and Drainage Facilities

Activity Type:

Rehabilitation/reconstruction of a public improvement

Project Number:

0006

Projected Start Date:

04/02/2020

Project Draw Block by HUD:

Not Blocked

Activity Draw Block by HUD:

Not Blocked

Block Drawdown By Grantee:

Not Blocked

National Objective:

Low/Mod: Benefit to low- and moderate-income persons/families

Activity Status:

Under Way

Project Title:

Local Infrastructure Program

Projected End Date:

06/30/2022

Project Draw Block Date by HUD:

08/18/2024 by Denise Hall

Activity Draw Block Date by HUD:

08/18/2024 by Denise Hall

Total Budget:

Grant Number Total Budget Most Impacted and Distressed Budget

B-17-DM-48-0001 \$ 1,663,550.00 \$ 1,663,550.00

B-18-DP-48-0001 \$ 0.00 \$ 0.00

<u>Total:</u> **\$ 1,663,550.00 \$ 1,663,550.00**

Other Funds: \$ 0.00

Total: \$ 1,663,550.00

Benefit Report Type:

Area Benefit (Census)

Proposed Beneficiaries Total Low Mod Low/Mod%

of Persons 416 236 56.73

Proposed Accomplishments

of Targeted Section 3 Labor Hours

of Section 3 Labor Hours

of Total Labor Hours

of Elevated Structures

Activity funds eligible for DREF (Ike Only)

Total



of cable feet of public utility

of Linear miles of Public Improvement

of Linear feet of Public Improvement 6100

Proposed budgets for organizations carrying out Activity:

Responsible Organization Organization Type

Proposed Budget

Unknown \$ 1,663,550.00

Location Description:

Refugio County

Construction shall take place in Refugio County at Northside Woodsboro Drainage Ditch on backside of Ashby St. and Chaparral St. thence south on Summit Ave. to FM 136, Rancho Grande Culvert and Autry Road Culvert.

Activity Description:

Refugio County shall install new culverts, regrade ditches, and complete associated appurtenances. These activities will meet low to moderate income national objective.

Environmental Assessment: UNDERWAY

Environmental Reviews: None

Activity Attributes: None



Grantee Activity Number: INF_HMID_LMI_20-065-110-

C306 RefugioCounty PF

Activity Title: Public Facilities

Activity Type:

Rehabilitation/reconstruction of public facilities

Project Number:

0006

Projected Start Date:

04/02/2020

Project Draw Block by HUD:

Not Blocked

Activity Draw Block by HUD:

Not Blocked

Block Drawdown By Grantee:

Not Blocked

National Objective:

Low/Mod: Benefit to low- and moderate-income persons/families

Activity Status:

Under Way

Project Title:

Local Infrastructure Program

Projected End Date:

06/30/2022

Project Draw Block Date by HUD:

08/18/2024 by Denise Hall

Activity Draw Block Date by HUD:

08/18/2024 by Denise Hall

Total Budget:

Grant Number Total Budget Most Impacted and Distressed Budget

B-17-DM-48-0001 \$ 1,839,753.00 \$ 1,839,753.00

B-18-DP-48-0001 \$ 0.00 \$ 0.00

<u>Total:</u> **\$ 1,839,753.00 \$ 1,839,753.00**

Other Funds: \$ 0.00

Total: \$ 1,839,753.00

Benefit Report Type:

Area Benefit (Census)

Proposed Beneficiaries Total Low Mod Low/Mod%

of Persons 3435 1793 52.20

Proposed Accomplishments Total

of Elevated Structures

of public facilities 4

LMI%: 37.16



Proposed budgets for organizations carrying out Activity:

Responsible Organization Organization Type Proposed Budget

Refugio County Unknown \$1,839,753.00

Location Description:

Construction shall take place in Refugio County at Mission River Park, Austwell Pier, Bayside Tower and Tivoli Tower.

Activity Description:

Refugio County shall make improvements to park-area fishing piers, kayak docks, and road access and shall complete associated appurtenances. Subrecipient shall repair the existing Bayside communication tower, purchase or upgrade equipment for the building and the tower, and complete associated appurtenances. Subrecipient shall construct one new Tivoli communication tower, including buildings and communications equipment; and complete associated appurtenances. These activities will meet low to moderate income national objective.

Environmental Assessment	: UNDERWAY		
Environmental Reviews:	None		
Activity Attributes:	None		
Activity Supporting Documents:		None	



Grantee Activity Number: INF_HMID_LMI_20-065-110-

C306_RefugioCounty_SF

Activity Title: Sewer Facilities

Activity Type:

Construction/reconstruction of water/sewer lines or systems

Project Number:

0006

Projected Start Date:

04/02/2020

Project Draw Block by HUD:

Not Blocked

Activity Draw Block by HUD:

Not Blocked

Block Drawdown By Grantee:

Not Blocked

National Objective:

Low/Mod: Benefit to low- and moderate-income persons/families

Activity Status:

Under Way

Project Title:

Local Infrastructure Program

Projected End Date:

06/30/2022

Project Draw Block Date by HUD:

08/18/2024 by Denise Hall

Activity Draw Block Date by HUD:

08/18/2024 by Denise Hall

Total Budget:

Grant Number Total Budget Most Impacted and Distressed Budget

B-17-DM-48-0001 \$ 1,011,300.00 \$ 1,011,300.00

B-18-DP-48-0001 \$ 0.00 \$ 0.00

<u>Total:</u> **\$ 1,011,300.00 \$ 1,**

Other Funds: \$ 0.00

Total: \$ 1,011,300.00

¢ 1 011 300 00

\$ 1,011,300.00

Benefit Report Type:

Area Benefit (Census)

Proposed Beneficiaries Total Low Mod Low/Mod%

of Persons 605 320 52.89

Proposed Accomplishments Total

of public facilities 1

LMI%: 45.86

Proposed budgets for organizations carrying out Activity:



Refugio County Unknown \$1,011,300.00

Location Description:

Contruction shall take place in Refugio County at the following location. Refugio County WCID #1 Wastewater Treatment Plant.

Activity Description:

Refugio County shall replace perimeter fencing; enhance the chlorination system, electrical system, headworks, and drying bed; and complete associated appurtenances. These activities will meet low to moderate income national objective.

Environmental Assessment: UNDERWAY

Environmental Reviews: None

Activity Attributes: None



Grantee Activity Number: INF_HMID_LMI_20-065-110-

C306_RefugioCounty_SI

Activity Title: Street Improvements

Activity Type:

Construction/reconstruction of streets

Project Number:

0006

Projected Start Date:

04/02/2020

Project Draw Block by HUD:

Not Blocked

Activity Draw Block by HUD:

Not Blocked

Block Drawdown By Grantee:

Not Blocked

National Objective:

Low/Mod: Benefit to low- and moderate-income persons/families

Activity Status:

Under Way

Project Title:

Local Infrastructure Program

Projected End Date:

06/30/2022

Project Draw Block Date by HUD:

08/18/2024 by Denise Hall

Activity Draw Block Date by HUD:

08/18/2024 by Denise Hall

Total Budget:

Grant Number Total Budget Most Impacted and Distressed Budget

B-17-DM-48-0001 \$ 4,035,848.06 \$ 4,035,848.06

B-18-DP-48-0001 \$ 0.00 \$ 0.00

<u>Total:</u> **\$4,035,848.06 \$4,035,848.06**

Other Funds: \$ 0.00

Total: \$ 4,035,848.06

Benefit Report Type:

Area Benefit (Census)

Proposed Beneficiaries Total Low Mod Low/Mod%

of Persons 309 165 53.40

Proposed Accomplishments

of Linear feet of Public Improvement

27500

LMI%: 31.19

Proposed budgets for organizations carrying out Activity:

Responsible Organization Organization Type Proposed Budget



Refugio County Unknown \$4,035,848.06

Location Description:

Contruction shall take place in Refugio County at Vega Road, Autry Road, Austwell Cemetery Road, Williams Road-Tivoli, Bayside Cemetery Road and Rancho Grande Road.

Activity Description:

Refugio County shall repair and reconstruct the driving surface, sub-grade, and road base by milling, installing new compacted base material, installing new geo-grid, and applying asphalt to several streets and roads with incidental repairs to roadside ditches and shall complete associated appurtenances. These activities will meet low to moderate income national objective.

Environmental Assessment: UNDERWAY

Environmental Reviews: None

Activity Attributes: None



Grantee Activity Number: INF_HMID_LMI_20-065-110-

C306 RefugioCounty WF

Activity Title: Water Facilities

Activity Type:

Construction/reconstruction of water/sewer lines or systems

Project Number:

0006

Projected Start Date:

04/02/2020

Project Draw Block by HUD:

Not Blocked

Activity Draw Block by HUD:

Not Blocked

Block Drawdown By Grantee:

Not Blocked

National Objective:

Low/Mod: Benefit to low- and moderate-income persons/families

Activity Status:

Under Way

Project Title:

Local Infrastructure Program

Projected End Date:

06/30/2022

Project Draw Block Date by HUD:

08/18/2024 by Denise Hall

Activity Draw Block Date by HUD:

08/18/2024 by Denise Hall

Total Budget:

Grant Number Total Budget Most Impacted and Distressed Budget

B-17-DM-48-0001 \$ 798,750.00 \$ 798,750.00

B-18-DP-48-0001 \$ 0.00 \$ 0.00

<u>Total:</u> **\$ 798,750.00 \$ 798,750.00**

Other Funds: \$ 0.00

Total: \$ 798,750.00

Benefit Report Type:

Area Benefit (Census)

Proposed Beneficiaries Total Low Mod Low/Mod%

of Persons 605 320 52.89

Proposed Accomplishments Total

of public facilities 1

LMI%: 45.86

Proposed budgets for organizations carrying out Activity:



Refugio County Unknown \$798,750.00

Location Description:

Contruction shall take place in Refugio County at Refugio County WCID #1 Water Treatment Plant.

Activity Description:

Refugio County shall replace perimeter fencing, the pump building, two pumps, and the chlorination system; provide upgrades to electrical and pump controls; and complete associated appurtenances. These activities will meet low to moderate income national objective.

Environmental Assessment: UNDERWAY

Environmental Reviews: None

Activity Attributes: None



Grantee Activity Number: INF_HMID_LMI_20-065-113-C310_Baytown

Activity Title: Flood and Drainage Facilities

Activity Type:

Rehabilitation/reconstruction of a public improvement

Project Number:

0006

Projected Start Date:

04/15/2020

Project Draw Block by HUD:

Not Blocked

Activity Draw Block by HUD:

Not Blocked

Block Drawdown By Grantee:

Not Blocked

National Objective:

Low/Mod: Benefit to low- and moderate-income persons/families

Activity Status:

Under Way

Project Title:

Local Infrastructure Program

Projected End Date:

06/30/2022

Project Draw Block Date by HUD:

08/18/2024 by Denise Hall

Activity Draw Block Date by HUD:

08/18/2024 by Denise Hall

Total Budget:

Grant Number Total Budget Most Impacted and Distressed Budget

B-17-DM-48-0001 \$ 1,785,864.00 \$ 1,785,864.00

B-18-DP-48-0001 \$ 0.00 \$ 0.00

Total: \$ 1,785,864.00 \$ 1,785,864.00

Other Funds: \$ 0.00

Total: \$ 1,785,864.00

Benefit Report Type:

Area Benefit (Census)

Proposed Beneficiaries Total Low Mod Low/Mod%

of Persons 200 126 63.00

Proposed Accomplishments Total

of Elevated Structures

of Linear feet of Public Improvement 3620

LMI%: 13.32



Proposed budgets for organizations carrying out Activity:

Responsible Organization Organiz

Organization Type

Proposed Budget

Baytown Local Government \$ 1,785,864.00

Location Description:

Construction shall take place in the City of Baytown at Lincoln Cedars Drive, Booker Street/Carver Street, Site 1 Outfall (Southwest), Site 2 South and East Circle Drive, Site 3 Outfall (East) and Site 4 Drainage Ditch (East of East Circle Drive).

Activity Description:

The City of Baytown shall replace storm sewer culverts, regrade roadside ditches, rehab outfall ditches with associated pavement repair, and complete associated appurtenances. These activities will meet low to moderate income national objective.

Environmental Assessment: UNDERWAY

Environmental Reviews: None

Activity Attributes: None



Grantee Activity Number: INF_HMID_LMI_20-065-114-C313_Gregory

Activity Title: Sewer Facilities

Activity Type:

Construction/reconstruction of water/sewer lines or systems

Project Number:

0006

Projected Start Date:

04/29/2020

Project Draw Block by HUD:

Not Blocked

Activity Draw Block by HUD:

Not Blocked

Block Drawdown By Grantee:

Not Blocked

National Objective:

Low/Mod: Benefit to low- and moderate-income persons/families

Activity Status:

Under Way

Project Title:

Local Infrastructure Program

Projected End Date:

07/31/2022

Project Draw Block Date by HUD:

08/18/2024 by Denise Hall

Activity Draw Block Date by HUD:

08/18/2024 by Denise Hall

Total Budget:

Grant Number Total Budget Most Impacted and Distressed Budget

B-17-DM-48-0001 \$ 33,500.00 \$ 33,500.00

B-18-DP-48-0001 \$ 0.00 \$ 0.00

Total: \$33,500.00 \$33,500.00

Other Funds: \$ 0.00

Total: \$ 33,500.00

Benefit Report Type:

Area Benefit (Census)

Proposed Beneficiaries Total Low Mod Low/Mod%

of Persons 94 94 100.00

Proposed Accomplishments Total

of public facilities 1

LMI%: 52.35

Proposed budgets for organizations carrying out Activity:

Responsible Organization Organization Proposed Budget



GREGORY, CITY OF Local Government \$33,500.00

Location Description:

Installation shall take place in the City of Gregory at Orchid Circle Lift Station - Orchid Circle.

Activity Description:

The City of Gregory shall install 2 emergency backup generators and shall complete associated appurtenances. These activities will meet low to moderate income national objective.

Environmental Assessment: UNDERWAY

Environmental Reviews: None

Activity Attributes: None



Grantee Activity Number: INF_HMID_LMI_20-065-115-

C366 Austwell F&D

Activity Title: Flood and Drainage Facilities

Activity Type:

Rehabilitation/reconstruction of a public improvement

Project Number:

0006

Projected Start Date:

06/01/2020

Project Draw Block by HUD:

Not Blocked

Activity Draw Block by HUD:

Not Blocked

Block Drawdown By Grantee:

Not Blocked

National Objective:

Low/Mod: Benefit to low- and moderate-income persons/families

Activity Status:

Under Way

Project Title:

Local Infrastructure Program

Projected End Date:

08/31/2022

Project Draw Block Date by HUD:

08/18/2024 by Denise Hall

Activity Draw Block Date by HUD:

08/18/2024 by Denise Hall

Total Budget:

Grant Number Total Budget Most Impacted and Distressed Budget

B-17-DM-48-0001 \$ 218,929.00 \$ 218,929.00

B-18-DP-48-0001 \$ 0.00 \$ 0.00

<u>Total:</u> **\$ 218,929.00 \$ 218,929.00**

Other Funds: \$ 0.00

Total: \$ 218,929.00

Benefit Report Type:

Area Benefit (Census)

Proposed Beneficiaries Total Low Mod Low/Mod%

of Persons 64 39 60.94

Proposed Accomplishments Total

of Elevated Structures

of Linear feet of Public Improvement 16380

LMI%: 45.86



Proposed budgets for organizations carrying out Activity:

Responsible Organization

Organization Type

Proposed Budget

Austwell, City of

Local Government

\$ 218,929.00

Location Description:

Construction shall take place in the Town of Austwell at Bay Street - From Stevens St. to appx 720 LF south along Bay St., McDowell Street (both sides of the street) - From Stevens St. to Gisler St., Main Street - From Stevens St. to Gisler St., Proctor Street (both sides of the street) - From Mernitz St. to Gisler St., Vandenberge Street (both sides of the street) - From Stevens St. to Gisler St., Mernitz Street (both sides of the street) - From Bay St. to F.M. 239, Austin Street (both sides of the street) - From Bay St. to Proctor St. and Hexter Street - From Bay St. to Luthardt St.

Activity Description:

The Town of Austwell shall conduct ditch improvements, install new culverts, and install safety end treatments with associated pavement repair, and shall complete associated appurtenances. These activities will meet low to moderate income national objective.

objective.			
Environmental Assessment:	UNDERWAY		
Environmental Reviews:	None		
Activity Attributes:	lone		
Activity Supporting Documents:		None	



Grantee Activity Number: INF_HMID_LMI_20-065-115-C366_Austwell_PF

Activity Title: Public Facilities

Activity Type:

Rehabilitation/reconstruction of public facilities

Project Number:

0006

Projected Start Date:

06/01/2020

Project Draw Block by HUD:

Not Blocked

Activity Draw Block by HUD:

Not Blocked

Block Drawdown By Grantee:

Not Blocked

National Objective:

Low/Mod: Benefit to low- and moderate-income persons/families

Activity Status:

Under Way

Project Title:

Local Infrastructure Program

Projected End Date:

08/31/2022

Project Draw Block Date by HUD:

08/18/2024 by Denise Hall

Activity Draw Block Date by HUD:

08/18/2024 by Denise Hall

Total Budget:

Grant Number Total Budget Most Impacted and Distressed Budget

B-17-DM-48-0001 \$ 32,855.00 \$ 32,855.00

B-18-DP-48-0001 \$ 0.00 \$ 0.00

Total: \$ 32,855.00 \$ 32,855.00

Other Funds: \$ 0.00

Total: \$ 32,855.00

Benefit Report Type:

Area Benefit (Census)

Proposed Beneficiaries Total Low Mod Low/Mod%

of Persons 118 62 52.54

Proposed Accomplishments Total

of Elevated Structures

of public facilities

LMI%: 45.86



Proposed budgets for organizations carrying out Activity:

Austwell, City of Local Government \$32,855.00

Location Description:

Construction shall take place in the Town of Austwell at Community Center - 311 Bay Street.

Activity Description:

The Town of Austwell shall install a permanent emergency generator and shall complete all associated appurtenances. These activities will meet low to moderate income national objective.

Environmental Assessment: UNDERWAY

Environmental Reviews: None

Activity Attributes: None



Grantee Activity Number: INF_HMID_LMI_20-065-115-C366_Austwell_SF

Activity Title: Sewer Facilities

Activity Type:

Construction/reconstruction of water/sewer lines or systems

Project Number:

0006

Projected Start Date:

06/01/2020

Project Draw Block by HUD:

Not Blocked

Activity Draw Block by HUD:

Not Blocked

Block Drawdown By Grantee:

Not Blocked

National Objective:

Low/Mod: Benefit to low- and moderate-income persons/families

Activity Status:

Under Way

Project Title:

Local Infrastructure Program

Projected End Date:

08/31/2022

Project Draw Block Date by HUD:

08/18/2024 by Denise Hall

Activity Draw Block Date by HUD:

08/18/2024 by Denise Hall

Total Budget:

Grant Number Total Budget Most Impacted and Distressed Budget

B-17-DM-48-0001 \$ 157,954.00 \$ 157,954.00

B-18-DP-48-0001 \$ 0.00 \$ 0.00

<u>Total:</u> **\$ 157,954.00 \$ 157,954.00**

Other Funds: \$ 0.00

Total: \$ 157,954.00

Benefit Report Type:

Area Benefit (Census)

Proposed Beneficiaries Total Low Mod Low/Mod%

of Persons 118 62 52.54

Proposed Accomplishments Total

of public facilities 3

LMI%: 45.86

Proposed budgets for organizations carrying out Activity:

Responsible Organization Organization Proposed Budget



Austwell, City of Local Government \$157,954.00

Location Description:

Construction shall take place in the Town of Austwell at Wastewater Treatment Plant - 814 Main Street, North Lift Station - 510 McDowell Street and South Lift Station - 317 Proctor Street.

Activity Description:

The Town of Austwell shall construct a new windstorm rated wastewater treatment equipment building, install permanent emergency generators at two lift stations with intruder resistant fencing, and shall completed all associated appurtenances. These activities will meet low to moderate income national objective.

Those delivities will most low to models		oouvo.	
Environmental Assessment :	UNDERWAY		
Environmental Reviews:	None		
Activity Attributes:	None		
Activity Supporting Documents:		None	



Grantee Activity Number: INF_HMID_LMI_20-065-115-C366_Austwell_WF

Activity Title: Water Facilities

Activity Type:

Construction/reconstruction of water/sewer lines or systems

Project Number:

0006

Projected Start Date:

06/01/2020

Project Draw Block by HUD:

Not Blocked

Activity Draw Block by HUD:

Not Blocked

Block Drawdown By Grantee:

Not Blocked

National Objective:

Low/Mod: Benefit to low- and moderate-income persons/families

Activity Status:

Under Way

Project Title:

Local Infrastructure Program

Projected End Date:

08/31/2022

Project Draw Block Date by HUD:

08/18/2024 by Denise Hall

Activity Draw Block Date by HUD:

08/18/2024 by Denise Hall

Total Budget:

Grant Number Total Budget Most Impacted and Distressed Budget

B-17-DM-48-0001 \$ 181,963.00 \$ 181,963.00

B-18-DP-48-0001 \$ 0.00 \$ 0.00

<u>Total:</u> **\$ 181,963.00 \$ 181,963.00**

Other Funds: \$ 0.00

Total: \$ 181,963.00

Benefit Report Type:

Area Benefit (Census)

Proposed Beneficiaries Total Low Mod Low/Mod%

of Persons 118 62 52.54

Proposed Accomplishments Total

of public facilities 1

LMI%: 45.86

Proposed budgets for organizations carrying out Activity:

Responsible Organization Organization Proposed Budget



Austwell, City of Local Government \$181,963.00

Location Description:

Construction shall take place in the Town of Austwell at Water Treatment Plant - 601 Main Street.

Activity Description:

The Town of Austwell shall construct a new windstorm rated water treatment equipment building, install a permanent emergency generator, and shall complete all associated appurtenances. These activities will meet low to moderate income national objective.

Environmental Assessment: UNDERWAY

Environmental Reviews: None

Activity Attributes: None



Grantee Activity Number: INF_HMID_LMI_20-065-117-C378_PlumGrove

Activity Title: Street Improvements

Activity Type:

Construction/reconstruction of streets

Project Number:

0006

Projected Start Date:

06/07/2020

Project Draw Block by HUD:

Not Blocked

Activity Draw Block by HUD:

Not Blocked

Block Drawdown By Grantee:

Not Blocked

National Objective:

Low/Mod: Benefit to low- and moderate-income persons/families

Activity Status:

Under Way

Project Title:

Local Infrastructure Program

Projected End Date:

08/30/2022

Project Draw Block Date by HUD:

08/18/2024 by Denise Hall

Activity Draw Block Date by HUD:

08/18/2024 by Denise Hall

Total Budget:

Grant Number Total Budget Most Impacted and Distressed Budget

B-17-DM-48-0001 \$ 406,185.00 \$ 406,185.00

B-18-DP-48-0001 \$ 0.00 \$ 0.00

<u>Total:</u> \$ 406,185.00 \$ 406,185.00

Other Funds: \$ 0.00

Total: \$ 406,185.00

Benefit Report Type:

Area Benefit (Census)

Proposed Beneficiaries Total Low Mod Low/Mod%

of Persons 470 240 51.06

Proposed Accomplishments Total

of Linear feet of Public Improvement 2360

LMI%: 41.44

Proposed budgets for organizations carrying out Activity:

Responsible Organization Organization Proposed Budget



City of Plum Grove Local Government \$406,185.00

Location Description:

Construction shall take place in the City of Plum Grove at FM 1010/Plum Grove Street and CR 351.

Activity Description:

Activity Supporting Documents:

The City of Plum Grove shall repair and reconstruct the driving surface and road base by applying asphalt, chip-seal over a limestone flex base, and replacing all cross-culverts, driveway culverts and intersection culverts, with incidental repairs to roadside ditches located adjacent to street improvements and complete associated appurtenances. These activities will meet low to moderate income national objective.

Environmental Assessment	: COMPLETED
Environmental Reviews:	None
Activity Attributes:	None

None

Grantee Activity Number: INF_HMID_LMI_20-065-118-

C388_BrazoriaCounty

Activity Title: Flood and Drainage Facilities

Activity Type:

Rehabilitation/reconstruction of a public improvement

Project Number:

0006

Projected Start Date:

06/05/2020

Project Draw Block by HUD:

Not Blocked

Activity Draw Block by HUD:

Not Blocked

Block Drawdown By Grantee:

Not Blocked

National Objective:

Low/Mod: Benefit to low- and moderate-income persons/families

Activity Status:

Under Way

Project Title:

Local Infrastructure Program

Projected End Date:

08/31/2022

Project Draw Block Date by HUD:

08/18/2024 by Denise Hall

Activity Draw Block Date by HUD:

08/18/2024 by Denise Hall

Total Budget:

Grant Number Total Budget Most Impacted and Distressed Budget

B-17-DM-48-0001 \$ 10,917,829.00 \$ 10,917,829.00

B-18-DP-48-0001 \$ 0.00 \$ 0.00

<u>Total:</u> **\$ 10,917,829.00 \$ 10,917,829.00**

Other Funds: \$ 0.00

Total: \$ 10,917,829.00

Benefit Report Type:

Area Benefit (Census)

Proposed Beneficiaries Total Low Mod Low/Mod%

of Persons 788 430 54.57

Proposed Accomplishments

of Targeted Section 3 Labor Hours

of Section 3 Labor Hours

of Total Labor Hours

of Elevated Structures

Activity funds eligible for DREF (Ike Only)

Total



of cable feet of public utility

of Linear miles of Public Improvement

of Linear feet of Public Improvement 5300

Proposed budgets for organizations carrying out Activity:

Responsible Organization

Organization Type

Proposed Budget

Brazoria County

Local Government

\$ 10,917,829.00

Location Description:

Construction shall take place in Brazoria County at Ditch 10 Along CR 609 and Tributary, Oyster Creek Detention Pond, Control Structure and RCB Culverts.

Activity Description:

Brazoria County shall perform excavation for a detention pond, regrade ditches, replace culverts, install a control structure and reinforced concrete boxes, and shall complete all associated appurtenances. These activities will meet low to moderate income national objective.

Environmental Assessment: UNDERWAY

Environmental Reviews: None

Activity Attributes: None



Grantee Activity Number: INF_HMID_LMI_20-065-119-

C390_WestOrange_F&D

Activity Title: Flood and Drainage Facilities

Activity Type:

Rehabilitation/reconstruction of a public improvement

Project Number:

0006

Projected Start Date:

06/01/2020

Project Draw Block by HUD:

Not Blocked

Activity Draw Block by HUD:

Not Blocked

Block Drawdown By Grantee:

Not Blocked

National Objective:

Low/Mod: Benefit to low- and moderate-income persons/families

Activity Status:

Under Way

Project Title:

Local Infrastructure Program

Projected End Date:

08/31/2022

Project Draw Block Date by HUD:

08/18/2024 by Denise Hall

Activity Draw Block Date by HUD:

08/18/2024 by Denise Hall

Total Budget:

Grant Number Total Budget Most Impacted and Distressed Budget

B-17-DM-48-0001 \$ 2,883,130.30 \$ 2,883,130.30

B-18-DP-48-0001 \$ 0.00 \$ 0.00

<u>Total:</u> **\$ 2,883,130.30 \$ 2,883,130.30**

Other Funds: \$ 0.00

Total: \$ 2,883,130.30

Benefit Report Type:

Area Benefit (Census)

Proposed Beneficiaries Total Low Mod Low/Mod%

of Persons 3374 2606 77.24

Proposed Accomplishments Total

of Elevated Structures

of Linear feet of Public Improvement 59335

LMI%: 52.95



Proposed budgets for organizations carrying out Activity:

Responsible Organization

Organization Type

Proposed Budget

West Orange Unknown \$ 2,883,130.30

Location Description:

Construction shall take place in the City of West Orange at Edgar Brown Dr., MacArthur Dr., South Ave., Linda St., Katherine St., Joyce St., Irene St., Henrietta St., Gloria St., Tanglewood Ave. 1-3, Ester St., Donnell St., Carol St., Broad St., Alder St., Stakes St., Sims St., Holley Ln., Broussard St., Mulberry St., Plum St., Crabtree Ave., Bradford St, Dayton St., Western Ave., Jasper St., Bowie Ave., Milam Ave. and Dowling St.

Activity Description:

The City of West Orange shall deepen, widen, and regrade ditches, remove debris and replace culverts, repair driveways and shall complete all associated appurtenances. These activities will meet low to moderate income national objective.

			·
Environmental Assessment	: UNDERWAY		
Environmental Reviews:	None		
Activity Attributes:	None		
Activity Supporting Documents:		None	



Grantee Activity Number: INF_HMID_LMI_20-065-119-

C390 WestOrange PF

Activity Title: Public Facilities

Activity Type:

Rehabilitation/reconstruction of public facilities

Project Number:

0006

Projected Start Date:

06/01/2020

Project Draw Block by HUD:

Not Blocked

Activity Draw Block by HUD:

Not Blocked

Block Drawdown By Grantee:

Not Blocked

National Objective:

Low/Mod: Benefit to low- and moderate-income persons/families

Activity Status:

Under Way

Project Title:

Local Infrastructure Program

Projected End Date:

08/31/2022

Project Draw Block Date by HUD:

08/18/2024 by Denise Hall

Activity Draw Block Date by HUD:

08/18/2024 by Denise Hall

Total Budget:

Grant Number Total Budget Most Impacted and Distressed Budget

B-17-DM-48-0001 \$ 475,447.00 \$ 475,447.00

B-18-DP-48-0001 \$ 0.00 \$ 0.00

<u>Total:</u> **\$ 475,447.00 \$ 475,447.00**

Other Funds: \$ 0.00

Total: \$ 475,447.00

Benefit Report Type:

Area Benefit (Census)

Proposed Beneficiaries Total Low Mod Low/Mod%

of Persons 3374 2606 77.24

Proposed Accomplishments Total

of Elevated Structures

of public facilities 1

LMI%: 52.95



Proposed budgets for organizations carrying out Activity:

Responsible OrganizationOrganization TypeProposed BudgetWest OrangeUnknown\$ 475,447.00

Location Description:

Construction shall take place in the City of West Orange at Fire Department Equipment Compound - 2700 Austin Ave.

Activity Description:

Environmental Reviews:

The City of West Orange shall procure a pumper truck, a rescue boat, air packs and bunker gear and shall complete all associated appurtenances. These activities will meet low to moderate income national objective.

Environmental Assessment: UNDERWAY

None

Activity Attributes: None



Grantee Activity Number: INF_HMID_LMI_20-065-119-

C390 WestOrange SF

Activity Title: Sewer Facilities

Activity Type:

Construction/reconstruction of water/sewer lines or systems

Project Number:

0006

Projected Start Date:

06/01/2020

Project Draw Block by HUD:

Not Blocked

Activity Draw Block by HUD:

Not Blocked

Block Drawdown By Grantee:

Not Blocked

National Objective:

Low/Mod: Benefit to low- and moderate-income persons/families

Activity Status:

Under Way

Project Title:

Local Infrastructure Program

Projected End Date:

08/31/2022

Project Draw Block Date by HUD:

08/18/2024 by Denise Hall

Activity Draw Block Date by HUD:

08/18/2024 by Denise Hall

Total Budget:

Grant Number Total Budget Most Impacted and Distressed Budget

B-17-DM-48-0001 \$ 1,360,895.00 \$ 1,360,895.00

B-18-DP-48-0001 \$ 0.00 \$ 0.00

<u>Total:</u> **\$ 1,360,895.00 \$ 1,360,895.00**

Other Funds: \$ 0.00

Total: \$ 1,360,895.00

Benefit Report Type:

Area Benefit (Census)

Proposed Beneficiaries Total Low Mod Low/Mod%

of Persons 3374 2606 77.24

Proposed Accomplishments Total

of public facilities 1

LMI%: 52.95

Proposed budgets for organizations carrying out Activity:



West Orange Unknown \$1,360,895.00

Location Description:

Construction shall take place in the City of West Orange at WWTP.

Activity Description:

The City of West Orange shall reconstruct and elevate the wastewater treatment facility to include site fill, concrete paving, a precast concrete building and motor control center, a generator with automatic transfer switch and shall complete all associated appurtenances. These activities will meet low to moderate income national objective.

Environmental Assessment: UNDERWAY

Environmental Reviews: None

Activity Attributes: None



Grantee Activity Number: INF_HMID_LMI_20-065-119-

C390_WestOrange_SI

Activity Title: Street Improvements

Activity Type:

Construction/reconstruction of streets

Project Number:

0006

Projected Start Date:

06/01/2020

Project Draw Block by HUD:

Not Blocked

Activity Draw Block by HUD:

Not Blocked

Block Drawdown By Grantee:

Not Blocked

National Objective:

Low/Mod: Benefit to low- and moderate-income persons/families

Activity Status:

Under Way

Project Title:

Local Infrastructure Program

Projected End Date:

08/31/2022

Project Draw Block Date by HUD:

08/18/2024 by Denise Hall

Activity Draw Block Date by HUD:

08/18/2024 by Denise Hall

Total Budget:

Grant Number Total Budget Most Impacted and Distressed Budget

B-17-DM-48-0001 \$ 2,620,034.00 \$ 2,620,034.00

B-18-DP-48-0001 \$ 0.00 \$ 0.00

<u>Total:</u> \$ 2,620,034.00 \$ 2,620,034.00

Other Funds: \$ 0.00

Total: \$ 2,620,034.00

Benefit Report Type:

Area Benefit (Census)

Proposed Beneficiaries Total Low Mod Low/Mod%

of Persons 3374 2606 77.24

Proposed Accomplishments

of Linear feet of Public Improvement

29533

LMI%: 52.95

Proposed budgets for organizations carrying out Activity:

Responsible Organization Organization Type Proposed Budget



West Orange Unknown \$ 2,620,034.00

Location Description:

Construction shall take place in the City of West Orange at South Avenue, Western Avenue, Flint St., Dayton St., Travis St., Burnet St., Smith St., Dowling St., Milam St., Newton St., Alamo Circle, Buffalo St., Mustang St., Longhorn Ave., Westmore Ave., Greenbriar St., South Ave at Adams Bayou and Western Ave at Adams Bayou.

Activity Description:

The City of West Orange shall repair and reconstruct driving surfaces by installing new compacted base material, milling, applying asphalt and striping several streets as needed; shall replace metal guard fencing, riprap slope protection, and install terminal anchors to bridges and shall complete all associated appurtenances. These activities will meet low to moderate income national objective.

Environmental Assessment	: UNDERWAY		
Environmental Reviews:	None		
Activity Attributes:	None		
Activity Supporting Documents:		None	



Grantee Activity Number: INF_HMID_LMI_20-065-120-C407_Vidor_F&D

Activity Title: Flood and Drainage Facilities

Activity Type:

Rehabilitation/reconstruction of a public improvement

Project Number:

0006

Projected Start Date:

06/15/2020

Project Draw Block by HUD:

Not Blocked

Activity Draw Block by HUD:

Not Blocked

Block Drawdown By Grantee:

Not Blocked

National Objective:

Low/Mod: Benefit to low- and moderate-income persons/families

Activity Status:

Under Way

Project Title:

Local Infrastructure Program

Projected End Date:

08/31/2022

Project Draw Block Date by HUD:

08/18/2024 by Denise Hall

Activity Draw Block Date by HUD:

08/18/2024 by Denise Hall

Total Budget:

Grant Number Total Budget Most Impacted and Distressed Budget

B-17-DM-48-0001 \$ 1,081,198.52 \$ 1,081,198.52

B-18-DP-48-0001 \$ 0.00 \$ 0.00

Total: \$ 1,081,198.52 \$ 1,081,198.52

Other Funds: \$ 0.00

Total: \$ 1,081,198.52

Benefit Report Type:

Area Benefit (Census)

Proposed Beneficiaries Total Low Mod Low/Mod%

of Persons 3200 1855 57.97

Proposed Accomplishments Total

of Elevated Structures

of Linear feet of Public Improvement 735

LMI%: 48.32



Proposed budgets for organizations carrying out Activity:

Responsible OrganizationOrganization TypeProposed BudgetVidorUnknown\$ 1,081,198.52

Location Description:

Construction shall take place in the City of Vidor at Elgie Street, Tiger Creek Crossing and Orange Street.

Activity Description:

The City of Vidor shall install new storm sewer pipe; replace storm sewer culverts; regrade roadside ditches; install outfall ditches and inlet boxes; provide fill and embankment work, topsoil, and associated pavement repair; and shall complete all associated appurtenances. These activities will meet low to moderate income national objective.

Activity Supporting Documents:	None
Activity Attributes:	lone
Environmental Reviews:	None
Environmental Assessment:	UNDERWAY



Grantee Activity Number: INF_HMID_LMI_20-065-120-C407_Vidor_SI

Activity Title: Street Improvements

Activity Type:

Construction/reconstruction of streets

Project Number:

0006

Projected Start Date:

06/15/2020

Project Draw Block by HUD:

Not Blocked

Activity Draw Block by HUD:

Not Blocked

Block Drawdown By Grantee:

Not Blocked

National Objective:

Low/Mod: Benefit to low- and moderate-income persons/families

Activity Status:

Under Way

Project Title:

Local Infrastructure Program

Projected End Date:

08/31/2022

Project Draw Block Date by HUD:

08/18/2024 by Denise Hall

Activity Draw Block Date by HUD:

08/18/2024 by Denise Hall

Total Budget:

Grant Number Total Budget Most Impacted and Distressed Budget

B-17-DM-48-0001 \$ 3,381,956.00 \$ 3,381,956.00

B-18-DP-48-0001 \$ 0.00 \$ 0.00

<u>Total:</u> \$ 3,381,956.00 \$ 3,381,956.00

Other Funds: \$ 0.00

Total: \$ 3,381,956.00

Benefit Report Type:

Area Benefit (Census)

Proposed Beneficiaries Total Low Mod Low/Mod%

of Persons 3980 2170 54.52

Proposed Accomplishments Total

of Linear feet of Public Improvement 3390

LMI%: 43.88

Proposed budgets for organizations carrying out Activity:

Responsible Organization Organization Proposed Budget



Vidor Unknown \$ 3,381,956.00

Location Description:

Construction shall take place in the City of Vidor at North Archie Street, Elgie Street and Alamo Street Bridge.

Activity Description:

The City of Vidor shall conduct roadway improvements by reconstructing the driving surface, subgrade, road base milling, applying asphalt, reconstructing manholes, and striping of several streets and shall complete all associated appurtenances. Subrecipient shall also replace and install concrete bridges with slope paving and rip rap and shall complete all associated appurtenances. These activities will meet low to moderate income national objective.

Environmental Assessment	: UNDERWAY		
Environmental Reviews:	None		
Activity Attributes:	None		
Activity Supporting Documents:		None	



Grantee Activity Number: INF_HMID_LMI_20-065-121-

C408 JeffersonCounty F&D

Activity Title: Flood and Drainage Facilities

Activity Type:

Rehabilitation/reconstruction of a public improvement

Project Number:

0006

Projected Start Date:

05/28/2020

Project Draw Block by HUD:

Not Blocked

Activity Draw Block by HUD:

Not Blocked

Block Drawdown By Grantee:

Not Blocked

National Objective:

Low/Mod: Benefit to low- and moderate-income persons/families

Activity Status:

Under Way

Project Title:

Local Infrastructure Program

Projected End Date:

08/30/2022

Project Draw Block Date by HUD:

08/18/2024 by Denise Hall

Activity Draw Block Date by HUD:

08/18/2024 by Denise Hall

Total Budget:

Grant Number Total Budget Most Impacted and Distressed Budget

B-17-DM-48-0001 \$ 4,488,109.60 \$ 4,488,109.60

B-18-DP-48-0001 \$ 0.00 \$ 0.00

<u>Total:</u> **\$4,488,109.60 \$4,488,109.60**

Other Funds: \$ 0.00

Total: \$ 4,488,109.60

Benefit Report Type:

Area Benefit (Census)

Proposed Beneficiaries Total Low Mod Low/Mod%

of Persons 1886 1217 64.53

Proposed Accomplishments Total

of Elevated Structures

of Linear feet of Public Improvement 2750

LMI%: 36.75



Proposed budgets for organizations carrying out Activity:

Responsible Organization

Organization Type

Proposed Budget

Jefferson County

Unknown

\$ 4,488,109.60

Location Description:

Construction shall take placein Jefferson County at Crane Bayou.

Activity Description:

Environmental Reviews:

Jefferson County shall increase the capacity of existing ditches and crossings; reconstruct and elevate a bridge; replace culverts; reconstruct existing ditches; add concrete lining; provide fill; complete embankment work; install transfer switches, tanks, two generators, SCADA, and electrical components; construct generator housing; and complete associated appurtenances. These activities will meet the urgent need national objective.

None

Activity Attributes: None



Grantee Activity Number: INF_HMID_LMI_20-065-123-

C430 Matagorda County SI

Activity Title: Street Improvements

Activity Type:

Construction/reconstruction of streets

Project Number:

0006

Projected Start Date:

06/10/2020

Project Draw Block by HUD:

Not Blocked

Activity Draw Block by HUD:

Not Blocked

Block Drawdown By Grantee:

Not Blocked

National Objective:

Low/Mod: Benefit to low- and moderate-income persons/families

Activity Status:

Under Way

Project Title:

Local Infrastructure Program

Projected End Date:

08/31/2022

Project Draw Block Date by HUD:

08/18/2024 by Denise Hall

Activity Draw Block Date by HUD:

08/18/2024 by Denise Hall

Total Budget:

Grant Number Total Budget Most Impacted and Distressed Budget

B-17-DM-48-0001 \$ 352,206.00 \$ 352,206.00

B-18-DP-48-0001 \$ 0.00 \$ 0.00

<u>Total:</u> **\$ 352,206.00 \$ 352,206.00**

Other Funds: \$ 0.00

Total: \$ 352,206.00

Benefit Report Type:

Area Benefit (Census)

Proposed Beneficiaries Total Low Mod Low/Mod%

of Persons 100 52 52.00

Proposed Accomplishments

of Linear feet of Public Improvement

2300

LMI%: 32.32

Proposed budgets for organizations carrying out Activity:

Responsible Organization Organization Proposed Budget



Matagorda County Unknown \$352,206.00

Location Description:

Construction shall take place Matagorda County in the City of Sargent at Marlin Drive.

Activity Description:

Matagorda County shall reclaim and stabilize existing roadway with concrete, limestone base, roadway prime coat, and 2-course seal coat and shall complete all associated appurtenances. These activities will meet low to moderate income national objective.

Environmental Assessment: UNDERWAY

Environmental Reviews: None

Activity Attributes: None



Grantee Activity Number: INF_HMID_LMI_20-065-127-C438_Danbury

Activity Title: Sewer Facilities

Activity Type:

Construction/reconstruction of water/sewer lines or systems

Project Number:

0006

Projected Start Date:

07/23/2020

Project Draw Block by HUD:

Not Blocked

Activity Draw Block by HUD:

Not Blocked

Block Drawdown By Grantee:

Not Blocked

National Objective:

Low/Mod: Benefit to low- and moderate-income persons/families

Activity Status:

Under Way

Project Title:

Local Infrastructure Program

Projected End Date:

08/30/2022

Project Draw Block Date by HUD:

08/18/2024 by Denise Hall

Activity Draw Block Date by HUD:

08/18/2024 by Denise Hall

Total Budget:

Grant Number Total Budget Most Impacted and Distressed Budget

B-17-DM-48-0001 \$ 148,910.00 \$ 148,910.00

B-18-DP-48-0001 \$ 0.00 \$ 0.00

<u>Total:</u> **\$ 148,910.00 \$ 148,910.00**

Other Funds: \$ 0.00

Total: \$ 148,910.00

Benefit Report Type:

Area Benefit (Census)

Proposed Beneficiaries Total Low Mod Low/Mod%

Total

of Persons 84 54 64.29

Proposed Accomplishments

of Targeted Section 3 Labor Hours

of Section 3 Labor Hours

of Total Labor Hours

Activity funds eligible for DREF (Ike Only)

of Linear miles of Public Improvement

of Linear feet of Public Improvement 1415



of public facilities

LMI%: 50.5

Proposed budgets for organizations carrying out Activity:

DANBURY, CITY OF Local Government \$ 148,910.00

Location Description:

Construction shall take place in the City of Danbury at Alley between Avenue J and Avenue K, Alley between Avenue K and Avenue L, and Novak Road and Alley between Ave C and Ave D.

Activity Description:

The City of Danbury shall rehabilitate sanitary sewer line, replace manholes and shall complete all associated appurtenances. These activities will meet low to moderate income national objective.

Environmental Assessment: UNDERWAY

Environmental Reviews: None

Activity Attributes: None



Grantee Activity Number: INF_HMID_LMI_20-065-135-C481_MontBelvieu

Activity Title: Sewer Facilities

Activity Type:

Construction/reconstruction of water/sewer lines or systems

Project Number:

0006

Projected Start Date:

06/15/2020

Project Draw Block by HUD:

Not Blocked

Activity Draw Block by HUD:

Not Blocked

Block Drawdown By Grantee:

Not Blocked

National Objective:

Low/Mod: Benefit to low- and moderate-income persons/families

Activity Status:

Under Way

Project Title:

Local Infrastructure Program

Projected End Date:

08/31/2022

Project Draw Block Date by HUD:

08/18/2024 by Denise Hall

Activity Draw Block Date by HUD:

08/18/2024 by Denise Hall

Total Budget:

Grant Number Total Budget Most Impacted and Distressed Budget

B-17-DM-48-0001 \$ 534,732.00 \$ 534,732.00

B-18-DP-48-0001 \$ 0.00 \$ 0.00

<u>Total:</u> **\$ 534,732.00 \$ 534,732.00**

Other Funds: \$ 0.00

Total: \$ 534,732.00

Benefit Report Type:

Area Benefit (Census)

Proposed Beneficiaries Total Low Mod Low/Mod%

of Persons 678 561 82.74

Proposed Accomplishments

of Linear feet of Public Improvement

5664

LMI%: 41.06

Proposed budgets for organizations carrying out Activity:

Responsible Organization Organization Type Proposed Budget



MONT BELVIEU, CITY OF Local Government \$ 534,732.00

Location Description:

Construction shall take place in the City of Mont Belvieu at Hwy 147 - North Main St. to Langston Dr.

Activity Description:

The City of Mont Belvieu shall construct a gravity sewer line and shall complete all associated appurtenances. These activities will meet low to moderate income national objective.

Environmental Assessment: UNDERWAY

Environmental Reviews: None

Activity Attributes: None



Grantee Activity Number: INF HMID LMI 20-065-136-

C491 MontgomeryCounty F&D

Activity Title: Flood and Drainage

Activity Type: Activity Status:

Rehabilitation/reconstruction of a public improvement Under Way

Project Number: Project Title:

0006 Local Infrastructure Program

Projected Start Date: Projected End Date:

07/14/2020 08/30/2022

Project Draw Block by HUD: Project Draw Block Date by HUD:

Not Blocked 08/18/2024 by Denise Hall

Activity Draw Block by HUD: Activity Draw Block Date by HUD:

Block Drawdown By Grantee:Not Blocked

National Objective:

Not Blocked

Low/Mod: Benefit to low- and moderate-income persons/families

Total Budget:

Grant Number Total Budget Most Impacted and Distressed Budget

B-17-DM-48-0001 \$ 5,589,506.60 \$ 5,589,506.60

B-18-DP-48-0001 \$ 0.00 \$ 0.00

<u>Total:</u> **\$ 5,589,506.60 \$ 5,589,506.60**

Other Funds: \$ 0.00

Total: \$ 5,589,506.60

Benefit Report Type:

Area Benefit (Census)

Proposed Beneficiaries Total Low Mod Low/Mod%

of Persons 8895 4965 55.82

Proposed Accomplishments Total

of Elevated Structures

Activity funds eligible for DREF (Ike Only)

of cable feet of public utility

of Linear miles of Public Improvement

of Linear feet of Public Improvement 37300



Proposed budgets for organizations carrying out Activity:

Responsible Organization Organization Type Proposed Budget

Montgomery County Local Government \$ 5,589,506.60

Location Description:

Construction shall take place in Montgomery County at Porter Lane, Jerry Lane, Bobby Lane, Deuster Lane, Alexander Lane, Louise Lane, Porter Heights, Tamina Community, Tamina Community Detention Pond and South Porter.

Activity Description:

Montgomery County shall install new storm sewer pipe; replace storm sewer culverts; regrade roadside ditches; install outfall ditches and inlet boxes; provide fill and embankment work, topsoil, and associated pavement repair; create detention ponds, and a lift station with back-up generator for storm water conveyance; and shall complete all associated appurtenances. These activities will meet low to moderate income national objective.

Environmental	Assessment:	UNDERWAY

Environmental Reviews: None

Activity Attributes: None



Grantee Activity Number: INF_HMID_LMI_20-065-140-C594_Orange_F&D

Activity Title: Flood and Drainage

Activity Type:

Rehabilitation/reconstruction of a public improvement

Project Number:

0006

Projected Start Date:

09/13/2020

Project Draw Block by HUD:

Not Blocked

Activity Draw Block by HUD:

Not Blocked

Block Drawdown By Grantee:

Not Blocked

National Objective:

Low/Mod: Benefit to low- and moderate-income persons/families

Activity Status:

Under Way

Project Title:

Local Infrastructure Program

Projected End Date:

09/28/2022

Project Draw Block Date by HUD:

08/18/2024 by Denise Hall

Activity Draw Block Date by HUD:

08/18/2024 by Denise Hall

Total Budget:

Grant Number Total Budget Most Impacted and Distressed Budget

B-17-DM-48-0001 \$ 5,929,847.40 \$ 5,929,847.40

B-18-DP-48-0001 \$ 0.00 \$ 0.00

Total: \$5,929,847.40 \$5,929,847.40

Other Funds: \$ 0.00

Total: \$ 5,929,847.40

Benefit Report Type:

Area Benefit (Census)

Proposed Beneficiaries Total Low Mod Low/Mod%

of Persons 11856 6623 55.86

Proposed Accomplishments Total

of Elevated Structures

of Linear feet of Public Improvement 7780

LMI%: 49.34



Proposed budgets for organizations carrying out Activity:

Responsible OrganizationOrganization TypeProposed BudgetOrangeUnknown\$ 5,929,847.40

Location Description:

Construction shall take place in the City of Orange at Coopers Gully Channel Phase 2, Coopers Gully Channel Phase 3 and 22 Old Town Storm Gates.

Activity Description:

The City of Orange shall widen and concrete line ditches, repair bridge rip-rap and slope protection, install storm gates and replace storm outfall lines and complete all associated appurtenances. These activities will meet low to moderate income national objective.

Environmental Assessment:	UNDERWAY		
Environmental Reviews:	None		
Activity Attributes:	None		
Activity Supporting Documents:		None	



Grantee Activity Number: INF_HMID_LMI_20-065-140-C594_Orange_PF

Activity Title: Public Facilities

Activity Type:

Rehabilitation/reconstruction of public facilities

Project Number:

0006

Projected Start Date:

09/13/2020

Project Draw Block by HUD:

Not Blocked

Activity Draw Block by HUD:

Not Blocked

Block Drawdown By Grantee:

Not Blocked

National Objective:

Low/Mod: Benefit to low- and moderate-income persons/families

Activity Status:

Under Way

Project Title:

Local Infrastructure Program

Projected End Date:

09/28/2022

Project Draw Block Date by HUD:

08/18/2024 by Denise Hall

Activity Draw Block Date by HUD:

08/18/2024 by Denise Hall

Total Budget:

Grant Number Total Budget Most Impacted and Distressed Budget

B-17-DM-48-0001 \$ 809,000.00 \$ 809,000.00

B-18-DP-48-0001 \$ 0.00 \$ 0.00

Total: \$809,000.00 \$809,000.00

Other Funds: \$ 0.00

Total: \$809,000.00

Benefit Report Type:

Area Benefit (Census)

Proposed Beneficiaries Total Low Mod Low/Mod%

of Persons 10575 6290 59.48

Proposed Accomplishments Total

of Elevated Structures

of public facilities 3

LMI%: 50.18



Proposed budgets for organizations carrying out Activity:

Responsible OrganizationOrganization TypeProposed BudgetOrangeUnknown\$ 809,000.00

Location Description:

Equipment will be housed in the City of Orange at HC Pumper - 501 7th Street and HC SAR Vehicle - 1705 MacArthur Drive.

Activity Description:

The City of Orange shall purchase a custom high clearance fire pumper truck, and 2 high ground clearance vehicles. These activities will meet low to moderate income national objective.

Environmental Assessment: UNDERWAY

Environmental Reviews: None

Activity Attributes: None



Grantee Activity Number: INF_HMID_LMI_20-065-142-

C782 PortArthur F&D

Activity Title: Flood and Drainage

Activity Type:

Rehabilitation/reconstruction of a public improvement

Project Number:

0006

Projected Start Date:

02/24/2021

Project Draw Block by HUD:

Not Blocked

Activity Draw Block by HUD:

Not Blocked

Block Drawdown By Grantee:

Not Blocked

National Objective:

Low/Mod: Benefit to low- and moderate-income persons/families

Activity Status:

Under Way

Project Title:

Local Infrastructure Program

Projected End Date:

02/28/2023

Project Draw Block Date by HUD:

08/18/2024 by Denise Hall

Activity Draw Block Date by HUD:

08/18/2024 by Denise Hall

Total Budget:

Grant Number Total Budget Most Impacted and Distressed Budget

B-17-DM-48-0001 \$ 11,294,842.12 \$ 11,294,842.12

B-18-DP-48-0001 \$ 0.00 \$ 0.00

<u>Total:</u> **\$ 11,294,842.12 \$ 11,294,842.12**

Other Funds: \$ 0.00

Total: \$ 11,294,842.12

Benefit Report Type:

Area Benefit (Census)

Proposed Beneficiaries Total Low Mod Low/Mod%

1

of Persons 58366 32864 56.31

Proposed Accomplishments Total

of Targeted Section 3 Labor Hours
of Section 3 Labor Hours

of Total Labor Hours

of Elevated Structures

Activity funds eligible for DREF (Ike Only)



of cable feet of public utility

of Linear miles of Public Improvement

of Linear feet of Public Improvement 46864

LMI%: 51.88

Proposed budgets for organizations carrying out Activity:

Responsible OrganizationOrganization TypeProposed BudgetPort ArthurUnknown\$ 11,294,842.12

Location Description:

Construction shall take place in the City of Port Arthur at El Vista, Port Acres Community, Stonegate Retention Lake and Stonegate Golf Course.

Activity Description:

The City of Port Arthur shall install new storm sewer pipe; replace storm sewer culverts; regrade roadside ditches; install outfall ditches and inlet boxes; provide fill and embankment work, topsoil, and associated pavement repair; and shall complete all associated appurtenances. Subrecipient will also re-shape and create new retention basins. These activities will meet low to moderate income national objective.

Environmental Assessment: UNDERWAY

Environmental Reviews: None

Activity Attributes

Subject to Section 3 Requirements: Yes



Grantee Activity Number: INF_HMID_LMI_20-065-144-

C843 Beaumont WF

Activity Title: Water Facilities

Activity Type:

Construction/reconstruction of water/sewer lines or systems

Project Number:

0006

Projected Start Date:

03/10/2021

Project Draw Block by HUD:

Not Blocked

Activity Draw Block by HUD:

Not Blocked

Block Drawdown By Grantee:

Not Blocked

National Objective:

Low/Mod: Benefit to low- and moderate-income persons/families

Activity Status:

Under Way

Project Title:

Local Infrastructure Program

Projected End Date:

03/31/2023

Project Draw Block Date by HUD:

08/18/2024 by Denise Hall

Activity Draw Block Date by HUD:

08/18/2024 by Denise Hall

Total Budget:

Grant Number Total Budget Most Impacted and Distressed Budget

B-17-DM-48-0001 \$ 9,861,717.39 \$ 9,861,717.39

B-18-DP-48-0001 \$ 0.00 \$ 0.00

<u>Total:</u> **\$ 9,861,717.39 \$ 9,861,717.39**

Other Funds: \$ 0.00

Total: \$ 9,861,717.39

Benefit Report Type:

Area Benefit (Census)

Proposed Beneficiaries Total Low Mod Low/Mod%

of Persons 132905 78825 59.31

Proposed Accomplishments Total

of Targeted Section 3 Labor Hours 1
of Section 3 Labor Hours 1

of Total Labor Hours

Activity funds eligible for DREF (Ike Only)

of Linear miles of Public Improvement



of Linear feet of Public Improvement

17340

of public facilities

LMI%:	47.29

Proposed budgets for organizations carrying out Activity:

Responsible Organization Organization Type Proposed Budget

Beaumont Unknown \$ 9,861,717.39

Location Description:

Construction shall take place in the City of Beaumont at Pine Street Water Treatment Plant - 1550 Pine Street, Beaumont, Texas 77703.

Activity Description:

The City of Beaumont shall install a 42-in steel pipe waterline, a 36-in steel pipe waterline, manholes, dish head plug, pavement replacement and site work associated with construction and complete associated appurtenances. These activities will meet low to moderate income national objective.

Environmental Assessment: UNDERWAY

Environmental Reviews: None

Activity Attributes

Subject to Section 3 Requirements: Yes



Grantee Activity Number: INF_HMID_LMI_20-065-145-

C857 HardinCounty F&D

Activity Title: Flood and Drainage

Activity Type:

Rehabilitation/reconstruction of a public improvement

Project Number:

0006

Projected Start Date:

02/26/2021

Project Draw Block by HUD:

Not Blocked

Activity Draw Block by HUD:

Not Blocked

Block Drawdown By Grantee:

Not Blocked

National Objective:

Low/Mod: Benefit to low- and moderate-income persons/families

Activity Status:

Under Way

Project Title:

Local Infrastructure Program

Projected End Date:

05/31/2023

Project Draw Block Date by HUD:

08/18/2024 by Denise Hall

Activity Draw Block Date by HUD:

08/18/2024 by Denise Hall

Total Budget:

Grant Number Total Budget Most Impacted and Distressed Budget

B-17-DM-48-0001 \$ 3,331,962.52 \$ 3,331,962.52

B-18-DP-48-0001 \$ 0.00 \$ 0.00

<u>Total:</u> **\$ 3,331,962.52 \$ 3,331,962.52**

Other Funds: \$ 0.00

Total: \$ 3,331,962.52

Benefit Report Type:

Area Benefit (Census)

Proposed Beneficiaries Total Low Mod Low/Mod%

of Persons 1135 585 51.54

Proposed Accomplishments Total

of Targeted Section 3 Labor Hours 1
of Section 3 Labor Hours 1

of Total Labor Hours
of Elevated Structures

Activity funds eligible for DREF (Ike Only)



of cable feet of public utility

of Linear miles of Public Improvement

of Linear feet of Public Improvement

LMI%: 52.3

Proposed budgets for organizations carrying out Activity:

Responsible Organization

Organization Type

Proposed Budget

Hardin, County of

Local Government

\$ 3,331,962.52

Location Description:

Construction shall take place in Hardin County at Saratoga Detention Pond - North Tomlinson Road.

Activity Description:

Hardin County shall construct a detention pond and shall complete all associated appurtenances. These activities will meet low to moderate income national objective.

Environmental Assessment: UNDERWAY

Environmental Reviews: None

Activity Attributes

Subject to Section 3 Requirements: Yes



Grantee Activity Number: INF_HMID_LMI_20-065-145-

C857 HardinCounty PF

Activity Title: Public Facilities

Activity Type:

Rehabilitation/reconstruction of public facilities

Project Number:

0006

Projected Start Date:

02/26/2021

Project Draw Block by HUD:

Not Blocked

Activity Draw Block by HUD:

Not Blocked

Block Drawdown By Grantee:

Not Blocked

National Objective:

Low/Mod: Benefit to low- and moderate-income persons/families

Activity Status:

Under Way

Project Title:

Local Infrastructure Program

Projected End Date:

05/31/2023

Project Draw Block Date by HUD:

08/18/2024 by Denise Hall

Activity Draw Block Date by HUD:

08/18/2024 by Denise Hall

Total Budget:

Grant Number Total Budget Most Impacted and Distressed Budget

B-17-DM-48-0001 \$ 2,137,076.60 \$ 2,137,076.60

B-18-DP-48-0001 \$ 0.00 \$ 0.00

<u>Total:</u> **\$2,137,076.60 \$2,137,076.60**

Other Funds: \$ 0.00

Total: \$ 2,137,076.60

Benefit Report Type:

Area Benefit (Census)

Proposed Beneficiaries Total Low Mod Low/Mod%

1

of Persons 2370 1225 51.69

Proposed Accomplishments Total

of Targeted Section 3 Labor Hours
of Section 3 Labor Hours

of Total Labor Hours 1

of Elevated Structures

of Non-business Organizations benefitting



of public facilities 3

LMI%: 28.63

Proposed budgets for organizations carrying out Activity:

Responsible Organization Organization Type Proposed Budget

Hardin, County of Local Government \$2,137,076.60

Location Description:

Improvements shall take place in Hardin County at Saratoga Fire Department , Kountze Fire Department and Fire Protection Radio Tower and Equipment in Silsbee.

Activity Description:

Hardin County shall purchase a high clearance fire truck and truck mounted radios. And shall construct a free-standing radio tower and install equipmentand shall complete all associated appurtenances. These activities will meet low to moderate income national objective.

Environmental Assessment: UNDERWAY

Environmental Reviews: None

Activity Attributes

Subject to Section 3 Requirements: Yes



Grantee Activity Number: INF_HMID_LMI_20-065-145-

C857_HardinCounty_SI

Activity Title: Street Improvements

Activity Type:

Construction/reconstruction of streets

Project Number:

0006

Projected Start Date:

02/26/2021

Project Draw Block by HUD:

Not Blocked

Activity Draw Block by HUD:

Not Blocked

Block Drawdown By Grantee:

Not Blocked

National Objective:

Low/Mod: Benefit to low- and moderate-income persons/families

Activity Status:

Under Way

Project Title:

Local Infrastructure Program

Projected End Date:

05/31/2023

Project Draw Block Date by HUD:

08/18/2024 by Denise Hall

Activity Draw Block Date by HUD:

08/18/2024 by Denise Hall

Total Budget:

Grant Number Total Budget Most Impacted and Distressed Budget

B-17-DM-48-0001 \$ 2,775,192.79 \$ 2,775,192.79

B-18-DP-48-0001 \$ 0.00 \$ 0.00

<u>Total:</u> **\$2,775,192.79 \$2,775,192.79**

Other Funds: \$ 0.00

Total: \$ 2,775,192.79

Benefit Report Type:

Area Benefit (Census)

Proposed Beneficiaries Total Low Mod Low/Mod%

of Persons 645 435 67.44

Proposed Accomplishments Total

of Targeted Section 3 Labor Hours 1
of Section 3 Labor Hours 1

of Total Labor Hours

Activity funds eligible for DREF (Ike Only)

of Linear miles of Public Improvement



24000

LMI%: 11.85

Proposed budgets for organizations carrying out Activity:

Hardin, County of Local Government \$2,775,192.79

Location Description:

Construction shall take place in Hardin County at Gorse Store Road.

Activity Description:

Hardin County shall conduct roadway improvements by reconstructing the driving surface, sub-grade, road base milling, applying asphalt, and striping of several streets, repair a bridge and complete all associated appurtenances. These activities will meet low to moderate income national objective.

Environmental Assessment: UNDERWAY

Environmental Reviews: None

Activity Attributes

Subject to Section 3 Requirements: Yes



Grantee Activity Number: INF HMID LMI 20-065-146-

C865_RoseCity_F&D

Activity Title: Flood and Drainage

Activity Type:

Rehabilitation/reconstruction of a public improvement

Project Number:

0006

Projected Start Date:

02/01/2021

Project Draw Block by HUD:

Not Blocked

Activity Draw Block by HUD:

Not Blocked

Block Drawdown By Grantee:

Not Blocked

National Objective:

Low/Mod: Benefit to low- and moderate-income persons/families

Activity Status:

Under Way

Project Title:

Local Infrastructure Program

Projected End Date:

03/31/2023

Project Draw Block Date by HUD:

08/18/2024 by Denise Hall

Activity Draw Block Date by HUD:

08/18/2024 by Denise Hall

Total Budget:

Grant Number Total Budget Most Impacted and Distressed Budget

B-17-DM-48-0001 \$ 2,000,000.00 \$ 2,000,000.00

B-18-DP-48-0001 \$ 0.00 \$ 0.00

<u>Total:</u> **\$2,000,000.00 \$2,000,000.00**

Other Funds: \$ 0.00

Total: \$ 2,000,000.00

Benefit Report Type:

Area Benefit (Census)

Proposed Beneficiaries Total Low Mod Low/Mod%

of Persons 397 313 78.84

Proposed Accomplishments Total

of Targeted Section 3 Labor Hours 1
of Section 3 Labor Hours 1

of Total Labor Hours # of Elevated Structures

Activity funds eligible for DREF (Ike Only)



of cable feet of public utility
of Linear miles of Public Improvement
of Linear feet of Public Improvement

LMI%:	26.83
-------	-------

5600

Proposed budgets for organizations carrying out Activity:

Responsible OrganizationOrganization TypeProposed BudgetRose CityUnknown\$ 2,000,000.00

Location Description:

Construction shall take place in the City of Rose City at Existing channel between Rose City Dr. and Peacock St., Existing channel parallel to Camellia St., Existing Channel between Rose City Dr. and Cardinal Dr. and Existing Channel between Rose City Dr and Cardinal Dr.

Activity Description:

The City of Rose City shall improve existing drainage facilities by clearing, grubbing and excavating the drainage channel, installing concrete lining and road crossings and complete associated appurtenances. These activities will meet low to moderate income national objective.

Environmental Assessment: UNDERWAY

Environmental Reviews: None

Activity Attributes

Subject to Section 3 Requirements: Yes



Grantee Activity Number: INF_HMID_LMI_20-065-152-C921_Kountze_SF

Activity Title: Sewer Facilities

Activity Type:

Construction/reconstruction of water/sewer lines or systems

Project Number:

0006

Projected Start Date:

03/31/2021

Project Draw Block by HUD:

Not Blocked

Activity Draw Block by HUD:

Not Blocked

Block Drawdown By Grantee:

Not Blocked

National Objective:

Low/Mod: Benefit to low- and moderate-income persons/families

Activity Status:

Under Way

Project Title:

Local Infrastructure Program

Projected End Date:

06/30/2023

Project Draw Block Date by HUD:

08/18/2024 by Denise Hall

Activity Draw Block Date by HUD:

08/18/2024 by Denise Hall

Total Budget:

Grant Number Total Budget Most Impacted and Distressed Budget

B-17-DM-48-0001 \$ 1,414,984.00 \$ 1,414,984.00

B-18-DP-48-0001 \$ 0.00 \$ 0.00

Total: \$ 1,414,984.00 \$ 1,414,984.00

Other Funds: \$ 0.00

Total: \$ 1,414,984.00

Benefit Report Type:

Area Benefit (Census)

Proposed Beneficiaries	Total	Low	Mod	Low/Mod%
# of Persons	585		311	53.16
Proposed Accomplishments		Total		
# of Targeted Section 3 Labor Hours		1		

of Section 3 Labor Hours 1
of Total Labor Hours 1

Activity funds eligible for DREF (Ike Only)

of Linear miles of Public Improvement

of Linear feet of Public Improvement 5440



of public facilities 1

LMI%: 52.21

Proposed budgets for organizations carrying out Activity:

Kountze Unknown \$ 1,414,984.00

Location Description:

Construction shall take place in the City of Kountze at City Wastewater Treatment Plant and Sewer Collection System Improvements thought out the city.

Activity Description:

The City of Kountze shall rehabilitate sewer lines; demolish the existing lift station and construct a new lift station to include submersible sewage pumps, piping, a wet well extension top, a steel access platform with stairs and railings, electrical systems, and chain link fence and gate complete associated appurtenances. These activities will meet low to moderate income national objective.

Environmental Assessment: UNDERWAY

Environmental Reviews: None

Activity Attributes

Subject to Section 3 Requirements: Yes



Grantee Activity Number: INF_HMID_LMI_20-065-152-C921_Kountze_SI

Activity Title: Street Improvements

Activity Type:

Construction/reconstruction of streets

Project Number:

0006

Projected Start Date:

03/31/2021

Project Draw Block by HUD:

Not Blocked

Activity Draw Block by HUD:

Not Blocked

Block Drawdown By Grantee:

Not Blocked

National Objective:

Low/Mod: Benefit to low- and moderate-income persons/families

Activity Status:

Under Way

Project Title:

Local Infrastructure Program

Projected End Date:

06/30/2023

Project Draw Block Date by HUD:

08/18/2024 by Denise Hall

Activity Draw Block Date by HUD:

08/18/2024 by Denise Hall

Total Budget:

Grant Number Total Budget Most Impacted and Distressed Budget

B-17-DM-48-0001 \$ 313,320.28 \$ 313,320.28

B-18-DP-48-0001 \$ 0.00 \$ 0.00

<u>Total:</u> **\$ 313,320.28 \$ 313,320.28**

Other Funds: \$ 0.00

Total: \$ 313,320.28

Benefit Report Type:

Area Benefit (Census)

Proposed Beneficiaries	Total	Low	Mod	Low/Mod%
# of Persons	28		16	57.14

Proposed AccomplishmentsTotal# of Targeted Section 3 Labor Hours1# of Section 3 Labor Hours1# of Total Labor Hours1

Activity funds eligible for DREF (Ike Only)

of Linear miles of Public Improvement

of Linear feet of Public Improvement 2250



LMI%:	42.17
LMI%:	42.1

Responsible Organization Organization Type Proposed Budget

Kountze Unknown \$313,320.28

Location Description:

Construction shall take place in the City of Kountze at Walter Lane.

Activity Description:

The City of Kountze shall repair and reconstruction a street with sediment control fence, lime-fly ash treatment, two-inch HMAC, reinforced concrete pipe, box culvert and headwalls, and complete all associated appurtenances. These activities will meet low to moderate income national objective.

Environmental Assessment: UNDERWAY

Environmental Reviews: None

Activity Attributes

Subject to Section 3 Requirements: Yes



Grantee Activity Number: INF HMID NA 20-065-098-

C270 AransasCounty PLAN

Activity Title: Planning Study

Activity Type:

Planning

Project Number:

0006

Projected Start Date:

06/23/2020

Project Draw Block by HUD:

Not Blocked

Activity Draw Block by HUD:

Not Blocked

Block Drawdown By Grantee:

Not Blocked

National Objective:

Not Applicable (for Planning/Administration or Unprogrammed

Funds only)

Activity Status:

Under Way

Project Title:

Local Infrastructure Program

Projected End Date:

08/31/2022

Project Draw Block Date by HUD:

08/18/2024 by Denise Hall

Activity Draw Block Date by HUD:

08/18/2024 by Denise Hall

Total Budget:

Most Impacted and Distressed Budget Grant Number Total Budget

B-17-DM-48-0001 \$ 398,925.00 \$ 398,925.00

B-18-DP-48-0001 \$ 0.00 \$ 0.00

Total: \$ 398,925.00 \$ 398,925.00

Other Funds: \$ 0.00

Total: \$ 398,925.00

Benefit Report Type:

Area Benefit (Census)

Proposed Beneficiaries Total Mod Low Low/Mod%

of Persons 0.0

Proposed Accomplishments Total

of community engagement meetings/events

of Plans or Planning Products

Activity funds eligible for DREF (Ike Only)

LMI%: 39.04



Responsible Organization Type Proposed Budget

Aransas, County Of Local Government \$ 398,925.00

Location Description:

Activities shall take place in Aransas County. Zip Codes 78336, 78358 and 78382.

Activity Description:

Aransas County will conduct a Feasibility/Planning Study to determine how a protected fiber optic communications loop could prevent failure of communications systems in future storms.

Environmental Assessment: UNDERWAY

Environmental Reviews: None

Activity Attributes: None



Grantee Activity Number: INF HMID NA 20-065-107-

C294 WhartonCounty PLAN

Activity Title: Planning Study

Activity Type:

Planning

Project Number:

0006

Projected Start Date:

04/28/2020

Project Draw Block by HUD:

Not Blocked

Activity Draw Block by HUD:

Not Blocked

Block Drawdown By Grantee:

Not Blocked

National Objective:

Not Applicable (for Planning/Administration or Unprogrammed

Funds only)

Activity Status:

Under Way

Project Title:

Local Infrastructure Program

Projected End Date:

07/30/2022

Project Draw Block Date by HUD:

08/18/2024 by Denise Hall

Activity Draw Block Date by HUD:

08/18/2024 by Denise Hall

Total Budget:

Grant Number Total Budget Most Impacted and Distressed Budget

B-17-DM-48-0001 \$ 110,689.00 \$ 110,689.00

B-18-DP-48-0001 \$ 0.00 \$ 0.00

\$ 110,689.00 \$ 110,689.00 Total:

Other Funds: \$ 0.00

Total: \$ 110,689.00

Benefit Report Type:

Area Benefit (Census)

Proposed Beneficiaries Total Mod Low Low/Mod%

of Persons 0.0

Proposed Accomplishments Total

of community engagement meetings/events

of Plans or Planning Products

Activity funds eligible for DREF (Ike Only)

LMI%: 42.29



Responsible Organization

Organization Type

Proposed Budget

Wharton, County of

Local Government

\$ 110,689.00

Location Description:

Activities shall take place in Wharton County at Lower Peach Creek - Upstream by Lee & Lane to Downstream to the San Bernard River.

Activity Description:

Wharton County shall conduct a Hydraulic Analysis Study of Lower Peach Creek from Lee¿s Lane to the San Bernard River. The study will include development of an unsteady HEC-RAS/2D hydraulic model, which will be used to evaluate localized rainfall flooding and regional Colorado River flooding and to evaluate the 2-year, 10-year, 25-year, 100-year, and 500-year flood risk in the region.

risk in the region.			
Environmental Assessment	UNDERWAY		
Environmental Reviews:	None		
Activity Attributes:	None		
Activity Supporting Documents:		None	



Grantee Activity Number: INF_HMID_NA_20-065-120-C407_Vidor_PLAN

Activity Title: Planning Study

Activity Type:

Planning

Project Number:

0006

Projected Start Date:

06/14/2020

Project Draw Block by HUD:

Not Blocked

Activity Draw Block by HUD:

Not Blocked

Block Drawdown By Grantee:

Not Blocked

National Objective:

Not Applicable (for Planning/Administration or Unprogrammed Funds only)

Activity Status:

Under Way

Project Title:

Local Infrastructure Program

Projected End Date:

08/30/2022

Project Draw Block Date by HUD:

08/18/2024 by Denise Hall

Activity Draw Block Date by HUD:

08/18/2024 by Denise Hall

Total Budget:

Grant Number Total Budget Most Impacted and Distressed Budget

B-17-DM-48-0001 \$ 424,000.00 \$ 424,000.00

B-18-DP-48-0001 \$ 0.00 \$ 0.00

<u>Total:</u> **\$ 424,000.00 \$ 424,000.00**

Other Funds: \$ 0.00

Total: \$ 424,000.00

Benefit Report Type:

Area Benefit (Census)

Proposed Beneficiaries Total Low Mod Low/Mod%

of Persons 0.0

Proposed Accomplishments Total

of community engagement meetings/events

of Plans or Planning Products

Activity funds eligible for DREF (Ike Only)

LMI%: 47.12



Activity Supporting Documents:

Responsible Organization		Organization Type	Proposea Buage
Vidor		Unknown	\$ 424,000.00
Location Description:			
Activities shall take place at Anderso	on Gully in the City of Vidor.		
Activity Description:			
The City of Vidor will conduct a plant information gained to construct impro	•	area affected by Hurricane Harvey. The C d loss.	ity will utilize the
Environmental Assessmen	nt: UNDERWAY		
Environmental Reviews:	None		
Activity Attributes:	None		

None



Grantee Activity Number: INF_HMID_NA_20-065-121-

C408 JeffersonCounty PLAN

Activity Title: Planning Study

Activity Type:

Planning

Project Number:

0006

Projected Start Date:

05/28/2020

Project Draw Block by HUD:

Not Blocked

Activity Draw Block by HUD:

Not Blocked

Block Drawdown By Grantee:

Not Blocked

National Objective:

Not Applicable (for Planning/Administration or Unprogrammed Funds only)

Activity Status:

Under Way

Project Title:

Local Infrastructure Program

Projected End Date:

08/30/2022

Project Draw Block Date by HUD:

08/18/2024 by Denise Hall

Activity Draw Block Date by HUD:

08/18/2024 by Denise Hall

Total Budget:

Grant Number Total Budget Most Impacted and Distressed Budget

B-17-DM-48-0001 \$ 227,582.00 \$ 227,582.00

B-18-DP-48-0001 \$ 0.00 \$ 0.00

<u>Total:</u> **\$ 227,582.00 \$ 227,582.00**

Other Funds: \$ 0.00

Total: \$ 227,582.00

Benefit Report Type:

Area Benefit (Census)

Proposed Beneficiaries Total Low Mod Low/Mod%

of Persons 0.0

Proposed Accomplishments Total

of community engagement meetings/events

of Plans or Planning Products

Activity funds eligible for DREF (Ike Only)

LMI%: 36.6



None

Location Description:
Activities shall take place at Mayhaw Bayou Drainage Study Update.

Activity Description:
Jefferson County will conduct a drainage study to assess the downstream effects of culvert crossings located at IH-10 and Ditch M400 and Ditch M400A, lateral of Mayhaw Bayou.

Organization Type

Proposed Budget

Environmental Assessment: UNDERWAY

Activity Attributes: None

Responsible Organization

Environmental Reviews:



Grantee Activity Number: INF_HMID_SB_20-065-120-C407_Vidor_C&D

Activity Title: Clearance and Demolition

Activity Type:

Clearance and Demolition

Project Number:

0006

Projected Start Date:

06/15/2020

Project Draw Block by HUD:

Not Blocked

Activity Draw Block by HUD:

Not Blocked

Block Drawdown By Grantee:

Not Blocked

National Objective:

Slums and Blight: Aid in the elimination/prevention of slums and

blight

Activity Status:

Under Way

Project Title:

Local Infrastructure Program

Projected End Date:

08/31/2022

Project Draw Block Date by HUD:

08/18/2024 by Denise Hall

Activity Draw Block Date by HUD:

08/18/2024 by Denise Hall

Total Budget:

Grant Number Total Budget Most Impacted and Distressed Budget

B-17-DM-48-0001 \$ 700,943.50 \$ 700,943.50

B-18-DP-48-0001 \$ 0.00 \$ 0.00

<u>Total:</u> **\$700,943.50 \$700,943.50**

Other Funds: \$ 0.00

Total: \$ 700,943.50

Benefit Report Type:

Area Benefit (Census)

Proposed Beneficiaries Total Low Mod Low/Mod%

of Persons 10730 0.00

Proposed Accomplishments Total

of Singlefamily Units 38

of Multifamily Units

of Housing Units 38

of Targeted Section 3 Labor Hours

of Section 3 Labor Hours

of Total Labor Hours



Activity funds eligible for DREF (Ike	Only)		
# of Non-business Organizations be	enefitting		
# of Businesses			
# of public facilities			
# of buildings (non-residential)			
# of Properties			
LMI%:			33.55
Proposed budgets for or	rganizations carrying	out Activity:	
Responsible Organization		Organization Type	Proposed Budge
Vidor		Unknown	\$ 700,943.50
Location Description:			
Activities shall take place in the Ci	ty of Vidor. Zip Code 77662.		
Activity Description:			
The City of Vidor shall conduct cle activities will meet the slum and bl		ies on abandoned homes on a slum and l	olight spot basis. These
Environmental Assessm	ent: UNDERWAY		
Environmental Reviews:	None		
Activity Attributes:	None		
Activity Supporting Docume	nts:	None	

None



Grantee Activity Number: INF_HMID_UN_20-065-013-C049_JasperCounty

Activity Title: Street Improvements

Activity Type:

Construction/reconstruction of streets

Project Number:

0006

Projected Start Date:

11/05/2019

Project Draw Block by HUD:

Not Blocked

Activity Draw Block by HUD:

Not Blocked

Block Drawdown By Grantee:

Not Blocked

National Objective:

Urgent Need: A community development need having a particular urgency because existing conditions pose a serious and immediate

threat to the health and welfare of the community

Activity Status:

Under Way

Project Title:

Local Infrastructure Program

Projected End Date:

02/28/2022

Project Draw Block Date by HUD:

08/18/2024 by Denise Hall

Activity Draw Block Date by HUD:

08/18/2024 by Denise Hall

Total Budget:

Grant Number Total Budget Most Impacted and Distressed Budget

B-17-DM-48-0001 \$ 389,419.36 \$ 389,419.36

B-18-DP-48-0001 \$ 0.00 \$ 0.00

Total: \$ 389,419.36 \$ 389,419.36

Other Funds: \$ 0.00

Total: \$ 389,419.36

Benefit Report Type:

Area Benefit (Census)

Proposed Beneficiaries Total Low Mod Low/Mod%

of Persons 163 0.00

Proposed Accomplishments Total

of Linear feet of Public Improvement 70

LMI%: 18.92



Responsible Organization

Organization Type

Proposed Budget

Jasper County

Local Government

\$ 389,419.36

Location Description:

Construction shall take place in Jasper County at CR 826 Bridge.

Activity Description:

Jasper County shall repair and reconstruct the driving surface, sub-grade, and road base by milling, applying asphalt, and striping; replace a culvert for one street; replace three bridges to include repairs to roadside ditches; and complete all associated appurtenances. These activities will meet the urgent need national objective.

Environmental Assessment: UNDERWAY

Environmental Reviews: None

Activity Attributes: None



Grantee Activity Number: INF HMID UN 20-065-027-C092 Nome

Activity Title: Street Improvements

Activity Type:

Construction/reconstruction of streets

Project Number:

0006

Projected Start Date:

11/14/2019

Project Draw Block by HUD:

Not Blocked

Activity Draw Block by HUD:

Not Blocked

Block Drawdown By Grantee:

Not Blocked

National Objective:

Urgent Need: A community development need having a particular urgency because existing conditions pose a serious and immediate threat to the health and welfare of the community

Activity Status:

Under Way

Project Title:

Local Infrastructure Program

Projected End Date:

11/30/2021

Project Draw Block Date by HUD:

08/18/2024 by Denise Hall

Activity Draw Block Date by HUD:

08/18/2024 by Denise Hall

Total Budget:

Grant Number Total Budget Most Impacted and Distressed Budget

B-17-DM-48-0001 \$ 58,409.45 \$ 58,409.45

B-18-DP-48-0001 \$ 0.00 \$ 0.00

<u>Total:</u> **\$58,409.45 \$58,409.45**

Other Funds: \$ 0.00

Total: \$ 58,409.45

Benefit Report Type:

Area Benefit (Census)

Proposed Beneficiaries Total Low Mod Low/Mod%

of Persons 7 0.00

Proposed Accomplishments Total

of Linear feet of Public Improvement 715

LMI%: 31.76



Responsible Organization Type Proposed Budget

Nome Local Government \$58,409.45

Location Description:

Construction shall take place in the City of Nome at South Briarwood.

Activity Description:

The City of Nome shall repair and reconstruct the driving surface, sub-grade, and road base by milling, applying 2¿ Hot Mix Asphalt Concrete, striping of several streets with incidental repairs, and completing associated appurtenances. These activities will meet the urgent need national objective.

Environmental Assessment: UNDERWAY

Environmental Reviews: None

Activity Attributes: None



Grantee Activity Number: INF_HMID_UN_20-065-029-C096_Dickinson

Activity Title: Flood and Drainage Facilities

Activity Type:

Rehabilitation/reconstruction of a public improvement

Project Number:

0006

Projected Start Date:

11/19/2019

Project Draw Block by HUD:

Not Blocked

Activity Draw Block by HUD:

Not Blocked

Block Drawdown By Grantee:

Not Blocked

National Objective:

Urgent Need: A community development need having a particular urgency because existing conditions pose a serious and immediate

threat to the health and welfare of the community

Activity Status:

Under Way

Project Title:

Local Infrastructure Program

Projected End Date:

11/30/2022

Project Draw Block Date by HUD:

08/18/2024 by Denise Hall

Activity Draw Block Date by HUD:

08/18/2024 by Denise Hall

Total Budget:

Grant Number Total Budget Most Impacted and Distressed Budget

B-17-DM-48-0001 \$ 1,377,150.00 \$ 1,377,150.00

B-18-DP-48-0001 \$ 0.00 \$ 0.00

<u>Total:</u> **\$ 1,377,150.00 \$ 1,377,150.00**

Other Funds: \$ 0.00

Total: \$ 1,377,150.00

Benefit Report Type:

Area Benefit (Census)

Proposed Beneficiaries Total Low Mod Low/Mod%

of Persons 855 0.00

Proposed Accomplishments

of Targeted Section 3 Labor Hours

of Section 3 Labor Hours

of Total Labor Hours

of Elevated Structures

Activity funds eligible for DREF (Ike Only)

Total



of cable feet of public utility
of Linear miles of Public Improvement

of Linear feet of Public Improvement

LMI%: 22.75

7400

Proposed budgets for organizations carrying out Activity:

Responsible OrganizationOrganization TypeProposed BudgetDickinsonUnknown\$ 1,377,150.00

Location Description:

Construction shall take place in the City of Dickinson at the Pin Oak Drive Drainage Improvements.

Activity Description:

The City of Dickinson shall install reinforced concrete pipe, modify existing culverts, desilt ditches, perform associated pavement repair, and complete associated appurtenances. These activities meet the urgent need national objective.

Environmental Assessment: UNDERWAY

Environmental Reviews: None

Activity Attributes: None



Grantee Activity Number: INF_HMID_UN_20-065-039-C120_Groves_SF

Activity Title: Sewer Facilities

Activity Type:

Construction/reconstruction of water/sewer lines or systems

Project Number:

0006

Projected Start Date:

12/27/2019

Project Draw Block by HUD:

Not Blocked

Activity Draw Block by HUD:

Not Blocked

Block Drawdown By Grantee:

Not Blocked

National Objective:

Urgent Need: A community development need having a particular urgency because existing conditions pose a serious and immediate threat to the health and welfare of the community

Activity Status:

Under Way

Project Title:

Local Infrastructure Program

Projected End Date:

01/31/2023

Project Draw Block Date by HUD:

08/18/2024 by Denise Hall

Activity Draw Block Date by HUD:

08/18/2024 by Denise Hall

Total Budget:

Grant Number Total Budget Most Impacted and Distressed Budget

B-17-DM-48-0001 \$ 1,073,482.50 \$ 1,073,482.50

B-18-DP-48-0001 \$ 0.00 \$ 0.00

<u>Total:</u> **\$ 1,073,482.50 \$ 1,073,482.50**

Other Funds: \$ 0.00

Total: \$ 1,073,482.50

Benefit Report Type:

Area Benefit (Census)

Proposed Beneficiaries Total Low Mod Low/Mod%

of Persons 15685 0.00

Proposed Accomplishments Total

of public facilities 1

LMI%: 28.53



Responsible Organization Organization Type Proposed Budget \$ 1,073,482.50

Groves Unknown

Location Description:

Construction shall take place in the City of Groves at Taft Lift Station - 2661 Taft Street.

Activity Description:

The City of Groves shall bypass the current facility, construct a new flow control box, rehabilitate the existing junction box, abandon the existing wet well at the Taft Lift Station, and complete associated appurtenances. These activities will meet the urgent need national objective.

Environmental Assessment: UNDERWAY

Environmental Reviews: None

Activity Attributes: None



Grantee Activity Number: INF_HMID_UN_20-065-039-C120_Groves_SI

Activity Title: Street Improvements

Activity Type:

Construction/reconstruction of streets

Project Number:

0006

Projected Start Date:

12/27/2019

Project Draw Block by HUD:

Not Blocked

Activity Draw Block by HUD:

Not Blocked

Block Drawdown By Grantee:

Not Blocked

National Objective:

Urgent Need: A community development need having a particular urgency because existing conditions pose a serious and immediate

threat to the health and welfare of the community

Activity Status:

Under Way

Project Title:

Local Infrastructure Program

Projected End Date:

01/31/2023

Project Draw Block Date by HUD:

08/18/2024 by Denise Hall

Activity Draw Block Date by HUD:

08/18/2024 by Denise Hall

Total Budget:

Grant Number Total Budget Most Impacted and Distressed Budget

B-17-DM-48-0001 \$ 2,193,731.07 \$ 2,193,731.07

B-18-DP-48-0001 \$ 0.00 \$ 0.00

<u>Total:</u> **\$ 2,193,731.07 \$ 2,193,731.07**

Other Funds: \$ 0.00

Total: \$ 2,193,731.07

Benefit Report Type:

Area Benefit (Census)

Proposed Beneficiaries Total Low Mod Low/Mod%

of Persons 5000 0.00

Proposed Accomplishments Total

of Linear feet of Public Improvement 15042

LMI%: 32.9



Responsible Organization Organization Type Proposed Budget

Groves Unknown \$ 2,193,731.07

Location Description:

Construction shall take place in the City of Groves at South Avenue, Bay Street, Woodlawn Street, Allison Street, Real Boulevard, Jackson Boulevard, Mire Street, Willis Street, Ruby Drive, Cooley Avenue, Smith Street, 25th Street, and Graves Avenue.

Activity Description:

The City of Groves shall rework existing base, add additional flexible base, install two-course surface treatment, adjust water valve boxes and manhole tops, and complete all associated appurtenances. These activities will meet the urgent need national objective.

Environmental Assessment	: UNDERWAY		
Environmental Reviews:	None		
Activity Attributes:	None		
Activity Supporting Documents:		None	



Grantee Activity Number: INF HMID UN 20-065-049-C156 China

Activity Title: Street Improvements

Activity Type:

Construction/reconstruction of streets

Project Number:

0006

Projected Start Date:

12/20/2019

Project Draw Block by HUD:

Not Blocked

Activity Draw Block by HUD:

Not Blocked

Block Drawdown By Grantee:

Not Blocked

National Objective:

Urgent Need: A community development need having a particular urgency because existing conditions pose a serious and immediate

threat to the health and welfare of the community

Activity Status:

Under Way

Project Title:

Local Infrastructure Program

Projected End Date:

01/31/2022

Project Draw Block Date by HUD:

08/18/2024 by Denise Hall

Activity Draw Block Date by HUD:

08/18/2024 by Denise Hall

Total Budget:

Grant Number Total Budget Most Impacted and Distressed Budget

B-17-DM-48-0001 \$ 86,187.76 \$ 86,187.76

B-18-DP-48-0001 \$ 0.00 \$ 0.00

Total: \$86,187.76 \$86,187.76

Other Funds: \$ 0.00

Total: \$86,187.76

Benefit Report Type:

Area Benefit (Census)

Proposed Beneficiaries Total Low Mod Low/Mod%

of Persons 14 0.00

Proposed Accomplishments Total

of Linear feet of Public Improvement 2010

LMI%: 41.24



Responsible Organization Organization Type Proposed Budget

 China
 Unknown
 \$ 86,187.76

Location Description:

Construction shall take place in the City of China at Barnett Road.

Activity Description:

The City of China shall repair and reconstruct the driving surface, re-work base material, add additional flexible base, adjust water valve boxes and manhole tops, install surface treatment and striping of several streets, and complete all associated appurtenances. These activities will meet the urgent need national objective.

Environmental Assessment: UNDERWAY

Environmental Reviews: None

Activity Attributes: None



Grantee Activity Number: INF_HMID_UN_20-065-069-C195_Lumberton

Activity Title: Street Improvements

Activity Type:

Construction/reconstruction of streets

Project Number:

0006

Projected Start Date:

01/21/2020

Project Draw Block by HUD:

Not Blocked

Activity Draw Block by HUD:

Not Blocked

Block Drawdown By Grantee:

Not Blocked

National Objective:

Urgent Need: A community development need having a particular urgency because existing conditions pose a serious and immediate

threat to the health and welfare of the community

Activity Status:

Under Way

Project Title:

Local Infrastructure Program

Projected End Date:

04/30/2022

Project Draw Block Date by HUD:

08/18/2024 by Denise Hall

Activity Draw Block Date by HUD:

08/18/2024 by Denise Hall

Total Budget:

Grant Number Total Budget Most Impacted and Distressed Budget

B-17-DM-48-0001 \$ 751,192.00 \$ 751,192.00

B-18-DP-48-0001 \$ 0.00 \$ 0.00

<u>Total:</u> **\$751,192.00 \$751,192.00**

Other Funds: \$ 0.00

Total: \$ 751,192.00

Benefit Report Type:

Area Benefit (Census)

Proposed Beneficiaries Total Low Mod Low/Mod%

of Persons 177 0.00

Proposed Accomplishments Total

of Linear feet of Public Improvement 8409

LMI%: 11.08



Responsible OrganizationOrganization TypeProposed BudgetLumbertonUnknown\$ 751,192.00

Location Description:

Construction shall take place in the City of Lumberton at Mark Loop, Michael Loop (1), Michael Loop (2), John Loop and Taft Ave.

Activity Description:

The City of Lumberton shall repair and reconstruct the driving surface, sub-grade, and road base by milling, applying asphalt, and striping of several streets with incidental repairs to roadside ditches, and complete all associated appurtenances. These activities will meet the urgent need national objective.

Environmental Assessment:	UNDERWAY		
Environmental Reviews:	None		
Activity Attributes:	None		
Activity Supporting Documents:		None	



Grantee Activity Number: INF HMID UN 20-065-079-

C231 ColoradoCounty

Activity Title: Flood and Drainage Facilities

Activity Type:

Rehabilitation/reconstruction of a public improvement

Project Number:

0006

Projected Start Date:

02/24/2020

Project Draw Block by HUD:

Not Blocked

Activity Draw Block by HUD:

Not Blocked

Block Drawdown By Grantee:

Not Blocked

National Objective:

Urgent Need: A community development need having a particular urgency because existing conditions pose a serious and immediate

threat to the health and welfare of the community

Activity Status:

Under Way

Project Title:

Local Infrastructure Program

Projected End Date:

04/29/2022

Project Draw Block Date by HUD:

08/18/2024 by Denise Hall

Activity Draw Block Date by HUD:

08/18/2024 by Denise Hall

Total Budget:

Grant Number Total Budget Most Impacted and Distressed Budget

B-17-DM-48-0001 \$ 227,232.00 \$ 227,232.00

B-18-DP-48-0001 \$ 0.00 \$ 0.00

<u>Total:</u> **\$ 227,232.00 \$ 227,232.00**

Other Funds: \$ 0.00

Total: \$ 227,232.00

Benefit Report Type:

Area Benefit (Census)

Proposed Beneficiaries Total Low Mod Low/Mod%

of Persons 9 0.00

Proposed Accomplishments Total

of Linear feet of Public Improvement 60

LMI%: 41.18



Colorado, County of Local Government \$ 227,232.00

Location Description:

Construction shall take place in Colorado County in the City of Alleyton at CR 103.

Activity Description:

Colorado County shall remove existing culverts, install new larger culverts and wingwalls with associated ancillary road work, and complete associated appurtenances. These activities meets the urgent need national objective.

Environmental Assessment: UNDERWAY

Environmental Reviews: None

Activity Attributes: None



Grantee Activity Number: INF_HMID_UN_20-065-087-

C248 TylerCounty WF

Activity Title: Water Facilities

Activity Type:

Construction/reconstruction of water/sewer lines or systems

Project Number:

0006

Projected Start Date:

03/02/2020

Project Draw Block by HUD:

Not Blocked

Activity Draw Block by HUD:

Not Blocked

Block Drawdown By Grantee:

Not Blocked

National Objective:

Urgent Need: A community development need having a particular urgency because existing conditions pose a serious and immediate

threat to the health and welfare of the community

Activity Status:

Under Way

Project Title:

Local Infrastructure Program

Projected End Date:

05/30/2022

Project Draw Block Date by HUD:

08/18/2024 by Denise Hall

Activity Draw Block Date by HUD:

08/18/2024 by Denise Hall

Total Budget:

Grant Number Total Budget Most Impacted and Distressed Budget

B-17-DM-48-0001 \$ 190,562.50 \$ 190,562.50

B-18-DP-48-0001 \$ 0.00 \$ 0.00

<u>Total:</u> **\$ 190,562.50 \$ 190,562.50**

Other Funds: \$ 0.00

Total: \$ 190,562.50

Benefit Report Type:

Area Benefit (Census)

Proposed Beneficiaries Total Low Mod Low/Mod%

of Persons 2465 0.00

Proposed Accomplishments Total

of public facilities 2

LMI%: 49.46



Responsible OrganizationOrganization TypeProposed BudgetTyler CountyUnknown\$ 190,562.50

Location Description:

Construction shall take place in Tyler County at Hwy 190 Pumping Station and Industrial Park Water Well.

Activity Description:

Tyler County shall install new natural gas generators, perform SCADA system modifications, and complete associated appurtenances. These activities will meet the urgent need national objective.

Environmental Assessment: UNDERWAY

Environmental Reviews: None

Activity Attributes: None



Grantee Activity Number: INF_HMID_UN_20-065-088-C249_SourLake_SI

Activity Title: Street Improvements

Activity Type:

Construction/reconstruction of streets

Project Number:

0006

Projected Start Date:

02/14/2020

Project Draw Block by HUD:

Not Blocked

Activity Draw Block by HUD:

Not Blocked

Block Drawdown By Grantee:

Not Blocked

National Objective:

Urgent Need: A community development need having a particular urgency because existing conditions pose a serious and immediate

threat to the health and welfare of the community

Activity Status:

Under Way

Project Title:

Local Infrastructure Program

Projected End Date:

04/30/2022

Project Draw Block Date by HUD:

08/18/2024 by Denise Hall

Activity Draw Block Date by HUD:

08/18/2024 by Denise Hall

Total Budget:

Grant Number Total Budget Most Impacted and Distressed Budget

B-17-DM-48-0001 \$ 156,818.95 \$ 156,818.95

B-18-DP-48-0001 \$ 0.00 \$ 0.00

<u>Total:</u> **\$ 156,818.95 \$ 156,818.95**

Other Funds: \$ 0.00

Total: \$ 156,818.95

Benefit Report Type:

Area Benefit (Census)

Proposed Beneficiaries Total Low Mod Low/Mod%

of Persons 79 0.00

Proposed Accomplishments Total

of Linear feet of Public Improvement 3250

LMI%: 31.92



Responsible Organization Type Proposed Budget

Sour Lake Unknown \$ 156,818.95

Location Description:

Construction shall take place in the City of Sour Lake at Gustan Street and Shady Lane.

Activity Description:

The City of Sour Lake shall repair and reconstruct the driving surface, sub-grade, and road base by milling, applying asphalt, and striping of several streets with incidental repairs to roadside and shall complete all associated appurtenances. These activities will meet the urgent need national objective.

Environmental Assessment: UNDERWAY

Environmental Reviews: None

Activity Attributes: None



Grantee Activity Number: INF_HMID_UN_20-065-089-C250_Katy

Activity Title: Flood and Drainage Facilities

Activity Type:

Rehabilitation/reconstruction of a public improvement

Project Number:

0006

Projected Start Date:

02/21/2020

Project Draw Block by HUD:

Not Blocked

Activity Draw Block by HUD:

Not Blocked

Block Drawdown By Grantee:

Not Blocked

National Objective:

Urgent Need: A community development need having a particular urgency because existing conditions pose a serious and immediate

threat to the health and welfare of the community

Activity Status:

Under Way

Project Title:

Local Infrastructure Program

Projected End Date:

04/30/2022

Project Draw Block Date by HUD:

08/18/2024 by Denise Hall

Activity Draw Block Date by HUD:

08/18/2024 by Denise Hall

Total Budget:

Grant Number Total Budget Most Impacted and Distressed Budget

B-17-DM-48-0001 \$ 237,014.00 \$ 237,014.00

B-18-DP-48-0001 \$ 0.00 \$ 0.00

Total: \$237,014.00 \$237,014.00

Other Funds: \$ 0.00

Total: \$ 237,014.00

Benefit Report Type:

Area Benefit (Census)

Proposed Beneficiaries Total Low Mod Low/Mod%

of Persons 36 0.00

Proposed Accomplishments Total

of Linear feet of Public Improvement 1345

LMI%: 9.32



Activity Supporting Documents:

Responsible Organization Katy, City of		Organization Type Local Government	Proposed Budget \$ 237,014.00
Location Description:			
Construction shall take place in the Cit	y of Katy at Danover Storm Sewer.		
Activity Description:			
The City of Katy shall replace storm se These activities meets the urgent need	wer pipes with associated pavement repart national objective.	ir and complete associated ap	ppurtenances.
Environmental Assessment	: UNDERWAY		
Environmental Reviews:	None		
Activity Attributes:	None		

None



Grantee Activity Number: INF_HMID_UN_20-065-090-C252_Rockport

Activity Title: Flood and Drainage Facilities

Activity Type:

Rehabilitation/reconstruction of a public improvement

Project Number:

0006

Projected Start Date:

01/21/2020

Project Draw Block by HUD:

Not Blocked

Activity Draw Block by HUD:

Not Blocked

Block Drawdown By Grantee:

Not Blocked

National Objective:

Urgent Need: A community development need having a particular urgency because existing conditions pose a serious and immediate

threat to the health and welfare of the community

Activity Status:

Under Way

Project Title:

Local Infrastructure Program

Projected End Date:

04/30/2022

Project Draw Block Date by HUD:

08/18/2024 by Denise Hall

Activity Draw Block Date by HUD:

08/18/2024 by Denise Hall

Total Budget:

Grant Number Total Budget Most Impacted and Distressed Budget

B-17-DM-48-0001 \$ 2,164,261.00 \$ 2,164,261.00

B-18-DP-48-0001 \$ 0.00 \$ 0.00

<u>Total:</u> **\$ 2,164,261.00 \$ 2,164,261.00**

Other Funds: \$ 0.00

Total: \$ 2,164,261.00

Benefit Report Type:

Area Benefit (Census)

Proposed Beneficiaries Total Low Mod Low/Mod%

of Persons 10589 0.00

Proposed Accomplishments Total

of Linear feet of Public Improvement 8898

LMI%: 39.31



Responsible Organization

Organization Type

Proposed Budget

Rockport Local Government \$ 2,164,261.00

Location Description:

Construction shall take place in the City of Rockport at the Tule Ditch System, Outfall Repairs in Drainage Basin 39-Drainage Channel from Salt Lake to Drainage Retention Basin, Outfall Repairs in Drainage Basin 39-Drainage Channel from Drainage Retention Basin to 2nd Retainage Basin to Drainage Retention Pond and Nassau Drive Bulkhead Replacement.

Activity Description:

The City of Rockport shall replace storm sewer culverts; regrade roadside ditches; install outfall ditches and crossings, manholes, and junction boxes with associated pavement repair; and complete associated appurtenances. For the Bulkhead Replacement project, Subrecipient shall demolish existing bulkhead, regrade as required, install erosion controls and install new bulkhead with reinforcements and all associated appurtenances. These activities meets the urgent need national objective.

bulkhead with reinforcements and all a	ssociated appurtenances. These activities meets the urgent need national objective.
Environmental Assessment	: UNDERWAY
Environmental Reviews:	None
Activity Attributes:	None
Activity Supporting Documents:	None



Grantee Activity Number: INF_HMID_UN_20-065-093-

C261_SanJacintoCounty

Activity Title: Street Improvements

Activity Type:

Construction/reconstruction of streets

Project Number:

0006

Projected Start Date:

03/07/2020

Project Draw Block by HUD:

Not Blocked

Activity Draw Block by HUD:

Not Blocked

Block Drawdown By Grantee:

Not Blocked

National Objective:

Urgent Need: A community development need having a particular urgency because existing conditions pose a serious and immediate

threat to the health and welfare of the community

Activity Status:

Under Way

Project Title:

Local Infrastructure Program

Projected End Date:

04/30/2022

Project Draw Block Date by HUD:

08/18/2024 by Denise Hall

Activity Draw Block Date by HUD:

08/18/2024 by Denise Hall

Total Budget:

Grant Number Total Budget Most Impacted and Distressed Budget

B-17-DM-48-0001 \$ 559,660.00 \$ 559,660.00

B-18-DP-48-0001 \$ 0.00 \$ 0.00

<u>Total:</u> **\$ 559,660.00 \$ 559,660.00**

Other Funds: \$ 0.00

Total: \$ 559,660.00

Benefit Report Type:

Area Benefit (Census)

Proposed Beneficiaries Total Low Mod Low/Mod%

of Persons 1115 0.00

Proposed Accomplishments Total

of Linear feet of Public Improvement 4500

LMI%: 51.68



Responsible Organization

Organization Type

Proposed Budget

San Jacinto County

Unknown

\$ 559,660.00

Location Description:

Construction shall take place in San Jacinto County at Morris Creek Road, Waterwood Parkway Culvert #1 and Waterwood Parkway Culvert #2.

Activity Description:

San Jacinto County shall repair and reconstruct the driving surface, sub-grade, and road base by scarifying and reshaping roadway, adding lime treatment to existing base, and installing HMAC/two-course chip seal surface; replace and install culverts; replace driveway culverts; clean and reshape ditches; install improvements at low water crossing; conduct erosion and sediment control; and complete all associated appurtenances. Subrecipient shall replace culverts, replace grate inlet with junction box, cut and restore asphalt pavement, install cement stabilized backfill and rock rip rap slope protection, and complete all associated appurtenances. These activities will meet the urgent need national objective.

apparentinees. These delivines will his	ot the digent need national ebjective.
Environmental Assessment:	UNDERWAY
Environmental Reviews:	None
Activity Attributes: N	one
Activity Supporting Documents:	None



Grantee Activity Number: INF_HMID_UN_20-065-094-

C262 VictoriaCounty F&D

Activity Title: Flood and Drainage Facilities

Activity Type:

Rehabilitation/reconstruction of a public improvement

Project Number:

0006

Projected Start Date:

03/11/2020

Project Draw Block by HUD:

Not Blocked

Activity Draw Block by HUD:

Not Blocked

Block Drawdown By Grantee:

Not Blocked

National Objective:

Urgent Need: A community development need having a particular urgency because existing conditions pose a serious and immediate

threat to the health and welfare of the community

Activity Status:

Under Way

Project Title:

Local Infrastructure Program

Projected End Date:

04/30/2022

Project Draw Block Date by HUD:

08/18/2024 by Denise Hall

Activity Draw Block Date by HUD:

08/18/2024 by Denise Hall

Total Budget:

Grant Number Total Budget Most Impacted and Distressed Budget

B-17-DM-48-0001 \$ 527,457.24 \$ 527,457.24

B-18-DP-48-0001 \$ 0.00 \$ 0.00

<u>Total:</u> **\$ 527,457.24 \$ 527,457.24**

Other Funds: \$ 0.00

Total: \$ 527,457.24

Benefit Report Type:

Area Benefit (Census)

Proposed Beneficiaries Total Low Mod Low/Mod%

of Persons 875 0.00

Proposed Accomplishments Total

of Linear feet of Public Improvement 50

LMI%: 45.11



Responsible Organization

Activity Supporting Documents:

Victoria County

Location Description:
Construction shall take place in Victoria County at Fordyce Road.

Activity Description:
Victoria County shall remove and replace the existing culverts with larger culverts, install multiple new box culverts and a pedestrian handrail, and complete associated appurtenances. These activities will meet the urgent need national objective.

Environmental Assessment: UNDERWAY

Environmental Reviews: None

Activity Attributes: None

Organization Type

Proposed Budget

None



Grantee Activity Number: INF HMID UN 20-065-095-

C264_LibertyCounty

Activity Title: Street Improvements

Activity Type:

Construction/reconstruction of streets

Project Number:

0006

Projected Start Date:

02/25/2020

Project Draw Block by HUD:

Not Blocked

Activity Draw Block by HUD:

Not Blocked

Block Drawdown By Grantee:

Not Blocked

National Objective:

Urgent Need: A community development need having a particular urgency because existing conditions pose a serious and immediate

threat to the health and welfare of the community

Activity Status:

Under Way

Project Title:

Local Infrastructure Program

Projected End Date:

04/30/2022

Project Draw Block Date by HUD:

08/18/2024 by Denise Hall

Activity Draw Block Date by HUD:

08/18/2024 by Denise Hall

Total Budget:

Grant Number Total Budget Most Impacted and Distressed Budget

B-17-DM-48-0001 \$ 99,231.00 \$ 99,231.00

B-18-DP-48-0001 \$ 0.00 \$ 0.00

Total: \$99,231.00 \$99,231.00

Other Funds: \$ 0.00

Total: \$ 99,231.00

Benefit Report Type:

Area Benefit (Census)

Proposed Beneficiaries Total Low Mod Low/Mod%

of Persons 21 0.00

Proposed Accomplishments Total

of Linear feet of Public Improvement 6900

LMI%: 49.85



Responsible Organization

Organization Type

Proposed Budget

Liberty, County of

Local Government

\$ 99,231.00

Location Description:

Construction shall take place in Liberty County at CR 2319.

Activity Description:

Liberty County shall repair and reconstruct the driving surface, sub-grade, and road base by milling, applying asphalt, and striping of several streets with incidental repairs to roadside ditches located city-wide and shall complete associated appurtenances. These activities will meet the urgent need national objective.

Environmental Assessment: UNDERWAY

Environmental Reviews: None

Activity Attributes: None



Grantee Activity Number: INF_HMID_UN_20-065-098-

C270_AransasCounty_PF

Activity Title: Public Facilities

Activity Type:

Rehabilitation/reconstruction of public facilities

Project Number:

0006

Projected Start Date:

06/23/2020

Project Draw Block by HUD:

Not Blocked

Activity Draw Block by HUD:

Not Blocked

Block Drawdown By Grantee:

Not Blocked

National Objective:

Urgent Need: A community development need having a particular urgency because existing conditions pose a serious and immediate

threat to the health and welfare of the community

Activity Status:

Under Way

Project Title:

Local Infrastructure Program

Projected End Date:

08/31/2022

Project Draw Block Date by HUD:

08/18/2024 by Denise Hall

Activity Draw Block Date by HUD:

08/18/2024 by Denise Hall

Total Budget:

Grant Number Total Budget Most Impacted and Distressed Budget

B-17-DM-48-0001 \$ 15,712,250.00 \$ 15,712,250.00

B-18-DP-48-0001 \$ 0.00 \$ 0.00

Total: \$ 15,712,250.00 \$ 15,712,250.00

Other Funds: \$ 0.00

Total: \$ 15,712,250.00

Benefit Report Type:

Area Benefit (Census)

Proposed Beneficiaries Total Low Mod Low/Mod%

of Persons 47670 0.00

Proposed Accomplishments

of Targeted Section 3 Labor Hours

of Section 3 Labor Hours

of Total Labor Hours

of Elevated Structures

Total



of Non-business Organizations benefitting

of public facilities 4

LMI%: 39.04

Proposed budgets for organizations carrying out Activity:

Aransas, County Of Local Government \$15,712,250.00

Location Description:

Construction shall take place in Aransas County at Rockport VFD Radio Tower, Rockport, Rockport Center for the Arts Parking, Downtown Anchor Public Areas and Micro-Hospital.

Activity Description:

Aransas County shall construct a radio tower; install foundation, grounding, and tower communications equipment; and complete associated appurtenances. Construct and install underground water, sewer, and gas lines; install storm drains, traffic controls, and light poles; provide street repairs; construct parking lot improvements, including curb, gutter, and sidewalks; construct a public meeting room and public bathrooms; install signage, landscaping, and irrigation systems; relocate gas mains, drainage pipes, and inlets; and complete all associated appurtenances. And acquire a site with existing improvements, demolish interior noncompatible improvements, and install new exterior and interior improvements and components, including landscaping, paving, roofing, modular panels, plumbing, electrical, HVAC, mechanical, fire protection, interior finish, equipment, and all other improvements and appurtenances as required to complete the facility. These activities meet the urgent need national objective.

Environmental	Accoccmonti	
environmentai	Assessment:	UNIDERWAY

Environmental Reviews: None

Activity Attributes: None



Grantee Activity Number: INF_HMID_UN_20-065-106-C288_Pearland

Activity Title: Flood and Drainage Facilities

Activity Type:

Rehabilitation/reconstruction of a public improvement

Project Number:

0006

Projected Start Date:

04/26/2020

Project Draw Block by HUD:

Not Blocked

Activity Draw Block by HUD:

Not Blocked

Block Drawdown By Grantee:

Not Blocked

National Objective:

Urgent Need: A community development need having a particular urgency because existing conditions pose a serious and immediate

threat to the health and welfare of the community

Activity Status:

Under Way

Project Title:

Local Infrastructure Program

Projected End Date:

05/31/2022

Project Draw Block Date by HUD:

08/18/2024 by Denise Hall

Activity Draw Block Date by HUD:

08/18/2024 by Denise Hall

Total Budget:

Grant Number Total Budget Most Impacted and Distressed Budget

B-17-DM-48-0001 \$ 299,993.00 \$ 299,993.00

B-18-DP-48-0001 \$ 0.00 \$ 0.00

<u>Total:</u> **\$299,993.00 \$299,993.00**

Other Funds: \$ 0.00

Total: \$ 299,993.00

Benefit Report Type:

Area Benefit (Census)

Proposed Beneficiaries Total Low Mod Low/Mod%

of Persons 1215 0.00

Proposed Accomplishments

of Targeted Section 3 Labor Hours

of Section 3 Labor Hours

of Total Labor Hours

of Elevated Structures

Activity funds eligible for DREF (Ike Only)

Total



of cable feet of public utility

of Linear miles of Public Improvement

of Linear feet of Public Improvement 2660

LMI%: 43.52

Proposed budgets for organizations carrying out Activity:

Responsible Organization

Organization Type

Proposed Budget

PEARLAND, CITY OF

Local Government

\$ 299,993.00

Location Description:

Construction shall take place in the City of Pearland at Woody Road/Mimosa Acres.

Activity Description:

The City of Pearland shall replace storm sewer culverts, regrade roadside ditches, install outfall ditches with associated pavement repair, and complete associated appurtenances. These activities will meet the urgent need national objective.

Environmental Assessment: UNDERWAY

Environmental Reviews: None

Activity Attributes: None



Grantee Activity Number: INF_HMID_UN_20-065-107-

C294_WhartonCounty_F&D

Activity Title: Flood and Drainage Facilities

Activity Type:

Rehabilitation/reconstruction of a public improvement

Project Number:

0006

Projected Start Date:

04/29/2020

Project Draw Block by HUD:

Not Blocked

Activity Draw Block by HUD:

Not Blocked

Block Drawdown By Grantee:

Not Blocked

National Objective:

Urgent Need: A community development need having a particular urgency because existing conditions pose a serious and immediate

threat to the health and welfare of the community

Activity Status:

Under Way

Project Title:

Local Infrastructure Program

Projected End Date:

07/31/2022

Project Draw Block Date by HUD:

08/18/2024 by Denise Hall

Activity Draw Block Date by HUD:

08/18/2024 by Denise Hall

Total Budget:

Grant Number Total Budget Most Impacted and Distressed Budget

B-17-DM-48-0001 \$ 284,774.00 \$ 284,774.00

B-18-DP-48-0001 \$ 0.00 \$ 0.00

<u>Total:</u> **\$ 284,774.00 \$ 284,774.00**

Other Funds: \$ 0.00

Total: \$ 284,774.00

Benefit Report Type:

Area Benefit (Census)

Proposed Beneficiaries Total Low Mod Low/Mod%

of Persons 46 0.00

Proposed Accomplishments Total

of Elevated Structures

of Linear feet of Public Improvement 350

LMI%: 40.99



Responsible Organization

Organization Type

Proposed Budget

Wharton, County of

Local Government

\$ 284,774.00

Location Description:

Construction shall take place in Wharton County at CR 150/CR 133 and CR 133.

Activity Description:

Wharton County shall widen an existing 4,500-foot-long diversion channel, construct a new 8,000 LF diversion channel, improve existing culvert channels, and complete associated appurtenances. These activities will meet the urgent need national objective.

Environmental Assessment: UNDERWAY

Environmental Reviews: None

Activity Attributes: None



Grantee Activity Number: INF HMID UN 20-065-107-

C294 WhartonCounty_SF

Activity Title: Sewer Facilities

Activity Type:

Construction/reconstruction of water/sewer lines or systems

Project Number:

0006

Projected Start Date:

04/29/2020

Project Draw Block by HUD:

Not Blocked

Activity Draw Block by HUD:

Not Blocked

Block Drawdown By Grantee:

Not Blocked

National Objective:

Urgent Need: A community development need having a particular urgency because existing conditions pose a serious and immediate

threat to the health and welfare of the community

Activity Status:

Under Way

Project Title:

Local Infrastructure Program

Projected End Date:

07/31/2022

Project Draw Block Date by HUD:

08/18/2024 by Denise Hall

Activity Draw Block Date by HUD:

08/18/2024 by Denise Hall

Total Budget:

Grant Number Total Budget Most Impacted and Distressed Budget

B-17-DM-48-0001 \$ 72,396.00 \$ 72,396.00

B-18-DP-48-0001 \$ 0.00 \$ 0.00

\$ 72,396.00 \$ 72,396.00 Total:

Other Funds: \$ 0.00

Total: \$ 72,396.00

Benefit Report Type:

Area Benefit (Census)

Proposed Beneficiaries Total Mod Low/Mod% Low

of Persons 600 0.00

Proposed Accomplishments Total

of public facilities 1

LMI%: 31.49



Responsible Organization Type Proposed Budget

Wharton, County of Local Government \$72,396.00

Location Description:

Construction shall take place in Wharton County at Louise WWTP - 300 FM 160.

Activity Description:

Wharton County shall install generators and concrete foundations and shall complete associated appurtenances. These activities will meet the urgent need national objective.

Environmental Assessment: UNDERWAY

Environmental Reviews: None

Activity Attributes: None



Grantee Activity Number: INF_HMID_UN_20-065-107-

C294 WhartonCounty WF

Activity Title: Water Facilities

Activity Type:

Construction/reconstruction of water/sewer lines or systems

Project Number:

0006

Projected Start Date:

04/29/2020

Project Draw Block by HUD:

Not Blocked

Activity Draw Block by HUD:

Not Blocked

Block Drawdown By Grantee:

Not Blocked

National Objective:

Urgent Need: A community development need having a particular urgency because existing conditions pose a serious and immediate

threat to the health and welfare of the community

Activity Status:

Under Way

Project Title:

Local Infrastructure Program

Projected End Date:

07/31/2022

Project Draw Block Date by HUD:

08/18/2024 by Denise Hall

Activity Draw Block Date by HUD:

08/18/2024 by Denise Hall

Total Budget:

Grant Number Total Budget Most Impacted and Distressed Budget

B-17-DM-48-0001 \$ 87,607.58 \$ 87,607.58

B-18-DP-48-0001 \$ 0.00 \$ 0.00

<u>Total:</u> **\$87,607.58 \$87,607.58**

Other Funds: \$ 0.00

Total: \$ 87,607.58

Benefit Report Type:

Area Benefit (Census)

Proposed Beneficiaries Total Low Mod Low/Mod%

Total

of Persons 600 0.00

Proposed Accomplishments

of public facilities 1

LMI%: 31.49



Responsible Organization Type Proposed Budget

Wharton, County of Local Government \$87,607.58

Location Description:

Construction shall take place in Wharton County at Louise Water Plant #2 - 206 S. Colorado Street.

Activity Description:

Wharton County shall install a generator and concrete foundation and shall complete associated appurtenances. These activities will meet the urgent need national objective.

Environmental Assessment: UNDERWAY

Environmental Reviews: None

Activity Attributes: None



Grantee Activity Number: INF_HMID_UN_20-065-109-

C303 AransasPass F&D

Activity Title: Flood and Drainage Facilities

Activity Type:

Rehabilitation/reconstruction of a public improvement

Project Number:

0006

Projected Start Date:

05/01/2020

Project Draw Block by HUD:

Not Blocked

Activity Draw Block by HUD:

Not Blocked

Block Drawdown By Grantee:

Not Blocked

National Objective:

Urgent Need: A community development need having a particular urgency because existing conditions pose a serious and immediate

threat to the health and welfare of the community

Activity Status:

Under Way

Project Title:

Local Infrastructure Program

Projected End Date:

07/31/2022

Project Draw Block Date by HUD:

08/18/2024 by Denise Hall

Activity Draw Block Date by HUD:

08/18/2024 by Denise Hall

Total Budget:

Grant Number Total Budget Most Impacted and Distressed Budget

B-17-DM-48-0001 \$ 1,778,713.16 \$ 1,778,713.16

B-18-DP-48-0001 \$ 0.00 \$ 0.00

<u>Total:</u> **\$ 1,778,713.16 \$ 1,778,713.16**

Other Funds: \$ 0.00

Total: \$ 1,778,713.16

Benefit Report Type:

Area Benefit (Census)

Proposed Beneficiaries Total Low Mod Low/Mod%

of Persons 71 0.00

Proposed Accomplishments

of Targeted Section 3 Labor Hours

of Section 3 Labor Hours

of Total Labor Hours

of Elevated Structures

Total



Activity funds eligible for DREF (Ike Only) # of cable feet of public utility # of Linear miles of Public Improvement # of Linear feet of Public Improvement 3625 LMI%: 32.3 Proposed budgets for organizations carrying out Activity: **Responsible Organization Organization Type Proposed Budget** Aransas Pass \$ 1,778,713.16 Local Government **Location Description:** Construction shall take place in the City of Aransas Pass at W. Johnson and S. 13th Street. **Activity Description:** The City of Aransas Pass shall replace storm sewer culverts, regrade roadside ditches, install outfall ditches with associated pavement repair, and complete associated appurtenances. These activities will meet the urgent need national objective. **Environmental Assessment: UNDERWAY Environmental Reviews:** None **Activity Attributes:** None

None



Grantee Activity Number: INF_HMID_UN_20-065-110-

C306_RefugioCounty_SI

Activity Title: Street Improvements

Activity Type:

Construction/reconstruction of streets

Project Number:

0006

Projected Start Date:

04/02/2020

Project Draw Block by HUD:

Not Blocked

Activity Draw Block by HUD:

Not Blocked

Block Drawdown By Grantee:

Not Blocked

National Objective:

Urgent Need: A community development need having a particular urgency because existing conditions pose a serious and immediate

threat to the health and welfare of the community

Activity Status:

Under Way

Project Title:

Local Infrastructure Program

Projected End Date:

06/30/2022

Project Draw Block Date by HUD:

08/18/2024 by Denise Hall

Activity Draw Block Date by HUD:

08/18/2024 by Denise Hall

Total Budget:

Grant Number Total Budget Most Impacted and Distressed Budget

B-17-DM-48-0001 \$ 2,611,508.94 \$ 2,611,508.94

B-18-DP-48-0001 \$ 0.00 \$ 0.00

<u>Total:</u> **\$ 2,611,508.94 \$ 2,611,508.94**

Other Funds: \$ 0.00

Total: \$ 2,611,508.94

Benefit Report Type:

Area Benefit (Census)

Proposed Beneficiaries Total Low Mod Low/Mod%

of Persons 12 0.00

Proposed Accomplishments

of Linear feet of Public Improvement

34400

LMI%: 31.19



Responsible OrganizationOrganization TypeProposed BudgetRefugio CountyUnknown\$ 2,611,508.94

Location Description:

Construction shall take place in Refugio County at Suntide Road, Oakwood Cemetery Road, Toups Road and River Road.

Activity Description:

Refugio County shall repair and reconstruct the driving surface, sub-grade, and road base by milling, installing new compacted base material, installing new geo-grid, and applying asphalt to several streets and roads with incidental repairs to roadside ditches and shall complete associated appurtenances. These activities will meet the urgent need national objective.

Environmental Assessment	: UNDERWAY		
Environmental Reviews:	None		
Activity Attributes:	None		
Activity Supporting Documents:		None	



Grantee Activity Number: INF_HMID_UN_20-065-114-C313_Gregory

Activity Title: Sewer Facilities

Activity Type:

Construction/reconstruction of water/sewer lines or systems

Project Number:

0006

Projected Start Date:

04/29/2020

Project Draw Block by HUD:

Not Blocked

Activity Draw Block by HUD:

Not Blocked

Block Drawdown By Grantee:

Not Blocked

National Objective:

Urgent Need: A community development need having a particular urgency because existing conditions pose a serious and immediate

threat to the health and welfare of the community

Activity Status:

Under Way

Project Title:

Local Infrastructure Program

Projected End Date:

07/31/2022

Project Draw Block Date by HUD:

08/18/2024 by Denise Hall

Activity Draw Block Date by HUD:

08/18/2024 by Denise Hall

Total Budget:

Grant Number Total Budget Most Impacted and Distressed Budget

B-17-DM-48-0001 \$ 66,500.00 \$ 66,500.00

B-18-DP-48-0001 \$ 0.00 \$ 0.00

Total: \$66,500.00 \$66,500.00

Other Funds: \$ 0.00

Total: \$ 66,500.00

Benefit Report Type:

Area Benefit (Census)

Proposed Beneficiaries Total Low Mod Low/Mod%

of Persons 663 0.00

Proposed Accomplishments Total

of public facilities 1

LMI%: 56.63



Responsible Organization

Organization Type

Proposed Budget

GREGORY, CITY OF

Local Government

\$ 66,500.00

Location Description:

Installation shall take place in the City of Gregory at North and Liberty Lift Station - North and Liberty Street.

Activity Description:

The City of Gregory shall install 2 emergency backup generators and shall complete associated appurtenances. These activities will meet the urgent need national objective.

Environmental Assessment: UNDERWAY

Environmental Reviews: None

Activity Attributes: None



Grantee Activity Number: INF_HMID_UN_20-065-120-C407_Vidor_F&D

Activity Title: Flood and Drainage Facilities

Activity Type:

Rehabilitation/reconstruction of a public improvement

Project Number:

0006

Projected Start Date:

06/15/2020

Project Draw Block by HUD:

Not Blocked

Activity Draw Block by HUD:

Not Blocked

Block Drawdown By Grantee:

Not Blocked

National Objective:

Urgent Need: A community development need having a particular urgency because existing conditions pose a serious and immediate threat to the health and welfare of the community

Activity Status:

Under Way

Project Title:

Local Infrastructure Program

Projected End Date:

08/31/2022

Project Draw Block Date by HUD:

08/18/2024 by Denise Hall

Activity Draw Block Date by HUD:

08/18/2024 by Denise Hall

Total Budget:

Grant Number Total Budget Most Impacted and Distressed Budget

B-17-DM-48-0001 \$ 1,278.98 \$ 1,278.98 B-18-DP-48-0001 \$ 0.00 \$ 0.00

<u>Total:</u> **\$ 1,278.98 \$ 1,278.98**

Other Funds: \$ 0.00

Total: \$ 1,278.98

Benefit Report Type:

Area Benefit (Census)

Proposed Beneficiaries Total Low Mod Low/Mod%

of Persons 1020 0.00

Proposed Accomplishments

of Targeted Section 3 Labor Hours

of Section 3 Labor Hours

of Total Labor Hours

of Elevated Structures

Activity funds eligible for DREF (Ike Only)

Total



of cable feet of public utility

of Linear miles of Public Improvement

of Linear feet of Public Improvement

Proposed budgets for organizations carrying out Activity:

Responsible Organization Organization Type Proposed Budget

Vidor Unknown \$1,278.98

Location Description:

Construction shall take place in the City of Vidor at S. Dewitt Road.

Activity Description:

The City of Vidor shall install new storm sewer pipe; replace storm sewer culverts; regrade roadside ditches; install outfall ditches and inlet boxes; provide fill and embankment work, topsoil, and associated pavement repair; and shall complete all associated appurtenances. These activities will meet the urgent need national objective.

Environmental Assessment: UNDERWAY

Environmental Reviews: None

Activity Attributes: None



Grantee Activity Number: INF_HMID_UN_20-065-120-C407_Vidor_SI

Activity Title: Street Improvements

Activity Type:

Construction/reconstruction of streets

Project Number:

0006

Projected Start Date:

06/15/2020

Project Draw Block by HUD:

Not Blocked

Activity Draw Block by HUD:

Not Blocked

Block Drawdown By Grantee:

Not Blocked

National Objective:

Urgent Need: A community development need having a particular urgency because existing conditions pose a serious and immediate

threat to the health and welfare of the community

Activity Status:

Under Way

Project Title:

Local Infrastructure Program

Projected End Date:

08/31/2022

Project Draw Block Date by HUD:

08/18/2024 by Denise Hall

Activity Draw Block Date by HUD:

08/18/2024 by Denise Hall

Total Budget:

Grant Number Total Budget Most Impacted and Distressed Budget

B-17-DM-48-0001 \$ 60,490.00 \$ 60,490.00

B-18-DP-48-0001 \$ 0.00 \$ 0.00

Total: \$60,490.00 \$60,490.00

Other Funds: \$ 0.00

Total: \$ 60,490.00

Benefit Report Type:

Area Benefit (Census)

Proposed Beneficiaries Total Low Mod Low/Mod%

of Persons 2095 0.00

Proposed Accomplishments

of Linear feet of Public Improvement

3141

of Linear feet of Public Improvement 3141



LMI%:

30.79

Responsible Organization

Organization Type

Proposed Budget

Vidor

Unknown

\$ 60,490.00

Location Description:

Construction shall take place the City of Vidor at Avery Street, Oakland Street and North Lakeside Street.

Activity Description:

The City of Vidor shall conduct roadway improvements by reconstructing the driving surface, subgrade, road base milling, applying asphalt, reconstructing manholes, and striping of several streets and shall complete all associated appurtenances. Subrecipient shall also replace and install concrete bridges with slope paving and rip rap and shall complete all associated appurtenances. These activities will meet the urgent need national objective.

Environmental Assessment: UNDERWAY

Environmental Reviews: None

Activity Attributes: None



Grantee Activity Number: INF_HMID_UN_20-065-121-

C408_JeffersonCounty_F&D

Activity Title: Flood and Drainage

Activity Type:

Rehabilitation/reconstruction of a public improvement

Project Number:

0006

Projected Start Date:

05/28/2020

Project Draw Block by HUD:

Not Blocked

Activity Draw Block by HUD:

Not Blocked

Block Drawdown By Grantee:

Not Blocked

National Objective:

Urgent Need: A community development need having a particular urgency because existing conditions pose a serious and immediate

threat to the health and welfare of the community

Activity Status:

Under Way

Project Title:

Local Infrastructure Program

Projected End Date:

08/30/2022

Project Draw Block Date by HUD:

08/18/2024 by Denise Hall

Activity Draw Block Date by HUD:

08/18/2024 by Denise Hall

Total Budget:

Grant Number Total Budget Most Impacted and Distressed Budget

B-17-DM-48-0001 \$ 1,219,000.00 \$ 1,219,000.00

B-18-DP-48-0001 \$ 0.00 \$ 0.00

Total: \$ 1,219,000.00 \$ 1,219,000.00

Other Funds: \$ 0.00

Total: \$ 1,219,000.00

Benefit Report Type:

Area Benefit (Census)

Proposed Beneficiaries Total Low Mod Low/Mod%

of Persons 12615 0.00

LMI%: 38.23

Proposed budgets for organizations carrying out Activity:

Responsible Organization Organization Proposed Budget



Jefferson County Unknown \$1,219,000.00

Location Description:

Construction shall take place in Jefferson County at Crane Bayou.

Activity Description:

Jefferson County shall increase the capacity of existing ditches and crossings; reconstruct and elevate a bridge; replace culverts; reconstruct existing ditches; add concrete lining; provide fill; complete embankment work; install transfer switches, tanks, two generators, SCADA, and electrical components; construct generator housing; and complete associated appurtenances. These activities will meet the urgent need national objective.

Environmental Assessment:	UNDERWAY		
Environmental Reviews:	None		
Activity Attributes:	None		
Activity Supporting Documents:	N	lone	



Grantee Activity Number: INF_HMID_UN_20-065-123-

C430_MatagordaCounty_SI

Activity Title: Street Improvements

Activity Type:

Construction/reconstruction of streets

Project Number:

0006

Projected Start Date:

06/10/2020

Project Draw Block by HUD:

Not Blocked

Activity Draw Block by HUD:

Not Blocked

Block Drawdown By Grantee:

Not Blocked

National Objective:

Urgent Need: A community development need having a particular urgency because existing conditions pose a serious and immediate

threat to the health and welfare of the community

Activity Status:

Under Way

Project Title:

Local Infrastructure Program

Projected End Date:

08/31/2022

Project Draw Block Date by HUD:

08/18/2024 by Denise Hall

Activity Draw Block Date by HUD:

08/18/2024 by Denise Hall

Total Budget:

Grant Number Total Budget Most Impacted and Distressed Budget

B-17-DM-48-0001 \$ 1,021,275.00 \$ 1,021,275.00

B-18-DP-48-0001 \$ 0.00 \$ 0.00

<u>Total:</u> **\$ 1,021,275.00 \$ 1,021,275.00**

Other Funds: \$ 0.00

Total: \$ 1,021,275.00

Benefit Report Type:

Area Benefit (Census)

Proposed Beneficiaries Total Low Mod Low/Mod%

of Persons 234 0.00

LMI%: 41.68

Proposed budgets for organizations carrying out Activity:

Responsible Organization Organization Proposed Budget



Matagorda County Unknown \$1,021,275.00

Location Description:

Construction shall take place in Matagorda County in the City of Sargent at Carancahua Street Bridge.

Activity Description:

Matagorda County shall remove existing bridge pilings, install sheet piling for bridge abutments, install a concrete bridge, and complete all associated appurtenances. These activities will meet the urgent need national objective.

Environmental Assessment: UNDERWAY

Environmental Reviews: None

Activity Attributes: None



Grantee Activity Number: INF_HMID_UN_20-065-125-

C436 WoodbranchVillage

Activity Title: Water Facilities

Activity Type:

Construction/reconstruction of water/sewer lines or systems

Project Number:

0006

Projected Start Date:

06/09/2020

Project Draw Block by HUD:

Not Blocked

Activity Draw Block by HUD:

Not Blocked

Block Drawdown By Grantee:

Not Blocked

National Objective:

Urgent Need: A community development need having a particular urgency because existing conditions pose a serious and immediate

threat to the health and welfare of the community

Activity Status:

Under Way

Project Title:

Local Infrastructure Program

Projected End Date:

08/30/2022

Project Draw Block Date by HUD:

08/18/2024 by Denise Hall

Activity Draw Block Date by HUD:

08/18/2024 by Denise Hall

Total Budget:

Grant Number Total Budget Most Impacted and Distressed Budget

B-17-DM-48-0001 \$ 250,753.00 \$ 250,753.00

B-18-DP-48-0001 \$ 0.00 \$ 0.00

<u>Total:</u> **\$250,753.00 \$250,753.00**

Other Funds: \$ 0.00

Total: \$ 250,753.00

Benefit Report Type:

Area Benefit (Census)

Proposed Beneficiaries Total Low Mod Low/Mod%

Total

of Persons 1430 0.00

Proposed Accomplishments

of public facilities 1

LMI%: 28.17



Responsible Organization Organization Type Proposed Budget

WOODBRANCH VILLAGE, CITY HALL

Local Government \$ 250,753.00

Location Description:

Construction shall take place at the City of Woodbranch Village at Wood Branch Village Water Treatment Facility - 58 Well Branch Blvd.

Activity Description:

The City of Woodbranch Village shall install a new generator and shall complete all associated appurtenances. These activities will meet the urgent need national objective.

Environmental Assessment: UNDERWAY Environmental Reviews:

None

Activity Attributes: None



Grantee Activity Number: INF_HMID_UN_20-065-126-C437_Dayton

Activity Title: Flood and Drainage Facilities

Activity Type:

Rehabilitation/reconstruction of a public improvement

Project Number:

0006

Projected Start Date:

06/05/2020

Project Draw Block by HUD:

Not Blocked

Activity Draw Block by HUD:

Not Blocked

Block Drawdown By Grantee:

Not Blocked

National Objective:

Urgent Need: A community development need having a particular urgency because existing conditions pose a serious and immediate

threat to the health and welfare of the community

Activity Status:

Under Way

Project Title:

Local Infrastructure Program

Projected End Date:

08/31/2022

Project Draw Block Date by HUD:

08/18/2024 by Denise Hall

Activity Draw Block Date by HUD:

08/18/2024 by Denise Hall

Total Budget:

Grant Number Total Budget Most Impacted and Distressed Budget

B-17-DM-48-0001 \$ 498,578.00 \$ 498,578.00

B-18-DP-48-0001 \$ 0.00 \$ 0.00

<u>Total:</u> **\$498,578.00 \$498,578.00**

Other Funds: \$ 0.00

Total: \$ 498,578.00

Benefit Report Type:

Area Benefit (Census)

Proposed Beneficiaries Total Low Mod Low/Mod%

of Persons 1360 0.00

Proposed Accomplishments

of Targeted Section 3 Labor Hours

of Section 3 Labor Hours

of Total Labor Hours

of Elevated Structures

Activity funds eligible for DREF (Ike Only)

Total



# of cable feet of public utility			
# of Linear miles of Public Improvem	ent		
# of Linear feet of Public Improvement	nt	200	
LMI%:			51.09
Proposed budgets for or	ganizations carrying	out Activity:	
Responsible Organization		Organization Type	Proposed Budget
Dayton		Unknown	\$ 498,578.00
Location Description:			
Construction shall take place in the	City of Dayton at Luke Stree	et.	
Activity Description:			
further erosion, installing an energy	dissipation structure to mitig	reshaping the outfall, providing a concrete gate the high velocity of runoff due to the senances. These activities will meet the urge	steep natural grades to
Environmental Assessme	ent: UNDERWAY		
Environmental Reviews:	None		
Activity Attributes:	None		

None



Grantee Activity Number: INF_HMID_UN_20-065-127-C438_Danbury

Activity Title: Sewer Facilities

Activity Type:

Construction/reconstruction of water/sewer lines or systems

Project Number:

0006

Projected Start Date:

07/23/2020

Project Draw Block by HUD:

Not Blocked

Activity Draw Block by HUD:

Not Blocked

Block Drawdown By Grantee:

Not Blocked

National Objective:

Urgent Need: A community development need having a particular urgency because existing conditions pose a serious and immediate threat to the health and welfare of the community

Activity Status:

Under Way

Project Title:

Local Infrastructure Program

Projected End Date:

08/30/2022

Project Draw Block Date by HUD:

08/18/2024 by Denise Hall

Activity Draw Block Date by HUD:

08/18/2024 by Denise Hall

Total Budget:

Grant Number Total Budget Most Impacted and Distressed Budget

B-17-DM-48-0001 \$ 30,080.00 \$ 30,080.00

B-18-DP-48-0001 \$ 0.00 \$ 0.00

<u>Total:</u> **\$ 30,080.00 \$ 30,080.00**

Other Funds: \$ 0.00

Total: \$ 30,080.00

Benefit Report Type:

Area Benefit (Census)

Proposed Beneficiaries Total Low Mod Low/Mod%

of Persons 7 0.00

Proposed Accomplishments

of Targeted Section 3 Labor Hours

of Section 3 Labor Hours

of Total Labor Hours

Activity funds eligible for DREF (Ike Only)

of Linear miles of Public Improvement

Total



of Linear feet of Public Improvement

260

of public facilities

LMI%:	50.5
-------	------

Proposed budgets for organizations carrying out Activity:

Responsible Organization

Organization Type

Proposed Budget

DANBURY, CITY OF

Local Government

\$ 30,080.00

Location Description:

Construction shall take place in the City of Danbury at Alley between Ave A to Ave B.

Activity Description:

The City of Danbury shall rehabilitate sanitary sewer line, replace manholes and shall complete all associated appurtenances. These activities will meet the urgent need national objective.

Environmental Assessment: UNDERWAY

Environmental Reviews: None

Activity Attributes: None



Grantee Activity Number: INF_HMID_UN_20-065-129-C440_Portland

Activity Title: Flood and Drainage

Activity Type:

Rehabilitation/reconstruction of a public improvement

Project Number:

0006

Projected Start Date:

07/06/2020

Project Draw Block by HUD:

Not Blocked

Activity Draw Block by HUD:

Not Blocked

Block Drawdown By Grantee:

Not Blocked

National Objective:

Urgent Need: A community development need having a particular urgency because existing conditions pose a serious and immediate

threat to the health and welfare of the community

Activity Status:

Under Way

Project Title:

Local Infrastructure Program

Projected End Date:

08/30/2022

Project Draw Block Date by HUD:

08/18/2024 by Denise Hall

Activity Draw Block Date by HUD:

08/18/2024 by Denise Hall

Total Budget:

Grant Number Total Budget Most Impacted and Distressed Budget

B-17-DM-48-0001 \$ 2,540,072.00 \$ 2,540,072.00

B-18-DP-48-0001 \$ 0.00 \$ 0.00

<u>Total:</u> **\$ 2,540,072.00 \$ 2,540,072.00**

Other Funds: \$ 0.00

Total: \$ 2,540,072.00

Benefit Report Type:

Area Benefit (Census)

Proposed Beneficiaries Total Low Mod Low/Mod%

of Persons 2160 0.00

Proposed Accomplishments Total

of Elevated Structures

of Linear feet of Public Improvement 6200

LMI%: 41.85



Responsible OrganizationOrganization TypeProposed BudgetPORTLAND, CITY OFLocal Government\$ 2,540,072.00

Location Description:

Construction shall take place in the City of Portland at Hunt Airport Outfall.

Activity Description:

The City of Portland shall replace concrete box culverts and construct a ditch with associated pavement repair and shall complete all associated appurtenances. These activities will meet the urgent need national objective.

Environmental Assessment: UNDERWAY

Environmental Reviews: None

Activity Attributes: None



Grantee Activity Number: INF_HMID_UN_20-065-130-C441_Manvel_SF

Activity Title: Sewer Facilities

Activity Type:

Construction/reconstruction of water/sewer lines or systems

Project Number:

0006

Projected Start Date:

06/17/2020

Project Draw Block by HUD:

Not Blocked

Activity Draw Block by HUD:

Not Blocked

Block Drawdown By Grantee:

Not Blocked

National Objective:

Urgent Need: A community development need having a particular urgency because existing conditions pose a serious and immediate

threat to the health and welfare of the community

Activity Status:

Under Way

Project Title:

Local Infrastructure Program

Projected End Date:

08/31/2022

Project Draw Block Date by HUD:

08/18/2024 by Denise Hall

Activity Draw Block Date by HUD:

08/18/2024 by Denise Hall

Total Budget:

Grant Number Total Budget Most Impacted and Distressed Budget

B-17-DM-48-0001 \$ 38,250.00 \$ 38,250.00

B-18-DP-48-0001 \$ 0.00 \$ 0.00

Total: \$38,250.00 \$38,250.00

Other Funds: \$ 0.00

Total: \$ 38,250.00

Benefit Report Type:

Area Benefit (Census)

Proposed Beneficiaries Total Low Mod Low/Mod%

of Persons 6690 0.00

Proposed Accomplishments Total

of public facilities 1

LMI%: 31.76



Responsible Organization

Organization Type

Proposed Budget

MANVEL, CITY OF

Local Government

\$ 38,250.00

Location Description:

Construction shall take place in the City of Manvel at City Wastewater Treatment Plant - 7309 Corporate Dr.

Activity Description:

The City of Manvel shall add a Supervisory Control and Data Acquisition (SCADA) system with remote terminals, install lightning protection, and shall complete all associated appurtenances. These activities meets the urgent need national objective.

Environmental Assessment: UNDERWAY

Environmental Reviews: None

Activity Attributes: None



Grantee Activity Number: INF_HMID_UN_20-065-130-C441_Manvel_WF

Activity Title: Water Facilities

Activity Type:

Construction/reconstruction of water/sewer lines or systems

Project Number:

0006

Projected Start Date:

06/17/2020

Project Draw Block by HUD:

Not Blocked

Activity Draw Block by HUD:

Not Blocked

Block Drawdown By Grantee:

Not Blocked

National Objective:

Urgent Need: A community development need having a particular urgency because existing conditions pose a serious and immediate threat to the health and welfare of the community

Activity Status:

Under Way

Project Title:

Local Infrastructure Program

Projected End Date:

08/31/2022

Project Draw Block Date by HUD:

08/18/2024 by Denise Hall

Activity Draw Block Date by HUD:

08/18/2024 by Denise Hall

Total Budget:

Grant Number Total Budget Most Impacted and Distressed Budget

B-17-DM-48-0001 \$ 284,464.00 \$ 284,464.00

B-18-DP-48-0001 \$ 0.00 \$ 0.00

<u>Total:</u> **\$ 284,464.00 \$ 284,464.00**

Other Funds: \$ 0.00

Total: \$ 284,464.00

Benefit Report Type:

Area Benefit (Census)

Proposed Beneficiaries Total Low Mod Low/Mod%

of Persons 6690 0.00

Proposed Accomplishments Total

of public facilities 3

LMI%: 31.76



Responsible Organization

Organization Type

Proposed Budget

MANVEL, CITY OF

Local Government

\$ 284,464.00

Location Description:

Construction shall take place in the City of Manvel at Water Treatment Plant - 7157 1/2; School Road, Lakeland Lift Station - 6655 1/2; Charlotte Street and Lewis Lane Lift Station - 7380 Lewis Lane.

Activity Description:

The City of Manvel shall add a Supervisory Control and Data Acquisition (SCADA) system with remote terminals, install lightning protection and back-up generators and shall complete all associated appurtenances. These activities meets the urgent need national objective.

Environmental Assessment: UNDERWAY

Environmental Reviews: None

Activity Attributes: None



Grantee Activity Number: INF HMID UN 20-065-131-C442 Simonton

Activity Title: Flood and Drainage

Activity Type:

Rehabilitation/reconstruction of a public improvement

Project Number:

0006

Projected Start Date:

07/14/2020

Project Draw Block by HUD:

Not Blocked

Activity Draw Block by HUD:

Not Blocked

Block Drawdown By Grantee:

Not Blocked

National Objective:

Urgent Need: A community development need having a particular urgency because existing conditions pose a serious and immediate

threat to the health and welfare of the community

Activity Status:

Under Way

Project Title:

Local Infrastructure Program

Projected End Date:

08/30/2022

Project Draw Block Date by HUD:

08/18/2024 by Denise Hall

Activity Draw Block Date by HUD:

08/18/2024 by Denise Hall

Total Budget:

Grant Number Total Budget Most Impacted and Distressed Budget

B-17-DM-48-0001 \$ 516,432.00 \$ 516,432.00

B-18-DP-48-0001 \$ 0.00 \$ 0.00

Total: \$ 516,432.00 \$516,432.00

Other Funds: \$ 0.00

Total: \$ 516,432.00

Benefit Report Type:

Area Benefit (Census)

Total Proposed Beneficiaries Mod Low Low/Mod%

of Persons 880 0.00

Proposed Accomplishments Total

of Elevated Structures

of Linear feet of Public Improvement 15622

LMI%: 25.98



Responsible Organization Type Proposed Budget

Simonton, City of Local Government \$ 516,432.00

Location Description:

Construction shall take place in the City of Simonton at Pony Lane, Maverick Rd., Surrey, Lariat Rd., Broncho Rd. and Sagebrush Rd.

Activity Description:

The City of Simonton shall replace storm sewer culverts, regrade roadside ditches with associated pavement repair, and shall complete all associated appurtenances. These activities will meet the urgent need national objective.

Environmental Assessment: UNDERWAY

Environmental Reviews: None

Activity Attributes: None



Grantee Activity Number: INF_HMID_UN_20-065-133-C445_CorpusChristi

Activity Title: Flood and Drainage

Activity Type:

Rehabilitation/reconstruction of a public improvement

Project Number:

0006

Projected Start Date:

06/16/2020

Project Draw Block by HUD:

Not Blocked

Activity Draw Block by HUD:

Not Blocked

Block Drawdown By Grantee:

Not Blocked

National Objective:

Urgent Need: A community development need having a particular urgency because existing conditions pose a serious and immediate threat to the health and welfare of the community

Activity Status:

Under Way

Project Title:

Local Infrastructure Program

Projected End Date:

08/30/2022

Project Draw Block Date by HUD:

08/18/2024 by Denise Hall

Activity Draw Block Date by HUD:

08/18/2024 by Denise Hall

Total Budget:

Grant Number Total Budget Most Impacted and Distressed Budget

B-17-DM-48-0001 \$ 7,234,755.00 \$ 7,234,755.00

B-18-DP-48-0001 \$ 0.00 \$ 0.00

<u>Total:</u> **\$7,234,755.00 \$7,234,755.00**

Other Funds: \$ 0.00

Total: \$ 7,234,755.00

Benefit Report Type:

Area Benefit (Census)

Proposed Beneficiaries Total Low Mod Low/Mod%

of Persons 309365 0.00

Proposed Accomplishments Total

of Elevated Structures

LMI%: 40.14



Responsible Organization

Organization Type

Proposed Budget

CORPUS CHRISTI, CITY OF

Local Government

\$ 7,234,755.00

Location Description:

Construction shall take place in the City of Corpus Christi at the Airport Tributary Detention Pond .

Activity Description:

The City of Corpus Christi shall construct a regional detention pond through the excavation of existing soils, create a control structure and a grade control structure and shall complete all associated appurtenances. These activities will meet the urgent need national objective.

Environmental Assessment: UNDERWAY

Environmental Reviews: None

Activity Attributes: None



Grantee Activity Number: INF_HMID_UN_20-065-134-C451_Friendswood

Activity Title: Flood and Drainage

Activity Type:

Rehabilitation/reconstruction of a public improvement

Project Number:

0006

Projected Start Date:

06/23/2020

Project Draw Block by HUD:

Not Blocked

Activity Draw Block by HUD:

Not Blocked

Block Drawdown By Grantee:

Not Blocked

National Objective:

Urgent Need: A community development need having a particular urgency because existing conditions pose a serious and immediate threat to the health and welfare of the community

Activity Status:

Under Way

Project Title:

Local Infrastructure Program

Projected End Date:

09/29/2022

Project Draw Block Date by HUD:

08/18/2024 by Denise Hall

Activity Draw Block Date by HUD:

08/18/2024 by Denise Hall

Total Budget:

Grant Number Total Budget Most Impacted and Distressed Budget

B-17-DM-48-0001 \$ 2,691,517.00 \$ 2,691,517.00

B-18-DP-48-0001 \$ 0.00 \$ 0.00

<u>Total:</u> **\$2,691,517.00 \$2,691,517.00**

Other Funds: \$ 0.00

Total: \$ 2,691,517.00

Benefit Report Type:

Area Benefit (Census)

Proposed Beneficiaries Total Low Mod Low/Mod%

of Persons 11740 0.00

Proposed Accomplishments Total

of Elevated Structures

LMI%: 4.37



Responsible OrganizationOrganization TypeProposed BudgetFriendswoodUnknown\$ 2,691,517.00

Location Description:

Construction shall take place in the City of Friendswood at the Deepwood Flood Control Project and Utility Relocation.

Activity Description:

The City of Friendswood shall construct a flood control shelving project to add in-line detention capacity to the creek, including hydro-mulching, excavation and install three new pipelines to be buried under the creek and demolish existing pipe rack bridge and shall complete all associated appurtenances. These activities will meet the urgent need national objective.

Environmental Assessment	: UNDERWAY		
Environmental Reviews:	None		
Activity Attributes:	None		
Activity Supporting Documents:		None	



Grantee Activity Number: INF_HMID_UN_20-065-136-

C491 MontgomeryCounty ACQ

Activity Title: Buyout Program

Activity Type:

Acquisition - general

Project Number:

0006

Projected Start Date:

07/14/2020

Project Draw Block by HUD:

Not Blocked

Activity Draw Block by HUD:

Not Blocked

Block Drawdown By Grantee:

Not Blocked

National Objective:

Urgent Need: A community development need having a particular urgency because existing conditions pose a serious and immediate

threat to the health and welfare of the community

Activity Status:

Under Way

Project Title:

Local Infrastructure Program

Projected End Date:

08/30/2022

Project Draw Block Date by HUD:

08/18/2024 by Denise Hall

Activity Draw Block Date by HUD:

Total Budget:

Grant Number Total Budget Most Impacted and Distressed Budget

B-17-DM-48-0001 \$ 1,017,472.38 \$ 1,017,472.38

B-18-DP-48-0001 \$ 0.00 \$ 0.00

<u>Total:</u> **\$ 1,017,472.38 \$ 1,017,472.38**

Other Funds: \$ 0.00

Total: \$ 1,017,472.38

Benefit Report Type:

Direct (Households)

Proposed Beneficiaries	Total	Low	Mod	Low/Mod%
# Renter Households				0.0
# Owner Households	7			0.00
# of Households	7			0.00
# of Permanent Jobs Created				0.0

Proposed Accomplishments Total

of Singlefamily Units 7



of Multifamily Units

of Housing Units

Total acquisition compensation to owners

of Parcels acquired voluntarily

of Parcels acquired by admin settlement

of Parcels acquired by condemnation

of buildings (non-residential)

of Properties

Proposed budgets for organizations carrying out Activity:

Responsible OrganizationOrganization TypeProposed BudgetMontgomery CountyLocal Government\$ 1,017,472.38

Location Description:

Activities shall take place in Montgomery County. Zip Codes 77301 - 77306, 77316, 77318, 77328, 77333, 77339, 77535 - 77538, 77362, 77365, 77372, 77378, 77380 - 77382, 77384 - 77386, 77387 and 77447.

Activity Description:

Montgomery County will provide an acquisition program for residential properties affected by Hurricane Harvey. Assistance will be provided to residential property owners who are located in a floodway or reside in a repetitive flood area and who agree to relocate to outside the floodway or a location of reduced flood risk. These activities will meet the urgent need national objective.

Environmental Assessment: UNDERWAY

Environmental Reviews: None

Activity Attributes: None



Grantee Activity Number: INF_HMID_UN_20-065-136-

C491_MontgomeryCounty_HI

Activity Title: Buyout Program - Housing Incentives

Activity Type:

Housing incentives to encourage resettlement

Project Number:

0006

Projected Start Date:

07/14/2020

Project Draw Block by HUD:

Not Blocked

Activity Draw Block by HUD:

Not Blocked

Block Drawdown By Grantee:

Not Blocked

National Objective:

Urgent Need: A community development need having a particular urgency because existing conditions pose a serious and immediate

threat to the health and welfare of the community

Activity Status:

Under Way

Project Title:

Local Infrastructure Program

Projected End Date:

08/30/2022

Project Draw Block Date by HUD:

08/18/2024 by Denise Hall

Activity Draw Block Date by HUD:

Total Budget:

Grant Number Total Budget Most Impacted and Distressed Budget

B-17-DM-48-0001 \$ 245,000.00 \$ 245,000.00

B-18-DP-48-0001 \$ 0.00 \$ 0.00

<u>Total:</u> **\$ 245,000.00 \$ 245,000.00**

Other Funds: \$ 0.00

Total: \$ 245,000.00

Benefit Report Type:

Direct (Households)

Proposed BeneficiariesTotalLowModLow/Mod%# Renter Households0.0# Owner Households70.00

of Households 7 0.00

Proposed Accomplishments Total

of Singlefamily Units 7

of Multifamily Units



of Housing Units 7

Proposed budgets for organizations carrying out Activity:

Responsible Organization

Organization Type

Proposed Budget

Montgomery County

Local Government

\$ 245,000.00

Location Description:

Activities shall take place in Montgomery County. Zip Codes 77301 - 77306, 77316, 77318, 77328, 77333, 77339, 77535 - 77538, 77365, 77372, 77378, 77380 - 77382, 77384 - 77386, 77387 and 77447.

Activity Description:

Montgomery County will provide an acquisition program for residential properties affected by Hurricane Harvey. Assistance will be provided to residential property owners who are located in a floodway or reside in a repetitive flood area and who agree to relocate to outside the floodway or a location of reduced flood risk. These activities will meet the urgent need national objective.

Environmental Assessment: UNDERWAY

Environmental Reviews: None

Activity Attributes: None



Grantee Activity Number: INF_HMID_UN_20-065-136-

C491 MontgomeryCounty RA

Activity Title: Buyout Program - Relocation Assistance

Activity Type:

Relocation payments and assistance

Project Number:

0006

Projected Start Date:

07/14/2020

Project Draw Block by HUD:

Not Blocked

Activity Draw Block by HUD:

Not Blocked

Block Drawdown By Grantee:

Not Blocked

National Objective:

Urgent Need: A community development need having a particular urgency because existing conditions pose a serious and immediate

threat to the health and welfare of the community

Activity Status:

Under Way

Project Title:

Local Infrastructure Program

Projected End Date:

08/30/2022

Project Draw Block Date by HUD:

08/18/2024 by Denise Hall

Activity Draw Block Date by HUD:

Total Budget:

Grant Number Total Budget Most Impacted and Distressed Budget

B-17-DM-48-0001 \$ 35,000.00 \$ 35,000.00 B-18-DP-48-0001 \$ 0.00 \$ 0.00

<u>Total:</u> \$35,000.00 \$35,000.00

Other Funds: \$ 0.00

Total: \$ 35,000.00

Benefit Report Type:

Direct (Households)

Proposed Beneficiaries	Total	Low	Mod	Low/Mod%
# Renter Households				0.0
# Owner Households	7			0.00
# of Households	7			0.00



Responsible Organization

Organization Type

Proposed Budget

Montgomery County

Local Government

\$ 35,000.00

Location Description:

Activities shall take place in Montgomery County. Zip Codes 77301 - 77306, 77316, 77318, 77328, 77333, 77339, 77535 - 77538, 77362, 77365, 77372, 77378, 77380 - 77382, 77384 - 77386, 77387 and 77447.

Activity Description:

Montgomery County will provide an acquisition program for residential properties affected by Hurricane Harvey. Assistance will be provided to residential property owners who are located in a floodway or reside in a repetitive flood area and who agree to relocate to outside the floodway or a location of reduced flood risk. These activities will meet the urgent need national objective.

Environmental Assessment: UNDERWAY

Environmental Reviews: None

Activity Attributes: None



Grantee Activity Number: INF_HMID_UN_20-065-140-C594_Orange_F&D

Activity Title: Flood and Drainage

Activity Type:

Rehabilitation/reconstruction of a public improvement

Project Number:

0006

Projected Start Date:

09/13/2020

Project Draw Block by HUD:

Not Blocked

Activity Draw Block by HUD:

Not Blocked

Block Drawdown By Grantee:

Not Blocked

National Objective:

Urgent Need: A community development need having a particular urgency because existing conditions pose a serious and immediate

threat to the health and welfare of the community

Activity Status:

Under Way

Project Title:

Local Infrastructure Program

Projected End Date:

09/28/2022

Project Draw Block Date by HUD:

08/18/2024 by Denise Hall

Activity Draw Block Date by HUD:

08/18/2024 by Denise Hall

Total Budget:

Grant Number Total Budget Most Impacted and Distressed Budget

B-17-DM-48-0001 \$ 270,467.96 \$ 270,467.96

B-18-DP-48-0001 \$ 0.00 \$ 0.00

<u>Total:</u> **\$ 270,467.96 \$ 270,467.96**

Other Funds: \$ 0.00

Total: \$ 270,467.96

Benefit Report Type:

Area Benefit (Census)

Proposed Beneficiaries Total Low Mod Low/Mod%

of Persons 1015 0.00

Proposed Accomplishments Total

of Elevated Structures

LMI%: 69.19



Activity Supporting Documents:

Responsible Organization Organization Type Proposed Budget Orange Unknown \$ 270,467.96 **Location Description:** Construction shall take place in the City of Orange at Orangefield Road (FM 105). **Activity Description:** The City of Orange shall replace storm sewer culverts, widen and concrete line ditches, and shall complete all associated appurtenances. These activities meets the urgent need national objective. **Environmental Assessment: UNDERWAY Environmental Reviews:** None **Activity Attributes:** None

None



Grantee Activity Number: INF HMID UN 20-065-140-C594 Orange PF

Public Facilities Activity Title:

Activity Type:

Rehabilitation/reconstruction of public facilities

Project Number:

0006

Projected Start Date:

09/15/2020

Project Draw Block by HUD:

Not Blocked

Activity Draw Block by HUD:

Not Blocked

Block Drawdown By Grantee:

Not Blocked

National Objective:

Urgent Need: A community development need having a particular urgency because existing conditions pose a serious and immediate

threat to the health and welfare of the community

Activity Status:

Under Way

Project Title:

Local Infrastructure Program

Projected End Date:

09/30/2022

Project Draw Block Date by HUD:

08/18/2024 by Denise Hall

Activity Draw Block Date by HUD:

08/18/2024 by Denise Hall

Total Budget:

Grant Number Total Budget Most Impacted and Distressed Budget

B-17-DM-48-0001 \$ 913,371.89 \$ 913,371.89

B-18-DP-48-0001 \$ 0.00 \$ 0.00

Total: \$ 913,371.89 \$ 913,371.89

Other Funds: \$ 0.00

Total: \$ 913,371.89

Benefit Report Type:

Area Benefit (Census)

Total Proposed Beneficiaries Mod Low Low/Mod%

of Persons 82405 0.00

Proposed Accomplishments Total

of public facilities 1

LMI%: 37.7



Responsible OrganizationOrganization TypeProposed BudgetOrangeUnknown\$ 913,371.89Orange CountyUnknown\$ 913,371.89

Location Description:

Construction shall take place in the City of Orange at Regional Emergency Radio Tower 4103 Meeks Dr. Orange, TX 77632

Activity Description:

The City of Orange shall install foundation, construct a radio tower, relocate tower communications equipment, install cambium microwave, decommission old equipment and complete all associated appurtenances. These activities meets the urgent need national objective.

Environmental Assessment: UNDERWAY

Environmental Reviews: None

Activity Attributes: None



Grantee Activity Number: INF_HMID_UN_20-065-141-

C780 LeagueCity F&D

Activity Title: Flood and Drainage

Activity Type:

Rehabilitation/reconstruction of a public improvement

Project Number:

0006

Projected Start Date:

02/24/2021

Project Draw Block by HUD:

Not Blocked

Activity Draw Block by HUD:

Not Blocked

Block Drawdown By Grantee:

Not Blocked

National Objective:

Urgent Need: A community development need having a particular urgency because existing conditions pose a serious and immediate

threat to the health and welfare of the community

Activity Status:

Under Way

Project Title:

Local Infrastructure Program

Projected End Date:

02/28/2023

Project Draw Block Date by HUD:

08/18/2024 by Denise Hall

Activity Draw Block Date by HUD:

08/18/2024 by Denise Hall

Total Budget:

Grant Number Total Budget Most Impacted and Distressed Budget

B-17-DM-48-0001 \$ 6,807,796.00 \$ 6,807,796.00

B-18-DP-48-0001 \$ 0.00 \$ 0.00

Total: \$6,807,796.00 \$6,807,796.00

Other Funds: \$ 0.00

Total: \$ 6,807,796.00

Benefit Report Type:

Area Benefit (Census)

Proposed Beneficiaries Total Low Mod Low/Mod%

1

of Persons 18767 0.00

Proposed Accomplishments Total

of Targeted Section 3 Labor Hours

of Section 3 Labor Hours

of Total Labor Hours 1

of Elevated Structures



Activity funds eligible for DREF (Ike Only) # of cable feet of public utility # of Linear miles of Public Improvement # of Linear feet of Public Improvement 3360 LMI%: 27 Proposed budgets for organizations carrying out Activity: **Responsible Organization Organization Type Proposed Budget** League City \$6,807,796.00 Unknown **Location Description:** Construction shall take place in the City of League City at the North League City Drainage Improvements and Oaks of Clear Creek Detention Ponds. **Activity Description:** The City of League City shall install new storm sewer pipe; replace storm sewer culverts; regrade roadside ditches; install outfall ditches; provide fill and embankment work, topsoil, and associated pavement repair; sidewalk and manholes improvements; create detention ponds; and complete associated appurtenances. These activities meets the urgent need national objective. **Environmental Assessment: UNDERWAY Environmental Reviews:** None **Activity Attributes Subject to Section 3 Requirements:** Yes

None



Grantee Activity Number: INF HMID UN 20-065-143-

C811 PortAransas F&D

Activity Title: Flood and Drainage

Activity Type:

Rehabilitation/reconstruction of a public improvement

Project Number:

0006

Projected Start Date:

02/01/2021

Project Draw Block by HUD:

Not Blocked

Activity Draw Block by HUD:

Not Blocked

Block Drawdown By Grantee:

Not Blocked

National Objective:

Urgent Need: A community development need having a particular urgency because existing conditions pose a serious and immediate threat to the health and welfare of the community

Local Infrastructure Program

Activity Status:

Project Title:

Projected End Date:

03/31/2023

Under Way

Project Draw Block Date by HUD:

08/18/2024 by Denise Hall

Activity Draw Block Date by HUD:

08/18/2024 by Denise Hall

Total Budget:

Grant Number Total Budget Most Impacted and Distressed Budget

B-17-DM-48-0001 \$ 4,930,189.98 \$ 4,930,189.98

B-18-DP-48-0001 \$ 0.00 \$ 0.00

\$4,930,189.98 \$ 4,930,189.98 Total:

Other Funds: \$ 0.00

Total: \$ 4,930,189.98

Benefit Report Type:

of Targeted Section 3 Labor Hours

Area Benefit (Census)

Proposed Beneficiaries Total Mod Low/Mod% Low

1

of Persons 3770 0.00

Proposed Accomplishments Total

of Section 3 Labor Hours

of Total Labor Hours

of Elevated Structures



Activity funds eligible for DREF (Ike Only) # of cable feet of public utility # of Linear miles of Public Improvement # of Linear feet of Public Improvement 5611 LMI%: 43.46 Proposed budgets for organizations carrying out Activity: **Responsible Organization Organization Type Proposed Budget** Port Aransas Unknown \$4,930,189.98 **Location Description:** Construction shall take place in the City of Port Aransas at the Port Aransas Drainage System Improvements Site 1 - 5. **Activity Description:** The City of Port Aransas shall install new storm sewer pipe; replace storm sewer culverts; regrade roadside ditches; install outfall ditches; and complete all associated appurtenances. These activities meets the urgent need national objective. **Environmental Assessment: UNDERWAY Environmental Reviews:** None **Activity Attributes Subject to Section 3 Requirements:** Yes

None



Grantee Activity Number: INF_HMID_UN_20-065-145-

C857_HardinCounty_PF

Activity Title: Public Facilities

Activity Type:

Rehabilitation/reconstruction of public facilities

Project Number:

0006

Projected Start Date:

02/26/2021

Project Draw Block by HUD:

Not Blocked

Activity Draw Block by HUD:

Not Blocked

Block Drawdown By Grantee:

Not Blocked

National Objective:

Urgent Need: A community development need having a particular urgency because existing conditions pose a serious and immediate

threat to the health and welfare of the community

Activity Status:

Under Way

Project Title:

Local Infrastructure Program

Projected End Date:

05/31/2023

Project Draw Block Date by HUD:

08/18/2024 by Denise Hall

Activity Draw Block Date by HUD:

08/18/2024 by Denise Hall

Total Budget:

Grant Number Total Budget Most Impacted and Distressed Budget

B-17-DM-48-0001 \$ 341,320.20 \$ 341,320.20

B-18-DP-48-0001 \$ 0.00 \$ 0.00

Total: \$ 341,320.20 \$ 341,320.20

Other Funds: \$ 0.00

Total: \$ 341,320.20

Benefit Report Type:

Area Benefit (Census)

Proposed Beneficiaries Total Low Mod Low/Mod%

1

of Persons 62610 0.00

Proposed Accomplishments Total

of Targeted Section 3 Labor Hours
of Section 3 Labor Hours

of Total Labor Hours 1

of Elevated Structures



of Non-business Organizations benefitting

of public facilities 81

LMI%: 28.86

Proposed budgets for organizations carrying out Activity:

Responsible Organization Organization Type Proposed Budget

Hardin, County of Local Government \$341,320.20

Location Description:

Improvements will take place in Hardin County at Silsbee Fire Department and Urgent Need Radios in Kountze.

Activity Description:

Hardin County shall purchase a high clearance fire truck and truck mounted radios. Subrecipient shall construct a free-standing radio tower and install equipment and shall complete all associated appurtenances. These activities will meet the urgent need national objectives.

Environmental Assessment: UNDERWAY

Environmental Reviews: None

Activity Attributes

Subject to Section 3 Requirements: Yes



Grantee Activity Number: INF_HMID_UN_20-065-147-C902_BevilOaks_SI

Activity Title: Street Improvements

Activity Type:

Construction/reconstruction of streets

Project Number:

0006

Projected Start Date:

03/26/2021

Project Draw Block by HUD:

Not Blocked

Activity Draw Block by HUD:

Not Blocked

Block Drawdown By Grantee:

Not Blocked

National Objective:

Urgent Need: A community development need having a particular urgency because existing conditions pose a serious and immediate threat to the health and welfare of the community

Activity Status:

Under Way

Project Title:

Local Infrastructure Program

Projected End Date:

06/30/2023

Project Draw Block Date by HUD:

08/18/2024 by Denise Hall

Activity Draw Block Date by HUD:

08/18/2024 by Denise Hall

Total Budget:

Grant Number Total Budget Most Impacted and Distressed Budget

B-17-DM-48-0001 \$ 2,000,000.00 \$ 2,000,000.00

B-18-DP-48-0001 \$ 0.00 \$ 0.00

Total: \$2,000,000.00 \$2,000,000.00

Other Funds: \$ 0.00

Total: \$ 2,000,000.00

Benefit Report Type:

Area Benefit (Census)

Proposed Beneficiaries Total Low Mod Low/Mod%

of Persons 1411 0.00

Proposed Accomplishments Total

of Targeted Section 3 Labor Hours 1

of Section 3 Labor Hours

of Total Labor Hours

Activity funds eligible for DREF (Ike Only)

of Linear miles of Public Improvement



66732

LMI%: 18.4

Proposed budgets for organizations carrying out Activity:

Responsible Organization Organization Type Proposed Budget

Bevil Oaks Local Government \$2,000,000.00

Location Description:

Construction shall take place in the City of Bevil Oaks at Alaskan Drive, Black Gum Ave, Capitol Drive, Carroll Lane, Craig Lane, Davida Drive, Inwood Drive, Leaning Oaks Dr., Moss Hill Drive, Natchez Drive, North Riverbend, River Road, River Oaks Blvd., Riverbend Drive, Rolling Hills Dr., Saddlewood, Shipley Drive, Sweetgum Drive, Thousand Oaks Dr., Village Lane, Wayside Drive, Yellowstone Drive and Chimney Rock Dr.

Activity Description:

The City of Bevil Oaks shall repair and reconstruct the driving surface, sub-grade, and road base by milling, reshaping, add limestone base, applying asphalt, prime coat and two course chip seal with incidental repairs to roadside ditches and shall complete all associated appurtenances. These activities will meet the urgent need national objective.

Environmental Assessment: UNDERWAY

Environmental Reviews: None

Activity Attributes

Subject to Section 3 Requirements: Yes



Grantee Activity Number: INF_HMID_UN_20-065-148-

C903_RoseHillAcres_SI

Activity Title: Street Improvements

Activity Type:

Construction/reconstruction of streets

Project Number:

0006

Projected Start Date:

03/31/2021

Project Draw Block by HUD:

Not Blocked

Activity Draw Block by HUD:

Not Blocked

Block Drawdown By Grantee:

Not Blocked

National Objective:

Urgent Need: A community development need having a particular urgency because existing conditions pose a serious and immediate

threat to the health and welfare of the community

Activity Status:

Under Way

Project Title:

Local Infrastructure Program

Projected End Date:

06/30/2023

Project Draw Block Date by HUD:

08/18/2024 by Denise Hall

Activity Draw Block Date by HUD:

08/18/2024 by Denise Hall

Total Budget:

Grant Number Total Budget Most Impacted and Distressed Budget

B-17-DM-48-0001 \$ 2,000,000.00 \$ 2,000,000.00

B-18-DP-48-0001 \$ 0.00 \$ 0.00

<u>Total:</u> **\$2,000,000.00 \$2,000,000.00**

Other Funds: \$ 0.00

Total: \$ 2,000,000.00

Benefit Report Type:

Area Benefit (Census)

Proposed Beneficiaries Total Low Mod Low/Mod%

1

of Persons 285 0.00

Proposed Accomplishments Total

of Targeted Section 3 Labor Hours

of Section 3 Labor Hours

of Total Labor Hours 1

Activity funds eligible for DREF (Ike Only)



of Linear miles of Public Improvement

of Linear feet of Public Improvement 13949

LMI%: 33.99

Proposed budgets for organizations carrying out Activity:

Responsible Organization Organization Type Proposed Budget

Rose Hill Acres, City of Local Government \$2,000,000.00

Location Description:

Construction shall take place in the City of Rose Hill Acres at Jordan Road, Dorothy Drive, Masterson Drive, Edna Drive, Lena Drive, Ridge Road, Cunningham Ave., Neel Avenue, Bayou Drive, Oakcrest Street and Pine Avenue.

Activity Description:

The City of Rose Hill Acres shall rehabilitate existing road sections by reworking the existing roadway base, including stabilization, installation of additional compacted base and applying HMAC surfacing, including driveway and street turnouts; regrade roadside drainage and replace driveway culvers and some culvert crossings and shall complete all associated appurtenances. These activities will meet the urgent need national objective.

Environmental Assessment: UNDERWAY

Environmental Reviews: None

Activity Attributes

Subject to Section 3 Requirements: Yes



Grantee Activity Number: INF_HMID_UN_20-065-149-

C905_Nederland_F&D

Activity Title: Flood and Drainage

Activity Type:

Rehabilitation/reconstruction of a public improvement

Project Number:

0006

Projected Start Date:

03/26/2021

Project Draw Block by HUD:

Not Blocked

Activity Draw Block by HUD:

Not Blocked

Block Drawdown By Grantee:

Not Blocked

National Objective:

Urgent Need: A community development need having a particular urgency because existing conditions pose a serious and immediate

threat to the health and welfare of the community

Activity Status:

Under Way

Project Title:

Local Infrastructure Program

Projected End Date:

06/30/2023

Project Draw Block Date by HUD:

08/18/2024 by Denise Hall

Activity Draw Block Date by HUD:

08/18/2024 by Denise Hall

Total Budget:

Grant Number Total Budget Most Impacted and Distressed Budget

B-17-DM-48-0001 \$ 4,259,659.00 \$ 4,259,659.00

B-18-DP-48-0001 \$ 0.00 \$ 0.00

<u>Total:</u> **\$4,259,659.00 \$4,259,659.00**

Other Funds: \$ 0.00

Total: \$ 4,259,659.00

Benefit Report Type:

Area Benefit (Census)

Proposed Beneficiaries Total Low Mod Low/Mod%

1

of Persons 2065 0.00

Proposed Accomplishments Total

of Targeted Section 3 Labor Hours
of Section 3 Labor Hours

of Total Labor Hours 1

of Elevated Structures



Activity funds eligible for DREF (Ike Only) # of cable feet of public utility # of Linear miles of Public Improvement # of Linear feet of Public Improvement 7817 LMI%: 27.85 Proposed budgets for organizations carrying out Activity: **Responsible Organization Organization Type Proposed Budget** Nederland, City of \$ 4,259,659.00 Local Government **Location Description:** Construction shall take place in the City of Nederland at the Hill Terrace/Hilldale Site 1 -2 and Nederland Site 1 - 5. **Activity Description:** The City of Nederland shall replace storm sewer culverts, regrade roadside ditches, install outfall ditches with associated pavement repair, and complete associated appurtenances. These activities meets the urgent need national objective. **Environmental Assessment: UNDERWAY Environmental Reviews:** None **Activity Attributes Subject to Section 3 Requirements:** Yes

None



Grantee Activity Number: INF HMID UN 20-065-150-

C911 OrangeCounty F&D

Activity Title: Flood and Drainage Facilities

Activity Type:

Rehabilitation/reconstruction of a public improvement

Project Number:

0006

Projected Start Date:

03/26/2021

Project Draw Block by HUD:

Not Blocked

Activity Draw Block by HUD:

Not Blocked

Block Drawdown By Grantee:

Not Blocked

National Objective:

Urgent Need: A community development need having a particular urgency because existing conditions pose a serious and immediate

threat to the health and welfare of the community

Activity Status:

Under Way

Project Title:

Local Infrastructure Program

Projected End Date:

06/30/2023

Project Draw Block Date by HUD:

08/18/2024 by Denise Hall

Activity Draw Block Date by HUD:

08/18/2024 by Denise Hall

Total Budget:

Grant Number Total Budget Most Impacted and Distressed Budget

B-17-DM-48-0001 \$ 10,934,201.04 \$ 10,934,201.04

B-18-DP-48-0001 \$ 0.00 \$ 0.00

\$ 10,934,201.04 \$ 10,934,201.04 Total:

Other Funds: \$ 0.00

Total: \$ 10,934,201.04

Benefit Report Type:

Area Benefit (Census)

Proposed Beneficiaries Total Mod Low/Mod% Low

1

of Persons 27825 0.00

Proposed Accomplishments Total

of Targeted Section 3 Labor Hours # of Section 3 Labor Hours

of Total Labor Hours

of Elevated Structures



Activity funds eligible for DREF (Ike Only) # of cable feet of public utility # of Linear miles of Public Improvement # of Linear feet of Public Improvement 150189 LMI%: 31.89 Proposed budgets for organizations carrying out Activity: **Responsible Organization Organization Type Proposed Budget** Orange, County of Local Government \$ 10,934,201.04 **Location Description:** Construction shall take place in Orange County at Saxon Circle, Dixie Drive, Linscomb Road, S. Teal Road, N. Teal Road, N. Bilbo Road, N. Linscomb Road, Stallion Road, Rebel Road, Earsel Lane, Honeybee Lane, Linscomb ¿South¿ Road, Tulane Road, Granger Lane, JB Arrington Road, Duncanwoods Lane, Cajun Way, Lawn Oak Drive and Simmons TCC. **Activity Description:** Orange County shall replace storm sewer culverts, regrade roadside ditches, install outfall ditches with associated pavement repair, and complete associated appurtenances. These activities meets the urgent need national objective. Environmental Assessment: UNDERWAY **Environmental Reviews:** None **Activity Attributes Subject to Section 3 Requirements:** Yes

None



Grantee Activity Number: INF_HMID_UN_20-065-151-

C916_TaylorLanding_SI

Activity Title: Street Improvements

Activity Type:

Construction/reconstruction of streets

Project Number:

0006

Projected Start Date:

03/30/2021

Project Draw Block by HUD:

Not Blocked

Activity Draw Block by HUD:

Not Blocked

Block Drawdown By Grantee:

Not Blocked

National Objective:

Urgent Need: A community development need having a particular urgency because existing conditions pose a serious and immediate threat to the health and welfare of the community

Activity Status:

Under Way

Project Title:

Local Infrastructure Program

Projected End Date:

06/30/2023

Project Draw Block Date by HUD:

08/18/2024 by Denise Hall

Activity Draw Block Date by HUD:

08/18/2024 by Denise Hall

Total Budget:

Grant Number Total Budget Most Impacted and Distressed Budget

B-17-DM-48-0001 \$ 1,173,343.00 \$ 1,173,343.00

B-18-DP-48-0001 \$ 0.00 \$ 0.00

<u>Total:</u> **\$ 1,173,343.00 \$ 1,173,343.00**

Other Funds: \$ 0.00

Total: \$ 1,173,343.00

Benefit Report Type:

Area Benefit (Census)

Proposed Beneficiaries Total Low Mod Low/Mod%

1

of Persons 255 0.00

Proposed Accomplishments Total

of Section 3 Labor Hours

of Total Labor Hours 1

Activity funds eligible for DREF (Ike Only)

of Targeted Section 3 Labor Hours



of Linear miles of Public Improvement

of Linear feet of Public Improvement 7620

LMI%: 17.63

Proposed budgets for organizations carrying out Activity:

Responsible Organization Organization Proposed Budget

Taylor Landing Unknown \$ 0.00

Taylor Landing, City of Local Government \$1,173,343.00

Location Description:

Construction shall take place in the City of Taylor Landing at Country Club Road.

Activity Description:

The City of Taylor Landing shall repair and reconstruct the driving surface, sub-grade, and road base by milling, applying asphalt, and striping of several streets with incidental repairs to roadside ditches located city-wide and shall complete all associated appurtenances. These activities will meet the urgent need national objective.

Environmental Assessment: UNDERWAY

Environmental Reviews: None

Activity Attributes

Subject to Section 3 Requirements: Yes



Grantee Activity Number: INF_HMID_UN_20-065-153-

C929 BridgeCity F&D

Activity Title: Flood and Drainage Facilities

Activity Type:

Rehabilitation/reconstruction of a public improvement

Project Number:

0006

Projected Start Date:

07/15/2021

Project Draw Block by HUD:

Not Blocked

Activity Draw Block by HUD:

Not Blocked

Block Drawdown By Grantee:

Not Blocked

National Objective:

Urgent Need: A community development need having a particular urgency because existing conditions pose a serious and immediate

threat to the health and welfare of the community

Activity Status:

Under Way

Project Title:

Local Infrastructure Program

Projected End Date:

07/31/2023

Project Draw Block Date by HUD:

08/18/2024 by Denise Hall

Activity Draw Block Date by HUD:

08/18/2024 by Denise Hall

Total Budget:

Grant Number Total Budget Most Impacted and Distressed Budget

B-17-DM-48-0001 \$ 793,012.50 \$ 793,012.50

B-18-DP-48-0001 \$ 0.00 \$ 0.00

<u>Total:</u> **\$ 793,012.50 \$ 793,012.50**

Other Funds: \$ 0.00

Total: \$ 793,012.50

Benefit Report Type:

Area Benefit (Census)

Proposed Beneficiaries Total Low Mod Low/Mod%

1

of Persons 7905 0.00

Proposed Accomplishments Total

of Targeted Section 3 Labor Hours
of Section 3 Labor Hours

of Total Labor Hours 1

of Elevated Structures



Activity funds eligible for DREF (Ike Only)

of cable feet of public utility

of Linear miles of Public Improvement

of Linear feet of Public Improvement 101547

LMI%: 36.73

Proposed budgets for organizations carrying out Activity:

Responsible Organization Organization Type Proposed Budget

Bridge City Local Government \$793,012.50

Location Description:

Construction shall take place in the following locations. Hell Ditch, Hell Ditch Tributary 1, Hell Ditch Tributary 2, Hell Ditch Tributary 3, Hell Ditch Outfall, Fernwood Ditch, Fernwood Ditch Tributary 1, Gilmer Street Ditch, Gilmer Street Ditch Tributary 1, Gum Street Ditch, Dobbyn Street Ditch, Remington Drive Ditch, Remington Drive Ditch Tributary 1, Remington Drive Ditch Tributary 2, W. Roundbunch Road Ditch, Charlotte Lane Ditch, Louise Street Ditch, Louise Street Ditch Tributary, Nancy Drive Ditch, Nancy Drive Ditch Tributary 1, Nancy Drive Ditch Tributary 2, Nevils Street Ditch, Austin Avenue Ditch, Austin Avenue Ditch Tributary 1, Center Street Ditch, Sunnyside Drive Ditch, Sunnyside Drive Ditch Tributary 1, Sunnyside Drive Ditch Tributary 2, Clark Street Ditch, Lapointe Street Ditch, and Lapointe Street Ditch Tributary 1.

Activity Description:

Bridge City will conduct water and drainage Infrastructure improvements to facilitate proper stormwater conveyance, reduce the impact of future flooding, and ensure potable water is available in emergency situations. These activities will meet low to moderate income and urgent need national objective.

Environmental Assessment: UNDERWAY

Environmental Reviews: None

Activity Attributes

Subject to Section 3 Requirements: Yes



Grantee Activity Number: INF_HMID_UN_20-065-153-

C929_BridgeCity_WF

Activity Title: Water Facilities

Activity Type:

Construction/reconstruction of water/sewer lines or systems

Project Number:

0006

Projected Start Date:

07/15/2021

Project Draw Block by HUD:

Not Blocked

Activity Draw Block by HUD:

Not Blocked

Block Drawdown By Grantee:

Not Blocked

National Objective:

Urgent Need: A community development need having a particular urgency because existing conditions pose a serious and immediate

threat to the health and welfare of the community

Activity Status:

Under Way

Project Title:

Local Infrastructure Program

Projected End Date:

07/31/2023

Project Draw Block Date by HUD:

08/18/2024 by Denise Hall

Activity Draw Block Date by HUD:

08/18/2024 by Denise Hall

Total Budget:

Grant Number Total Budget Most Impacted and Distressed Budget

B-17-DM-48-0001 \$ 1,241,170.04 \$ 1,241,170.04

B-18-DP-48-0001 \$ 0.00 \$ 0.00

Total: \$ 1,241,170.04 \$ 1,241,170.04

Other Funds: \$ 0.00

Total: \$ 1,241,170.04

Benefit Report Type:

Area Benefit (Census)

Proposed Beneficiaries Total Low Mod Low/Mod%

1

of Persons 2995 0.00

Proposed Accomplishments Total

of Targeted Section 3 Labor Hours
of Section 3 Labor Hours

of Total Labor Hours 1

Activity funds eligible for DREF (Ike Only)



of Linear miles of Public Improvement

of Linear feet of Public Improvement

of public facilities 1

LMI%:	32.14
-------	-------

Proposed budgets for organizations carrying out Activity:

Bridge City Local Government \$1,241,170.04

Location Description:

Construction shall take place in the following locations. Sunnyside Water Well - Sunnyside Dr. and W.Roundbunch Rd. 30.033845, -93.841642.

Activity Description:

Bridge City will conduct water and drainage Infrastructure improvements to facilitate proper stormwater conveyance, reduce the impact of future flooding, and ensure potable water is available in emergency situations. These activities will meet low to moderate income and urgent need national objective.

Environmental Assessment: UNDERWAY

Environmental Reviews: None

Activity Attributes

Subject to Section 3 Requirements: Yes



Grantee Activity Number: INF_HMID_UN_20-065-154-

C933 PineForest F&D

Activity Title: Flood and Drainage

Activity Type:

Rehabilitation/reconstruction of a public improvement

Project Number:

0006

Projected Start Date:

04/09/2021

Project Draw Block by HUD:

Not Blocked

Activity Draw Block by HUD:

Not Blocked

Block Drawdown By Grantee:

Not Blocked

National Objective:

Urgent Need: A community development need having a particular urgency because existing conditions pose a serious and immediate

threat to the health and welfare of the community

Activity Status:

Under Way

Project Title:

Local Infrastructure Program

Projected End Date:

06/30/2023

Project Draw Block Date by HUD:

08/18/2024 by Denise Hall

Activity Draw Block Date by HUD:

08/18/2024 by Denise Hall

Total Budget:

Grant Number Total Budget Most Impacted and Distressed Budget

B-17-DM-48-0001 \$ 2,000,000.00 \$ 2,000,000.00

B-18-DP-48-0001 \$ 0.00 \$ 0.00

<u>Total:</u> **\$2,000,000.00 \$2,000,000.00**

Other Funds: \$ 0.00

Total: \$ 2,000,000.00

Benefit Report Type:

Area Benefit (Census)

Proposed Beneficiaries Total Low Mod Low/Mod%

1

of Persons 605 0.00

Proposed Accomplishments Total

of Targeted Section 3 Labor Hours

of Section 3 Labor Hours

of Total Labor Hours 1

of Elevated Structures



Activity funds eligible for DREF (Ike Only) # of cable feet of public utility # of Linear miles of Public Improvement # of Linear feet of Public Improvement 19550 LMI%: 22.07 Proposed budgets for organizations carrying out Activity: **Responsible Organization Organization Type Proposed Budget** Pine Forest \$ 2,000,000.00 Unknown **Location Description:** Construction shall take place in the City of Pine Forest at the Lakeview Cutoff Road, LeeAnn St. Outfall, Clarence St. Outfall and Sugarmill Rd. Outfall. **Activity Description:** The City of Pine Forest shall provide clearing and grubbing work, channel excavation, replacement of storm sewer culverts, regrading of roadside ditches, installation of concrete lining in specific ditch locations, installation of outfall ditches with associated pavement repair, and related appurtenances. These activities meets the urgent need national objective. **Environmental Assessment: UNDERWAY Environmental Reviews:** None **Activity Attributes Subject to Section 3 Requirements:** Yes

None



Grantee Activity Number: INF_SMID_LMI_20-065-002-B964_Moulton

Activity Title: Flood and Drainage Facilities

Activity Type:

Rehabilitation/reconstruction of a public improvement

Project Number:

0006

Projected Start Date:

11/06/2019

Project Draw Block by HUD:

Not Blocked

Activity Draw Block by HUD:

Not Blocked

Block Drawdown By Grantee:

Not Blocked

National Objective:

Low/Mod: Benefit to low- and moderate-income persons/families

Activity Status:

Under Way

Project Title:

Local Infrastructure Program

Projected End Date:

10/31/2021

Project Draw Block Date by HUD:

08/18/2024 by Denise Hall

Activity Draw Block Date by HUD:

08/18/2024 by Denise Hall

Total Budget:

Total:

Grant Number Total Budget Most Impacted and Distressed Budget

B-17-DM-48-0001 \$ 263,295.00 \$ 0.00 B-18-DP-48-0001 \$ 0.00 \$ 0.00

\$ 263,295.00

Other Funds: \$ 0.00

Total: \$ 263,295.00

Benefit Report Type:

Area Benefit (Census)

Proposed Beneficiaries Total Low Mod Low/Mod%

\$ 0.00

of Persons 869 453 52.13

Proposed Accomplishments

of Linear feet of Public Improvement

950

LMI%: 43.69

Proposed budgets for organizations carrying out Activity:

Responsible Organization Organization Proposed Budget



Moulton, City of Local Government \$ 263,295.00

Location Description:

Construction shall take place in the City of Moulton on Cockrill Street.

Activity Description:

The City of Moulton shall install concrete lining on existing bar ditches, add new culverts along the roadway and driveway intersections, add a surface course pavement topping on Cockrill Street to restore the street to pre-construction condition, and complete associated appurtenances. These activities will meet low to moderate income national objective.

Environmental Assessment: UNDERWAY

Environmental Reviews: None

Activity Attributes: None



Grantee Activity Number: INF_SMID_LMI_20-065-011-C032_EagleLake

Activity Title: Sewer Facilities

Activity Type:

Construction/reconstruction of water/sewer lines or systems

Project Number:

0006

Projected Start Date:

12/02/2019

Project Draw Block by HUD:

Not Blocked

Activity Draw Block by HUD:

Not Blocked

Block Drawdown By Grantee:

Not Blocked

National Objective:

Low/Mod: Benefit to low- and moderate-income persons/families

Activity Status:

Under Way

Project Title:

Local Infrastructure Program

Projected End Date:

11/30/2021

Project Draw Block Date by HUD:

08/18/2024 by Denise Hall

Activity Draw Block Date by HUD:

08/18/2024 by Denise Hall

Total Budget:

Total:

Grant Number Total Budget Most Impacted and Distressed Budget

B-17-DM-48-0001 \$ 220,089.00 \$ 0.00 B-18-DP-48-0001 \$ 0.00 \$ 0.00

\$ 220,089.00

Other Funds: \$ 0.00

Total: \$ 220,089.00

Benefit Report Type:

Area Benefit (Census)

Proposed Beneficiaries Total Low Mod Low/Mod%

\$ 0.00

of Persons 3610 1965 54.43

Proposed Accomplishments Total

of public facilities 38

LMI%: 44.02

Proposed budgets for organizations carrying out Activity:

Responsible Organization Organization Proposed Budget



Eagle Lake, City of Local Government \$220,089.00

Location Description:

Construction shall take place in the City of Eagle Lake at Site 1 - Approximately 200 feet SE from the corner of W. Main Street and Austin Road, Site 2 - Approximately 435 feet SE from the corner of W. Main Street and Austin Road, Site 3 - Approximately 590 feet SE from the corner of W. Main Street and Austin Road, Site 4 - Approximately 115 feet SW of W.A. Street, between 509 W.A. Street and 511 W.A. Street, Site 5 - Approximately 150 feet WSW of the corner of W.A. Street and Hubbards Ferry Road, Site 6 - At the end of 415 W.A. Street, Site 7 - At the end of 315 W.A. Street, Site 8 - This site is within the Eagle Lake Golf Course, Site 10 - This site is within the Eagle Lake Golf Course, Site 11 - This site is within the Eagle Lake Golf Course, Site 12 - This site is within the Eagle Lake Golf Course, Site 13 - This site is within the Eagle Lake Golf Course, Site 13 - This site is within the Eagle Lake Golf Course, Site 13 - This site is within the Eagle Lake Golf Course, Site 13 - This site is within the Eagle Lake Golf Course, Site 13 - This site is within the Eagle Lake Golf Course, Site 13 - This site is within the Eagle Lake Golf Course, Site 13 - This site is within the Eagle Lake Golf Course, Site 13 - This site is within the Eagle Lake Golf Course, Site 13 - This site is within the Eagle Lake Golf Course, Site 13 - This site is within the Eagle Lake Golf Course, Site 14 - This site is within the Eagle Lake Golf Course, Site 15 - This site is within the Eagle Lake Golf Course, Site 15 - This site is within the Eagle Lake Golf Course, Site 16 - This site is within the Eagle Lake Golf Course, Site 17 - This site is within the Eagle Lake Golf Course, Site 18 - This site is within the Eagle Lake Golf Course, Site 19 - This site is within the Eagle Lake Golf Course, Site 19 - This site is within the Eagle Lake Golf Course, Site 19 - This site is within the Eagle Lake Golf Course, Site 19 - This site is within the Eagle Lake Golf Course, Site 19 - This site is within the Eagle Lake Golf Course, Site 19 - This

Lake Golf Course, Site 14 - Corner of Golf Course Road and Boothe Drive, Site 15 - At the end of 600 Partridge Lane, Site 16 - 601 S. McCarty Avenue, Site 17 - Approximately 250 feet SE of the Golf Course Road and S. McCarty Avenue intersection, Site 18 - This site is by Eagle Lake Park on an unnamed street, Site 19 - This site is by Eagle Lake Park on an unnamed street, Site 20 - This site is by Eagle Lake Park by an unnamed street, Site 21 - This site is by Eagle Lake Park by an unnamed street, Site 22 - This site is approximately 75 feet NW of the intersection of S. Lake Avenue and E.D. Street, Site 23 - Intersection of S. Lake Avenue and E.D. Street, Site 24 - Corner of 1st Street and E.C. Street, Site 25 - Approximately 40 feet WSW of where S. Lake Avenue ends, Site 26 - Approximately 90 feet SSW of where S. Lake Avenue ends, Site 27 - Approximately 100 feet South of where S. Lake Avenue ends, Site 28 - Approximately 175 feet SSW of where S. Lake Avenue ends, Site 29 - Corner of 1st Street and E.D. Street, Site 30 - Located at the dead end of 1st Street, Site 31 - Corner of 2nd Street and E.D. Street, Site 32 - Approximately 35 feet WSW of where 2nd Street dead-ends, Site 33 - Approximately 40 feet north of the 3rd Street and E.D. Street intersection, Site 35 - Approximately 60 feet NNW of the 3rd Street and East E Street intersection, Site 36 - Corner of 4th Street and E.D. Street, Site 37 - Corner of 4th Street and East E Street and Site 38 - On East E Street approximately 65 feet NNW of 7th Street.

Activity Description:

The City of Eagle Lake shall rehabilitate or replace brick manholes to include cover, frame, chimney, and barrel rehabilitation and complete associated appurtenances through reconstruction techniques that shall depend on the severity of the damage. In addition, improvements may include raising manhole rim elevation, installing stormwater-exclusion devices, and completing associated appurtenances. These activities will meet low to moderate income national objective.

Environmental Assessment	: UNDERWAY		
Environmental Reviews:	None		
Activity Attributes:	None		
Activity Supporting Documents:		None	



Grantee Activity Number: INF SMID LMI 20-065-012-C039 Goliad

Activity Title: Street Improvements

Activity Type:

Construction/reconstruction of streets

Project Number:

0006

Projected Start Date:

11/04/2019

Project Draw Block by HUD:

Not Blocked

Activity Draw Block by HUD:

Not Blocked

Block Drawdown By Grantee:

Not Blocked

National Objective:

Low/Mod: Benefit to low- and moderate-income persons/families

Activity Status:

Under Way

Project Title:

Local Infrastructure Program

Projected End Date:

10/31/2021

Project Draw Block Date by HUD:

08/18/2024 by Denise Hall

Activity Draw Block Date by HUD:

08/18/2024 by Denise Hall

Total Budget:

Grant Number Total Budget Most Impacted and Distressed Budget

B-17-DM-48-0001 \$ 477,108.00 \$ 0.00 B-18-DP-48-0001 \$ 0.00 \$ 0.00

<u>Total:</u> **\$ 477,108.00**

Other Funds: \$ 0.00

Total: \$ 477,108.00

Benefit Report Type:

Area Benefit (Census)

Proposed Beneficiaries Total Low Mod Low/Mod%

\$ 0.00

of Persons 52 30 57.69

Proposed Accomplishments

of Linear feet of Public Improvement

1630

LMI%: 65.64

Proposed budgets for organizations carrying out Activity:

Responsible Organization Organization Proposed Budget



Goliad, City Of Local Government \$ 477,108.00

Location Description:

Construction shall take place in the City of Goliad at East Franklin Street and South Duvall Street.

Activity Description:

The City of Goliad shall reconstruct the driving surface, sub-grade, and road base by excavating, salvaging, and reclaiming materials and applying concrete stabilizer, base materials, HMAC, and seal coating along East Franklin Street and South Duvall Street; excavate, regrade, and reshape adjacent drainage channel improvements and driveway approaches along South Franklin and Duvall Streets; reconstruct adjacent RCP drainage culverts; install concrete headwall, safety end treatment, and guard fencing on water crossing; and complete associated appurtenances. These activities will meet low to moderate income national objective.

Environmental Assessment	: UNDERWAY		
Environmental Reviews:	None		
Activity Attributes:	None		
Activity Supporting Documents:		None	



Grantee Activity Number: INF_SMID_LMI_20-065-015-C054_NewWaverly

Activity Title: Flood and Drainage Facilities

Activity Type:

Rehabilitation/reconstruction of a public improvement

Project Number:

0006

Projected Start Date:

12/08/2019

Project Draw Block by HUD:

Not Blocked

Activity Draw Block by HUD:

Not Blocked

Block Drawdown By Grantee:

Not Blocked

National Objective:

Low/Mod: Benefit to low- and moderate-income persons/families

Activity Status:

Under Way

Project Title:

Local Infrastructure Program

Projected End Date:

05/31/2022

Project Draw Block Date by HUD:

08/18/2024 by Denise Hall

Activity Draw Block Date by HUD:

08/18/2024 by Denise Hall

Total Budget:

Grant Number Total Budget Most Impacted and Distressed Budget

B-17-DM-48-0001 \$ 169,783.00 \$ 0.00
B-18-DP-48-0001 \$ 0.00 \$ 0.00

Total: \$ 169,783.00 \$ 0.00

Other Funds: \$ 0.00

Total: \$ 169,783.00

Benefit Report Type:

Area Benefit (Census)

Proposed Beneficiaries Total Low Mod Low/Mod%

of Persons 1335 875 65.54

Proposed Accomplishments

of Linear feet of Public Improvement

1750

LMI%: 35.51

Proposed budgets for organizations carrying out Activity:

Responsible Organization Organization Type Proposed Budget



New Waverly Unknown \$169,783.00

Location Description:

Construction shall take place in the City of New Waverly at Longstreet Road and North East of Longstreet Road.

Activity Description:

The City of New Waverly shall replace storm sewer culverts, regrade roadside ditches, install outfall ditches with associated pavement repair, and complete associated appurtenances. These activities will meet low to moderate income national objective.

Environmental Assessment: UNDERWAY

Environmental Reviews: None

Activity Attributes: None



Grantee Activity Number: INF_SMID_LMI_20-065-016-

C056 BeeCounty SF

Activity Title: Sewer Facilities

Activity Type:

Construction/reconstruction of water/sewer lines or systems

Project Number:

0006

Projected Start Date:

12/10/2019

Project Draw Block by HUD:

Not Blocked

Activity Draw Block by HUD:

Not Blocked

Block Drawdown By Grantee:

Not Blocked

National Objective:

Low/Mod: Benefit to low- and moderate-income persons/families

Activity Status:

Under Way

Project Title:

Local Infrastructure Program

Projected End Date:

08/31/2022

Project Draw Block Date by HUD:

08/18/2024 by Denise Hall

Activity Draw Block Date by HUD:

08/18/2024 by Denise Hall

Total Budget:

Grant Number Total Budget Most Impacted and Distressed Budget

B-17-DM-48-0001 \$ 61,172.00 \$ 0.00
B-18-DP-48-0001 \$ 0.00 \$ 0.00

Total: \$ 61,172.00 \$ 0.00

Other Funds: \$ 0.00

Total: \$ 61,172.00

Benefit Report Type:

Area Benefit (Census)

Proposed Beneficiaries Total Low Mod Low/Mod%

of Persons 469 246 52.45

Proposed Accomplishments Total

of public facilities 1

LMI%: 35.43

Proposed budgets for organizations carrying out Activity:



Bee, County of Local Government \$61,172.00

Location Description:

Construction shall take place in Bee County at Pettus MUD Wastewater Treatment Plant - 10171 Pns-A street, Pettus, TX 78146.

Activity Description:

Bee County shall install a new 80 KW generator and complete associated appurtenances. These activities will meet low to moderate income national objective.

Environmental Assessment: UNDERWAY

Environmental Reviews: None

Activity Attributes: None



Grantee Activity Number: INF_SMID_LMI_20-065-016-

C056 BeeCounty WF

Activity Title: Water Facilities

Activity Type:

Construction/reconstruction of water/sewer lines or systems

Project Number:

0006

Projected Start Date:

12/10/2019

Project Draw Block by HUD:

Not Blocked

Activity Draw Block by HUD:

Not Blocked

Block Drawdown By Grantee:

Not Blocked

National Objective:

Low/Mod: Benefit to low- and moderate-income persons/families

Activity Status:

Under Way

Project Title:

Local Infrastructure Program

Projected End Date:

08/31/2022

Project Draw Block Date by HUD:

08/18/2024 by Denise Hall

Activity Draw Block Date by HUD:

08/18/2024 by Denise Hall

Total Budget:

Grant Number Total Budget Most Impacted and Distressed Budget

B-17-DM-48-0001 \$ 39,473.00 \$ 0.00 B-18-DP-48-0001 \$ 0.00 \$ 0.00 Total: \$ 39,473.00 \$ 0.00

Other Funds: \$ 0.00

Total: \$ 39,473.00

Benefit Report Type:

Area Benefit (Census)

Proposed Beneficiaries Total Low Mod Low/Mod%

of Persons 469 246 52.45

Proposed Accomplishments

of public facilities

1

LMI%: 35.43

Proposed budgets for organizations carrying out Activity:



Bee, County of Local Government \$39,473.00

Location Description:

Construction shall take place in Bee County at the Pettus MUD Water Treatment Plant - 10658 Highway 181 N, Pettus, TX 78146.

Activity Description:

Bee County shall install new 60 KW generator and complete associated appurtenances. These activities will meet low to moderate income national objective.

Environmental Assessment: UNDERWAY

Environmental Reviews: None

Activity Attributes: None



Grantee Activity Number: INF_SMID_LMI_20-065-019-C065_PrairieView

Activity Title: Sewer Facilities

Activity Type:

Construction/reconstruction of water/sewer lines or systems

Project Number:

0006

Projected Start Date:

11/14/2019

Project Draw Block by HUD:

Not Blocked

Activity Draw Block by HUD:

Not Blocked

Block Drawdown By Grantee:

Not Blocked

National Objective:

Low/Mod: Benefit to low- and moderate-income persons/families

Activity Status:

Under Way

Project Title:

Local Infrastructure Program

Projected End Date:

04/30/2022

Project Draw Block Date by HUD:

08/18/2024 by Denise Hall

Activity Draw Block Date by HUD:

08/18/2024 by Denise Hall

Total Budget:

Grant Number Total Budget Most Impacted and Distressed Budget

B-17-DM-48-0001 \$ 742,016.00 \$ 0.00 B-18-DP-48-0001 \$ 0.00 \$ 0.00

<u>Total:</u> **\$ 742,016.00 \$ 0.00**

Other Funds: \$ 0.00

Total: \$ 742,016.00

Benefit Report Type:

Area Benefit (Census)

Proposed Beneficiaries Total Low Mod Low/Mod%

of Persons 1790 1360 75.98

Proposed Accomplishments

of Linear feet of Public Improvement

of public facilities

31

LMI%: 56.92



Proposed budgets for organizations carrying out Activity:

Responsible Organization

Organization Type

Proposed Budget

City of Prairie View

Local Government

\$ 742,016.00

Location Description:

Construction shall take place in the City of Prairie View at Site 1 - Old Houston Hwy from Rosewood Dr. to east, Site 2 - Rosewood Drive from Old Houston Hwy to Blossom Road, Site 3 - East property line from Old Houston Hwy to Blossom Road, Site 4 - Alleyway from Rosewood Drive to the dead end, Site 5 - Lily Street from Rosewood Drive to dead end, Site 6 - Ezkiel Smith Street from dead end to dead end, Site 7 - Sharon Street from dead end to dead end, Site 8 - Fernwood Street from dead end to dead end, Site 9 - Azalea Street from dead end, Manholes - Old Houston Street 4 manholes, Rosewood Drive 6 manholes, East Property Line 5 manholes, Alleyway 1 manhole, Lily Street 2 manholes, Ezkiel Smith Street 3 manholes, Sharon Street 3 manholes, Fernwood Street 3 manholes, Azalea Street 4 manholes.

Activity Description:

The City of Prairie View shall rehabilitate the existing sewer system by removing and replacing existing sewage lines, installing new manholes, providing service reconnections, and completing associated appurtenances. These activities will meet low to moderate income national objective.

moderate income national objective.			
Environmental Assessment	: UNDERWAY		
Environmental Reviews:	None		
Activity Attributes:	None		
Activity Supporting Documents:		None	



Grantee Activity Number: INF_SMID_LMI_20-065-020-

C066 CaldwellCounty

Activity Title: Flood and Drainage Facilities

Activity Type:

Rehabilitation/reconstruction of a public improvement

Project Number:

0006

Projected Start Date:

11/22/2019

Project Draw Block by HUD:

Not Blocked

Activity Draw Block by HUD:

Not Blocked

Block Drawdown By Grantee:

Not Blocked

National Objective:

Low/Mod: Benefit to low- and moderate-income persons/families

Activity Status:

Under Way

Project Title:

Local Infrastructure Program

Projected End Date:

11/30/2021

Project Draw Block Date by HUD:

08/18/2024 by Denise Hall

Activity Draw Block Date by HUD:

08/18/2024 by Denise Hall

Total Budget:

Grant Number Total Budget Most Impacted and Distressed Budget

B-17-DM-48-0001 \$ 1,458,279.69 \$ 0.00
B-18-DP-48-0001 \$ 0.00 \$ 0.00

Total: \$ 1,458,279.69 \$ 0.00

Other Funds: \$ 0.00

Total: \$ 1,458,279.69

Benefit Report Type:

Area Benefit (Census)

Proposed Beneficiaries Total Low Mod Low/Mod%

of Persons 26405 16020 60.67

Proposed Accomplishments Total

of Elevated Structures

of Linear feet of Public Improvement 1200

LMI%: 54.91



Proposed budgets for organizations carrying out Activity:

Responsible Organization

Organization Type

Proposed Budget

Caldwell, County of

Local Government

\$ 1,458,279.69

Location Description:

Construction shall take place in Caldwell County at the San Marcos River Watershed and Plum Creek Watershed, Black Ankle Road, Biggs Road, Political Road and Witter Road.

Activity Description:

Caldwell County shall replace culverts and headwalls; conduct channel improvements, roadway reconstruction, and guardrail reconstruction; and complete associated appurtenances. These activities will meet low to moderate income national objective.

Environmental Assessment: UNDERWAY

Environmental Reviews: None

Activity Attributes: None



Grantee Activity Number: INF_SMID_LMI_20-065-023-C082_Ganado

Activity Title: Sewer Facilities

Activity Type:

Construction/reconstruction of water/sewer lines or systems

Project Number:

0006

Projected Start Date:

12/11/2019

Project Draw Block by HUD:

Not Blocked

Activity Draw Block by HUD:

Not Blocked

Block Drawdown By Grantee:

Not Blocked

National Objective:

Low/Mod: Benefit to low- and moderate-income persons/families

Activity Status:

Under Way

Project Title:

Local Infrastructure Program

Projected End Date:

11/30/2022

Project Draw Block Date by HUD:

08/18/2024 by Denise Hall

Activity Draw Block Date by HUD:

08/18/2024 by Denise Hall

Total Budget:

Grant Number Total Budget Most Impacted and Distressed Budget

B-17-DM-48-0001 \$ 418,493.00 \$ 0.00 B-18-DP-48-0001 \$ 0.00 \$ 0.00

<u>Total:</u> **\$418,493.00 \$0.00**

Other Funds: \$ 0.00

Total: \$ 418,493.00

Benefit Report Type:

Area Benefit (Census)

Proposed Beneficiaries Total Low Mod Low/Mod%

of Persons 1755 965 54.99

Proposed Accomplishments Total

of public facilities 4

LMI%: 38.31

Proposed budgets for organizations carrying out Activity:

Responsible Organization Organization Proposed Budget



City of Ganado Inc Local Government \$418,493.00

Location Description:

Construction shall take place in the City of Ganado at City Wastewater Treatment Plant, Ash Drive Lift Station, and 3rd Street Lift Station.

Activity Description:

The City of Ganado shall rehabilitate existing lift stations, install permanently mounted power generators, and complete associated appurtenances. These activities will meet low to moderate income national objective.

Environmental Assessment: UNDERWAY

Environmental Reviews: None

Activity Attributes: None



Grantee Activity Number: INF_SMID_LMI_20-065-030-C097_Columbus

Activity Title: Flood and Drainage Facilities

Activity Type:

Rehabilitation/reconstruction of a public improvement

Project Number:

0006

Projected Start Date:

11/20/2019

Project Draw Block by HUD:

Not Blocked

Activity Draw Block by HUD:

Not Blocked

Block Drawdown By Grantee:

Not Blocked

National Objective:

Low/Mod: Benefit to low- and moderate-income persons/families

Activity Status:

Under Way

Project Title:

Local Infrastructure Program

Projected End Date:

06/30/2022

Project Draw Block Date by HUD:

08/18/2024 by Denise Hall

Activity Draw Block Date by HUD:

08/18/2024 by Denise Hall

Total Budget:

Grant Number Total Budget Most Impacted and Distressed Budget

B-17-DM-48-0001 \$ 310,663.00 \$ 0.00 B-18-DP-48-0001 \$ 0.00 \$ 0.00

<u>Total:</u> **\$ 310,663.00 \$ 0.00**

Other Funds: \$ 0.00

Total: \$ 310,663.00

Benefit Report Type:

Area Benefit (Census)

Proposed Beneficiaries Total Low Mod Low/Mod%

of Persons 105 89 84.76

Proposed Accomplishments

of Targeted Section 3 Labor Hours

of Section 3 Labor Hours

of Total Labor Hours

of Elevated Structures

Activity funds eligible for DREF (Ike Only)

of cable feet of public utility

Total



of Linear miles of Public Improvement

of Linear feet of Public Improvement 1990

LMI%: 51.45

Proposed budgets for organizations carrying out Activity:

Responsible Organization Organization Type Proposed Budget

Columbus, City of Local Government \$ 310,663.00

Location Description:

Construction shall take place in the City of Columbus at Rampart Street, Dewees Street, Preston Street, and Back Street Outfall.

Activity Description:

The City of Columbus shall install a new storm sewer that will tie into an existing storm sewer. And shall construct multiple inlets, install a junction box, replace storm sewer outfall line, and complete associated appurtenances. These activities will meet low to moderate income national objective.

Environmental Assessment: UNDERWAY

Environmental Reviews: None

Activity Attributes: None



Grantee Activity Number: INF SMID LMI 20-065-032-C109 Edna

Activity Title: Sewer Facilities

Activity Type:

Construction/reconstruction of water/sewer lines or systems

Project Number:

0006

Projected Start Date:

01/06/2020

Project Draw Block by HUD:

Not Blocked

Activity Draw Block by HUD:

Not Blocked

Block Drawdown By Grantee:

Not Blocked

National Objective:

Low/Mod: Benefit to low- and moderate-income persons/families

Activity Status:

Under Way

Project Title:

Local Infrastructure Program

Projected End Date:

04/30/2022

Project Draw Block Date by HUD:

08/18/2024 by Denise Hall

Activity Draw Block Date by HUD:

08/18/2024 by Denise Hall

Total Budget:

Grant Number Total Budget Most Impacted and Distressed Budget

B-17-DM-48-0001 \$ 730,897.00 \$ 0.00 B-18-DP-48-0001 \$ 0.00 \$ 0.00

<u>Total:</u> **\$ 730,897.00 \$ 0.00**

Other Funds: \$ 0.00

Total: \$ 730,897.00

Benefit Report Type:

Area Benefit (Census)

Proposed Beneficiaries Total Low Mod Low/Mod%

of Persons 195 143 73.33

Proposed Accomplishments

of Linear feet of Public Improvement

4975

of public facilities 9

LMI%: 44.91



Proposed budgets for organizations carrying out Activity:

Responsible Organization

Organization Type

Proposed Budget

Edna, City of Local Government

\$ 730,897.00

Location Description:

Construction shall take place in the City of Edna at Roosevelt Street - Cedar Street to End of Street, Roosevelt Street Manhole Rehabilitation - Intersection of Roosevelt Street and Cedar Street, Peabody Street - Cedar Street to End of Street, Peabody Street Manhole Rehabilitation - Intersection of Peabody Street and Cedar Street, Williams Street - W. Ash Street to Sample Street, Williams Street Manhole Rehabilitation - Intersection of Williams Street and Sample Street, Sample Street - Williams Street to N. East Street, Navidad Street (FM 822) - Buffalo Street to the Hwy 59 Access Road, Navidad Street (FM 822) Manhole Rehabilitation - Buffalo Street to the Hwy 59, Access Road, S. Bryan Street - W. Hickory Street for 910 LF on S. Bryan Street, S. Bryan Street Manhole Rehabilitation - Intersection of S. Bryan Street and W. Hickory Street, Washington Street - N. Kleas Street to Carver Street and Washington Street Manhole Rehabilitation - Intersection of Washington Street and N. Kleas Street and Intersection of Washington, Street and Carver Street.

Activity Description:

The City of Edna shall replace approximately 4,975 linear feet of PVC Sewer Line and 9 Manholes and complete associated appurtenances as needed. These activities will meet low to moderate income national objective.

Activity Supporting Documents:		None	
Activity Attributes:	None		
Environmental Reviews:	None		
Environmental Assessment:	UNDERWAY		



Grantee Activity Number: INF_SMID_LMI_20-065-033-C111_LaWard_SF

Activity Title: Sewer Facilities

Activity Type:

Construction/reconstruction of water/sewer lines or systems

Project Number:

0006

Projected Start Date:

12/08/2019

Project Draw Block by HUD:

Not Blocked

Activity Draw Block by HUD:

Not Blocked

Block Drawdown By Grantee:

Not Blocked

National Objective:

Low/Mod: Benefit to low- and moderate-income persons/families

Activity Status:

Under Way

Project Title:

Local Infrastructure Program

Projected End Date:

02/28/2023

Project Draw Block Date by HUD:

08/18/2024 by Denise Hall

Activity Draw Block Date by HUD:

08/18/2024 by Denise Hall

Total Budget:

Grant Number Total Budget Most Impacted and Distressed Budget

B-17-DM-48-0001 \$ 230,602.31 \$ 0.00 B-18-DP-48-0001 \$ 0.00 \$ 0.00

<u>Total:</u> **\$ 230,602.31 \$ 0.00**

Other Funds: \$ 0.00

Total: \$ 230,602.31

Benefit Report Type:

Area Benefit (Census)

Proposed Beneficiaries Total Low Mod Low/Mod%

of Persons 190 105 55.26

Proposed Accomplishments Total

of public facilities 4

LMI%: 33.33

Proposed budgets for organizations carrying out Activity:

Responsible Organization Organization Proposed Budget



Laward, City of Local Government \$230,602.31

Location Description:

Construction shall take place in the City of La Ward at City Wastewater Treatment Plant Sam Houston Street, Sewer Lift Station #1, Intersection of Rio Grande and Palacios Street, Sewer Lift Station #2 Intersection of SH 172 and W. Galveston Street and Sewer Lift Station #3, Intersection of SH 172 and FM 616.

Activity Description:

The City of La Ward shall furnish and install one 30KW permanent generator and three 35KW permanent generators, including all necessary components, and complete associated appurtenances. These activities will meet low to moderate income national objective.

Environmental Assessment	: UNDERWAY		
Environmental Reviews:	None		
Activity Attributes:	None		
Activity Supporting Documents:		None	



Grantee Activity Number: INF_SMID_LMI_20-065-033-C111_LaWard_WF

Activity Title: Water Facilities

Activity Type:

Construction/reconstruction of water/sewer lines or systems

Project Number:

0006

Projected Start Date:

12/08/2019

Project Draw Block by HUD:

Not Blocked

Activity Draw Block by HUD:

Not Blocked

Block Drawdown By Grantee:

Not Blocked

National Objective:

Low/Mod: Benefit to low- and moderate-income persons/families

Activity Status:

Under Way

Project Title:

Local Infrastructure Program

Projected End Date:

02/28/2022

Project Draw Block Date by HUD:

08/18/2024 by Denise Hall

Activity Draw Block Date by HUD:

08/18/2024 by Denise Hall

Total Budget:

Total:

Grant Number Total Budget Most Impacted and Distressed Budget

B-17-DM-48-0001 \$ 69,194.69 \$ 0.00 B-18-DP-48-0001 \$ 0.00 \$ 0.00

\$ 69,194.69

Other Funds: \$ 0.00

Total: \$ 69,194.69

Benefit Report Type:

Area Benefit (Census)

Proposed Beneficiaries Total Low Mod Low/Mod%

\$ 0.00

of Persons 190 105 55.26

Proposed Accomplishments Total

of public facilities 1

LMI%: 33.33

Proposed budgets for organizations carrying out Activity:

Responsible Organization Organization Proposed Budget



Laward, City of Local Government \$69,194.69

Location Description:

Construction shall take place in the City of La Ward at City Water Treatment Plant Intersection of SH 172 and Rio Grande Street.

Activity Description:

The City of La Ward shall furnish and install one 60KW permanent generator, including all necessary components, and complete associated appurtenances. These activities will meet low to moderate income national objective.

Environmental Assessment: UNDERWAY

Environmental Reviews: None

Activity Attributes: None



Grantee Activity Number: INF_SMID_LMI_20-065-035-C115_Wallis_PF

Activity Title: Public Facilities

Activity Type:

Rehabilitation/reconstruction of public facilities

Project Number:

0006

Projected Start Date:

12/09/2019

Project Draw Block by HUD:

Not Blocked

Activity Draw Block by HUD:

Not Blocked

Block Drawdown By Grantee:

Not Blocked

National Objective:

Low/Mod: Benefit to low- and moderate-income persons/families

Activity Status:

Under Way

Project Title:

Local Infrastructure Program

Projected End Date:

11/30/2022

Project Draw Block Date by HUD:

08/18/2024 by Denise Hall

Activity Draw Block Date by HUD:

08/18/2024 by Denise Hall

Total Budget:

Grant Number Total Budget Most Impacted and Distressed Budget

B-17-DM-48-0001 \$ 83,883.00 \$ 0.00
B-18-DP-48-0001 \$ 0.00 \$ 0.00

Total: \$ 83,883.00 \$ 0.00

Other Funds: \$ 0.00

Total: \$83,883.00

Benefit Report Type:

Area Benefit (Census)

Proposed Beneficiaries Total Low Mod Low/Mod%

of Persons 1290 797 61.78

Proposed Accomplishments Total

of public facilities 1

LMI%: 59.05

Proposed budgets for organizations carrying out Activity:

Responsible Organization Organization Proposed Budget



Wallis Unknown \$83,883.00

Location Description:

Construction will take place at City of Wallis Fire Station,6409 Guyler Street.

Activity Description:

The City of Wallis shall install a permanently mounted power generator at the City of Wallis Fire Station and complete associated appurtenances. These activities will meet low to moderate income national objective.

Environmental Assessment: UNDERWAY

Environmental Reviews: None

Activity Attributes: None



Grantee Activity Number: INF_SMID_LMI_20-065-035-C115_Wallis_SF

Activity Title: Sewer Facilities

Activity Type:

Construction/reconstruction of water/sewer lines or systems

Project Number:

0006

Projected Start Date:

12/09/2019

Project Draw Block by HUD:

Not Blocked

Activity Draw Block by HUD:

Not Blocked

Block Drawdown By Grantee:

Not Blocked

National Objective:

Low/Mod: Benefit to low- and moderate-income persons/families

Activity Status:

Under Way

Project Title:

Local Infrastructure Program

Projected End Date:

11/30/2022

Project Draw Block Date by HUD:

08/18/2024 by Denise Hall

Activity Draw Block Date by HUD:

08/18/2024 by Denise Hall

Total Budget:

Grant Number Total Budget Most Impacted and Distressed Budget

B-17-DM-48-0001 \$ 343,719.00 \$ 0.00 B-18-DP-48-0001 \$ 0.00 \$ 0.00

<u>Total:</u> **\$ 343,719.00 \$ 0.00**

Other Funds: \$ 0.00

Total: \$ 343,719.00

Benefit Report Type:

Area Benefit (Census)

Proposed Beneficiaries Total Low Mod Low/Mod%

of Persons 1290 797 61.78

Proposed Accomplishments Total

of public facilities 3

LMI%: 59.05

Proposed budgets for organizations carrying out Activity:

Responsible Organization Organization Proposed Budget



Wallis Unknown \$343,719.00

Location Description:

Construction will take place in the City of Wallis at Marek Street Lift Station - 7019 Marek Street, Janicek Street Lift Station - Janicek Street and Westfront Street and City Wastewater Treatment Plant - 7222 Railroad Street.

Activity Description:

The City of Wallis shall install permanently mounted power generators at the City Wastewater Treatment Plant and at two lift station locations and complete associated appurtenances. These activities will meet low to moderate income national objective.

Environmental Assessment: UNDERWAY

Environmental Reviews: None

Activity Attributes: None



Grantee Activity Number: INF_SMID_LMI_20-065-036-C116_Hallettsville

Activity Title: Flood and Drainage Facilities

Activity Type:

Rehabilitation/reconstruction of a public improvement

Project Number:

0006

Projected Start Date:

02/10/2020

Project Draw Block by HUD:

Not Blocked

Activity Draw Block by HUD:

Not Blocked

Block Drawdown By Grantee:

Not Blocked

National Objective:

Low/Mod: Benefit to low- and moderate-income persons/families

Activity Status:

Under Way

Project Title:

Local Infrastructure Program

Projected End Date:

04/30/2022

Project Draw Block Date by HUD:

08/18/2024 by Denise Hall

Activity Draw Block Date by HUD:

08/18/2024 by Denise Hall

Total Budget:

Grant Number Total Budget Most Impacted and Distressed Budget

B-17-DM-48-0001 \$ 280,734.00 \$ 0.00 B-18-DP-48-0001 \$ 0.00 \$ 0.00

<u>Total:</u> **\$ 280,734.00 \$ 0.00**

Other Funds: \$ 0.00

Total: \$ 280,734.00

Benefit Report Type:

Area Benefit (Census)

Proposed Beneficiaries Total Low Mod Low/Mod%

of Persons 69 44 63.77

Proposed Accomplishments

of Targeted Section 3 Labor Hours

of Section 3 Labor Hours

of Total Labor Hours

of Elevated Structures

Activity funds eligible for DREF (Ike Only)

of cable feet of public utility

Total



of Linear miles of Public Improvement

of Linear feet of Public Improvement 1668

LMI%: 47.61

Proposed budgets for organizations carrying out Activity:

Responsible Organization Organization Type Proposed Budget

Hallettsville, City of Local Government \$280,734.00

Location Description:

Construction shall take place in the City of Hattettsville at Dowling Street.

Activity Description:

The City of Hallettsville shall regrade 1,060 LF of roadside ditches, install 6 culvert crossings, and complete associated appurtenances. These activities will meet low to moderate income national objective.

Environmental Assessment: COMPLETED

Environmental Reviews: None

Activity Attributes: None



Grantee Activity Number: INF_SMID_LMI_20-065-038-

C119 Brookshire F&D

Activity Title: Flood and Drainage Facilities

Activity Type:

Rehabilitation/reconstruction of a public improvement

Project Number:

0006

Projected Start Date:

12/02/2019

Project Draw Block by HUD:

Not Blocked

Activity Draw Block by HUD:

Not Blocked

Block Drawdown By Grantee:

Not Blocked

National Objective:

Low/Mod: Benefit to low- and moderate-income persons/families

Activity Status:

Under Way

Project Title:

Local Infrastructure Program

Projected End Date:

11/30/2022

Project Draw Block Date by HUD:

08/18/2024 by Denise Hall

Activity Draw Block Date by HUD:

08/18/2024 by Denise Hall

Total Budget:

Grant Number Total Budget Most Impacted and Distressed Budget

B-17-DM-48-0001 \$ 179,372.00 \$ 0.00
B-18-DP-48-0001 \$ 0.00 \$ 0.00

Total: \$ 179,372.00 \$ 0.00

Other Funds: \$ 0.00

Total: \$ 179,372.00

Benefit Report Type:

Area Benefit (Census)

Proposed Beneficiaries Total Low Mod Low/Mod%

of Persons 4785 3590 75.03

Proposed Accomplishments

of Targeted Section 3 Labor Hours

of Section 3 Labor Hours

of Total Labor Hours

of Elevated Structures

Activity funds eligible for DREF (Ike Only)

Total



of cable feet of public utility

of Linear miles of Public Improvement

of Linear feet of Public Improvement 866

LMI%:	65.41	

Proposed budgets for organizations carrying out Activity:

Responsible Organization

Organization Type

Proposed Budget

Brookshire, City of

Local Government

\$ 179,372.00

Location Description:

Construction shall take place in the City of Brookshire at Fifth Street, South Street Wingwall, South Street, Fourth Street, Lakeside Drive and Gassner Road.

Activity Description:

The City of Brookshire shall repair culvert inlet boxes; install wingwall, cement stabilization, and reinforced concrete pipe with associated pavement repair; and complete associated appurtenances. These activities will meet low to moderate income national objective.

Environmental Assessment: COMPLETED

Environmental Reviews: None

Activity Attributes: None



Grantee Activity Number: INF SMID LMI 20-065-038-

C119_Brookshire_SI

Activity Title: Street Improvements

Activity Type:

Construction/reconstruction of streets

Project Number:

0006

Projected Start Date:

12/02/2019

Project Draw Block by HUD:

Not Blocked

Activity Draw Block by HUD:

Not Blocked

Block Drawdown By Grantee:

Not Blocked

National Objective:

Low/Mod: Benefit to low- and moderate-income persons/families

Activity Status:

Under Way

Project Title:

Local Infrastructure Program

Projected End Date:

11/30/2022

Project Draw Block Date by HUD:

08/18/2024 by Denise Hall

Activity Draw Block Date by HUD:

08/18/2024 by Denise Hall

Total Budget:

Grant Number Total Budget Most Impacted and Distressed Budget

B-17-DM-48-0001 \$ 73,265.00 \$ 0.00 B-18-DP-48-0001 \$ 0.00 \$ 0.00 Total: \$ 73,265.00 \$ 0.00

Other Funds: \$ 0.00

Total: \$ 73,265.00

Benefit Report Type:

Area Benefit (Census)

Proposed Beneficiaries Total Low Mod Low/Mod%

of Persons 4785 3590 75.03

Proposed Accomplishments

of Targeted Section 3 Labor Hours

of Section 3 Labor Hours

of Total Labor Hours

Activity funds eligible for DREF (Ike Only)

of Linear miles of Public Improvement

Total



LMI%: 65.41

Proposed budgets for organizations carrying out Activity:

Brookshire, City of Local Government \$73,265.00

Location Description:

Construction shall take place in the City of Brookshire at First Street and Intersection - Stallknecht Road and Depot Street.

Activity Description:

The City of Brookshire shall repair and reconstruct the driving surface, sub-grade, and road base by milling, applying asphalt, and striping of several streets with incidental repairs to roadside ditches located city-wide and complete all associated appurtenances. These activities will meet low to moderate income national objective.

Environmental Assessment: COMPLETED

Environmental Reviews: None

Activity Attributes: None



Grantee Activity Number: INF_SMID_LMI_20-065-041-

C122 KarnesCounty

Activity Title: Flood and Drainage Facilities

Activity Type:

Rehabilitation/reconstruction of a public improvement

Project Number:

0006

Projected Start Date:

12/11/2019

Project Draw Block by HUD:

Not Blocked

Activity Draw Block by HUD:

Not Blocked

Block Drawdown By Grantee:

Not Blocked

National Objective:

Low/Mod: Benefit to low- and moderate-income persons/families

Activity Status:

Under Way

Project Title:

Local Infrastructure Program

Projected End Date:

12/31/2021

Project Draw Block Date by HUD:

08/18/2024 by Denise Hall

Activity Draw Block Date by HUD:

08/18/2024 by Denise Hall

Total Budget:

Grant Number Total Budget Most Impacted and Distressed Budget

B-17-DM-48-0001 \$ 158,775.00 \$ 0.00
B-18-DP-48-0001 \$ 0.00 \$ 0.00

Total: \$ 158,775.00 \$ 0.00

Other Funds: \$ 0.00

Total: \$ 158,775.00

Benefit Report Type:

Area Benefit (Census)

Proposed Beneficiaries Total Low Mod Low/Mod%

of Persons 194 145 74.74

Proposed Accomplishments

of Linear feet of Public Improvement

90

LMI%: 53.89

Proposed budgets for organizations carrying out Activity:

Responsible Organization Organization Type Proposed Budget



Karnes, County of Local Government \$158,775.00

Location Description:

Construction shall take place in Karnes County at East Guadalupe Street and Andrews Street Intersection.

Activity Description:

Karnes County shall demolish and rebuild existing culvert, reinforce the road and area surrounding the culvert, and complete associated appurtenances. These activities will meet low to moderate income national objective.

Environmental Assessment: UNDERWAY

Environmental Reviews: None

Activity Attributes: None



Grantee Activity Number: INF_SMID_LMI_20-065-044-C130_Smiley

Activity Title: Street Improvements

Activity Type:

Construction/reconstruction of streets

Project Number:

0006

Projected Start Date:

12/30/2019

Project Draw Block by HUD:

Not Blocked

Activity Draw Block by HUD:

Not Blocked

Block Drawdown By Grantee:

Not Blocked

National Objective:

Low/Mod: Benefit to low- and moderate-income persons/families

Activity Status:

Under Way

Project Title:

Local Infrastructure Program

Projected End Date:

01/31/2022

Project Draw Block Date by HUD:

08/18/2024 by Denise Hall

Activity Draw Block Date by HUD:

08/18/2024 by Denise Hall

Total Budget:

Grant Number Total Budget Most Impacted and Distressed Budget

B-17-DM-48-0001 \$ 595,907.00 \$ 0.00 B-18-DP-48-0001 \$ 0.00 \$ 0.00

<u>Total:</u> **\$ 595,907.00 \$ 0.00**

Other Funds: \$ 0.00

Total: \$ 595,907.00

Benefit Report Type:

Area Benefit (Census)

Proposed Beneficiaries Total Low Mod Low/Mod%

of Persons 580 315 54.31

Proposed Accomplishments

of Linear feet of Public Improvement

3910

LMI%: 35.33

Proposed budgets for organizations carrying out Activity:

Responsible Organization Organization Type Proposed Budget



Smiley, City of Local Government \$595,907.00

Location Description:

Construction shall take place in the City of Smiley at Beverly Street, Ellis Street, Bundick Street, Commerce Street and Steel Street.

Activity Description:

The City of Smiley shall repair, reconstruct, and improve the driving surface by paving and extending streets, regrading ditches, and installing driveway culverts and all associated appurtenances. These activities will meet low to moderate income national objective.

Environmental Assessment: UNDERWAY

Environmental Reviews: None

Activity Attributes: None



Grantee Activity Number: INF_SMID_LMI_20-065-047-C139_Gonzales

Activity Title: Public Facilities

Activity Type:

Rehabilitation/reconstruction of public facilities

Project Number:

0006

Projected Start Date:

01/24/2020

Project Draw Block by HUD:

Not Blocked

Activity Draw Block by HUD:

Not Blocked

Block Drawdown By Grantee:

Not Blocked

National Objective:

Low/Mod: Benefit to low- and moderate-income persons/families

Activity Status:

Under Way

Project Title:

Local Infrastructure Program

Projected End Date:

01/31/2023

Project Draw Block Date by HUD:

08/18/2024 by Denise Hall

Activity Draw Block Date by HUD:

08/18/2024 by Denise Hall

Total Budget:

Total:

Grant Number Total Budget Most Impacted and Distressed Budget

B-17-DM-48-0001 \$ 737,200.25 \$ 0.00 B-18-DP-48-0001 \$ 0.00 \$ 0.00

\$ 737,200.25

Other Funds: \$ 0.00

Total: \$ 737,200.25

Benefit Report Type:

Area Benefit (Census)

Proposed Beneficiaries Total Low Mod Low/Mod%

\$ 0.00

of Persons 3110 1640 52.73

Proposed Accomplishments Total

of public facilities 1

LMI%: 53.19

Proposed budgets for organizations carrying out Activity:

Responsible Organization Organization Proposed Budget



Gonzales County Local Government \$737,200.25

Location Description:

Construction shall take place in Gonzales County at City of Smiley Wastewater Treatment Plant.

Activity Description:

Gonzales County shall install a radio communications tower and signal-boosting equipment at the City of Smiley Wastewater Treatment Plant (or Fire Station) and complete associated appurtenances. These activities will meet low to moderate income national objective.

Environmental Assessment: UNDERWAY

Environmental Reviews: None

Activity Attributes: None



Grantee Activity Number: INF_SMID_LMI_20-065-048-C142_BayCity

Activity Title: Flood and Drainage Facilities

Activity Type:

Rehabilitation/reconstruction of a public improvement

Project Number:

0006

Projected Start Date:

02/10/2020

Project Draw Block by HUD:

Not Blocked

Activity Draw Block by HUD:

Not Blocked

Block Drawdown By Grantee:

Not Blocked

National Objective:

Low/Mod: Benefit to low- and moderate-income persons/families

Activity Status:

Under Way

Project Title:

Local Infrastructure Program

Projected End Date:

04/30/2022

Project Draw Block Date by HUD:

08/18/2024 by Denise Hall

Activity Draw Block Date by HUD:

08/18/2024 by Denise Hall

Total Budget:

Grant Number Total Budget Most Impacted and Distressed Budget

B-17-DM-48-0001 \$ 287,006.00 \$ 0.00
B-18-DP-48-0001 \$ 0.00 \$ 0.00

Total: \$ 287,006.00 \$ 0.00

Other Funds: \$ 0.00

Total: \$ 287,006.00

Benefit Report Type:

Area Benefit (Census)

Proposed Beneficiaries Total Low Mod Low/Mod%

of Persons 1930 1202 62.28

Proposed Accomplishments Total

of Elevated Structures

LMI%: 52.93

Proposed budgets for organizations carrying out Activity:

Responsible Organization Organization Type Proposed Budget



Bay City Local Government \$287,006.00

Location Description:

Construction shall take place in the City of Bay City at Cottonwood Creek.

Activity Description:

The City of Bay City shall install 1 Reinforced Galvanized Trash Screen, 2 Jib Cranes with foundation, 2 Hoist and Trolleys, and 1 Electrical Service Drop and Meter; perform site work in accordance with the SWPPP; and complete associated appurtenances. These activities will meet low to moderate income national objective.

Environmental Assessment: UNDERWAY

Environmental Reviews: None

Activity Attributes: None



Grantee Activity Number: INF_SMID_LMI_20-065-051-C160_Nixon

Activity Title: Flood and Drainage Facilities

Activity Type:

Rehabilitation/reconstruction of a public improvement

Project Number:

0006

Projected Start Date:

02/05/2020

Project Draw Block by HUD:

Not Blocked

Activity Draw Block by HUD:

Not Blocked

Block Drawdown By Grantee:

Not Blocked

National Objective:

Low/Mod: Benefit to low- and moderate-income persons/families

Activity Status:

Under Way

Project Title:

Local Infrastructure Program

Projected End Date:

04/30/2022

Project Draw Block Date by HUD:

08/18/2024 by Denise Hall

Activity Draw Block Date by HUD:

08/18/2024 by Denise Hall

Total Budget:

Grant Number Total Budget Most Impacted and Distressed Budget

B-17-DM-48-0001 \$ 672,798.00 \$ 0.00
B-18-DP-48-0001 \$ 0.00 \$ 0.00

Total: \$ 672,798.00 \$ 0.00

Other Funds: \$ 0.00

Total: \$ 672,798.00

Benefit Report Type:

Area Benefit (Census)

Proposed Beneficiaries Total Low Mod Low/Mod%

of Persons 2530 1325 52.37

Proposed Accomplishments

of Linear feet of Public Improvement

2400

LMI%: 71.69

Proposed budgets for organizations carrying out Activity:

Responsible Organization Organization Type Proposed Budget



Nixon, City of Local Government \$672,798.00

Location Description:

Construction shall take place in the City of Nixon at Lee Avenue and Alleyway Between N. Nixon Avenue and N. Washington Avenue.

Activity Description:

The City of Nixon shall replace storm sewer culverts, increase the depth and width of a 130-acre drainage channel, reshape a 480-foot drainage channel, and complete associated appurtenances. These activities will meet low to moderate income national objective.

Environmental Assessment: UNDERWAY

Environmental Reviews: None

Activity Attributes: None



Grantee Activity Number: INF SMID LMI 20-065-052-C162 Iola

Activity Title: Flood and Drainage Facilities

Activity Type:

Rehabilitation/reconstruction of a public improvement

Project Number:

0006

Projected Start Date:

01/16/2020

Project Draw Block by HUD:

Not Blocked

Activity Draw Block by HUD:

Not Blocked

Block Drawdown By Grantee:

Not Blocked

National Objective:

Low/Mod: Benefit to low- and moderate-income persons/families

Activity Status:

Under Way

Project Title:

Local Infrastructure Program

Projected End Date:

04/07/2022

Project Draw Block Date by HUD:

08/18/2024 by Denise Hall

Activity Draw Block Date by HUD:

08/18/2024 by Denise Hall

Total Budget:

Grant Number Total Budget Most Impacted and Distressed Budget

B-17-DM-48-0001 \$ 167,101.00 \$ 0.00 B-18-DP-48-0001 \$ 0.00 \$ 0.00

<u>Total:</u> **\$ 167,101.00 \$ 0.00**

Other Funds: \$ 0.00

Total: \$ 167,101.00

Benefit Report Type:

Area Benefit (Census)

Proposed Beneficiaries Total Low Mod Low/Mod%

of Persons 82 52 63.41

Proposed Accomplishments

of Linear feet of Public Improvement

7715

LMI%: 31.1

Proposed budgets for organizations carrying out Activity:

Responsible Organization Organization Proposed Budget



lola, City Of Local Government \$ 167,101.00

Location Description:

Construction shall take place in the City of Iola at Brazos Avenue, Dallas Street, Drainage area east of FM 39, Colorado Avenue, Fort Worth Street, Houston Street and Bulldog Lane.

Activity Description:

The City of Iola shall replace storm sewer culverts, regrade roadside ditches, install outfall ditches with associated pavement repair, and complete associated appurtenances. These activities will meet low to moderate income national objective.

Environmental Assessment: UNDERWAY

Environmental Reviews: None

Activity Attributes: None



Grantee Activity Number: INF_SMID_LMI_20-065-053-C163_Shiner

Activity Title: Flood and Drainage Facilities

Activity Type:

Rehabilitation/reconstruction of a public improvement

Project Number:

0006

Projected Start Date:

02/10/2020

Project Draw Block by HUD:

Not Blocked

Activity Draw Block by HUD:

Not Blocked

Block Drawdown By Grantee:

Not Blocked

National Objective:

Low/Mod: Benefit to low- and moderate-income persons/families

Activity Status:

Under Way

Project Title:

Local Infrastructure Program

Projected End Date:

04/30/2022

Project Draw Block Date by HUD:

08/18/2024 by Denise Hall

Activity Draw Block Date by HUD:

08/18/2024 by Denise Hall

Total Budget:

Grant Number Total Budget Most Impacted and Distressed Budget

B-17-DM-48-0001 \$ 273,818.00 \$ 0.00 B-18-DP-48-0001 \$ 0.00 \$ 0.00

<u>Total:</u> **\$ 273,818.00**

Other Funds: \$ 0.00

Total: \$ 273,818.00

Benefit Report Type:

Area Benefit (Census)

Proposed Beneficiaries Total Low Mod Low/Mod%

\$ 0.00

of Persons 22 13 59.09

Proposed Accomplishments

of Linear feet of Public Improvement

850

LMI%: 29.81

Proposed budgets for organizations carrying out Activity:

Responsible Organization Organization Type Proposed Budget



Shiner, City of Local Government \$ 273,818.00

Location Description:

Construction shall take place in the City of Shiner at S. Mary Street.

Activity Description:

The City of Shiner shall remove and replace existing concrete; install storm sewer lines, inlets, and junctions; and complete associated appurtenances. These activities will meet low to moderate income national objective.

Environmental Assessment: UNDERWAY

Environmental Reviews: None

Activity Attributes: None



Grantee Activity Number: INF_SMID_LMI_20-065-056-C167_Bedias

Activity Title: Flood and Drainage Facilities

Activity Type:

Rehabilitation/reconstruction of a public improvement

Project Number:

0006

Projected Start Date:

01/21/2020

Project Draw Block by HUD:

Not Blocked

Activity Draw Block by HUD:

Not Blocked

Block Drawdown By Grantee:

Not Blocked

National Objective:

Low/Mod: Benefit to low- and moderate-income persons/families

Activity Status:

Under Way

Project Title:

Local Infrastructure Program

Projected End Date:

03/31/2022

Project Draw Block Date by HUD:

08/18/2024 by Denise Hall

Activity Draw Block Date by HUD:

08/18/2024 by Denise Hall

Total Budget:

Grant Number Total Budget Most Impacted and Distressed Budget

B-17-DM-48-0001 \$ 167,101.00 \$ 0.00 B-18-DP-48-0001 \$ 0.00 \$ 0.00

<u>Total:</u> **\$ 167,101.00 \$ 0.00**

Other Funds: \$ 0.00

Total: \$ 167,101.00

Benefit Report Type:

Area Benefit (Census)

Proposed Beneficiaries Total Low Mod Low/Mod%

of Persons 62 50 80.65

Proposed Accomplishments

of Linear feet of Public Improvement

750

LMI%: 62.85

Proposed budgets for organizations carrying out Activity:

Responsible Organization Organization Proposed Budget



Bedias, City of Local Government \$167,101.00

Location Description:

Construction shall take place in the City of Bedias at West Main Loop.

Activity Description:

The City of Bedias shall replace storm sewer culverts, regrade roadside ditches, install outfall ditches with associated pavement repair, and complete associated appurtenances. These activities will meet low to moderate income national objective.

Environmental Assessment: UNDERWAY

Environmental Reviews: None

Activity Attributes: None



Grantee Activity Number: INF_SMID_LMI_20-065-058-C170_Somerville

Activity Title: Flood and Drainage Facilities

Activity Type:

Rehabilitation/reconstruction of a public improvement

Project Number:

0006

Projected Start Date:

01/23/2020

Project Draw Block by HUD:

Not Blocked

Activity Draw Block by HUD:

Not Blocked

Block Drawdown By Grantee:

Not Blocked

National Objective:

Low/Mod: Benefit to low- and moderate-income persons/families

Activity Status:

Under Way

Project Title:

Local Infrastructure Program

Projected End Date:

04/30/2022

Project Draw Block Date by HUD:

08/18/2024 by Denise Hall

Activity Draw Block Date by HUD:

08/18/2024 by Denise Hall

Total Budget:

Total:

Grant Number Total Budget Most Impacted and Distressed Budget

B-17-DM-48-0001 \$ 169,071.00 \$ 0.00 B-18-DP-48-0001 \$ 0.00 \$ 0.00

\$ 169,071.00

Other Funds: \$ 0.00

Total: \$ 169,071.00

Benefit Report Type:

Area Benefit (Census)

Proposed Beneficiaries Total Low Mod Low/Mod%

\$ 0.00

of Persons 237 137 57.81

Proposed Accomplishments

of Linear feet of Public Improvement

3746

LMI%: 46.15

Proposed budgets for organizations carrying out Activity:

Responsible Organization Organization Type Proposed Budget



Somerville Local Government \$169,071.00

Location Description:

Construction shall take place in the City of Somerville at 6th Street, Ave J, 5th Street, 5th Street - Ave. I ext. SE, Ave. I ext. NE, Ave H ext. SE, 4th Street - Between Ave. H & EC, Between Ave. C & E to TX-36 and TX-36 to Tributary.

Activity Description:

The City of Somerville shall replace storm sewer culverts, regrade roadside ditches, install outfall ditches with associated pavement repair, and complete associated appurtenances. These activities will meet low to moderate income national objective.

Environmental Assessment: UNDERWAY

Environmental Reviews: None

Activity Attributes: None



Grantee Activity Number: INF_SMID_LMI_20-065-059-

C171_ToddMission_F&D

Activity Title: Flood and Drainage Facilities

Activity Type:

Rehabilitation/reconstruction of a public improvement

Project Number:

0006

Projected Start Date:

01/24/2020

Project Draw Block by HUD:

Not Blocked

Activity Draw Block by HUD:

Not Blocked

Block Drawdown By Grantee:

Not Blocked

National Objective:

Low/Mod: Benefit to low- and moderate-income persons/families

Activity Status:

Under Way

Project Title:

Local Infrastructure Program

Projected End Date:

04/07/2022

Project Draw Block Date by HUD:

08/18/2024 by Denise Hall

Activity Draw Block Date by HUD:

08/18/2024 by Denise Hall

Total Budget:

Grant Number Total Budget Most Impacted and Distressed Budget

B-17-DM-48-0001 \$ 39,380.00 \$ 0.00
B-18-DP-48-0001 \$ 0.00 \$ 0.00

Total: \$ 39,380.00 \$ 0.00

Other Funds: \$ 0.00

Total: \$ 39,380.00

Benefit Report Type:

Area Benefit (Census)

Proposed Beneficiaries Total Low Mod Low/Mod%

of Persons 19 17 89.47

Proposed Accomplishments Total

of Elevated Structures

of Linear feet of Public Improvement 100

LMI%: 40.11



Proposed budgets for organizations carrying out Activity:

 Proposed Budget

Todd Mission, City of Local Government \$39,380.00

Location Description:

Construction shall take place in the City of Todd Mission at Wildwood Lane.

Activity Description:

The City of Todd Mission shall replace storm sewer culverts, regrade roadside ditches, install outfall ditches with associated pavement repair, and complete associated appurtenances. These activities will meet low to moderate income national objective.

Environmental Assessment: UNDERWAY

Environmental Reviews: None

Activity Attributes: None



Grantee Activity Number: INF_SMID_LMI_20-065-059-

C171_ToddMission_SI

Activity Title: Street Improvements

Activity Type:

Construction/reconstruction of streets

Project Number:

0006

Projected Start Date:

01/24/2020

Project Draw Block by HUD:

Not Blocked

Activity Draw Block by HUD:

Not Blocked

Block Drawdown By Grantee:

Not Blocked

National Objective:

Low/Mod: Benefit to low- and moderate-income persons/families

Activity Status:

Under Way

Project Title:

Local Infrastructure Program

Projected End Date:

04/07/2022

Project Draw Block Date by HUD:

08/18/2024 by Denise Hall

Activity Draw Block Date by HUD:

08/18/2024 by Denise Hall

Total Budget:

Grant Number Total Budget Most Impacted and Distressed Budget

B-17-DM-48-0001 \$ 129,691.00 \$ 0.00
B-18-DP-48-0001 \$ 0.00 \$ 0.00

Total: \$ 129,691.00 \$ 0.00

Other Funds: \$ 0.00

Total: \$ 129,691.00

Benefit Report Type:

Area Benefit (Census)

Proposed Beneficiaries Total Low Mod Low/Mod%

of Persons 47 40 85.11

Proposed Accomplishments

of Linear feet of Public Improvement

610

LMI%: 40.06

Proposed budgets for organizations carrying out Activity:



Todd Mission, City of Local Government \$129,691.00

Location Description:

Construction shall take place in the City of Todd Mission at Renfaire Drive.

Activity Description:

The City of Todd Mission shall repair and reconstruct the driving surface, sub-grade, and road base by milling and applying asphalt with incidental repairs to roadside ditches and shall complete associated appurtenances. These activities will meet low to moderate income national objective.

Environmental Assessment: UNDERWAY

Environmental Reviews: None

Activity Attributes: None



Grantee Activity Number: INF_SMID_LMI_20-065-063-C181_Cuero_F&D

Activity Title: Flood and Drainage Facilities

Activity Type:

Rehabilitation/reconstruction of a public improvement

Project Number:

0006

Projected Start Date:

02/14/2020

Project Draw Block by HUD:

Not Blocked

Activity Draw Block by HUD:

Not Blocked

Block Drawdown By Grantee:

Not Blocked

National Objective:

Low/Mod: Benefit to low- and moderate-income persons/families

Activity Status:

Under Way

Project Title:

Local Infrastructure Program

Projected End Date:

04/30/2022

Project Draw Block Date by HUD:

08/18/2024 by Denise Hall

Activity Draw Block Date by HUD:

08/18/2024 by Denise Hall

Total Budget:

Grant Number Total Budget Most Impacted and Distressed Budget

B-17-DM-48-0001 \$ 479,723.82 \$ 0.00
B-18-DP-48-0001 \$ 0.00 \$ 0.00

Total: \$ 479,723.82 \$ 0.00

Other Funds: \$ 0.00

Total: \$ 479,723.82

Benefit Report Type:

Area Benefit (Census)

Proposed Beneficiaries Total Low Mod Low/Mod%

of Persons 830 530 63.86

Proposed Accomplishments

of Linear feet of Public Improvement

4500

LMI%: 31.6

Proposed budgets for organizations carrying out Activity:

Responsible Organization Organization Proposed Budget



Cuero, City of Local Government \$ 479,723.82

Location Description:

Construction shall take place in the City of Cuero at Alonzo Street and Josephine Street.

Activity Description:

The City of Cuero shall install storm sewer line and inlets and complete associated appurtenances. These activities will meet low to moderate income national objective.

Environmental Assessment: UNDERWAY

Environmental Reviews: None

Activity Attributes: None



Grantee Activity Number: INF_SMID_LMI_20-065-063-C181_Cuero_SF

Activity Title: Sewer Facilities

Activity Type:

Construction/reconstruction of water/sewer lines or systems

Project Number:

0006

Projected Start Date:

02/14/2020

Project Draw Block by HUD:

Not Blocked

Activity Draw Block by HUD:

Not Blocked

Block Drawdown By Grantee:

Not Blocked

National Objective:

Low/Mod: Benefit to low- and moderate-income persons/families

Activity Status:

Under Way

Project Title:

Local Infrastructure Program

Projected End Date:

04/30/2022

Project Draw Block Date by HUD:

08/18/2024 by Denise Hall

Activity Draw Block Date by HUD:

08/18/2024 by Denise Hall

Total Budget:

Grant Number Total Budget Most Impacted and Distressed Budget

B-17-DM-48-0001 \$ 487,529.37 \$ 0.00 B-18-DP-48-0001 \$ 0.00 \$ 0.00

<u>Total:</u> **\$ 487,529.37 \$ 0.00**

Other Funds: \$ 0.00

Total: \$ 487,529.37

Benefit Report Type:

Area Benefit (Census)

Proposed Beneficiaries Total Low Mod Low/Mod%

of Persons 830 530 63.86

Proposed Accomplishments

of Linear feet of Public Improvement

4700

LMI%: 31.6

Proposed budgets for organizations carrying out Activity:



Cuero, City of Local Government \$487,529.37

Location Description:

Construction shall take place in the City of Cuero at Alonzo Street, Alonzo Street, Josephine Street, Clarence Street, Kathryn Street, Carolyn Street and Joseph Street.

Activity Description:

The City of Cuero shall replace sanitary sewer main lines and manholes and complete associated appurtenances. These activities will meet low to moderate income national objective.

Environmental Assessment: UNDERWAY

Environmental Reviews: None

Activity Attributes: None



Grantee Activity Number: INF_SMID_LMI_20-065-063-C181_Cuero_SI

Activity Title: Street Improvements

Activity Type:

Construction/reconstruction of streets

Project Number:

0006

Projected Start Date:

02/14/2020

Project Draw Block by HUD:

Not Blocked

Activity Draw Block by HUD:

Not Blocked

Block Drawdown By Grantee:

Not Blocked

National Objective:

Low/Mod: Benefit to low- and moderate-income persons/families

Activity Status:

Under Way

Project Title:

Local Infrastructure Program

Projected End Date:

04/30/2022

Project Draw Block Date by HUD:

08/18/2024 by Denise Hall

Activity Draw Block Date by HUD:

08/18/2024 by Denise Hall

Total Budget:

Grant Number Total Budget Most Impacted and Distressed Budget

B-17-DM-48-0001 \$ 423,871.08 \$ 0.00 B-18-DP-48-0001 \$ 0.00 \$ 0.00

<u>Total:</u> **\$ 423,871.08 \$ 0.00**

Other Funds: \$ 0.00

Total: \$ 423,871.08

Benefit Report Type:

Area Benefit (Census)

Proposed Beneficiaries Total Low Mod Low/Mod%

of Persons 830 530 63.86

Proposed Accomplishments

of Linear feet of Public Improvement

3900

LMI%: 31.6

Proposed budgets for organizations carrying out Activity:



Cuero, City of Local Government \$423,871.08

Location Description:

Construction shall take place in the City of Cuero at Alonzo Street, Josephine Street, Kathryn Street, Carolyn Street and Joseph Street.

Activity Description:

The City of Cuero shall reclaim and stabilize existing roadways with prime coat, two-course seal coat, and concrete curb and shall complete associated appurtenances. These activities will meet low to moderate income national objective.

Environmental Assessment: UNDERWAY

Environmental Reviews: None

Activity Attributes: None



Grantee Activity Number: INF_SMID_LMI_20-065-063-C181_Cuero_WF

Activity Title: Water Facilities

Activity Type:

Construction/reconstruction of water/sewer lines or systems

Project Number:

0006

Projected Start Date:

02/14/2020

Project Draw Block by HUD:

Not Blocked

Activity Draw Block by HUD:

Not Blocked

Block Drawdown By Grantee:

Not Blocked

National Objective:

Low/Mod: Benefit to low- and moderate-income persons/families

Activity Status:

Under Way

Project Title:

Local Infrastructure Program

Projected End Date:

04/30/2022

Project Draw Block Date by HUD:

08/18/2024 by Denise Hall

Activity Draw Block Date by HUD:

08/18/2024 by Denise Hall

Total Budget:

Grant Number Total Budget Most Impacted and Distressed Budget

B-17-DM-48-0001 \$ 35,852.73 \$ 0.00
B-18-DP-48-0001 \$ 0.00 \$ 0.00

Total: \$ 35,852.73 \$ 0.00

Other Funds: \$ 0.00

Total: \$ 35,852.73

Benefit Report Type:

Area Benefit (Census)

Proposed Beneficiaries Total Low Mod Low/Mod%

of Persons 830 530 63.86

Proposed Accomplishments

of Linear feet of Public Improvement

545

LMI%: 31.6

Proposed budgets for organizations carrying out Activity:



Cuero, City of Local Government \$35,852.73

Location Description:

Construction shall take place in the City of Cuero at Joseph Street.

Activity Description:

The City of Cuero shall replace a water main line, add a fire hydrant and water service, and complete associated appurtenances. These activities will meet low to moderate income national objective.

Environmental Assessment: UNDERWAY

Environmental Reviews: None

Activity Attributes: None



Grantee Activity Number: INF_SMID_LMI_20-065-064-

C182_CalhounCounty_F&D

Activity Title: Flood and Drainage

Activity Type:

Rehabilitation/reconstruction of a public improvement

Project Number:

0006

Projected Start Date:

01/19/2020

Project Draw Block by HUD:

Not Blocked

Activity Draw Block by HUD:

Not Blocked

Block Drawdown By Grantee:

Not Blocked

National Objective:

Low/Mod: Benefit to low- and moderate-income persons/families

Activity Status:

Under Way

Project Title:

Local Infrastructure Program

Projected End Date:

04/28/2022

Project Draw Block Date by HUD:

08/18/2024 by Denise Hall

Activity Draw Block Date by HUD:

08/18/2024 by Denise Hall

Total Budget:

Grant Number Total Budget Most Impacted and Distressed Budget

B-17-DM-48-0001 \$ 863,093.00 \$ 0.00
B-18-DP-48-0001 \$ 0.00 \$ 0.00

Total: \$ 863,093.00 \$ 0.00

Other Funds: \$ 0.00

Total: \$ 863,093.00

Benefit Report Type:

Area Benefit (Census)

Proposed Beneficiaries Total Low Mod Low/Mod%

of Persons 180 115 63.89

Proposed Accomplishments

of Linear feet of Public Improvement

21000

LMI%: 41.21

Proposed budgets for organizations carrying out Activity:



CALHOUN COUNTY Local Government \$863,093.00

Location Description:

Construction shall take place in Calhoun County at the Drainage Ditch Channel 1.5 Miles west of Lane Road, and Drainage Basin.

Activity Description:

Calhoun County shall install culverts and end treatments, excavate ditches, and complete associated appurtenances. These activities will meet the low to moderate income national objective.

Environmental Assessment: UNDERWAY

Environmental Reviews: None

Activity Attributes: None



Grantee Activity Number: INF_SMID_LMI_20-065-065-

C184_AustinCounty

Activity Title: Street Improvements

Activity Type:

Construction/reconstruction of streets

Project Number:

0006

Projected Start Date:

01/13/2020

Project Draw Block by HUD:

Not Blocked

Activity Draw Block by HUD:

Not Blocked

Block Drawdown By Grantee:

Not Blocked

National Objective:

Low/Mod: Benefit to low- and moderate-income persons/families

Activity Status:

Under Way

Project Title:

Local Infrastructure Program

Projected End Date:

04/07/2022

Project Draw Block Date by HUD:

08/18/2024 by Denise Hall

Activity Draw Block Date by HUD:

08/18/2024 by Denise Hall

Total Budget:

Grant Number Total Budget Most Impacted and Distressed Budget

B-17-DM-48-0001 \$ 3,205,976.00 \$ 0.00
B-18-DP-48-0001 \$ 0.00 \$ 0.00

Total: \$ 3,205,976.00 \$ 0.00

Other Funds: \$ 0.00

Total: \$ 3,205,976.00

Benefit Report Type:

Area Benefit (Census)

Proposed Beneficiaries Total Low Mod Low/Mod%

of Persons 859 454 52.85

Proposed Accomplishments

of Linear feet of Public Improvement

360

LMI%: 28.97

Proposed budgets for organizations carrying out Activity:



Austin County Local Government \$ 3,205,976.00

Location Description:

Construction shall take place in Austin County at Wolchik Bridge, Korthauer Bridge, New Bremen Bridge, Yellow Rose Bridge, Peters San Felipe Road and Stockold Road.

Activity Description:

Austin County shall conduct roadway improvements by reconstructing the driving surface, subgrade, and road base by milling, applying asphalt, and striping of several streets and shall complete associated appurtenances. Subrecipient shall also replace and install concrete bridges with slope paving and rip rap and complete associated appurtenances. These activities will meet low to moderate income national objective.

Environmental Assessment	: UNDERWAY		
Environmental Reviews:	None		
Activity Attributes:	None		
Activity Supporting Documents:		None	



Grantee Activity Number: INF_SMID_LMI_20-065-067-

C193_Hempstead_SF

Activity Title: Sewer Facilities

Activity Type:

Construction/reconstruction of water/sewer lines or systems

Project Number:

0006

Projected Start Date:

02/13/2020

Project Draw Block by HUD:

Not Blocked

Activity Draw Block by HUD:

Not Blocked

Block Drawdown By Grantee:

Not Blocked

National Objective:

Low/Mod: Benefit to low- and moderate-income persons/families

Activity Status:

Under Way

Project Title:

Local Infrastructure Program

Projected End Date:

04/29/2022

Project Draw Block Date by HUD:

08/18/2024 by Denise Hall

Activity Draw Block Date by HUD:

08/18/2024 by Denise Hall

Total Budget:

Grant Number Total Budget Most Impacted and Distressed Budget

B-17-DM-48-0001 \$ 230,287.34 \$ 0.00
B-18-DP-48-0001 \$ 0.00 \$ 0.00

Total: \$ 230,287.34 \$ 0.00

Other Funds: \$ 0.00

Total: \$ 230,287.34

Benefit Report Type:

Area Benefit (Census)

Proposed Beneficiaries Total Low Mod Low/Mod%

of Persons 279 268 96.06

Proposed Accomplishments

of public facilities

1

LMI%: 61.28

Proposed budgets for organizations carrying out Activity:



Hempstead Unknown \$230,287.34

Location Description:

Construction shall take place in the City of Hempstead at RSVP Lift Station - North of Business HWY 290 at 600 Business Hwy 290 B.

Activity Description:

The City of Hempstead shall install a permanently mounted power generator at the City lift station and complete associated appurtenances. These activities will meet low to moderate income national objective.

Environmental Assessment: UNDERWAY

Environmental Reviews: None

Activity Attributes: None



Grantee Activity Number: INF_SMID_LMI_20-065-067-

C193 Hempstead WF

Activity Title: Water Facilities

Activity Type:

Construction/reconstruction of water/sewer lines or systems

Project Number:

0006

Projected Start Date:

02/13/2020

Project Draw Block by HUD:

Not Blocked

Activity Draw Block by HUD:

Not Blocked

Block Drawdown By Grantee:

Not Blocked

National Objective:

Low/Mod: Benefit to low- and moderate-income persons/families

Activity Status:

Under Way

Project Title:

Local Infrastructure Program

Projected End Date:

04/29/2022

Project Draw Block Date by HUD:

08/18/2024 by Denise Hall

Activity Draw Block Date by HUD:

08/18/2024 by Denise Hall

Total Budget:

Grant Number Total Budget Most Impacted and Distressed Budget

B-17-DM-48-0001 \$ 191,026.66 \$ 0.00
B-18-DP-48-0001 \$ 0.00 \$ 0.00

Total: \$ 191,026.66 \$ 0.00

Other Funds: \$ 0.00

Total: \$ 191,026.66

Benefit Report Type:

Area Benefit (Census)

Proposed Beneficiaries Total Low Mod Low/Mod%

of Persons 6305 4525 71.77

Proposed Accomplishments

of public facilities

1

LMI%: 61.28

Proposed budgets for organizations carrying out Activity:



Hempstead Unknown \$191,026.66

Location Description:

Construction shall take place in the City of Hempstead Blasingame Water Treatment Plant - 21898 Blasingame Road.

Activity Description:

The City of Hempstead shall install a permanently mounted power generator at the City water treatment plant and complete associated appurtenances. These activities will meet low to moderate income national objective.

Environmental Assessment: UNDERWAY

Environmental Reviews: None

Activity Attributes: None



Grantee Activity Number: INF_SMID_LMI_20-065-074-C201_Yorktown

Activity Title: Street Improvements

Activity Type:

Construction/reconstruction of streets

Project Number:

0006

Projected Start Date:

02/03/2020

Project Draw Block by HUD:

Not Blocked

Activity Draw Block by HUD:

Not Blocked

Block Drawdown By Grantee:

Not Blocked

National Objective:

Low/Mod: Benefit to low- and moderate-income persons/families

Activity Status:

Under Way

Project Title:

Local Infrastructure Program

Projected End Date:

04/30/2022

Project Draw Block Date by HUD:

08/18/2024 by Denise Hall

Activity Draw Block Date by HUD:

08/18/2024 by Denise Hall

Total Budget:

Grant Number Total Budget Most Impacted and Distressed Budget

B-17-DM-48-0001 \$ 793,105.00 \$ 0.00
B-18-DP-48-0001 \$ 0.00 \$ 0.00

Total: \$ 793,105.00 \$ 0.00

Other Funds: \$ 0.00

Total: \$ 793,105.00

Benefit Report Type:

Area Benefit (Census)

Proposed Beneficiaries Total Low Mod Low/Mod%

of Persons 56 33 58.93

Proposed Accomplishments

of Linear feet of Public Improvement

2500

LMI%: 35.76

Proposed budgets for organizations carrying out Activity:



Yorktown, City of Local Government \$793,105.00

Location Description:

Construction shall take place in the City of Yorktown at West 6th Street.

Activity Description:

The City of Yorktown shall repair and reconstruct the driving surface, sub-grade, and road base by milling, applying asphalt, and striping of the street with incidental repairs to roadside ditches and shall complete associated appurtenances. These activities will meet low to moderate income national objective.

Environmental Assessment: UNDERWAY

Environmental Reviews: None

Activity Attributes: None



Grantee Activity Number: INF_SMID_LMI_20-065-075-

C203 City of Gonzales

Activity Title: Sewer Facilities

Activity Type:

Construction/reconstruction of water/sewer lines or systems

Project Number:

0006

Projected Start Date:

02/10/2020

Project Draw Block by HUD:

Not Blocked

Activity Draw Block by HUD:

Not Blocked

Block Drawdown By Grantee:

Not Blocked

National Objective:

Low/Mod: Benefit to low- and moderate-income persons/families

Activity Status:

Under Way

Project Title:

Local Infrastructure Program

Projected End Date:

04/30/2022

Project Draw Block Date by HUD:

08/18/2024 by Denise Hall

Activity Draw Block Date by HUD:

08/18/2024 by Denise Hall

Total Budget:

Total:

Grant Number Total Budget Most Impacted and Distressed Budget

B-17-DM-48-0001 \$ 852,300.00 \$ 0.00 B-18-DP-48-0001 \$ 0.00 \$ 0.00

\$ 852,300.00

Other Funds: \$ 0.00

Total: \$852,300.00

Benefit Report Type:

Area Benefit (Census)

Proposed Beneficiaries Total Low Mod Low/Mod%

\$ 0.00

of Persons 3600 2035 56.53

Proposed Accomplishments

of Linear feet of Public Improvement

4520

LMI%: 47.48

Proposed budgets for organizations carrying out Activity:



Gonzales, City Of Local Government \$852,300.00

Location Description:

Construction shall take place in the City of Gonzales at St. Francis Street - St. Joseph Street to North College Street, North College Street - St. Francis Street to Cuero Street, Cuero Street - North College Street to Church Street, Church Street - Cuero Street to Fischer Street, Fischer Street - Church Street to Tinsley Creek, North College Street - Cuero Street to 270 LF south of Cuero Street and Church Street - Fischer Street to 100 LF south of Fischer Street.

Activity Description:

The City of Gonzales shall install new wastewater lines and connections, install new manholes and backfill trenches with limestone and hot mix asphaltic concrete, and complete associated appurtenances. These activities will meet low to moderate income national objective.

Environmental Assessment	: UNDERWAY		
Environmental Reviews:	None		
Activity Attributes:	None		
Activity Supporting Documents:		None	



Grantee Activity Number: INF_SMID_LMI_20-065-076-

C218_PointComfort_F&D

Activity Title: Flood and Drainage Facilities

Activity Type:

Rehabilitation/reconstruction of a public improvement

Project Number:

0006

Projected Start Date:

02/05/2020

Project Draw Block by HUD:

Not Blocked

Activity Draw Block by HUD:

Not Blocked

Block Drawdown By Grantee:

Not Blocked

National Objective:

Low/Mod: Benefit to low- and moderate-income persons/families

Activity Status:

Under Way

Project Title:

Local Infrastructure Program

Projected End Date:

04/30/2022

Project Draw Block Date by HUD:

08/18/2024 by Denise Hall

Activity Draw Block Date by HUD:

08/18/2024 by Denise Hall

Total Budget:

Grant Number Total Budget Most Impacted and Distressed Budget

B-17-DM-48-0001 \$ 168,582.43 \$ 0.00
B-18-DP-48-0001 \$ 0.00 \$ 0.00

Total: \$ 168,582.43 \$ 0.00

Other Funds: \$ 0.00

Total: \$ 168,582.43

Benefit Report Type:

Area Benefit (Census)

Proposed Beneficiaries Total Low Mod Low/Mod%

of Persons 419 313 74.70

Proposed Accomplishments

of Linear feet of Public Improvement

1000

LMI%: 30

Proposed budgets for organizations carrying out Activity:



Point Comfort City Hall Local Government \$168,582.43

Location Description:

Construction shall take place in the City of Point Comfort at Pease Street Drainage Channel.

Activity Description:

City of Point Comfort shall conduct drainage improvements consisting of ditch regrading, ditch erosion control, and construction of an outfall structure and shall complete associated appurtenances. These activities will meet low to moderate income national objective.

Environmental Assessment: UNDERWAY

Environmental Reviews: None

Activity Attributes: None



Grantee Activity Number: INF_SMID_LMI_20-065-076-

C218_PointComfort_SI

Activity Title: Street Improvements

Activity Type:

Construction/reconstruction of streets

Project Number:

0006

Projected Start Date:

02/05/2020

Project Draw Block by HUD:

Not Blocked

Activity Draw Block by HUD:

Not Blocked

Block Drawdown By Grantee:

Not Blocked

National Objective:

Low/Mod: Benefit to low- and moderate-income persons/families

Activity Status:

Under Way

Project Title:

Local Infrastructure Program

Projected End Date:

04/30/2022

Project Draw Block Date by HUD:

08/18/2024 by Denise Hall

Activity Draw Block Date by HUD:

08/18/2024 by Denise Hall

Total Budget:

Grant Number Total Budget Most Impacted and Distressed Budget

B-17-DM-48-0001 \$ 190,488.20 \$ 0.00
B-18-DP-48-0001 \$ 0.00 \$ 0.00

Total: \$ 190,488.20 \$ 0.00

Other Funds: \$ 0.00

Total: \$ 190,488.20

Benefit Report Type:

Area Benefit (Census)

Proposed Beneficiaries Total Low Mod Low/Mod%

of Persons 419 313 74.70

Proposed Accomplishments

of Linear feet of Public Improvement

650

LMI%: 30

Proposed budgets for organizations carrying out Activity:



Point Comfort City Hall Local Government \$190,488.20

Location Description:

Construction shall take place in the City of Point Comfort at Pease Street and Murrah Street.

Activity Description:

The City of Point Comfort shall repair and reconstruct several streets by installing geogrid, limestone base, and HMACP and shall complete associated appurtenances. These activities will meet low to moderate income national objective.

Environmental Assessment: UNDERWAY

Environmental Reviews: None

Activity Attributes: None



Grantee Activity Number: INF_SMID_LMI_20-065-076-

C218 PointComfort WF

Activity Title: Water Facilities

Activity Type:

Construction/reconstruction of water/sewer lines or systems

Project Number:

0006

Projected Start Date:

02/05/2020

Project Draw Block by HUD:

Not Blocked

Activity Draw Block by HUD:

Not Blocked

Block Drawdown By Grantee:

Not Blocked

National Objective:

Low/Mod: Benefit to low- and moderate-income persons/families

Activity Status:

Under Way

Project Title:

Local Infrastructure Program

Projected End Date:

04/30/2022

Project Draw Block Date by HUD:

08/18/2024 by Denise Hall

Activity Draw Block Date by HUD:

08/18/2024 by Denise Hall

Total Budget:

Total:

Grant Number Total Budget Most Impacted and Distressed Budget

B-17-DM-48-0001 \$ 674,151.38 \$ 0.00 B-18-DP-48-0001 \$ 0.00 \$ 0.00

\$ 674,151.38

Other Funds: \$ 0.00

Total: \$ 674,151.38

Benefit Report Type:

Area Benefit (Census)

Proposed Beneficiaries Total Low Mod Low/Mod%

\$ 0.00

of Persons 678 422 62.24

Proposed Accomplishments

of public facilities

2

LMI%: 30

Proposed budgets for organizations carrying out Activity:



Point Comfort City Hall Local Government \$ 674,151.38

Location Description:

Construction shall take place in the City of Point Comfort at City Water Treatment Plant and Elevated Water Storage Tank.

Activity Description:

The City of Point Comfort shall install water treatment plant automation equipment, including controls and electrical elements; integrate automation equipment; and complete associated appurtenances. Subrecipient will also repair the elevated water storage tank, including making structural repairs, preparing the interior and exterior surface, and painting, and will complete associated appurtenances. These activities will meet low to moderate income national objective.

Environmental Assessment	: UNDERWAY		
Environmental Reviews:	None		
Activity Attributes:	None		
Activity Supporting Documents:		None	



Grantee Activity Number: INF_SMID_LMI_20-065-079-

C231 ColoradoCounty

Activity Title: Flood and Drainage Facilities

Activity Type:

Rehabilitation/reconstruction of a public improvement

Project Number:

0006

Projected Start Date:

02/25/2020

Project Draw Block by HUD:

Not Blocked

Activity Draw Block by HUD:

Not Blocked

Block Drawdown By Grantee:

Not Blocked

National Objective:

Low/Mod: Benefit to low- and moderate-income persons/families

Activity Status:

Under Way

Project Title:

Local Infrastructure Program

Projected End Date:

04/30/2022

Project Draw Block Date by HUD:

08/18/2024 by Denise Hall

Activity Draw Block Date by HUD:

08/18/2024 by Denise Hall

Total Budget:

Grant Number Total Budget Most Impacted and Distressed Budget

B-17-DM-48-0001 \$ 1,300,095.00 \$ 0.00
B-18-DP-48-0001 \$ 0.00 \$ 0.00

Total: \$ 1,300,095.00 \$ 0.00

Other Funds: \$ 0.00

Total: \$ 1,300,095.00

Benefit Report Type:

Area Benefit (Census)

Proposed Beneficiaries Total Low Mod Low/Mod%

of Persons 318 214 67.30

Proposed Accomplishments

of Linear feet of Public Improvement

1760

LMI%: 45.15

Proposed budgets for organizations carrying out Activity:



Colorado, County of Local Government \$1,300,095.00

Location Description:

Construction shall take place in Colorado County in the City of Alleyton at Camp Street, Old Alleyton Road, Evans Street, Taylor Street, CR 114 Low Water Crossing, CR 16 and Loose Cow Road.

Activity Description:

Colorado County shall remove existing culverts, install new larger culverts and wingwalls with associated ancillary road work, and complete associated appurtenances. These activities will meet low to moderate income national objective.

Environmental Assessment: UNDERWAY

Environmental Reviews: None

Activity Attributes: None



Grantee Activity Number: INF_SMID_LMI_20-065-085-C246_Yoakum_F&D

Activity Title: Flood and Drainage Facilities

Activity Type:

Rehabilitation/reconstruction of a public improvement

Project Number:

0006

Projected Start Date:

05/04/2020

Project Draw Block by HUD:

Not Blocked

Activity Draw Block by HUD:

Not Blocked

Block Drawdown By Grantee:

Not Blocked

National Objective:

Low/Mod: Benefit to low- and moderate-income persons/families

Activity Status:

Under Way

Project Title:

Local Infrastructure Program

Projected End Date:

05/31/2022

Project Draw Block Date by HUD:

08/18/2024 by Denise Hall

Activity Draw Block Date by HUD:

08/18/2024 by Denise Hall

Total Budget:

Grant Number Total Budget Most Impacted and Distressed Budget

B-17-DM-48-0001 \$ 297,125.12 \$ 0.00 B-18-DP-48-0001 \$ 0.00 \$ 0.00

<u>Total:</u> **\$ 297,125.12 \$ 0.00**

Other Funds: \$ 0.00

Total: \$ 297,125.12

Benefit Report Type:

Area Benefit (Census)

Proposed Beneficiaries Total Low Mod Low/Mod%

of Persons 5300 2825 53.30

Proposed Accomplishments Total

of Elevated Structures

of Linear feet of Public Improvement 500

LMI%: 45.9



Proposed budgets for organizations carrying out Activity:

Responsible Organization Type Proposed Budget

YOAKUM, CITY OF Local Government \$ 297,125.12

Location Description:

Construction shall take place in the City of Yoakum at Unnamed Tributary to Big Brushy Creek.

Activity Description:

The City of Yoakum shall install a concrete-lined ditch and rip rap, realign the current ditch, clear vegetation, and complete associated appurtenances. These activities will meet low to moderate income national objective.

Environmental Assessment: UNDERWAY

Environmental Reviews: None

Activity Attributes: None



Grantee Activity Number: INF_SMID_LMI_20-065-085-C246_Yoakum_PF

Activity Title: Public Facilities

Activity Type:

Rehabilitation/reconstruction of public facilities

Project Number:

0006

Projected Start Date:

05/03/2020

Project Draw Block by HUD:

Not Blocked

Activity Draw Block by HUD:

Not Blocked

Block Drawdown By Grantee:

Not Blocked

National Objective:

Low/Mod: Benefit to low- and moderate-income persons/families

Activity Status:

Under Way

Project Title:

Local Infrastructure Program

Projected End Date:

05/30/2022

Project Draw Block Date by HUD:

08/18/2024 by Denise Hall

Activity Draw Block Date by HUD:

08/18/2024 by Denise Hall

Total Budget:

Total:

Grant Number Total Budget Most Impacted and Distressed Budget

B-17-DM-48-0001 \$ 370,769.66 \$ 0.00 B-18-DP-48-0001 \$ 0.00 \$ 0.00

\$ 370,769.66

Other Funds: \$ 0.00

Total: \$ 370,769.66

Benefit Report Type:

Area Benefit (Census)

Proposed Beneficiaries Total Low Mod Low/Mod%

\$ 0.00

of Persons 10600 5650 53.30

Proposed Accomplishments Total

of Targeted Section 3 Labor Hours

of Section 3 Labor Hours

of Total Labor Hours

of Elevated Structures

of Non-business Organizations benefitting

of public facilities 25



LMI%:	45.9
LMI%:	45.

Proposed budgets for organizations carrying out Activity:

YOAKUM, CITY OF Local Government \$ 370,769.66

Location Description:

Construction shall take place in the City of Yoakum at Yoakum Fire Station, South Street, Electrical Substation, Circuit 130, Circuit 180 and Circuit 170.

Activity Description:

The City of Yoakum shall install a permanently mounted power generator and transfer switch at the City Fire Station and complete associated appurtenances. Subrecipient shall install a SCADA system, replace power poles, and complete associated appurtenances. These activities will meet low to moderate income national objective.

Environmental Assessment: UNDERWAY

Environmental Reviews: None

Activity Attributes: None



Grantee Activity Number: INF_SMID_LMI_20-065-085-C246_Yoakum_SF

Activity Title: Sewer Facilities

Activity Type:

Construction/reconstruction of water/sewer lines or systems

Project Number:

0006

Projected Start Date:

05/03/2020

Project Draw Block by HUD:

Not Blocked

Activity Draw Block by HUD:

Not Blocked

Block Drawdown By Grantee:

Not Blocked

National Objective:

Low/Mod: Benefit to low- and moderate-income persons/families

Activity Status:

Under Way

Project Title:

Local Infrastructure Program

Projected End Date:

05/30/2022

Project Draw Block Date by HUD:

08/18/2024 by Denise Hall

Activity Draw Block Date by HUD:

08/18/2024 by Denise Hall

Total Budget:

Grant Number Total Budget Most Impacted and Distressed Budget

B-17-DM-48-0001 \$ 79,343.18 \$ 0.00
B-18-DP-48-0001 \$ 0.00 \$ 0.00

Total: \$ 79,343.18 \$ 0.00

Other Funds: \$ 0.00

Total: \$ 79,343.18

Benefit Report Type:

Area Benefit (Census)

Proposed Beneficiaries Total Low Mod Low/Mod%

of Persons 5300 2825 53.30

Proposed Accomplishments Total

of public facilities 4

LMI%: 45.9

Proposed budgets for organizations carrying out Activity:



YOAKUM, CITY OF Local Government \$79,343.18

Location Description:

Construction shall take place in the City of Yoakum at Hickey Street Lift Station , Yoakum Waste Water Treatment Plant, HWY 111 Lift Station FM 318 Lift Station.

Activity Description:

The City of Yoakum shall install a SCADA system and complete associated appurtenances. These activities will meet low to moderate income national objective.

Environmental Assessment: UNDERWAY

Environmental Reviews: None

Activity Attributes: None



Grantee Activity Number: INF_SMID_LMI_20-065-085-C246_Yoakum_SI

Activity Title: Street Improvements

Activity Type:

Construction/reconstruction of streets

Project Number:

0006

Projected Start Date:

05/03/2020

Project Draw Block by HUD:

Not Blocked

Activity Draw Block by HUD:

Not Blocked

Block Drawdown By Grantee:

Not Blocked

National Objective:

Low/Mod: Benefit to low- and moderate-income persons/families

Activity Status:

Under Way

Project Title:

Local Infrastructure Program

Projected End Date:

05/30/2022

Project Draw Block Date by HUD:

08/18/2024 by Denise Hall

Activity Draw Block Date by HUD:

08/18/2024 by Denise Hall

Total Budget:

Grant Number Total Budget Most Impacted and Distressed Budget

B-17-DM-48-0001 \$ 538,431.98 \$ 0.00
B-18-DP-48-0001 \$ 0.00 \$ 0.00

Total: \$ 538,431.98 \$ 0.00

Other Funds: \$ 0.00

Total: \$ 538,431.98

Benefit Report Type:

of Linear feet of Public Improvement

Area Benefit (Census)

Proposed Beneficiaries Total Low Mod Low/Mod%

765

of Persons 5300 2825 53.30

Proposed Accomplishments Total

LMI%: 45.9

Proposed budgets for organizations carrying out Activity:



YOAKUM, CITY OF Local Government \$ 538,431.98

Location Description:

Construction shall take place in the City of Yoakum at Dunn Street and Unnamed Road within the Wastewater Treatment Plant Site

Activity Description:

The City of Yoakum shall repair and reconstruct the driving surface, sub-grade, and road base of several streets by milling, applying asphalt, and regrading earthen and concrete swale, with incidental repairs to roadside ditches and storm sewer pipes, and shall complete associated appurtenances. These activities will meet low to moderate income national objective.

Environmental Assessment: UNDERWAY

Environmental Reviews: None

Activity Attributes: None



Grantee Activity Number: INF_SMID_LMI_20-065-085-C246_Yoakum_WF

Activity Title: Water Facilities

Activity Type:

Construction/reconstruction of water/sewer lines or systems

Project Number:

0006

Projected Start Date:

05/03/2020

Project Draw Block by HUD:

Not Blocked

Activity Draw Block by HUD:

Not Blocked

Block Drawdown By Grantee:

Not Blocked

National Objective:

Low/Mod: Benefit to low- and moderate-income persons/families

Activity Status:

Under Way

Project Title:

Local Infrastructure Program

Projected End Date:

05/30/2022

Project Draw Block Date by HUD:

08/18/2024 by Denise Hall

Activity Draw Block Date by HUD:

08/18/2024 by Denise Hall

Total Budget:

Grant Number Total Budget Most Impacted and Distressed Budget

B-17-DM-48-0001 \$ 134,273.06 \$ 0.00 B-18-DP-48-0001 \$ 0.00 \$ 0.00

<u>Total:</u> **\$ 134,273.06**

Other Funds: \$ 0.00

Total: \$ 134,273.06

Benefit Report Type:

Area Benefit (Census)

Proposed Beneficiaries Total Low Mod Low/Mod%

\$ 0.00

of Persons 5300 2825 53.30

Proposed Accomplishments Total

of public facilities 9

LMI%: 45.9

Proposed budgets for organizations carrying out Activity:



YOAKUM, CITY OF Local Government \$134,273.06

Location Description:

Construction shall take place in the City of Yoakum at Yoakum City Hall, Yoakum Street Elevated Tank, Airport Road Pressure Monitor, Water Well #5, Park Water Plant, Laredo Street Elevated Tank, Carroll Drive Pressure Monitor, Brushy Creek Water Treatment Plant and Water Well #7.

Activity Description:

The City of Yoakum shall install a SCADA system and complete associated appurtenances. These activities will meet low to moderate income national objective.

Environmental Assessment: UNDERWAY

Environmental Reviews: None

Activity Attributes: None



Grantee Activity Number: INF SMID LMI 20-065-096-

C267_JacksonCounty

Activity Title: Street Improvements

Activity Type:

Construction/reconstruction of streets

Project Number:

0006

Projected Start Date:

03/04/2020

Project Draw Block by HUD:

Not Blocked

Activity Draw Block by HUD:

Not Blocked

Block Drawdown By Grantee:

Not Blocked

National Objective:

Low/Mod: Benefit to low- and moderate-income persons/families

Activity Status:

Under Way

Project Title:

Local Infrastructure Program

Projected End Date:

05/31/2022

Project Draw Block Date by HUD:

08/18/2024 by Denise Hall

Activity Draw Block Date by HUD:

08/18/2024 by Denise Hall

Total Budget:

Grant Number Total Budget Most Impacted and Distressed Budget

B-17-DM-48-0001 \$ 588,832.52 \$ 0.00
B-18-DP-48-0001 \$ 0.00 \$ 0.00

Total: \$ 588,832.52 \$ 0.00

Other Funds: \$ 0.00

Total: \$ 588,832.52

Benefit Report Type:

Area Benefit (Census)

Proposed Beneficiaries Total Low Mod Low/Mod%

of Persons 365 202 55.34

Proposed Accomplishments

of Linear feet of Public Improvement

16480

LMI%: 38

Proposed budgets for organizations carrying out Activity:

Responsible Organization Organization Type Proposed Budget



Jackson, County of Local Government \$588,832.52

Location Description:

Construction shall take place in Jackson County at CR 273 Road Improvement, Park Street, 4th Street, Lavaca Street and Navidad Street.

Activity Description:

Jackson County shall repair and reconstruct the driving surface, sub-grade, and road base; conduct ditch excavation and grading; install culverts; and complete all associated appurtenances. Improvements inclue 16,480 linear feet. These activities will meet low to moderate income national objective.

Environmental Assessment	: UNDERWAY		
Environmental Reviews:	None		
Activity Attributes:	None		
Activity Comparing Decompands			
Activity Supporting Documents:		None	



Grantee Activity Number: INF_SMID_LMI_20-065-099-

C271_GoliadCounty_SI

Activity Title: Street Improvements

Activity Type:

Construction/reconstruction of streets

Project Number:

0006

Projected Start Date:

03/04/2020

Project Draw Block by HUD:

Not Blocked

Activity Draw Block by HUD:

Not Blocked

Block Drawdown By Grantee:

Not Blocked

National Objective:

Low/Mod: Benefit to low- and moderate-income persons/families

Activity Status:

Under Way

Project Title:

Local Infrastructure Program

Projected End Date:

05/31/2022

Project Draw Block Date by HUD:

08/18/2024 by Denise Hall

Activity Draw Block Date by HUD:

08/18/2024 by Denise Hall

Total Budget:

Grant Number Total Budget Most Impacted and Distressed Budget

B-17-DM-48-0001 \$ 325,032.75 \$ 0.00
B-18-DP-48-0001 \$ 0.00 \$ 0.00

Total: \$ 325,032.75 \$ 0.00

Other Funds: \$ 0.00

Total: \$ 325,032.75

Benefit Report Type:

Area Benefit (Census)

Proposed Beneficiaries Total Low Mod Low/Mod%

of Persons 1015 580 57.14

Proposed Accomplishments

of Linear feet of Public Improvement

7281

LMI%: 24.62

Proposed budgets for organizations carrying out Activity:



Goliad, County of Local Government \$ 325,032.75

Location Description:

Construction will take place in Goliad County at Pepe Road, Ramirez Road, Barnard Road, Camino La Bahia, San Fernando Road, Cortines Road, Perez Road and Hernandez Road.

Activity Description:

Goliad County shall remove existing asphalt pavement, scarify and reshape base material, install new hot mix asphalt concrete pavement with incidental repairs to roadside ditches, and complete associated appurtenances. These activities will meet low to moderate income national objective.

Environmental Assessment: UNDERWAY

Environmental Reviews: None

Activity Attributes: None



Grantee Activity Number: INF_SMID_LMI_20-065-099-

C271 GoliadCounty WF

Activity Title: Water Facilities

Activity Type:

Construction/reconstruction of water/sewer lines or systems

Project Number:

0006

Projected Start Date:

03/04/2020

Project Draw Block by HUD:

Not Blocked

Activity Draw Block by HUD:

Not Blocked

Block Drawdown By Grantee:

Not Blocked

National Objective:

Low/Mod: Benefit to low- and moderate-income persons/families

Activity Status:

Under Way

Project Title:

Local Infrastructure Program

Projected End Date:

05/31/2022

Project Draw Block Date by HUD:

08/18/2024 by Denise Hall

Activity Draw Block Date by HUD:

08/18/2024 by Denise Hall

Total Budget:

Grant Number Total Budget Most Impacted and Distressed Budget

B-17-DM-48-0001 \$ 190,025.34 \$ 0.00
B-18-DP-48-0001 \$ 0.00 \$ 0.00

Total: \$ 190,025.34 \$ 0.00

Other Funds: \$ 0.00

Total: \$ 190,025.34

Benefit Report Type:

Area Benefit (Census)

Proposed Beneficiaries Total Low Mod Low/Mod%

of Persons 267 176 65.92

Proposed Accomplishments

of public facilities

2

LMI%: 24.62

Proposed budgets for organizations carrying out Activity:

Responsible Organization Organization Proposed Budget



Goliad, County of Local Government \$190,025.34

Location Description:

Construction will take place in Goliad County at La Bahia Water Well and Berclair Water Well.

Activity Description:

Goliad County shall install new permanent generators and complete associated appurtenances. These activities will meet low to moderate income national objective.

Environmental Assessment: UNDERWAY

Environmental Reviews: None

Activity Attributes: None



Grantee Activity Number: INF_SMID_LMI_20-065-100-

C273 GrimesCounty

Activity Title: Flood and Drainage Facilities

Activity Type:

Rehabilitation/reconstruction of a public improvement

Project Number:

0006

Projected Start Date:

02/20/2020

Project Draw Block by HUD:

Not Blocked

Activity Draw Block by HUD:

Not Blocked

Block Drawdown By Grantee:

Not Blocked

National Objective:

Low/Mod: Benefit to low- and moderate-income persons/families

Activity Status:

Under Way

Project Title:

Local Infrastructure Program

Projected End Date:

04/30/2022

Project Draw Block Date by HUD:

08/18/2024 by Denise Hall

Activity Draw Block Date by HUD:

08/18/2024 by Denise Hall

Total Budget:

Grant Number Total Budget Most Impacted and Distressed Budget

B-17-DM-48-0001 \$ 335,097.78 \$ 0.00
B-18-DP-48-0001 \$ 0.00 \$ 0.00

Total: \$ 335,097.78 \$ 0.00

Other Funds: \$ 0.00

Total: \$ 335,097.78

Benefit Report Type:

Area Benefit (Census)

Proposed Beneficiaries Total Low Mod Low/Mod%

of Persons 314 191 60.83

Proposed Accomplishments

of Linear feet of Public Improvement

4800

LMI%: 40.08

Proposed budgets for organizations carrying out Activity:

Responsible Organization Organization Proposed Budget



Grimes County Local Government \$335,097.78

Location Description:

Construction shall take place in Grimes County at Magan Road, Northwest Passage, CR 180, Pine Lane and CR 351.

Activity Description:

Grimes County shall replace storm sewer culverts, regrade roadside ditches, install outfall ditches with associated pavement repair, and complete associated appurtenances. These activities will meet low to moderate income national objective.

Environmental Assessment: UNDERWAY

Environmental Reviews: None

Activity Attributes: None



Grantee Activity Number: INF_SMID_LMI_20-065-103-C278_Seadrift_PF

Activity Title: Public Facilities

Activity Type:

Rehabilitation/reconstruction of public facilities

Project Number:

0006

Projected Start Date:

03/09/2020

Project Draw Block by HUD:

Not Blocked

Activity Draw Block by HUD:

Not Blocked

Block Drawdown By Grantee:

Not Blocked

National Objective:

Low/Mod: Benefit to low- and moderate-income persons/families

Activity Status:

Under Way

Project Title:

Local Infrastructure Program

Projected End Date:

05/31/2022

Project Draw Block Date by HUD:

08/18/2024 by Denise Hall

Activity Draw Block Date by HUD:

08/18/2024 by Denise Hall

Total Budget:

Grant Number Total Budget Most Impacted and Distressed Budget

B-17-DM-48-0001 \$ 952,612.37 \$ 0.00 B-18-DP-48-0001 \$ 0.00 \$ 0.00

<u>Total:</u> **\$ 952,612.37 \$ 0.00**

Other Funds: \$ 0.00

Total: \$ 952,612.37

Benefit Report Type:

Area Benefit (Census)

Proposed Beneficiaries Total Low Mod Low/Mod%

of Persons 3070 1740 56.68

Proposed Accomplishments Total

of Elevated Structures

of public facilities 6

LMI%: 34.94



Proposed budgets for organizations carrying out Activity:

Responsible Organization

Organization Type

Proposed Budget

Seadrift Unknown \$952,612.37

Location Description:

Construction shall take place in the City of Seadrift at Bayfront Park Seawall, Bayfront Park Pier, Bayfront Park Restroom, Bayfront Park Shoreline, Municipal Harbor Mooring and Jetty, Seadrift Community Center and Seadrift Visitors Center. Fire Protection Facilities and Equipment - Seadrift Fire Station - 102 E. Dallas Avenue.

Activity Description:

The City of Seadrift shall reconstruct a damaged seawall by installing reinforced concrete panels, reinforced dead man and tiebacks, reinforced concrete cap, a reinforced concrete sidewalk, and a storm drainage system with associated street repair; reconstruct a pier by removing and replacing wooden light poles, supports, and pier pilings; reconstruct a park restroom by installing a foundation subgrade, pre-fab two-stall restroom facility, reinforced concrete ADA parking, sodding, pile foundation, and a retaining wall; install limestone rip-rap at the jetty and shoreline; install a turnaround; replace pilings and moorings; repair and backfill a bulkhead; install backfill and rip-rap; remove and replace wooden footbridge rail; install sodding and concrete erosion matt; install hurricane storm shutters; and complete associated appurtenances. Subrecipient shall install a generator and hurricane shutters and shall complete associated appurtenances. These activities will meet low to moderate income national objective.

national objective.	
Environmental Assessment	: UNDERWAY
Environmental Reviews:	None
Activity Attributes:	None
Activity Supporting Documents:	None



Grantee Activity Number: INF_SMID_LMI_20-065-103-C278_Seadrift_SF

Activity Title: Sewer Facilities

Activity Type:

Construction/reconstruction of water/sewer lines or systems

Project Number:

0006

Projected Start Date:

03/09/2020

Project Draw Block by HUD:

Not Blocked

Activity Draw Block by HUD:

Not Blocked

Block Drawdown By Grantee:

Not Blocked

National Objective:

Low/Mod: Benefit to low- and moderate-income persons/families

Activity Status:

Under Way

Project Title:

Local Infrastructure Program

Projected End Date:

05/31/2022

Project Draw Block Date by HUD:

08/18/2024 by Denise Hall

Activity Draw Block Date by HUD:

08/18/2024 by Denise Hall

Total Budget:

Grant Number Total Budget Most Impacted and Distressed Budget

B-17-DM-48-0001 \$ 27,137.50 \$ 0.00
B-18-DP-48-0001 \$ 0.00 \$ 0.00

Total: \$ 27,137.50 \$ 0.00

Other Funds: \$ 0.00

Total: \$ 27,137.50

Benefit Report Type:

Area Benefit (Census)

Proposed Beneficiaries Total Low Mod Low/Mod%

of Persons 1535 870 56.68

Proposed Accomplishments Total

of public facilities 9

LMI%: 34.94

Proposed budgets for organizations carrying out Activity:

Responsible Organization Organization Proposed Budget



Seadrift Unknown \$27,137.50

Location Description:

Construction shall take place in the City of Seadrift at Quick Connect #1 - Approx. 900 LF west of HWY 185, Quick Connect #2 - 203 Rose Street, Quick Connect #3 - 102 Grape Street, Quick Connect #4 - 301 Orange Street, Quick Connect #5 - 703 2nd Street, Quick Connect #6 - 701 S. 3rd Street, Quick Connect #7 - 211-101 Bay Avenue, Quick Connect #8 - 104 Maple Street and Quick Connect #9 - 1142 HWY 185.

Activity Description:

The City of Seadrift shall install generator quick-connect transfer switches, raise the control panel and rack above the base flood elevation, and complete associated appurtenances. These activities will meet low to moderate income national objective.

Environmental Assessment	: UNDERWAY		
Environmental Reviews:	None		
Activity Attributes:	None		
Activity Supporting Documents:		None	



Grantee Activity Number: INF SMID LMI 20-065-103-C278 Seadrift WF

Activity Title: Water Facilities

Activity Type:

Construction/reconstruction of water/sewer lines or systems

Project Number:

0006

Projected Start Date:

03/09/2020

Project Draw Block by HUD:

Not Blocked

Activity Draw Block by HUD:

Not Blocked

Block Drawdown By Grantee:

Not Blocked

National Objective:

Low/Mod: Benefit to low- and moderate-income persons/families

Activity Status:

Under Way

Project Title:

Local Infrastructure Program

Projected End Date:

05/31/2022

Project Draw Block Date by HUD:

08/18/2024 by Denise Hall

Activity Draw Block Date by HUD:

08/18/2024 by Denise Hall

Total Budget:

Total:

Grant Number Total Budget Most Impacted and Distressed Budget

B-17-DM-48-0001 \$ 558,521.13 \$ 0.00 B-18-DP-48-0001 \$ 0.00 \$ 0.00 \$ 558,521.13

Other Funds: \$ 0.00

Total: \$ 558,521.13

Benefit Report Type:

Area Benefit (Census)

Proposed Beneficiaries Total Mod Low Low/Mod%

\$ 0.00

of Persons 1535 870 56.68

Proposed Accomplishments Total

of public facilities 2

LMI%: 34.94

Proposed budgets for organizations carrying out Activity:

Responsible Organization Organization Type Proposed Budget



Seadrift Unknown \$558,521.13

Location Description:

Construction shall take place in the City of Seadrift at Water Storage Tanks - 102 Dallas Avenue.

Activity Description:

The City of Seadrift shall install two ground storage tanks, each with a capacity of 75,000 gallons of water, with ancillary piping and connections and shall complete associated appurtenances. These activities will meet low to moderate income national objective.

Environmental Assessment: UNDERWAY

Environmental Reviews: None

Activity Attributes: None



Grantee Activity Number: INF_SMID_LMI_20-065-104-

C279_WalkerCounty

Activity Title: Street Improvements

Activity Type:

Construction/reconstruction of streets

Project Number:

0006

Projected Start Date:

03/23/2020

Project Draw Block by HUD:

Not Blocked

Activity Draw Block by HUD:

Not Blocked

Block Drawdown By Grantee:

Not Blocked

National Objective:

Low/Mod: Benefit to low- and moderate-income persons/families

Activity Status:

Under Way

Project Title:

Local Infrastructure Program

Projected End Date:

05/30/2022

Project Draw Block Date by HUD:

08/18/2024 by Denise Hall

Activity Draw Block Date by HUD:

08/18/2024 by Denise Hall

Total Budget:

Grant Number Total Budget Most Impacted and Distressed Budget

B-17-DM-48-0001 \$ 4,352,483.72 \$ 0.00 B-18-DP-48-0001 \$ 0.00 \$ 0.00

<u>Total:</u> **\$ 4,352,483.72 \$ 0.00**

Other Funds: \$ 0.00

Total: \$ 4,352,483.72

Benefit Report Type:

Area Benefit (Census)

Proposed Beneficiaries Total Low Mod Low/Mod%

of Persons 561 371 66.13

Proposed Accomplishments

of Linear feet of Public Improvement

45700

LMI%: 39.99

Proposed budgets for organizations carrying out Activity:

Responsible Organization Organization Type Proposed Budget



Walker County Unknown \$4,352,483.72

Location Description:

Construction shall take place in Walker County at Oak Trail Road, Raintree Street, Roark Road, Whippoorwill Street, M. Williams Road, Williams Road, Wire Road Loop, Koonce Road, Plantation Road, Phelps Creek Drive, Phelps Slab Road, Harding Street and Southwood Drive.

Activity Description:

Walker County shall repair and reconstruct the driving surface, sub-grade, and road base by milling, applying asphalt, and striping of several streets with incidental repairs to roadside ditches and shall complete associated appurtenances. These activities will meet low to moderate income national objective.

Environmental Assessment	UNDERWAY		
Environmental Reviews:	None		
Activity Attributes:	None		
Activity Supporting Documents:		None	



Grantee Activity Number: INF_SMID_LMI_20-065-108-C295_Palacios

Activity Title: Street Improvements

Activity Type:

Construction/reconstruction of streets

Project Number:

0006

Projected Start Date:

04/09/2020

Project Draw Block by HUD:

Not Blocked

Activity Draw Block by HUD:

Not Blocked

Block Drawdown By Grantee:

Not Blocked

National Objective:

Low/Mod: Benefit to low- and moderate-income persons/families

Activity Status:

Under Way

Project Title:

Local Infrastructure Program

Projected End Date:

06/30/2022

Project Draw Block Date by HUD:

08/18/2024 by Denise Hall

Activity Draw Block Date by HUD:

08/18/2024 by Denise Hall

Total Budget:

Grant Number Total Budget Most Impacted and Distressed Budget

B-17-DM-48-0001 \$ 1,415,655.00 \$ 0.00 B-18-DP-48-0001 \$ 0.00 \$ 0.00

<u>Total:</u> **\$ 1,415,655.00 \$ 0.00**

Other Funds: \$ 0.00

Total: \$ 1,415,655.00

Benefit Report Type:

Area Benefit (Census)

Proposed Beneficiaries Total Low Mod Low/Mod%

Total

of Persons 227 124 54.63

Proposed Accomplishments

of Targeted Section 3 Labor Hours

of Section 3 Labor Hours

of Total Labor Hours

Activity funds eligible for DREF (Ike Only)

of Linear miles of Public Improvement

of Linear feet of Public Improvement 11840



Proposed budgets for organizations carrying out Activity:

Responsible Organization Organization Type Proposed Budget

Palacios Unknown \$ 1,415,655.00

Location Description:

Construction shall take place in the Clty of Palacios at Gray St., E. Matagorda Ave, Elizabeth Ave., Beecher Ave., E. Texas Ave., Harrison Street, State Hwy 35, East Austin Avenue and East University Avenue.

Activity Description:

The City of Palacios shall repair and reconstruct the driving surface, sub-grade, and road base by applying prime coat seal and asphalt; replace and install culverts, including driveway culverts and inlets; adjust manhole rings and covers; regrade roadside ditches; and complete associated appurtenances. These activities will meet low to moderate income national objective.

Environmental Assessment: UNDERWAY

Environmental Reviews: None

Activity Attributes: None



Grantee Activity Number: INF_SMID_LMI_20-065-111-C308_MilamCounty

Activity Title: Flood and Drainage Facilities

Activity Type:

Rehabilitation/reconstruction of a public improvement

Project Number:

0006

Projected Start Date:

04/08/2020

Project Draw Block by HUD:

Not Blocked

Activity Draw Block by HUD:

Not Blocked

Block Drawdown By Grantee:

Not Blocked

National Objective:

Low/Mod: Benefit to low- and moderate-income persons/families

Activity Status:

Under Way

Project Title:

Local Infrastructure Program

Projected End Date:

06/29/2022

Project Draw Block Date by HUD:

08/18/2024 by Denise Hall

Activity Draw Block Date by HUD:

08/18/2024 by Denise Hall

Total Budget:

Grant Number Total Budget Most Impacted and Distressed Budget

B-17-DM-48-0001 \$ 357,000.00 \$ 0.00 B-18-DP-48-0001 \$ 0.00 \$ 0.00

<u>Total:</u> **\$ 357,000.00 \$ 0.00**

Other Funds: \$ 0.00

Total: \$ 357,000.00

Benefit Report Type:

Area Benefit (Census)

Proposed Beneficiaries Total Low Mod Low/Mod%

of Persons 82 66 80.49

Proposed Accomplishments Total

of Elevated Structures

of Linear feet of Public Improvement 750

LMI%: 66.47



Proposed budgets for organizations carrying out Activity:

Responsible OrganizationOrganization TypeProposed BudgetMilam CountyUnknown\$ 357,000.00

Location Description:

Construction shall take place in Milam County at W. Bell Avenue and W. Davilla Avenue.

Activity Description:

Milam County shall replace current drainage culverts with new box culverts, concrete pipes, wingwalls, riprap, rock filter dams, and concrete paving and shall complete associated appurtenances. These activities will meet low to moderate income national objective.

Environmental Assessment: UNDERWAY

Environmental Reviews: None

Activity Attributes: None



Grantee Activity Number: INF_SMID_LMI_20-065-112-

C309 Waelder F&D

Activity Title: Flood and Drainage Facilities

Activity Type:

Rehabilitation/reconstruction of a public improvement

Project Number:

0006

Projected Start Date:

03/25/2020

Project Draw Block by HUD:

Not Blocked

Activity Draw Block by HUD:

Not Blocked

Block Drawdown By Grantee:

Not Blocked

National Objective:

Low/Mod: Benefit to low- and moderate-income persons/families

Activity Status:

Under Way

Project Title:

Local Infrastructure Program

Projected End Date:

06/30/2022

Project Draw Block Date by HUD:

08/18/2024 by Denise Hall

Activity Draw Block Date by HUD:

08/18/2024 by Denise Hall

Total Budget:

Grant Number Total Budget Most Impacted and Distressed Budget

B-17-DM-48-0001 \$ 387,000.00 \$ 0.00
B-18-DP-48-0001 \$ 0.00 \$ 0.00

Total: \$ 387,000.00 \$ 0.00

Other Funds: \$ 0.00

Total: \$ 387,000.00

Benefit Report Type:

Area Benefit (Census)

Proposed Beneficiaries Total Low Mod Low/Mod%

of Persons 827 732 88.51

Proposed Accomplishments

of Targeted Section 3 Labor Hours

of Section 3 Labor Hours

of Total Labor Hours

of Elevated Structures

Activity funds eligible for DREF (Ike Only)

Total



of cable feet of public utility

of Linear miles of Public Improvement

of Linear feet of Public Improvement 13940

LMI%: 49.66

Proposed budgets for organizations carrying out Activity:

Responsible Organization

Organization Type

Proposed Budget

Waelder, City of

Local Government

\$ 387,000.00

Location Description:

Construction shall take place in the City of Waelder at N 5th St, N Ave. C, N 4th St, N Ave. C, N 4th St, NW 3rd St, Avenue B, NW 2nd St, N Ave. D, North Side of NW 1st St, South Side of NW 1st St, S Railroad St, S. Ave B, Avenue C, South Side of S 1st St, North Side of S 1st St, South Side of Eleanor Roosevelt St, North Side of Eleanor Roosevelt St, Ralph Bunch St, N Ave. H, NE 2nd St, N 3rd St, East Side of Ave. G, West Side of Ave. G, South Side of N 4th St, North Side of N 4th St, Concrete Valley Drain 1 - 9, S 1st St Intersection, East Side of Ave. C, East Side of N. Ave. D, Avenue G Intersection, South Side of S Railroad St, East Side of NW 2nd St, North Side of N 5th St, South Side of N 5th St, East Side of Ave. G, North Side of N 3rd St.

Activity Description:

The City of Waelder shall enlarge, reshape, and regrade ditches throughout the city; install concrete valley drains and drainage piping; and complete associated appurtenances. These activities will meet low to moderate income national objective.

Environmental Assessment: UNDERWAY

Environmental Reviews: None

Activity Attributes: None



Grantee Activity Number: INF_SMID_LMI_20-065-112-C309_Waelder_SF

Activity Title: Sewer Facilities

Activity Type:

Construction/reconstruction of water/sewer lines or systems

Project Number:

0006

Projected Start Date:

03/25/2020

Project Draw Block by HUD:

Not Blocked

Activity Draw Block by HUD:

Not Blocked

Block Drawdown By Grantee:

Not Blocked

National Objective:

Low/Mod: Benefit to low- and moderate-income persons/families

Activity Status:

Under Way

Project Title:

Local Infrastructure Program

Projected End Date:

06/30/2022

Project Draw Block Date by HUD:

08/18/2024 by Denise Hall

Activity Draw Block Date by HUD:

08/18/2024 by Denise Hall

Total Budget:

Grant Number Total Budget Most Impacted and Distressed Budget

B-17-DM-48-0001 \$ 236,785.00 \$ 0.00
B-18-DP-48-0001 \$ 0.00 \$ 0.00

Total: \$ 236,785.00 \$ 0.00

Other Funds: \$ 0.00

Total: \$ 236,785.00

Benefit Report Type:

Area Benefit (Census)

Proposed Beneficiaries Total Low Mod Low/Mod%

of Persons 827 732 88.51

Proposed Accomplishments Total

of public facilities 7

LMI%: 49.66

Proposed budgets for organizations carrying out Activity:

Responsible Organization Organization Proposed Budget



Waelder, City of Local Government \$236,785.00

Location Description:

Construction shall take place in the City of Waedler at Wastewater Treatment Plant, Ralph Bunch Lift Station, Hwy 90 East Lift Station, FM 1680 Lift Station, Park Lift Station, Government Housing Lift Station and CR 141 Lift Station.

Activity Description:

The City of Waelder shall install a permanent generator at the wastewater treatment plant, install manual transfer switches at lift stations throughout the city, and complete associated appurtenances. These activities will meet low to moderate income national objective.

Environmental Assessment: UNDERWAY

Environmental Reviews: None

Activity Attributes: None



Grantee Activity Number: INF_SMID_LMI_20-065-123-

C430_MatagordaCounty_F&D

Activity Title: Flood and Drainage Facilities

Activity Type:

Rehabilitation/reconstruction of a public improvement

Project Number:

0006

Projected Start Date:

06/10/2020

Project Draw Block by HUD:

Not Blocked

Activity Draw Block by HUD:

Not Blocked

Block Drawdown By Grantee:

Not Blocked

National Objective:

Low/Mod: Benefit to low- and moderate-income persons/families

Activity Status:

Under Way

Project Title:

Local Infrastructure Program

Projected End Date:

08/31/2022

Project Draw Block Date by HUD:

08/18/2024 by Denise Hall

Activity Draw Block Date by HUD:

08/18/2024 by Denise Hall

Total Budget:

Grant Number Total Budget Most Impacted and Distressed Budget

B-17-DM-48-0001 \$ 2,781,445.00 \$ 0.00 B-18-DP-48-0001 \$ 0.00 \$ 0.00

<u>Total:</u> **\$ 2,781,445.00**

Other Funds: \$ 0.00

Total: \$ 2,781,445.00

Benefit Report Type:

Area Benefit (Census)

Proposed Beneficiaries Total Low Mod Low/Mod%

\$ 0.00

of Persons 791 448 56.64

Proposed Accomplishments Total

of Elevated Structures

of Linear feet of Public Improvement 47403

LMI%: 41.68



Proposed budgets for organizations carrying out Activity:

Responsible Organization

Organization Type

Proposed Budget

Matagorda County

Unknown

\$ 2,781,445.00

Location Description:

Construction shall take place in Matagorda county in the City of Van Vleck at MLK Avenue, 2nd Street, 3rd Street, 4th Street, 5th Street, 6th Street, 7th Street, 8th Street, Avenue At, Avenue B, Avenue C, Avenue D, Avenue E, Avenue F and Avenue G. And the City of Matagorda at Pumping Station #1 - #3.

Activity Description:

Matagorda County shall regrade ditches, install concrete culverts, pre-cast concrete inlet, stabilize roadway, reclaim asphalt roadway, and complete all associated appurtenances. And install ductile iron pipe, ductile iron discharge pipe, fill, concrete pads and a concrete structure for 3 pumping stations and shall complete all associated appurtenances. These activities will meet low to moderate income national objective.

to moderate income national objective.	ations and snail complete all associated appurtenances. These activities will meet low
Environmental Assessment:	UNDERWAY
Environmental Reviews:	None
Activity Attributes: N	one
Activity Supporting Documents:	None



Grantee Activity Number: INF_SMID_LMI_20-065-123-

C430_MatagordaCounty_SF

Activity Title: Sewer Facilities

Activity Type:

Construction/reconstruction of water/sewer lines or systems

Project Number:

0006

Projected Start Date:

06/10/2020

Project Draw Block by HUD:

Not Blocked

Activity Draw Block by HUD:

Not Blocked

Block Drawdown By Grantee:

Not Blocked

National Objective:

Low/Mod: Benefit to low- and moderate-income persons/families

Activity Status:

Under Way

Project Title:

Local Infrastructure Program

Projected End Date:

08/31/2022

Project Draw Block Date by HUD:

08/18/2024 by Denise Hall

Activity Draw Block Date by HUD:

08/18/2024 by Denise Hall

Total Budget:

Grant Number Total Budget Most Impacted and Distressed Budget

B-17-DM-48-0001 \$ 1,582,365.00 \$ 0.00
B-18-DP-48-0001 \$ 0.00 \$ 0.00

Total: \$ 1,582,365.00 \$ 0.00

Other Funds: \$ 0.00

Total: \$ 1,582,365.00

Benefit Report Type:

Area Benefit (Census)

Proposed Beneficiaries Total Low Mod Low/Mod%

of Persons 1636 1155 70.60

Proposed AccomplishmentsTotal# of Linear feet of Public Improvement15973# of public facilities3

LMI%: 45.9



Proposed budgets for organizations carrying out Activity:

Responsible Organization

Organization Type

Proposed Budget

Matagorda County

Unknown

\$ 1,582,365.00

Location Description:

Construction shall take place in Matagorda County at the City of Markham at Sewer Main 2nd Street, the City of Blessing at Blessing WWTP, 9th Street Pump Station, 6th Street, Mulberry Street, Hickory Street, 11th Street, Live Oak Street, Avenue C, Cottonwood Street, 9th Street, Cypress Street Elm Street, 9th Street and in the City of Midfield at WWTP Generator.

Activity Description:

Matagorda County shall rehabilitate existing sewer main lines, manholes, and service connections and shall complete all associated appurtenances. Subrecipient shall rehabilitate a berm by reshaping and installing off-site borrowed material, concrete anti-erosion blocks, and by-pass pumping and performing required site work; shall install a generator and concrete slab at a pump station; and shall complete all associated appurtenances. Subrecipient shall install a generator and concrete slab and shall complete all associated appurtenances. These activities will meet low to moderate income national objective.

Environmental Assessment	: UNDERWAY		
Environmental Reviews:	None		
Activity Attributes:	None		
Activity Supporting Documents:		None	



Grantee Activity Number: INF_SMID_LMI_20-065-123-

C430_MatagordaCounty_WF

Activity Title: Water Facilities

Activity Type:

Construction/reconstruction of water/sewer lines or systems

Project Number:

0006

Projected Start Date:

06/10/2020

Project Draw Block by HUD:

Not Blocked

Activity Draw Block by HUD:

Not Blocked

Block Drawdown By Grantee:

Not Blocked

National Objective:

Low/Mod: Benefit to low- and moderate-income persons/families

Activity Status:

Under Way

Project Title:

Local Infrastructure Program

Projected End Date:

08/31/2022

Project Draw Block Date by HUD:

08/18/2024 by Denise Hall

Activity Draw Block Date by HUD:

08/18/2024 by Denise Hall

Total Budget:

Grant Number Total Budget Most Impacted and Distressed Budget

B-17-DM-48-0001 \$ 489,130.00 \$ 0.00
B-18-DP-48-0001 \$ 0.00 \$ 0.00

Total: \$ 489,130.00 \$ 0.00

Other Funds: \$ 0.00

Total: \$ 489,130.00

Benefit Report Type:

Area Benefit (Census)

Proposed Beneficiaries Total Low Mod Low/Mod%

of Persons 1615 1139 70.53

Proposed Accomplishments

of public facilities

5

LMI%: 32.65

Proposed budgets for organizations carrying out Activity:



Matagorda County Unknown \$489,130.00

Location Description:

Construction shall take place in Matagorda County at the City of Blessing at Water Plant #1 and #2, the City of Matagorda at Water Plant #1 and #2 and the City of Midfield Water Plant.

Activity Description:

Matagorda County shall install generators and concrete pads and shall complete all associated appurtenances. These activities will meet low to moderate income national objective.

Environmental Assessment: UNDERWAY

Environmental Reviews: None

Activity Attributes: None



Grantee Activity Number: INF_SMID_LMI_20-065-139-

C527 BastropCounty F&D

Activity Title: Flood and Drainage

Activity Type:

Rehabilitation/reconstruction of a public improvement

Project Number:

0006

Projected Start Date:

06/29/2020

Project Draw Block by HUD:

Not Blocked

Activity Draw Block by HUD:

Not Blocked

Block Drawdown By Grantee:

Not Blocked

National Objective:

Low/Mod: Benefit to low- and moderate-income persons/families

Activity Status:

Under Way

Project Title:

Local Infrastructure Program

Projected End Date:

09/29/2022

Project Draw Block Date by HUD:

08/18/2024 by Denise Hall

Activity Draw Block Date by HUD:

08/18/2024 by Denise Hall

Total Budget:

Grant Number Total Budget Most Impacted and Distressed Budget

B-17-DM-48-0001 \$ 448,081.56 \$ 0.00
B-18-DP-48-0001 \$ 0.00 \$ 0.00

Total: \$ 448,081.56 \$ 0.00

Other Funds: \$ 0.00

Total: \$ 448,081.56

Benefit Report Type:

Area Benefit (Census)

Proposed Beneficiaries Total Low Mod Low/Mod%

of Persons 8420 5095 60.51

Proposed Accomplishments Total

of Elevated Structures

of Linear feet of Public Improvement 1223

LMI%: 54.75



Proposed budgets for organizations carrying out Activity:

Responsible Organization

Organization Type

Proposed Budget

Bastrop County

Local Government

\$ 448,081.56

Location Description:

Construction shall take place in Bastrop County at Cardinal Loop (FEMA PW 5188), Saegert Road (FEMA PW 5190), Caldwell Road and Green Valley Road.

Activity Description:

Bastrop County shall install new storm sewer pipe; replace storm sewer culverts; regrade roadside ditches; install outfall ditches and inlet boxes; install a bridge structure; provide fill and embankment work, topsoil, and associated pavement repair; and complete associated appurtenances. These activities will meet low to moderate income national objective.

Environmental Assessment: UNDERWAY

Environmental Reviews: None

Activity Attributes: None



Grantee Activity Number: INF_SMID_NA_20-065-021-

C076 SabineCounty

Activity Title: Infrastructure Planning Study

Activity Type: Activity Status:

Planning Under Way

Project Number: Project Title:

0006 Local Infrastructure Program

Projected Start Date: Projected End Date:

12/19/2019 01/30/2022

Project Draw Block by HUD: Project Draw Block Date by HUD:

Not Blocked 08/18/2024 by Denise Hall

Activity Draw Block by HUD: Activity Draw Block Date by HUD:

Not Blocked 08/18/2024 by Denise Hall

Block Drawdown By Grantee:

Not Blocked

National Objective:

Not Applicable (for Planning/Administration or Unprogrammed Funds only)

Total Budget:

Grant Number Total Budget Most Impacted and Distressed Budget

B-17-DM-48-0001 \$ 160,124.00 \$ 0.00
B-18-DP-48-0001 \$ 0.00 \$ 0.00

Total: \$ 160,124.00 \$ 0.00

Other Funds: \$ 0.00

Total: \$ 160,124.00

Benefit Report Type:

Area Benefit (Census)

Proposed Beneficiaries Total Low Mod Low/Mod%

of Persons 10355 5375 51.91

Proposed Accomplishments
of Plans or Planning Products

1

LMI%: 41.54

Proposed budgets for organizations carrying out Activity:

Responsible Organization Organization Proposed Budget



Sabine County Unknown \$160,124.00

Location Description:

Activities shall take place throughout Sabine County. Zip Codes 75930, 75931, 75947, 75948, 75959 and 75968.

Activity Description:

Sabine County will conduct an Infrastructure Hydrologic and Hydraulic evaluation of crossings that frequently flood throughout the county to address future flood and drainage issues and help reduce the impact of future flooding. The study will include data collection, determination of peak discharges at the identified crossings, development of hydraulic models, and determination of proposed improvements at designated locations.

Environmental Assessment:	UNDERWAY		
Environmental Reviews:	None		
Activity Attributes:	lone		
Activity Supporting Documents:		None	



Grantee Activity Number: INF SMID NA 20-065-139-

C527 BastropCounty PLAN

Activity Title: Planning Study

Activity Type:

Planning

Project Number:

0006

Projected Start Date:

06/29/2020

Project Draw Block by HUD:

Not Blocked

Activity Draw Block by HUD:

Not Blocked

Block Drawdown By Grantee:

Not Blocked

National Objective:

Not Applicable (for Planning/Administration or Unprogrammed

Funds only)

Activity Status:

Under Way

Project Title:

Local Infrastructure Program

Projected End Date:

09/29/2022

Project Draw Block Date by HUD:

08/18/2024 by Denise Hall

Activity Draw Block Date by HUD:

08/18/2024 by Denise Hall

Total Budget:

Most Impacted and Distressed Budget Grant Number Total Budget

B-17-DM-48-0001 \$ 96,078.40 \$ 0.00 B-18-DP-48-0001 \$ 0.00 \$ 0.00 Total: \$ 96,078.40 \$ 0.00

Other Funds: \$ 0.00

Total: \$ 96,078.40

Benefit Report Type:

Area Benefit (Census)

Proposed Beneficiaries Total Mod Low Low/Mod%

of Persons 0.0

Proposed Accomplishments Total

of community engagement meetings/events

of Plans or Planning Products

Activity funds eligible for DREF (Ike Only)

LMI%: 47.3



Proposed budgets for organizations carrying out Activity:

Responsible Organization Type Proposed Budget

Bastrop County Local Government \$ 96,078.40

Location Description:

Activities shall take place at Alum Creek Study - Watershed Between City of Bastrop and City of Smithville.

Activity Description:

Bastrop County will conduct a Planning Study of an inundated area affected by Hurricane Harvey. The County will utilize the information gained to construct improvements to reduce risk and loss.

Environmental Assessment: UNDERWAY

Environmental Reviews: None

Activity Attributes: None



Grantee Activity Number: INF_SMID_UN_20-065-047-C139_Gonzales

Activity Title: Water Facilities

Activity Type:

Construction/reconstruction of water/sewer lines or systems

Project Number:

0006

Projected Start Date:

01/24/2020

Project Draw Block by HUD:

Not Blocked

Activity Draw Block by HUD:

Not Blocked

Block Drawdown By Grantee:

Not Blocked

National Objective:

Urgent Need: A community development need having a particular urgency because existing conditions pose a serious and immediate threat to the health and welfare of the community

Activity Status:

Under Way

Project Title:

Local Infrastructure Program

Projected End Date:

01/31/2023

Project Draw Block Date by HUD:

08/18/2024 by Denise Hall

Activity Draw Block Date by HUD:

08/18/2024 by Denise Hall

Total Budget:

Grant Number Total Budget Most Impacted and Distressed Budget

B-17-DM-48-0001 \$ 167,160.75 \$ 0.00
B-18-DP-48-0001 \$ 0.00 \$ 0.00

Total: \$ 167,160.75 \$ 0.00

Other Funds: \$ 0.00

Total: \$ 167,160.75

Benefit Report Type:

Area Benefit (Census)

Proposed Beneficiaries Total Low Mod Low/Mod%

of Persons 3420 0.00

Proposed Accomplishments

of Targeted Section 3 Labor Hours

of Section 3 Labor Hours

of Total Labor Hours

Activity funds eligible for DREF (Ike Only)

of Linear miles of Public Improvement

Total



of Linear feet of Public Improvement

of public facilities 2

LMI%: 47.11

Proposed budgets for organizations carrying out Activity:

Responsible Organization Organization Type Proposed Budget

Gonzales County Local Government \$ 167,160.75

Location Description:

Construction shall take place in Gonzales County at Gonzales, Texas 8523 State Hwy 97 E and Bebe, Texas 9459 State Hwy 97 E.

Activity Description:

Gonzales County shall install a permanently mounted back-up power generator and complete associated appurtenances. These activities will meet the urgent need national objective.

Environmental Assessment: UNDERWAY

Environmental Reviews: None

Activity Attributes: None



Grantee Activity Number: INF_SMID_UN_20-065-064-

C182 CalhounCounty PF

Activity Title: Public Facilities

Activity Type:

Rehabilitation/reconstruction of public facilities

Project Number:

0006

Projected Start Date:

01/21/2020

Project Draw Block by HUD:

Not Blocked

Activity Draw Block by HUD:

Not Blocked

Block Drawdown By Grantee:

Not Blocked

National Objective:

Urgent Need: A community development need having a particular urgency because existing conditions pose a serious and immediate

threat to the health and welfare of the community

Activity Status:

Under Way

Project Title:

Local Infrastructure Program

Projected End Date:

04/30/2022

Project Draw Block Date by HUD:

08/18/2024 by Denise Hall

Activity Draw Block Date by HUD:

08/18/2024 by Denise Hall

Total Budget:

Grant Number Total Budget Most Impacted and Distressed Budget

B-17-DM-48-0001 \$ 1,589,688.50 \$ 0.00 B-18-DP-48-0001 \$ 0.00 \$ 0.00

<u>Total:</u> **\$ 1,589,688.50 \$ 0.00**

Other Funds: \$ 0.00

Total: \$ 1,589,688.50

Benefit Report Type:

Area Benefit (Census)

Proposed Beneficiaries Total Low Mod Low/Mod%

of Persons 21405 0.00

Proposed Accomplishments Total

of public facilities 4

LMI%: 39.65



Responsible Organization

Organization Type

Proposed Budget

CALHOUN COUNTY

Local Government

\$ 1,589,688.50

Location Description:

Construction shall take place in Calhoun County at the Calhoun County Courthouse Control Center, Port Lavaca Radio Tower, Port O'Connor Radio Tower and Union Carbide Radio Tower.

Activity Description:

Calhoun County shall install a specialized repeater system at the county¿s Radio Towers, install equipment at the command and control center, and complete associated appurtenances. These activities will meet the urgent need national objective.

Environmental Assessment: UNDERWAY

Environmental Reviews: None

Activity Attributes: None



Grantee Activity Number: INF_SMID_UN_20-065-065-C184_AustinCounty

Activity Title: Street Improvements

Activity Type:

Construction/reconstruction of streets

Project Number:

0006

Projected Start Date:

01/13/2020

Project Draw Block by HUD:

Not Blocked

Activity Draw Block by HUD:

Not Blocked

Block Drawdown By Grantee:

Not Blocked

National Objective:

Urgent Need: A community development need having a particular urgency because existing conditions pose a serious and immediate threat to the health and welfare of the community

Local In

Local Infrastructure Program

Activity Status:

Project Title:

Projected End Date:

04/07/2022

Under Way

Project Draw Block Date by HUD:

08/18/2024 by Denise Hall

Activity Draw Block Date by HUD:

08/18/2024 by Denise Hall

Total Budget:

Grant Number Total Budget Most Impacted and Distressed Budget

B-17-DM-48-0001 \$ 1,095,199.00 \$ 0.00 B-18-DP-48-0001 \$ 0.00 \$ 0.00

<u>Total:</u> **\$1,095,199.00 \$0.00**

Other Funds: \$ 0.00

Total: \$ 1,095,199.00

Benefit Report Type:

Area Benefit (Census)

Proposed BeneficiariesTotalLowModLow/Mod%# of Persons280.00

LMI%: 61.95

Proposed budgets for organizations carrying out Activity:

Responsible Organization Organization Type Proposed Budget



Austin County Local Government \$1,095,199.00

Location Description:

Construction shall take place in Austin County at Svoboda Bridge and Ives Creek Bridge.

Activity Description:

Austin County shall conduct roadway improvements by reconstructing the driving surface, subgrade, and road base by milling, applying asphalt, and striping of several streets and shall complete associated appurtenances. Subrecipient shall also replace and install concrete bridges with slope paving and rip rap and complete associated appurtenances. These activities will meet the urgent need national objective.

Environmental Assessment	: UNDERWAY		
Environmental Reviews:	None		
Activity Attributes:	None		
Activity Supporting Documents:		None	



Grantee Activity Number: INF SMID UN 20-065-096-

C267_JacksonCounty

Activity Title: Street Improvements

Activity Type:

Construction/reconstruction of streets

Project Number:

0006

Projected Start Date:

03/04/2020

Project Draw Block by HUD:

Not Blocked

Activity Draw Block by HUD:

Not Blocked

Block Drawdown By Grantee:

Not Blocked

National Objective:

Urgent Need: A community development need having a particular urgency because existing conditions pose a serious and immediate threat to the health and welfare of the community

Activity Status:

Under Way

Project Title:

Local Infrastructure Program

Projected End Date:

05/31/2022

Project Draw Block Date by HUD:

08/18/2024 by Denise Hall

Activity Draw Block Date by HUD:

08/18/2024 by Denise Hall

Total Budget:

Grant Number Total Budget Most Impacted and Distressed Budget

B-17-DM-48-0001 \$ 252,332.48 \$ 0.00 B-18-DP-48-0001 \$ 0.00 \$ 0.00

<u>Total:</u> **\$ 252,332.48**

Other Funds: \$ 0.00

Total: \$ 252,332.48

Benefit Report Type:

Area Benefit (Census)

Proposed Beneficiaries Total Low Mod Low/Mod%

\$ 0.00

of Persons 44 0.00

Proposed Accomplishments

of Targeted Section 3 Labor Hours

of Section 3 Labor Hours

of Total Labor Hours

Activity funds eligible for DREF (Ike Only)

Total



of Linear miles of Public Improvement

of Linear feet of Public Improvement 8400

LMI%: 32.62

Proposed budgets for organizations carrying out Activity:

Responsible Organization

Organization Type

Proposed Budget

Jackson, County of

Local Government

\$ 252,332.48

Location Description:

Construction shall take place in Jackson County at CR 307 Road Improvement and CR 311 Road Improvement.

Activity Description:

Jackson County shall repair and reconstruct the driving surface, sub-grade, and road base; conduct ditch excavation and grading; install culverts; and complete all associated appurtenances. These activities will meet the urgent need national objective.

Environmental Assessment: UNDERWAY

Environmental Reviews: None

Activity Attributes: None



Grantee Activity Number: INF SMID UN 20-065-099-

C271 GoliadCounty PF

Activity Title: Public Facilities

Activity Type:

Rehabilitation/reconstruction of public facilities

Project Number:

0006

Projected Start Date:

03/04/2020

Project Draw Block by HUD:

Not Blocked

Activity Draw Block by HUD:

Not Blocked

Block Drawdown By Grantee:

Not Blocked

National Objective:

Urgent Need: A community development need having a particular urgency because existing conditions pose a serious and immediate

threat to the health and welfare of the community

Activity Status:

Under Way

Project Title:

Local Infrastructure Program

Projected End Date:

05/31/2022

Project Draw Block Date by HUD:

08/18/2024 by Denise Hall

Activity Draw Block Date by HUD:

08/18/2024 by Denise Hall

Total Budget:

Total:

Grant Number Total Budget Most Impacted and Distressed Budget

B-17-DM-48-0001 \$ 209,561.91 \$ 0.00 B-18-DP-48-0001 \$ 0.00 \$ 0.00 \$ 209,561.91

Other Funds: \$ 0.00

Total: \$ 209,561.91

Benefit Report Type:

Area Benefit (Census)

Proposed Beneficiaries Total Mod Low/Mod% Low

\$ 0.00

of Persons 7305 0.00

Proposed Accomplishments Total

of public facilities 1

LMI%: 30.93



Responsible Organization

Organization Type

Proposed Budget

Goliad, County of

Local Government

\$ 209,561.91

Location Description:

Construction will take place in Goliad County at Goliad County Emergency Shelter.

Activity Description:

Goliad County shall replace damaged flooring, upgrade bathrooms to be ADA compliant, install new plumbing and fixtures, install a new generator, and complete associated appurtenances. These activities will meet the urgent need national objective.

Environmental Assessment: UNDERWAY

Environmental Reviews: None

Activity Attributes: None



Grantee Activity Number: INF SMID UN 20-065-104-

C279_WalkerCounty

Activity Title: Street Improvements

Activity Type:

Construction/reconstruction of streets

Project Number:

0006

Projected Start Date:

03/24/2020

Project Draw Block by HUD:

Not Blocked

Activity Draw Block by HUD:

Not Blocked

Block Drawdown By Grantee:

Not Blocked

National Objective:

Urgent Need: A community development need having a particular urgency because existing conditions pose a serious and immediate

threat to the health and welfare of the community

Activity Status:

Under Way

Project Title:

Local Infrastructure Program

Projected End Date:

05/31/2022

Project Draw Block Date by HUD:

08/18/2024 by Denise Hall

Activity Draw Block Date by HUD:

08/18/2024 by Denise Hall

Total Budget:

Grant Number Total Budget Most Impacted and Distressed Budget

B-17-DM-48-0001 \$ 82,506.20 \$ 0.00 B-18-DP-48-0001 \$ 0.00 \$ 0.00

<u>Total:</u> **\$82,506.20**

Other Funds: \$ 0.00

Total: \$ 82,506.20

Benefit Report Type:

Area Benefit (Census)

Proposed Beneficiaries Total Low Mod Low/Mod%

\$ 0.00

of Persons 7 0.00

Proposed Accomplishments

of Linear feet of Public Improvement

1600

LMI%: 36.19



Responsible Organization Type Proposed Budget

Walker County Unknown \$82,506.20

Location Description:

Construction shall take place in Walker County at Mike Slott Road.

Activity Description:

Walker County shall repair and reconstruct the driving surface, sub-grade, and road base by milling, applying asphalt, and striping of several streets with incidental repairs to roadside ditches and shall complete associated appurtenances. These activities will meet the urgent need national objective.

Environmental Assessment: UNDERWAY

Environmental Reviews: None

Activity Attributes: None



Grantee Activity Number: INF_SMID_UN_20-065-104-

C279 WalkerCounty F&D

Activity Title: Flood and Drainage Facilities

Activity Type:

Rehabilitation/reconstruction of a public improvement

Project Number:

0006

Projected Start Date:

03/24/2020

Project Draw Block by HUD:

Not Blocked

Activity Draw Block by HUD:

Not Blocked

Block Drawdown By Grantee:

Not Blocked

National Objective:

Urgent Need: A community development need having a particular urgency because existing conditions pose a serious and immediate

threat to the health and welfare of the community

Activity Status:

Under Way

Project Title:

Local Infrastructure Program

Projected End Date:

05/31/2022

Project Draw Block Date by HUD:

08/18/2024 by Denise Hall

Activity Draw Block Date by HUD:

08/18/2024 by Denise Hall

Total Budget:

Grant Number Total Budget Most Impacted and Distressed Budget

B-17-DM-48-0001 \$ 12,605.08 \$ 0.00
B-18-DP-48-0001 \$ 0.00 \$ 0.00

Total: \$ 12,605.08 \$ 0.00

Other Funds: \$ 0.00

Total: \$ 12,605.08

Benefit Report Type:

Area Benefit (Census)

Proposed Beneficiaries Total Low Mod Low/Mod%

of Persons 4418 0.00

LMI%: 54.71

Proposed budgets for organizations carrying out Activity:

Responsible Organization Organization Proposed Budget



Walker County Unknown \$12,605.08

Location Description:

Construction shall take place in Walker County at Bedias Flood Gauge.

Activity Description:

Walker County shall install 1 flood gauge at the FM 247 Bridge for flood awareness. These activities will meet the urgent need national objective.

Environmental Assessment: UNDERWAY

Environmental Reviews: None

Activity Attributes: None



Grantee Activity Number: INF_SMID_UN_20-065-111-C308_MilamCounty

Activity Title: Street Improvements

Activity Type:

Construction/reconstruction of streets

Project Number:

0006

Projected Start Date:

04/08/2020

Project Draw Block by HUD:

Not Blocked

Activity Draw Block by HUD:

Not Blocked

Block Drawdown By Grantee:

Not Blocked

National Objective:

Urgent Need: A community development need having a particular urgency because existing conditions pose a serious and immediate threat to the health and welfare of the community

Activity Status:

Under Way

Project Title:

Local Infrastructure Program

Projected End Date:

06/29/2022

Project Draw Block Date by HUD:

08/18/2024 by Denise Hall

Activity Draw Block Date by HUD:

08/18/2024 by Denise Hall

Total Budget:

Grant Number Total Budget Most Impacted and Distressed Budget

B-17-DM-48-0001 \$ 153,000.00 \$ 0.00
B-18-DP-48-0001 \$ 0.00 \$ 0.00

Total: \$ 153,000.00 \$ 0.00

Other Funds: \$ 0.00

Total: \$ 153,000.00

Benefit Report Type:

Area Benefit (Census)

Proposed Beneficiaries Total Low Mod Low/Mod%

of Persons 1815 545 30.03

Proposed Accomplishments

of Linear feet of Public Improvement

1500

LMI%: 35.94



Responsible OrganizationOrganization TypeProposed BudgetMilam CountyUnknown\$ 153,000.00

Location Description:

Construction shall take place in Milam County at Brushy Slough Bridge.

Activity Description:

Milam County shall remove damaged bridge, relocate and reconstruct a new bridge with associated road improvements, and complete associated appurtenances. These activities will meet the urgent need national objective.

Environmental Assessment: UNDERWAY

Environmental Reviews: None

Activity Attributes: None



Grantee Activity Number: INF_SMID_UN_20-065-116-C377_Anderson

Activity Title: Flood and Drainage Facilities

Activity Type:

Rehabilitation/reconstruction of a public improvement

Project Number:

0006

Projected Start Date:

06/17/2020

Project Draw Block by HUD:

Not Blocked

Activity Draw Block by HUD:

Not Blocked

Block Drawdown By Grantee:

Not Blocked

National Objective:

Urgent Need: A community development need having a particular urgency because existing conditions pose a serious and immediate

threat to the health and welfare of the community

Activity Status:

Under Way

Project Title:

Local Infrastructure Program

Projected End Date:

08/31/2022

Project Draw Block Date by HUD:

08/18/2024 by Denise Hall

Activity Draw Block Date by HUD:

08/18/2024 by Denise Hall

Total Budget:

Grant Number Total Budget Most Impacted and Distressed Budget

B-17-DM-48-0001 \$ 167,996.39 \$ 0.00
B-18-DP-48-0001 \$ 0.00 \$ 0.00

Total: \$ 167,996.39 \$ 0.00

Other Funds: \$ 0.00

Total: \$ 167,996.39

Benefit Report Type:

Area Benefit (Census)

Proposed Beneficiaries Total Low Mod Low/Mod%

of Persons 302 0.00

Proposed Accomplishments

of Targeted Section 3 Labor Hours

of Section 3 Labor Hours

of Total Labor Hours

of Elevated Structures

Activity funds eligible for DREF (Ike Only)

Total



of cable feet of public utility

of Linear miles of Public Improvement

of Linear feet of Public Improvement

41.12

Proposed budgets for organizations carrying out Activity:

Responsible Organization

Organization Type

Proposed Budget

Anderson, City Of

Local Government

500

\$ 167,996.39

Location Description:

Construction shall take place in the City of Anderson at West Johnson Street, Cedar Lane and Fanthrop Street.

Activity Description:

The City of Anderson shall install concrete headwalls and culverts and regrade ditches and channel, with associated pavement repair, and complete associated appurtenances. These activities will meet the urgent need national objective.

Environmental Assessment: UNDERWAY

Environmental Reviews: None

Activity Attributes: None



Grantee Activity Number: INF SMID UN 20-065-122-

C426_LavacaCounty

Activity Title: Street Improvements

Activity Type:

Construction/reconstruction of streets

Project Number:

0006

Projected Start Date:

08/05/2020

Project Draw Block by HUD:

Not Blocked

Activity Draw Block by HUD:

Not Blocked

Block Drawdown By Grantee:

Not Blocked

National Objective:

Urgent Need: A community development need having a particular urgency because existing conditions pose a serious and immediate

threat to the health and welfare of the community

Activity Status:

Under Way

Project Title:

Local Infrastructure Program

Projected End Date:

08/30/2022

Project Draw Block Date by HUD:

08/18/2024 by Denise Hall

Activity Draw Block Date by HUD:

08/18/2024 by Denise Hall

Total Budget:

Grant Number Total Budget Most Impacted and Distressed Budget

B-17-DM-48-0001 \$ 400,454.00 \$ 0.00 B-18-DP-48-0001 \$ 0.00 \$ 0.00

<u>Total:</u> <u>\$ 400,454.00</u>

Other Funds: \$ 0.00

Total: \$ 400,454.00

Benefit Report Type:

Area Benefit (Census)

Proposed Beneficiaries Total Low Mod Low/Mod%

\$ 0.00

of Persons 186 0.00

Proposed Accomplishments

of Linear feet of Public Improvement

24316

LMI%: 31.5



Responsible Organization

Organization Type

Proposed Budget

Lavaca, County Of

Local Government

\$ 400,454.00

Location Description:

Construction shall take place in Lavaca County at Lavaca County Precinct 1 County Road # 146, Lavaca County Precinct 2 County Road # 288, Lavaca County Precinct 2 County Road # 289, Lavaca County Precinct 3 County Road # 339 and Lavaca County Precinct 4 County Road # 419.

Activity Description:

Lavaca County shall repair and reconstruct the driving surface, sub-grade, and road base by excavating eroded areas, applying and compacting base materials, applying tack coat and asphalt, with incidental repairs to roadside ditches and shall complete all associated appurtenances. These activities will meet the urgent need national objective.

Environmental Assessment	: UNDERWAY		
Environmental Reviews:	None		
Activity Attributes:	None		
Activity Supporting Documents:		None	



Grantee Activity Number: INF SMID UN 20-065-123-

C430 MatagordaCounty SF

Activity Title: Sewer Facilities

Activity Type:

Construction/reconstruction of water/sewer lines or systems

Project Number:

0006

Projected Start Date:

06/10/2020

Project Draw Block by HUD:

Not Blocked

Activity Draw Block by HUD:

Not Blocked

Block Drawdown By Grantee:

Not Blocked

National Objective:

Urgent Need: A community development need having a particular urgency because existing conditions pose a serious and immediate

threat to the health and welfare of the community

Activity Status:

Under Way

Project Title:

Local Infrastructure Program

Projected End Date:

08/31/2022

Project Draw Block Date by HUD:

08/18/2024 by Denise Hall

Activity Draw Block Date by HUD:

08/18/2024 by Denise Hall

Total Budget:

Grant Number Total Budget Most Impacted and Distressed Budget

B-17-DM-48-0001 \$ 722,184.00 \$ 0.00 B-18-DP-48-0001 \$ 0.00 \$ 0.00 \$ 722,184.00 Total: \$ 0.00

Other Funds: \$ 0.00

Total: \$ 722,184.00

Benefit Report Type:

Area Benefit (Census)

Proposed Beneficiaries Total Mod Low/Mod% Low

of Persons 2117 0.00

Proposed Accomplishments Total

of Singlefamily Units

of Multifamily Units

of Housing Units

2835 # of Linear feet of Public Improvement



of public facilities 6

LMI%: 16.06

Proposed budgets for organizations carrying out Activity:

Responsible Organization Organization Type Proposed Budget

Matagorda County Unknown \$722,184.00

Location Description:

Construction shall take place in Matagorda County the City of Markham at Sewer Main Avenue B, Sewer Main Avenue D, Sewer Main Avenue E and the City of Van Vleck at MLK Avenue Lift Station, Avenue E Lift Station, County Road 189 Lift Station, MLK Avenue Lift Station, Holly Street Lift Station and 5th Street Lift Station.

Activity Description:

Matagorda County shall rehabilitate existing sewer main lines, manholes, and service connections and shall complete all associated appurtenances. Subrecipient shall rehabilitate existing lift station areas with access road, fencing, and electrical and mechanical upgrades and shall complete all associated appurtenances. These activities will meet the urgent need national objective.

Environmental Assessment: UNDERWAY

Environmental Reviews: None

Activity Attributes: None



Grantee Activity Number: INF_SMID_UN_20-065-124-C435_LeeCounty

Activity Title: Street Improvements

Activity Type:

Construction/reconstruction of streets

Project Number:

0006

Projected Start Date:

06/25/2020

Project Draw Block by HUD:

Not Blocked

Activity Draw Block by HUD:

Not Blocked

Block Drawdown By Grantee:

Not Blocked

National Objective:

Urgent Need: A community development need having a particular urgency because existing conditions pose a serious and immediate threat to the health and welfare of the community

Activity Status:

Under Way

Project Title:

Local Infrastructure Program

Projected End Date:

08/30/2022

Project Draw Block Date by HUD:

08/18/2024 by Denise Hall

Activity Draw Block Date by HUD:

08/18/2024 by Denise Hall

Total Budget:

Grant Number Total Budget Most Impacted and Distressed Budget

B-17-DM-48-0001 \$ 286,025.11 \$ 0.00 B-18-DP-48-0001 \$ 0.00 \$ 0.00

<u>Total:</u> **\$ 286,025.11 \$ 0.00**

Other Funds: \$ 0.00

Total: \$ 286,025.11

Benefit Report Type:

Area Benefit (Census)

Proposed Beneficiaries Total Low Mod Low/Mod%

of Persons 2685 0.00

Proposed Accomplishments

of Linear feet of Public Improvement

2000

LMI%: 41.5



Responsible Organization

Organization Type

Proposed Budget

Lee, County of

Local Government

\$ 286,025.11

Location Description:

Construction shall take place in Lee County at County Road 226.

Activity Description:

Lee County shall repair and reconstruct bridge approaches and raise elevation of roadway surface, perform road base excavation, apply base material and asphalt, and incidental repairs to roadside ditches and shall complete all associated appurtenances. These activities will meet the urgent need national objective.

Environmental Assessment: UNDERWAY

Environmental Reviews: None

Activity Attributes: None



Grantee Activity Number: INF SMID UN 20-065-128-

C439_Huntsville_F&D

Activity Title: Flood and Drainage

Activity Type:

Rehabilitation/reconstruction of a public improvement

Project Number:

0006

Projected Start Date:

06/30/2020

Project Draw Block by HUD:

Not Blocked

Activity Draw Block by HUD:

Not Blocked

Block Drawdown By Grantee:

Not Blocked

National Objective:

Urgent Need: A community development need having a particular urgency because existing conditions pose a serious and immediate

threat to the health and welfare of the community

Activity Status:

Under Way

Project Title:

Local Infrastructure Program

Projected End Date:

08/30/2022

Project Draw Block Date by HUD:

08/18/2024 by Denise Hall

Activity Draw Block Date by HUD:

08/18/2024 by Denise Hall

Total Budget:

Total:

Grant Number Total Budget Most Impacted and Distressed Budget

B-17-DM-48-0001 \$ 906,661.50 \$ 0.00 B-18-DP-48-0001 \$ 0.00 \$ 0.00

\$ 906,661.50

Other Funds: \$ 0.00

Total: \$ 906,661.50

Benefit Report Type:

Area Benefit (Census)

Proposed Beneficiaries Total Low Mod Low/Mod%

\$ 0.00

of Persons 2275 0.00

Proposed Accomplishments Total

of Elevated Structures

of Linear feet of Public Improvement 1100

LMI%: 19.19



Responsible OrganizationOrganization TypeProposed BudgetHuntsvilleUnknown\$ 906,661.50

Location Description:

Construction shall take place in the City of Huntsville at Channel off West Greenbriar Dr. and River Oaks Drive ¿ Within Prairie Branch Watershed.

Activity Description:

The City of Huntsville shall excavate, clear and grub existing channels, install erosion control measures, install reinforced concrete box culverts, headwalls, wingwalls and concrete aprons, install sodding at channel banks and bench areas, and shall complete all associated appurtenances. These activities meet the urgent need national objective.

Environmental Assessment	: UNDERWAY		
Environmental Reviews:	None		
Activity Attributes:	None		
Activity Supporting Documents:		None	



Grantee Activity Number: INF SMID UN 20-065-128-C439 Huntsville SI

Activity Title: Street Improvements

Activity Type:

Construction/reconstruction of streets

Project Number:

0006

Projected Start Date:

06/30/2020

Project Draw Block by HUD:

Not Blocked

Activity Draw Block by HUD:

Not Blocked

Block Drawdown By Grantee:

Not Blocked

National Objective:

Urgent Need: A community development need having a particular urgency because existing conditions pose a serious and immediate

threat to the health and welfare of the community

Activity Status:

Under Way

Project Title:

Local Infrastructure Program

Projected End Date:

08/30/2022

Project Draw Block Date by HUD:

08/18/2024 by Denise Hall

Activity Draw Block Date by HUD:

08/18/2024 by Denise Hall

Total Budget:

Grant Number Total Budget Most Impacted and Distressed Budget

B-17-DM-48-0001 \$ 942,088.50 \$ 0.00 B-18-DP-48-0001 \$ 0.00 \$ 0.00

Total: \$ 942,088.50 \$ 0.00

Other Funds: \$ 0.00

Total: \$ 942,088.50

Benefit Report Type:

Area Benefit (Census)

Total Proposed Beneficiaries Mod Low Low/Mod%

of Persons 2275 0.00

Proposed Accomplishments Total # of Linear feet of Public Improvement 800

LMI%: 19.19



Responsible Organization Organization Type Proposed Budget

Huntsville Unknown \$ 942,088.50

Location Description:

Construction shall take place in the City of Huntsville at West Green Briar Drive, River Oaks Drive at Greenbriar Drive and River Oaks Drive at East Lake Drive.

Activity Description:

The City of Huntsville shall remove existing pavement and associated storm structures, install new storm sewer inlets, install new roadway with associated water and sewer line adjustments and complete all associated appurtenances. These activities will meet the urgent need national objective.

Environmental Assessment:	: UNDERWAY		
Environmental Reviews:	None		
Activity Attributes:	None		
Activity Supporting Documents:		None	



Grantee Activity Number: INF_SMID_UN_20-065-132-C443_Sealy

Activity Title: Water Facilities

Activity Type:

Construction/reconstruction of water/sewer lines or systems

Project Number:

0006

Projected Start Date:

07/06/2020

Project Draw Block by HUD:

Not Blocked

Activity Draw Block by HUD:

Not Blocked

Block Drawdown By Grantee:

Not Blocked

National Objective:

Urgent Need: A community development need having a particular urgency because existing conditions pose a serious and immediate

threat to the health and welfare of the community

Activity Status:

Under Way

Project Title:

Local Infrastructure Program

Projected End Date:

08/30/2022

Project Draw Block Date by HUD:

08/18/2024 by Denise Hall

Activity Draw Block Date by HUD:

08/18/2024 by Denise Hall

Total Budget:

Grant Number Total Budget Most Impacted and Distressed Budget

B-17-DM-48-0001 \$ 194,936.00 \$ 0.00
B-18-DP-48-0001 \$ 0.00 \$ 0.00

Total: \$ 194,936.00 \$ 0.00

Other Funds: \$ 0.00

Total: \$ 194,936.00

Benefit Report Type:

Area Benefit (Census)

Proposed Beneficiaries Total Low Mod Low/Mod%

of Persons 2235 0.00

Proposed Accomplishments Total

of public facilities 1

LMI%: 58.64



Responsible OrganizationOrganization TypeProposed BudgetSealyLocal Government\$ 194,936.00

Location Description:

Construction shall take place in the City of Sealy at Silliman Water Pump Station - Well Site #7 on Silliman Street.

Activity Description:

The City of Sealy shall install new generator and shall complete all associated appurtenances. These activities will meet the urgent need national objective.

Environmental Assessment: UNDERWAY

Environmental Reviews: None

Activity Attributes: None



Grantee Activity Number: INF_SMID_UN_20-065-137-C503_Katy

Activity Title: Flood and Drainage

Activity Type:

Rehabilitation/reconstruction of a public improvement

Project Number:

0006

Projected Start Date:

07/27/2020

Project Draw Block by HUD:

Not Blocked

Activity Draw Block by HUD:

Not Blocked

Block Drawdown By Grantee:

Not Blocked

National Objective:

Urgent Need: A community development need having a particular urgency because existing conditions pose a serious and immediate

threat to the health and welfare of the community

Activity Status:

Under Way

Project Title:

Local Infrastructure Program

Projected End Date:

09/29/2022

Project Draw Block Date by HUD:

08/18/2024 by Denise Hall

Activity Draw Block Date by HUD:

08/18/2024 by Denise Hall

Total Budget:

Grant Number Total Budget Most Impacted and Distressed Budget

B-17-DM-48-0001 \$ 5,049,478.70 \$ 0.00 B-18-DP-48-0001 \$ 0.00 \$ 0.00

<u>Total:</u> \$5,049,478.70 \$0.00

Other Funds: \$ 0.00

Total: \$ 5,049,478.70

Benefit Report Type:

Area Benefit (Census)

Proposed Beneficiaries Total Low Mod Low/Mod%

of Persons 19295 0.00

Proposed Accomplishments Total

of Elevated Structures

of Linear feet of Public Improvement 2700

LMI%: 25.86



Responsible Organization

Organization Type

Proposed Budget

Katy, City of

Local Government

\$ 5,049,478.70

Location Description:

Construction shall take place in the City of Katy at the Pitts Road Detention Pond and 10th Street.

Activity Description:

The City of Katy shall replace storm sewer culverts, regrade roadside ditches, install outfall ditches with associated pavement repair, create a detention pond, replace and elevate an existing bridge, and shall complete all associated appurtenances. These activities meet the urgent need national objective.

Environmental Assessment: UNDERWAY

Environmental Reviews: None

Activity Attributes: None



Grantee Activity Number: INF SMID UN 20-065-139-

C527 BastropCounty F&D

Activity Title: Flood and Drainage

Activity Type:

Rehabilitation/reconstruction of a public improvement

Project Number:

0006

Projected Start Date:

06/29/2020

Project Draw Block by HUD:

Not Blocked

Activity Draw Block by HUD:

Not Blocked

Block Drawdown By Grantee:

Not Blocked

National Objective:

Urgent Need: A community development need having a particular urgency because existing conditions pose a serious and immediate

threat to the health and welfare of the community

Activity Status:

Under Way

Project Title:

Local Infrastructure Program

Projected End Date:

09/29/2022

Project Draw Block Date by HUD:

08/18/2024 by Denise Hall

Activity Draw Block Date by HUD:

08/18/2024 by Denise Hall

Total Budget:

Grant Number Total Budget Most Impacted and Distressed Budget

B-17-DM-48-0001 \$ 978,698.21 \$ 0.00 B-18-DP-48-0001 \$ 0.00 \$ 0.00 \$ 978,698.21 Total: \$ 0.00

Other Funds: \$ 0.00

Total: \$ 978,698.21

Benefit Report Type:

Area Benefit (Census)

Proposed Beneficiaries Total Mod Low/Mod% Low

Total

of Persons 23091 0.00

Proposed Accomplishments

of Elevated Structures

of Linear feet of Public Improvement 5542

LMI%: 46.77



Responsible Organization

Organization Type

Proposed Budget

Bastrop County

Local Government

\$ 978,698.21

Location Description:

Construction shall take place in Bastrop County at Indian Lake Spillway, Shiloh Road, O'Grady Road, Smithville 2nd Street Drainage, Bateman Road (FEMA PW 4294), Orts Lane (FEMA PW 4317), Gotier Trace Road (FEMA PW 4546), Alum Creek Road (FEMA PW 4574), Lakeside Drive FEMA (PW 5190), Country Club Drive (FEMA PW 5268), Ponderosa Road (FEMA PW 5821), Pondarosa Road (FEMA PW 5821), Lakewood Drive (FEMA PW 5821), Vyvjala Road (FEMA PW 4425), Long Trail (FEMA PW 4546), Karisch Road (FEMA PW 4574), Hidden Bluff Road (FEMA PW 5821), Powell Road (FEMA PW 5821), Keller Road (FEMA PW 5821), Powell Road (FEMA PW 5821), Pine Canyon Drive (FEMA PW 4483), Pine Valley Loop (FEMA PW 5146), Pine Valley Loop (FEMA PW 5789), John's Road (FEMA PW 5789), Wrangler Ln (FEMA PW 5190), La Reata Trail (FEMA PW 5475), Round Up Ridge (FEMA PW 5475), Pony Express Drive (FEMA PW 5475), Young School House Road (FEMA PW 5789), Farris Lane (FEMA PW 5789), Copeland Hill Drive (FEMA PW 5789), Pine Canyon Drive (FEMA PW 5789), S. Shore Road (FEMA PW 5190) and Lisa Lane (FEMA PW 5821).

Activity Description:

Bastrop County shall install new storm sewer pipe; replace storm sewer culverts; regrade roadside ditches; install outfall ditches

	re; provide fill and embankment work, topsoil, and associated pavement repair; and hese activities will meet the urgent need national objective.
Environmental Assessment	: UNDERWAY
Environmental Reviews:	None
Activity Attributes:	None
Activity Supporting Documents:	None



Grantee Activity Number: INF SMID UN 20-065-139-

C527 BastropCounty SI

Activity Title: Street Improvements

Activity Type:

Construction/reconstruction of streets

Project Number:

0006

Projected Start Date:

06/29/2020

Project Draw Block by HUD:

Not Blocked

Activity Draw Block by HUD:

Not Blocked

Block Drawdown By Grantee:

Not Blocked

National Objective:

Urgent Need: A community development need having a particular urgency because existing conditions pose a serious and immediate

threat to the health and welfare of the community

Activity Status:

Under Way

Project Title:

Local Infrastructure Program

Projected End Date:

09/29/2022

Project Draw Block Date by HUD:

08/18/2024 by Denise Hall

Activity Draw Block Date by HUD:

08/18/2024 by Denise Hall

Total Budget:

Grant Number Total Budget Most Impacted and Distressed Budget

B-17-DM-48-0001 \$ 110,084.90 \$ 0.00 B-18-DP-48-0001 \$ 0.00 \$ 0.00

<u>Total:</u> **\$ 110,084.90**

Other Funds: \$ 0.00

Total: \$ 110,084.90

Benefit Report Type:

Area Benefit (Census)

Proposed Beneficiaries Total Low Mod Low/Mod%

\$ 0.00

of Persons 13715 0.00

Proposed Accomplishments

of Linear feet of Public Improvement

53620

LMI%: 45.81



Responsible Organization

Organization Type

Proposed Budget

Bastrop County

Local Government

\$ 110,084.90

Location Description:

Construction shall take place in Bastrop County at Big Bow (FEMA PW 4029), McReynolds Rd. (FEMA PW 4043), Cedar Street (FEMA PW 4131), John Craft Rd. (FEMA PW 4294), Mueth Cemetery Road (FEMA PW 4294), Klaus Lane (FEMA PW 4294), Walter Hoffman Road (FEMA PW 4294), Mt. Olive Road (FEMA PW 4294), Blue Flame Rd. (FEMA PW 4294), Mt. Pleasant Rd. (FEMA PW 4294), Porter Road (FEMA PW 4317), Quarter Horse Loop (FEMA PW 4317), KC Drive (FEMA PW 4317), Cassel Way (FEMA PW 4317), High Timbers Rd. (FEMA PW 4317), Nugget Lane (FEMA PW 4317), S. Bob White Dr. (FEMA PW 4317), Cattlemens Drive (FEMA PW 4317), Cardinal Drive (FEMA PW 4317), Martin Lane (FEMA PW 4317), Cardinal Loop (FEMA PW 4317), N. Mockingbird Lane (FEMA PW 4317), Charolais Dr. (FEMA PW 4317), Barton Oaks Dr. (FEMA PW 4425), Winfield Thicket Rd. (FEMA PW 4425), Green Acres Loop (FEMA PW 4425), Young Road (FEMA PW 4425), Loop Road (FEMA PW 4425), Jim Bowie Dr. (FEMA PW 4425), Crafts Prairie Rd. (FEMA PW 4425), Easley Rd. (FEMA PW 4425), O'Grady Rd. (FEMA PW 4425), Ott Rd. (FEMA PW 4425), Marina Rd. (FEMA PW 4425), Farris Lane (FEMA PW 4425). Gotier Trace Road (FEMA PW 4546), Beck Road (FEMA PW 4546), Circle Road (FEMA PW 4546), Cricket Hallow Lane (FEMA PW 4546), Antioch Road (FEMA PW 4546), O'Grady Road (FEMA PW 4546), Center Union Road (FEMA PW 4574), Gotier Trace (FEMA PW 4574), Paffen Rd. (FEMA PW 4574), Pathfinders Way (FEMA PW 4574), Saegert Road (FEMA PW 4574), St. Delight Road (FEMA PW 4574), Willis Lane (FEMA PW 4574), Young Road (FEMA PW 4574), Lakewood Dr. (FEMA PW 4831), Woodland Court (FEMA PW 4831), Gotier Trace (FEMA PW 4831), Long Trail (FEMA PW 4831), O'Grady Road (FEMA PW 4831), Tejas Street (FEMA PW 4831), Center Union Road 2 (FEMA PW 4831), Karisch Road (FEMA PW 4831), Krchnak Road (FEMA PW 4831), Melissa Street (FEMA PW 4897), Pine Valley Loop (FEMA PW 5789), Young School House Road (FEMA PW 5789), Patterson Road (FEMA PW 5789), Pine Canyon Drive (FEMA PW 5789), Young School House Road (FEMA PW 5789), Pine Valley Loop (FEMA PW 5789), Patterson Road (FEMA PW 5789), Joe Cole Lane (FEMA PW 5789), Hidden Shores Road (FEMA PW 5789), John's Road (FEMA PW 5789), Easley Rd. (FEMA PW 5789), St. Mary Rd. (FEMA PW 5789), St. Mary Rd. (FEMA PW 5789), Community Center Road (FEMA PW 5789), Gotier Trace Road (FEMA PW 5821), Harmon Road (FEMA PW 5821), Ponderosa Road (FEMA PW 5821), Lakeside Road (FEMA PW 5821) and Pony Express Drive (FEMA PW 6512).

Activity Description:

Bastrop County shall conduct roadway improvements by reconstructing the driving surface, subgrade, road base milling, applying asphalt, and striping of several streets and complete associated appurtenances, and repair of a bridge. These activities will meet the urgent need national objective.

Environmental Assessment: UNDERWAY

Environmental Reviews: None

Activity Attributes: None

Activity Supporting Documents: None

Project # / 0007 / Local Buyout/Acquisition Program



Grantee Activity Number: LBAP[Subrecipient Reserve]

Activity Title: Local Buyout and Acquisition Program

Activity Type:

Acquisition - buyout of residential properties

Project Number:

0007

Projected Start Date:

04/28/2019

Project Draw Block by HUD:

Not Blocked

Activity Draw Block by HUD:

Not Blocked

Block Drawdown By Grantee:

Not Blocked

National Objective:

Low/Mod: Benefit to low- and moderate-income persons/families

Activity Status:

Under Way

Project Title:

Local Buyout/Acquisition Program

Projected End Date:

12/28/2021

Project Draw Block Date by HUD:

08/18/2024 by Denise Hall

Activity Draw Block Date by HUD:

08/18/2024 by Denise Hall

Total Budget:

Grant Number Total Budget Most Impacted and Distressed Budget

B-17-DM-48-0001 \$ 10,958,893.12 \$ 0.00 B-18-DP-48-0001 \$ 0.00 \$ 0.00

<u>Total:</u> **\$ 10,958,893.12 \$ 0.00**

Other Funds: \$ 0.00

Total: \$ 10,958,893.12

Benefit Report Type:

Direct (Person)

Proposed BeneficiariesTotalLowModLow/Mod%# of Persons11100.00

Proposed Accomplishments Total

of Singlefamily Units 1
of Housing Units 1

of Properties 1



Proposed budgets for organizations carrying out Activity:

Responsible Organization		Organi	ization Type	Proposed Budget
Texas General Land Office		State Aç	gency	\$ 10,958,893.12
Location Description:				
Local Buyout/Acquisition Program for	areas impacted by the	disaster.		
Activity Description:				
Local Buyout/Acquisition Program for	areas impacted by the	disaster.		
Environmental Assessmen	t:			
Environmental Reviews:	None			
Activity Attributes:	None			
Activity Supporting Documents	:	None		



Grantee Activity Number: LBAP_HMID_LMA_20-066-022-C166_RoseCity

Activity Title: Acquisition - general

Activity Type:

Acquisition - general

Project Number:

0007

Projected Start Date:

02/10/2020

Project Draw Block by HUD:

Not Blocked

Activity Draw Block by HUD:

Not Blocked

Block Drawdown By Grantee:

Not Blocked

National Objective:

Low/Mod: Benefit to low- and moderate-income persons/families

Activity Status:

Under Way

Project Title:

Local Buyout/Acquisition Program

Projected End Date:

04/30/2022

Project Draw Block Date by HUD:

08/18/2024 by Denise Hall

Activity Draw Block Date by HUD:

08/18/2024 by Denise Hall

Total Budget:

Grant Number Total Budget Most Impacted and Distressed Budget

B-17-DM-48-0001 \$ 1,560,000.00 \$ 1,560,000.00

B-18-DP-48-0001 \$ 0.00 \$ 0.00

Total: \$1,560,000.00 \$1,560,000.00

Other Funds: \$ 0.00

Total: \$ 1,560,000.00

Benefit Report Type:

Direct (Households)

Proposed BeneficiariesTotalLowModLow/Mod%# Owner Households1111100.00# of Households1111100.00

of Permanent Jobs Created

Proposed Accomplishments Total

of Singlefamily Units 11
of Housing Units 11

Total acquisition compensation to owners

of Parcels acquired voluntarily



0.0

# of Parcels	acquired	by	admin settlement
# of Parcels	acquired	by	condemnation

of buildings (non-residential)# of Properties

Proposed budgets for organizations carrying out Activity:

Responsible OrganizationOrganization TypeProposed BudgetRose CityUnknown\$ 1,560,000.00

Location Description:

Activities shall take place in the City of Rose City. Zip Code 77662.

Activity Description:

Activity Attributes:

The City of Rose City will provide an acquisition program for residential dwellings affected by Hurricane Harvey. Assistance will be provided to homeowners who are located in a floodplain or reside in a repetitive flood area and who agree to relocate to outside the floodplain or a location of reduced flood risk. These activities will meet low to moderate income national objective.

Environmental Assessment:	UNDERWAY	
Environmental Reviews:	None	

None



Grantee Activity Number: LBAP HMID LMA 20-066-025-

C202_BridgeCity

Activity Title: Acquisition - general

Activity Type:

Acquisition - general

Project Number:

0007

Projected Start Date:

01/27/2020

Project Draw Block by HUD:

Not Blocked

Activity Draw Block by HUD:

Not Blocked

Block Drawdown By Grantee:

Not Blocked

National Objective:

Low/Mod: Benefit to low- and moderate-income persons/families

Activity Status:

Under Way

Project Title:

Local Buyout/Acquisition Program

Projected End Date:

04/30/2022

Project Draw Block Date by HUD:

08/18/2024 by Denise Hall

Activity Draw Block Date by HUD:

08/18/2024 by Denise Hall

Total Budget:

Grant Number Total Budget Most Impacted and Distressed Budget

B-17-DM-48-0001 \$ 1,522,096.71 \$ 1,522,096.71

B-18-DP-48-0001 \$ 0.00 \$ 0.00

<u>Total:</u> **\$ 1,522,096.71 \$ 1,522,096.71**

Other Funds: \$ 0.00

Total: \$ 1,522,096.71

Benefit Report Type:

Direct (Households)

Proposed BeneficiariesTotalLowModLow/Mod%# Owner Households9100.00

of Households 9 9 100.00

Proposed Accomplishments Total

of Singlefamily Units 9
of Housing Units 9

Total acquisition compensation to owners

of Parcels acquired voluntarily



- # of Parcels acquired by admin settlement # of Parcels acquired by condemnation
- # of buildings (non-residential)
- # of Properties

Proposed budgets for organizations carrying out Activity:

Responsible OrganizationOrganization TypeProposed BudgetBridge CityLocal Government\$ 1,522,096.71

Location Description:

Activities shall take place in the City of Bridge City. Zip Code 77611.

Activity Description:

The City of Bridge City will provide an acquisition program for residential dwellings affected by Hurricane Harvey. Assistance will be provided to homeowners who are located in a floodplain or reside in a repetitive flood area and who agree to relocate to outside the floodplain or a location of reduced flood risk. These activities will meet low to moderate income national objective.

Environmental Assessment: UNDERWAY

Environmental Reviews: None

Activity Attributes: None



Grantee Activity Number: LBAP HMID LMA 20-066-029-

C223 WestOrange

Activity Title: Acquisition - general

Activity Type:

Acquisition - general

Project Number:

0007

Projected Start Date:

02/03/2020

Project Draw Block by HUD:

Not Blocked

Activity Draw Block by HUD:

Not Blocked

Block Drawdown By Grantee:

Not Blocked

National Objective:

Low/Mod: Benefit to low- and moderate-income persons/families

Activity Status:

Under Way

Project Title:

Local Buyout/Acquisition Program

Projected End Date:

04/30/2022

Project Draw Block Date by HUD:

08/18/2024 by Denise Hall

Activity Draw Block Date by HUD:

08/18/2024 by Denise Hall

Total Budget:

Grant Number Total Budget Most Impacted and Distressed Budget

B-17-DM-48-0001 \$ 2,216,446.86 \$ 2,216,446.86

B-18-DP-48-0001 \$ 0.00 \$ 0.00

<u>Total:</u> **\$ 2,216,446.86 \$ 2,216,446.86**

Other Funds: \$ 0.00

Total: \$ 2,216,446.86

Benefit Report Type:

Direct (Households)

Proposed BeneficiariesTotalLowModLow/Mod%# Owner Households2020100.00

Total

of Households 20 20 100.00

of Permanent Jobs Created 0.0

Proposed Accomplishments

of Singlefamily Units 20
of Housing Units 20



# of Parcels acquired voluntarily	
# of Parcels acquired by admin settlem	ent

of Parcels acquired by condemnation

of buildings (non-residential)

of Properties

Proposed budgets for organizations carrying out Activity:

None

Responsible OrganizationOrganization TypeProposed BudgetWest OrangeUnknown\$ 2,216,446.86

Location Description:

Activities shall take place in the City of West Orange. Zip Code 77630.

Activity Description:

Environmental Reviews:

The City of West Orange will provide an acquisition program for residential dwellings affected by Hurricane Harvey. Assistance will be provided to homeowners who are located in a floodplain or reside in a repetitive flood area and who agree to relocate to outside the floodplain or a location of reduced flood risk. These activities will meet low to moderate income national objective.

Environmental Assessment: UNDERWAY

Activity Attributes: None



Grantee Activity Number: LBAP_HMID_LMA_20-066-030-C224_Ingleside

Activity Title: Acquisition - general

Activity Type:

Acquisition - general

Project Number:

0007

Projected Start Date:

02/21/2020

Project Draw Block by HUD:

Not Blocked

Activity Draw Block by HUD:

Not Blocked

Block Drawdown By Grantee:

Not Blocked

National Objective:

Low/Mod: Benefit to low- and moderate-income persons/families

Activity Status:

Under Way

Project Title:

Local Buyout/Acquisition Program

Projected End Date:

04/30/2022

Project Draw Block Date by HUD:

08/18/2024 by Denise Hall

Activity Draw Block Date by HUD:

08/18/2024 by Denise Hall

Total Budget:

Grant Number Total Budget Most Impacted and Distressed Budget

B-17-DM-48-0001 \$ 724,113.15 \$ 724,113.15

B-18-DP-48-0001 \$ 0.00 \$ 0.00

<u>Total:</u> **\$ 724,113.15 \$ 724,113.15**

Other Funds: \$ 0.00

Total: \$ 724,113.15

Benefit Report Type:

Direct (Households)

Proposed BeneficiariesTotalLowModLow/Mod%# Owner Households55100.00

of Households 5 5 100.00
of Permanent Jobs Created 0.0

729

Proposed Accomplishments Total

of Singlefamily Units 5
of Housing Units 5

Total acquisition compensation to owners

of Parcels acquired voluntarily

- # of Parcels acquired by admin settlement # of Parcels acquired by condemnation
- # of buildings (non-residential)
- # of Properties

Proposed budgets for organizations carrying out Activity:

Responsible OrganizationOrganization TypeProposed BudgetInglesideLocal Government\$ 724,113.15

Location Description:

Activities shall take place in the City of Ingleside. Zip Code 78362.

Activity Description:

Environmental Reviews:

The City of Ingleside will provide an acquisition program for residential dwellings affected by Hurricane Harvey. Assistance will be provided to homeowners who are located in a floodplain or reside in a repetitive flood area and who agree to relocate to outside the floodplain or a location of reduced flood risk. These activities will meet low to moderate income national objective.

Environmental Assessment: UNDERWAY

Activity Attributes: None

Activity Supporting Documents: None

None



Grantee Activity Number: LBAP_HMID_LMA_20-066-034-

C232_PortArthur_ACQ

Activity Title: Acquisition Program

Activity Type:

Acquisition - general

Project Number:

0007

Projected Start Date:

10/28/2020

Project Draw Block by HUD:

Not Blocked

Activity Draw Block by HUD:

Not Blocked

Block Drawdown By Grantee:

Not Blocked

National Objective:

Low/Mod: Benefit to low- and moderate-income persons/families

Activity Status:

Under Way

Project Title:

Local Buyout/Acquisition Program

Projected End Date:

12/30/2022

Project Draw Block Date by HUD:

08/18/2024 by Denise Hall

Activity Draw Block Date by HUD:

Total Budget:

Grant Number Total Budget Most Impacted and Distressed Budget

B-17-DM-48-0001 \$ 2,831,953.01 \$ 2,831,953.01

B-18-DP-48-0001 \$ 0.00 \$ 0.00

<u>Total:</u> **\$ 2,831,953.01 \$ 2,831,953.01**

Other Funds: \$ 0.00

Total: \$ 2,831,953.01

Benefit Report Type:

Direct (Households)

Proposed Beneficiaries Total Mod Low Low/Mod% # Renter Households 0.0 # Owner Households 100.00 22 22 22 22 100.00 # of Households # of Permanent Jobs Created 0.0

Proposed Accomplishments Total

of Singlefamily Units 22

of Multifamily Units



of Housing Units 22

Total acquisition compensation to owners

of Parcels acquired voluntarily

of Parcels acquired by admin settlement

of Parcels acquired by condemnation

of buildings (non-residential)

of Properties

Proposed budgets for organizations carrying out Activity:

Port Arthur Unknown \$ 2,831,953.01

Location Description:

Activities shall take place in the City of Port Arthur. Zip Codes 77640 - 77642.

Activity Description:

The City of Port Arthur will provide an acquisition program for residential dwellings affected by Hurricane Harvey. Assistance will be provided to homeowners who are located in a floodplain or reside in a repetitive flood area and who agree to relocate to outside the floodplain or a location of reduced flood risk. These activities will meet low to moderate income national objective.

Environmental Assessment: UNDERWAY

Environmental Reviews: None

Activity Attributes: None



Grantee Activity Number: LBAP_HMID_LMB_20-066-001-

B956 MontgomeryCounty

Activity Title: Buyout Program

Activity Type:

Acquisition - buyout of residential properties

Project Number:

0007

Projected Start Date:

11/25/2019

Project Draw Block by HUD:

Not Blocked

Activity Draw Block by HUD:

Not Blocked

Block Drawdown By Grantee:

Not Blocked

National Objective:

Low/Mod: Benefit to low- and moderate-income persons/families

Activity Status:

Under Way

Project Title:

Local Buyout/Acquisition Program

Projected End Date:

11/30/2022

Project Draw Block Date by HUD:

08/18/2024 by Denise Hall

Activity Draw Block Date by HUD:

08/18/2024 by Denise Hall

Total Budget:

Grant Number Total Budget Most Impacted and Distressed Budget

B-17-DM-48-0001 \$ 7,862,517.90 \$ 7,862,517.90

B-18-DP-48-0001 \$ 0.00 \$ 0.00

<u>Total:</u> **\$7,862,517.90 \$7,862,517.90**

Other Funds: \$ 0.00

Total: \$ 7,862,517.90

Benefit Report Type:

Direct (Households)

Proposed BeneficiariesTotalLowModLow/Mod%# Owner Households3434100.00

of Households 34 34 100.00

Proposed Accomplishments Total

of Singlefamily Units 34
of Housing Units 34

Activity funds eligible for DREF (Ike Only)



of Parcels acquired voluntarily

of Parcels acquired by admin settlement

of Parcels acquired by condemnation

of Properties

Proposed budgets for organizations carrying out Activity:

Responsible OrganizationOrganization TypeProposed BudgetMontgomery CountyLocal Government\$ 7,862,517.90

Location Description:

Activities shall take place in Montgomery County. Zip Codes 77301 - 77306, 77316, 77318, 77328, 77333, 77339, 77535 - 77538, 77362, 77365, 77372, 77378, 77380 - 77382, 77384 - 77386, 77387 and 77447.

Activity Description:

Montgomery County will provide a buyout program for residential dwellings affected by Hurricane Harvey. Assistance will be provided to homeowners who are located in a floodplain or reside in a repetitive flood area and who agree to relocate to outside the floodplain or a location of reduced flood risk. These activities will meet low to moderate income national objective.

Environmental Assessment: UNDERWAY

Environmental Reviews: None

Activity Attributes: None



Grantee Activity Number: LBAP_HMID_LMB_20-066-004-

C033 VictoriaCounty

Activity Title: Buyout Program

Activity Type:

Acquisition - buyout of residential properties

Project Number:

0007

Projected Start Date:

12/02/2019

Project Draw Block by HUD:

Not Blocked

Activity Draw Block by HUD:

Not Blocked

Block Drawdown By Grantee:

Not Blocked

National Objective:

Low/Mod: Benefit to low- and moderate-income persons/families

Activity Status:

Under Way

Project Title:

Local Buyout/Acquisition Program

Projected End Date:

10/31/2022

Project Draw Block Date by HUD:

08/18/2024 by Denise Hall

Activity Draw Block Date by HUD:

08/18/2024 by Denise Hall

Total Budget:

Grant Number Total Budget Most Impacted and Distressed Budget

B-17-DM-48-0001 \$ 1,492,350.22 \$ 1,492,350.22

B-18-DP-48-0001 \$ 0.00 \$ 0.00

<u>Total:</u> **\$ 1,492,350.22 \$ 1,492,350.22**

Other Funds: \$ 0.00

Total: \$ 1,492,350.22

Benefit Report Type:

Direct (Households)

Proposed BeneficiariesTotalLowModLow/Mod%# Owner Households2121100.00

of Households 21 21 100.00

Proposed Accomplishments Total

of Singlefamily Units 21
of Housing Units 21

Activity funds eligible for DREF (Ike Only)



of Parcels acquired voluntarily

of Parcels acquired by admin settlement

of Parcels acquired by condemnation

Proposed budgets for organizations carrying out Activity:

Responsible OrganizationOrganization TypeProposed BudgetVictoria CountyUnknown\$ 1,492,350.22

Location Description:

of Properties

Activities shall take place in Victoria County. Zip Codes 77901 - 77905, 77951, 77968, 77973, 77974, 77976, 77977, 77988 and 77995.

Activity Description:

Environmental Reviews:

Victoria County will provide a buyout program for residential dwellings affected by Hurricane Harvey. Assistance will be provided to homeowners who are located in a floodplain or reside in a repetitive flood area and who agree to relocate to outside the floodplain or a location of reduced flood risk. These activities will meet low to moderate income national objective.

Environmental Assessment: UNDERWAY

Activity Attributes: None

Activity Supporting Documents: None

None



Grantee Activity Number: LBAP_HMID_LMB_20-066-005-C034_Wharton

Activity Title: Buyout Program

Activity Type:

Acquisition - buyout of residential properties

Project Number:

0007

Projected Start Date:

11/22/2019

Project Draw Block by HUD:

Not Blocked

Activity Draw Block by HUD:

Not Blocked

Block Drawdown By Grantee:

Not Blocked

National Objective:

Low/Mod: Benefit to low- and moderate-income persons/families

Activity Status:

Under Way

Project Title:

Local Buyout/Acquisition Program

Projected End Date:

10/31/2022

Project Draw Block Date by HUD:

08/18/2024 by Denise Hall

Activity Draw Block Date by HUD:

08/18/2024 by Denise Hall

Total Budget:

Grant Number Total Budget Most Impacted and Distressed Budget

B-17-DM-48-0001 \$ 1,193,649.00 \$ 1,193,649.00

B-18-DP-48-0001 \$ 0.00 \$ 0.00

Total: \$1,193,649.00 \$1,193,649.00

Other Funds: \$ 0.00

Total: \$ 1,193,649.00

Benefit Report Type:

Direct (Households)

Proposed Beneficiaries Total Low Mod Low/Mod%

Owner Households 14 14 100.00 # of Households 14 14 100.00

737

Proposed Accomplishments

of Singlefamily Units

14

of Housing Units 14

Activity funds eligible for DREF (Ike Only)

Total acquisition compensation to owners

of Parcels acquired voluntarily



of Parcels acquired by admin settlement # of Parcels acquired by condemnation # of Properties

Proposed budgets for organizations carrying out Activity:

Responsible Organization Proposed Budget Organization Type Wharton

Local Government \$1,193,649.00

Location Description:

Activities shall take place in the City of Wharton. Zip Code 77488.

Activity Description:

The City of Wharton will provide a buyout program for residential dwellings affected by Hurricane Harvey. Assistance will be provided to homeowners who are located in a floodplain or reside in a repetitive flood area and who agree to relocate to outside the floodplain or a location of reduced flood risk. These activities will meet low to moderate income national objective.

Environmental Assessment: UNDERWAY

Environmental Reviews: None

Activity Attributes: None



Grantee Activity Number: LBAP_HMID_LMB_20-066-006-

C038 FortBendCounty

Activity Title: Buyout Program

Activity Type:

Acquisition - buyout of residential properties

Project Number:

0007

Projected Start Date:

11/06/2019

Project Draw Block by HUD:

Not Blocked

Activity Draw Block by HUD:

Not Blocked

Block Drawdown By Grantee:

Not Blocked

National Objective:

Low/Mod: Benefit to low- and moderate-income persons/families

Activity Status:

Under Way

Project Title:

Local Buyout/Acquisition Program

Projected End Date:

10/31/2022

Project Draw Block Date by HUD:

08/18/2024 by Denise Hall

Activity Draw Block Date by HUD:

08/18/2024 by Denise Hall

Total Budget:

Grant Number Total Budget Most Impacted and Distressed Budget

B-17-DM-48-0001 \$ 11,000,902.50 \$ 11,000,902.50

B-18-DP-48-0001 \$ 0.00 \$ 0.00

<u>Total:</u> **\$11,000,902.50 \$11,000,902.50**

Other Funds: \$ 0.00

Total: \$ 11,000,902.50

Benefit Report Type:

Direct (Households)

Proposed BeneficiariesTotalLowModLow/Mod%# Owner Households7070100.00

of Households 70 70 100.00

Proposed Accomplishments Total

of Singlefamily Units 70
of Housing Units 70

Activity funds eligible for DREF (Ike Only)



of Parcels acquired voluntarily
of Parcels acquired by admin settlement

of Parcels acquired by condemnation

of Properties

Proposed budgets for organizations carrying out Activity:

Responsible OrganizationOrganization TypeProposed BudgetFort Bend CountyLocal Government\$ 11,000,902.50

Location Description:

Activities shall take place in Fort Bend County. Zip Codes 77053, 77083, 77099, 77406, 77407, 77417, 77423, 77435, 77441, 77444, 77450, 77451, 77459, 77461, 77464, 77469, 77471, 77476, 77477, 77478, 77479, 77481, 77485, 77487, 77489, 77494, 77498, 77545, 77583 and 77584.

Activity Description:

Fort Bend County will provide a buyout program for residential dwellings affected by Hurricane Harvey. Assistance will be provided to homeowners who are located in a floodplain or reside in a repetitive flood area and who agree to relocate to outside the floodplain or a location of reduced flood risk. These activities will meet low to moderate income national objective.

Environmental Assessment	: UNDERWAY		
Environmental Reviews:	None		
Activity Attributes:	None		
Activity Supporting Documents:		None	



Grantee Activity Number: LBAP_HMID_LMB_20-066-007-C041_Victoria

Activity Title: Buyout Program

Activity Type:

Acquisition - buyout of residential properties

Project Number:

0007

Projected Start Date:

11/08/2019

Project Draw Block by HUD:

Not Blocked

Activity Draw Block by HUD:

Not Blocked

Block Drawdown By Grantee:

Not Blocked

National Objective:

Low/Mod: Benefit to low- and moderate-income persons/families

Activity Status:

Under Way

Project Title:

Local Buyout/Acquisition Program

Projected End Date:

10/31/2022

Project Draw Block Date by HUD:

08/18/2024 by Denise Hall

Activity Draw Block Date by HUD:

08/18/2024 by Denise Hall

Total Budget:

Grant Number Total Budget Most Impacted and Distressed Budget

B-17-DM-48-0001 \$ 1,408,929.29 \$ 1,408,929.29

B-18-DP-48-0001 \$ 0.00 \$ 0.00

Total: \$1,408,929.29 \$1,408,929.29

Other Funds: \$ 0.00

Total: \$ 1,408,929.29

Benefit Report Type:

Direct (Households)

Proposed Beneficiaries Total Low Mod Low/Mod%

Owner Households 22 22 100.00 # of Households 22 22 100.00

741

Proposed Accomplishments Total

of Singlefamily Units 22
of Housing Units 22

Activity funds eligible for DREF (Ike Only)

Total acquisition compensation to owners

of Parcels acquired voluntarily



of Parcels acquired by admin settlement
of Parcels acquired by condemnation
of Properties

Proposed budgets for organizations carrying out Activity:

Responsible Organization Organization Type Proposed Budget

Victoria, City of (INC)

Local Government \$1,408,929.29

Location Description:

Activities shall take place in the City of Victoria. Zip Codes 77901 - 77905.

Activity Description:

The City of Victoria will provide a buyout program for residential dwellings affected by Hurricane Harvey. Assistance will be provided to homeowners who are located in a floodplain or reside in a repetitive flood area and who agree to relocate to outside the floodplain or a location of reduced flood risk. These activities will meet low to moderate income national objective.

Environmental Assessment: COMPLETED

Environmental Reviews: None

Activity Attributes: None



Grantee Activity Number: LBAP_HMID_LMB_20-066-008-C043_TexasCity

Activity Title: Buyout Program

Activity Type:

Acquisition - buyout of residential properties

Project Number:

0007

Projected Start Date:

11/13/2019

Project Draw Block by HUD:

Not Blocked

Activity Draw Block by HUD:

Not Blocked

Block Drawdown By Grantee:

Not Blocked

National Objective:

Low/Mod: Benefit to low- and moderate-income persons/families

Activity Status:

Under Way

Project Title:

Local Buyout/Acquisition Program

Projected End Date:

10/31/2022

Project Draw Block Date by HUD:

08/18/2024 by Denise Hall

Activity Draw Block Date by HUD:

08/18/2024 by Denise Hall

Total Budget:

Grant Number Total Budget Most Impacted and Distressed Budget

B-17-DM-48-0001 \$ 1,475,995.68 \$ 1,475,995.68

B-18-DP-48-0001 \$ 0.00 \$ 0.00

Total: \$1,475,995.68 \$1,475,995.68

Other Funds: \$ 0.00

Total: \$ 1,475,995.68

Benefit Report Type:

Direct (Households)

Proposed Beneficiaries Total Low Mod Low/Mod%

Owner Households 14 14 100.00
of Households 14 14 100.00

Proposed Accomplishments

of Singlefamily Units

14

of Housing Units 14

Activity funds eligible for DREF (Ike Only)

Total acquisition compensation to owners

of Parcels acquired voluntarily



of Parcels acquired by admin settlement # of Parcels acquired by condemnation # of Properties

Proposed budgets for organizations carrying out Activity:

Responsible Organization Organization Type Proposed Budget Texas City

Unknown \$ 1,475,995.68

Location Description:

Activities shall take place in the City of Texas City. Zip Codes 77539,77568,77590 - 77592 and 77951.

Activity Description:

The City of Texas City will provide a buyout program for residential dwellings affected by Hurricane Harvey. Assistance will be provided to homeowners who are located in a floodplain or reside in a repetitive flood area and who agree to relocate to outside the floodplain or a location of reduced flood risk. These activities will meet low to moderate income national objective.

Environmental Assessment: UNDERWAY

Environmental Reviews: None

Activity Attributes: None



Grantee Activity Number: LBAP_HMID_LMB_20-066-009-

C052 WhartonCounty

Activity Title: Buyout Program

Activity Type:

Acquisition - buyout of residential properties

Project Number:

0007

Projected Start Date:

11/14/2019

Project Draw Block by HUD:

Not Blocked

Activity Draw Block by HUD:

Not Blocked

Block Drawdown By Grantee:

Not Blocked

National Objective:

Low/Mod: Benefit to low- and moderate-income persons/families

Activity Status:

Under Way

Project Title:

Local Buyout/Acquisition Program

Projected End Date:

10/31/2022

Project Draw Block Date by HUD:

08/18/2024 by Denise Hall

Activity Draw Block Date by HUD:

08/18/2024 by Denise Hall

Total Budget:

Grant Number Total Budget Most Impacted and Distressed Budget

B-17-DM-48-0001 \$ 1,443,301.00 \$ 1,443,301.00

B-18-DP-48-0001 \$ 0.00 \$ 0.00

<u>Total:</u> **\$ 1,443,301.00 \$ 1,443,301.00**

Other Funds: \$ 0.00

Total: \$ 1,443,301.00

Benefit Report Type:

Direct (Households)

Proposed BeneficiariesTotalLowModLow/Mod%# Owner Households1414100.00

of Households 14 14 100.00

Proposed Accomplishments Total

of Singlefamily Units 14
of Housing Units 14

Activity funds eligible for DREF (Ike Only)



of Parcels acquired voluntarily
of Parcels acquired by admin settlement

of Parcels acquired by condemnation

of Properties

Proposed budgets for organizations carrying out Activity:

Responsible OrganizationOrganization TypeProposed BudgetWharton, County ofLocal Government\$ 1,443,301.00

Location Description:

Activities shall take place in Wharton County. Zip Codes 77420, 77432, 77435, 77436, 77437, 77443, 77448, 77453, 77454, 77455, 77467 and 77488.

Activity Description:

Activity Attributes:

Wharton County will provide a buyout program for residential dwellings affected by Hurricane Harvey. Assistance will be provided to homeowners who are located in a floodplain or reside in a repetitive flood area and who agree to relocate to outside the floodplain or a location of reduced flood risk. These activities will meet low to moderate income national objective.

Environmental Assessment: UNDERWAY

None

Environmental Reviews: None



Grantee Activity Number: LBAP_HMID_LMB_20-066-010-

C063 FayetteCounty

Activity Title: Buyout Program

Activity Type:

Acquisition - buyout of residential properties

Project Number:

0007

Projected Start Date:

11/22/2019

Project Draw Block by HUD:

Not Blocked

Activity Draw Block by HUD:

Not Blocked

Block Drawdown By Grantee:

Not Blocked

National Objective:

Low/Mod: Benefit to low- and moderate-income persons/families

Activity Status:

Under Way

Project Title:

Local Buyout/Acquisition Program

Projected End Date:

10/31/2022

Project Draw Block Date by HUD:

08/18/2024 by Denise Hall

Activity Draw Block Date by HUD:

08/18/2024 by Denise Hall

Total Budget:

Grant Number Total Budget Most Impacted and Distressed Budget

B-17-DM-48-0001 \$ 5,631,771.00 \$ 5,631,771.00

B-18-DP-48-0001 \$ 0.00 \$ 0.00

<u>Total:</u> **\$ 5,631,771.00 \$ 5,631,771.00**

Other Funds: \$ 0.00

Total: \$ 5,631,771.00

Benefit Report Type:

Direct (Households)

Proposed BeneficiariesTotalLowModLow/Mod%# Owner Households33100.00

of Households 33 33 100.00

Proposed Accomplishments Total

of Singlefamily Units 33
of Housing Units 33

Activity funds eligible for DREF (Ike Only)



of Parcels acquired voluntarily
of Parcels acquired by admin settlement

of Parcels acquired by condemnation

of Properties

Proposed budgets for organizations carrying out Activity:

Responsible OrganizationOrganization TypeProposed BudgetFayette, County ofLocal Government\$ 5,631,771.00

Location Description:

Activities shall take place in Fayette County. Zip Codes 78932, 78938, 78940, 78941, 78945, 78946, 78949, 78952, 78954, 78956, 78960, 78961 and 78963.

Activity Description:

Fayette County will provide a buyout program for residential dwellings affected by Hurricane Harvey. Assistance will be provided to homeowners who are located in a floodplain or reside in a repetitive flood area and who agree to relocate to outside the floodplain or a location of reduced flood risk. These activities will meet low to moderate income national objective.

Environmental Assessment: UNDERWAY

Environmental Reviews: None

Activity Attributes: None



Grantee Activity Number: LBAP HMID LMB 20-066-013-

C095 LibertyCounty

Activity Title: Buyout Program

Activity Type:

Acquisition - buyout of residential properties

Project Number:

0007

Projected Start Date:

11/14/2019

Project Draw Block by HUD:

Not Blocked

Activity Draw Block by HUD:

Not Blocked

Block Drawdown By Grantee:

Not Blocked

National Objective:

Low/Mod: Benefit to low- and moderate-income persons/families

Activity Status:

Under Way

Project Title:

Local Buyout/Acquisition Program

Projected End Date:

10/31/2022

Project Draw Block Date by HUD:

08/18/2024 by Denise Hall

Activity Draw Block Date by HUD:

08/18/2024 by Denise Hall

Total Budget:

Grant Number Total Budget Most Impacted and Distressed Budget

B-17-DM-48-0001 \$ 3,560,050.45 \$ 3,560,050.45

B-18-DP-48-0001 \$ 0.00 \$ 0.00

<u>Total:</u> \$ 3,560,050.45 \$ 3,560,050.45

Other Funds: \$ 0.00

Total: \$ 3,560,050.45

Benefit Report Type:

Direct (Households)

Proposed BeneficiariesTotalLowModLow/Mod%# Owner Households4545100.00

of Households 45 45 100.00

Proposed Accomplishments Total

of Singlefamily Units 45
of Housing Units 45

Activity funds eligible for DREF (Ike Only)



of Parcels acquired voluntarily

of Parcels acquired by admin settlement

of Parcels acquired by condemnation

of Properties

Proposed budgets for organizations carrying out Activity:

Responsible OrganizationOrganization TypeProposed BudgetLiberty CountyLocal Government\$ 3,560,050.45

Location Description:

Activities shall take place in Liberty County. Zip Codes 77327, 77328, 77336, 77357, 77368, 77369, 77372, 77533, 77535, 77538, 77561, 77564, 77575 and 77582.

Activity Description:

Environmental Reviews:

Activity Attributes:

Liberty County will provide a buyout program for residential dwellings affected by Hurricane Harvey. Assistance will be provided to homeowners who are located in a floodplain or reside in a repetitive flood area and who agree to relocate to outside the floodplain or a location of reduced flood risk. These activities will meet low to moderate income national objective.

Environmental Assessment: UNDERWAY

Activity Supporting Documents: None

None

None



Grantee Activity Number: LBAP_HMID_LMB_20-066-015-

C108 NewtonCounty

Activity Title: Buyout Program

Activity Type:

Acquisition - buyout of residential properties

Project Number:

0007

Projected Start Date:

12/06/2019

Project Draw Block by HUD:

Not Blocked

Activity Draw Block by HUD:

Not Blocked

Block Drawdown By Grantee:

Not Blocked

National Objective:

Low/Mod: Benefit to low- and moderate-income persons/families

Activity Status:

Under Way

Project Title:

Local Buyout/Acquisition Program

Projected End Date:

01/31/2024

Project Draw Block Date by HUD:

08/18/2024 by Denise Hall

Activity Draw Block Date by HUD:

08/18/2024 by Denise Hall

Total Budget:

Grant Number Total Budget Most Impacted and Distressed Budget

B-17-DM-48-0001 \$ 5,167,238.00 \$ 5,167,238.00

B-18-DP-48-0001 \$ 0.00 \$ 0.00

<u>Total:</u> **\$ 5,167,238.00 \$ 5,167,238.00**

Other Funds: \$ 0.00

Total: \$ 5,167,238.00

Benefit Report Type:

Direct (Households)

Proposed BeneficiariesTotalLowModLow/Mod%# Owner Households4747100.00

of Households 47 47 100.00

Proposed Accomplishments Total

of Singlefamily Units 47
of Housing Units 47

Activity funds eligible for DREF (Ike Only)



of Parcels acquired voluntarily
of Parcels acquired by admin settlement

of Parcels acquired by condemnation

of Properties

Proposed budgets for organizations carrying out Activity:

Responsible OrganizationOrganization TypeProposed BudgetNewton CountyLocal Government\$ 5,167,238.00

Location Description:

Activities shall take place in Newton County. Zip Codes 75928, 75932, 75933, 75951, 75966, 75977, 77612, 77614, 77626 and 77632.

Activity Description:

Newton County will provide a buyout program for residential dwellings affected by Hurricane Harvey. Assistance will be provided to homeowners who are located in a floodplain or reside in a repetitive flood area and who agree to relocate to outside the floodplain or a location of reduced flood risk. These activities will meet low to moderate income national objective.

Environmental Assessment: UNDERWAY

Environmental Reviews: None

Activity Attributes: None



Grantee Activity Number: LBAP_HMID_LMB_20-066-017-

C123 CorpusChristi

Activity Title: Buyout Program

Activity Type:

Acquisition - buyout of residential properties

Project Number:

0007

Projected Start Date:

01/10/2020

Project Draw Block by HUD:

Not Blocked

Activity Draw Block by HUD:

Not Blocked

Block Drawdown By Grantee:

Not Blocked

National Objective:

Low/Mod: Benefit to low- and moderate-income persons/families

Activity Status:

Under Way

Project Title:

Local Buyout/Acquisition Program

Projected End Date:

12/31/2022

Project Draw Block Date by HUD:

08/18/2024 by Denise Hall

Activity Draw Block Date by HUD:

08/18/2024 by Denise Hall

Total Budget:

Grant Number Total Budget Most Impacted and Distressed Budget

B-17-DM-48-0001 \$ 906,537.05 \$ 906,537.05

B-18-DP-48-0001 \$ 0.00 \$ 0.00

<u>Total:</u> **\$ 906,537.05 \$ 906,537.05**

Other Funds: \$ 0.00

Total: \$ 906,537.05

Benefit Report Type:

Direct (Households)

Proposed BeneficiariesTotalLowModLow/Mod%# Owner Households77100.00

of Households 7 7 100.00

7

Proposed Accomplishments Total

of Singlefamily Units 7

of Housing Units
Activity funds eligible for DREF (Ike Only)



of Parcels acquired voluntarily # of Parcels acquired by admin settlement

of Parcels acquired by condemnation

of Properties

Proposed budgets for organizations carrying out Activity:

Responsible Organization Organization Type Proposed Budget

Corpus Christi, City Of Local Government \$ 906,537.05

Location Description:

Activities shall take place in the City of Corpus Christi. Zip Codes 78401 - 78419 and 78471 - 78477.

Activity Description:

The City of Corpus Christi will provide a buyout program for residential dwellings affected by Hurricane Harvey. Assistance will be provided to homeowners who are located in a floodplain or reside in a repetitive flood area and who agree to relocate to outside the floodplain or a location of reduced flood risk. These activities will meet low to moderate income national objective.

Environmental Assessment: UNDERWAY

Environmental Reviews: None

Activity Attributes: None



Grantee Activity Number: LBAP_HMID_LMB_20-066-019-C134_Nome

Activity Title: Buyout Program

Activity Type:

Acquisition - buyout of residential properties

Project Number:

0007

Projected Start Date:

01/23/2020

Project Draw Block by HUD:

Not Blocked

Activity Draw Block by HUD:

Not Blocked

Block Drawdown By Grantee:

Not Blocked

National Objective:

Low/Mod: Benefit to low- and moderate-income persons/families

Activity Status:

Under Way

Project Title:

Local Buyout/Acquisition Program

Projected End Date:

01/31/2022

Project Draw Block Date by HUD:

08/18/2024 by Denise Hall

Activity Draw Block Date by HUD:

08/18/2024 by Denise Hall

Total Budget:

Grant Number Total Budget Most Impacted and Distressed Budget

B-17-DM-48-0001 \$ 796,310.37 \$ 796,310.37

B-18-DP-48-0001 \$ 0.00 \$ 0.00

Total: **\$ 796,310.37 \$ 796,310.37**

Other Funds: \$ 0.00

Total: \$ 796,310.37

Benefit Report Type:

Direct (Households)

Proposed BeneficiariesTotalLowModLow/Mod%# Owner Households1414100.00

of Households 14 14 100.00

Proposed Accomplishments

of Singlefamily Units

14

of Housing Units 14

Activity funds eligible for DREF (Ike Only)

Total acquisition compensation to owners

of Parcels acquired voluntarily

755

of Parcels acquired by admin settlement
of Parcels acquired by condemnation
of Properties

Proposed budgets for organizations carrying out Activity:

Responsible Organization Organization Type Proposed Budget

Nome Local Government \$ 796,310.37

Location Description:

Activities shall take place in the City of Nome. Zip Code 77629.

Activity Description:

The City of Nome will provide a buyout program for residential dwellings affected by Hurricane Harvey. Assistance will be provided to homeowners who are located in a floodplain or reside in a repetitive flood area and who agree to relocate to outside the floodplain or a location of reduced flood risk. These activities will meet low to moderate income national objective.

Environmental Assessment: UNDERWAY

Environmental Reviews: None

Activity Attributes: None



Grantee Activity Number: LBAP_HMID_LMB_20-066-020-

C135 SanJacintoCounty

Activity Title: Buyout Program

Activity Type:

Acquisition - buyout of residential properties

Project Number:

0007

Projected Start Date:

01/20/2020

Project Draw Block by HUD:

Not Blocked

Activity Draw Block by HUD:

Not Blocked

Block Drawdown By Grantee:

Not Blocked

National Objective:

Low/Mod: Benefit to low- and moderate-income persons/families

Activity Status:

Under Way

Project Title:

Local Buyout/Acquisition Program

Projected End Date:

01/31/2023

Project Draw Block Date by HUD:

08/18/2024 by Denise Hall

Activity Draw Block Date by HUD:

08/18/2024 by Denise Hall

Total Budget:

Grant Number Total Budget Most Impacted and Distressed Budget

B-17-DM-48-0001 \$ 8,294,931.34 \$ 8,294,931.34

B-18-DP-48-0001 \$ 0.00 \$ 0.00

<u>Total:</u> **\$ 8,294,931.34 \$ 8,294,931.34**

Other Funds: \$ 0.00

Total: \$ 8,294,931.34

Benefit Report Type:

Direct (Households)

Proposed Beneficiaries Total Low Mod Low/Mod%

Owner Households 78 78 100.00
of Households 78 78 100.00

Proposed Accomplishments Total

of Singlefamily Units 78
of Housing Units 78

Activity funds eligible for DREF (Ike Only)

Total acquisition compensation to owners



of Parcels acquired voluntarily

of Parcels acquired by admin settlement

of Parcels acquired by condemnation

of Properties

Proposed budgets for organizations carrying out Activity:

Responsible OrganizationOrganization TypeProposed BudgetSan Jacinto CountyUnknown\$ 8,294,931.34

Location Description:

Activities shall take place in San Jacinto County. Zip Codes 77320, 77328, 77331, 77340, 77358, 77359, 77364, 77371 and 77378.

Activity Description:

Environmental Reviews:

San Jacinto County will provide a buyout program for residential dwellings affected by Hurricane Harvey. Assistance will be provided to homeowners who are located in a floodplain or reside in a repetitive flood area and who agree to relocate to outside the floodplain or a location of reduced flood risk. These activities will meet low to moderate income national objective.

Environmental Assessment: UNDERWAY

Activity Attributes: None

Activity Supporting Documents: None

None



Grantee Activity Number: LBAP_HMID_LMB_20-066-021-C137_SourLake

Activity Title: Buyout Program

Activity Type:

Acquisition - buyout of residential properties

Project Number:

0007

Projected Start Date:

02/05/2020

Project Draw Block by HUD:

Not Blocked

Activity Draw Block by HUD:

Not Blocked

Block Drawdown By Grantee:

Not Blocked

National Objective:

Low/Mod: Benefit to low- and moderate-income persons/families

Activity Status:

Under Way

Project Title:

Local Buyout/Acquisition Program

Projected End Date:

04/30/2022

Project Draw Block Date by HUD:

08/18/2024 by Denise Hall

Activity Draw Block Date by HUD:

08/18/2024 by Denise Hall

Total Budget:

Grant Number Total Budget Most Impacted and Distressed Budget

B-17-DM-48-0001 \$ 1,213,638.62 \$ 1,213,638.62

B-18-DP-48-0001 \$ 0.00 \$ 0.00

Total: \$ 1,213,638.62 \$ 1,213,638.62

Other Funds: \$ 0.00

Total: \$ 1,213,638.62

Benefit Report Type:

Direct (Households)

Proposed Beneficiaries Total Low Mod Low/Mod%

Owner Households 14 14 100.00 # of Households 14 14 100.00

Proposed Accomplishments

of Singlefamily Units


14

of Housing Units 14

Activity funds eligible for DREF (Ike Only)

Total acquisition compensation to owners

of Parcels acquired voluntarily



of Parcels acquired by admin settlement
of Parcels acquired by condemnation
of Properties

Proposed budgets for organizations carrying out Activity:

Responsible OrganizationOrganization TypeProposed BudgetSour LakeUnknown\$ 1,213,638.62

Location Description:

Activities shall take place in the City of Sour Lake. Zip Code 77659.

Activity Description:

The City of Sour Lake will provide a buyout program for residential dwellings affected by Hurricane Harvey. Assistance will be provided to homeowners who are located in a floodplain or reside in a repetitive flood area and who agree to relocate to outside the floodplain or a location of reduced flood risk. These activities will meet low to moderate income national objective.

Environmental Assessment: UNDERWAY

Environmental Reviews: None

Activity Attributes: None



Grantee Activity Number: LBAP_HMID_LMB_20-066-023-C168_Vidor

Activity Title: Buyout Program

Activity Type:

Acquisition - buyout of residential properties

Project Number:

0007

Projected Start Date:

01/21/2020

Project Draw Block by HUD:

Not Blocked

Activity Draw Block by HUD:

Not Blocked

Block Drawdown By Grantee:

Not Blocked

National Objective:

Low/Mod: Benefit to low- and moderate-income persons/families

Activity Status:

Under Way

Project Title:

Local Buyout/Acquisition Program

Projected End Date:

03/31/2022

Project Draw Block Date by HUD:

08/18/2024 by Denise Hall

Activity Draw Block Date by HUD:

08/18/2024 by Denise Hall

Total Budget:

Grant Number Total Budget Most Impacted and Distressed Budget

B-17-DM-48-0001 \$ 1,263,157.00 \$ 1,263,157.00

B-18-DP-48-0001 \$ 0.00 \$ 0.00

Total: \$ 1,263,157.00 \$ 1,263,157.00

Other Funds: \$ 0.00

Total: \$ 1,263,157.00

Benefit Report Type:

Direct (Households)

Proposed Beneficiaries Total Low Mod Low/Mod%

Owner Households 14 14 100.00 # of Households 14 14 100.00

761

Proposed Accomplishments

of Singlefamily Units

14

of Housing Units 14

Activity funds eligible for DREF (Ike Only)

Total acquisition compensation to owners

of Parcels acquired voluntarily

of Parcels acquired by admin settlement
of Parcels acquired by condemnation
of Properties

Proposed budgets for organizations carrying out Activity:

Responsible OrganizationOrganization TypeProposed BudgetVidorUnknown\$ 1,263,157.00

Location Description:

Activities shall take place in the City of Vidor. Zip Code 77662.

Activity Description:

The City of Vidor will provide a buyout program for residential dwellings affected by Hurricane Harvey. Assistance will be provided to homeowners who are located in a floodplain or reside in a repetitive flood area and who agree to relocate to outside the floodplain or a location of reduced flood risk. These activities will meet low to moderate income national objective.

Environmental Assessment: UNDERWAY

Environmental Reviews: None

Activity Attributes: None



Grantee Activity Number: LBAP_HMID_LMB_20-066-024-C178_Silsbee

Activity Title: Buyout Program

Activity Type:

Acquisition - buyout of residential properties

Project Number:

0007

Projected Start Date:

02/10/2020

Project Draw Block by HUD:

Not Blocked

Activity Draw Block by HUD:

Not Blocked

Block Drawdown By Grantee:

Not Blocked

National Objective:

Low/Mod: Benefit to low- and moderate-income persons/families

Activity Status:

Under Way

Project Title:

Local Buyout/Acquisition Program

Projected End Date:

04/30/2022

Project Draw Block Date by HUD:

08/18/2024 by Denise Hall

Activity Draw Block Date by HUD:

08/18/2024 by Denise Hall

Total Budget:

Grant Number Total Budget Most Impacted and Distressed Budget

B-17-DM-48-0001 \$ 736,285.06 \$ 736,285.06

B-18-DP-48-0001 \$ 0.00 \$ 0.00

<u>Total:</u> **\$ 736,285.06 \$ 736,285.06**

Other Funds: \$ 0.00

Total: \$ 736,285.06

Benefit Report Type:

Direct (Households)

Proposed Beneficiaries Total Low Mod Low/Mod%

Owner Households 6 100.00 # of Households 6 6 100.00

Proposed Accomplishments Total

of Singlefamily Units
of Housing Units

Activity funds eligible for DREF (Ike Only)

Total acquisition compensation to owners

of Parcels acquired voluntarily

Total6



of Parcels acquired by admin settlement # of Parcels acquired by condemnation # of Properties

Proposed budgets for organizations carrying out Activity:

Responsible Organization Organization Type Proposed Budget Silsbee Unknown \$ 736,285.06

Location Description:

Activities shall take place in the City of Silsbee. Zip Code 77656.

Activity Description:

The City of Sisbee will provide a buyout program for residential dwellings affected by Hurricane Harvey. Assistance will be provided to homeowners who are located in a floodplain or reside in a repetitive flood area and who agree to relocate to outside the floodplain or a location of reduced flood risk. These activities will meet low to moderate income national objective.

Environmental Assessment: UNDERWAY

Environmental Reviews: None

Activity Attributes: None



Grantee Activity Number: LBAP_HMID_LMB_20-066-031-C225_Jasper

Activity Title: Buyout Program

Activity Type:

Acquisition - buyout of residential properties

Project Number:

0007

Projected Start Date:

03/11/2020

Project Draw Block by HUD:

Not Blocked

Activity Draw Block by HUD:

Not Blocked

Block Drawdown By Grantee:

Not Blocked

National Objective:

Low/Mod: Benefit to low- and moderate-income persons/families

Activity Status:

Under Way

Project Title:

Local Buyout/Acquisition Program

Projected End Date:

04/30/2022

Project Draw Block Date by HUD:

08/18/2024 by Denise Hall

Activity Draw Block Date by HUD:

08/18/2024 by Denise Hall

Total Budget:

Grant Number Total Budget Most Impacted and Distressed Budget

B-17-DM-48-0001 \$ 683,637.30 \$ 683,637.30

B-18-DP-48-0001 \$ 0.00 \$ 0.00

<u>Total:</u> \$ 683,637.30 \$ 683,637.30

Other Funds: \$ 0.00

Total: \$ 683,637.30

Benefit Report Type:

Direct (Households)

Proposed Beneficiaries Total Low Mod Low/Mod%

Owner Households 5 100.00
of Households 5 5 100.00

Proposed Accomplishments Total

of Singlefamily Units

of Housing Units 5

Activity funds eligible for DREF (Ike Only)

Total acquisition compensation to owners

of Parcels acquired voluntarily

Tota 5



of Parcels acquired by admin settlement # of Parcels acquired by condemnation # of Properties

Proposed budgets for organizations carrying out Activity:

Responsible OrganizationOrganization TypeProposed BudgetJasperUnknown\$ 683,637.30

Location Description:

Activities shall take place in the City of Jasper. Zip Code 75951.

Activity Description:

The City of Jasper will provide a buyout program for residential dwellings affected by Hurricane Harvey. Assistance will be provided to homeowners who are located in a floodplain or reside in a repetitive flood area and who agree to relocate to outside the floodplain or a location of reduced flood risk. These activities will meet low to moderate income national objective.

Environmental Assessment: UNDERWAY

Environmental Reviews: None

Activity Attributes: None



Grantee Activity Number: LBAP_HMID_LMB_20-066-036-

C242 JeffersonCounty

Activity Title: Buyout Program

Activity Type:

Acquisition - buyout of residential properties

Project Number:

0007

Projected Start Date:

02/05/2020

Project Draw Block by HUD:

Not Blocked

Activity Draw Block by HUD:

Not Blocked

Block Drawdown By Grantee:

Not Blocked

National Objective:

Low/Mod: Benefit to low- and moderate-income persons/families

Activity Status:

Under Way

Project Title:

Local Buyout/Acquisition Program

Projected End Date:

04/30/2022

Project Draw Block Date by HUD:

08/18/2024 by Denise Hall

Activity Draw Block Date by HUD:

08/18/2024 by Denise Hall

Total Budget:

Grant Number Total Budget Most Impacted and Distressed Budget

B-17-DM-48-0001 \$ 1,442,048.80 \$ 1,442,048.80

B-18-DP-48-0001 \$ 0.00 \$ 0.00

<u>Total:</u> **\$ 1,442,048.80 \$ 1,442,048.80**

Other Funds: \$ 0.00

Total: \$ 1,442,048.80

Benefit Report Type:

Direct (Households)

Proposed BeneficiariesTotalLowModLow/Mod%# Owner Households1616100.00

of Households 16 100.00

Proposed Accomplishments Total

of Singlefamily Units 16
of Housing Units 16

Activity funds eligible for DREF (Ike Only)

Total acquisition compensation to owners



of Parcels acquired voluntarily

of Parcels acquired by admin settlement

of Parcels acquired by condemnation

of Properties

Proposed budgets for organizations carrying out Activity:

Responsible OrganizationOrganization TypeProposed BudgetJefferson CountyUnknown\$ 1,442,048.80

Location Description:

Activities shall take place in Jefferson County. Zip Codes 77613, 77619, 77622, 77627, 77629, 77640 - 77642, 77651, 77655, 77665, 77701 - 77703, 77705 - 77709 and 77713.

Activity Description:

Jefferson County will provide a buyout program for residential dwellings affected by Hurricane Harvey. Assistance will be provided to homeowners who are located in a floodplain or reside in a repetitive flood area and who agree to relocate to outside the floodplain or a location of reduced flood risk. These activities will meet low to moderate income national objective.

Environmental Assessment: UNDERWAY

Environmental Reviews: None

Activity Attributes: None



Grantee Activity Number: LBAP_HMID_LMB_20-066-037-C245_Pearland

Activity Title: Buyout Program

Activity Type:

Acquisition - buyout of residential properties

Project Number:

0007

Projected Start Date:

03/25/2020

Project Draw Block by HUD:

Not Blocked

Activity Draw Block by HUD:

Not Blocked

Block Drawdown By Grantee:

Not Blocked

National Objective:

Low/Mod: Benefit to low- and moderate-income persons/families

Activity Status:

Under Way

Project Title:

Local Buyout/Acquisition Program

Projected End Date:

04/30/2022

Project Draw Block Date by HUD:

08/18/2024 by Denise Hall

Activity Draw Block Date by HUD:

08/18/2024 by Denise Hall

Total Budget:

Grant Number Total Budget Most Impacted and Distressed Budget

B-17-DM-48-0001 \$ 2,421,472.00 \$ 2,421,472.00

B-18-DP-48-0001 \$ 0.00 \$ 0.00

Total: \$2,421,472.00 \$2,421,472.00

Other Funds: \$ 0.00

Total: \$ 2,421,472.00

Benefit Report Type:

Direct (Households)

Proposed Beneficiaries Total Low Mod Low/Mod%

Owner Households 10 10 100.00 # of Households 10 10 100.00

Proposed Accomplishments Total

of Singlefamily Units 10
of Housing Units 10

Activity funds eligible for DREF (Ike Only)

Total acquisition compensation to owners

of Parcels acquired voluntarily

769



of Parcels acquired by admin settlement
of Parcels acquired by condemnation
of Properties

Proposed budgets for organizations carrying out Activity:

Responsible Organization

Organization Type

Proposed Budget

PEARLAND, CITY OF

Local Government

\$ 2,421,472.00

Location Description:

Activities shall take place in City of Pearland. Zip Codes 77089, 77581 and 77584.

Activity Description:

The City of Pearland will provide a buyout program for residential dwellings affected by Hurricane Harvey. Assistance will be provided to homeowners who are located in a floodplain or reside in a repetitive flood area and who agree to relocate to outside the floodplain or a location of reduced flood risk. These activities will meet low to moderate income national objective.

Environmental Assessment: UNDERWAY

Environmental Reviews: None

Activity Attributes: None



Grantee Activity Number: LBAP_HMID_LMB_20-066-040-C259_Dickinson

Activity Title: Buyout Program

Activity Type:

Acquisition - buyout of residential properties

Project Number:

0007

Projected Start Date:

03/11/2020

Project Draw Block by HUD:

Not Blocked

Activity Draw Block by HUD:

Not Blocked

Block Drawdown By Grantee:

Not Blocked

National Objective:

Low/Mod: Benefit to low- and moderate-income persons/families

Activity Status:

Under Way

Project Title:

Local Buyout/Acquisition Program

Projected End Date:

05/31/2022

Project Draw Block Date by HUD:

08/18/2024 by Denise Hall

Activity Draw Block Date by HUD:

08/18/2024 by Denise Hall

Total Budget:

Grant Number Total Budget Most Impacted and Distressed Budget

B-17-DM-48-0001 \$ 3,538,783.59 \$ 3,538,783.59

B-18-DP-48-0001 \$ 0.00 \$ 0.00

Total: \$3,538,783.59 \$3,538,783.59

Other Funds: \$ 0.00

Total: \$ 3,538,783.59

Benefit Report Type:

Direct (Households)

 Proposed Beneficiaries
 Total
 Low
 Mod
 Low/Mod%

 # Owner Households
 35
 35
 100.00

 # of Households
 35
 35
 100.00

Proposed AccomplishmentsTotal# of Singlefamily Units35# of Housing Units35



Proposed budgets for organizations carrying out Activity:

Responsible OrganizationOrganization TypeProposed BudgetDickinsonUnknown\$ 3,538,783.59

Location Description:

Activities shall take place in the City of Dickinson. Zip Codes 77539 and 77573.

None

Activity Description:

Environmental Reviews:

The City of Dickinson will provide a buyout program for residential dwellings affected by Hurricane Harvey. Assistance will be provided to homeowners who are located in a floodplain or reside in a repetitive flood area and who agree to relocate to outside the floodplain or a location of reduced flood risk. These activities will meet low to moderate income national objective.

Environmental Assessment: UNDERWAY

Activity Attributes: None



Grantee Activity Number: LBAP HMID LMB 20-066-043-

C300 JasperCounty

Activity Title: Buyout Program

Activity Type:

Acquisition - buyout of residential properties

Project Number:

0007

Projected Start Date:

04/13/2020

Project Draw Block by HUD:

Not Blocked

Activity Draw Block by HUD:

Not Blocked

Block Drawdown By Grantee:

Not Blocked

National Objective:

Low/Mod: Benefit to low- and moderate-income persons/families

Activity Status:

Under Way

Project Title:

Local Buyout/Acquisition Program

Projected End Date:

06/30/2022

Project Draw Block Date by HUD:

08/18/2024 by Denise Hall

Activity Draw Block Date by HUD:

08/18/2024 by Denise Hall

Total Budget:

Grant Number Total Budget Most Impacted and Distressed Budget

B-17-DM-48-0001 \$ 4,153,351.00 \$ 4,153,351.00

B-18-DP-48-0001 \$ 0.00 \$ 0.00

<u>Total:</u> **\$4,153,351.00 \$4,153,351.00**

Other Funds: \$ 0.00

Total: \$ 4,153,351.00

Benefit Report Type:

Direct (Households)

Proposed Beneficiaries

Total

Low

Mod

Low/Mod%

Owner Households

35

35

100.00

of Households 35 35 100.00

Proposed Accomplishments Total

of Singlefamily Units 35
of Housing Units 35

Activity funds eligible for DREF (Ike Only)

Total acquisition compensation to owners



of Parcels acquired voluntarily
of Parcels acquired by admin settlement

of Parcels acquired by condemnation

of Properties

Proposed budgets for organizations carrying out Activity:

Responsible OrganizationOrganization TypeProposed BudgetJasper CountyLocal Government\$ 4,153,351.00

Location Description:

Activities shall take place in Jasper County. Zip Codes 75931, 77951, 77956, 77612 and 77615.

None

Activity Description:

Environmental Reviews:

Jasper County will provide a buyout program for residential dwellings affected by Hurricane Harvey. Assistance will be provided to homeowners who are located in a floodplain or reside in a repetitive flood area and who agree to relocate to outside the floodplain or a location of reduced flood risk. These activities will meet low to moderate income national objective.

Environmental Assessment: UNDERWAY

Activity Attributes: None



Grantee Activity Number: LBAP_HMID_LMB_20-066-044-C314_Beaumont

Activity Title: Buyout Program

Activity Type:

Acquisition - buyout of residential properties

Project Number:

0007

Projected Start Date:

04/30/2020

Project Draw Block by HUD:

Not Blocked

Activity Draw Block by HUD:

Not Blocked

Block Drawdown By Grantee:

Not Blocked

National Objective:

Low/Mod: Benefit to low- and moderate-income persons/families

Activity Status:

Under Way

Project Title:

Local Buyout/Acquisition Program

Projected End Date:

06/30/2022

Project Draw Block Date by HUD:

08/18/2024 by Denise Hall

Activity Draw Block Date by HUD:

08/18/2024 by Denise Hall

Total Budget:

Grant Number Total Budget Most Impacted and Distressed Budget

B-17-DM-48-0001 \$ 1,035,904.95 \$ 1,035,904.95

B-18-DP-48-0001 \$ 0.00 \$ 0.00

Total: \$ 1,035,904.95 \$ 1,035,904.95

Other Funds: \$ 0.00

Total: \$ 1,035,904.95

Benefit Report Type:

Direct (Households)

Proposed Beneficiaries Total Low Mod Low/Mod%

Owner Households 9 9 100.00 # of Households 9 9 100.00

Proposed Accomplishments Total

of Singlefamily Units 9
of Housing Units 9

Activity funds eligible for DREF (Ike Only)

Total acquisition compensation to owners

of Parcels acquired voluntarily

775



of Parcels acquired by admin settlement
of Parcels acquired by condemnation
of Properties

Proposed budgets for organizations carrying out Activity:

Responsible OrganizationOrganization TypeProposed BudgetBeaumontUnknown\$ 1,035,904.95

Location Description:

Activities shall take place in City of Beaumont. Zip Codes 77701 - 77703, 77705 - 77709 and 77713.

Activity Description:

The City of Beaumont will provide a buyout program for residential dwellings affected by Hurricane Harvey. Assistance will be provided to homeowners who are located in a floodplain or reside in a repetitive flood area and who agree to relocate to outside the floodplain or a location of reduced flood risk. These activities will meet low to moderate income national objective.

Environmental Assessment: UNDERWAY

Environmental Reviews: None

Activity Attributes: None



Grantee Activity Number: LBAP_HMID_LMB_20-066-048-

C526 OrangeCounty

Activity Title: Buyout Program

Activity Type:

Acquisition - buyout of residential properties

Project Number:

0007

Projected Start Date:

07/02/2020

Project Draw Block by HUD:

Not Blocked

Activity Draw Block by HUD:

Not Blocked

Block Drawdown By Grantee:

Not Blocked

National Objective:

Low/Mod: Benefit to low- and moderate-income persons/families

Activity Status:

Under Way

Project Title:

Local Buyout/Acquisition Program

Projected End Date:

09/29/2022

Project Draw Block Date by HUD:

08/18/2024 by Denise Hall

Activity Draw Block Date by HUD:

Total Budget:

Grant Number Total Budget Most Impacted and Distressed Budget

B-17-DM-48-0001 \$ 2,436,416.15 \$ 2,436,416.15

B-18-DP-48-0001 \$ 0.00 \$ 0.00

<u>Total:</u> **\$ 2,436,416.15 \$ 2,436,416.15**

Other Funds: \$ 0.00

Total: \$ 2,436,416.15

Benefit Report Type:

Direct (Households)

Proposed Beneficiaries	Total	Low	Mod	Low/Mod%
# Renter Households				0.0
# Owner Households	12		12	100.00
# of Households	12		12	100.00

Proposed Accomplishments
of Singlefamily Units

12

of Multifamily Units

of Housing Units 12



Activity funds eligible for DREF (Ike Only)

Total acquisition compensation to owners

of Parcels acquired voluntarily

of Parcels acquired by admin settlement

of Parcels acquired by condemnation

of Properties

Proposed budgets for organizations carrying out Activity:

Responsible OrganizationOrganization TypeProposed BudgetOrange CountyUnknown\$ 2,436,416.15

Location Description:

Activities shall take place in Orange County. Zip Codes 77611, 77630, 77632, 77639 and 77662.

Activity Description:

Orange County will provide a buyout program for residential dwellings affected by Hurricane Harvey. Assistance will be provided to homeowners who are located in a floodplain or reside in a repetitive flood area and who agree to relocate to outside the floodplain or a location of reduced flood risk. These activities will meet low to moderate income national objective.

Environmental Assessment: UNDERWAY

Environmental Reviews: None

Activity Attributes: None



Grantee Activity Number: LBAP_HMID_LMB_20-066-049-

C772_LeagueCity_ACQ

Activity Title: Acquisition Program

Activity Type:

Acquisition - buyout of residential properties

Project Number:

0007

Projected Start Date:

03/26/2021

Project Draw Block by HUD:

Not Blocked

Activity Draw Block by HUD:

Not Blocked

Block Drawdown By Grantee:

Not Blocked

National Objective:

Low/Mod: Benefit to low- and moderate-income persons/families

Activity Status:

Under Way

Project Title:

Local Buyout/Acquisition Program

Projected End Date:

04/30/2023

Project Draw Block Date by HUD:

08/18/2024 by Denise Hall

Activity Draw Block Date by HUD:

Total Budget:

Grant Number Total Budget Most Impacted and Distressed Budget

B-17-DM-48-0001 \$ 6,312,717.00 \$ 6,312,717.00

B-18-DP-48-0001 \$ 0.00 \$ 0.00

<u>Total:</u> **\$ 6,312,717.00 \$ 6,312,717.00**

Other Funds: \$ 0.00

Total: \$ 6,312,717.00

Benefit Report Type:

Direct (Households)

Proposed Beneficiaries	Total	Low	Mod	Low/Mod%
# Renter Households				0.0
# Owner Households	15		15	100.00
# of Households	15		15	100.00

Proposed Accomplishments
of Singlefamily Units

15

of Multifamily Units

of Housing Units 15



Activity funds eligible for DREF (Ike Only)

Total acquisition compensation to owners

of Parcels acquired voluntarily

of Parcels acquired by admin settlement

of Parcels acquired by condemnation

of Properties

Proposed budgets for organizations carrying out Activity:

Responsible OrganizationOrganization TypeProposed BudgetLeague CityUnknown\$ 6,312,717.00

Location Description:

Activities shall take place in the City of League City. Zip Codes 77539, 77546 and 77573.

None

Activity Description:

Environmental Reviews:

The City of League City will provide a buyout program for residential dwellings affected by Hurricane Harvey. Assistance will be provided to homeowners who are located in a floodplain or reside in a repetitive flood area and who agree to relocate to outside the floodplain or a location of reduced flood risk. These activities will meet low to moderate income national objective.

Environmental Assessment: UNDERWAY

Activity Attributes: None



Grantee Activity Number: LBAP_HMID_LMH_20-066-001-

B956 MontgomeryCounty

Activity Title: Buyout Program - Relocation Assistance

Activity Type:

Relocation payments and assistance

Project Number:

0007

Projected Start Date:

11/25/2019

Project Draw Block by HUD:

Not Blocked

Activity Draw Block by HUD:

Not Blocked

Block Drawdown By Grantee:

Not Blocked

National Objective:

Low/Mod: Benefit to low- and moderate-income persons/families

Activity Status:

Under Way

Project Title:

Local Buyout/Acquisition Program

Projected End Date:

11/30/2022

Project Draw Block Date by HUD:

08/18/2024 by Denise Hall

Activity Draw Block Date by HUD:

08/18/2024 by Denise Hall

Total Budget:

Grant Number Total Budget Most Impacted and Distressed Budget

B-17-DM-48-0001 \$ 1,176,000.00 \$ 1,176,000.00

B-18-DP-48-0001 \$ 0.00 \$ 0.00

<u>Total:</u> **\$ 1,176,000.00 \$ 1,176,000.00**

Other Funds: \$ 0.00

Total: \$ 1,176,000.00

Benefit Report Type:

Direct (Households)

Proposed Beneficiaries

Total

Low

Mod

Low/Mod%

Owner Households

34

34

100.00

of Households 34 34 100.00

Proposed Accomplishments

Activity funds eligible for DREF (Ike Only)

of Non-business Organizations benefitting

of Businesses

Total



Proposed budgets for organizations carrying out Activity:

Responsible Organization Type Proposed Budget

Montgomery Unknown \$1,176,000.00

Location Description:

Activities shall take place in Montgomery County. Zip Codes 77301 - 77306, 77316, 77318, 77328, 77333, 77339, 77535 - 77538, 77362, 77365, 77372, 77378, 77380 - 77382, 77384 - 77386, 77387 and 77447.

Activity Description:

Montgomery County will provide a buyout program for residential dwellings affected by Hurricane Harvey. Assistance will be provided to homeowners who are located in a floodplain or reside in a repetitive flood area and who agree to relocate to outside the floodplain or a location of reduced flood risk. These activities will meet low to moderate income national objective.

Environmental Assessment	: UNDERWAY		
Environmental Reviews:	None		
Activity Attributes:	None		
Activity Supporting Documents:		None	



Grantee Activity Number: LBAP HMID LMH 20-066-006-

C038 FortBendCounty DPA

Activity Title: Buyout Program - Down-Payment Assistance

Activity Type:

Homeownership Assistance to low- and moderate-income

Project Number:

0007

Projected Start Date:

11/06/2019

Project Draw Block by HUD:

Not Blocked

Activity Draw Block by HUD:

Not Blocked

Block Drawdown By Grantee:

Not Blocked

National Objective:

Low/Mod: Benefit to low- and moderate-income persons/families

Activity Status:

Under Way

Project Title:

Local Buyout/Acquisition Program

Projected End Date:

10/31/2022

Project Draw Block Date by HUD:

08/18/2024 by Denise Hall

Activity Draw Block Date by HUD:

08/18/2024 by Denise Hall

Total Budget:

Grant Number Most Impacted and Distressed Budget Total Budget

B-17-DM-48-0001 \$ 1,036,000.00 \$ 1,036,000.00

B-18-DP-48-0001 \$ 0.00 \$ 0.00

Total: \$ 1,036,000.00 \$ 1,036,000.00

Other Funds: \$ 0.00

Total: \$ 1,036,000.00

Benefit Report Type:

Direct (Households)

Proposed Beneficiaries Total Mod Low/Mod% Low 70 # Owner Households 70 100.00

of Households 70 70 100.00

Proposed Accomplishments Total

of Singlefamily Units 70 70

of Housing Units



Proposed budgets for organizations carrying out Activity:

Responsible Organization

Organization Type

Proposed Budget

Fort Bend County

Local Government

\$ 1,036,000.00

Location Description:

Activities shall take place in Fort Bend County. Zip Codes 77053, 77083, 77099, 77406, 77407, 77417, 77423, 77435, 77441, 77444, 77450, 77451, 77459, 77461, 77464, 77469, 77471, 77476, 77477, 77478, 77479, 77481, 77485, 77487, 77489, 77494, 77498, 77545, 77583 and 77584.

Activity Description:

Fort Bend County will provide a buyout program for residential dwellings affected by Hurricane Harvey. Assistance will be provided to homeowners who are located in a floodplain or reside in a repetitive flood area and who agree to relocate to outside the floodplain or a location of reduced flood risk. These activities will meet low to moderate income national objective.

the floodplain or a location of reduced	flood risk. These activitie	es will meet low to moderate income national objective.
Environmental Assessment	: UNDERWAY	
Environmental Reviews:	None	
Activity Attributes:	None	
Activity Supporting Documents:		None



Grantee Activity Number: LBAP_HMID_LMH_20-066-006-

C038 FortBendCounty RA

Activity Title: Buyout Program - Relocation Assistance

Activity Type:

Relocation payments and assistance

Project Number:

0007

Projected Start Date:

11/06/2019

Project Draw Block by HUD:

Not Blocked

Activity Draw Block by HUD:

Not Blocked

Block Drawdown By Grantee:

Not Blocked

National Objective:

Low/Mod: Benefit to low- and moderate-income persons/families

Activity Status:

Under Way

Project Title:

Local Buyout/Acquisition Program

Projected End Date:

10/31/2022

Project Draw Block Date by HUD:

08/18/2024 by Denise Hall

Activity Draw Block Date by HUD:

08/18/2024 by Denise Hall

Total Budget:

Grant Number Total Budget Most Impacted and Distressed Budget

B-17-DM-48-0001 \$ 700,000.00 \$ 700,000.00

B-18-DP-48-0001 \$ 0.00 \$ 0.00

<u>Total:</u> **\$700,000.00 \$700,000.00**

Other Funds: \$ 0.00

Total: \$ 700,000.00

Benefit Report Type:

Direct (Households)

 Proposed Beneficiaries
 Total
 Low
 Mod
 Low/Mod%

 # Owner Households
 70
 70
 100.00

 # of Households
 70
 70
 100.00

Proposed budgets for organizations carrying out Activity:

Responsible Organization Organization Proposed Budget



Fort Bend County Local Government \$700,000.00

Location Description:

Activities shall take place in Fort Bend County. Zip Codes 77053, 77083, 77099, 77406, 77407, 77417, 77423, 77435, 77441, 77444, 77450, 77451, 77459, 77461, 77464, 77469, 77471, 77476, 77477, 77478, 77479, 77481, 77485, 77487, 77489, 77494, 77498, 77545, 77583 and 77584.

Activity Description:

Fort Bend County will provide a buyout program for residential dwellings affected by Hurricane Harvey. Assistance will be provided to homeowners who are located in a floodplain or reside in a repetitive flood area and who agree to relocate to outside the floodplain or a location of reduced flood risk. These activities will meet low to moderate income national objective.

Environmental Assessment	: UNDERWAY		
Environmental Reviews:	None		
Activity Attributes:	None		
Activity Supporting Documents:		None	



Grantee Activity Number: LBAP_HMID_LMH_20-066-015-

C108 NewtonCounty DPA

Activity Title: Buyout Program - Down-Payment Assistance

Activity Type:

Homeownership Assistance to low- and moderate-income

Project Number:

0007

Projected Start Date:

12/06/2019

Project Draw Block by HUD:

Not Blocked

Activity Draw Block by HUD:

Not Blocked

Block Drawdown By Grantee:

Not Blocked

National Objective:

Low/Mod: Benefit to low- and moderate-income persons/families

Activity Status:

Under Way

Project Title:

Local Buyout/Acquisition Program

Projected End Date:

01/31/2024

Project Draw Block Date by HUD:

08/18/2024 by Denise Hall

Activity Draw Block Date by HUD:

08/18/2024 by Denise Hall

Total Budget:

Grant Number Total Budget Most Impacted and Distressed Budget

B-17-DM-48-0001 \$ 1,360,370.00 \$ 1,360,370.00

B-18-DP-48-0001 \$ 0.00 \$ 0.00

<u>Total:</u> **\$ 1,360,370.00 \$ 1,360,370.00**

Other Funds: \$ 0.00

Total: \$ 1,360,370.00

Benefit Report Type:

Direct (Households)

 Proposed Beneficiaries
 Total
 Low
 Mod
 Low/Mod%

 # Owner Households
 43
 43
 100.00

 # of Households
 43
 43
 100.00

Proposed AccomplishmentsTotal# of Singlefamily Units43# of Housing Units43



Proposed budgets for organizations carrying out Activity:

Responsible Organization

Organization Type

Proposed Budget

Newton County

Local Government

\$ 1,360,370.00

Location Description:

Activities shall take place in Newton County. Zip Codes 75928, 75932, 75933, 75951, 75966, 75977, 77612, 77614, 77626 and 77632.

Activity Description:

Newton County will provide a buyout program for residential dwellings affected by Hurricane Harvey. Assistance will be provided to homeowners who are located in a floodplain or reside in a repetitive flood area and who agree to relocate to outside the floodplain or a location of reduced flood risk. These activities will meet low to moderate income national objective.

Environmental Assessment: UNDERWAY

Environmental Reviews: None

Activity Attributes: None



Grantee Activity Number: LBAP_HMID_LMH_20-066-015-

C108 NewtonCounty RA

Activity Title: Buyout Program - Relocation Assistance

Activity Type:

Relocation payments and assistance

Project Number:

0007

Projected Start Date:

12/06/2019

Project Draw Block by HUD:

Not Blocked

Activity Draw Block by HUD:

Not Blocked

Block Drawdown By Grantee:

Not Blocked

National Objective:

Low/Mod: Benefit to low- and moderate-income persons/families

Activity Status:

Under Way

Project Title:

Local Buyout/Acquisition Program

Projected End Date:

01/31/2024

Project Draw Block Date by HUD:

08/18/2024 by Denise Hall

Activity Draw Block Date by HUD:

08/18/2024 by Denise Hall

Total Budget:

Grant Number Total Budget Most Impacted and Distressed Budget

B-17-DM-48-0001 \$ 188,000.00 \$ 188,000.00

B-18-DP-48-0001 \$ 0.00 \$ 0.00

<u>Total:</u> **\$ 188,000.00 \$ 188,000.00**

Other Funds: \$ 0.00

Total: \$ 188,000.00

Benefit Report Type:

Direct (Households)

 Proposed Beneficiaries
 Total
 Low
 Mod
 Low/Mod%

 # Owner Households
 47
 47
 100.00

 # of Households
 47
 47
 100.00

Proposed budgets for organizations carrying out Activity:

Responsible Organization Organization Proposed Budget



Newton County Local Government \$188,000.00

Location Description:

Activities shall take place in Newton County. Zip Codes 75928, 75932, 75933, 75951, 75966, 75977, 77612, 77614, 77626 and 77632.

Activity Description:

Newton County will provide a buyout program for residential dwellings affected by Hurricane Harvey. Assistance will be provided to homeowners who are located in a floodplain or reside in a repetitive flood area and who agree to relocate to outside the floodplain or a location of reduced flood risk. These activities will meet low to moderate income national objective.

Environmental Assessment: UNDERWAY

Environmental Reviews: None

Activity Attributes: None



Grantee Activity Number: LBAP_HMID_LMH_20-066-022-

C166 RoseCity DPA

Activity Title: Acquisition Program - Down-Payment

Assistance

Activity Type:

Homeownership Assistance to low- and moderate-income

Project Number:

0007

Projected Start Date:

02/10/2020

Project Draw Block by HUD:

Not Blocked

Activity Draw Block by HUD:

Not Blocked

Block Drawdown By Grantee:

Not Blocked

National Objective:

Low/Mod: Benefit to low- and moderate-income persons/families

Activity Status:

Under Way

Project Title:

Local Buyout/Acquisition Program

Projected End Date:

04/30/2022

Project Draw Block Date by HUD:

08/18/2024 by Denise Hall

Activity Draw Block Date by HUD:

08/18/2024 by Denise Hall

Total Budget:

Grant Number Total Budget Most Impacted and Distressed Budget

B-17-DM-48-0001 \$ 385,000.00 \$ 385,000.00

B-18-DP-48-0001 \$ 0.00 \$ 0.00

<u>Total:</u> \$ 385,000.00 \$ 385,000.00

Other Funds: \$ 0.00

Total: \$ 385,000.00

Benefit Report Type:

Direct (Households)

Proposed BeneficiariesTotalLowModLow/Mod%# Owner Households1111100.00# of Households1111100.00

Proposed Accomplishments

of Singlefamily Units

11

of Singlefamily Units 11
of Housing Units 11



Proposed budgets for organizations carrying out Activity:

Activity Supporting Documents:

Responsible Organization		Organization Type	Proposed Budget
Rose City		Unknown	\$ 385,000.00
Location Description:			
Activities shall take place in the City of	Rose City. Zip Code 77662.		
Activity Description:			
The City if Rose City will provide an ac be provided to homeowners who are lo outside the floodplain or a location of re	cated in a floodplain or reside in a	repetitive flood area and who ag	ree to relocate to
Environmental Assessment	: UNDERWAY		
Environmental Reviews:	None		
Activity Attributes:	None		

None



Grantee Activity Number: LBAP HMID LMH 20-066-022-

C166 RoseCity RA

Activity Title: Acquisition Program - Relocation Assistance

Activity Type:

Relocation payments and assistance

Project Number:

0007

Projected Start Date:

02/10/2020

Project Draw Block by HUD:

Not Blocked

Activity Draw Block by HUD:

Not Blocked

Block Drawdown By Grantee:

Not Blocked

National Objective:

Low/Mod: Benefit to low- and moderate-income persons/families

Activity Status:

Under Way

Project Title:

Local Buyout/Acquisition Program

Projected End Date:

04/30/2022

Project Draw Block Date by HUD:

08/18/2024 by Denise Hall

Activity Draw Block Date by HUD:

08/18/2024 by Denise Hall

Total Budget:

Grant Number Total Budget Most Impacted and Distressed Budget

B-17-DM-48-0001 \$ 55,000.00 \$ 55,000.00 B-18-DP-48-0001 \$ 0.00 \$ 0.00

<u>Total:</u> <u>\$55,000.00</u> <u>\$55,000.00</u>

Other Funds: \$ 0.00

Total: \$ 55,000.00

Benefit Report Type:

Direct (Households)

 Proposed Beneficiaries
 Total
 Low
 Mod
 Low/Mod%

 # Owner Households
 11
 11
 100.00

 # of Households
 11
 11
 100.00

Proposed Accomplishments Total

Activity funds eligible for DREF (Ike Only)

of Non-business Organizations benefitting

of Businesses





Activity Supporting Documents:

Responsible Organization		Organization Type	Proposed Budget
Rose City		Unknown	\$ 55,000.00
Location Description:			
Activities shall take place in the City of F	Rose City. Zip Code 77662.		
Activity Description:			
be provided to homeowners who are loc	quisition program for residential dwellings cated in a floodplain or reside in a repetiti duced flood risk. These activities will med	ive flood area and who agre	e to relocate to
Environmental Assessment:	UNDERWAY		
Environmental Reviews:	None		
Activity Attributes:	lone		

None



Grantee Activity Number: LBAP HMID LMH 20-066-023-

C168 Vidor DPA

Activity Title: Buyout Program - Down-Payment Assistance

Activity Type:

Homeownership Assistance to low- and moderate-income

Project Number:

0007

Projected Start Date:

01/21/2020

Project Draw Block by HUD:

Not Blocked

Activity Draw Block by HUD:

Not Blocked

Block Drawdown By Grantee:

Not Blocked

National Objective:

Low/Mod: Benefit to low- and moderate-income persons/families

Activity Status:

Under Way

Project Title:

Local Buyout/Acquisition Program

Projected End Date:

03/31/2022

Project Draw Block Date by HUD:

08/18/2024 by Denise Hall

Activity Draw Block Date by HUD:

08/18/2024 by Denise Hall

Total Budget:

Grant Number Total Budget Most Impacted and Distressed Budget

B-17-DM-48-0001 \$ 126,000.00 \$ 126,000.00

B-18-DP-48-0001 \$ 0.00 \$ 0.00

<u>Total:</u> **\$ 126,000.00 \$ 126,000.00**

Other Funds: \$ 0.00

Total: \$ 126,000.00

Benefit Report Type:

Direct (Households)

 Proposed Beneficiaries
 Total
 Low
 Mod
 Low/Mod%

 # Owner Households
 14
 14
 100.00

 # of Households
 14
 14
 100.00

Proposed AccomplishmentsTotal# of Singlefamily Units14# of Housing Units14



Responsible OrganizationOrganization TypeProposed BudgetVidorUnknown\$ 126,000.00

Location Description:

Activities shall take place in the City of Vidor. Zip Code 77662.

Activity Description:

The City of Vidor will provide a buyout program for residential dwellings affected by Hurricane Harvey. Assistance will be provided to homeowners who are located in a floodplain or reside in a repetitive flood area and who agree to relocate to outside the floodplain or a location of reduced flood risk. These activities will meet low to moderate income national objective.

Environmental Assessment: UNDERWAY

Environmental Reviews: None

Activity Attributes: None



Grantee Activity Number: LBAP_HMID_LMH_20-066-023-C168_Vidor_RA

Activity Title: Buyout Program - Relocation Assistance

Activity Type:

Relocation payments and assistance

Project Number:

0007

Projected Start Date:

01/21/2020

Project Draw Block by HUD:

Not Blocked

Activity Draw Block by HUD:

Not Blocked

Block Drawdown By Grantee:

Not Blocked

National Objective:

Low/Mod: Benefit to low- and moderate-income persons/families

Activity Status:

Under Way

Project Title:

Local Buyout/Acquisition Program

Projected End Date:

03/31/2022

Project Draw Block Date by HUD:

08/18/2024 by Denise Hall

Activity Draw Block Date by HUD:

08/18/2024 by Denise Hall

Total Budget:

Grant Number Total Budget Most Impacted and Distressed Budget

B-17-DM-48-0001 \$ 63,000.00 \$ 63,000.00

B-18-DP-48-0001 \$ 0.00 \$ 0.00

Total: \$63,000.00 \$63,000.00

Other Funds: \$ 0.00

Total: \$ 63,000.00

Benefit Report Type:

Direct (Households)

Proposed BeneficiariesTotalLowModLow/Mod%# Owner Households1414100.00# of Households1414100.00

Proposed budgets for organizations carrying out Activity:

Responsible Organization Organization Proposed Budget



Vidor Unknown \$63,000.00

Location Description:

Activities shall take place in the City of Vidor. Zip Code 77662.

Activity Description:

The City of Vidor will provide a buyout program for residential dwellings affected by Hurricane Harvey. Assistance will be provided to homeowners who are located in a floodplain or reside in a repetitive flood area and who agree to relocate to outside the floodplain or a location of reduced flood risk. These activities will meet low to moderate income national objective.

Environmental Assessment: UNDERWAY

Environmental Reviews: None

Activity Attributes: None



Grantee Activity Number: LBAP_HMID_LMH_20-066-024-C178_Silsbee

Activity Title: Buyout Program - Relocation Assistance

Activity Type:

Relocation payments and assistance

Project Number:

0007

Projected Start Date:

02/10/2020

Project Draw Block by HUD:

Not Blocked

Activity Draw Block by HUD:

Not Blocked

Block Drawdown By Grantee:

Not Blocked

National Objective:

Low/Mod: Benefit to low- and moderate-income persons/families

Activity Status:

Under Way

Project Title:

Local Buyout/Acquisition Program

Projected End Date:

04/30/2022

Project Draw Block Date by HUD:

08/18/2024 by Denise Hall

Activity Draw Block Date by HUD:

08/18/2024 by Denise Hall

Total Budget:

Grant Number Total Budget Most Impacted and Distressed Budget

B-17-DM-48-0001 \$ 30,000.00 \$ 30,000.00

B-18-DP-48-0001 \$ 0.00 \$ 0.00

<u>Total:</u> \$30,000.00 \$30,000.00

Other Funds: \$ 0.00

Total: \$ 30,000.00

Benefit Report Type:

Direct (Households)

Proposed BeneficiariesTotalLowModLow/Mod%# Owner Households66100.00# of Households66100.00

Proposed budgets for organizations carrying out Activity:

Responsible Organization Organization Proposed Budget



Silsbee Unknown \$30,000.00

Location Description:

Activities shall take place in the City of Silsbee. Zip Code 77656.

Activity Description:

The City of Silsbee will provide a Buyout program for residential dwellings affected by Hurricane Harvey. Assistance will be provided to homeowners who are located in a floodplain or reside in a repetitive flood area and who agree to relocate to outside the floodplain or a location of reduced flood risk. These activities will meet low to moderate income national objective.

Environmental Assessment: UNDERWAY

Environmental Reviews: None

Activity Attributes: None



Grantee Activity Number: LBAP_HMID_LMH_20-066-025-

C202 BridgeCity

Activity Title: Acquisition Program - Relocation Assistance

Activity Type:

Relocation payments and assistance

Project Number:

0007

Projected Start Date:

01/27/2020

Project Draw Block by HUD:

Not Blocked

Activity Draw Block by HUD:

Not Blocked

Block Drawdown By Grantee:

Not Blocked

National Objective:

Low/Mod: Benefit to low- and moderate-income persons/families

Activity Status:

Under Way

Project Title:

Local Buyout/Acquisition Program

Projected End Date:

04/30/2022

Project Draw Block Date by HUD:

08/18/2024 by Denise Hall

Activity Draw Block Date by HUD:

08/18/2024 by Denise Hall

Total Budget:

Grant Number Total Budget Most Impacted and Distressed Budget

B-17-DM-48-0001 \$ 45,032.29 \$ 45,032.29

B-18-DP-48-0001 \$ 0.00 \$ 0.00

<u>Total:</u> **\$45,032.29 \$45,032.29**

Other Funds: \$ 0.00

Total: \$ 45,032.29

Benefit Report Type:

Direct (Households)

Proposed BeneficiariesTotalLowModLow/Mod%# Owner Households99100.00# of Households99100.00

Proposed budgets for organizations carrying out Activity:

Responsible Organization Organization Proposed Budget



Bridge City Local Government \$45,032.29

Location Description:

Activities shall take place in the City of Bridge City. Zip Code 77611.

Activity Description:

The City of Bridge City will provide an acquisition program for residential dwellings affected by Hurricane Harvey. Assistance will be provided to homeowners who are located in a floodplain or reside in a repetitive flood area and who agree to relocate to outside the floodplain or a location of reduced flood risk. These activities will meet low to moderate income national objective.

Environmental Assessment: UNDERWAY

Environmental Reviews: None

Activity Attributes: None



Grantee Activity Number: LBAP_HMID_LMH_20-066-029-

C223 WestOrange HA

Activity Title: Acquisition Program - Down-Payment

Assistance

Activity Type:

Homeownership Assistance to low- and moderate-income

Project Number:

0007

Projected Start Date:

02/03/2020

Project Draw Block by HUD:

Not Blocked

Activity Draw Block by HUD:

Not Blocked

Block Drawdown By Grantee:

Not Blocked

National Objective:

Low/Mod: Benefit to low- and moderate-income persons/families

Activity Status:

Under Way

Project Title:

Local Buyout/Acquisition Program

Projected End Date:

04/30/2022

Project Draw Block Date by HUD:

08/18/2024 by Denise Hall

Activity Draw Block Date by HUD:

08/18/2024 by Denise Hall

Total Budget:

Grant Number Total Budget Most Impacted and Distressed Budget

B-17-DM-48-0001 \$ 525,000.00 \$ 525,000.00

B-18-DP-48-0001 \$ 0.00 \$ 0.00

<u>Total:</u> **\$ 525,000.00 \$ 525,000.00**

Other Funds: \$ 0.00

Total: \$ 525,000.00

Benefit Report Type:

Direct (Households)

 Proposed Beneficiaries
 Total
 Low
 Mod
 Low/Mod%

 # Owner Households
 20
 20
 100.00

 # of Households
 20
 20
 100.00

Proposed Accomplishments Total

of Singlefamily Units 20
of Housing Units 20



None

Responsible Organization Organization Type Proposed Budget West Orange Unknown \$ 525,000.00

Location Description:

Activities shall take place in the City of West Orange. Zip Code 77630.

Activity Description:

The City of West Orange will provide an acquisition program for residential dwellings affected by Hurricane Harvey. Assistance will be provided to homeowners who are located in a floodplain or reside in a repetitive flood area and who agree to relocate to outside the floodplain or a location of reduced flood risk. These activities will meet low to moderate income national objective.

Environmental Assessment: UNDERWAY **Environmental Reviews:**

Activity Attributes: None



Grantee Activity Number: LBAP HMID LMH 20-066-029-

C223 WestOrange RA

Activity Title: Acquisition Program - Relocation Assistance

Activity Type:

Relocation payments and assistance

Project Number:

0007

Projected Start Date:

02/03/2020

Project Draw Block by HUD:

Not Blocked

Activity Draw Block by HUD:

Not Blocked

Block Drawdown By Grantee:

Not Blocked

National Objective:

Low/Mod: Benefit to low- and moderate-income persons/families

Activity Status:

Under Way

Project Title:

Local Buyout/Acquisition Program

Projected End Date:

04/30/2022

Project Draw Block Date by HUD:

08/18/2024 by Denise Hall

Activity Draw Block Date by HUD:

08/18/2024 by Denise Hall

Total Budget:

Grant Number Total Budget Most Impacted and Distressed Budget

B-17-DM-48-0001 \$ 100,000.00 \$ 100,000.00

B-18-DP-48-0001 \$ 0.00 \$ 0.00

<u>Total:</u> **\$ 100,000.00 \$ 100,000.00**

Other Funds: \$ 0.00

Total: \$ 100,000.00

Benefit Report Type:

Direct (Households)

 Proposed Beneficiaries
 Total
 Low
 Mod
 Low/Mod%

 # Owner Households
 20
 20
 100.00

 # of Households
 20
 20
 100.00

Proposed budgets for organizations carrying out Activity:

Responsible Organization Organization Proposed Budget



West Orange Unknown \$100,000.00

Location Description:

Activities shall take place in the City of West Orange. Zip Code 77630.

Activity Description:

The City of West Orange will provide an acquisition program for residential dwellings affected by Hurricane Harvey. Assistance will be provided to homeowners who are located in a floodplain or reside in a repetitive flood area and who agree to relocate to outside the floodplain or a location of reduced flood risk. These activities will meet low to moderate income national objective.

Environmental Assessment: UNDERWAY

Environmental Reviews: None

Activity Attributes: None



Grantee Activity Number: LBAP_HMID_LMH_20-066-034-

C232 PortArthur DPA

Activity Title: Down-Payment Assistance

Activity Type:

Homeownership Assistance to low- and moderate-income

Project Number:

0007

Projected Start Date:

10/28/2020

Project Draw Block by HUD:

Not Blocked

Activity Draw Block by HUD:

Not Blocked

Block Drawdown By Grantee:

Not Blocked

National Objective:

Low/Mod: Benefit to low- and moderate-income persons/families

Activity Status:

Under Way

Project Title:

Local Buyout/Acquisition Program

Projected End Date:

12/30/2022

Project Draw Block Date by HUD:

08/18/2024 by Denise Hall

Activity Draw Block Date by HUD:

Total Budget:

Grant Number Total Budget Most Impacted and Distressed Budget

B-17-DM-48-0001 \$ 1,085,000.00 \$ 1,085,000.00

B-18-DP-48-0001 \$ 0.00 \$ 0.00

<u>Total:</u> **\$ 1,085,000.00 \$ 1,085,000.00**

Other Funds: \$ 0.00

Total: \$ 1,085,000.00

Benefit Report Type:

Direct (Households)

Proposed BeneficiariesTotalLowModLow/Mod%# Owner Households2222100.00# of Households2222100.00

Proposed Accomplishments

of Singlefamily Units

22

of Multifamily Units

of Housing Units 22



Responsible OrganizationOrganization TypeProposed BudgetPort ArthurUnknown\$ 1,085,000.00

Location Description:

Activities shall take place in the City of Port Arthur. Zip Codes 77640 - 77642.

Activity Description:

The City of Port Arthur will provide an acquisition program for residential dwellings affected by Hurricane Harvey. Assistance will be provided to homeowners who are located in a floodplain or reside in a repetitive flood area and who agree to relocate to outside the floodplain or a location of reduced flood risk. These activities will meet low to moderate income national objective.

outside the hoodplain of a location of t	educed 1100d 115k. Triese	e activities will meet low	to moderate income natio	nai objective.
Environmental Assessment	: UNDERWAY			
Environmental Reviews:	None			
Activity Attributes:	None			
Activity Supporting Documents:		None		



Grantee Activity Number: LBAP_HMID_LMH_20-066-034-

C232_PortArthur_RA

Activity Title: Relocation Assistance

Activity Type:

Relocation payments and assistance

Project Number:

0007

Projected Start Date:

10/28/2020

Project Draw Block by HUD:

Not Blocked

Activity Draw Block by HUD:

Not Blocked

Block Drawdown By Grantee:

Not Blocked

National Objective:

Low/Mod: Benefit to low- and moderate-income persons/families

Activity Status:

Under Way

Project Title:

Local Buyout/Acquisition Program

Projected End Date:

12/30/2022

Project Draw Block Date by HUD:

08/18/2024 by Denise Hall

Activity Draw Block Date by HUD:

Total Budget:

Grant Number Total Budget Most Impacted and Distressed Budget

B-17-DM-48-0001 \$ 155,000.00 \$ 155,000.00

B-18-DP-48-0001 \$ 0.00 \$ 0.00

<u>Total:</u> **\$ 155,000.00 \$ 155,000.00**

Other Funds: \$ 0.00

Total: \$ 155,000.00

Benefit Report Type:

Direct (Households)

Proposed Beneficiaries	Total	Low	Mod	Low/Mod%
# Renter Households				0.0
# Owner Households	22		22	100.00
# of Households	22		22	100.00



Responsible OrganizationOrganization TypeProposed BudgetPort ArthurUnknown\$ 155,000.00

Location Description:

Activities shall take place in the City of Port Arthur. Zip codes 77640 - 77642.

Activity Description:

The City of Port Arthur will provide an acquisition program for residential dwellings affected by Hurricane Harvey. Assistance will be provided to homeowners who are located in a floodplain or reside in a repetitive flood area and who agree to relocate to outside the floodplain or a location of reduced flood risk. These activities will meet low to moderate income national objective.

outside the hoodplain of a location of i	educed 11000 115K. These	e activities will meet low to	Thoderate income national	objective.
Environmental Assessment	: UNDERWAY			
Environmental Reviews:	None			
Activity Attributes:	None			
Activity Supporting Documents:		None		



Grantee Activity Number: LBAP_HMID_LMH_20-066-035-

C237 PineForest DPA

Activity Title: Acquisition Program - Down-Payment

Assistance

Activity Type:

Homeownership Assistance to low- and moderate-income

Project Number:

0007

Projected Start Date:

02/14/2020

Project Draw Block by HUD:

Not Blocked

Activity Draw Block by HUD:

Not Blocked

Block Drawdown By Grantee:

Not Blocked

National Objective:

Low/Mod: Benefit to low- and moderate-income persons/families

Activity Status:

Under Way

Project Title:

Local Buyout/Acquisition Program

Projected End Date:

04/30/2022

Project Draw Block Date by HUD:

08/18/2024 by Denise Hall

Activity Draw Block Date by HUD:

08/18/2024 by Denise Hall

Total Budget:

Grant Number Total Budget Most Impacted and Distressed Budget

B-17-DM-48-0001 \$ 140,000.00 \$ 140,000.00

B-18-DP-48-0001 \$ 0.00 \$ 0.00

<u>Total:</u> **\$ 140,000.00 \$ 140,000.00**

Other Funds: \$ 0.00

Total: \$ 140,000.00

Benefit Report Type:

Direct (Households)

Proposed BeneficiariesTotalLowModLow/Mod%# Owner Households77100.00

of Households 7 7 100.00

Proposed Accomplishments Total

of Singlefamily Units 7
of Housing Units 7



Responsible OrganizationOrganization TypeProposed BudgetPine ForestUnknown\$ 140,000.00

Location Description:

Activities shall take place in the City of Pine Forest. Zip Code 77662.

Activity Description:

The City of Pine Forest will provide an acquisition program for residential dwellings affected by Hurricane Harvey. Assistance will be provided to homeowners who are located in a floodplain or reside in a repetitive flood area and who agree to relocate to outside the floodplain or a location of reduced flood risk. These activities will meet low to moderate income national objective.

Environmental Assessment: UNDERWAY

Environmental Reviews: None

Activity Attributes: None

Activity Supporting Documents: None



Grantee Activity Number: LBAP_HMID_LMH_20-066-036-

C242 JeffersonCounty DPA

Activity Title: Buyout Program - Down-Payment Assistance

Activity Type:

Homeownership Assistance to low- and moderate-income

Project Number:

0007

Projected Start Date:

02/05/2020

Project Draw Block by HUD:

Not Blocked

Activity Draw Block by HUD:

Not Blocked

Block Drawdown By Grantee:

Not Blocked

National Objective:

Low/Mod: Benefit to low- and moderate-income persons/families

Activity Status:

Under Way

Project Title:

Local Buyout/Acquisition Program

Projected End Date:

04/30/2022

Project Draw Block Date by HUD:

08/18/2024 by Denise Hall

Activity Draw Block Date by HUD:

08/18/2024 by Denise Hall

Total Budget:

Grant Number Total Budget Most Impacted and Distressed Budget

B-17-DM-48-0001 \$ 560,000.00 \$ 560,000.00

B-18-DP-48-0001 \$ 0.00 \$ 0.00

<u>Total:</u> **\$ 560,000.00 \$ 560,000.00**

Other Funds: \$ 0.00

Total: \$ 560,000.00

Benefit Report Type:

Direct (Households)

 Proposed Beneficiaries
 Total
 Low
 Mod
 Low/Mod%

 # Owner Households
 16
 16
 100.00

 # of Households
 16
 16
 100.00

Proposed AccomplishmentsTotal# of Singlefamily Units16# of Housing Units16



Responsible Organization

Organization Type

Proposed Budget

Jefferson County

Unknown

\$ 560,000.00

Location Description:

Activities shall take place in Jefferson County. Zip Codes 77613, 77619, 77622, 77627, 77629, 77640 - 77642, 77651, 77655, 77665, 77701 - 77703, 77705 - 77709 and 77713.

Activity Description:

Jefferson County will provide a buyout program for residential dwellings affected by Hurricane Harvey. Assistance will be provided to homeowners who are located in a floodplain or reside in a repetitive flood area and who agree to relocate to outside the floodplain or a location of reduced flood risk. These activities will meet low to moderate income national objective.

Environmental Assessment: UNDERWAY

Environmental Reviews: None

Activity Attributes: None



Grantee Activity Number: LBAP_HMID_LMH_20-066-036-

C242 JeffersonCounty RA

Activity Title: Buyout Program - Relocation Assistance

Activity Type:

Relocation payments and assistance

Project Number:

0007

Projected Start Date:

02/05/2020

Project Draw Block by HUD:

Not Blocked

Activity Draw Block by HUD:

Not Blocked

Block Drawdown By Grantee:

Not Blocked

National Objective:

Low/Mod: Benefit to low- and moderate-income persons/families

Activity Status:

Under Way

Project Title:

Local Buyout/Acquisition Program

Projected End Date:

04/30/2022

Project Draw Block Date by HUD:

08/18/2024 by Denise Hall

Activity Draw Block Date by HUD:

08/18/2024 by Denise Hall

Total Budget:

Grant Number Total Budget Most Impacted and Distressed Budget

B-17-DM-48-0001 \$ 36,596.80 \$ 36,596.80 B-18-DP-48-0001 \$ 0.00 \$ 0.00

<u>Total:</u> **\$ 36,596.80 \$ 36,596.80**

Other Funds: \$ 0.00

Total: \$ 36,596.80

Benefit Report Type:

Direct (Households)

 Proposed Beneficiaries
 Total
 Low
 Mod
 Low/Mod%

 # Owner Households
 16
 16
 100.00

 # of Households
 16
 16
 100.00

Proposed budgets for organizations carrying out Activity:

Responsible Organization Organization Proposed Budget



Jefferson County Unknown \$ 36,596.80

Location Description:

Activity Description:

Jefferson County will provide a buyout program for residential dwellings affected by Hurricane Harvey. Assistance will be provided to homeowners who are located in a floodplain or reside in a repetitive flood area and who agree to relocate to outside the floodplain or a location of reduced flood risk. These activities will meet low to moderate income national objective.

Environmental Assessment	: UNDERWAY		
Environmental Reviews:	None		
Activity Attributes:	None		
Activity Supporting Documents:		None	



Grantee Activity Number: LBAP HMID LMH 20-066-038-

C251 RoseHill DPA

Activity Title: Acquisition Program - Down-Payment

Assistance

Activity Type:

Homeownership Assistance to low- and moderate-income

Project Number:

0007

Projected Start Date:

06/05/2020

Project Draw Block by HUD:

Not Blocked

Activity Draw Block by HUD:

Not Blocked

Block Drawdown By Grantee:

Not Blocked

National Objective:

Low/Mod: Benefit to low- and moderate-income persons/families

Activity Status:

Under Way

Project Title:

Local Buyout/Acquisition Program

Projected End Date:

08/31/2022

Project Draw Block Date by HUD:

08/18/2024 by Denise Hall

Activity Draw Block Date by HUD:

08/18/2024 by Denise Hall

Total Budget:

Grant Number Total Budget Most Impacted and Distressed Budget

B-17-DM-48-0001 \$ 110,044.22 \$ 110,044.22

B-18-DP-48-0001 \$ 0.00 \$ 0.00

<u>Total:</u> **\$ 110,044.22 \$ 110,044.22**

Other Funds: \$ 0.00

Total: \$ 110,044.22

Benefit Report Type:

Direct (Households)

Proposed BeneficiariesTotalLowModLow/Mod%# Owner Households1111100.00# of Households1111100.00

Total

Proposed Accomplishments

of Singlefamily Units 11
of Housing Units 11



Responsible Organization

Organization Type

Proposed Budget

Rose Hill Acres, City of

Local Government

\$ 110,044.22

Location Description:

Activities shall take place in the City of Rose Hill Acres. Zip Codes 77567.

Activity Description:

The City of Rose Hill will provide an acquisition program for residential dwellings affected by Hurricane Harvey. Assistance will be provided to homeowners who are located in a floodplain or reside in a repetitive flood area and who agree to relocate to outside the floodplain or a location of reduced flood risk. These activities will meet low to moderate income national objective.

Environmental Assessment: UNDERWAY

Environmental Reviews: None

Activity Attributes: None



Grantee Activity Number: LBAP_HMID_LMH_20-066-039-C258_Orange

Activity Title: Acquisition - general

Activity Type:

Acquisition - general

Project Number:

0007

Projected Start Date:

02/25/2020

Project Draw Block by HUD:

Not Blocked

Activity Draw Block by HUD:

Not Blocked

Block Drawdown By Grantee:

Not Blocked

National Objective:

Low/Mod: Benefit to low- and moderate-income persons/families

Activity Status:

Under Way

Project Title:

Local Buyout/Acquisition Program

Projected End Date:

04/30/2022

Project Draw Block Date by HUD:

08/18/2024 by Denise Hall

Activity Draw Block Date by HUD:

08/18/2024 by Denise Hall

Total Budget:

Grant Number Total Budget Most Impacted and Distressed Budget

B-17-DM-48-0001 \$ 1,805,519.95 \$ 1,805,519.95

B-18-DP-48-0001 \$ 0.00 \$ 0.00

Total: \$ 1,805,519.95 \$ 1,805,519.95

Other Funds: \$ 0.00

Total: \$ 1,805,519.95

Benefit Report Type:

Direct (Households)

Proposed Beneficiaries	Total	Low	Mod	Low/Mod%
# Renter Households				0.0
# Owner Households	27		27	100.00
# of Households	27		27	100.00
# of Permanent Jobs Created				0.0

Proposed Accomplishments
of Singlefamily Units
27

of Multifamily Units

of Housing Units 27



Total acquisition compensation to owners
of Parcels acquired voluntarily
of Parcels acquired by admin settlement
of Parcels acquired by condemnation
of buildings (non-residential)
of Properties

Proposed budgets for organizations carrying out Activity:

Responsible OrganizationOrganization TypeProposed BudgetOrangeUnknown\$ 1,805,519.95

Location Description:

Activities shall take place in the City of Orange. Zip Codes 77630 and 77632.

Environmental Assessment: UNDERWAY

Activity Description:

The City of Orange will provide an acquisition program for residential dwellings affected by Hurricane Harvey. Assistance will be provided to homeowners who are located in a floodplain or reside in a repetitive flood area and who agree to relocate to outside the floodplain or a location of reduced flood risk. These activities will meet low to moderate income national objective.

Environmental Reviews: None

Activity Attributes: None

Activity Supporting Documents: None



Grantee Activity Number: LBAP_HMID_LMH_20-066-039-

C258 Orange DPA

Activity Title: Acquisition Program - Down-Payment

Assistance

Activity Type:

Homeownership Assistance to low- and moderate-income

Project Number:

0007

Projected Start Date:

02/25/2020

Project Draw Block by HUD:

Not Blocked

Activity Draw Block by HUD:

Not Blocked

Block Drawdown By Grantee:

Not Blocked

National Objective:

Low/Mod: Benefit to low- and moderate-income persons/families

Activity Status:

Under Way

Project Title:

Local Buyout/Acquisition Program

Projected End Date:

04/30/2022

Project Draw Block Date by HUD:

08/18/2024 by Denise Hall

Activity Draw Block Date by HUD:

08/18/2024 by Denise Hall

Total Budget:

Grant Number Total Budget Most Impacted and Distressed Budget

B-17-DM-48-0001 \$ 270,075.41 \$ 270,075.41

B-18-DP-48-0001 \$ 0.00 \$ 0.00

<u>Total:</u> \$ 270,075.41 \$ 270,075.41

Other Funds: \$ 0.00

Total: \$ 270,075.41

Benefit Report Type:

Direct (Households)

 Proposed Beneficiaries
 Total
 Low
 Mod
 Low/Mod%

 # Owner Households
 27
 27
 100.00

 # of Households
 27
 27
 100.00

Proposed Accomplishments Total

of Singlefamily Units 27
of Housing Units 27



Responsible OrganizationOrganization TypeProposed BudgetOrangeUnknown\$ 270,075.41

Location Description:

Activities shall take place in the City of Orange. Zip Codes 77630 and 77632.

Activity Description:

The City of Orange will provide an acquisition program for residential dwellings affected by Hurricane Harvey. Assistance will be provided to homeowners who are located in a floodplain or reside in a repetitive flood area and who agree to relocate to outside the floodplain or a location of reduced flood risk. These activities will meet low to moderate income national objective.

Environmental Assessment: UNDERWAY

Environmental Reviews: None

Activity Attributes: None

Activity Supporting Documents: None



Grantee Activity Number: LBAP_HMID_LMH_20-066-039-

C258 Orange RA

Activity Title: Acquisition Program - Relocation Payments

Activity Type:

Relocation payments and assistance

Project Number:

0007

Projected Start Date:

02/25/2020

Project Draw Block by HUD:

Not Blocked

Activity Draw Block by HUD:

Not Blocked

Block Drawdown By Grantee:

Not Blocked

National Objective:

Low/Mod: Benefit to low- and moderate-income persons/families

Activity Status:

Under Way

Project Title:

Local Buyout/Acquisition Program

Projected End Date:

04/30/2022

Project Draw Block Date by HUD:

08/18/2024 by Denise Hall

Activity Draw Block Date by HUD:

08/18/2024 by Denise Hall

Total Budget:

Grant Number Total Budget Most Impacted and Distressed Budget

B-17-DM-48-0001 \$ 135,037.71 \$ 135,037.71

B-18-DP-48-0001 \$ 0.00 \$ 0.00

<u>Total:</u> **\$ 135,037.71 \$ 135,037.71**

Other Funds: \$ 0.00

Total: \$ 135,037.71

Benefit Report Type:

Direct (Households)

 Proposed Beneficiaries
 Total
 Low
 Mod
 Low/Mod%

 # Owner Households
 27
 27
 100.00

 # of Households
 27
 27
 100.00

Proposed budgets for organizations carrying out Activity:

Responsible Organization Organization Proposed Budget



Orange Unknown \$135,037.71

Location Description:

Activities shall take place in the City of Orange. Zip Codes 77630 and 77632.

Activity Description:

The City of Orange will provide an acquisition program for residential dwellings affected by Hurricane Harvey. Assistance will be provided to homeowners who are located in a floodplain or reside in a repetitive flood area and who agree to relocate to outside the floodplain or a location of reduced flood risk. These activities will meet low to moderate income national objective.

Environmental Assessment: UNDERWAY

Environmental Reviews: None

Activity Attributes: None



Grantee Activity Number: LBAP_HMID_LMH_20-066-041-

C266 HardinCounty DPA

Activity Title: Acquisition Program - Down-Payment

Assistance

Activity Type:

Homeownership Assistance to low- and moderate-income

Project Number:

0007

Projected Start Date:

03/11/2020

Project Draw Block by HUD:

Not Blocked

Activity Draw Block by HUD:

Not Blocked

Block Drawdown By Grantee:

Not Blocked

National Objective:

Low/Mod: Benefit to low- and moderate-income persons/families

Activity Status:

Under Way

Project Title:

Local Buyout/Acquisition Program

Projected End Date:

05/31/2022

Project Draw Block Date by HUD:

08/18/2024 by Denise Hall

Activity Draw Block Date by HUD:

08/18/2024 by Denise Hall

Total Budget:

Grant Number Total Budget Most Impacted and Distressed Budget

B-17-DM-48-0001 \$ 300,000.00 \$ 300,000.00

B-18-DP-48-0001 \$ 0.00 \$ 0.00

<u>Total:</u> \$300,000.00 \$300,000.00

Other Funds: \$ 0.00

Total: \$ 300,000.00

Benefit Report Type:

Direct (Households)

Proposed BeneficiariesTotalLowModLow/Mod%# Owner Households3030100.00# of Households3030100.00

Proposed Accomplishments Total

of Singlefamily Units 30
of Housing Units 30



Responsible Organization

Organization Type

Proposed Budget

Hardin, County of

Local Government

\$ 300,000.00

Location Description:

Activities shall take place in Hardin County. Zip Codes 77374, 77376, 77519, 77585, 77616, 77625, 77656, 77657, 77659, 77663 and 77664.

Activity Description:

Hardin County will provide an acquisition program for residential dwellings affected by Hurricane Harvey. Assistance will be provided to homeowners who are located in a floodplain or reside in a repetitive flood area and who agree to relocate to outside the floodplain or a location of reduced flood risk. These activities will meet low to moderate income national objective.

Environmental Assessment: UNDERWAY

Environmental Reviews: None

Activity Attributes: None



Grantee Activity Number: LBAP_HMID_LMH_20-066-041-

C266 HardinCounty RA

Activity Title: Acquisition Program - Relation Assistance

Activity Type:

Relocation payments and assistance

Project Number:

0007

Projected Start Date:

03/11/2020

Project Draw Block by HUD:

Not Blocked

Activity Draw Block by HUD:

Not Blocked

Block Drawdown By Grantee:

Not Blocked

National Objective:

Low/Mod: Benefit to low- and moderate-income persons/families

Activity Status:

Under Way

Project Title:

Local Buyout/Acquisition Program

Projected End Date:

05/31/2022

Project Draw Block Date by HUD:

08/18/2024 by Denise Hall

Activity Draw Block Date by HUD:

08/18/2024 by Denise Hall

Total Budget:

Grant Number Total Budget Most Impacted and Distressed Budget

B-17-DM-48-0001 \$ 150,000.00 \$ 150,000.00

B-18-DP-48-0001 \$ 0.00 \$ 0.00

<u>Total:</u> **\$ 150,000.00 \$ 150,000.00**

Other Funds: \$ 0.00

Total: \$ 150,000.00

Benefit Report Type:

Direct (Households)

 Proposed Beneficiaries
 Total
 Low
 Mod
 Low/Mod%

 # Owner Households
 30
 30
 100.00

 # of Households
 30
 30
 100.00

Proposed budgets for organizations carrying out Activity:

Responsible Organization Organization Proposed Budget



Hardin, County of Local Government \$150,000.00

Location Description:

Activities shall take place in Hardin County. Zip Codes 77374, 77376, 77519, 77585, 77616, 77625, 77656, 77657, 77659, 77663 and 77664.

Activity Description:

Environmental Reviews:

Hardin County will provide an acquisition program for residential dwellings affected by Hurricane Harvey. Assistance will be provided to homeowners who are located in a floodplain or reside in a repetitive flood area and who agree to relocate to outside the floodplain or a location of reduced flood risk. These activities will meet low to moderate income national objective.

Environmental Assessment: UNDERWAY

Activity Attributes: None

Activity Supporting Documents: None

None



Grantee Activity Number: LBAP HMID LMH 20-066-048-

C526 OrangeCounty RA

Activity Title: Buyout Program - Relocation Assistance

Activity Type:

Relocation payments and assistance

Project Number:

0007

Projected Start Date:

07/02/2020

Project Draw Block by HUD:

Not Blocked

Activity Draw Block by HUD:

Not Blocked

Block Drawdown By Grantee:

Not Blocked

National Objective:

Low/Mod: Benefit to low- and moderate-income persons/families

Activity Status:

Under Way

Project Title:

Local Buyout/Acquisition Program

Projected End Date:

09/29/2022

Project Draw Block Date by HUD:

08/18/2024 by Denise Hall

Activity Draw Block Date by HUD:

Total Budget:

Grant Number Most Impacted and Distressed Budget Total Budget

\$ 0.00

B-17-DM-48-0001 \$ 60,029.24 \$ 60,029.24 B-18-DP-48-0001 \$ 0.00

Total: \$ 60,029.24 \$ 60,029.24

Other Funds: \$ 0.00

Total: \$ 60,029.24

Benefit Report Type:

Direct (Households)

Proposed Beneficiaries	Total	Low	Mod	Low/Mod%
# Renter Households				0.0
# Owner Households	12		12	100.00
# of Households	12		12	100.00



Responsible Organization Type Proposed Budget

Orange County Unknown \$60,029.24

Location Description:

Activities shall take place in Orange County. Zip Codes 77611, 77630, 77632, 77639 and 77662.

Activity Description:

Orange County will provide a buyout program for residential dwellings affected by Hurricane Harvey. Assistance will be provided to homeowners who are located in a floodplain or reside in a repetitive flood area and who agree to relocate to outside the floodplain or a location of reduced flood risk. These activities will meet low to moderate income national objective.

Environmental Assessment: UNDERWAY

Environmental Reviews: None

Activity Attributes: None



Grantee Activity Number: LBAP HMID LMH 20-066-049-

C772 LeagueCity HA

Activity Title: Homeownership Assistance

Activity Type:

Homeownership Assistance to low- and moderate-income

Project Number:

0007

Projected Start Date:

03/26/2021

Project Draw Block by HUD:

Not Blocked

Activity Draw Block by HUD:

Not Blocked

Block Drawdown By Grantee:

Not Blocked

National Objective:

Low/Mod: Benefit to low- and moderate-income persons/families

Activity Status:

Under Way

Project Title:

Local Buyout/Acquisition Program

Projected End Date:

04/30/2023

Project Draw Block Date by HUD:

08/18/2024 by Denise Hall

Activity Draw Block Date by HUD:

Total Budget:

Grant Number Total Budget Most Impacted and Distressed Budget

B-17-DM-48-0001 \$ 450,000.00 \$ 450,000.00

B-18-DP-48-0001 \$ 0.00 \$ 0.00

<u>Total:</u> **\$450,000.00 \$450,000.00**

Other Funds: \$ 0.00

Total: \$ 450,000.00

Benefit Report Type:

Direct (Households)

 Proposed Beneficiaries
 Total
 Low
 Mod
 Low/Mod%

 # Owner Households
 15
 15
 100.00

 # of Households
 15
 15
 100.00

Proposed Accomplishments

of Singlefamily Units

15

of Multifamily Units



Responsible OrganizationOrganization TypeProposed BudgetLeague CityUnknown\$ 450,000.00

Location Description:

Activities shall take place in the City of League City. Zip Codes 77539, 77546 and 77573.

None

Activity Description:

Environmental Reviews:

The City of League City will provide a buyout program for residential dwellings affected by Hurricane Harvey. Assistance will be provided to homeowners who are located in a floodplain or reside in a repetitive flood area and who agree to relocate to outside the floodplain or a location of reduced flood risk. These activities will meet low to moderate income national objective.

Environmental Assessment: UNDERWAY

Activity Attributes: None



Grantee Activity Number: LBAP_HMID_LMH_20-066-049-

C772_LeagueCity_RA

Activity Title: Relocation Assistance

Activity Type:

Relocation payments and assistance

Project Number:

0007

Projected Start Date:

03/26/2021

Project Draw Block by HUD:

Not Blocked

Activity Draw Block by HUD:

Not Blocked

Block Drawdown By Grantee:

Not Blocked

National Objective:

Low/Mod: Benefit to low- and moderate-income persons/families

Activity Status:

Under Way

Project Title:

Local Buyout/Acquisition Program

Projected End Date:

04/30/2023

Project Draw Block Date by HUD:

08/18/2024 by Denise Hall

Activity Draw Block Date by HUD:

Total Budget:

Grant Number Total Budget Most Impacted and Distressed Budget

B-17-DM-48-0001 \$ 225,000.00 \$ 225,000.00

B-18-DP-48-0001 \$ 0.00 \$ 0.00

<u>Total:</u> **\$ 225,000.00 \$ 225,000.00**

Other Funds: \$ 0.00

Total: \$ 225,000.00

Benefit Report Type:

Direct (Households)

Proposed Beneficiaries	Total	Low	Mod	Low/Mod%
# Renter Households				0.0
# Owner Households	15		15	100.00
# of Households	15		15	100.00



Responsible OrganizationOrganization TypeProposed BudgetLeague CityUnknown\$ 225,000.00

Location Description:

Activities shall take place in the City of League City. Zip Codes 77539, 77546 and 77573.

Activity Description:

The City of League City will provide a buyout program for residential dwellings affected by Hurricane Harvey. Assistance will be provided to homeowners who are located in a floodplain or reside in a repetitive flood area and who agree to relocate to outside the floodplain or a location of reduced flood risk. These activities will meet low to moderate income national objective.

Environmental Assessment: UNDERWAY

Environmental Reviews: None

Activity Attributes: None



Grantee Activity Number: LBAP HMID LMHI 20-066-004-

C033 VictoriaCounty

Activity Title: Buyout Program - Housing Incentives

Activity Type:

Housing incentives to encourage resettlement

Project Number:

0007

Projected Start Date:

12/02/2019

Project Draw Block by HUD:

Not Blocked

Activity Draw Block by HUD:

Not Blocked

Block Drawdown By Grantee:

Not Blocked

National Objective:

Low/Mod: Benefit to low- and moderate-income persons/families

Activity Status:

Under Way

Project Title:

Local Buyout/Acquisition Program

Projected End Date:

10/31/2022

Project Draw Block Date by HUD:

08/18/2024 by Denise Hall

Activity Draw Block Date by HUD:

08/18/2024 by Denise Hall

Total Budget:

Grant Number Total Budget Most Impacted and Distressed Budget

B-17-DM-48-0001 \$ 308,164.31 \$ 308,164.31

B-18-DP-48-0001 \$ 0.00 \$ 0.00

<u>Total:</u> \$ 308,164.31 \$ 308,164.31

Other Funds: \$ 0.00

Total: \$ 308,164.31

Benefit Report Type:

Direct (Households)

Proposed Beneficiaries	Total	Low	Mod	Low/Mod%
# Renter Households				0.0
# Owner Households	21		21	100.00
# of Households	21		21	100.00

Proposed Accomplishments
of Singlefamily Units

21

of Multifamily Units



Responsible OrganizationOrganization TypeProposed BudgetVictoria CountyUnknown\$ 308,164.31

Location Description:

Activities shall take place in Victoria County. Zip Codes 77901 - 77905, 77951, 77968, 77973, 77974, 77976, 77977, 77988 and 77995.

Activity Description:

Victoria County will provide a buyout program for residential dwellings affected by Hurricane Harvey. Assistance will be provided to homeowners who are located in a floodplain or reside in a repetitive flood area and who agree to relocate to outside the floodplain or a location of reduced flood risk. These activities will meet low to moderate income national objective.

Environmental Assessment:	UNDERWAY		
Environmental Reviews:	None		
Activity Attributes:	None		
Activity Supporting Documents:		None	



Grantee Activity Number: LBAP_HMID_LMHI_20-066-006-

C038 FortBendCounty

Activity Title: Buyout Program - Housing Incentives

Activity Type:

Housing incentives to encourage resettlement

Project Number:

0007

Projected Start Date:

11/06/2019

Project Draw Block by HUD:

Not Blocked

Activity Draw Block by HUD:

Not Blocked

Block Drawdown By Grantee:

Not Blocked

National Objective:

Low/Mod: Benefit to low- and moderate-income persons/families

Activity Status:

Under Way

Project Title:

Local Buyout/Acquisition Program

Projected End Date:

10/31/2022

Project Draw Block Date by HUD:

08/18/2024 by Denise Hall

Activity Draw Block Date by HUD:

08/18/2024 by Denise Hall

Total Budget:

Grant Number Total Budget Most Impacted and Distressed Budget

B-17-DM-48-0001 \$ 2,072,000.00 \$ 2,072,000.00

B-18-DP-48-0001 \$ 0.00 \$ 0.00

<u>Total:</u> **\$2,072,000.00 \$2,072,000.00**

Other Funds: \$ 0.00

Total: \$ 2,072,000.00

Benefit Report Type:

Direct (Households)

Proposed Beneficiaries	Total	Low	Mod	Low/Mod%
# Renter Households				0.0
# Owner Households	70		70	100.00
# of Households	70		70	100.00

Proposed Accomplishments
of Singlefamily Units

70

of Multifamily Units



Responsible Organization

Organization Type

Proposed Budget

Fort Bend County

Local Government

\$ 2,072,000.00

Location Description:

Activities shall take place in Fort Bend County. Zip Codes 77053, 77083, 77099, 77406, 77407, 77417, 77423, 77435, 77441, 77444, 77450, 77451, 77459, 77461, 77464, 77469, 77471, 77476, 77477, 77478, 77479, 77481, 77485, 77487, 77489, 77494, 77498, 77545, 77583 and 77584.

Activity Description:

Fort Bend County will provide a buyout program for residential dwellings affected by Hurricane Harvey. Assistance will be provided to homeowners who are located in a floodplain or reside in a repetitive flood area and who agree to relocate to outside the floodplain or a location of reduced flood risk. These activities will meet low to moderate income national objective.

the floodplain or a location of reduced	flood risk. These activitie	es will meet low to moderate income national objective.	
Environmental Assessment	: UNDERWAY		
Environmental Reviews:	None		
Activity Attributes:	None		
Activity Supporting Documents:		None	



Grantee Activity Number: LBAP_HMID_LMHI_20-066-007-C041_Victoria

Activity Title: Buyout Program - Housing Incentives

Activity Type:

Housing incentives to encourage resettlement

Project Number:

0007

Projected Start Date:

11/08/2019

Project Draw Block by HUD:

Not Blocked

Activity Draw Block by HUD:

Not Blocked

Block Drawdown By Grantee:

Not Blocked

National Objective:

Low/Mod: Benefit to low- and moderate-income persons/families

Activity Status:

Under Way

Project Title:

Local Buyout/Acquisition Program

Projected End Date:

10/31/2022

Project Draw Block Date by HUD:

08/18/2024 by Denise Hall

Activity Draw Block Date by HUD:

08/18/2024 by Denise Hall

Total Budget:

Grant Number Total Budget Most Impacted and Distressed Budget

B-17-DM-48-0001 \$ 307,081.53 \$ 307,081.53

B-18-DP-48-0001 \$ 0.00 \$ 0.00

<u>Total:</u> \$ 307,081.53 \$ 307,081.53

Other Funds: \$ 0.00

Total: \$ 307,081.53

Benefit Report Type:

Direct (Households)

Proposed Beneficiaries	Total	Low	Mod	Low/Mod%
# Renter Households				0.0
# Owner Households	22		22	100.00
# of Households	22		22	100.00

Proposed Accomplishments
of Singlefamily Units
22

of Multifamily Units



Responsible Organization

Organization Type

Proposed Budget

Victoria, City of (INC)

Local Government

\$ 307,081.53

Location Description:

Activities shall take place in the City of Victoria. Zip Codes 77901 - 77905.

Activity Description:

The City of Victoria will provide a buyout program for residential dwellings affected by Hurricane Harvey. Assistance will be provided to homeowners who are located in a floodplain or reside in a repetitive flood area and who agree to relocate to outside the floodplain or a location of reduced flood risk. These activities will meet low to moderate income national objective.

Environmental Assessment: COMPLETED

Environmental Reviews: None

Activity Attributes: None



Grantee Activity Number: LBAP HMID LMHI 20-066-008-

C043 TexasCity

Activity Title: Buyout Program - Housing Incentives

Activity Type:

Housing incentives to encourage resettlement

Project Number:

0007

Projected Start Date:

11/13/2019

Project Draw Block by HUD:

Not Blocked

Activity Draw Block by HUD:

Not Blocked

Block Drawdown By Grantee:

Not Blocked

National Objective:

Low/Mod: Benefit to low- and moderate-income persons/families

Activity Status:

Under Way

Project Title:

Local Buyout/Acquisition Program

Projected End Date:

10/31/2022

Project Draw Block Date by HUD:

08/18/2024 by Denise Hall

Activity Draw Block Date by HUD:

08/18/2024 by Denise Hall

Total Budget:

Grant Number Total Budget Most Impacted and Distressed Budget

B-17-DM-48-0001 \$ 147,057.95 \$ 147,057.95

B-18-DP-48-0001 \$ 0.00 \$ 0.00

<u>Total:</u> **\$ 147,057.95 \$ 147,057.95**

Other Funds: \$ 0.00

Total: \$ 147,057.95

Benefit Report Type:

Direct (Households)

Proposed Beneficiaries	Total	Low	Mod	Low/Mod%
# Renter Households				0.0
# Owner Households	14		14	100.00
# of Households	14		14	100.00

Proposed Accomplishments
of Singlefamily Units

14

of Multifamily Units



Responsible OrganizationOrganization TypeProposed BudgetTexas CityUnknown\$ 147,057.95

Location Description:

Activities shall take place in the City of Texas City. Zip Codes 77539,77568,77590 - 77592 and 77951.

Activity Description:

The City of Texas City will provide a buyout program for residential dwellings affected by Hurricane Harvey. Assistance will be provided to homeowners who are located in a floodplain or reside in a repetitive flood area and who agree to relocate to outside the floodplain or a location of reduced flood risk. These activities will meet low to moderate income national objective.

Environmental Assessment: UNDERWAY

Environmental Reviews: None

Activity Attributes: None



Grantee Activity Number: LBAP_HMID_LMHI_20-066-009-

C052 WhartonCounty

Activity Title: Buyout Program - Housing Incentives

Activity Type:

Housing incentives to encourage resettlement

Project Number:

0007

Projected Start Date:

11/14/2019

Project Draw Block by HUD:

Not Blocked

Activity Draw Block by HUD:

Not Blocked

Block Drawdown By Grantee:

Not Blocked

National Objective:

Low/Mod: Benefit to low- and moderate-income persons/families

Activity Status:

Under Way

Project Title:

Local Buyout/Acquisition Program

Projected End Date:

10/31/2022

Project Draw Block Date by HUD:

08/18/2024 by Denise Hall

Activity Draw Block Date by HUD:

08/18/2024 by Denise Hall

Total Budget:

Grant Number Total Budget Most Impacted and Distressed Budget

B-17-DM-48-0001 \$ 237,636.00 \$ 237,636.00

B-18-DP-48-0001 \$ 0.00 \$ 0.00

<u>Total:</u> **\$ 237,636.00 \$ 237,636.00**

Other Funds: \$ 0.00

Total: \$ 237,636.00

Benefit Report Type:

Direct (Households)

Proposed Beneficiaries	Total	Low	Mod	Low/Mod%
# Renter Households				0.0
# Owner Households	14		14	100.00
# of Households	14		14	100.00

Proposed Accomplishments
of Singlefamily Units

14

of Multifamily Units



Responsible Organization

Organization Type

Proposed Budget

Wharton, County of

Local Government

\$ 237,636.00

Location Description:

Activities shall take place in Wharton County. Zip Codes 77420, 77432, 77435, 77436, 77437, 77443, 77448, 77453, 77454, 77455, 77467 and 77488.

Activity Description:

Wharton County will provide a buyout program for residential dwellings affected by Hurricane Harvey. Assistance will be provided to homeowners who are located in a floodplain or reside in a repetitive flood area and who agree to relocate to outside the floodplain or a location of reduced flood risk. These activities will meet low to moderate income national objective.

Environmental Assessment: UNDERWAY

Environmental Reviews: None

Activity Attributes: None



Grantee Activity Number: LBAP_HMID_LMHI_20-066-010-

C063_FayetteCounty

Activity Title: Buyout Program - Housing Incentives

Activity Type:

Housing incentives to encourage resettlement

Project Number:

0007

Projected Start Date:

11/22/2019

Project Draw Block by HUD:

Not Blocked

Activity Draw Block by HUD:

Not Blocked

Block Drawdown By Grantee:

Not Blocked

National Objective:

Low/Mod: Benefit to low- and moderate-income persons/families

Activity Status:

Under Way

Project Title:

Local Buyout/Acquisition Program

Projected End Date:

10/31/2022

Project Draw Block Date by HUD:

08/18/2024 by Denise Hall

Activity Draw Block Date by HUD:

08/18/2024 by Denise Hall

Total Budget:

Grant Number Total Budget Most Impacted and Distressed Budget

B-17-DM-48-0001 \$ 846,319.24 \$ 846,319.24

B-18-DP-48-0001 \$ 0.00 \$ 0.00

<u>Total:</u> **\$846,319.24 \$846,319.24**

Other Funds: \$ 0.00

Total: \$ 846,319.24

Benefit Report Type:

Direct (Households)

Proposed Beneficiaries	Total	Low	Mod	Low/Mod%
# Renter Households				0.0
# Owner Households	33		33	100.00
# of Households	33		33	100.00

Proposed Accomplishments
of Singlefamily Units

33

of Multifamily Units



Responsible Organization

Organization Type

Proposed Budget

Fayette, County of

Local Government

\$ 846,319.24

Location Description:

Activities shall take place in Fayette County. Zip Codes 78932, 78938, 78940, 78941, 78945, 78946, 78949, 78952, 78954, 78956, 78960, 78961 and 78963.

Activity Description:

Fayette County will provide a buyout program for residential dwellings affected by Hurricane Harvey. Assistance will be provided to homeowners who are located in a floodplain or reside in a repetitive flood area and who agree to relocate to outside the floodplain or a location of reduced flood risk. These activities will meet low to moderate income national objective.

Environmental Assessment: UNDERWAY

Environmental Reviews: None

Activity Attributes: None



Grantee Activity Number: LBAP HMID LMHI 20-066-013-

C095 LibertyCounty

Activity Title: Buyout Program - Housing Incentives

Activity Type:

Housing incentives to encourage resettlement

Project Number:

0007

Projected Start Date:

11/14/2019

Project Draw Block by HUD:

Not Blocked

Activity Draw Block by HUD:

Not Blocked

Block Drawdown By Grantee:

Not Blocked

National Objective:

Low/Mod: Benefit to low- and moderate-income persons/families

Activity Status:

Under Way

Project Title:

Local Buyout/Acquisition Program

Projected End Date:

10/31/2022

Project Draw Block Date by HUD:

08/18/2024 by Denise Hall

Activity Draw Block Date by HUD:

08/18/2024 by Denise Hall

Total Budget:

Grant Number Total Budget Most Impacted and Distressed Budget

B-17-DM-48-0001 \$ 1,259,493.15 \$ 1,259,493.15

B-18-DP-48-0001 \$ 0.00 \$ 0.00

<u>Total:</u> **\$ 1,259,493.15 \$ 1,259,493.15**

Other Funds: \$ 0.00

Total: \$ 1,259,493.15

Benefit Report Type:

Direct (Households)

Proposed Beneficiaries	Total	Low	Mod	Low/Mod%
# Renter Households				0.0
# Owner Households	45		45	100.00
# of Households	45		45	100.00

Proposed Accomplishments
of Singlefamily Units

45

of Multifamily Units



None

Responsible Organization

Organization Type

Proposed Budget

Liberty County

Local Government

\$ 1,259,493.15

Location Description:

Activities shall take place in Liberty County. Zip Codes 77327, 77328, 77336, 77357, 77368, 77369, 77372, 77533, 77535, 77538, 77561, 77564, 77575 and 77582.

Activity Description:

Environmental Reviews:

Liberty County will provide a buyout program for residential dwellings affected by Hurricane Harvey. Assistance will be provided to homeowners who are located in a floodplain or reside in a repetitive flood area and who agree to relocate to outside the floodplain or a location of reduced flood risk. These activities will meet low to moderate income national objective.

Environmental Assessment: UNDERWAY

Activity Attributes: None



Grantee Activity Number: LBAP_HMID_LMHI_20-066-023-C168_Vidor_HI

Activity Title: Buyout Program - Housing Incentives

Activity Type:

Housing incentives to encourage resettlement

Project Number:

0007

Projected Start Date:

01/21/2020

Project Draw Block by HUD:

Not Blocked

Activity Draw Block by HUD:

Not Blocked

Block Drawdown By Grantee:

Not Blocked

National Objective:

Low/Mod: Benefit to low- and moderate-income persons/families

Activity Status:

Under Way

Project Title:

Local Buyout/Acquisition Program

Projected End Date:

03/31/2022

Project Draw Block Date by HUD:

08/18/2024 by Denise Hall

Activity Draw Block Date by HUD:

08/18/2024 by Denise Hall

Total Budget:

Grant Number Total Budget Most Impacted and Distressed Budget

B-17-DM-48-0001 \$ 350,000.00 \$ 350,000.00

B-18-DP-48-0001 \$ 0.00 \$ 0.00

Total: \$350,000.00 \$350,000.00

Other Funds: \$ 0.00

Total: \$ 350,000.00

Benefit Report Type:

Direct (Households)

Proposed Beneficiaries	Total	Low	Mod	Low/Mod%
# Renter Households				0.0
# Owner Households	14		14	100.00
# of Households	14		14	100.00

Proposed Accomplishments
of Singlefamily Units

14

of Multifamily Units



Responsible Organization

Activity Attributes:

Vidor Unknown \$ 350,000.00

Location Description:
Activities shall take place in the City of Vidor. Zip Code 77662.

Activity Description:
The City of Vidor will provide a buyout program for residential dwellings affected by Hurricane Harvey. Assistance will be provided to homeowners who are located in a floodplain or reside in a repetitive flood area and who agree to relocate to outside the floodplain or a location of reduced flood risk. These activities will meet low to moderate income national objective.

Environmental Assessment: UNDERWAY

Environmental Reviews: None

Organization Type

Proposed Budget

Activity Supporting Documents: None

None



Grantee Activity Number: LBAP_HMID_LMHI_20-066-024-C178_Silsbee

Activity Title: Buyout Program - Housing Incentives

Activity Type:

Housing incentives to encourage resettlement

Project Number:

0007

Projected Start Date:

02/10/2020

Project Draw Block by HUD:

Not Blocked

Activity Draw Block by HUD:

Not Blocked

Block Drawdown By Grantee:

Not Blocked

National Objective:

Low/Mod: Benefit to low- and moderate-income persons/families

Activity Status:

Under Way

Project Title:

Local Buyout/Acquisition Program

Projected End Date:

04/30/2022

Project Draw Block Date by HUD:

08/18/2024 by Denise Hall

Activity Draw Block Date by HUD:

08/18/2024 by Denise Hall

Total Budget:

Grant Number Total Budget Most Impacted and Distressed Budget

B-17-DM-48-0001 \$ 210,000.00 \$ 210,000.00

B-18-DP-48-0001 \$ 0.00 \$ 0.00

<u>Total:</u> **\$210,000.00 \$210,000.00**

Other Funds: \$ 0.00

Total: \$ 210,000.00

Benefit Report Type:

Direct (Households)

Proposed Beneficiaries	Total	Low	Mod	Low/Mod%
# Renter Households				0.0
# Owner Households	6		6	100.00
# of Households	6		6	100.00

Proposed Accomplishments
of Singlefamily Units

6

of Multifamily Units



Responsible OrganizationOrganization TypeProposed BudgetSilsbeeUnknown\$ 210,000.00

Location Description:

Activities shall take place in the City of Silsbee. Zip Code 77656.

Activity Description:

The City of Silsbee will provide a Buyout program for residential dwellings affected by Hurricane Harvey. Assistance will be provided to homeowners who are located in a floodplain or reside in a repetitive flood area and who agree to relocate to outside the floodplain or a location of reduced flood risk. These activities will meet low to moderate income national objective.

Environmental Assessment: UNDERWAY

Environmental Reviews: None

Activity Attributes: None



Grantee Activity Number: LBAP_HMID_LMHI_20-066-029-

C223 WestOrange

Activity Title: Acquisition Program - Housing Incentives

Activity Type:

Housing incentives to encourage resettlement

Project Number:

0007

Projected Start Date:

02/03/2020

Project Draw Block by HUD:

Not Blocked

Activity Draw Block by HUD:

Not Blocked

Block Drawdown By Grantee:

Not Blocked

National Objective:

Low/Mod: Benefit to low- and moderate-income persons/families

Activity Status:

Under Way

Project Title:

Local Buyout/Acquisition Program

Projected End Date:

04/30/2022

Project Draw Block Date by HUD:

08/18/2024 by Denise Hall

Activity Draw Block Date by HUD:

08/18/2024 by Denise Hall

Total Budget:

Grant Number Total Budget Most Impacted and Distressed Budget

B-17-DM-48-0001 \$ 200,000.00 \$ 200,000.00

B-18-DP-48-0001 \$ 0.00 \$ 0.00

<u>Total:</u> **\$200,000.00 \$200,000.00**

Other Funds: \$ 0.00

Total: \$ 200,000.00

Benefit Report Type:

Direct (Households)

Proposed Beneficiaries	Total	Low	Mod	Low/Mod%
# Renter Households				0.0
# Owner Households	20		20	100.00
# of Households	20		20	100.00

Proposed Accomplishments
of Singlefamily Units

20

of Multifamily Units



Responsible OrganizationOrganization TypeProposed BudgetWest OrangeUnknown\$ 200,000.00

Location Description:

Activities shall take place in the City of West Orange. Zip Code 77630.

Activity Description:

The City of West Orange will provide an acquisition program for residential dwellings affected by Hurricane Harvey. Assistance will be provided to homeowners who are located in a floodplain or reside in a repetitive flood area and who agree to relocate to outside the floodplain or a location of reduced flood risk. These activities will meet low to moderate income national objective.

Environmental Assessment	: UNDERWAY		
Environmental Reviews:	None		
Activity Attributes:	None		
Activity Supporting Documents:		None	



Grantee Activity Number: LBAP_HMID_LMHI_20-066-030-C224_Ingleside

Activity Title: Acquisition Program - Housing Incentives

Activity Type:

Housing incentives to encourage resettlement

Project Number:

0007

Projected Start Date:

02/21/2020

Project Draw Block by HUD:

Not Blocked

Activity Draw Block by HUD:

Not Blocked

Block Drawdown By Grantee:

Not Blocked

National Objective:

Low/Mod: Benefit to low- and moderate-income persons/families

Activity Status:

Under Way

Project Title:

Local Buyout/Acquisition Program

Projected End Date:

04/30/2022

Project Draw Block Date by HUD:

08/18/2024 by Denise Hall

Activity Draw Block Date by HUD:

08/18/2024 by Denise Hall

Total Budget:

Grant Number Total Budget Most Impacted and Distressed Budget

B-17-DM-48-0001 \$ 145,775.00 \$ 145,775.00

B-18-DP-48-0001 \$ 0.00 \$ 0.00

<u>Total:</u> **\$ 145,775.00 \$ 145,775.00**

Other Funds: \$ 0.00

Total: \$ 145,775.00

Benefit Report Type:

Direct (Households)

Proposed Beneficiaries	Total	Low	Mod	Low/Mod%
# Renter Households				0.0
# Owner Households	5		5	100.00
# of Households	5		5	100.00

Proposed Accomplishments# of Singlefamily Units

5

of Multifamily Units



None

Responsible Organization Organization Type Proposed Budget Ingleside Local Government \$ 145,775.00

Location Description:

Activities shall take place in the City of Ingleside. Zip Code 78362.

Activity Description:

The City of Ingleside will provide an acquisition program for residential dwellings affected by Hurricane Harvey. Assistance will be provided to homeowners who are located in a floodplain or reside in a repetitive flood area and who agree to relocate to outside the floodplain or a location of reduced flood risk. These activities will meet low to moderate income national objective.

Environmental Assessment: UNDERWAY Environmental Reviews:

Activity Attributes: None



Grantee Activity Number: LBAP_HMID_LMHI_20-066-031-C225_Jasper

Activity Title: Buyout Program - Housing Incentives

Activity Type:

Housing incentives to encourage resettlement

Project Number:

0007

Projected Start Date:

03/11/2020

Project Draw Block by HUD:

Not Blocked

Activity Draw Block by HUD:

Not Blocked

Block Drawdown By Grantee:

Not Blocked

National Objective:

Low/Mod: Benefit to low- and moderate-income persons/families

Activity Status:

Under Way

Project Title:

Local Buyout/Acquisition Program

Projected End Date:

04/30/2022

Project Draw Block Date by HUD:

08/18/2024 by Denise Hall

Activity Draw Block Date by HUD:

08/18/2024 by Denise Hall

Total Budget:

Grant Number Total Budget Most Impacted and Distressed Budget

B-17-DM-48-0001 \$ 145,129.78 \$ 145,129.78

B-18-DP-48-0001 \$ 0.00 \$ 0.00

<u>Total:</u> **\$ 145,129.78 \$ 145,129.78**

Other Funds: \$ 0.00

Total: \$ 145,129.78

Benefit Report Type:

Direct (Households)

Proposed Beneficiaries	Total	Low	Mod	Low/Mod%
# Renter Households				0.0
# Owner Households	5		5	100.00
# of Households	5		5	100.00

Proposed Accomplishments
of Singlefamily Units
5

of Multifamily Units



None

Responsible Organization Organization Type Proposed Budget Jasper Unknown \$ 145,129.78

Location Description:

Activities shall take place in the City of Jasper. Zip Code 75951.

Activity Description:

The City of Jasper will provide a buyout program for residential dwellings affected by Hurricane Harvey. Assistance will be provided to homeowners who are located in a floodplain or reside in a repetitive flood area and who agree to relocate to outside the floodplain or a location of reduced flood risk. These activities will meet low to moderate income national objective.

Environmental Assessment: UNDERWAY Environmental Reviews:

Activity Attributes: None



Grantee Activity Number: LBAP_HMID_LMHI_20-066-034-

C232_PortArthur_HI

Activity Title: Housing Incentives

Activity Type:

Housing incentives to encourage resettlement

Project Number:

0007

Projected Start Date:

10/28/2020

Project Draw Block by HUD:

Not Blocked

Activity Draw Block by HUD:

Not Blocked

Block Drawdown By Grantee:

Not Blocked

National Objective:

Low/Mod: Benefit to low- and moderate-income persons/families

Activity Status:

Under Way

Project Title:

Local Buyout/Acquisition Program

Projected End Date:

12/30/2022

Project Draw Block Date by HUD:

08/18/2024 by Denise Hall

Activity Draw Block Date by HUD:

Total Budget:

Grant Number Total Budget Most Impacted and Distressed Budget

B-17-DM-48-0001 \$ 70,799.99 \$ 70,799.99

B-18-DP-48-0001 \$ 0.00 \$ 0.00

<u>Total:</u> **\$70,799.99 \$70,799.99**

Other Funds: \$ 0.00

Total: \$ 70,799.99

Benefit Report Type:

Direct (Households)

Proposed BeneficiariesTotalLowModLow/Mod%# Renter Households0.0# Owner Households2222100.00# of Households2222100.00

Proposed Accomplishments Total

of Singlefamily Units 22

of Multifamily Units



Responsible OrganizationOrganization TypeProposed BudgetPort ArthurUnknown\$ 70,799.99

Location Description:

Activities shall take place in the City of Port Arthur. Zip codes 77640 - 77642.

Activity Description:

The City of Port Arthur will provide an acquisition program for residential dwellings affected by Hurricane Harvey. Assistance will be provided to homeowners who are located in a floodplain or reside in a repetitive flood area and who agree to relocate to outside the floodplain or a location of reduced flood risk. These activities will meet low to moderate income national objective.

Environmental Assessment: UNDERWAY

Environmental Reviews: None

Activity Attributes: None

Activity Supporting Documents: None



Grantee Activity Number: LBAP_HMID_LMHI_20-066-035-

C237 PineForest

Activity Title: Acquisition Program - Housing Incentives

Activity Type:

Housing incentives to encourage resettlement

Project Number:

0007

Projected Start Date:

02/14/2020

Project Draw Block by HUD:

Not Blocked

Activity Draw Block by HUD:

Not Blocked

Block Drawdown By Grantee:

Not Blocked

National Objective:

Low/Mod: Benefit to low- and moderate-income persons/families

Activity Status:

Under Way

Project Title:

Local Buyout/Acquisition Program

Projected End Date:

04/30/2022

Project Draw Block Date by HUD:

08/18/2024 by Denise Hall

Activity Draw Block Date by HUD:

08/18/2024 by Denise Hall

Total Budget:

Grant Number Total Budget Most Impacted and Distressed Budget

B-17-DM-48-0001 \$ 63,000.00 \$ 63,000.00 B-18-DP-48-0001 \$ 0.00 \$ 0.00

Total: \$63,000.00 \$63,000.00

Other Funds: \$ 0.00

Total: \$ 63,000.00

Benefit Report Type:

Direct (Households)

Proposed BeneficiariesTotalLowModLow/Mod%# Renter Households0.0# Owner Households77100.00# of Households77100.00

Proposed Accomplishments
of Singlefamily Units
7

of Multifamily Units



None

Responsible OrganizationOrganization TypeProposed BudgetPine ForestUnknown\$ 63,000.00

Location Description:

Activities shall take place in the City of Pine Forest. Zip Code 77662.

Activity Description:

Environmental Reviews:

The City of Pine Forest will provide an acquisition program for residential dwellings affected by Hurricane Harvey. Assistance will be provided to homeowners who are located in a floodplain or reside in a repetitive flood area and who agree to relocate to outside the floodplain or a location of reduced flood risk. These activities will meet low to moderate income national objective.

Environmental Assessment: UNDERWAY

Activity Attributes: None



Grantee Activity Number: LBAP HMID LMHI 20-066-035-

C237 PineForest RA

Activity Title: Acquisition Program - Relocation Assistance

Activity Type:

Relocation payments and assistance

Project Number:

0007

Projected Start Date:

02/14/2020

Project Draw Block by HUD:

Not Blocked

Activity Draw Block by HUD:

Not Blocked

Block Drawdown By Grantee:

Not Blocked

National Objective:

Low/Mod: Benefit to low- and moderate-income persons/families

Activity Status:

Under Way

Project Title:

Local Buyout/Acquisition Program

Projected End Date:

04/30/2022

Project Draw Block Date by HUD:

08/18/2024 by Denise Hall

Activity Draw Block Date by HUD:

08/18/2024 by Denise Hall

Total Budget:

Grant Number Total Budget Most Impacted and Distressed Budget

B-17-DM-48-0001 \$ 35,000.00 \$ 35,000.00 B-18-DP-48-0001 \$ 0.00 \$ 0.00

<u>Total:</u> \$35,000.00 \$35,000.00

Other Funds: \$ 0.00

Total: \$ 35,000.00

Benefit Report Type:

Direct (Households)

 Proposed Beneficiaries
 Total
 Low
 Mod
 Low/Mod%

 # Owner Households
 7
 7
 100.00

 # of Households
 7
 7
 100.00

Proposed budgets for organizations carrying out Activity:

Responsible Organization Organization Proposed Budget



Pine Forest Unknown \$35,000.00

Location Description:

Activities shall take place in the City of Pine Forest. Zip Code 77662.

Activity Description:

The City of Pine Forest will provide an acquisition program for residential dwellings affected by Hurricane Harvey. Assistance will be provided to homeowners who are located in a floodplain or reside in a repetitive flood area and who agree to relocate to outside the floodplain or a location of reduced flood risk. These activities will meet low to moderate income national objective.

Environmental Assessment: UNDERWAY

Environmental Reviews: None

Activity Attributes: None



Grantee Activity Number: LBAP_HMID_LMHI_20-066-036-

C242 JeffersonCounty

Activity Title: Buyout Program - Housing Incentives

Activity Type:

Housing incentives to encourage resettlement

Project Number:

0007

Projected Start Date:

02/05/2020

Project Draw Block by HUD:

Not Blocked

Activity Draw Block by HUD:

Not Blocked

Block Drawdown By Grantee:

Not Blocked

National Objective:

Low/Mod: Benefit to low- and moderate-income persons/families

Activity Status:

Under Way

Project Title:

Local Buyout/Acquisition Program

Projected End Date:

04/30/2022

Project Draw Block Date by HUD:

08/18/2024 by Denise Hall

Activity Draw Block Date by HUD:

08/18/2024 by Denise Hall

Total Budget:

Grant Number Total Budget Most Impacted and Distressed Budget

B-17-DM-48-0001 \$ 80,000.00 \$ 80,000.00 B-18-DP-48-0001 \$ 0.00 \$ 0.00

<u>Total:</u> <u>\$80,000.00</u> <u>\$80,000.00</u>

Other Funds: \$ 0.00

Total: \$80,000.00

Benefit Report Type:

Direct (Households)

Proposed Beneficiaries	Total	Low	Mod	Low/Mod%
# Renter Households				0.0
# Owner Households	16		16	100.00
# of Households	16		16	100.00

Proposed Accomplishments
of Singlefamily Units

16

of Multifamily Units



Responsible Organization

Organization Type

Proposed Budget

Jefferson County

Unknown

\$ 80,000.00

Location Description:

Activities shall take place in Jefferson County. Zip Codes 77613, 77619, 77622, 77627, 77629, 77640 - 77642, 77651, 77655, 77665, 77701 - 77703, 77705 - 77709 and 77713.

Activity Description:

Jefferson County will provide a buyout program for residential dwellings affected by Hurricane Harvey. Assistance will be provided to homeowners who are located in a floodplain or reside in a repetitive flood area and who agree to relocate to outside the floodplain or a location of reduced flood risk. These activities will meet low to moderate income national objective.

Environmental Assessment: UNDERWAY

Environmental Reviews: None

Activity Attributes: None



Grantee Activity Number: LBAP_HMID_LMHI_20-066-038-C251_RoseHill

Activity Title: Acquisition Program - Housing Incentives

Activity Type:

Housing incentives to encourage resettlement

Project Number:

0007

Projected Start Date:

06/04/2020

Project Draw Block by HUD:

Not Blocked

Activity Draw Block by HUD:

Not Blocked

Block Drawdown By Grantee:

Not Blocked

National Objective:

Low/Mod: Benefit to low- and moderate-income persons/families

Activity Status:

Under Way

Project Title:

Local Buyout/Acquisition Program

Projected End Date:

08/30/2022

Project Draw Block Date by HUD:

08/18/2024 by Denise Hall

Activity Draw Block Date by HUD:

08/18/2024 by Denise Hall

Total Budget:

Grant Number Total Budget Most Impacted and Distressed Budget

B-17-DM-48-0001 \$ 275,110.56 \$ 275,110.56

B-18-DP-48-0001 \$ 0.00 \$ 0.00

<u>Total:</u> **\$ 275,110.56 \$ 275,110.56**

Other Funds: \$ 0.00

Total: \$ 275,110.56

Benefit Report Type:

Direct (Households)

Proposed Beneficiaries	Total	Low	Mod	Low/Mod%
# Renter Households				0.0
# Owner Households	11		11	100.00
# of Households	11		11	100.00

Proposed Accomplishments
of Singlefamily Units

11

of Multifamily Units



Responsible Organization

Organization Type

Proposed Budget

Rose Hill Acres, City of

Local Government

\$ 275,110.56

Location Description:

Activities shall take place in the City of Rose Hill Acres. Zip Codes 77567.

Activity Description:

The City of Rose Hill will provide an acquisition program for residential dwellings affected by Hurricane Harvey. Assistance will be provided to homeowners who are located in a floodplain or reside in a repetitive flood area and who agree to relocate to outside the floodplain or a location of reduced flood risk. These activities will meet low to moderate income national objective.

Environmental Assessment: UNDERWAY

Environmental Reviews: None

Activity Attributes: None



Grantee Activity Number: LBAP_HMID_LMHI_20-066-038-

C251 RoseHill RA

Activity Title: Acquisition Program - Relocation Assistance

Activity Type:

Relocation payments and assistance

Project Number:

0007

Projected Start Date:

06/05/2020

Project Draw Block by HUD:

Not Blocked

Activity Draw Block by HUD:

Not Blocked

Block Drawdown By Grantee:

Not Blocked

National Objective:

Low/Mod: Benefit to low- and moderate-income persons/families

Activity Status:

Under Way

Project Title:

Local Buyout/Acquisition Program

Projected End Date:

08/31/2022

Project Draw Block Date by HUD:

08/18/2024 by Denise Hall

Activity Draw Block Date by HUD:

08/18/2024 by Denise Hall

Total Budget:

Grant Number Total Budget Most Impacted and Distressed Budget

B-17-DM-48-0001 \$ 55,022.11 \$ 55,022.11 B-18-DP-48-0001 \$ 0.00 \$ 0.00

<u>Total:</u> **\$55,022.11 \$55,022.11**

Other Funds: \$ 0.00

Total: \$ 55,022.11

Benefit Report Type:

Direct (Households)

 Proposed Beneficiaries
 Total
 Low
 Mod
 Low/Mod%

 # Owner Households
 11
 11
 100.00

 # of Households
 11
 11
 100.00

Proposed budgets for organizations carrying out Activity:

Responsible Organization Organization Proposed Budget



Rose Hill Acres, City of Local Government \$55,022.11

Location Description:

Activities shall take place in the City of Rose Hill Acres. Zip Codes 77567.

Activity Description:

The City of Rose Hill will provide an acquisition program for residential dwellings affected by Hurricane Harvey. Assistance will be provided to homeowners who are located in a floodplain or reside in a repetitive flood area and who agree to relocate to outside the floodplain or a location of reduced flood risk. These activities will meet low to moderate income national objective.

Environmental Assessment: UNDERWAY

Environmental Reviews: None

Activity Attributes: None



Grantee Activity Number: LBAP_HMID_LMHI_20-066-039-C258_Orange

Activity Title: Acquisition Program - Housing Incentives

Activity Type:

Housing incentives to encourage resettlement

Project Number:

0007

Projected Start Date:

02/25/2020

Project Draw Block by HUD:

Not Blocked

Activity Draw Block by HUD:

Not Blocked

Block Drawdown By Grantee:

Not Blocked

National Objective:

Low/Mod: Benefit to low- and moderate-income persons/families

Activity Status:

Under Way

Project Title:

Local Buyout/Acquisition Program

Projected End Date:

04/30/2022

Project Draw Block Date by HUD:

08/18/2024 by Denise Hall

Activity Draw Block Date by HUD:

08/18/2024 by Denise Hall

Total Budget:

Grant Number Total Budget Most Impacted and Distressed Budget

B-17-DM-48-0001 \$ 675,188.53 \$ 675,188.53

B-18-DP-48-0001 \$ 0.00 \$ 0.00

<u>Total:</u> \$ 675,188.53 \$ 675,188.53

Other Funds: \$ 0.00

Total: \$ 675,188.53

Benefit Report Type:

Direct (Households)

Proposed Beneficiaries	Total	Low	Mod	Low/Mod%
# Renter Households				0.0
# Owner Households	27		27	100.00
# of Households	27		27	100.00

Proposed Accomplishments
of Singlefamily Units

27

of Multifamily Units



Responsible OrganizationOrganization TypeProposed BudgetOrangeUnknown\$ 675,188.53

Location Description:

Activities shall take place in the City of Orange. Zip Codes 77630 and 77632.

Activity Description:

Activity Attributes:

The City of Orange will provide an acquisition program for residential dwellings affected by Hurricane Harvey. Assistance will be provided to homeowners who are located in a floodplain or reside in a repetitive flood area and who agree to relocate to outside the floodplain or a location of reduced flood risk. These activities will meet low to moderate income national objective.

Environmental Assessment: UNDERWAY

Environmental Reviews: None

None



Grantee Activity Number: LBAP HMID LMHI 20-066-040-

C259 Dickinson

Activity Title: Buyout Program - Housing Incentives

Activity Type:

Housing incentives to encourage resettlement

Project Number:

0007

Projected Start Date:

03/11/2020

Project Draw Block by HUD:

Not Blocked

Activity Draw Block by HUD:

Not Blocked

Block Drawdown By Grantee:

Not Blocked

National Objective:

Low/Mod: Benefit to low- and moderate-income persons/families

Activity Status:

Under Way

Project Title:

Local Buyout/Acquisition Program

Projected End Date:

05/31/2022

Project Draw Block Date by HUD:

08/18/2024 by Denise Hall

Activity Draw Block Date by HUD:

08/18/2024 by Denise Hall

Total Budget:

Grant Number Total Budget Most Impacted and Distressed Budget

B-17-DM-48-0001 \$ 343,900.04 \$ 343,900.04

B-18-DP-48-0001 \$ 0.00 \$ 0.00

<u>Total:</u> **\$ 343,900.04 \$ 343,900.04**

Other Funds: \$ 0.00

Total: \$ 343,900.04

Benefit Report Type:

Direct (Households)

Proposed Beneficiaries	Total	Low	Mod	Low/Mod%
# Renter Households				0.0
# Owner Households	53		53	100.00
# of Households	53		53	100.00

Proposed Accomplishments
of Singlefamily Units

53

of Multifamily Units



Responsible OrganizationOrganization TypeProposed BudgetDickinsonUnknown\$ 343,900.04

Location Description:

Activities shall take place in the City of Dickinson. Zip Codes 77539 and 77573.

None

Activity Description:

Environmental Reviews:

The City of Dickinson will provide a buyout program for residential dwellings affected by Hurricane Harvey. Assistance will be provided to homeowners who are located in a floodplain or reside in a repetitive flood area and who agree to relocate to outside the floodplain or a location of reduced flood risk. These activities will meet low to moderate income national objective.

Environmental Assessment: UNDERWAY

Activity Attributes: None



Grantee Activity Number: LBAP_HMID_LMHI_20-066-041-

C266 HardinCounty

Activity Title: Acquisition Program - Housing Incentives

Activity Type:

Housing incentives to encourage resettlement

Project Number:

0007

Projected Start Date:

03/11/2020

Project Draw Block by HUD:

Not Blocked

Activity Draw Block by HUD:

Not Blocked

Block Drawdown By Grantee:

Not Blocked

National Objective:

Low/Mod: Benefit to low- and moderate-income persons/families

Activity Status:

Under Way

Project Title:

Local Buyout/Acquisition Program

Projected End Date:

05/31/2022

Project Draw Block Date by HUD:

08/18/2024 by Denise Hall

Activity Draw Block Date by HUD:

08/18/2024 by Denise Hall

Total Budget:

Grant Number Total Budget Most Impacted and Distressed Budget

B-17-DM-48-0001 \$ 750,000.00 \$ 750,000.00

B-18-DP-48-0001 \$ 0.00 \$ 0.00

<u>Total:</u> **\$750,000.00 \$750,000.00**

Other Funds: \$ 0.00

Total: \$ 750,000.00

Benefit Report Type:

Direct (Households)

Proposed Beneficiaries	Total	Low	Mod	Low/Mod%
# Renter Households				0.0
# Owner Households	30		30	100.00
# of Households	30		30	100.00

Proposed Accomplishments
of Singlefamily Units

30

of Multifamily Units



Responsible Organization

Organization Type

Proposed Budget

Hardin, County of

Local Government

\$ 750,000.00

Location Description:

Activities shall take place in Hardin County. Zip Codes 77374, 77376, 77519, 77585, 77616, 77625, 77656, 77657, 77659, 77663 and 77664.

Activity Description:

Hardin County will provide an acquisition program for residential dwellings affected by Hurricane Harvey. Assistance will be provided to homeowners who are located in a floodplain or reside in a repetitive flood area and who agree to relocate to outside the floodplain or a location of reduced flood risk. These activities will meet low to moderate income national objective.

Environmental Assessment: UNDERWAY

Environmental Reviews: None

Activity Attributes: None



Grantee Activity Number: LBAP_HMID_LMHI_20-066-043-

C300 JasperCounty

Activity Title: Buyout Program - Housing Incentives

Activity Type:

Housing incentives to encourage resettlement

Project Number:

0007

Projected Start Date:

04/13/2020

Project Draw Block by HUD:

Not Blocked

Activity Draw Block by HUD:

Not Blocked

Block Drawdown By Grantee:

Not Blocked

National Objective:

Low/Mod: Benefit to low- and moderate-income persons/families

Activity Status:

Under Way

Project Title:

Local Buyout/Acquisition Program

Projected End Date:

06/30/2022

Project Draw Block Date by HUD:

08/18/2024 by Denise Hall

Activity Draw Block Date by HUD:

08/18/2024 by Denise Hall

Total Budget:

Grant Number Total Budget Most Impacted and Distressed Budget

B-17-DM-48-0001 \$ 753,320.00 \$ 753,320.00

B-18-DP-48-0001 \$ 0.00 \$ 0.00

<u>Total:</u> **\$ 753,320.00 \$ 753,320.00**

Other Funds: \$ 0.00

Total: \$ 753,320.00

Benefit Report Type:

Direct (Households)

Proposed Beneficiaries	Total	Low	Mod	Low/Mod%
# Renter Households				0.0
# Owner Households	35		35	100.00
# of Households	35		35	100.00

Proposed Accomplishments
of Singlefamily Units

Total

of Multifamily Units



Responsible Organization

Organization Type

Proposed Budget

Jasper County

Local Government

\$ 753,320.00

Location Description:

Activities shall take place in Jasper County. Zip Codes 75931, 77951, 77956, 77612 and 77615.

Activity Description:

Jasper County will provide a buyout program for residential dwellings affected by Hurricane Harvey. Assistance will be provided to homeowners who are located in a floodplain or reside in a repetitive flood area and who agree to relocate to outside the floodplain or a location of reduced flood risk. These activities will meet low to moderate income national objective.

Environmental Assessment: UNDERWAY

Environmental Reviews: None

Activity Attributes: None



Grantee Activity Number: LBAP HMID LMHI 20-066-044-

C314 Beaumont

Activity Title: Buyout Program - Housing Incentives

Activity Type:

Housing incentives to encourage resettlement

Project Number:

0007

Projected Start Date:

04/30/2020

Project Draw Block by HUD:

Not Blocked

Activity Draw Block by HUD:

Not Blocked

Block Drawdown By Grantee:

Not Blocked

National Objective:

Low/Mod: Benefit to low- and moderate-income persons/families

Activity Status:

Under Way

Project Title:

Local Buyout/Acquisition Program

Projected End Date:

06/30/2022

Project Draw Block Date by HUD:

08/18/2024 by Denise Hall

Activity Draw Block Date by HUD:

08/18/2024 by Denise Hall

Total Budget:

Grant Number Most Impacted and Distressed Budget Total Budget

B-17-DM-48-0001 \$ 279,000.00 \$ 279,000.00

B-18-DP-48-0001 \$ 0.00 \$ 0.00

Total: \$ 279,000.00 \$ 279,000.00

Other Funds: \$ 0.00

Total: \$ 279,000.00

Benefit Report Type:

Direct (Households)

Proposed Beneficiaries	Total	Low	Mod	Low/Mod%
# Renter Households				0.0
# Owner Households	9		9	100.00
# of Households	9		9	100.00

Proposed Accomplishments Total # of Singlefamily Units 9

of Multifamily Units



None

Responsible OrganizationOrganization TypeProposed BudgetBeaumontUnknown\$ 279,000.00

Location Description:

Activities shall take place in City of Beaumont. Zip Codes 77701 - 77703, 77705 - 77709 and 77713.

Activity Description:

Activity Attributes:

The City of Beaumont will provide a buyout program for residential dwellings affected by Hurricane Harvey. Assistance will be provided to homeowners who are located in a floodplain or reside in a repetitive flood area and who agree to relocate to outside the floodplain or a location of reduced flood risk. These activities will meet low to moderate income national objective.

Environmental Assessment:	UNDERWAY
Environmental Reviews:	None



Grantee Activity Number: LBAP_HMID_LMHI_20-066-048-

C526 OrangeCounty HI

Activity Title: Buyout Program - Housing Incentives

Activity Type:

Housing incentives to encourage resettlement

Project Number:

0007

Projected Start Date:

07/02/2020

Project Draw Block by HUD:

Not Blocked

Activity Draw Block by HUD:

Not Blocked

Block Drawdown By Grantee:

Not Blocked

National Objective:

Low/Mod: Benefit to low- and moderate-income persons/families

Activity Status:

Under Way

Project Title:

Local Buyout/Acquisition Program

Projected End Date:

09/29/2022

Project Draw Block Date by HUD:

08/18/2024 by Denise Hall

Activity Draw Block Date by HUD:

Total Budget:

Grant Number Total Budget Most Impacted and Distressed Budget

B-17-DM-48-0001 \$ 420,204.68 \$ 420,204.68

B-18-DP-48-0001 \$ 0.00 \$ 0.00

<u>Total:</u> **\$420,204.68 \$420,204.68**

Other Funds: \$ 0.00

Total: \$ 420,204.68

Benefit Report Type:

Direct (Households)

Proposed Beneficiaries	Total	Low	Mod	Low/Mod%
# Renter Households				0.0
# Owner Households	12		12	100.00
# of Households	12		12	100.00

Proposed Accomplishments
of Singlefamily Units

12

of Multifamily Units



Responsible Organization Type Proposed Budget

Orange County Unknown \$420,204.68

Location Description:

Activities shall take place in Orange County. Zip Codes 77611, 77630, 77632, 77639 and 77662.

Activity Description:

Orange County will provide a buyout program for residential dwellings affected by Hurricane Harvey. Assistance will be provided to homeowners who are located in a floodplain or reside in a repetitive flood area and who agree to relocate to outside the floodplain or a location of reduced flood risk. These activities will meet low to moderate income national objective.

Environmental Assessment: UNDERWAY

Environmental Reviews: None

Activity Attributes: None



Grantee Activity Number: LBAP_HMID_LMI_20-066-035-C237_PineForest

Activity Title: Acquisition - general

Activity Type:

Acquisition - general

Project Number:

0007

Projected Start Date:

02/14/2020

Project Draw Block by HUD:

Not Blocked

Activity Draw Block by HUD:

Not Blocked

Block Drawdown By Grantee:

Not Blocked

National Objective:

Low/Mod: Benefit to low- and moderate-income persons/families

Activity Status:

Under Way

Project Title:

Local Buyout/Acquisition Program

Projected End Date:

04/30/2022

Project Draw Block Date by HUD:

08/18/2024 by Denise Hall

Activity Draw Block Date by HUD:

08/18/2024 by Denise Hall

Total Budget:

Grant Number Total Budget Most Impacted and Distressed Budget

B-17-DM-48-0001 \$ 1,660,000.00 \$ 1,660,000.00

B-18-DP-48-0001 \$ 0.00 \$ 0.00

Total: \$ 1,660,000.00 \$ 1,660,000.00

Other Funds: \$ 0.00

Total: \$ 1,660,000.00

Benefit Report Type:

Direct (Households)

Proposed BeneficiariesTotalLowModLow/Mod%# Owner Households77100.00# of Households77100.00

of Permanent Jobs Created 0.0

Proposed Accomplishments Total

of Singlefamily Units 7
of Housing Units 7

Total acquisition compensation to owners

of Parcels acquired voluntarily



# of Parcels	acquired	by	admin	settlement
# of Parcels	acquired	by	conde	mnation

of buildings (non-residential)

of Properties

Proposed budgets for organizations carrying out Activity:

Responsible OrganizationOrganization TypeProposed BudgetPine ForestUnknown\$ 1,660,000.00

Location Description:

Activities shall take place in the City of Pine Forest. Zip Code 77662.

Activity Description:

Activity Attributes:

The City of Pine Forest will provide an acquisition program for residential dwellings affected by Hurricane Harvey. Assistance will be provided to homeowners who are located in a floodplain or reside in a repetitive flood area and who agree to relocate to outside the floodplain or a location of reduced flood risk. These activities will meet low to moderate income national objective.

Environmental Assessment:	UNDERWAY
Environmental Reviews:	None

Activity Supporting Documents: None

None



Grantee Activity Number: LBAP HMID LMI 20-066-037-C245 Pearland

Activity Title: Buyout Program

Activity Type:

Acquisition - buyout of residential properties

Project Number:

0007

Projected Start Date:

03/25/2020

Project Draw Block by HUD:

Not Blocked

Activity Draw Block by HUD:

Not Blocked

Block Drawdown By Grantee:

Not Blocked

National Objective:

Low/Mod: Benefit to low- and moderate-income persons/families

Activity Status:

Under Way

Project Title:

Local Buyout/Acquisition Program

Projected End Date:

04/30/2022

Project Draw Block Date by HUD:

08/18/2024 by Denise Hall

Activity Draw Block Date by HUD:

08/18/2024 by Denise Hall

Total Budget:

Grant Number Total Budget Most Impacted and Distressed Budget

B-17-DM-48-0001 \$ 305,900.00 \$ 305,900.00

B-18-DP-48-0001 \$ 0.00 \$ 0.00

\$ 305,900.00 Total: \$ 305,900.00

Other Funds: \$ 0.00

Total: \$ 305,900.00

Benefit Report Type:

Direct (Households)

Proposed Beneficiaries Total Mod Low Low/Mod% # Owner Households 6 6 100.00

of Households 100.00 6 6

Proposed Accomplishments

of Singlefamily Units # of Housing Units

Activity funds eligible for DREF (Ike Only)

Total acquisition compensation to owners

of Parcels acquired voluntarily

Total 6 6



of Parcels acquired by admin settlement
of Parcels acquired by condemnation
of Properties

Proposed budgets for organizations carrying out Activity:

Responsible Organization

Organization Type

Proposed Budget

PEARLAND, CITY OF

Local Government

\$ 305,900.00

Location Description:

Activities shall take place in City of Pearland. Zip Codes 77089, 77581 and 77584.

Activity Description:

The City of Pearland will provide a buyout program for residential dwellings affected by Hurricane Harvey. Assistance will be provided to homeowners who are located in a floodplain or reside in a repetitive flood area and who agree to relocate to outside the floodplain or a location of reduced flood risk. These activities will meet low to moderate income national objective.

Environmental Assessment: UNDERWAY

Environmental Reviews: None

Activity Attributes: None



Grantee Activity Number: LBAP_HMID_LMI_20-066-038-C251_RoseHill

Activity Title: Acquisition - general

Activity Type:

Acquisition - general

Project Number:

0007

Projected Start Date:

06/05/2020

Project Draw Block by HUD:

Not Blocked

Activity Draw Block by HUD:

Not Blocked

Block Drawdown By Grantee:

Not Blocked

National Objective:

Low/Mod: Benefit to low- and moderate-income persons/families

Activity Status:

Under Way

Project Title:

Local Buyout/Acquisition Program

Projected End Date:

08/31/2022

Project Draw Block Date by HUD:

08/18/2024 by Denise Hall

Activity Draw Block Date by HUD:

08/18/2024 by Denise Hall

Total Budget:

Grant Number Total Budget Most Impacted and Distressed Budget

B-17-DM-48-0001 \$ 1,027,079.46 \$ 1,027,079.46

B-18-DP-48-0001 \$ 0.00 \$ 0.00

Total: \$ 1,027,079.46 \$ 1,027,079.46

Other Funds: \$ 0.00

Total: \$ 1,027,079.46

Benefit Report Type:

Direct (Households)

Proposed BeneficiariesTotalLowModLow/Mod%# Owner Households1111100.00

of Households 11 11 100.00

887

Proposed Accomplishments
of Singlefamily Units

11

of Housing Units 11

Total acquisition compensation to owners

of Parcels acquired voluntarily

of Parcels acquired by admin settlement

of Parcels acquired by condemnation # of buildings (non-residential) # of Properties

Proposed budgets for organizations carrying out Activity:

Responsible Organization

Organization Type

Proposed Budget

Rose Hill Acres, City of

Local Government

\$1,027,079.46

Location Description:

Activities shall take place in the City of Rose Hill Acres. Zip Codes 77567.

Activity Description:

The City of Rose Hill will provide an acquisition program for residential dwellings affected by Hurricane Harvey. Assistance will be provided to homeowners who are located in a floodplain or reside in a repetitive flood area and who agree to relocate to outside the floodplain or a location of reduced flood risk. These activities will meet low to moderate income national objective.

Environmental Assessment: UNDERWAY

Environmental Reviews: None

Activity Attributes: None



Grantee Activity Number: LBAP_HMID_LMI_20-066-040-C259_Dickinson

Activity Title: Acquisition - general

Activity Type:

Acquisition - general

Project Number:

0007

Projected Start Date:

03/11/2020

Project Draw Block by HUD:

Not Blocked

Activity Draw Block by HUD:

Not Blocked

Block Drawdown By Grantee:

Not Blocked

National Objective:

Low/Mod: Benefit to low- and moderate-income persons/families

Activity Status:

Under Way

Project Title:

Local Buyout/Acquisition Program

Projected End Date:

05/31/2022

Project Draw Block Date by HUD:

08/18/2024 by Denise Hall

Activity Draw Block Date by HUD:

08/18/2024 by Denise Hall

Total Budget:

Grant Number Total Budget Most Impacted and Distressed Budget

B-17-DM-48-0001 \$ 4,072,500.00 \$ 4,072,500.00

B-18-DP-48-0001 \$ 0.00 \$ 0.00

Total: \$4,072,500.00 \$4,072,500.00

Other Funds: \$ 0.00

Total: \$4,072,500.00

Benefit Report Type:

Direct (Households)

Proposed BeneficiariesTotalLowModLow/Mod%# Owner Households503570.00

of Households 50 35 70.00

Proposed Accomplishments
of Singlefamily Units

50

of Housing Units 50

Total acquisition compensation to owners

of Parcels acquired voluntarily

of Parcels acquired by admin settlement

889



of Parcels acquired by condemnation # of buildings (non-residential) # of Properties

Proposed budgets for organizations carrying out Activity:

Responsible Organization Organization Type Proposed Budget

 Dickinson
 Unknown
 \$ 4,072,500.00

Location Description:

Activities shall take place in the City of Dickinson. Zip Codes 77539 and 77573.

Activity Description:

The City of Dickinson will provide an acquisition program for residential dwellings affected by Hurricane Harvey. Assistance will be provided to homeowners who are located in a floodplain or reside in a repetitive flood area and who agree to relocate to outside the floodplain or a location of reduced flood risk. These activities will meet low to moderate income national objective.

Environmental Assessment: UNDERWAY

Environmental Reviews: None

Activity Attributes: None



Grantee Activity Number: LBAP_HMID_LMI_20-066-041-

C266_HardinCounty

Activity Title: Acquisition - general

Activity Type:

Acquisition - general

Project Number:

0007

Projected Start Date:

03/11/2020

Project Draw Block by HUD:

Not Blocked

Activity Draw Block by HUD:

Not Blocked

Block Drawdown By Grantee:

Not Blocked

National Objective:

Low/Mod: Benefit to low- and moderate-income persons/families

Activity Status:

Under Way

Project Title:

Local Buyout/Acquisition Program

Projected End Date:

05/31/2022

Project Draw Block Date by HUD:

08/18/2024 by Denise Hall

Activity Draw Block Date by HUD:

08/18/2024 by Denise Hall

Total Budget:

Grant Number Total Budget Most Impacted and Distressed Budget

B-17-DM-48-0001 \$ 2,188,238.56 \$ 2,188,238.56

B-18-DP-48-0001 \$ 0.00 \$ 0.00

<u>Total:</u> **\$ 2,188,238.56 \$ 2,188,238.56**

Other Funds: \$ 0.00

Total: \$ 2,188,238.56

Benefit Report Type:

Direct (Households)

Proposed BeneficiariesTotalLowModLow/Mod%# Owner Households3030100.00

of Households 30 30 100.00

Proposed Accomplishments Total

of Singlefamily Units 30
of Housing Units 30

Total acquisition compensation to owners

of Parcels acquired voluntarily



of Parcels acquired by admin settlement

of Parcels acquired by condemnation

of buildings (non-residential)

of Properties

Proposed budgets for organizations carrying out Activity:

Responsible Organization Organization Type Proposed Budget

Hardin, County of Local Government \$ 2,188,238.56

Location Description:

Activities shall take place in Hardin County. Zip Codes 77374, 77376, 77519, 77585, 77616, 77625, 77656, 77657, 77659, 77663 and 77664.

Activity Description:

Hardin County will provide an acquisition program for residential dwellings affected by Hurricane Harvey. Assistance will be provided to homeowners who are located in a floodplain or reside in a repetitive flood area and who agree to relocate to outside the floodplain or a location of reduced flood risk. These activities will meet low to moderate income national objective.

Environmental Assessment: UNDERWAY

Environmental Reviews: None

Activity Attributes: None



Grantee Activity Number: LBAP HMID UN 20-066-001-

B956 MontgomeryCounty

Activity Title: Buyout Program

Activity Type:

Acquisition - buyout of residential properties

Project Number:

0007

Projected Start Date:

11/25/2019

Project Draw Block by HUD:

Not Blocked

Activity Draw Block by HUD:

Not Blocked

Block Drawdown By Grantee:

Not Blocked

National Objective:

Urgent Need: A community development need having a particular urgency because existing conditions pose a serious and immediate

threat to the health and welfare of the community

Activity Status:

Under Way

Project Title:

Local Buyout/Acquisition Program

Projected End Date:

11/30/2022

Project Draw Block Date by HUD:

08/18/2024 by Denise Hall

Activity Draw Block Date by HUD:

08/18/2024 by Denise Hall

Total Budget:

Grant Number Total Budget Most Impacted and Distressed Budget

B-17-DM-48-0001 \$ 3,353,971.10 \$ 3,353,971.10

B-18-DP-48-0001 \$ 0.00 \$ 0.00

\$ 3,353,971.10 \$ 3,353,971.10 Total:

Other Funds: \$ 0.00

Total: \$ 3,353,971.10

Benefit Report Type:

Direct (Households)

Total Proposed Beneficiaries Mod Low/Mod% Low # Renter Households 0.0 # Owner Households 0.00 14

Total

0.00 # of Households 14

Proposed Accomplishments

of Singlefamily Units 14

of Multifamily Units



of Housing Units 14

Activity funds eligible for DREF (Ike Only)

Total acquisition compensation to owners

of Parcels acquired voluntarily

of Parcels acquired by admin settlement

of Parcels acquired by condemnation

of Properties

Proposed budgets for organizations carrying out Activity:

Responsible Organization Organization Type Proposed Budget

Montgomery Unknown \$ 3,353,971.10

Location Description:

Activities shall take place in Montgomery County. Zip Codes 77301 - 77306, 77316, 77318, 77328, 77333, 77339, 77535 - 77538, 77362, 77365, 77372, 77378, 77380 - 77382, 77384 - 77386, 77387 and 77447.

Activity Description:

Montgomery County will provide a buyout program for residential dwellings affected by Hurricane Harvey. Assistance will be provided to homeowners who are located in a floodplain or reside in a repetitive flood area and who agree to relocate to outside the floodplain or a location of reduced flood risk. These activities will meet the urgent need national objective.

Environmental Assessment: UNDERWAY

Environmental Reviews: None

Activity Attributes: None



Grantee Activity Number: LBAP_HMID_UN_20-066-001-

B956 MontgomeryCounty RA

Activity Title: Buyout Program - Relocation Assistance

Activity Type:

Relocation payments and assistance

Project Number:

0007

Projected Start Date:

11/25/2019

Project Draw Block by HUD:

Not Blocked

Activity Draw Block by HUD:

Not Blocked

Block Drawdown By Grantee:

Not Blocked

National Objective:

Urgent Need: A community development need having a particular urgency because existing conditions pose a serious and immediate

threat to the health and welfare of the community

Activity Status:

Under Way

Project Title:

Local Buyout/Acquisition Program

Projected End Date:

11/30/2022

Project Draw Block Date by HUD:

08/18/2024 by Denise Hall

Activity Draw Block Date by HUD:

08/18/2024 by Denise Hall

Total Budget:

Grant Number Total Budget Most Impacted and Distressed Budget

B-17-DM-48-0001 \$ 504,000.00 \$ 504,000.00

B-18-DP-48-0001 \$ 0.00 \$ 0.00

<u>Total:</u> **\$ 504,000.00 \$ 504,000.00**

Other Funds: \$ 0.00

Total: \$ 504,000.00

Benefit Report Type:

Direct (Households)

Proposed BeneficiariesTotalLowModLow/Mod%# Renter Households0.0# Owner Households140.00# of Households140.00

Proposed Accomplishments

Activity funds eligible for DREF (Ike Only)

of Non-business Organizations benefitting

Total



Responsible Organization Organization Type Proposed Budget

Montgomery Unknown \$504,000.00

Location Description:

Activities shall take place in Montgomery County. Zip Codes 77301 - 77306, 77316, 77318, 77328, 77333, 77339, 77535 - 77538, 77365, 77372, 77378, 77380 - 77382, 77384 - 77386, 77387 and 77447.

Activity Description:

Montgomery County will provide a buyout program for residential dwellings affected by Hurricane Harvey. Assistance will be provided to homeowners who are located in a floodplain or reside in a repetitive flood area and who agree to relocate to outside the floodplain or a location of reduced flood risk. These activities will meet the urgent need national objective.

Environmental Assessment: UNDERWAY

Environmental Reviews: None

Activity Attributes: None



Grantee Activity Number: LBAP_HMID_UN_20-066-004-

C033 VictoriaCounty

Activity Title: Buyout Program

Activity Type:

Acquisition - buyout of residential properties

Project Number:

0007

Projected Start Date:

12/02/2019

Project Draw Block by HUD:

Not Blocked

Activity Draw Block by HUD:

Not Blocked

Block Drawdown By Grantee:

Not Blocked

National Objective:

Urgent Need: A community development need having a particular urgency because existing conditions pose a serious and immediate

threat to the health and welfare of the community

Activity Status:

Under Way

Project Title:

Local Buyout/Acquisition Program

Projected End Date:

10/31/2022

Project Draw Block Date by HUD:

08/18/2024 by Denise Hall

Activity Draw Block Date by HUD:

08/18/2024 by Denise Hall

Total Budget:

Grant Number Total Budget Most Impacted and Distressed Budget

B-17-DM-48-0001 \$ 613,855.05 \$ 613,855.05

B-18-DP-48-0001 \$ 0.00 \$ 0.00

<u>Total:</u> <u>\$ 613,855.05</u> <u>\$ 613,855.05</u>

Other Funds: \$ 0.00

Total: \$ 613,855.05

Benefit Report Type:

Direct (Households)

Proposed BeneficiariesTotalLowModLow/Mod%# Renter Households0.0# Owner Households90.00

of Households 9 0.00

Proposed Accomplishments Total

of Singlefamily Units 9

of Multifamily Units



of Housing Units 9

Activity funds eligible for DREF (Ike Only)

Total acquisition compensation to owners

of Parcels acquired voluntarily

of Parcels acquired by admin settlement

of Parcels acquired by condemnation

of Properties

Proposed budgets for organizations carrying out Activity:

Victoria County Unknown \$ 613,855.05

Location Description:

Activities shall take place in Victoria County. Zip Codes 77901 - 77905, 77951, 77968, 77973, 77974, 77976, 77977, 77988 and 77995.

Activity Description:

Victoria County will provide a buyout program for residential dwellings affected by Hurricane Harvey. Assistance will be provided to homeowners who are located in a floodplain or reside in a repetitive flood area and who agree to relocate to outside the floodplain or a location of reduced flood risk. These activities will meet the urgent need national objective.

Environmental Assessment: UNDERWAY

Environmental Reviews: None

Activity Attributes: None



Grantee Activity Number: LBAP_HMID_UN_20-066-004-

C033 VictoriaCounty HI

Activity Title: Buyout Program - Housing Incentives

Activity Type:

Housing incentives to encourage resettlement

Project Number:

0007

Projected Start Date:

12/02/2019

Project Draw Block by HUD:

Not Blocked

Activity Draw Block by HUD:

Not Blocked

Block Drawdown By Grantee:

Not Blocked

National Objective:

Urgent Need: A community development need having a particular urgency because existing conditions pose a serious and immediate

threat to the health and welfare of the community

Activity Status:

Under Way

Project Title:

Local Buyout/Acquisition Program

Projected End Date:

10/31/2022

Project Draw Block Date by HUD:

08/18/2024 by Denise Hall

Activity Draw Block Date by HUD:

08/18/2024 by Denise Hall

Total Budget:

Grant Number Total Budget Most Impacted and Distressed Budget

B-17-DM-48-0001 \$ 132,070.42 \$ 132,070.42

B-18-DP-48-0001 \$ 0.00 \$ 0.00

<u>Total:</u> **\$ 132,070.42 \$ 132,070.42**

Other Funds: \$ 0.00

Total: \$ 132,070.42

Benefit Report Type:

Direct (Households)

Proposed BeneficiariesTotalLowModLow/Mod%# Renter Households0.0# Owner Households90.00

Proposed Accomplishments Total

of Singlefamily Units 9

of Multifamily Units

of Households



0.00

of Housing Units 9

Proposed budgets for organizations carrying out Activity:

Responsible Organization Organization Type Proposed Budget

Victoria County Unknown \$132,070.42

Location Description:

Activities shall take place in Victoria County. Zip Codes 77901 - 77905, 77951, 77968, 77973, 77974, 77976, 77977, 77988 and 77995.

Activity Description:

Victoria County will provide a buyout program for residential dwellings affected by Hurricane Harvey. Assistance will be provided to homeowners who are located in a floodplain or reside in a repetitive flood area and who agree to relocate to outside the floodplain or a location of reduced flood risk. These activities will meet the urgent need national objective.

Environmental Assessment: UNDERWAY

Environmental Reviews: None

Activity Attributes: None



Grantee Activity Number: LBAP_HMID_UN_20-066-005-C034_Wharton

Activity Title: Buyout Program

Activity Type:

Acquisition - buyout of residential properties

Project Number:

0007

Projected Start Date:

11/22/2019

Project Draw Block by HUD:

Not Blocked

Activity Draw Block by HUD:

Not Blocked

Block Drawdown By Grantee:

Not Blocked

National Objective:

Urgent Need: A community development need having a particular urgency because existing conditions pose a serious and immediate

threat to the health and welfare of the community

Activity Status:

Under Way

Project Title:

Local Buyout/Acquisition Program

Projected End Date:

10/31/2022

Project Draw Block Date by HUD:

08/18/2024 by Denise Hall

Activity Draw Block Date by HUD:

08/18/2024 by Denise Hall

Total Budget:

Grant Number Total Budget Most Impacted and Distressed Budget

B-17-DM-48-0001 \$ 500,135.00 \$ 500,135.00

B-18-DP-48-0001 \$ 0.00 \$ 0.00

<u>Total:</u> **\$500,135.00 \$500,135.00**

Other Funds: \$ 0.00

Total: \$ 500,135.00

Benefit Report Type:

Direct (Households)

Proposed Beneficiaries	Total	Low	Mod	Low/Mod%
# Renter Households				0.0
# Owner Households	6			0.00

of Households 6 0.00

Proposed Accomplishments Total

of Singlefamily Units 6

of Multifamily Units

of Housing Units 6



Activity funds eligible for DREF (Ike Only)

Total acquisition compensation to owners

of Parcels acquired voluntarily

of Parcels acquired by admin settlement

of Parcels acquired by condemnation

of Properties

Proposed budgets for organizations carrying out Activity:

Responsible OrganizationOrganization TypeProposed BudgetWhartonLocal Government\$ 500,135.00

Location Description:

Activities shall take place in the City of Wharton. Zip Code 77488.

Activity Description:

The City of Wharton will provide a buyout program for residential dwellings affected by Hurricane Harvey. Assistance will be provided to homeowners who are located in a floodplain or reside in a repetitive flood area and who agree to relocate to outside the floodplain or a location of reduced flood risk. These activities will meet the urgent need national objective.

Environmental Assessment: UNDERWAY

Environmental Reviews: None

Activity Attributes: None



Grantee Activity Number: LBAP HMID UN 20-066-006-

C038 FortBendCounty

Activity Title: Buyout Program

Activity Type:

Acquisition - buyout of residential properties

Project Number:

0007

Projected Start Date:

11/06/2019

Project Draw Block by HUD:

Not Blocked

Activity Draw Block by HUD:

Not Blocked

Block Drawdown By Grantee:

Not Blocked

National Objective:

Urgent Need: A community development need having a particular urgency because existing conditions pose a serious and immediate

threat to the health and welfare of the community

Activity Status:

Under Way

Project Title:

Local Buyout/Acquisition Program

Projected End Date:

10/31/2022

Project Draw Block Date by HUD:

08/18/2024 by Denise Hall

Activity Draw Block Date by HUD:

08/18/2024 by Denise Hall

Total Budget:

Grant Number Total Budget Most Impacted and Distressed Budget

B-17-DM-48-0001 \$ 4,714,672.50 \$ 4,714,672.50

B-18-DP-48-0001 \$ 0.00 \$ 0.00

\$ 4,714,672.50 \$ 4,714,672.50 Total:

Other Funds: \$ 0.00

Total: \$ 4,714,672.50

Benefit Report Type:

Direct (Households)

Total Proposed Beneficiaries Mod Low/Mod% Low # Renter Households 0.0 # Owner Households 30 0.00 0.00 # of Households 30

Total

Proposed Accomplishments

of Singlefamily Units 30



Activity funds eligible for DREF (Ike Only)

Total acquisition compensation to owners

of Parcels acquired voluntarily

of Parcels acquired by admin settlement

of Parcels acquired by condemnation

of Properties

Proposed budgets for organizations carrying out Activity:

Fort Bend County Local Government \$ 4,714,672.50

Location Description:

Activities shall take place in Fort Bend County. Zip Codes 77053, 77083, 77099, 77406, 77407, 77417, 77423, 77435, 77441, 77444, 77450, 77451, 77459, 77461, 77469, 77471, 77476, 77477, 77478, 77479, 77481, 77485, 77487, 77489, 77494, 77498, 77545, 77583 and 77584.

Activity Description:

Fort Bend County will provide a buyout program for residential dwellings affected by Hurricane Harvey. Assistance will be provided to homeowners who are located in a floodplain or reside in a repetitive flood area and who agree to relocate to outside the floodplain or a location of reduced flood risk. These activities will meet the urgent need national objective.

Environmental Assessment: UNDERWAY

Environmental Reviews: None

Activity Attributes: None



Grantee Activity Number: LBAP_HMID_UN_20-066-006-

C038_FortBendCounty_DPA

Activity Title: Buyout Program - Down-Payment Assistance

Activity Type:

Homeownership Assistance (with waiver only)

Project Number:

0007

Projected Start Date:

11/06/2019

Project Draw Block by HUD:

Not Blocked

Activity Draw Block by HUD:

Not Blocked

Block Drawdown By Grantee:

Not Blocked

National Objective:

Urgent Need: A community development need having a particular urgency because existing conditions pose a serious and immediate

threat to the health and welfare of the community

Activity Status:

Under Way

Project Title:

Local Buyout/Acquisition Program

Projected End Date:

10/31/2022

Project Draw Block Date by HUD:

08/18/2024 by Denise Hall

Activity Draw Block Date by HUD:

08/18/2024 by Denise Hall

Total Budget:

Grant Number Total Budget Most Impacted and Distressed Budget

B-17-DM-48-0001 \$ 444,000.00 \$ 444,000.00

B-18-DP-48-0001 \$ 0.00 \$ 0.00

<u>Total:</u> **\$ 444,000.00 \$ 444,000.00**

Other Funds: \$ 0.00

Total: \$ 444,000.00

Benefit Report Type:

Direct (Households)

Proposed BeneficiariesTotalLowModLow/Mod%# Owner Households300.00

of Households 30 0.00
of Households 30 0.00

Proposed Accomplishments Total

of Singlefamily Units 3

of Multifamily Units

of Housing Units 30



Proposed budgets for organizations carrying out Activity:

Responsible Organization

Organization Type

Proposed Budget

Fort Bend County

Local Government

\$ 444,000.00

Location Description:

Activities shall take place in Fort Bend County. Zip Codes 77053, 77083, 77099, 77406, 77407, 77417, 77423, 77435, 77441, 77444, 77450, 77451, 77459, 77461, 77464, 77469, 77471, 77476, 77477, 77478, 77479, 77481, 77485, 77487, 77489, 77494, 77498, 77545, 77583 and 77584.

Activity Description:

Fort Bend County will provide a buyout program for residential dwellings affected by Hurricane Harvey. Assistance will be provided to homeowners who are located in a floodplain or reside in a repetitive flood area and who agree to relocate to outside the floodplain or a location of reduced flood risk. These activities will meet the urgent need national objective.

the hoodplain of a location of reduced i	od fisk. These activities will meet the digent need national objective.
Environmental Assessment:	UNDERWAY
Environmental Reviews:	None
Activity Attributes:	one
Activity Supporting Documents:	None



Grantee Activity Number: LBAP_HMID_UN_20-066-006-

C038 FortBendCounty HI

Activity Title: Buyout Program - Housing Incentives

Activity Type:

Housing incentives to encourage resettlement

Project Number:

0007

Projected Start Date:

11/06/2019

Project Draw Block by HUD:

Not Blocked

Activity Draw Block by HUD:

Not Blocked

Block Drawdown By Grantee:

Not Blocked

National Objective:

Urgent Need: A community development need having a particular urgency because existing conditions pose a serious and immediate

threat to the health and welfare of the community

Activity Status:

Under Way

Project Title:

Local Buyout/Acquisition Program

Projected End Date:

10/31/2022

Project Draw Block Date by HUD:

08/18/2024 by Denise Hall

Activity Draw Block Date by HUD:

08/18/2024 by Denise Hall

Total Budget:

Grant Number Total Budget Most Impacted and Distressed Budget

B-17-DM-48-0001 \$ 888,000.00 \$ 888,000.00

B-18-DP-48-0001 \$ 0.00 \$ 0.00

<u>Total:</u> **\$888,000.00 \$888,000.00**

Other Funds: \$ 0.00

Total: \$ 888,000.00

Benefit Report Type:

Direct (Households)

Proposed BeneficiariesTotalLowModLow/Mod%# Renter Households0.0# Owner Households300.00# of Households300.00

Total

Proposed Accomplishments

of Singlefamily Units 30



Proposed budgets for organizations carrying out Activity:

Responsible Organization Organization Type Proposed Budget

Fort Bend County Local Government \$888,000.00

Location Description:

Activities shall take place in Fort Bend County. Zip Codes 77053, 77083, 77099, 77406, 77407, 77417, 77423, 77435, 77441, 77444, 77450, 77451, 77459, 77461, 77464, 77469, 77471, 77476, 77477, 77478, 77479, 77481, 77485, 77487, 77489, 77494, 77498, 77545, 77583 and 77584.

Activity Description:

Fort Bend County will provide a buyout program for residential dwellings affected by Hurricane Harvey. Assistance will be provided to homeowners who are located in a floodplain or reside in a repetitive flood area and who agree to relocate to outside the floodplain or a location of reduced flood risk. These activities will meet the urgent need national objective.

Environmental Reviews: None

Activity Attributes: None



Grantee Activity Number: LBAP HMID UN 20-066-006-

C038 FortBendCounty RA

Activity Title: Buyout Program - Relocation Assistance

Activity Type:

Relocation payments and assistance

Project Number:

0007

Projected Start Date:

11/06/2019

Project Draw Block by HUD:

Not Blocked

Activity Draw Block by HUD:

Not Blocked

Block Drawdown By Grantee:

Not Blocked

National Objective:

Urgent Need: A community development need having a particular urgency because existing conditions pose a serious and immediate

threat to the health and welfare of the community

Activity Status:

Under Way

Project Title:

Local Buyout/Acquisition Program

Projected End Date:

10/31/2022

Project Draw Block Date by HUD:

08/18/2024 by Denise Hall

Activity Draw Block Date by HUD:

08/18/2024 by Denise Hall

Total Budget:

Grant Number Total Budget Most Impacted and Distressed Budget

\$ 300,000.00 \$ 300,000.00 B-17-DM-48-0001

B-18-DP-48-0001 \$ 0.00 \$ 0.00

\$ 300,000.00 \$ 300,000.00 Total:

Other Funds: \$ 0.00

Total: \$ 300,000.00

Benefit Report Type:

Direct (Households)

Proposed Beneficiaries	Total	Low	Mod	Low/Mod%
# Renter Households				0.0
# Owner Households	30			0.00
# of Households	30			0.00



Proposed budgets for organizations carrying out Activity:

Responsible Organization

Organization Type

Proposed Budget

Fort Bend County

Local Government \$

\$ 300,000.00

Location Description:

Activities shall take place in Fort Bend County. Zip Codes 77053, 77083, 77099, 77406, 77407, 77417, 77423, 77435, 77441, 77444, 77450, 77451, 77459, 77461, 77464, 77469, 77471, 77476, 77477, 77478, 77479, 77481, 77485, 77487, 77489, 77494, 77498, 77545, 77583 and 77584.

Activity Description:

Fort Bend County will provide a buyout program for residential dwellings affected by Hurricane Harvey. Assistance will be provided to homeowners who are located in a floodplain or reside in a repetitive flood area and who agree to relocate to outside the floodplain or a location of reduced flood risk. These activities will meet the urgent need national objective.

the hoodplain of a location of reduced	nood risk. Triese delivitie	ies will meet the digent need hallonal objective.	
Environmental Assessment	: UNDERWAY		
Environmental Reviews:	None		
Activity Attributes:	None		
Activity Supporting Documents:		None	



Grantee Activity Number: LBAP HMID UN 20-066-007-C041 Victoria

Activity Title: Buyout Program

Activity Type:

Acquisition - buyout of residential properties

Project Number:

0007

Projected Start Date:

11/08/2019

Project Draw Block by HUD:

Not Blocked

Activity Draw Block by HUD:

Not Blocked

Block Drawdown By Grantee:

Not Blocked

National Objective:

Urgent Need: A community development need having a particular urgency because existing conditions pose a serious and immediate threat to the health and welfare of the community

Activity Status:

Under Way

Project Title:

Local Buyout/Acquisition Program

Projected End Date:

10/31/2022

Project Draw Block Date by HUD:

08/18/2024 by Denise Hall

Activity Draw Block Date by HUD:

08/18/2024 by Denise Hall

Total Budget:

Grant Number Total Budget Most Impacted and Distressed Budget

B-17-DM-48-0001 \$ 594,785.95 \$ 594,785.95

B-18-DP-48-0001 \$ 0.00 \$ 0.00

<u>Total:</u> **\$ 594,785.95 \$ 594,785.95**

Other Funds: \$ 0.00

Total: \$ 594,785.95

Benefit Report Type:

Direct (Households)

Proposed BeneficiariesTotalLowModLow/Mod%# Renter Households0.0# Owner Households80.00

of Households 8 0.00

Proposed Accomplishments Total

of Singlefamily Units 8

of Multifamily Units

of Housing Units 8



Activity funds eligible for DREF (Ike Only)

Total acquisition compensation to owners

of Parcels acquired voluntarily

of Parcels acquired by admin settlement

of Parcels acquired by condemnation

of Properties

Proposed budgets for organizations carrying out Activity:

Responsible OrganizationOrganization TypeProposed BudgetVictoria, City of (INC)Local Government\$ 594,785.95

Location Description:

Activities shall take place in the City of Victoria. Zip Codes 77901 - 77905.

Activity Description:

The City of Victoria will provide a buyout program for residential dwellings affected by Hurricane Harvey. Assistance will be provided to homeowners who are located in a floodplain or reside in a repetitive flood area and who agree to relocate to outside the floodplain or a location of reduced flood risk. These activities will meet the urgent need national objective.

Environmental Assessment: COMPLETED

Environmental Reviews: None

Activity Attributes: None



Grantee Activity Number: LBAP_HMID_UN_20-066-007-C041_Victoria_HI

Activity Title: Buyout Program - Housing Incentives

Activity Type:

Housing incentives to encourage resettlement

Project Number:

0007

Projected Start Date:

11/08/2019

Project Draw Block by HUD:

Not Blocked

Activity Draw Block by HUD:

Not Blocked

Block Drawdown By Grantee:

Not Blocked

National Objective:

Urgent Need: A community development need having a particular urgency because existing conditions pose a serious and immediate

threat to the health and welfare of the community

Activity Status:

Under Way

Project Title:

Local Buyout/Acquisition Program

Projected End Date:

10/31/2022

Project Draw Block Date by HUD:

08/18/2024 by Denise Hall

Activity Draw Block Date by HUD:

08/18/2024 by Denise Hall

Total Budget:

Grant Number Total Budget Most Impacted and Distressed Budget

B-17-DM-48-0001 \$ 131,606.23 \$ 131,606.23

B-18-DP-48-0001 \$ 0.00 \$ 0.00

Total: \$ 131,606.23 \$ 131,606.23

Other Funds: \$ 0.00

Total: \$ 131,606.23

Benefit Report Type:

Direct (Households)

Proposed Beneficiaries	Total	Low	Mod	Low/Mod%
# Renter Households				0.0
# Owner Households	8			0.00

of Households 8 0.00

Proposed Accomplishments Total

of Singlefamily Units 8

of Multifamily Units

of Housing Units 8



Proposed budgets for organizations carrying out Activity:

Responsible Organization

Organization Type

Proposed Budget

Victoria, City of (INC)

Local Government

\$ 131,606.23

Location Description:

Activities shall take place in the City of Victoria. Zip Codes 77901 - 77905.

Activity Description:

The City of Victoria will provide a buyout program for residential dwellings affected by Hurricane Harvey. Assistance will be provided to homeowners who are located in a floodplain or reside in a repetitive flood area and who agree to relocate to outside the floodplain or a location of reduced flood risk. These activities will meet the urgent need national objective.

Environmental Assessment: COMPLETED

Environmental Reviews: None

Activity Attributes: None



Grantee Activity Number: LBAP_HMID_UN_20-066-008-C043_TexasCity

Activity Title: Buyout Program

Activity Type:

Acquisition - buyout of residential properties

Project Number:

0007

Projected Start Date:

11/13/2019

Project Draw Block by HUD:

Not Blocked

Activity Draw Block by HUD:

Not Blocked

Block Drawdown By Grantee:

Not Blocked

National Objective:

Urgent Need: A community development need having a particular urgency because existing conditions pose a serious and immediate

threat to the health and welfare of the community

Activity Status:

Under Way

Project Title:

Local Buyout/Acquisition Program

Projected End Date:

10/31/2022

Project Draw Block Date by HUD:

08/18/2024 by Denise Hall

Activity Draw Block Date by HUD:

08/18/2024 by Denise Hall

Total Budget:

Grant Number Total Budget Most Impacted and Distressed Budget

B-17-DM-48-0001 \$ 584,954.53 \$ 584,954.53

B-18-DP-48-0001 \$ 0.00 \$ 0.00

<u>Total:</u> **\$ 584,954.53 \$ 584,954.53**

Other Funds: \$ 0.00

Total: \$ 584,954.53

Benefit Report Type:

Direct (Households)

Proposed BeneficiariesTotalLowModLow/Mod%# Renter Households0.0# Owner Households60.00

of Households 6 0.00

Proposed Accomplishments Total

of Singlefamily Units 6

of Multifamily Units

of Housing Units 6



Activity funds eligible for DREF (Ike Only)

Total acquisition compensation to owners

of Parcels acquired voluntarily

of Parcels acquired by admin settlement

of Parcels acquired by condemnation

of Properties

Proposed budgets for organizations carrying out Activity:

Responsible OrganizationOrganization TypeProposed BudgetTexas CityUnknown\$ 584,954.53

Location Description:

Activities shall take place in the City of Texas City. Zip Codes 77539,77568,77590 - 77592 and 77951.

Activity Description:

The City of Texas City will provide a buyout program for residential dwellings affected by Hurricane Harvey. Assistance will be provided to homeowners who are located in a floodplain or reside in a repetitive flood area and who agree to relocate to outside the floodplain or a location of reduced flood risk. These activities will meet the urgent need national objective.

Environmental Assessment: UNDERWAY

Environmental Reviews: None

Activity Attributes: None



Grantee Activity Number: LBAP HMID UN 20-066-008-

C043 TexasCity HI

Activity Title: Buyout Program - Housing Incentives

Activity Type:

Housing incentives to encourage resettlement

Project Number:

0007

Projected Start Date:

11/13/2019

Project Draw Block by HUD:

Not Blocked

Activity Draw Block by HUD:

Not Blocked

Block Drawdown By Grantee:

Not Blocked

National Objective:

Urgent Need: A community development need having a particular urgency because existing conditions pose a serious and immediate

threat to the health and welfare of the community

Activity Status:

Under Way

Project Title:

Local Buyout/Acquisition Program

Projected End Date:

10/31/2022

Project Draw Block Date by HUD:

08/18/2024 by Denise Hall

Activity Draw Block Date by HUD:

08/18/2024 by Denise Hall

Total Budget:

Total:

Grant Number Total Budget Most Impacted and Distressed Budget

B-17-DM-48-0001 \$ 63,024.84 \$ 63,024.84

\$ 63,024.84

B-18-DP-48-0001 \$ 0.00 \$ 0.00

Other Funds: \$ 0.00

Total: \$ 63,024.84

Benefit Report Type:

Direct (Households)

Total Proposed Beneficiaries Mod Low/Mod% Low

\$ 63,024.84

Renter Households 0.0 # Owner Households 0.00 6

0.00 # of Households

Proposed Accomplishments Total

of Singlefamily Units 6



Proposed budgets for organizations carrying out Activity:

Responsible Organization Type

Proposed Budget

Texas City Unknown \$63,024.84

Location Description:

Activities shall take place in the City of Texas City. Zip Codes 77539,77568,77590 - 77592 and 77951.

Activity Description:

The City of Texas City will provide a buyout program for residential dwellings affected by Hurricane Harvey. Assistance will be provided to homeowners who are located in a floodplain or reside in a repetitive flood area and who agree to relocate to outside the floodplain or a location of reduced flood risk. These activities will meet the urgent need national objective.

Environmental Assessment: UNDERWAY

Environmental Reviews: None

Activity Attributes: None



Grantee Activity Number: LBAP_HMID_UN_20-066-009-

C052 WhartonCounty

Activity Title: Buyout Program

Activity Type:

Acquisition - buyout of residential properties

Project Number:

0007

Projected Start Date:

11/14/2019

Project Draw Block by HUD:

Not Blocked

Activity Draw Block by HUD:

Not Blocked

Block Drawdown By Grantee:

Not Blocked

National Objective:

Urgent Need: A community development need having a particular urgency because existing conditions pose a serious and immediate

threat to the health and welfare of the community

Activity Status:

Under Way

Project Title:

Local Buyout/Acquisition Program

Projected End Date:

10/31/2022

Project Draw Block Date by HUD:

08/18/2024 by Denise Hall

Activity Draw Block Date by HUD:

08/18/2024 by Denise Hall

Total Budget:

Grant Number Total Budget Most Impacted and Distressed Budget

B-17-DM-48-0001 \$ 492,927.00 \$ 492,927.00

B-18-DP-48-0001 \$ 0.00 \$ 0.00

<u>Total:</u> **\$492,927.00 \$492,927.00**

Other Funds: \$ 0.00

Total: \$ 492,927.00

Benefit Report Type:

Direct (Households)

Proposed BeneficiariesTotalLowModLow/Mod%# Renter Households0.0# Owner Households50.00# of Households50.00

Total

Proposed Accomplishments

of Singlefamily Units 5



Activity funds eligible for DREF (Ike Only)

Total acquisition compensation to owners

of Parcels acquired voluntarily

of Parcels acquired by admin settlement

of Parcels acquired by condemnation

of Properties

Proposed budgets for organizations carrying out Activity:

Wharton, County of Local Government \$492,927.00

Location Description:

Activities shall take place in Wharton County. Zip Codes 77420, 77432, 77435, 77436, 77437, 77443, 77448, 77453, 77454, 77455, 77467 and 77488.

Activity Description:

Wharton County will provide a buyout program for residential dwellings affected by Hurricane Harvey. Assistance will be provided to homeowners who are located in a floodplain or reside in a repetitive flood area and who agree to relocate to outside the floodplain or a location of reduced flood risk. These activities will meet the urgent need national objective.

Environmental Assessment: UNDERWAY

Environmental Reviews: None

Activity Attributes: None



Grantee Activity Number: LBAP_HMID_UN_20-066-009-

C052 WhartonCounty HI

Activity Title: Buyout Program - Housing Incentives

Activity Type:

Housing incentives to encourage resettlement

Project Number:

0007

Projected Start Date:

11/14/2019

Project Draw Block by HUD:

Not Blocked

Activity Draw Block by HUD:

Not Blocked

Block Drawdown By Grantee:

Not Blocked

National Objective:

Urgent Need: A community development need having a particular urgency because existing conditions pose a serious and immediate

threat to the health and welfare of the community

Activity Status:

Under Way

Project Title:

Local Buyout/Acquisition Program

Projected End Date:

10/31/2022

Project Draw Block Date by HUD:

08/18/2024 by Denise Hall

Activity Draw Block Date by HUD:

08/18/2024 by Denise Hall

Total Budget:

Grant Number Total Budget Most Impacted and Distressed Budget

B-17-DM-48-0001 \$ 69,701.00 \$ 69,701.00

B-18-DP-48-0001 \$ 0.00 \$ 0.00

<u>Total:</u> \$ 69,701.00 \$ 69,701.00

Other Funds: \$ 0.00

Total: \$ 69,701.00

Benefit Report Type:

Direct (Households)

Proposed BeneficiariesTotalLowModLow/Mod%# Renter Households0.0# Owner Households50.00

of Households 5 0.00

Proposed Accomplishments Total

of Singlefamily Units 5



Proposed budgets for organizations carrying out Activity:

Responsible Organization

Organization Type

Proposed Budget

Wharton, County of Local Government \$69,701.00

Location Description:

Activities shall take place in Wharton County. Zip Codes 77420, 77432, 77435, 77436, 77437, 77443, 77448, 77453, 77454, 77455, 77467 and 77488.

Activity Description:

Wharton County will provide a buyout program for residential dwellings affected by Hurricane Harvey. Assistance will be provided to homeowners who are located in a floodplain or reside in a repetitive flood area and who agree to relocate to outside the floodplain or a location of reduced flood risk. These activities will meet the urgent need national objective.

Environmental Assessment: UNDERWAY

Environmental Reviews: None

Activity Attributes: None



Grantee Activity Number: LBAP HMID UN 20-066-010-

C063 FayetteCounty

Activity Title: Buyout Program

Activity Type:

Acquisition - buyout of residential properties

Project Number:

0007

Projected Start Date:

11/22/2019

Project Draw Block by HUD:

Not Blocked

Activity Draw Block by HUD:

Not Blocked

Block Drawdown By Grantee:

Not Blocked

National Objective:

Urgent Need: A community development need having a particular urgency because existing conditions pose a serious and immediate

threat to the health and welfare of the community

Activity Status:

Under Way

Project Title:

Local Buyout/Acquisition Program

Projected End Date:

10/31/2022

Project Draw Block Date by HUD:

08/18/2024 by Denise Hall

Activity Draw Block Date by HUD:

08/18/2024 by Denise Hall

Total Budget:

Grant Number Total Budget Most Impacted and Distressed Budget

B-17-DM-48-0001 \$ 2,143,142.94 \$ 2,143,142.94

B-18-DP-48-0001 \$ 0.00 \$ 0.00

\$ 2,143,142.94 \$ 2,143,142.94 Total:

Other Funds: \$ 0.00

Total: \$ 2,143,142.94

Benefit Report Type:

Direct (Households)

Owner Households

Proposed Beneficiaries Total Mod Low/Mod% Low # Renter Households 0.0

13

0.00 0.00 # of Households 13

Proposed Accomplishments Total

of Singlefamily Units 13



Activity funds eligible for DREF (Ike Only)

Total acquisition compensation to owners

of Parcels acquired voluntarily

of Parcels acquired by admin settlement

of Parcels acquired by condemnation

of Properties

Proposed budgets for organizations carrying out Activity:

Responsible Organization Organization Type Proposed Budget

Fayette, County of Local Government \$ 2,143,142.94

Location Description:

Activities shall take place in Fayette County. Zip Codes 78932, 78938, 78940, 78941, 78945, 78946, 78949, 78952, 78954, 78956, 78960, 78961 and 78963.

Activity Description:

Fayette County will provide a buyout program for residential dwellings affected by Hurricane Harvey. Assistance will be provided to homeowners who are located in a floodplain or reside in a repetitive flood area and who agree to relocate to outside the floodplain or a location of reduced flood risk. These activities will meet the urgent need national objective.

Environmental Assessment: UNDERWAY

Environmental Reviews: None

Activity Attributes: None



Grantee Activity Number: LBAP_HMID_UN_20-066-010-

C063_FayetteCounty_HI

Activity Title: Buyout Program - Housing Incentives

Activity Type:

Housing incentives to encourage resettlement

Project Number:

0007

Projected Start Date:

11/22/2019

Project Draw Block by HUD:

Not Blocked

Activity Draw Block by HUD:

Not Blocked

Block Drawdown By Grantee:

Not Blocked

National Objective:

Urgent Need: A community development need having a particular urgency because existing conditions pose a serious and immediate

threat to the health and welfare of the community

Activity Status:

Under Way

Project Title:

Local Buyout/Acquisition Program

Projected End Date:

10/31/2022

Project Draw Block Date by HUD:

08/18/2024 by Denise Hall

Activity Draw Block Date by HUD:

08/18/2024 by Denise Hall

Total Budget:

Grant Number Total Budget Most Impacted and Distressed Budget

B-17-DM-48-0001 \$ 293,279.44 \$ 293,279.44

B-18-DP-48-0001 \$ 0.00 \$ 0.00

Total: \$293,279.44 \$293,279.44

Other Funds: \$ 0.00

Total: \$ 293,279.44

Benefit Report Type:

Direct (Households)

Proposed BeneficiariesTotalLowModLow/Mod%# Renter Households0.0# Owner Households130.00

13

of Households 13 0.00

Proposed Accomplishments Total

of Multifamily Units

of Singlefamily Units



Proposed budgets for organizations carrying out Activity:

Responsible Organization

Organization Type

Proposed Budget

Fayette, County of Local Government \$ 293,279.44

Location Description:

Activities shall take place in Fayette County. Zip Codes 78932, 78938, 78940, 78941, 78945, 78946, 78949, 78952, 78954, 78956, 78960, 78961 and 78963.

Activity Description:

Fayette County will provide a buyout program for residential dwellings affected by Hurricane Harvey. Assistance will be provided to homeowners who are located in a floodplain or reside in a repetitive flood area and who agree to relocate to outside the floodplain or a location of reduced flood risk. These activities will meet the urgent need national objective.

Environmental Assessment: UNDERWAY

Environmental Reviews: None

Activity Attributes: None



Grantee Activity Number: LBAP HMID UN 20-066-013-

C095 LibertyCounty

Activity Title: Buyout Program

Activity Type:

Acquisition - buyout of residential properties

Project Number:

0007

Projected Start Date:

11/14/2019

Project Draw Block by HUD:

Not Blocked

Activity Draw Block by HUD:

Not Blocked

Block Drawdown By Grantee:

Not Blocked

National Objective:

Urgent Need: A community development need having a particular urgency because existing conditions pose a serious and immediate

threat to the health and welfare of the community

Activity Status:

Under Way

Project Title:

Local Buyout/Acquisition Program

Projected End Date:

10/31/2022

Project Draw Block Date by HUD:

08/18/2024 by Denise Hall

Activity Draw Block Date by HUD:

08/18/2024 by Denise Hall

Total Budget:

Grant Number Total Budget Most Impacted and Distressed Budget

B-17-DM-48-0001 \$ 1,384,633.76 \$ 1,384,633.76

B-18-DP-48-0001 \$ 0.00 \$ 0.00

\$ 1,384,633.76 \$ 1,384,633.76 Total:

Other Funds: \$ 0.00

Total: \$ 1,384,633.76

Benefit Report Type:

Direct (Households)

Proposed Beneficiaries Total Mod Low/Mod% Low # Renter Households 0.0 # Owner Households 19 0.00 0.00 # of Households 19

Total

Proposed Accomplishments

of Singlefamily Units 19



Activity funds eligible for DREF (Ike Only)

Total acquisition compensation to owners

of Parcels acquired voluntarily

of Parcels acquired by admin settlement

of Parcels acquired by condemnation

of Properties

Proposed budgets for organizations carrying out Activity:

Responsible Organization Organization Type Proposed Budget

Liberty County Local Government \$ 1,384,633.76

Location Description:

Activities shall take place in Liberty County. Zip Codes 77327, 77328, 77336, 77357, 77368, 77369, 77372, 77533, 77535, 77538, 77561, 77564, 77575 and 77582.

Activity Description:

Liberty County will provide a buyout program for residential dwellings affected by Hurricane Harvey. Assistance will be provided to homeowners who are located in a floodplain or reside in a repetitive flood area and who agree to relocate to outside the floodplain or a location of reduced flood risk. These activities will meet the urgent need national objective.

Environmental Assessment: UNDERWAY

Environmental Reviews: None

Activity Attributes: None



Grantee Activity Number: LBAP HMID UN 20-066-013-

C095 LibertyCounty_HI

Activity Title: Buyout Program - Housing Incentives

Activity Type:

Housing incentives to encourage resettlement

Project Number:

0007

Projected Start Date:

11/13/2019

Project Draw Block by HUD:

Not Blocked

Activity Draw Block by HUD:

Not Blocked

Block Drawdown By Grantee:

Not Blocked

National Objective:

Urgent Need: A community development need having a particular urgency because existing conditions pose a serious and immediate

threat to the health and welfare of the community

Activity Status:

Under Way

Project Title:

Local Buyout/Acquisition Program

Projected End Date:

10/30/2022

Project Draw Block Date by HUD:

08/18/2024 by Denise Hall

Activity Draw Block Date by HUD:

08/18/2024 by Denise Hall

Total Budget:

Grant Number Total Budget Most Impacted and Distressed Budget

B-17-DM-48-0001 \$ 539,782.64 \$ 539,782.64

B-18-DP-48-0001 \$ 0.00 \$ 0.00

<u>Total:</u> \$ 539,782.64 \$ 539,782.64

Other Funds: \$ 0.00

Total: \$ 539,782.64

Benefit Report Type:

Direct (Households)

Proposed BeneficiariesTotalLowModLow/Mod%# Renter Households0.0# Owner Households190.00

of Households 19 0.00

Proposed Accomplishments Total

of Singlefamily Units 19



Proposed budgets for organizations carrying out Activity:

Responsible Organization

Organization Type Proposed Budget

Liberty County Local Government \$ 539,782.64

Location Description:

Activities shall take place in Liberty County. Zip Codes 77327, 77328, 77336, 77357, 77368, 77369, 77372, 77533, 77535, 77538, 77561, 77564, 77575 and 77582.

Activity Description:

Liberty County will provide a buyout program for residential dwellings affected by Hurricane Harvey. Assistance will be provided to homeowners who are located in a floodplain or reside in a repetitive flood area and who agree to relocate to outside the floodplain or a location of reduced flood risk. These activities will meet the urgent need national objective.

Environmental Assessment: UNDERWAY

Environmental Reviews: None

Activity Attributes: None



Grantee Activity Number: LBAP HMID UN 20-066-015-

C108 NewtonCounty

Activity Title: Buyout Program

Activity Type:

Acquisition - buyout of residential properties

Project Number:

0007

Projected Start Date:

12/06/2019

Project Draw Block by HUD:

Not Blocked

Activity Draw Block by HUD:

Not Blocked

Block Drawdown By Grantee:

Not Blocked

National Objective:

Urgent Need: A community development need having a particular urgency because existing conditions pose a serious and immediate

threat to the health and welfare of the community

Activity Status:

Under Way

Project Title:

Local Buyout/Acquisition Program

Projected End Date:

01/31/2024

Project Draw Block Date by HUD:

08/18/2024 by Denise Hall

Activity Draw Block Date by HUD:

08/18/2024 by Denise Hall

Total Budget:

Grant Number Total Budget Most Impacted and Distressed Budget

B-17-DM-48-0001 \$ 968,886.00 \$ 968,886.00

B-18-DP-48-0001 \$ 0.00 \$ 0.00

\$ 968,886.00 \$ 968,886.00 Total:

Other Funds: \$ 0.00

Total: \$ 968,886.00

Benefit Report Type:

Direct (Households)

Proposed Beneficiaries Total Mod Low/Mod% Low # Renter Households 0.0 # Owner Households 0.00 0.00 # of Households

Total

Proposed Accomplishments

of Singlefamily Units 9



Activity funds eligible for DREF (Ike Only)

Total acquisition compensation to owners

of Parcels acquired voluntarily

of Parcels acquired by admin settlement

of Parcels acquired by condemnation

of Properties

Proposed budgets for organizations carrying out Activity:

Newton County Local Government \$ 968,886.00

Location Description:

Activities shall take place in Newton County. Zip Codes 75928, 75932, 75933, 75951, 75966, 75977, 77612, 77614, 77626 and 77632.

Activity Description:

Newton County will provide a buyout program for residential dwellings affected by Hurricane Harvey. Assistance will be provided to homeowners who are located in a floodplain or reside in a repetitive flood area and who agree to relocate to outside the floodplain or a location of reduced flood risk. These activities will meet the urgent need national objective.

Environmental Assessment: UNDERWAY

Environmental Reviews: None

Activity Attributes: None



Grantee Activity Number: LBAP HMID UN 20-066-015-

C108 NewtonCounty DPA

Activity Title: Buyout Program - Down-Payment Assistance

Activity Type:

Homeownership Assistance (with waiver only)

Project Number:

0007

Projected Start Date:

12/06/2019

Project Draw Block by HUD:

Not Blocked

Activity Draw Block by HUD:

Not Blocked

Block Drawdown By Grantee:

Not Blocked

National Objective:

Urgent Need: A community development need having a particular urgency because existing conditions pose a serious and immediate

threat to the health and welfare of the community

Activity Status:

Under Way

Project Title:

Local Buyout/Acquisition Program

Projected End Date:

01/31/2024

Project Draw Block Date by HUD:

08/18/2024 by Denise Hall

Activity Draw Block Date by HUD:

08/18/2024 by Denise Hall

Total Budget:

Grant Number Total Budget Most Impacted and Distressed Budget

B-17-DM-48-0001 \$ 284,730.00 \$ 284,730.00

B-18-DP-48-0001 \$ 0.00 \$ 0.00

\$ 284,730.00 \$ 284,730.00 Total:

Other Funds: \$ 0.00

Total: \$ 284,730.00

Benefit Report Type:

Direct (Households)

Total Proposed Beneficiaries Mod Low/Mod% Low # Owner Households 9 0.00

of Households 0.00

Proposed Accomplishments Total

of Singlefamily Units

of Multifamily Units

of Housing Units 9



Proposed budgets for organizations carrying out Activity:

Newton County Local Government \$ 284,730.00

Location Description:

Activities shall take place in Newton County. Zip Codes 75928, 75932, 75933, 75951, 75966, 75977, 77612, 77614, 77626 and 77632.

Activity Description:

Newton County will provide a buyout program for residential dwellings affected by Hurricane Harvey. Assistance will be provided to homeowners who are located in a floodplain or reside in a repetitive flood area and who agree to relocate to outside the floodplain or a location of reduced flood risk. These activities will meet the urgent need national objective.

Environmental Assessment: UNDERWAY

Environmental Reviews: None

Activity Attributes: None



Grantee Activity Number: LBAP_HMID_UN_20-066-015-

C108 NewtonCounty RA

Activity Title: Buyout Program - Relocation Assistance

Activity Type:

Relocation payments and assistance

Project Number:

0007

Projected Start Date:

12/06/2019

Project Draw Block by HUD:

Not Blocked

Activity Draw Block by HUD:

Not Blocked

Block Drawdown By Grantee:

Not Blocked

National Objective:

Urgent Need: A community development need having a particular urgency because existing conditions pose a serious and immediate

threat to the health and welfare of the community

Activity Status:

Under Way

Project Title:

Local Buyout/Acquisition Program

Projected End Date:

01/31/2024

Project Draw Block Date by HUD:

08/18/2024 by Denise Hall

Activity Draw Block Date by HUD:

08/18/2024 by Denise Hall

Total Budget:

Grant Number Total Budget Most Impacted and Distressed Budget

B-17-DM-48-0001 \$ 36,000.00 \$ 36,000.00 B-18-DP-48-0001 \$ 0.00 \$ 0.00

<u>Total:</u> \$ 36,000.00 \$ 36,000.00

Other Funds: \$ 0.00

Total: \$ 36,000.00

Benefit Report Type:

Direct (Households)

Proposed Beneficiaries	Total	Low	Mod	Low/Mod%
# Renter Households				0.0
# Owner Households	9			0.00
# of Households	9			0.00



Proposed budgets for organizations carrying out Activity:

Responsible Organization

Organization Type

Proposed Budget

Newton County

Local Government

\$ 36,000.00

Location Description:

Activities shall take place in Newton County. Zip Codes 75928, 75932, 75933, 75951, 75966, 75977, 77612, 77614, 77626 and 77632.

Activity Description:

Newton County will provide a buyout program for residential dwellings affected by Hurricane Harvey. Assistance will be provided to homeowners who are located in a floodplain or reside in a repetitive flood area and who agree to relocate to outside the floodplain or a location of reduced flood risk. These activities will meet the urgent need national objective.

Environmental Assessment: UNDERWAY

Environmental Reviews: None

Activity Attributes: None



Grantee Activity Number: LBAP HMID UN 20-066-017-

C123 CorpusChristi

Activity Title: Buyout Program

Activity Type:

Acquisition - buyout of residential properties

Project Number:

0007

Projected Start Date:

01/10/2020

Project Draw Block by HUD:

Not Blocked

Activity Draw Block by HUD:

Not Blocked

Block Drawdown By Grantee:

Not Blocked

National Objective:

Urgent Need: A community development need having a particular urgency because existing conditions pose a serious and immediate

threat to the health and welfare of the community

Activity Status:

Under Way

Project Title:

Local Buyout/Acquisition Program

Projected End Date:

12/31/2022

Project Draw Block Date by HUD:

08/18/2024 by Denise Hall

Activity Draw Block Date by HUD:

08/18/2024 by Denise Hall

Total Budget:

Grant Number Total Budget Most Impacted and Distressed Budget

B-17-DM-48-0001 \$ 413,021.95 \$ 413,021.95

B-18-DP-48-0001 \$ 0.00 \$ 0.00

\$ 413,021.95 \$ 413,021.95 Total:

Other Funds: \$ 0.00

Total: \$ 413,021.95

Benefit Report Type:

Direct (Households)

Proposed Beneficiaries Total Mod Low/Mod% Low # Renter Households 0.0 # Owner Households 0.00 3 0.00 # of Households

Total

Proposed Accomplishments

of Singlefamily Units 3

of Multifamily Units



of Housing Units 3

Activity funds eligible for DREF (Ike Only)

Total acquisition compensation to owners

of Parcels acquired voluntarily

of Parcels acquired by admin settlement

of Parcels acquired by condemnation

of Properties

Proposed budgets for organizations carrying out Activity:

Corpus Christi, City Of Local Government \$413,021.95

Location Description:

Activities shall take place in the City of Corpus Christi. Zip Codes 78401 - 78419 and 78471 - 78477.

Activity Description:

The City of Corpus Christi will provide a buyout program for residential dwellings affected by Hurricane Harvey. Assistance will be provided to homeowners who are located in a floodplain or reside in a repetitive flood area and who agree to relocate to outside the floodplain or a location of reduced flood risk. These activities will meet the urgent need national objective.

Environmental Assessment: UNDERWAY

Environmental Reviews: None

Activity Attributes: None



Grantee Activity Number: LBAP_HMID_UN_20-066-019-C134_Nome

Activity Title: Buyout Program

Activity Type:

Acquisition - buyout of residential properties

Project Number:

0007

Projected Start Date:

01/23/2020

Project Draw Block by HUD:

Not Blocked

Activity Draw Block by HUD:

Not Blocked

Block Drawdown By Grantee:

Not Blocked

National Objective:

Urgent Need: A community development need having a particular urgency because existing conditions pose a serious and immediate

threat to the health and welfare of the community

Activity Status:

Under Way

Project Title:

Local Buyout/Acquisition Program

Projected End Date:

01/31/2022

Project Draw Block Date by HUD:

08/18/2024 by Denise Hall

Activity Draw Block Date by HUD:

08/18/2024 by Denise Hall

Total Budget:

Grant Number Total Budget Most Impacted and Distressed Budget

B-17-DM-48-0001 \$ 339,188.10 \$ 339,188.10

B-18-DP-48-0001 \$ 0.00 \$ 0.00

Total: \$339,188.10 \$339,188.10

Other Funds: \$ 0.00

Total: \$ 339,188.10

Benefit Report Type:

Direct (Households)

Proposed Beneficiaries
Total Low Mod Low/Mod%
#Renter Households
0.0

Owner Households 5 0.00 # of Households 5 0.00

Proposed Accomplishments Total

of Singlefamily Units 5

of Multifamily Units



Activity funds eligible for DREF (Ike Only)

Total acquisition compensation to owners

of Parcels acquired voluntarily

of Parcels acquired by admin settlement

of Parcels acquired by condemnation

of Properties

Proposed budgets for organizations carrying out Activity:

Responsible OrganizationOrganization TypeProposed BudgetNomeLocal Government\$ 339,188.10

Location Description:

Activities shall take place in the City of Nome. Zip Code 77629.

Activity Description:

The City of Nome will provide a buyout program for residential dwellings affected by Hurricane Harvey. Assistance will be provided to homeowners who are located in a floodplain or reside in a repetitive flood area and who agree to relocate to outside the floodplain or a location of reduced flood risk. These activities will meet the urgent need national objective.

Environmental Assessment: UNDERWAY

Environmental Reviews: None

Activity Attributes: None



Grantee Activity Number: LBAP HMID UN 20-066-020-

C135 SanJacintoCounty

Activity Title: Buyout Program

Activity Type:

Acquisition - buyout of residential properties

Project Number:

0007

Projected Start Date:

01/20/2020

Project Draw Block by HUD:

Not Blocked

Activity Draw Block by HUD:

Not Blocked

Block Drawdown By Grantee:

Not Blocked

National Objective:

Urgent Need: A community development need having a particular urgency because existing conditions pose a serious and immediate

threat to the health and welfare of the community

Activity Status:

Under Way

Project Title:

Local Buyout/Acquisition Program

Projected End Date:

01/31/2023

Project Draw Block Date by HUD:

08/18/2024 by Denise Hall

Activity Draw Block Date by HUD:

08/18/2024 by Denise Hall

Total Budget:

Grant Number Total Budget Most Impacted and Distressed Budget

B-17-DM-48-0001 \$ 3,513,452.66 \$ 3,513,452.66

B-18-DP-48-0001 \$ 0.00 \$ 0.00

\$ 3,513,452.66 \$ 3,513,452.66 Total:

Other Funds: \$ 0.00

Total: \$ 3,513,452.66

Benefit Report Type:

Direct (Households)

Proposed Beneficiaries Total Mod Low/Mod% Low # Renter Households 0.0 # Owner Households 33 0.00

33

Total

Proposed Accomplishments

of Singlefamily Units 33

of Multifamily Units

of Households



0.00

of Housing Units 33

Activity funds eligible for DREF (Ike Only)

Total acquisition compensation to owners

of Parcels acquired voluntarily

of Parcels acquired by admin settlement

of Parcels acquired by condemnation

of Properties

Proposed budgets for organizations carrying out Activity:

Responsible Organization Organization Type Proposed Budget

San Jacinto County Unknown \$ 3,513,452.66

Location Description:

Activities shall take place in San Jacinto County. Zip Codes 77320, 77328, 77331, 77340, 77358, 77359, 77364, 77371 and 77378.

Activity Description:

San Jacinto County will provide a buyout program for residential dwellings affected by Hurricane Harvey. Assistance will be provided to homeowners who are located in a floodplain or reside in a repetitive flood area and who agree to relocate to outside the floodplain or a location of reduced flood risk. These activities will meet the urgent need national objective.

Environmental Assessment: UNDERWAY

Environmental Reviews: None

Activity Attributes: None



Grantee Activity Number: LBAP_HMID_UN_20-066-021-C137_SourLake

Activity Title: Buyout Program

Activity Type:

Acquisition - buyout of residential properties

Project Number:

0007

Projected Start Date:

02/05/2020

Project Draw Block by HUD:

Not Blocked

Activity Draw Block by HUD:

Not Blocked

Block Drawdown By Grantee:

Not Blocked

National Objective:

Urgent Need: A community development need having a particular urgency because existing conditions pose a serious and immediate

threat to the health and welfare of the community

Activity Status:

Under Way

Project Title:

Local Buyout/Acquisition Program

Projected End Date:

04/30/2022

Project Draw Block Date by HUD:

08/18/2024 by Denise Hall

Activity Draw Block Date by HUD:

08/18/2024 by Denise Hall

Total Budget:

Grant Number Total Budget Most Impacted and Distressed Budget

B-17-DM-48-0001 \$ 433,333.13 \$ 433,333.13

B-18-DP-48-0001 \$ 0.00 \$ 0.00

<u>Total:</u> **\$ 433,333.13 \$ 433,333.13**

Other Funds: \$ 0.00

Total: \$ 433,333.13

Benefit Report Type:

Direct (Households)

Proposed Beneficiaries Total Low Mod Low/Mod%

5

5

Owner Households 5 0.00
of Households 5 0.00

Proposed Accomplishments Total

of Singlefamily Units

of Housing Units

Activity funds eligible for DREF (Ike Only)

Total acquisition compensation to owners



of Parcels acquired voluntarily

of Parcels acquired by admin settlement

of Parcels acquired by condemnation

of Properties

Proposed budgets for organizations carrying out Activity:

Responsible OrganizationOrganization TypeProposed BudgetSour LakeUnknown\$ 433,333.13

Location Description:

Activities shall take place in the City of Sour Lake. Zip Code 77659.

Activity Description:

Environmental Reviews:

The City of Sour Lake will provide a buyout program for residential dwellings affected by Hurricane Harvey. Assistance will be provided to homeowners who are located in a floodplain or reside in a repetitive flood area and who agree to relocate to outside the floodplain or a location of reduced flood risk. These activities will meet the urgent need national objective.

Environmental Assessment: UNDERWAY

Activity Attributes: None

Activity Supporting Documents: None

None



Grantee Activity Number: LBAP_HMID_UN_20-066-023-C168_Vidor

Activity Title: Buyout Program

Activity Type:

Acquisition - buyout of residential properties

Project Number:

0007

Projected Start Date:

01/21/2020

Project Draw Block by HUD:

Not Blocked

Activity Draw Block by HUD:

Not Blocked

Block Drawdown By Grantee:

Not Blocked

National Objective:

Urgent Need: A community development need having a particular urgency because existing conditions pose a serious and immediate

threat to the health and welfare of the community

Activity Status:

Under Way

Project Title:

Local Buyout/Acquisition Program

Projected End Date:

03/31/2022

Project Draw Block Date by HUD:

08/18/2024 by Denise Hall

Activity Draw Block Date by HUD:

08/18/2024 by Denise Hall

Total Budget:

Grant Number Total Budget Most Impacted and Distressed Budget

B-17-DM-48-0001 \$ 538,900.00 \$ 538,900.00

B-18-DP-48-0001 \$ 0.00 \$ 0.00

<u>Total:</u> **\$538,900.00 \$538,900.00**

Other Funds: \$ 0.00

Total: \$ 538,900.00

Benefit Report Type:

Direct (Households)

Proposed Beneficiaries	Total	Low	Mod	Low/Mod%
# Renter Households				0.0
# Owner Households	6			0.00

of Households 6 0.00

Proposed Accomplishments Total

of Singlefamily Units 6

of Multifamily Units



Activity funds eligible for DREF (Ike Only)

Total acquisition compensation to owners

of Parcels acquired voluntarily

of Parcels acquired by admin settlement

of Parcels acquired by condemnation

of Properties

Proposed budgets for organizations carrying out Activity:

Responsible OrganizationOrganization TypeProposed BudgetVidorUnknown\$ 538,900.00

Location Description:

Activities shall take place in the City of Vidor. Zip Code 77662.

Activity Description:

Environmental Reviews:

The City of Vidor will provide a buyout program for residential dwellings affected by Hurricane Harvey. Assistance will be provided to homeowners who are located in a floodplain or reside in a repetitive flood area and who agree to relocate to outside the floodplain or a location of reduced flood risk. These activities will meet the urgent need national objective.

Environmental Assessment: UNDERWAY

None

Activity Attributes: None



Grantee Activity Number: LBAP HMID UN 20-066-023-C168 Vidor DPA **Activity Title: Buyout Program - Down- Payment Assistance**

Activity Type:

Homeownership Assistance (with waiver only)

Project Number:

0007

Projected Start Date:

01/21/2020

Project Draw Block by HUD:

Not Blocked

Activity Draw Block by HUD:

Not Blocked

Block Drawdown By Grantee:

Not Blocked

National Objective:

Urgent Need: A community development need having a particular urgency because existing conditions pose a serious and immediate

threat to the health and welfare of the community

Activity Status:

Under Way

Project Title:

Local Buyout/Acquisition Program

Projected End Date:

03/31/2022

Project Draw Block Date by HUD:

08/18/2024 by Denise Hall

Activity Draw Block Date by HUD:

08/18/2024 by Denise Hall

Total Budget:

Grant Number Total Budget Most Impacted and Distressed Budget

B-17-DM-48-0001 \$ 54,000.00 \$ 54,000.00

B-18-DP-48-0001 \$ 0.00 \$ 0.00

Total: \$ 54,000.00 \$ 54,000.00

Other Funds: \$ 0.00

Total: \$ 54,000.00

Benefit Report Type:

Direct (Households)

Total Proposed Beneficiaries Mod Low/Mod% Low # Owner Households 0.00 6

of Households 0.00

Proposed Accomplishments Total 6

of Singlefamily Units # of Multifamily Units

Proposed budgets for organizations carrying out Activity:

None

None

Responsible OrganizationOrganization TypeProposed BudgetVidorUnknown\$54,000.00

Location Description:

Activities shall take place in the City of Vidor. Zip Code 77662.

Activity Description:

Environmental Reviews:

Activity Supporting Documents:

Activity Attributes:

The City of Vidor will provide a buyout program for residential dwellings affected by Hurricane Harvey. Assistance will be provided to homeowners who are located in a floodplain or reside in a repetitive flood area and who agree to relocate to outside the floodplain or a location of reduced flood risk. These activities will meet the urgent need national objective.

None

vironmental Assessment: UNDERWAY



Grantee Activity Number: LBAP_HMID_UN_20-066-023-C168_Vidor_HI

Activity Title: Buyout Program - Housing Incentives

Activity Type:

Housing incentives to encourage resettlement

Project Number:

0007

Projected Start Date:

01/21/2020

Project Draw Block by HUD:

Not Blocked

Activity Draw Block by HUD:

Not Blocked

Block Drawdown By Grantee:

Not Blocked

National Objective:

Urgent Need: A community development need having a particular urgency because existing conditions pose a serious and immediate

threat to the health and welfare of the community

Activity Status:

Under Way

Project Title:

Local Buyout/Acquisition Program

Projected End Date:

03/31/2022

Project Draw Block Date by HUD:

08/18/2024 by Denise Hall

Activity Draw Block Date by HUD:

08/18/2024 by Denise Hall

Total Budget:

Grant Number Total Budget Most Impacted and Distressed Budget

B-17-DM-48-0001 \$ 150,000.00 \$ 150,000.00

B-18-DP-48-0001 \$ 0.00 \$ 0.00

<u>Total:</u> **\$ 150,000.00 \$ 150,000.00**

Other Funds: \$ 0.00

Total: \$ 150,000.00

Benefit Report Type:

Direct (Households)

Proposed Beneficiaries	Total	Low	Mod	Low/Mod%
# Renter Households				0.0
# Owner Households	6			0.00

of Households 6 0.00

Proposed Accomplishments Total

of Singlefamily Units 6

of Multifamily Units



Proposed budgets for organizations carrying out Activity:

Responsible OrganizationOrganization TypeProposed BudgetVidorUnknown\$ 150,000.00

Location Description:

Activities shall take place in the City of Vidor. Zip Code 77662.

Activity Description:

The City of Vidor will provide a buyout program for residential dwellings affected by Hurricane Harvey. Assistance will be provided to homeowners who are located in a floodplain or reside in a repetitive flood area and who agree to relocate to outside the floodplain or a location of reduced flood risk. These activities will meet the urgent need national objective.

Environmental Assessment: UNDERWAY

Environmental Reviews: None

Activity Attributes: None



Grantee Activity Number: LBAP HMID UN 20-066-023-C168 Vidor RA

Activity Title: Buyout Program - Relocation Assistance

Activity Type:

Relocation payments and assistance

Project Number:

0007

Projected Start Date:

01/21/2020

Project Draw Block by HUD:

Not Blocked

Activity Draw Block by HUD:

Not Blocked

Block Drawdown By Grantee:

Not Blocked

National Objective:

Urgent Need: A community development need having a particular urgency because existing conditions pose a serious and immediate

threat to the health and welfare of the community

Activity Status:

Under Way

Project Title:

Local Buyout/Acquisition Program

Projected End Date:

03/31/2022

Project Draw Block Date by HUD:

08/18/2024 by Denise Hall

Activity Draw Block Date by HUD:

08/18/2024 by Denise Hall

Total Budget:

Most Impacted and Distressed Budget Grant Number Total Budget

B-17-DM-48-0001 \$ 27,000.00 \$ 27,000.00

B-18-DP-48-0001 \$ 0.00 \$ 0.00

Total: \$ 27,000.00 \$ 27,000.00

Other Funds: \$ 0.00

Total: \$ 27,000.00

Benefit Report Type:

Direct (Households)

Proposed Beneficiaries	Total	Low	Mod	Low/Mod%
# Renter Households				0.0
# Owner Households	6			0.00
# of Households	6			0.00



Proposed budgets for organizations carrying out Activity:

None

Responsible Organization

Activity Attributes:

Activity Supporting Documents:

Vidor Unknown \$27,000.00

Location Description:
Activities shall take place in the City of Vidor. Zip Code 77662.

Activity Description:
The City of Vidor will provide a buyout program for residential dwellings affected by Hurricane Harvey. Assistance will be provided to homeowners who are located in a floodplain or reside in a repetitive flood area and who agree to relocate to outside the floodplain or a location of reduced flood risk. These activities will meet the urgent need national objective.

Environmental Assessment: UNDERWAY

Environmental Reviews: None

None

Organization Type

Proposed Budget



Grantee Activity Number: LBAP_HMID_UN_20-066-024-C178_Silsbee

Activity Title: Buyout Program

Activity Type:

Acquisition - buyout of residential properties

Project Number:

0007

Projected Start Date:

02/10/2020

Project Draw Block by HUD:

Not Blocked

Activity Draw Block by HUD:

Not Blocked

Block Drawdown By Grantee:

Not Blocked

National Objective:

Urgent Need: A community development need having a particular urgency because existing conditions pose a serious and immediate

threat to the health and welfare of the community

Activity Status:

Under Way

Project Title:

Local Buyout/Acquisition Program

Projected End Date:

04/30/2022

Project Draw Block Date by HUD:

08/18/2024 by Denise Hall

Activity Draw Block Date by HUD:

08/18/2024 by Denise Hall

Total Budget:

Grant Number Total Budget Most Impacted and Distressed Budget

B-17-DM-48-0001 \$ 143,720.50 \$ 143,720.50

B-18-DP-48-0001 \$ 0.00 \$ 0.00

<u>Total:</u> **\$ 143,720.50 \$ 143,720.50**

Other Funds: \$ 0.00

Total: \$ 143,720.50

Benefit Report Type:

Direct (Households)

Proposed Beneficiaries
Total Low Mod Low/Mod%
#Renter Households
0.0

Owner Households 2 0.00

of Households 2 0.00

Proposed Accomplishments Total

of Singlefamily Units 2

of Multifamily Units



Activity funds eligible for DREF (Ike Only)

Total acquisition compensation to owners

of Parcels acquired voluntarily

of Parcels acquired by admin settlement

of Parcels acquired by condemnation

of Properties

Proposed budgets for organizations carrying out Activity:

None

Responsible OrganizationOrganization TypeProposed BudgetSilsbeeUnknown\$ 143,720.50

Location Description:

Activities shall take place in the City of Silsbee. Zip Code 77656.

Activity Description:

Environmental Reviews:

The City of Silsbee will provide a Buyout program for residential dwellings affected by Hurricane Harvey. Assistance will be provided to homeowners who are located in a floodplain or reside in a repetitive flood area and who agree to relocate to outside the floodplain or a location of reduced flood risk. These activities will meet the urgent need national objective.

Environmental Assessment: UNDERWAY

Activity Attributes: None



Grantee Activity Number: LBAP_HMID_UN_20-066-024-C178_Silsbee_HI

Activity Title: Buyout Program - Housing Incentives

Activity Type:

Housing incentives to encourage resettlement

Project Number:

0007

Projected Start Date:

02/10/2020

Project Draw Block by HUD:

Not Blocked

Activity Draw Block by HUD:

Not Blocked

Block Drawdown By Grantee:

Not Blocked

National Objective:

Urgent Need: A community development need having a particular urgency because existing conditions pose a serious and immediate

threat to the health and welfare of the community

Activity Status:

Under Way

Project Title:

Local Buyout/Acquisition Program

Projected End Date:

04/30/2022

Project Draw Block Date by HUD:

08/18/2024 by Denise Hall

Activity Draw Block Date by HUD:

08/18/2024 by Denise Hall

Total Budget:

Grant Number Total Budget Most Impacted and Distressed Budget

B-17-DM-48-0001 \$ 70,000.00 \$ 70,000.00

B-18-DP-48-0001 \$ 0.00 \$ 0.00

Total: \$70,000.00 \$70,000.00

Other Funds: \$ 0.00

Total: \$ 70,000.00

Benefit Report Type:

Direct (Households)

Proposed BeneficiariesTotalLowModLow/Mod%# Renter Households0.0# Owner Households20.00

of Households 2 0.00

Proposed Accomplishments Total

of Singlefamily Units 2

of Multifamily Units



Proposed budgets for organizations carrying out Activity:

Responsible OrganizationOrganization TypeProposed BudgetSilsbeeUnknown\$ 70,000.00

Location Description:

Activities shall take place in the City of Silsbee. Zip Code 77656.

Activity Description:

The City of Silsbee will provide a buyout program for residential dwellings affected by Hurricane Harvey. Assistance will be provided to homeowners who are located in a floodplain or reside in a repetitive flood area and who agree to relocate to outside the floodplain or a location of reduced flood risk. These activities will meet the urgent need national objective.

Environmental Assessment: UNDERWAY

Environmental Reviews: None

Activity Attributes: None



Grantee Activity Number: LBAP_HMID_UN_20-066-024-C178_Silsbee_RA

Activity Title: Buyout Program - Relocation Assistance

Activity Type:

Relocation payments and assistance

Project Number:

0007

Projected Start Date:

02/10/2020

Project Draw Block by HUD:

Not Blocked

Activity Draw Block by HUD:

Not Blocked

Block Drawdown By Grantee:

Not Blocked

National Objective:

Urgent Need: A community development need having a particular urgency because existing conditions pose a serious and immediate

threat to the health and welfare of the community

Activity Status:

Under Way

Project Title:

Local Buyout/Acquisition Program

Projected End Date:

04/30/2022

Project Draw Block Date by HUD:

08/18/2024 by Denise Hall

Activity Draw Block Date by HUD:

08/18/2024 by Denise Hall

Total Budget:

Grant Number Total Budget Most Impacted and Distressed Budget

B-17-DM-48-0001 \$ 10,000.00 \$ 10,000.00

B-18-DP-48-0001 \$ 0.00 \$ 0.00

<u>Total:</u> **\$ 10,000.00 \$ 10,000.00**

Other Funds: \$ 0.00

Total: \$ 10,000.00

Benefit Report Type:

Direct (Households)

Proposed Beneficiaries	Total	Low	Mod	Low/Mod%
# Renter Households				0.0
# Owner Households	2			0.00
# of Households	2			0.00



Proposed budgets for organizations carrying out Activity:

Responsible OrganizationOrganization TypeProposed BudgetSilsbeeUnknown\$ 10,000.00

Location Description:

Activities shall take place in the City of Silsbee. Zip Code 77656.

Activity Description:

The City of Silsbee will provide a Buyout program for residential dwellings affected by Hurricane Harvey. Assistance will be provided to homeowners who are located in a floodplain or reside in a repetitive flood area and who agree to relocate to outside the floodplain or a location of reduced flood risk. These activities will meet the urgent need national objective.

Environmental Assessment:	UNDERWAY		
Environmental Reviews:	None		
Activity Attributes:	None		
Activity Supporting Documents:		None	



Grantee Activity Number: LBAP HMID UN 20-066-030-C224 Ingleside

Acquisition - general Activity Title:

Activity Type:

Acquisition - general

Project Number:

0007

Projected Start Date:

02/21/2020

Project Draw Block by HUD:

Not Blocked

Activity Draw Block by HUD:

Not Blocked

Block Drawdown By Grantee:

Not Blocked

National Objective:

Urgent Need: A community development need having a particular urgency because existing conditions pose a serious and immediate threat to the health and welfare of the community

Projected End Date:

04/30/2022

Under Way

Project Draw Block Date by HUD:

08/18/2024 by Denise Hall

Local Buyout/Acquisition Program

Activity Status:

Project Title:

Activity Draw Block Date by HUD:

08/18/2024 by Denise Hall

Total Budget:

Grant Number Total Budget Most Impacted and Distressed Budget

B-17-DM-48-0001 \$ 283,604.85 \$ 283,604.85

B-18-DP-48-0001 \$ 0.00 \$ 0.00

Total: \$ 283,604.85 \$ 283,604.85

Other Funds: \$ 0.00

Total: \$ 283,604.85

Benefit Report Type:

Direct (Households)

Total Proposed Beneficiaries Mod Low Low/Mod% # Renter Households 0.0 # Owner Households 0.00 2

2

of Permanent Jobs Created 0.0

Proposed Accomplishments Total

of Singlefamily Units

of Multifamily Units

of Households



0.00

of Housing Units 2

Total acquisition compensation to owners

of Parcels acquired voluntarily

of Parcels acquired by admin settlement

of Parcels acquired by condemnation

of buildings (non-residential)

of Properties

Proposed budgets for organizations carrying out Activity:

Ingleside Local Government \$ 283,604.85

Location Description:

Activities shall take place in the City of Ingleside. Zip Code 78362.

Activity Description:

The City of Ingleside will provide an acquisition program for residential dwellings affected by Hurricane Harvey. Assistance will be provided to homeowners who are located in a floodplain or reside in a repetitive flood area and who agree to relocate to outside the floodplain or a location of reduced flood risk. These activities will meet the urgent need national objective.

Environmental Assessment: UNDERWAY

Environmental Reviews: None

Activity Attributes: None



Grantee Activity Number: LBAP HMID UN 20-066-030-

C224 Ingleside HI

Activity Title: Acquisition Program - Housing Incentives

Activity Type:

Housing incentives to encourage resettlement

Project Number:

0007

Projected Start Date:

02/21/2020

Project Draw Block by HUD:

Not Blocked

Activity Draw Block by HUD:

Not Blocked

Block Drawdown By Grantee:

Not Blocked

National Objective:

Urgent Need: A community development need having a particular urgency because existing conditions pose a serious and immediate

threat to the health and welfare of the community

Activity Status:

Under Way

Project Title:

Local Buyout/Acquisition Program

Projected End Date:

04/30/2022

Project Draw Block Date by HUD:

08/18/2024 by Denise Hall

Activity Draw Block Date by HUD:

08/18/2024 by Denise Hall

Total Budget:

Grant Number Total Budget Most Impacted and Distressed Budget

B-17-DM-48-0001 \$ 62,475.00 \$ 62,475.00 B-18-DP-48-0001 \$ 0.00 \$ 0.00

\$ 62,475.00 \$ 62,475.00 Total:

Other Funds: \$ 0.00

Total: \$ 62,475.00

Benefit Report Type:

Direct (Households)

Total Proposed Beneficiaries Mod Low/Mod% Low # Renter Households 0.0 # Owner Households 0.00

0.00 # of Households

Proposed Accomplishments Total

of Singlefamily Units 2

of Multifamily Units



of Housing Units 2

Proposed budgets for organizations carrying out Activity:

Responsible Organization Organization Type Proposed Budget

Ingleside Local Government \$62,475.00

Location Description:

Activities shall take place in the City of Ingleside. Zip Code 78362.

Activity Description:

The City of Ingleside will provide an acquisition program for residential dwellings affected by Hurricane Harvey. Assistance will be provided to homeowners who are located in a floodplain or reside in a repetitive flood area and who agree to relocate to outside the floodplain or a location of reduced flood risk. These activities will meet the urgent need national objective.

Environmental Assessment: UNDERWAY

Environmental Reviews: None

Activity Attributes: None



Grantee Activity Number: LBAP_HMID_UN_20-066-031-C225_Jasper

Activity Title: Buyout Program

Activity Type:

Acquisition - buyout of residential properties

Project Number:

0007

Projected Start Date:

03/11/2020

Project Draw Block by HUD:

Not Blocked

Activity Draw Block by HUD:

Not Blocked

Block Drawdown By Grantee:

Not Blocked

National Objective:

Urgent Need: A community development need having a particular urgency because existing conditions pose a serious and immediate

threat to the health and welfare of the community

Activity Status:

Under Way

Project Title:

Local Buyout/Acquisition Program

Projected End Date:

04/30/2022

Project Draw Block Date by HUD:

08/18/2024 by Denise Hall

Activity Draw Block Date by HUD:

08/18/2024 by Denise Hall

Total Budget:

Grant Number Total Budget Most Impacted and Distressed Budget

B-17-DM-48-0001 \$ 147,105.54 \$ 147,105.54

B-18-DP-48-0001 \$ 0.00 \$ 0.00

Total: \$ 147,105.54 \$ 147,105.54

Other Funds: \$ 0.00

Total: \$ 147,105.54

Benefit Report Type:

Direct (Households)

Proposed Beneficiaries	Total	Low	Mod	Low/Mod%
# Renter Households				0.0
# Owner Households	1			0.00

of Households 1 0.00

Proposed Accomplishments Total

of Singlefamily Units 1

of Multifamily Units

Activity funds eligible for DREF (Ike Only)
Total acquisition compensation to owners
of Parcels acquired voluntarily

of Parcels acquired by admin settlement

of Parcels acquired by condemnation

of Properties

Proposed budgets for organizations carrying out Activity:

Responsible OrganizationOrganization TypeProposed BudgetJasperUnknown\$ 147,105.54

Location Description:

Activities shall take place in the City of Jasper. Zip Code 75951.

Activity Description:

Environmental Reviews:

The City of Jasper will provide a buyout program for residential dwellings affected by Hurricane Harvey. Assistance will be provided to homeowners who are located in a floodplain or reside in a repetitive flood area and who agree to relocate to outside the floodplain or a location of reduced flood risk. These activities will meet the urgent need national objective.

Environmental Assessment: UNDERWAY

None

Activity Attributes: None



Grantee Activity Number: LBAP_HMID_UN_20-066-031-C225_Jasper_HI

Activity Title: Buyout Program - Housing Incentives

Activity Type:

Housing incentives to encourage resettlement

Project Number:

0007

Projected Start Date:

03/11/2020

Project Draw Block by HUD:

Not Blocked

Activity Draw Block by HUD:

Not Blocked

Block Drawdown By Grantee:

Not Blocked

National Objective:

Urgent Need: A community development need having a particular urgency because existing conditions pose a serious and immediate

threat to the health and welfare of the community

Activity Status:

Under Way

Project Title:

Local Buyout/Acquisition Program

Projected End Date:

04/30/2022

Project Draw Block Date by HUD:

08/18/2024 by Denise Hall

Activity Draw Block Date by HUD:

08/18/2024 by Denise Hall

Total Budget:

Grant Number Total Budget Most Impacted and Distressed Budget

B-17-DM-48-0001 \$ 25,022.38 \$ 25,022.38 B-18-DP-48-0001 \$ 0.00 \$ 0.00

Total: \$ 25,022.38 \$ 25,022.38

Other Funds: \$ 0.00

Total: \$ 25,022.38

Benefit Report Type:

Direct (Households)

Proposed Beneficiaries	Total	Low	Mod	Low/Mod%
# Renter Households				0.0
# Owner Households	1			0.00

of Households 1 0.00

Proposed Accomplishments Total

of Singlefamily Units 1

of Multifamily Units



Proposed budgets for organizations carrying out Activity:

Responsible OrganizationOrganization TypeProposed BudgetJasperUnknown\$ 25,022.38

Location Description:

Activities shall take place in the City of Jasper. Zip Code 75951.

Activity Description:

The City of Jasper will provide a buyout program for residential dwellings affected by Hurricane Harvey. Assistance will be provided to homeowners who are located in a floodplain or reside in a repetitive flood area and who agree to relocate to outside the floodplain or a location of reduced flood risk. These activities will meet the urgent need national objective..

Environmental Assessment: UNDERWAY

Environmental Reviews: None

Activity Attributes: None



Grantee Activity Number: LBAP HMID UN 20-066-035-

C237 PineForest DPA

Activity Title: Acquisition Program - Down-Payment

Assistance

Activity Type:

Homeownership Assistance (with waiver only)

Project Number:

0007

Projected Start Date:

02/14/2020

Project Draw Block by HUD:

Not Blocked

Activity Draw Block by HUD:

Not Blocked

Block Drawdown By Grantee:

Not Blocked

National Objective:

Urgent Need: A community development need having a particular urgency because existing conditions pose a serious and immediate threat to the health and welfare of the community

Activity Status:

Under Way

Project Title:

Local Buyout/Acquisition Program

Projected End Date:

04/30/2022

Project Draw Block Date by HUD:

08/18/2024 by Denise Hall

Activity Draw Block Date by HUD:

08/18/2024 by Denise Hall

Total Budget:

Grant Number Total Budget Most Impacted and Distressed Budget

B-17-DM-48-0001 \$ 60,000.00 \$ 60,000.00

B-18-DP-48-0001 \$ 0.00 \$ 0.00

<u>Total:</u> \$60,000.00 \$60,000.00

Other Funds: \$ 0.00

Total: \$ 60,000.00

Benefit Report Type:

Direct (Households)

Proposed Beneficiaries Total Low Mod Low/Mod%

Total

 # Owner Households
 3
 0.00

 # of Households
 3
 0.00

Proposed Accomplishments

of Singlefamily Units 3

of Multifamily Units



of Housing Units 3

Proposed budgets for organizations carrying out Activity:

Responsible Organization Organization Type Proposed Budget

Pine Forest Unknown \$60,000.00

Location Description:

Activities shall take place in the City of Pine Forest. Zip Code 77662.

Activity Description:

The City of Pine Forest will provide an acquisition program for residential dwellings affected by Hurricane Harvey. Assistance will be provided to homeowners who are located in a floodplain or reside in a repetitive flood area and who agree to relocate to outside the floodplain or a location of reduced flood risk. These activities will meet the urgent need national objective.

Environmental Assessment: UNDERWAY

Environmental Reviews: None

Activity Attributes: None



Grantee Activity Number: LBAP_HMID_UN_20-066-035-

C237 PineForest HI

Activity Title: Acquisition Program - Housing Incentives

Activity Type:

Housing incentives to encourage resettlement

Project Number:

0007

Projected Start Date:

02/14/2020

Project Draw Block by HUD:

Not Blocked

Activity Draw Block by HUD:

Not Blocked

Block Drawdown By Grantee:

Not Blocked

National Objective:

Urgent Need: A community development need having a particular urgency because existing conditions pose a serious and immediate

threat to the health and welfare of the community

Activity Status:

Under Way

Project Title:

Local Buyout/Acquisition Program

Projected End Date:

04/30/2022

Project Draw Block Date by HUD:

08/18/2024 by Denise Hall

Activity Draw Block Date by HUD:

08/18/2024 by Denise Hall

Total Budget:

Grant Number Total Budget Most Impacted and Distressed Budget

B-17-DM-48-0001 \$ 27,000.00 \$ 27,000.00

B-18-DP-48-0001 \$ 0.00 \$ 0.00

<u>Total:</u> **\$27,000.00 \$27,000.00**

Other Funds: \$ 0.00

Total: \$ 27,000.00

Benefit Report Type:

Direct (Households)

Proposed BeneficiariesTotalLowModLow/Mod%# Renter Households0.0# Owner Households30.00# of Households30.00

Total

Proposed Accomplishments

of Singlefamily Units 3

of Multifamily Units



of Housing Units 3

Proposed budgets for organizations carrying out Activity:

Responsible Organization Organization Type Proposed Budget

Pine Forest Unknown \$27,000.00

Location Description:

Activities shall take place in the City of Pine Forest. Zip Code 77662.

Activity Description:

The City of Pine Forest will provide an acquisition program for residential dwellings affected by Hurricane Harvey. Assistance will be provided to homeowners who are located in a floodplain or reside in a repetitive flood area and who agree to relocate to outside the floodplain or a location of reduced flood risk. These activities will meet the urgent need national objective.

Environmental Assessment: UNDERWAY

Environmental Reviews: None

Activity Attributes: None



Grantee Activity Number: LBAP_HMID_UN_20-066-035-

C237 PineForest RA

Activity Title: Acquisition Program - Relocation Assistance

Activity Type:

Relocation payments and assistance

Project Number:

0007

Projected Start Date:

02/14/2020

Project Draw Block by HUD:

Not Blocked

Activity Draw Block by HUD:

Not Blocked

Block Drawdown By Grantee:

Not Blocked

National Objective:

Urgent Need: A community development need having a particular urgency because existing conditions pose a serious and immediate

threat to the health and welfare of the community

Activity Status:

Under Way

Project Title:

Local Buyout/Acquisition Program

Projected End Date:

04/30/2022

Project Draw Block Date by HUD:

08/18/2024 by Denise Hall

Activity Draw Block Date by HUD:

08/18/2024 by Denise Hall

Total Budget:

Grant Number Total Budget Most Impacted and Distressed Budget

B-17-DM-48-0001 \$ 15,000.00 \$ 15,000.00 B-18-DP-48-0001 \$ 0.00 \$ 0.00

<u>Total:</u> **\$ 15,000.00 \$ 15,000.00**

Other Funds: \$ 0.00

Total: \$ 15,000.00

Benefit Report Type:

Direct (Households)

Proposed Beneficiaries	Total	Low	Mod	Low/Mod%
# Renter Households				0.0
# Owner Households	3			0.00
# of Households	3			0.00



Proposed budgets for organizations carrying out Activity:

Responsible OrganizationOrganization TypeProposed BudgetPine ForestUnknown\$ 15,000.00

Location Description:

Activities shall take place in the City of Pine Forest. Zip Code 77662.

Activity Description:

The City of Pine Forest will provide an acquisition program for residential dwellings affected by Hurricane Harvey. Assistance will be provided to homeowners who are located in a floodplain or reside in a repetitive flood area and who agree to relocate to outside the floodplain or a location of reduced flood risk. These activities will meet the urgent need national objective.

Environmental Assessment	: UNDERWAY		
Environmental Reviews:	None		
Activity Attributes:	None		
Activity Supporting Documents:		None	



Grantee Activity Number: LBAP_HMID_UN_20-066-036-

C242 JeffersonCounty

Activity Title: Buyout Program

Activity Type:

Acquisition - buyout of residential properties

Project Number:

0007

Projected Start Date:

02/05/2020

Project Draw Block by HUD:

Not Blocked

Activity Draw Block by HUD:

Not Blocked

Block Drawdown By Grantee:

Not Blocked

National Objective:

Urgent Need: A community development need having a particular urgency because existing conditions pose a serious and immediate

threat to the health and welfare of the community

Activity Status:

Under Way

Project Title:

Local Buyout/Acquisition Program

Projected End Date:

04/30/2022

Project Draw Block Date by HUD:

08/18/2024 by Denise Hall

Activity Draw Block Date by HUD:

08/18/2024 by Denise Hall

Total Budget:

Grant Number Total Budget Most Impacted and Distressed Budget

B-17-DM-48-0001 \$ 363,513.20 \$ 363,513.20

B-18-DP-48-0001 \$ 0.00 \$ 0.00

<u>Total:</u> \$ 363,513.20 \$ 363,513.20

Other Funds: \$ 0.00

Total: \$ 363,513.20

Benefit Report Type:

Direct (Households)

Proposed BeneficiariesTotalLowModLow/Mod%# Renter Households0.0# Owner Households40.00# of Households40.00

Total

Proposed Accomplishments

of Singlefamily Units 4



Activity funds eligible for DREF (Ike Only)

Total acquisition compensation to owners

of Parcels acquired voluntarily

of Parcels acquired by admin settlement

of Parcels acquired by condemnation

of Properties

Proposed budgets for organizations carrying out Activity:

Responsible OrganizationOrganization TypeProposed BudgetJefferson CountyUnknown\$ 363,513.20

Location Description:

Activities shall take place in Jefferson County. Zip Codes 77613, 77619, 77622, 77627, 77629, 77640 - 77642, 77651, 77655, 77665, 77701 - 77703, 77705 - 77709 and 77713.

Activity Description:

Jefferson County will provide a buyout program for residential dwellings affected by Hurricane Harvey. Assistance will be provided to homeowners who are located in a floodplain or reside in a repetitive flood area and who agree to relocate to outside the floodplain or a location of reduced flood risk. These activities will meet the urgent need national objective.

Environmental Assessment: UNDERWAY

Environmental Reviews: None

Activity Attributes: None



Grantee Activity Number: LBAP_HMID_UN_20-066-036-

C242 JeffersonCounty DPA

Activity Title: Buyout Program - Down-Payment Assistance

Activity Type:

Homeownership Assistance (with waiver only)

Project Number:

0007

Projected Start Date:

02/05/2020

Project Draw Block by HUD:

Not Blocked

Activity Draw Block by HUD:

Not Blocked

Block Drawdown By Grantee:

Not Blocked

National Objective:

Urgent Need: A community development need having a particular urgency because existing conditions pose a serious and immediate

threat to the health and welfare of the community

Activity Status:

Under Way

Project Title:

Local Buyout/Acquisition Program

Projected End Date:

04/30/2022

Project Draw Block Date by HUD:

08/18/2024 by Denise Hall

Activity Draw Block Date by HUD:

08/18/2024 by Denise Hall

Total Budget:

Grant Number Total Budget Most Impacted and Distressed Budget

B-17-DM-48-0001 \$ 140,000.00 \$ 140,000.00

B-18-DP-48-0001 \$ 0.00 \$ 0.00

<u>Total:</u> **\$ 140,000.00 \$ 140,000.00**

Other Funds: \$ 0.00

Total: \$ 140,000.00

Benefit Report Type:

Direct (Households)

Proposed Beneficiaries Total Low Mod Low/Mod%

Owner Households 4 0.00 # of Households 4 0.00

Proposed Accomplishments Total

of Singlefamily Units 4

of Multifamily Units

of Housing Units 4



Proposed budgets for organizations carrying out Activity:

Responsible Organization

Organization Type

Proposed Budget

Jefferson County

Unknown

\$ 140,000.00

Location Description:

Activities shall take place in Jefferson County. Zip Codes 77613, 77619, 77622, 77627, 77629, 77640 - 77642, 77651, 77655, 77665, 77701 - 77703, 77705 - 77709 and 77713.

Activity Description:

Activity Supporting Documents:

Jefferson County will provide a buyout program for residential dwellings affected by Hurricane Harvey. Assistance will be provided to homeowners who are located in a floodplain or reside in a repetitive flood area and who agree to relocate to outside the floodplain or a location of reduced flood risk. These activities will meet the urgent need national objective.

Environmental Assessmen	t: UNDERWAY
Environmental Reviews:	None
Activity Attributes:	None

None



Grantee Activity Number: LBAP_HMID_UN_20-066-036-

C242 JeffersonCounty HI

Activity Title: Buyout Program - Housing Incentives

Activity Type:

Housing incentives to encourage resettlement

Project Number:

0007

Projected Start Date:

02/05/2020

Project Draw Block by HUD:

Not Blocked

Activity Draw Block by HUD:

Not Blocked

Block Drawdown By Grantee:

Not Blocked

National Objective:

Urgent Need: A community development need having a particular urgency because existing conditions pose a serious and immediate

threat to the health and welfare of the community

Activity Status:

Under Way

Project Title:

Local Buyout/Acquisition Program

Projected End Date:

04/30/2022

Project Draw Block Date by HUD:

08/18/2024 by Denise Hall

Activity Draw Block Date by HUD:

08/18/2024 by Denise Hall

Total Budget:

Grant Number Total Budget Most Impacted and Distressed Budget

B-17-DM-48-0001 \$ 20,000.00 \$ 20,000.00 B-18-DP-48-0001 \$ 0.00 \$ 0.00

<u>Total:</u> **\$20,000.00 \$20,000.00**

Other Funds: \$ 0.00

Total: \$ 20,000.00

Benefit Report Type:

Direct (Households)

Proposed BeneficiariesTotalLowModLow/Mod%# Renter Households0.0# Owner Households40.00# of Households40.00

Total

Proposed Accomplishments

of Singlefamily Units 4



Proposed budgets for organizations carrying out Activity:

Responsible Organization Organization Type Proposed Budget

Jefferson County Unknown \$ 20,000.00

Location Description:

Activities shall take place in Jefferson County. Zip Codes 77613, 77619, 77622, 77627, 77629, 77640 - 77642, 77651, 77655, 77665, 77701 - 77703, 77705 - 77709 and 77713.

Activity Description:

Jasper County will provide a buyout program for residential dwellings affected by Hurricane Harvey. Assistance will be provided to homeowners who are located in a floodplain or reside in a repetitive flood area and who agree to relocate to outside the floodplain or a location of reduced flood risk. These activities will meet the urgent need national objective.

Environmental Assessment: UNDERWAY

Environmental Reviews: None

Activity Attributes: None



Grantee Activity Number: LBAP_HMID_UN_20-066-036-

C242 JeffersonCounty RA

Activity Title: Buyout Program - Relocation Assistance

Activity Type:

Relocation payments and assistance

Project Number:

0007

Projected Start Date:

02/05/2020

Project Draw Block by HUD:

Not Blocked

Activity Draw Block by HUD:

Not Blocked

Block Drawdown By Grantee:

Not Blocked

National Objective:

Urgent Need: A community development need having a particular urgency because existing conditions pose a serious and immediate

threat to the health and welfare of the community

Activity Status:

Under Way

Project Title:

Local Buyout/Acquisition Program

Projected End Date:

04/30/2022

Project Draw Block Date by HUD:

08/18/2024 by Denise Hall

Activity Draw Block Date by HUD:

08/18/2024 by Denise Hall

Total Budget:

Grant Number Total Budget Most Impacted and Distressed Budget

B-17-DM-48-0001 \$ 9,150.00 \$ 9,150.00 B-18-DP-48-0001 \$ 0.00 \$ 0.00

<u>Total:</u> **\$ 9,150.00 \$ 9,150.00**

Other Funds: \$ 0.00

Total: \$ 9,150.00

Benefit Report Type:

Direct (Households)

Proposed Beneficiaries	Total	Low	Mod	Low/Mod%
# Renter Households				0.0
# Owner Households	4			0.00
# of Households	4			0.00



Proposed budgets for organizations carrying out Activity:

Responsible Organization

Organization Type

Proposed Budget

Jefferson County

Unknown

\$ 9,150.00

Location Description:

Activities shall take place in Jefferson County. Zip Codes 77613, 77619, 77622, 77627, 77629, 77640 - 77642, 77651, 77655, 77665, 77701 - 77703, 77705 - 77709 and 77713.

Activity Description:

Jefferson County will provide a buyout program for residential dwellings affected by Hurricane Harvey. Assistance will be provided to homeowners who are located in a floodplain or reside in a repetitive flood area and who agree to relocate to outside the floodplain or a location of reduced flood risk. These activities will meet the urgent need national objective.

Environmental Assessment: UNDERWAY

Environmental Reviews: None

Activity Attributes: None



Grantee Activity Number: LBAP HMID UN 20-066-038-C251 RoseHill

Activity Title: Acquisition - general

Activity Type:

Acquisition - general

Project Number:

0007

Projected Start Date:

06/05/2020

Project Draw Block by HUD:

Not Blocked

Activity Draw Block by HUD:

Not Blocked

Block Drawdown By Grantee:

Not Blocked

National Objective:

Urgent Need: A community development need having a particular urgency because existing conditions pose a serious and immediate

threat to the health and welfare of the community

Activity Status:

Under Way

Project Title:

Local Buyout/Acquisition Program

Projected End Date:

08/31/2022

Project Draw Block Date by HUD:

08/18/2024 by Denise Hall

Activity Draw Block Date by HUD:

08/18/2024 by Denise Hall

Total Budget:

Grant Number Total Budget Most Impacted and Distressed Budget

B-17-DM-48-0001 \$ 373,547.04 \$ 373,547.04

B-18-DP-48-0001 \$ 0.00 \$ 0.00

Total: \$ 373,547.04 \$ 373,547.04

Other Funds: \$ 0.00

Total: \$ 373,547.04

Benefit Report Type:

Direct (Households)

Proposed Beneficiaries	Total	Low	Mod	Low/Mod%
# Renter Households				0.0
# Owner Households	4			0.00
# of Households	4			0.00
# of Permanent Jobs Created				0.0

Proposed Accomplishments Total # of Singlefamily Units



Total acquisition compensation to owners

of Parcels acquired voluntarily

of Parcels acquired by admin settlement

of Parcels acquired by condemnation

of buildings (non-residential)

of Properties

Proposed budgets for organizations carrying out Activity:

Local Government

\$ 373,547.04

Location Description:

Rose Hill Acres, City of

Activities shall take place in the City of Rose Hill Acres. Zip Codes 77567.

Activity Description:

The City of Rose Hill will provide an acquisition program for residential dwellings affected by Hurricane Harvey. Assistance will be provided to homeowners who are located in a floodplain or reside in a repetitive flood area and who agree to relocate to outside the floodplain or a location of reduced flood risk. These activities will meet the urgent need national objective.

Environmental Assessment: UNDERWAY

Environmental Reviews: None

Activity Attributes: None



Grantee Activity Number: LBAP HMID UN 20-066-038-

C251 RoseHill DPA

Activity Title: Acquisition Program - Down-Payment

Assistance

Activity Type:

Homeownership Assistance (with waiver only)

Project Number:

0007

Projected Start Date:

06/05/2020

Project Draw Block by HUD:

Not Blocked

Activity Draw Block by HUD:

Not Blocked

Block Drawdown By Grantee:

Not Blocked

National Objective:

Urgent Need: A community development need having a particular urgency because existing conditions pose a serious and immediate

threat to the health and welfare of the community

Activity Status:

Under Way

Project Title:

Local Buyout/Acquisition Program

Projected End Date:

08/31/2022

Project Draw Block Date by HUD:

08/18/2024 by Denise Hall

Activity Draw Block Date by HUD:

08/18/2024 by Denise Hall

Total Budget:

Grant Number Total Budget Most Impacted and Distressed Budget

B-17-DM-48-0001 \$ 40,022.90 \$ 40,022.90

B-18-DP-48-0001 \$ 0.00 \$ 0.00

Total: \$ 40,022.90 \$ 40,022.90

Other Funds: \$ 0.00

Total: \$ 40,022.90

Benefit Report Type:

Direct (Households)

Total Mod **Proposed Beneficiaries** Low/Mod% Low

Total

4

Owner Households 0.00 4 # of Households 0.00

Proposed Accomplishments

of Singlefamily Units



Proposed budgets for organizations carrying out Activity:

Responsible Organization Type

Type Proposed Budget

Rose Hill Acres, City of Local Government \$40,022.90

Location Description:

Activities shall take place in the City of Rose Hill Acres. Zip Codes 77567.

Activity Description:

The City of Rose Hill will provide an acquisition program for residential dwellings affected by Hurricane Harvey. Assistance will be provided to homeowners who are located in a floodplain or reside in a repetitive flood area and who agree to relocate to outside the floodplain or a location of reduced flood risk. These activities will meet the urgent need national objective.

Environmental Assessment: UNDERWAY

Environmental Reviews: None

Activity Attributes: None



Grantee Activity Number: LBAP_HMID_UN_20-066-038-C251_RoseHill_HI

Activity Title: Acquisition Program - Housing Incentives

Activity Type:

Housing incentives to encourage resettlement

Project Number:

0007

Projected Start Date:

06/05/2020

Project Draw Block by HUD:

Not Blocked

Activity Draw Block by HUD:

Not Blocked

Block Drawdown By Grantee:

Not Blocked

National Objective:

Urgent Need: A community development need having a particular urgency because existing conditions pose a serious and immediate threat to the health and welfare of the community

Activity Status:

Under Way

Project Title:

Local Buyout/Acquisition Program

Projected End Date:

08/31/2022

Project Draw Block Date by HUD:

08/18/2024 by Denise Hall

Activity Draw Block Date by HUD:

08/18/2024 by Denise Hall

Total Budget:

Grant Number Total Budget Most Impacted and Distressed Budget

B-17-DM-48-0001 \$ 100,057.26 \$ 100,057.26

B-18-DP-48-0001 \$ 0.00 \$ 0.00

<u>Total:</u> **\$ 100,057.26 \$ 100,057.26**

Other Funds: \$ 0.00

Total: \$ 100,057.26

Benefit Report Type:

Direct (Households)

Proposed Beneficiaries	Total	Low	Mod	Low/Mod%
# Renter Households				0.0
# Owner Households	4			0.00

of Households 4 0.00

Proposed Accomplishments Total

of Singlefamily Units 4

of Multifamily Units

of Housing Units



Proposed budgets for organizations carrying out Activity:

Responsible Organization

Organization Type

Proposed Budget

Rose Hill Acres, City of

Local Government

\$ 100,057.26

Location Description:

Activities shall take place in the City of Rose Hill Acres. Zip Codes 77567.

Activity Description:

The City of Rose Hill will provide an acquisition program for residential dwellings affected by Hurricane Harvey. Assistance will be provided to homeowners who are located in a floodplain or reside in a repetitive flood area and who agree to relocate to outside the floodplain or a location of reduced flood risk. These activities will meet the urgent need national objective.

Environmental Assessment: UNDERWAY

Environmental Reviews: None

Activity Attributes: None



Grantee Activity Number: LBAP_HMID_UN_20-066-038-C251_RoseHill_RA

Activity Title: Acquisition Program - Relocation Assistance

Activity Type:

Relocation payments and assistance

Project Number:

0007

Projected Start Date:

06/05/2020

Project Draw Block by HUD:

Not Blocked

Activity Draw Block by HUD:

Not Blocked

Block Drawdown By Grantee:

Not Blocked

National Objective:

Urgent Need: A community development need having a particular urgency because existing conditions pose a serious and immediate

threat to the health and welfare of the community

Activity Status:

Under Way

Project Title:

Local Buyout/Acquisition Program

Projected End Date:

08/31/2022

Project Draw Block Date by HUD:

08/18/2024 by Denise Hall

Activity Draw Block Date by HUD:

08/18/2024 by Denise Hall

Total Budget:

Grant Number Total Budget Most Impacted and Distressed Budget

B-17-DM-48-0001 \$ 20,011.45 \$ 20,011.45

B-18-DP-48-0001 \$ 0.00 \$ 0.00

<u>Total:</u> **\$20,011.45 \$20,011.45**

Other Funds: \$ 0.00

Total: \$ 20,011.45

Benefit Report Type:

Direct (Households)

Proposed Beneficiaries	Total	Low	Mod	Low/Mod%
# Renter Households				0.0
# Owner Households	4			0.00
# of Households	4			0.00



Proposed budgets for organizations carrying out Activity:

Responsible Organization

Organization Type

Proposed Budget

Rose Hill Acres, City of

Local Government

\$ 20,011.45

Location Description:

Activities shall take place in the City of Rose Hill Acres. Zip Codes 77567.

Activity Description:

The City of Rose Hill will provide an acquisition program for residential dwellings affected by Hurricane Harvey. Assistance will be provided to homeowners who are located in a floodplain or reside in a repetitive flood area and who agree to relocate to outside the floodplain or a location of reduced flood risk. These activities will meet the urgent need national objective.

Environmental Assessment: UNDERWAY

Environmental Reviews: None

Activity Attributes: None



Grantee Activity Number: LBAP_HMID_UN_20-066-039-C258_Orange

Activity Title: Acquisition - general

Activity Type:

Acquisition - general

Project Number:

0007

Projected Start Date:

02/25/2020

Project Draw Block by HUD:

Not Blocked

Activity Draw Block by HUD:

Not Blocked

Block Drawdown By Grantee:

Not Blocked

National Objective:

Urgent Need: A community development need having a particular urgency because existing conditions pose a serious and immediate

threat to the health and welfare of the community

Activity Status:

Under Way

Project Title:

Local Buyout/Acquisition Program

Projected End Date:

04/30/2022

Project Draw Block Date by HUD:

08/18/2024 by Denise Hall

Activity Draw Block Date by HUD:

08/18/2024 by Denise Hall

Total Budget:

Grant Number Total Budget Most Impacted and Distressed Budget

B-17-DM-48-0001 \$ 199,502.05 \$ 199,502.05

B-18-DP-48-0001 \$ 0.00 \$ 0.00

<u>Total:</u> **\$ 199,502.05 \$ 199,502.05**

Other Funds: \$ 0.00

Total: \$ 199,502.05

Benefit Report Type:

Direct (Households)

Proposed Beneficiaries	Total	Low	Mod	Low/Mod%
# Renter Households				0.0
# Owner Households	3			0.00
# of Households	3			0.00
# of Permanent Jobs Created				0.0

Proposed Accomplishments Total

of Singlefamily Units



Total acquisition compensation to owners

of Parcels acquired voluntarily

of Parcels acquired by admin settlement

of Parcels acquired by condemnation

of buildings (non-residential)

of Properties

Proposed budgets for organizations carrying out Activity:

Orange Unknown \$ 199,502.05

Location Description:

Activities shall take place in the City of Orange. Zip Codes 77630 and 77632.

Activity Description:

The City of Orange will provide an acquisition program for residential dwellings affected by Hurricane Harvey. Assistance will be provided to homeowners who are located in a floodplain or reside in a repetitive flood area and who agree to relocate to outside the floodplain or a location of reduced flood risk. These activities will meet the urgent need national objective.

Environmental Assessment: UNDERWAY

Environmental Reviews: None

Activity Attributes: None



Grantee Activity Number: LBAP HMID UN 20-066-039-

C258 Orange DPA

Activity Title: Acquisition Program - Down-Payment

Assistance

Activity Type:

Homeownership Assistance (with waiver only)

Project Number:

0007

Projected Start Date:

02/25/2020

Project Draw Block by HUD:

Not Blocked

Activity Draw Block by HUD:

Not Blocked

Block Drawdown By Grantee:

Not Blocked

National Objective:

Urgent Need: A community development need having a particular urgency because existing conditions pose a serious and immediate threat to the health and welfare of the community

Local Buyout/Acquisition Program

Projected End Date:

Activity Status:

Project Title:

04/30/2022

Under Way

Project Draw Block Date by HUD:

08/18/2024 by Denise Hall

Activity Draw Block Date by HUD:

08/18/2024 by Denise Hall

Total Budget:

Most Impacted and Distressed Budget Grant Number Total Budget

B-17-DM-48-0001 \$ 30,008.38 \$ 30,008.38

B-18-DP-48-0001 \$ 0.00 \$ 0.00

Total: \$ 30,008.38 \$ 30,008.38

Other Funds: \$ 0.00

Total: \$ 30,008.38

Benefit Report Type:

Direct (Households)

Total Mod **Proposed Beneficiaries** Low/Mod% Low

Total

Owner Households 0.00 3 # of Households 0.00

Proposed Accomplishments

of Singlefamily Units 3



Proposed budgets for organizations carrying out Activity:

Responsible Organization Organization Type Proposed Budget

Orange Unknown \$ 30,008.38

Location Description:

Activities shall take place in the City of Orange. Zip Codes 77630 and 77632.

Activity Description:

The City of Orange will provide an acquisition program for residential dwellings affected by Hurricane Harvey. Assistance will be provided to homeowners who are located in a floodplain or reside in a repetitive flood area and who agree to relocate to outside the floodplain or a location of reduced flood risk. These activities will meet the urgent need national objective.

Environmental Assessment: UNDERWAY

Environmental Reviews: None

Activity Attributes: None



Grantee Activity Number: LBAP HMID UN 20-066-039-C258 Orange HI

Activity Title: Acquisition Program - Housing Incentives

Activity Type:

Housing incentives to encourage resettlement

Project Number:

0007

Projected Start Date:

02/25/2020

Project Draw Block by HUD:

Not Blocked

Activity Draw Block by HUD:

Not Blocked

Block Drawdown By Grantee:

Not Blocked

National Objective:

Urgent Need: A community development need having a particular urgency because existing conditions pose a serious and immediate

threat to the health and welfare of the community

Activity Status:

Under Way

Project Title:

Local Buyout/Acquisition Program

Projected End Date:

04/30/2022

Project Draw Block Date by HUD:

08/18/2024 by Denise Hall

Activity Draw Block Date by HUD:

08/18/2024 by Denise Hall

Total Budget:

Grant Number Total Budget Most Impacted and Distressed Budget

B-17-DM-48-0001 \$ 75,020.95 \$ 75,020.95

B-18-DP-48-0001 \$ 0.00 \$ 0.00

Total: \$ 75,020.95 \$ 75,020.95

Other Funds: \$ 0.00

Total: \$ 75,020.95

Benefit Report Type:

Direct (Households)

Proposed Beneficiaries	Total	Low	Mod	Low/Mod%
# Renter Households				0.0
# Owner Households	3			0.00

0.00 # of Households 3

Proposed Accomplishments Total

of Singlefamily Units 3

of Multifamily Units

of Housing Units 3



Proposed budgets for organizations carrying out Activity:

Responsible OrganizationOrganization TypeProposed BudgetOrangeUnknown\$ 75,020.95

Location Description:

Activities shall take place in the City of Orange. Zip Codes 77630 and 77632.

Activity Description:

The City of Orange will provide an acquisition program for residential dwellings affected by Hurricane Harvey. Assistance will be provided to homeowners who are located in a floodplain or reside in a repetitive flood area and who agree to relocate to outside the floodplain or a location of reduced flood risk. These activities will meet the urgent need national objective.

Environmental Assessment: UNDERWAY

Environmental Reviews: None

Activity Attributes: None



Grantee Activity Number: LBAP_HMID_UN_20-066-039-C258_Orange_RA

Activity Title: Acquisition Program - Relocation Payments

Activity Type:

Relocation payments and assistance

Project Number:

0007

Projected Start Date:

02/25/2020

Project Draw Block by HUD:

Not Blocked

Activity Draw Block by HUD:

Not Blocked

Block Drawdown By Grantee:

Not Blocked

National Objective:

Urgent Need: A community development need having a particular urgency because existing conditions pose a serious and immediate threat to the health and welfare of the community

Activity Status:

Under Way

Project Title:

Local Buyout/Acquisition Program

Projected End Date:

04/30/2022

Project Draw Block Date by HUD:

08/18/2024 by Denise Hall

Activity Draw Block Date by HUD:

08/18/2024 by Denise Hall

Total Budget:

Grant Number Total Budget Most Impacted and Distressed Budget

B-17-DM-48-0001 \$ 15,004.19 \$ 15,004.19

B-18-DP-48-0001 \$ 0.00 \$ 0.00

<u>Total:</u> **\$15,004.19 \$15,004.19**

Other Funds: \$ 0.00

Total: \$ 15,004.19

Benefit Report Type:

Direct (Households)

Proposed Beneficiaries	Total	Low	Mod	Low/Mod%
# Renter Households				0.0
# Owner Households	3			0.00
# of Households	3			0.00



Proposed budgets for organizations carrying out Activity:

Responsible OrganizationOrganization TypeProposed BudgetOrangeUnknown\$ 15,004.19

Location Description:

Activities shall take place in the City of Orange. Zip Codes 77630 and 77632.

Activity Description:

The City of Orange will provide an acquisition program for residential dwellings affected by Hurricane Harvey. Assistance will be provided to homeowners who are located in a floodplain or reside in a repetitive flood area and who agree to relocate to outside the floodplain or a location of reduced flood risk. These activities will meet the urgent need national objective.

Environmental Assessment: UNDERWAY

Environmental Reviews: None

Activity Attributes: None



Grantee Activity Number: LBAP_HMID_UN_20-066-040-C259_Dickinson

Activity Title: Buyout Program

Activity Type:

Acquisition - buyout of residential properties

Project Number:

0007

Projected Start Date:

03/11/2020

Project Draw Block by HUD:

Not Blocked

Activity Draw Block by HUD:

Not Blocked

Block Drawdown By Grantee:

Not Blocked

National Objective:

Urgent Need: A community development need having a particular urgency because existing conditions pose a serious and immediate threat to the health and welfare of the community

Activity Status:

Under Way

Project Title:

Local Buyout/Acquisition Program

Projected End Date:

05/31/2022

Project Draw Block Date by HUD:

08/18/2024 by Denise Hall

Activity Draw Block Date by HUD:

08/18/2024 by Denise Hall

Total Budget:

Grant Number Total Budget Most Impacted and Distressed Budget

B-17-DM-48-0001 \$ 1,121,893.41 \$ 1,121,893.41

B-18-DP-48-0001 \$ 0.00 \$ 0.00

Total: \$ 1,121,893.41 \$ 1,121,893.41

Other Funds: \$ 0.00

Total: \$ 1,121,893.41

Benefit Report Type:

Direct (Households)

Proposed BeneficiariesTotalLowModLow/Mod%# Renter Households0.0# Owner Households140.00

of Households 14 0.00

Proposed Accomplishments Total

of Singlefamily Units

of Multifamily Units

of Housing Units 14



Activity funds eligible for DREF (Ike Only)
Total acquisition compensation to owners
of Parcels acquired voluntarily

of Parcels acquired by admin settlement

of Parcels acquired by condemnation

of Properties

Proposed budgets for organizations carrying out Activity:

Responsible OrganizationOrganization TypeProposed BudgetDickinsonUnknown\$ 1,121,893.41

Location Description:

Activities shall take place in the City of Dickinson. Zip Codes 77539 and 77573.

None

Activity Description:

Environmental Reviews:

The City of Dickinson will provide a buyout program for residential dwellings affected by Hurricane Harvey. Assistance will be provided to homeowners who are located in a floodplain or reside in a repetitive flood area and who agree to relocate to outside the floodplain or a location of reduced flood risk. These activities will meet the urgent need national objective.

Environmental Assessment: UNDERWAY

Activity Attributes: None



Grantee Activity Number: LBAP HMID UN 20-066-040-

C259 Dickinson HI

Activity Title: Buyout Program - Housing Incentives

Activity Type:

Housing incentives to encourage resettlement

Project Number:

0007

Projected Start Date:

03/11/2020

Project Draw Block by HUD:

Not Blocked

Activity Draw Block by HUD:

Not Blocked

Block Drawdown By Grantee:

Not Blocked

National Objective:

Urgent Need: A community development need having a particular urgency because existing conditions pose a serious and immediate

threat to the health and welfare of the community

Activity Status:

Under Way

Project Title:

Local Buyout/Acquisition Program

Projected End Date:

05/31/2022

Project Draw Block Date by HUD:

08/18/2024 by Denise Hall

Activity Draw Block Date by HUD:

08/18/2024 by Denise Hall

Total Budget:

Grant Number Total Budget Most Impacted and Distressed Budget

B-17-DM-48-0001 \$ 142,750.96 \$ 142,750.96

B-18-DP-48-0001 \$ 0.00 \$ 0.00

\$ 142,750.96 \$ 142,750.96 Total:

Other Funds: \$ 0.00

Total: \$ 142,750.96

Benefit Report Type:

Direct (Households)

Total Proposed Beneficiaries Mod Low/Mod% Low # Renter Households 0.0

Owner Households 22 0.00 0.00 # of Households 22

Proposed Accomplishments Total

of Singlefamily Units 22



Proposed budgets for organizations carrying out Activity:

Responsible Organization Organization Type Proposed Budget

Dickinson Unknown \$142,750.96

Location Description:

Activities shall take place in the City of Dickinson. Zip Codes 77539 and 77573.

Activity Description:

The City of Dickinson will provide a buyout program for residential dwellings affected by Hurricane Harvey. Assistance will be provided to homeowners who are located in a floodplain or reside in a repetitive flood area and who agree to relocate to outside the floodplain or a location of reduced flood risk. These activities will meet the urgent need national objective.

Environmental Assessment: UNDERWAY

Environmental Reviews: None

Activity Attributes: None



Grantee Activity Number: LBAP_HMID_UN_20-066-043-

C300 JasperCounty

Activity Title: Buyout Program

Activity Type:

Acquisition - buyout of residential properties

Project Number:

0007

Projected Start Date:

04/13/2020

Project Draw Block by HUD:

Not Blocked

Activity Draw Block by HUD:

Not Blocked

Block Drawdown By Grantee:

Not Blocked

National Objective:

Urgent Need: A community development need having a particular urgency because existing conditions pose a serious and immediate

threat to the health and welfare of the community

Activity Status:

Under Way

Project Title:

Local Buyout/Acquisition Program

Projected End Date:

06/30/2022

Project Draw Block Date by HUD:

08/18/2024 by Denise Hall

Activity Draw Block Date by HUD:

08/18/2024 by Denise Hall

Total Budget:

Grant Number Total Budget Most Impacted and Distressed Budget

B-17-DM-48-0001 \$ 1,601,914.00 \$ 1,601,914.00

B-18-DP-48-0001 \$ 0.00 \$ 0.00

Total: \$ 1,601,914.00 \$ 1,601,914.00

Other Funds: \$ 0.00

Total: \$ 1,601,914.00

Benefit Report Type:

Direct (Households)

Proposed BeneficiariesTotalLowModLow/Mod%# Renter Households0.0# Owner Households140.00

of Households 14 0.00

Proposed Accomplishments Total

of Singlefamily Units 14



Activity funds eligible for DREF (Ike Only)

Total acquisition compensation to owners

of Parcels acquired voluntarily

of Parcels acquired by admin settlement

of Parcels acquired by condemnation

of Properties

Proposed budgets for organizations carrying out Activity:

Responsible Organization Type Proposed Budget

Jasper County Local Government \$ 1,601,914.00

Location Description:

Activities shall take place in Jasper County. Zip Codes 75931, 77951, 77956, 77612 and 77615.

Activity Description:

Jasper County will provide a buyout program for residential dwellings affected by Hurricane Harvey. Assistance will be provided to homeowners who are located in a floodplain or reside in a repetitive flood area and who agree to relocate to outside the floodplain or a location of reduced flood risk. These activities will meet the urgent need national objective.

Environmental Assessment: UNDERWAY

Environmental Reviews: None

Activity Attributes: None



Grantee Activity Number: LBAP HMID UN 20-066-043-

C300 JasperCounty HI

Activity Title: Buyout Program - Housing Incentives

Activity Type:

Housing incentives to encourage resettlement

Project Number:

0007

Projected Start Date:

04/13/2020

Project Draw Block by HUD:

Not Blocked

Activity Draw Block by HUD:

Not Blocked

Block Drawdown By Grantee:

Not Blocked

National Objective:

Urgent Need: A community development need having a particular urgency because existing conditions pose a serious and immediate

threat to the health and welfare of the community

Activity Status:

Under Way

Project Title:

Local Buyout/Acquisition Program

Projected End Date:

06/30/2022

Project Draw Block Date by HUD:

08/18/2024 by Denise Hall

Activity Draw Block Date by HUD:

08/18/2024 by Denise Hall

Total Budget:

Grant Number Total Budget Most Impacted and Distressed Budget

B-17-DM-48-0001 \$ 312,375.00 \$ 312,375.00

B-18-DP-48-0001 \$ 0.00 \$ 0.00

\$ 312,375.00 \$ 312,375.00 Total:

Other Funds: \$ 0.00

Total: \$ 312,375.00

Benefit Report Type:

Direct (Households)

Total Proposed Beneficiaries Mod Low/Mod% Low # Renter Households 0.0 # Owner Households 0.00 14 0.00

14

Total

Proposed Accomplishments

of Singlefamily Units 14

of Multifamily Units

of Households



Proposed budgets for organizations carrying out Activity:

Responsible Organization Organization Type Proposed Budget

Jasper County Local Government \$312,375.00

Location Description:

Activities shall take place in Jasper County. Zip Codes 75931, 77951, 77956, 77612 and 77615.

Activity Description:

Jasper County will provide a buyout program for residential dwellings affected by Hurricane Harvey. Assistance will be provided to homeowners who are located in a floodplain or reside in a repetitive flood area and who agree to relocate to outside the floodplain or a location of reduced flood risk. These activities will meet the urgent need national objective.

Environmental Assessment: UNDERWAY

Environmental Reviews: None

Activity Attributes: None



Grantee Activity Number: LBAP_HMID_UN_20-066-044-C314_Beaumont

Activity Title: Buyout Program

Activity Type:

Acquisition - buyout of residential properties

Project Number:

0007

Projected Start Date:

04/30/2020

Project Draw Block by HUD:

Not Blocked

Activity Draw Block by HUD:

Not Blocked

Block Drawdown By Grantee:

Not Blocked

National Objective:

Urgent Need: A community development need having a particular urgency because existing conditions pose a serious and immediate

threat to the health and welfare of the community

Activity Status:

Under Way

Project Title:

Local Buyout/Acquisition Program

Projected End Date:

06/30/2022

Project Draw Block Date by HUD:

08/18/2024 by Denise Hall

Activity Draw Block Date by HUD:

08/18/2024 by Denise Hall

Total Budget:

Grant Number Total Budget Most Impacted and Distressed Budget

B-17-DM-48-0001 \$ 459,459.00 \$ 459,459.00

B-18-DP-48-0001 \$ 0.00 \$ 0.00

<u>Total:</u> **\$459,459.00 \$459,459.00**

Other Funds: \$ 0.00

Total: \$ 459,459.00

Benefit Report Type:

Direct (Households)

Proposed Beneficiaries	Total	Low	Mod	Low/Mod%
# Renter Households				0.0
# Owner Households	4			0.00

of Households 4 0.00

Proposed Accomplishments Total

of Singlefamily Units 4

of Multifamily Units

of Housing Units 4



Activity funds eligible for DREF (Ike Only)
Total acquisition compensation to owners
of Parcels acquired voluntarily

of Parcels acquired by admin settlement

of Parcels acquired by condemnation

of Properties

Proposed budgets for organizations carrying out Activity:

Responsible OrganizationOrganization TypeProposed BudgetBeaumontUnknown\$ 459,459.00

Location Description:

Activities shall take place in City of Beaumont. Zip Codes 77701 - 77703, 77705 - 77709 and 77713.

Activity Description:

The City of Beaumont will provide a buyout program for residential dwellings affected by Hurricane Harvey. Assistance will be provided to homeowners who are located in a floodplain or reside in a repetitive flood area and who agree to relocate to outside the floodplain or a location of reduced flood risk. These activities will meet the urgent need national objective.

Environmental Assessment: UNDERWAY

Environmental Reviews: None

Activity Attributes: None



Grantee Activity Number: LBAP_HMID_UN_20-066-044-

C314 Beaumont HI

Activity Title: Buyout Program - Housing Incentives

Activity Type:

Housing incentives to encourage resettlement

Project Number:

0007

Projected Start Date:

04/30/2020

Project Draw Block by HUD:

Not Blocked

Activity Draw Block by HUD:

Not Blocked

Block Drawdown By Grantee:

Not Blocked

National Objective:

Urgent Need: A community development need having a particular urgency because existing conditions pose a serious and immediate

threat to the health and welfare of the community

Activity Status:

Under Way

Project Title:

Local Buyout/Acquisition Program

Projected End Date:

06/30/2022

Project Draw Block Date by HUD:

08/18/2024 by Denise Hall

Activity Draw Block Date by HUD:

08/18/2024 by Denise Hall

Total Budget:

Grant Number Total Budget Most Impacted and Distressed Budget

B-17-DM-48-0001 \$ 124,000.00 \$ 124,000.00

B-18-DP-48-0001 \$ 0.00 \$ 0.00

<u>Total:</u> **\$ 124,000.00 \$ 124,000.00**

Other Funds: \$ 0.00

Total: \$ 124,000.00

Benefit Report Type:

Direct (Households)

Proposed Beneficiaries	Total	Low	Mod	Low/Mod%
# Renter Households				0.0
# Owner Households	4			0.00
# of Households	4			0.00

Total

Proposed Accomplishments

of Singlefamily Units 4



Proposed budgets for organizations carrying out Activity:

Responsible Organization Organization Type Proposed Budget

Beaumont Unknown \$124,000.00

Location Description:

Activities shall take place in City of Beaumont. Zip Codes 77701 - 77703, 77705 - 77709 and 77713.

Activity Description:

The City of Beaumont will provide a buyout program for residential dwellings affected by Hurricane Harvey. Assistance will be provided to homeowners who are located in a floodplain or reside in a repetitive flood area and who agree to relocate to outside the floodplain or a location of reduced flood risk. These activities will meet the urgent need national objective.

Environmental Assessment: UNDERWAY

Environmental Reviews: None

Activity Attributes: None



Grantee Activity Number: LBAP_HMID_UN_20-066-045-

C444 Friendswood

Activity Title: Acquisition - general

Activity Type:

Acquisition - general

Project Number:

0007

Projected Start Date:

06/23/2020

Project Draw Block by HUD:

Not Blocked

Activity Draw Block by HUD:

Not Blocked

Block Drawdown By Grantee:

Not Blocked

National Objective:

Urgent Need: A community development need having a particular urgency because existing conditions pose a serious and immediate

threat to the health and welfare of the community

Activity Status:

Under Way

Project Title:

Local Buyout/Acquisition Program

Projected End Date:

08/30/2022

Project Draw Block Date by HUD:

08/18/2024 by Denise Hall

Activity Draw Block Date by HUD:

Total Budget:

Grant Number Total Budget Most Impacted and Distressed Budget

B-17-DM-48-0001 \$ 2,627,650.00 \$ 2,627,650.00

B-18-DP-48-0001 \$ 0.00 \$ 0.00

<u>Total:</u> **\$ 2,627,650.00 \$ 2,627,650.00**

Other Funds: \$ 0.00

Total: \$ 2,627,650.00

Benefit Report Type:

Direct (Households)

Proposed Beneficiaries	Total	Low	Mod	Low/Mod%
# Renter Households				0.0
# Owner Households	20			0.00
# of Households	20			0.00
# of Permanent Jobs Created				0.0

Proposed Accomplishments
of Singlefamily Units

20



# of	Mul	ltifan	nily	Units
------	-----	--------	------	-------

of Housing Units 20

Total acquisition compensation to owners

- # of Parcels acquired voluntarily
- # of Parcels acquired by admin settlement
- # of Parcels acquired by condemnation
- # of buildings (non-residential)
- # of Properties

Proposed budgets for organizations carrying out Activity:

Responsible OrganizationOrganization TypeProposed BudgetFriendswoodUnknown\$ 2,627,650.00

Location Description:

Activities shall take place in the City of Friendswood. Zip Code 77546.

Activity Description:

The City of Friendswood will provide an acquisition program for residential dwellings affected by Hurricane Harvey. Assistance will be provided to homeowners who are located in a floodplain or reside in a repetitive flood area and who agree to relocate to outside the floodplain or a location of reduced flood risk. These activities will meet the urgent need national objective.

Environmental Assessment: UNDERWAY

Environmental Reviews: None

Activity Attributes: None



Grantee Activity Number: LBAP HMID UN 20-066-045-

C444 Friendswood RA

Activity Title: Acquisition Program - Relocation Assistance

Activity Type:

Relocation payments and assistance

Project Number:

0007

Projected Start Date:

06/23/2020

Project Draw Block by HUD:

Not Blocked

Activity Draw Block by HUD:

Not Blocked

Block Drawdown By Grantee:

Not Blocked

National Objective:

Urgent Need: A community development need having a particular urgency because existing conditions pose a serious and immediate

threat to the health and welfare of the community

Activity Status:

Under Way

Project Title:

Local Buyout/Acquisition Program

Projected End Date:

08/30/2022

Project Draw Block Date by HUD:

08/18/2024 by Denise Hall

Activity Draw Block Date by HUD:

Total Budget:

Grant Number Total Budget Most Impacted and Distressed Budget

B-17-DM-48-0001 \$ 135,000.00 \$ 135,000.00

B-18-DP-48-0001 \$ 0.00 \$ 0.00

\$ 135,000.00 \$ 135,000.00 Total:

Other Funds: \$ 0.00

Total: \$ 135,000.00

Benefit Report Type:

Direct (Households)

Proposed Beneficiaries	Total	Low	Mod	Low/Mod%
# Renter Households				0.0
# Owner Households	20			0.00
# of Households	20			0.00



Proposed budgets for organizations carrying out Activity:

None

None

Responsible OrganizationOrganization TypeProposed BudgetFriendswoodUnknown\$ 135,000.00

Location Description:

Activities shall take place in the City of Friendswood. Zip Code 77546.

Activity Description:


Environmental Reviews:

Activity Supporting Documents:

Activity Attributes:

The City of Friendswood will provide an acquisition program for residential dwellings affected by Hurricane Harvey. Assistance will be provided to homeowners who are located in a floodplain or reside in a repetitive flood area and who agree to relocate to outside the floodplain or a location of reduced flood risk. These activities will meet the urgent need national objective.

Environmental Assessment:	UNDERWAY



None



Grantee Activity Number: LBAP_HMID_UN_20-066-046-

C455_GalvestonCounty_ACQ

Activity Title: Acquisition - general

Activity Type:

Acquisition - general

Project Number:

0007

Projected Start Date:

07/02/2020

Project Draw Block by HUD:

Not Blocked

Activity Draw Block by HUD:

Not Blocked

Block Drawdown By Grantee:

Not Blocked

National Objective:

Urgent Need: A community development need having a particular urgency because existing conditions pose a serious and immediate

threat to the health and welfare of the community

Activity Status:

Under Way

Project Title:

Local Buyout/Acquisition Program

Projected End Date:

08/30/2022

Project Draw Block Date by HUD:

08/18/2024 by Denise Hall

Activity Draw Block Date by HUD:

Total Budget:

Grant Number Total Budget Most Impacted and Distressed Budget

B-17-DM-48-0001 \$ 2,658,296.00 \$ 2,658,296.00

B-18-DP-48-0001 \$ 0.00 \$ 0.00

Total: \$ 2,658,296.00 \$ 2,658,296.00

Other Funds: \$ 0.00

Total: \$ 2,658,296.00

Benefit Report Type:

Direct (Households)

Proposed Beneficiaries	Total	Low	Mod	Low/Mod%
# Renter Households				0.0
# Owner Households	12			0.00
# of Households	12			0.00
# of Permanent Jobs Created				0.0

Proposed Accomplishments
of Singlefamily Units

12



of Multifamily Units

of Housing Units 12

Total acquisition compensation to owners

of Parcels acquired voluntarily

of Parcels acquired by admin settlement

of Parcels acquired by condemnation

of buildings (non-residential)

of Properties

Proposed budgets for organizations carrying out Activity:

Responsible OrganizationOrganization TypeProposed BudgetGalveston CountyLocal Government\$ 2,658,296.00

Location Description:

Activities shall take place in Galveston County. Zip Codes 77510, 77511, 77517, 77518, 77539, 77546, 77550, 77551, 77554, 77563, 77565, 77568, 77573, 77590, 77591, 77592, 77617, 77623, 77650 and 77951.

Activity Description:

Galveston County will provide an acquisition program for residential dwellings affected by Hurricane Harvey. Assistance will be provided to homeowners who are located in a floodplain or reside in a repetitive flood area and who agree to relocate to outside the floodplain or a location of reduced flood risk. These activities will meet the urgent need national objective.

Environmental Assessment: UNDERWAY

Environmental Reviews: None

Activity Attributes: None



Grantee Activity Number: LBAP_HMID_UN_20-066-046-

C455_GalvestonCounty_RA

Activity Title: Acquisition Program - Relocation Assistance

Activity Type:

Relocation payments and assistance

Project Number:

0007

Projected Start Date:

07/02/2020

Project Draw Block by HUD:

Not Blocked

Activity Draw Block by HUD:

Not Blocked

Block Drawdown By Grantee:

Not Blocked

National Objective:

Urgent Need: A community development need having a particular urgency because existing conditions pose a serious and immediate

threat to the health and welfare of the community

Activity Status:

Under Way

Project Title:

Local Buyout/Acquisition Program

Projected End Date:

08/30/2022

Project Draw Block Date by HUD:

08/18/2024 by Denise Hall

Activity Draw Block Date by HUD:

Total Budget:

Grant Number Total Budget Most Impacted and Distressed Budget

B-17-DM-48-0001 \$ 180,000.00 \$ 180,000.00

B-18-DP-48-0001 \$ 0.00 \$ 0.00

<u>Total:</u> **\$ 180,000.00 \$ 180,000.00**

Other Funds: \$ 0.00

Total: \$ 180,000.00

Benefit Report Type:

Direct (Households)

Proposed Beneficiaries	Total	Low	Mod	Low/Mod%
# Renter Households				0.0
# Owner Households	12			0.00
# of Households	12			0.00



Proposed budgets for organizations carrying out Activity:

Responsible Organization

Organization Type

Proposed Budget

Galveston County

Local Government

\$ 180,000.00

Location Description:

Activities shall take place in Galveston County. Zip Codes 77510, 77511, 77517, 77518, 77539, 77546, 77550, 77551, 77554, 77563, 77565, 77568, 77573, 77590, 77591, 77592, 77617, 77623, 77650 and 77951.

Activity Description:

Galveston County will provide an acquisition program for residential dwellings affected by Hurricane Harvey. Assistance will be provided to homeowners who are located in a floodplain or reside in a repetitive flood area and who agree to relocate to outside the floodplain or a location of reduced flood risk. These activities will meet the urgent need national objective.

Environmental Assessment: UNDERWAY

Environmental Reviews: None

Activity Attributes: None



Grantee Activity Number: LBAP HMID UN 20-066-048-

C526 OrangeCounty

Activity Title: Buyout Program

Activity Type:

Acquisition - buyout of residential properties

Project Number:

0007

Projected Start Date:

07/02/2020

Project Draw Block by HUD:

Not Blocked

Activity Draw Block by HUD:

Not Blocked

Block Drawdown By Grantee:

Not Blocked

National Objective:

Urgent Need: A community development need having a particular urgency because existing conditions pose a serious and immediate

threat to the health and welfare of the community

Activity Status:

Under Way

Project Title:

Local Buyout/Acquisition Program

Projected End Date:

09/29/2022

Project Draw Block Date by HUD:

08/18/2024 by Denise Hall

Activity Draw Block Date by HUD:

Total Budget:

Grant Number Total Budget Most Impacted and Distressed Budget

B-17-DM-48-0001 \$ 927,628.63 \$ 927,628.63

B-18-DP-48-0001 \$ 0.00 \$ 0.00

\$ 927,628.63 \$ 927,628.63 Total:

Other Funds: \$ 0.00

Total: \$ 927,628.63

Benefit Report Type:

Direct (Households)

Proposed Beneficiaries Total Mod Low/Mod% Low # Renter Households 0.0

Owner Households 0.00 0.00 # of Households

Proposed Accomplishments Total

of Singlefamily Units 5

of Multifamily Units



of Housing Units 5

Activity funds eligible for DREF (Ike Only)

Total acquisition compensation to owners

of Parcels acquired voluntarily

of Parcels acquired by admin settlement

of Parcels acquired by condemnation

of Properties

Proposed budgets for organizations carrying out Activity:

Responsible OrganizationOrganization TypeProposed BudgetOrange CountyUnknown\$ 927,628.63

Location Description:

Activities shall take place in Orange County. Zip Codes 77611, 77630, 77632, 77639 and 77662.

Activity Description:

Orange County will provide a buyout program for residential dwellings affected by Hurricane Harvey. Assistance will be provided to homeowners who are located in a floodplain or reside in a repetitive flood area and who agree to relocate to outside the floodplain or a location of reduced flood risk. These activities will meet the urgent need national objective.

Environmental Assessment: UNDERWAY

Environmental Reviews: None

Activity Attributes: None



Grantee Activity Number: LBAP_HMID_UN_20-066-048-

C526 OrangeCounty HI

Activity Title: Buyout Program - Housing Incentives

Activity Type:

Housing incentives to encourage resettlement

Project Number:

0007

Projected Start Date:

07/02/2020

Project Draw Block by HUD:

Not Blocked

Activity Draw Block by HUD:

Not Blocked

Block Drawdown By Grantee:

Not Blocked

National Objective:

Urgent Need: A community development need having a particular urgency because existing conditions pose a serious and immediate

threat to the health and welfare of the community

Activity Status:

Under Way

Project Title:

Local Buyout/Acquisition Program

Projected End Date:

09/29/2022

Project Draw Block Date by HUD:

08/18/2024 by Denise Hall

Activity Draw Block Date by HUD:

Total Budget:

Grant Number Total Budget Most Impacted and Distressed Budget

B-17-DM-48-0001 \$ 175,085.28 \$ 175,085.28

B-18-DP-48-0001 \$ 0.00 \$ 0.00

<u>Total:</u> **\$ 175,085.28 \$ 175,085.28**

Other Funds: \$ 0.00

Total: \$ 175,085.28

Benefit Report Type:

Direct (Households)

Proposed BeneficiariesTotalLowModLow/Mod%# Renter Households0.0# Owner Households50.00# of Households50.00

Total

Proposed Accomplishments

of Singlefamily Units 5

of Multifamily Units



of Housing Units 5

Proposed budgets for organizations carrying out Activity:

Responsible Organization Organization Type Proposed Budget

Orange County Unknown \$ 175,085.28

Location Description:

Activities shall take place in Orange County. Zip Codes 77611, 77630, 77632, 77639 and 77662.

Activity Description:

Orange County will provide a buyout program for residential dwellings affected by Hurricane Harvey. Assistance will be provided to homeowners who are located in a floodplain or reside in a repetitive flood area and who agree to relocate to outside the floodplain or a location of reduced flood risk. These activities will meet the urgent need national objective.

Environmental Assessment: UNDERWAY

Environmental Reviews: None

Activity Attributes: None



Grantee Activity Number: LBAP_HMID_UN_20-066-048-

C526 OrangeCounty RA

Activity Title: Buyout Program - Relocation Assistance

Activity Type:

Relocation payments and assistance

Project Number:

0007

Projected Start Date:

07/01/2020

Project Draw Block by HUD:

Not Blocked

Activity Draw Block by HUD:

Not Blocked

Block Drawdown By Grantee:

Not Blocked

National Objective:

Urgent Need: A community development need having a particular urgency because existing conditions pose a serious and immediate

threat to the health and welfare of the community

Activity Status:

Under Way

Project Title:

Local Buyout/Acquisition Program

Projected End Date:

09/28/2022

Project Draw Block Date by HUD:

08/18/2024 by Denise Hall

Activity Draw Block Date by HUD:

Total Budget:

Grant Number Total Budget Most Impacted and Distressed Budget

B-17-DM-48-0001 \$ 25,012.18 \$ 25,012.18 B-18-DP-48-0001 \$ 0.00 \$ 0.00

Total: \$ 25,012.18 \$ 25,012.18

Other Funds: \$ 0.00

Total: \$ 25,012.18

Benefit Report Type:

Direct (Households)

Proposed Beneficiaries	Total	Low	Mod	Low/Mod%
# Renter Households				0.0
# Owner Households	5			0.00
# of Households	5			0.00



Proposed budgets for organizations carrying out Activity:

Responsible Organization Type Proposed Budget

Orange County Unknown \$25,012.18

Location Description:

Activities shall take place in Orange County. Zip Codes 77611, 77630, 77632, 77639 and 77662.

Activity Description:

Orange County will provide a buyout program for residential dwellings affected by Hurricane Harvey. Assistance will be provided to homeowners who are located in a floodplain or reside in a repetitive flood area and who agree to relocate to outside the floodplain or a location of reduced flood risk. These activities will meet the urgent need national objective.

Environmental Assessment: UNDERWAY

Environmental Reviews: None

Activity Attributes: None



Grantee Activity Number: LBAP_SMID_LMA_20-066-033-

C229 GonzalesCounty

Activity Title: Buyout Program

Activity Type:

Acquisition - buyout of residential properties

Project Number:

0007

Projected Start Date:

02/05/2020

Project Draw Block by HUD:

Not Blocked

Activity Draw Block by HUD:

Not Blocked

Block Drawdown By Grantee:

Not Blocked

National Objective:

Low/Mod: Benefit to low- and moderate-income persons/families

Activity Status:

Under Way

Project Title:

Local Buyout/Acquisition Program

Projected End Date:

04/30/2022

Project Draw Block Date by HUD:

08/18/2024 by Denise Hall

Activity Draw Block Date by HUD:

08/18/2024 by Denise Hall

Total Budget:

Grant Number Total Budget Most Impacted and Distressed Budget

B-17-DM-48-0001 \$ 1,298,832.46 \$ 0.00
B-18-DP-48-0001 \$ 0.00 \$ 0.00

Total: \$ 1,298,832.46 \$ 0.00

Other Funds: \$ 0.00

Total: \$ 1,298,832.46

Benefit Report Type:

Direct (Households)

Proposed BeneficiariesTotalLowModLow/Mod%# Owner Households55100.00

of Households 5 100.00

Proposed Accomplishments Total

of Singlefamily Units 5
of Housing Units 5

Activity funds eligible for DREF (Ike Only)



of Parcels acquired voluntarily
of Parcels acquired by admin settlement

of Parcels acquired by condemnation

of Properties

Proposed budgets for organizations carrying out Activity:

Responsible OrganizationOrganization TypeProposed BudgetGonzales CountyLocal Government\$ 1,298,832.46

Location Description:

Activities shall take place in Gonzales County. Zip Codes 78122, 78140, 78159, 78604, 78614, 78629, 78632, 78658, 78677 and 78959.

Activity Description:

Gonzales County will provide an buyout program for residential dwellings affected by Hurricane Harvey. Assistance will be provided to homeowners who are located in a floodplain or reside in a repetitive flood area and who agree to relocate to outside the floodplain or a location of reduced flood risk. These activities will meet low to moderate income national objective.

Environmental Assessment: UNDERWAY

Environmental Reviews: None

Activity Attributes: None



Grantee Activity Number: LBAP_SMID_LMB_20-066-002-

B957 AustinCounty

Activity Title: Buyout Program

Activity Type:

Acquisition - buyout of residential properties

Project Number:

0007

Projected Start Date:

11/04/2019

Project Draw Block by HUD:

Not Blocked

Activity Draw Block by HUD:

Not Blocked

Block Drawdown By Grantee:

Not Blocked

National Objective:

Low/Mod: Benefit to low- and moderate-income persons/families

Activity Status:

Under Way

Project Title:

Local Buyout/Acquisition Program

Projected End Date:

10/31/2022

Project Draw Block Date by HUD:

08/18/2024 by Denise Hall

Activity Draw Block Date by HUD:

08/18/2024 by Denise Hall

Total Budget:

Grant Number Total Budget Most Impacted and Distressed Budget

B-17-DM-48-0001 \$ 1,075,365.00 \$ 0.00
B-18-DP-48-0001 \$ 0.00 \$ 0.00

Total: \$ 1,075,365.00 \$ 0.00

Other Funds: \$ 0.00

Total: \$ 1,075,365.00

Benefit Report Type:

Direct (Households)

Proposed BeneficiariesTotalLowModLow/Mod%# Owner Households1414100.00# of Households1414100.00

1025

Proposed AccomplishmentsTotal# of Singlefamily Units14# of Housing Units14

Activity funds eligible for DREF (Ike Only)

Total acquisition compensation to owners





of Parcels acquired voluntarily
of Parcels acquired by admin settlement
of Parcels acquired by condemnation

Proposed budgets for organizations carrying out Activity:

Responsible OrganizationOrganization TypeProposed BudgetAustin CountyLocal Government\$ 1,075,365.00

Location Description:

of Properties

Activities shall take place in Austin County. Zip Codes 77418, 77452, 77473, 77474, 77485,78931, 78933, 78944 and 78950.

Activity Description:

Austin County will provide a buyout program for residential dwellings affected by Hurricane Harvey. Assistance will be provided to homeowners who are located in a floodplain or reside in a repetitive flood area and who agree to relocate to outside the floodplain or a location of reduced flood risk. These activities will meet low to moderate income national objective.

Environmental Assessment: UNDERWAY

Environmental Reviews: None

Activity Attributes: None



Grantee Activity Number: LBAP_SMID_LMB_20-066-003-

B966 GrimesCounty

Activity Title: Buyout Program

Activity Type:

Acquisition - buyout of residential properties

Project Number:

0007

Projected Start Date:

11/06/2019

Project Draw Block by HUD:

Not Blocked

Activity Draw Block by HUD:

Not Blocked

Block Drawdown By Grantee:

Not Blocked

National Objective:

Low/Mod: Benefit to low- and moderate-income persons/families

Activity Status:

Under Way

Project Title:

Local Buyout/Acquisition Program

Projected End Date:

10/31/2022

Project Draw Block Date by HUD:

08/18/2024 by Denise Hall

Activity Draw Block Date by HUD:

08/18/2024 by Denise Hall

Total Budget:

Grant Number Total Budget Most Impacted and Distressed Budget

B-17-DM-48-0001 \$ 1,232,357.98 \$ 0.00
B-18-DP-48-0001 \$ 0.00 \$ 0.00

Total: \$ 1,232,357.98 \$ 0.00

Other Funds: \$ 0.00

Total: \$ 1,232,357.98

Benefit Report Type:

Direct (Households)

 Proposed Beneficiaries
 Total
 Low
 Mod
 Low/Mod%

 # Owner Households
 17
 17
 100.00

 # of Households
 17
 17
 100.00

Proposed Accomplishments

of Singlefamily Units

of Housing Units

17

Activity funds eligible for DREF (Ike Only)



of Parcels acquired voluntarily

of Parcels acquired by admin settlement

of Parcels acquired by condemnation

of Properties

Proposed budgets for organizations carrying out Activity:

None

Responsible OrganizationOrganization TypeProposed BudgetGrimes CountyLocal Government\$ 1,232,357.98

Location Description:

Activities shall take place in Grimes County. Zip Codes 77363, 77381, 77484, 77830, 77831, 77861, 77868, 77873, 77875 and 77876.

Activity Description:

Environmental Reviews:

Grimes County will provide a buyout program for residential dwellings affected by Hurricane Harvey. Assistance will be provided to homeowners who are located in a floodplain or reside in a repetitive flood area and who agree to relocate to outside the floodplain or a location of reduced flood risk. These activities will meet low to moderate income national objective.

Environmental Assessment: UNDERWAY

Activity Attributes: None



Grantee Activity Number: LBAP_SMID_LMB_20-066-011-

C074 WallerCounty

Activity Title: Buyout Program

Activity Type:

Acquisition - buyout of residential properties

Project Number:

0007

Projected Start Date:

11/20/2019

Project Draw Block by HUD:

Not Blocked

Activity Draw Block by HUD:

Not Blocked

Block Drawdown By Grantee:

Not Blocked

National Objective:

Low/Mod: Benefit to low- and moderate-income persons/families

Activity Status:

Under Way

Project Title:

Local Buyout/Acquisition Program

Projected End Date:

11/30/2022

Project Draw Block Date by HUD:

08/18/2024 by Denise Hall

Activity Draw Block Date by HUD:

08/18/2024 by Denise Hall

Total Budget:

Grant Number Total Budget Most Impacted and Distressed Budget

B-17-DM-48-0001 \$ 1,451,057.29 \$ 0.00
B-18-DP-48-0001 \$ 0.00 \$ 0.00

Total: \$ 1,451,057.29 \$ 0.00

Other Funds: \$ 0.00

Total: \$ 1,451,057.29

Benefit Report Type:

Direct (Households)

Proposed Beneficiaries	Total	Low	Mod	Low/Mod%
# Renter Households				0.0
# Owner Households	10		10	100.00
# of Households	10		10	100.00

Proposed Accomplishments
of Singlefamily Units

Total

of Multifamily Units

of Housing Units 10



Activity funds eligible for DREF (Ike Only)

Total acquisition compensation to owners

of Parcels acquired voluntarily

of Parcels acquired by admin settlement

of Parcels acquired by condemnation

of Properties

Proposed budgets for organizations carrying out Activity:

Responsible OrganizationOrganization TypeProposed BudgetWaller CountyUnknown\$ 1,451,057.29

Location Description:

Activities shall take place in Waller County. Zip Codes 77355, 77423, 77445, 77446, 77447, 77466, 77484 and 77493.

Activity Description:

Environmental Reviews:

Waller County will provide a buyout program for residential dwellings affected by Hurricane Harvey. Assistance will be provided to homeowners who are located in a floodplain or reside in a repetitive flood area and who agree to relocate to outside the floodplain or a location of reduced flood risk. These activities will meet low to moderate income national objective.

Environmental Assessment: UNDERWAY

Activity Attributes: None

Activity Supporting Documents: None

None



Grantee Activity Number: LBAP_SMID_LMB_20-066-012-

C094 CaldwellCounty

Activity Title: Buyout Program

Activity Type:

Acquisition - buyout of residential properties

Project Number:

0007

Projected Start Date:

11/22/2019

Project Draw Block by HUD:

Not Blocked

Activity Draw Block by HUD:

Not Blocked

Block Drawdown By Grantee:

Not Blocked

National Objective:

Low/Mod: Benefit to low- and moderate-income persons/families

Activity Status:

Under Way

Project Title:

Local Buyout/Acquisition Program

Projected End Date:

11/30/2022

Project Draw Block Date by HUD:

08/18/2024 by Denise Hall

Activity Draw Block Date by HUD:

08/18/2024 by Denise Hall

Total Budget:

Grant Number Total Budget Most Impacted and Distressed Budget

B-17-DM-48-0001 \$ 950,850.25 \$ 0.00
B-18-DP-48-0001 \$ 0.00 \$ 0.00

Total: \$ 950,850.25 \$ 0.00

Other Funds: \$ 0.00

Total: \$ 950,850.25

Benefit Report Type:

Direct (Households)

Proposed BeneficiariesTotalLowModLow/Mod%# Owner Households55100.00

of Households 5 5 100.00

Proposed Accomplishments Total

of Singlefamily Units 5
of Housing Units 5

Activity funds eligible for DREF (Ike Only)



of Parcels acquired voluntarily
of Parcels acquired by admin settlement

of Parcels acquired by condemnation

of Properties

Proposed budgets for organizations carrying out Activity:

Responsible OrganizationOrganization TypeProposed BudgetCaldwell, County ofLocal Government\$ 950,850.25

Location Description:

Activities shall take place in Caldwell County. Zip Codes 78610, 78616, 78622, 78632, 78640, 78644, 78648, 78655, 78656, 78611, 78662 and 78953.

Activity Description:

Activity Attributes:

Caldwell County will provide a buyout program for residential dwellings affected by Hurricane Harvey. Assistance will be provided to homeowners who are located in a floodplain or reside in a repetitive flood area and who agree to relocate to outside the floodplain or a location of reduced flood risk. These activities will meet low to moderate income national objective.

Environmental Assessment: UNDERWAY

Environmental Reviews: None

Activity Supporting Documents: None

None



Grantee Activity Number: LBAP SMID LMB 20-066-014-C106 LeeCounty

Activity Title: Buyout Program

Activity Type:

Acquisition - buyout of residential properties

Project Number:

0007

Projected Start Date:

12/12/2019

Project Draw Block by HUD:

Not Blocked

Activity Draw Block by HUD:

Not Blocked

Block Drawdown By Grantee:

Not Blocked

National Objective:

Low/Mod: Benefit to low- and moderate-income persons/families

Activity Status:

Under Way

Project Title:

Local Buyout/Acquisition Program

Projected End Date:

11/30/2022

Project Draw Block Date by HUD:

08/18/2024 by Denise Hall

Activity Draw Block Date by HUD:

08/18/2024 by Denise Hall

Total Budget:

Grant Number Total Budget Most Impacted and Distressed Budget

B-17-DM-48-0001 \$ 901,000.00 \$ 0.00 B-18-DP-48-0001 \$ 0.00 \$ 0.00

\$ 901,000.00 Total: \$ 0.00

Other Funds: \$ 0.00

Total: \$ 901,000.00

Benefit Report Type:

Direct (Households)

Proposed Beneficiaries Total Mod Low Low/Mod% # Owner Households 5 5 100.00

of Households 5 5 **Proposed Accomplishments Total**

of Singlefamily Units # of Housing Units

Activity funds eligible for DREF (Ike Only)

Total acquisition compensation to owners

of Parcels acquired voluntarily

5 5



100.00

of Parcels acquired by admin settlement
of Parcels acquired by condemnation
of Properties

Proposed budgets for organizations carrying out Activity:

Responsible Organization Organization Proposed Budget

Lee, County of Local Government \$ 901,000.00

Location Description:

Activities shall take place in Lee County. Zip Codes 76578, 77853, 78621, 78659, 78942, 78946, 78947 and 78948.

Activity Description:

Lee County will provide a buyout program for residential dwellings affected by Hurricane Harvey. Assistance will be provided to homeowners who are located in a floodplain or reside in a repetitive flood area and who agree to relocate to outside the floodplain or a location of reduced flood risk. These activities will meet low to moderate income national objective.

Environmental Assessment: UNDERWAY

Environmental Reviews: None

Activity Attributes: None



Grantee Activity Number: LBAP_SMID_LMB_20-066-016-

C112_TylerCounty

Activity Title: Buyout Program

Activity Type:

Acquisition - buyout of residential properties

Project Number:

0007

Projected Start Date:

11/26/2019

Project Draw Block by HUD:

Not Blocked

Activity Draw Block by HUD:

Not Blocked

Block Drawdown By Grantee:

Not Blocked

National Objective:

Low/Mod: Benefit to low- and moderate-income persons/families

Activity Status:

Under Way

Project Title:

Local Buyout/Acquisition Program

Projected End Date:

11/30/2022

Project Draw Block Date by HUD:

08/18/2024 by Denise Hall

Activity Draw Block Date by HUD:

08/18/2024 by Denise Hall

Total Budget:

Grant Number Total Budget Most Impacted and Distressed Budget

B-17-DM-48-0001 \$ 2,476,276.05 \$ 0.00
B-18-DP-48-0001 \$ 0.00 \$ 0.00

Total: \$ 2,476,276.05 \$ 0.00

Other Funds: \$ 0.00

Total: \$ 2,476,276.05

Benefit Report Type:

Direct (Households)

 Proposed Beneficiaries
 Total
 Low
 Mod
 Low/Mod%

 # Owner Households
 27
 27
 100.00

 # of Households
 27
 27
 100.00

Proposed Accomplishments
of Singlefamily Units

27

of Housing Units 27

Activity funds eligible for DREF (Ike Only)



of Parcels acquired voluntarily
of Parcels acquired by admin settlement
of Parcels acquired by condemnation

Proposed budgets for organizations carrying out Activity:

Responsible OrganizationOrganization TypeProposed BudgetTyler CountyUnknown\$ 2,476,276.05

Location Description:

of Properties

Activities shall take place in Tyler County. Zip Codes 75936, 75938, 75942, 75979, 77616, 77624, 77656, 77660, 77663 and 77664.

Activity Description:

Environmental Reviews:

Tyler County will provide a buyout program for residential dwellings affected by Hurricane Harvey. Assistance will be provided to homeowners who are located in a floodplain or reside in a repetitive flood area and who agree to relocate to outside the floodplain or a location of reduced flood risk. These activities will meet low to moderate income national objective.

Environmental Assessment: UNDERWAY

Activity Attributes: None

Activity Supporting Documents: None

None



Grantee Activity Number: LBAP SMID LMB 20-066-018-

C125 PolkCounty

Activity Title: Buyout Program

Activity Type:

Acquisition - buyout of residential properties

Project Number:

0007

Projected Start Date:

12/17/2019

Project Draw Block by HUD:

Not Blocked

Activity Draw Block by HUD:

Not Blocked

Block Drawdown By Grantee:

Not Blocked

National Objective:

Low/Mod: Benefit to low- and moderate-income persons/families

Activity Status:

Under Way

Project Title:

Local Buyout/Acquisition Program

Projected End Date:

11/30/2022

Project Draw Block Date by HUD:

08/18/2024 by Denise Hall

Activity Draw Block Date by HUD:

08/18/2024 by Denise Hall

Total Budget:

Grant Number Most Impacted and Distressed Budget Total Budget

B-17-DM-48-0001 \$ 3,323,510.40 \$ 0.00 B-18-DP-48-0001 \$ 0.00 \$ 0.00

Total: \$ 3,323,510.40

Other Funds: \$ 0.00

Total: \$ 3,323,510.40

Benefit Report Type:

Direct (Households)

Proposed Beneficiaries Total Mod Low/Mod% Low # Owner Households 35 35 100.00

\$ 0.00

of Households 35 100.00 35

Proposed Accomplishments Total

of Singlefamily Units 35 # of Housing Units 35

Activity funds eligible for DREF (Ike Only)



of Parcels acquired voluntarily
of Parcels acquired by admin settlement
of Parcels acquired by condemnation

of Properties

Proposed budgets for organizations carrying out Activity:

Responsible OrganizationOrganization TypeProposed BudgetPolk CountyUnknown\$ 3,323,510.40

Location Description:

Activities shall take place in Polk County. Zip Codes 75934, 75939, 75960, 77326, 77332, 77335, 77350, 77351, 77360 and 77399.

Activity Description:

Activity Attributes:

Polk County will provide a buyout program for residential dwellings affected by Hurricane Harvey. Assistance will be provided to homeowners who are located in a floodplain or reside in a repetitive flood area and who agree to relocate to outside the floodplain or a location of reduced flood risk. These activities will meet low to moderate income national objective.

Environmental Assessment: UNDERWAY

Environmental Reviews: None

Activity Supporting Documents: None

None



Grantee Activity Number: LBAP_SMID_LMB_20-066-026-

C215 MilamCounty

Activity Title: Buyout Program

Activity Type:

Acquisition - buyout of residential properties

Project Number:

0007

Projected Start Date:

02/05/2020

Project Draw Block by HUD:

Not Blocked

Activity Draw Block by HUD:

Not Blocked

Block Drawdown By Grantee:

Not Blocked

National Objective:

Low/Mod: Benefit to low- and moderate-income persons/families

Activity Status:

Under Way

Project Title:

Local Buyout/Acquisition Program

Projected End Date:

04/30/2022

Project Draw Block Date by HUD:

08/18/2024 by Denise Hall

Activity Draw Block Date by HUD:

08/18/2024 by Denise Hall

Total Budget:

Grant Number Total Budget Most Impacted and Distressed Budget

B-17-DM-48-0001 \$ 827,771.00 \$ 0.00
B-18-DP-48-0001 \$ 0.00 \$ 0.00

Total: \$ 827,771.00 \$ 0.00

Other Funds: \$ 0.00

Total: \$827,771.00

Benefit Report Type:

Direct (Households)

Proposed BeneficiariesTotalLowModLow/Mod%# Owner Households8100.00

of Households 8 8 100.00

Proposed Accomplishments Total

of Singlefamily Units 8
of Housing Units 8

Activity funds eligible for DREF (Ike Only)



of Parcels acquired voluntarily

of Parcels acquired by admin settlement

of Parcels acquired by condemnation

of Properties

Proposed budgets for organizations carrying out Activity:

Responsible OrganizationOrganization TypeProposed BudgetMilam CountyUnknown\$ 827,771.00

Location Description:

Activities shall take place in Milam County. Zip Codes 76511, 76518, 76519, 76520, 76523, 76556, 76557, 76567, 76578 and 77857.

Activity Description:

Activity Attributes:

Milam County will provide a buyout program for residential dwellings affected by Hurricane Harvey. Assistance will be provided to homeowners who are located in a floodplain or reside in a repetitive flood area and who agree to relocate to outside the floodplain or a location of reduced flood risk. These activities will meet low to moderate income national objective.

Environmental Assessment: UNDERWAY

Environmental Reviews: None

Activity Supporting Documents: None

None



Grantee Activity Number: LBAP SMID LMB 20-066-027-

C220 GoliadCounty

Activity Title: Buyout Program

Activity Type:

Acquisition - buyout of residential properties

Project Number:

0007

Projected Start Date:

01/23/2020

Project Draw Block by HUD:

Not Blocked

Activity Draw Block by HUD:

Not Blocked

Block Drawdown By Grantee:

Not Blocked

National Objective:

Low/Mod: Benefit to low- and moderate-income persons/families

Activity Status:

Under Way

Project Title:

Local Buyout/Acquisition Program

Projected End Date:

04/30/2022

Project Draw Block Date by HUD:

08/18/2024 by Denise Hall

Activity Draw Block Date by HUD:

08/18/2024 by Denise Hall

Total Budget:

Grant Number Total Budget Most Impacted and Distressed Budget

B-17-DM-48-0001 \$ 1,180,596.96 \$ 0.00
B-18-DP-48-0001 \$ 0.00 \$ 0.00

Total: \$ 1,180,596.96 \$ 0.00

Other Funds: \$ 0.00

Total: \$ 1,180,596.96

Benefit Report Type:

Direct (Households)

Proposed BeneficiariesTotalLowModLow/Mod%# Owner Households55100.00

of Households 5 5 100.00

Proposed Accomplishments Total

of Singlefamily Units 5
of Housing Units 5

Activity funds eligible for DREF (Ike Only)



of Parcels acquired voluntarily

of Parcels acquired by admin settlement

of Parcels acquired by condemnation

of Properties

Proposed budgets for organizations carrying out Activity:

Responsible OrganizationOrganization TypeProposed BudgetGoliad, County ofLocal Government\$ 1,180,596.96

Location Description:

Activities shall take place in Goliad County. Zip Codes 77905, 77960, 77963, 77993 and 78107.

Activity Description:

Goliad County will provide a buyout program for residential dwellings affected by Hurricane Harvey. Assistance will be provided to homeowners who are located in a floodplain or reside in a repetitive flood area and who agree to relocate to outside the floodplain or a location of reduced flood risk. These activities will meet low to moderate income national objective.

Environmental Assessment: UNDERWAY

Environmental Reviews: None

Activity Attributes: None



Grantee Activity Number: LBAP_SMID_LMB_20-066-028-

C222 BastropCounty

Activity Title: Buyout Program

Activity Type:

Acquisition - buyout of residential properties

Project Number:

0007

Projected Start Date:

02/05/2020

Project Draw Block by HUD:

Not Blocked

Activity Draw Block by HUD:

Not Blocked

Block Drawdown By Grantee:

Not Blocked

National Objective:

Low/Mod: Benefit to low- and moderate-income persons/families

Activity Status:

Under Way

Project Title:

Local Buyout/Acquisition Program

Projected End Date:

04/30/2022

Project Draw Block Date by HUD:

08/18/2024 by Denise Hall

Activity Draw Block Date by HUD:

08/18/2024 by Denise Hall

Total Budget:

Grant Number Total Budget Most Impacted and Distressed Budget

B-17-DM-48-0001 \$ 1,482,103.21 \$ 0.00
B-18-DP-48-0001 \$ 0.00 \$ 0.00

Total: \$ 1,482,103.21 \$ 0.00

Other Funds: \$ 0.00

Total: \$ 1,482,103.21

Benefit Report Type:

Direct (Households)

Proposed Beneficiaries

Total

Low Mod

Low/Mod%

Owner Households

8 100.00

of Households 8 8 100.00

Proposed Accomplishments Total

of Singlefamily Units 8
of Housing Units 8

Activity funds eligible for DREF (Ike Only)



of Parcels acquired voluntarily
of Parcels acquired by admin settlement

of Parcels acquired by condemnation

of Properties

Proposed budgets for organizations carrying out Activity:

Responsible OrganizationOrganization TypeProposed BudgetBastrop CountyLocal Government\$ 1,482,103.21

Location Description:

Activities shall take place in Bastrop County. Zip Codes 78602, 78612, 78616, 78617, 78621, 78650, 78653, 78659, 78662, 78941, 78953 and 78957.

Activity Description:

Bastrop County will provide a buyout program for residential dwellings affected by Hurricane Harvey. Assistance will be provided to homeowners who are located in a floodplain or reside in a repetitive flood area and who agree to relocate to outside the floodplain or a location of reduced flood risk. These activities will meet low to moderate income national objective.

Environmental Assessment: UNDERWAY

Environmental Reviews: None

Activity Attributes: None



Grantee Activity Number: LBAP_SMID_LMB_20-066-032-

C226 KarnesCounty

Activity Title: Buyout Program

Activity Type:

Acquisition - buyout of residential properties

Project Number:

0007

Projected Start Date:

02/14/2020

Project Draw Block by HUD:

Not Blocked

Activity Draw Block by HUD:

Not Blocked

Block Drawdown By Grantee:

Not Blocked

National Objective:

Low/Mod: Benefit to low- and moderate-income persons/families

Activity Status:

Under Way

Project Title:

Local Buyout/Acquisition Program

Projected End Date:

04/30/2022

Project Draw Block Date by HUD:

08/18/2024 by Denise Hall

Activity Draw Block Date by HUD:

08/18/2024 by Denise Hall

Total Budget:

Grant Number Total Budget Most Impacted and Distressed Budget

B-17-DM-48-0001 \$ 1,094,872.11 \$ 0.00
B-18-DP-48-0001 \$ 0.00 \$ 0.00

Total: \$ 1,094,872.11 \$ 0.00

Other Funds: \$ 0.00

Total: \$ 1,094,872.11

Benefit Report Type:

Direct (Households)

Proposed BeneficiariesTotalLowModLow/Mod%# Owner Households9100.00

of Households 9 9 100.00

Proposed Accomplishments
of Singlefamily Units

5

Total

of Housing Units 9

Activity funds eligible for DREF (Ike Only)

Total acquisition compensation to owners



of Parcels acquired voluntarily
of Parcels acquired by admin settlement

of Parcels acquired by condemnation

of Properties

Proposed budgets for organizations carrying out Activity:

None

None

Responsible OrganizationOrganization TypeProposed BudgetKarnes, County ofLocal Government\$ 1,094,872.11

Location Description:

Activities shall take place in Karnes County. Zip Codes 78111, 78113, 78116 - 78119, 78144 and 78151.

Activity Description:

Environmental Reviews:

Activity Attributes:

Karnes County will provide a buyout program for residential dwellings affected by Hurricane Harvey. Assistance will be provided to homeowners who are located in a floodplain or reside in a repetitive flood area and who agree to relocate to outside the floodplain or a location of reduced flood risk. These activities will meet low to moderate income national objective.

Environmental Assessment: UNDERWAY



Grantee Activity Number: LBAP_SMID_LMH_20-066-003-

B966 GrimesCounty DPA

Activity Title: Buyout Program - Down-Payment Assistance

Activity Type:

Homeownership Assistance to low- and moderate-income

Project Number:

0007

Projected Start Date:

11/06/2019

Project Draw Block by HUD:

Not Blocked

Activity Draw Block by HUD:

Not Blocked

Block Drawdown By Grantee:

Not Blocked

National Objective:

Low/Mod: Benefit to low- and moderate-income persons/families

Activity Status:

Under Way

Project Title:

Local Buyout/Acquisition Program

Projected End Date:

10/31/2022

Project Draw Block Date by HUD:

08/18/2024 by Denise Hall

Activity Draw Block Date by HUD:

08/18/2024 by Denise Hall

Total Budget:

Grant Number Total Budget Most Impacted and Distressed Budget

B-17-DM-48-0001 \$ 105,562.44 \$ 0.00
B-18-DP-48-0001 \$ 0.00 \$ 0.00

Total: \$ 105,562.44 \$ 0.00

Other Funds: \$ 0.00

Total: \$ 105,562.44

Benefit Report Type:

Direct (Households)

 Proposed Beneficiaries
 Total
 Low
 Mod
 Low/Mod%

 # Owner Households
 17
 17
 100.00

 # of Households
 17
 17
 100.00

Proposed AccomplishmentsTotal# of Singlefamily Units17# of Housing Units17



Proposed budgets for organizations carrying out Activity:

Grimes County Local Government \$ 105,562.44

Location Description:

Activities shall take place in Grimes County. Zip Codes 77363, 77381, 77484, 77830, 77831, 77861, 77868, 77873, 77875 and 77876.

Activity Description:

Grimes County will provide a buyout program for residential dwellings affected by Hurricane Harvey. Assistance will be provided to homeowners who are located in a floodplain or reside in a repetitive flood area and who agree to relocate to outside the floodplain or a location of reduced flood risk. These activities will meet low to moderate income national objective.

Environmental Assessment: UNDERWAY

Environmental Reviews: None

Activity Attributes: None



Grantee Activity Number: LBAP SMID LMH 20-066-003-

B966_GrimesCounty_RA

Activity Title: Buyout Program - Relocation Assistance

Activity Type:

Relocation payments and assistance

Project Number:

0007

Projected Start Date:

11/06/2019

Project Draw Block by HUD:

Not Blocked

Activity Draw Block by HUD:

Not Blocked

Block Drawdown By Grantee:

Not Blocked

National Objective:

Low/Mod: Benefit to low- and moderate-income persons/families

Activity Status:

Under Way

Project Title:

Local Buyout/Acquisition Program

Projected End Date:

10/31/2021

Project Draw Block Date by HUD:

08/18/2024 by Denise Hall

Activity Draw Block Date by HUD:

08/18/2024 by Denise Hall

Total Budget:

Grant Number Total Budget Most Impacted and Distressed Budget

B-17-DM-48-0001 \$ 175,103.58 \$ 0.00
B-18-DP-48-0001 \$ 0.00 \$ 0.00

Total: \$ 175,103.58 \$ 0.00

Other Funds: \$ 0.00

Total: \$ 175,103.58

Benefit Report Type:

Direct (Households)

 Proposed Beneficiaries
 Total
 Low
 Mod
 Low/Mod%

 # Owner Households
 17
 17
 100.00

 # of Households
 17
 17
 100.00

Proposed budgets for organizations carrying out Activity:

Responsible Organization Organization Proposed Budget



Grimes County Local Government \$ 175,103.58

Location Description:

Activities shall take place in Grimes County. Zip Codes 77363, 77381, 77484, 77830, 77831, 77861, 77868, 77873, 77875 and 77876.

Activity Description:

Grimes County will provide a buyout program for residential dwellings affected by Hurricane Harvey. Assistance will be provided to homeowners who are located in a floodplain or reside in a repetitive flood area and who agree to relocate to outside the floodplain or a location of reduced flood risk. These activities will meet low to moderate income national objective.

Environmental Assessment: UNDERWAY

Environmental Reviews: None

Activity Attributes: None



Grantee Activity Number: LBAP SMID LMH 20-066-012-

C094 CaldwellCounty

Activity Title: Buyout Program - Relocation Assistance

Activity Type:

Relocation payments and assistance

Project Number:

0007

Projected Start Date:

11/22/2019

Project Draw Block by HUD:

Not Blocked

Activity Draw Block by HUD:

Not Blocked

Block Drawdown By Grantee:

Not Blocked

National Objective:

Low/Mod: Benefit to low- and moderate-income persons/families

Activity Status:

Under Way

Project Title:

Local Buyout/Acquisition Program

Projected End Date:

11/30/2022

Project Draw Block Date by HUD:

08/18/2024 by Denise Hall

Activity Draw Block Date by HUD:

08/18/2024 by Denise Hall

Total Budget:

Grant Number Total Budget Most Impacted and Distressed Budget

B-17-DM-48-0001 \$ 50,044.75 \$ 0.00
B-18-DP-48-0001 \$ 0.00 \$ 0.00

Total: \$ 50,044.75 \$ 0.00

Other Funds: \$ 0.00

Total: \$ 50,044.75

Benefit Report Type:

Direct (Households)

 Proposed Beneficiaries
 Total
 Low
 Mod
 Low/Mod%

 # Owner Households
 5
 5
 100.00

 # of Households
 5
 5
 100.00

Proposed budgets for organizations carrying out Activity:

Responsible Organization Organization Proposed Budget



Caldwell, County of Local Government \$50,044.75

Location Description:

Activities shall take place in Caldwell County. Zip Codes 78610, 78616, 78622, 78632, 78640, 78644, 78648, 78655, 78656, 78611, 78662 and 78953.

Activity Description:

Caldwell County will provide a buyout program for residential dwellings affected by Hurricane Harvey. Assistance will be provided to homeowners who are located in a floodplain or reside in a repetitive flood area and who agree to relocate to outside the floodplain or a location of reduced flood risk. These activities will meet low to moderate income national objective.

Environmental Assessment: UNDERWAY

Environmental Reviews: None

Activity Attributes: None



Grantee Activity Number: LBAP_SMID_LMH_20-066-014-

C106_LeeCounty_RA

Activity Title: Buyout Program - Relocation Assistance

Activity Type:

Relocation payments and assistance

Project Number:

0007

Projected Start Date:

12/12/2019

Project Draw Block by HUD:

Not Blocked

Activity Draw Block by HUD:

Not Blocked

Block Drawdown By Grantee:

Not Blocked

National Objective:

Low/Mod: Benefit to low- and moderate-income persons/families

Activity Status:

Under Way

Project Title:

Local Buyout/Acquisition Program

Projected End Date:

11/30/2022

Project Draw Block Date by HUD:

08/18/2024 by Denise Hall

Activity Draw Block Date by HUD:

08/18/2024 by Denise Hall

Total Budget:

Grant Number Total Budget Most Impacted and Distressed Budget

B-17-DM-48-0001 \$ 99,000.00 \$ 0.00 B-18-DP-48-0001 \$ 0.00 \$ 0.00 Total: \$ 99,000.00 \$ 0.00

Other Funds: \$ 0.00

Total: \$ 99,000.00

Benefit Report Type:

Direct (Households)

 Proposed Beneficiaries
 Total
 Low
 Mod
 Low/Mod%

 # Owner Households
 5
 5
 100.00

 # of Households
 5
 5
 100.00

Proposed budgets for organizations carrying out Activity:

Responsible Organization Organization Proposed Budget



Lee, County of Local Government \$99,000.00

Location Description:

Activities shall take place in Lee County. Zip Codes 76578, 77853, 78621, 78659, 78942, 78946, 78947 and 78948.

Activity Description:

Lee County will provide a buyout program for residential dwellings affected by Hurricane Harvey. Assistance will be provided to homeowners who are located in a floodplain or reside in a repetitive flood area and who agree to relocate to outside the floodplain or a location of reduced flood risk. These activities will meet low to moderate income national objective.

Environmental Assessment: UNDERWAY

Environmental Reviews: None

Activity Attributes: None



Grantee Activity Number: LBAP SMID LMH 20-066-027-

C220 GoliadCounty RA

Activity Title: Buyout Program - Relocation Assistance

Activity Type:

Relocation payments and assistance

Project Number:

0007

Projected Start Date:

01/23/2020

Project Draw Block by HUD:

Not Blocked

Activity Draw Block by HUD:

Not Blocked

Block Drawdown By Grantee:

Not Blocked

National Objective:

Low/Mod: Benefit to low- and moderate-income persons/families

Activity Status:

Under Way

Project Title:

Local Buyout/Acquisition Program

Projected End Date:

04/30/2022

Project Draw Block Date by HUD:

08/18/2024 by Denise Hall

Activity Draw Block Date by HUD:

08/18/2024 by Denise Hall

Total Budget:

Grant Number Total Budget Most Impacted and Distressed Budget

B-17-DM-48-0001 \$ 138,689.20 \$ 0.00
B-18-DP-48-0001 \$ 0.00 \$ 0.00

Total: \$ 138,689.20 \$ 0.00

Other Funds: \$ 0.00

Total: \$ 138,689.20

Benefit Report Type:

Direct (Households)

 Proposed Beneficiaries
 Total
 Low
 Mod
 Low/Mod%

 # Owner Households
 5
 5
 100.00

 # of Households
 5
 5
 100.00

Proposed budgets for organizations carrying out Activity:

Responsible Organization Organization Proposed Budget



Goliad, County of Local Government \$138,689.20

Location Description:

Activities shall take place in Goliad County. Zip Codes 77905, 77960, 77963, 77993 and 78107.

Activity Description:

Goliad County will provide a buyout program for residential dwellings affected by Hurricane Harvey. Assistance will be provided to homeowners who are located in a floodplain or reside in a repetitive flood area and who agree to relocate to outside the floodplain or a location of reduced flood risk. These activities will meet low to moderate income national objective.

Environmental Assessment: UNDERWAY

Environmental Reviews: None

Activity Attributes: None



Grantee Activity Number: LBAP_SMID_LMH_20-066-032-

C226 KarnesCounty

Activity Title: Buyout Program - Relocation Assistance

Activity Type:

Relocation payments and assistance

Project Number:

0007

Projected Start Date:

02/14/2020

Project Draw Block by HUD:

Not Blocked

Activity Draw Block by HUD:

Not Blocked

Block Drawdown By Grantee:

Not Blocked

National Objective:

Low/Mod: Benefit to low- and moderate-income persons/families

Activity Status:

Under Way

Project Title:

Local Buyout/Acquisition Program

Projected End Date:

04/30/2022

Project Draw Block Date by HUD:

08/18/2024 by Denise Hall

Activity Draw Block Date by HUD:

08/18/2024 by Denise Hall

Total Budget:

Grant Number Total Budget Most Impacted and Distressed Budget

B-17-DM-48-0001 \$ 198,502.86 \$ 0.00
B-18-DP-48-0001 \$ 0.00 \$ 0.00

Total: \$ 198,502.86 \$ 0.00

Other Funds: \$ 0.00

Total: \$ 198,502.86

Benefit Report Type:

Direct (Households)

Proposed BeneficiariesTotalLowModLow/Mod%# Owner Households99100.00# of Households99100.00

Proposed budgets for organizations carrying out Activity:

Responsible Organization Organization Proposed Budget



Karnes, County of Local Government \$ 198,502.86

Location Description:

Activities shall take place in Karnes County. Zip Codes 78111, 78113, 78116 - 78119, 78144 and 78151.

Activity Description:

Karnes County will provide a buyout program for residential dwellings affected by Hurricane Harvey. Assistance will be provided to homeowners who are located in a floodplain or reside in a repetitive flood area and who agree to relocate to outside the floodplain or a location of reduced flood risk. These activities will meet low to moderate income national objective.

Environmental Assessment: UNDERWAY

Environmental Reviews: None

Activity Attributes: None



Grantee Activity Number: LBAP_SMID_LMH_20-066-033-

C229 GonzalesCounty

Activity Title: Buyout Program - Relocation Assistance

Activity Type:

Relocation payments and assistance

Project Number:

0007

Projected Start Date:

02/05/2020

Project Draw Block by HUD:

Not Blocked

Activity Draw Block by HUD:

Not Blocked

Block Drawdown By Grantee:

Not Blocked

National Objective:

Low/Mod: Benefit to low- and moderate-income persons/families

Activity Status:

Under Way

Project Title:

Local Buyout/Acquisition Program

Projected End Date:

04/30/2022

Project Draw Block Date by HUD:

08/18/2024 by Denise Hall

Activity Draw Block Date by HUD:

08/18/2024 by Denise Hall

Total Budget:

Grant Number Total Budget Most Impacted and Distressed Budget

B-17-DM-48-0001 \$ 83,033.99 \$ 0.00 B-18-DP-48-0001 \$ 0.00 \$ 0.00 Total: \$ 83,033.99 \$ 0.00

Other Funds: \$ 0.00

Total: \$83,033.99

Benefit Report Type:

Direct (Households)

Proposed Beneficiaries	Total	Low	Mod	Low/Mod%
# Renter Households				0.0
# Owner Households	5		5	100.00
# of Households	5		5	100.00



Proposed budgets for organizations carrying out Activity:

None

Responsible Organization

Organization Type

Proposed Budget

Gonzales County

Local Government

\$83,033.99

Location Description:

Activities shall take place in Gonzales County. Zip Codes 78122, 78140, 78159, 78604, 78614, 78629, 78632, 78658, 78677 and 78959.

Activity Description:

Environmental Reviews:

Gonzales County will provide an buyout program for residential dwellings affected by Hurricane Harvey. Assistance will be provided to homeowners who are located in a floodplain or reside in a repetitive flood area and who agree to relocate to outside the floodplain or a location of reduced flood risk. These activities will meet low to moderate income national objective.

Environmental Assessment: UNDERWAY

Activity Attributes: None



Grantee Activity Number: LBAP_SMID_LMHI_20-066-002-

B957 AustinCounty

Activity Title: Buyout Program - Housing Incentives

Activity Type:

Housing incentives to encourage resettlement

Project Number:

0007

Projected Start Date:

11/04/2019

Project Draw Block by HUD:

Not Blocked

Activity Draw Block by HUD:

Not Blocked

Block Drawdown By Grantee:

Not Blocked

National Objective:

Low/Mod: Benefit to low- and moderate-income persons/families

Activity Status:

Under Way

Project Title:

Local Buyout/Acquisition Program

Projected End Date:

10/31/2022

Project Draw Block Date by HUD:

08/18/2024 by Denise Hall

Activity Draw Block Date by HUD:

08/18/2024 by Denise Hall

Total Budget:

Grant Number Total Budget Most Impacted and Distressed Budget

B-17-DM-48-0001 \$ 150,616.37 \$ 0.00
B-18-DP-48-0001 \$ 0.00 \$ 0.00

Total: \$ 150,616.37 \$ 0.00

Other Funds: \$ 0.00

Total: \$ 150,616.37

Benefit Report Type:

Direct (Households)

Proposed Beneficiaries	Total	Low	Mod	Low/Mod%
# Renter Households				0.0
# Owner Households	14		14	100.00
# of Households	14		14	100.00

Proposed Accomplishments
of Singlefamily Units

14

of Multifamily Units

of Housing Units 14



Proposed budgets for organizations carrying out Activity:

Responsible Organization

Organization Type

Proposed Budget

Austin County

Local Government

\$ 150,616.37

Location Description:

Activities shall take place in Austin County. Zip Codes 77418, 77452, 77473, 77474, 77485,78931, 78933, 78944 and 78950.

Activity Description:

Austin County will provide a buyout program for residential dwellings affected by Hurricane Harvey. Assistance will be provided to homeowners who are located in a floodplain or reside in a repetitive flood area and who agree to relocate to outside the floodplain or a location of reduced flood risk. These activities will meet low to moderate income national objective.

Environmental Assessment: UNDERWAY

Environmental Reviews: None

Activity Attributes: None



Grantee Activity Number: LBAP SMID LMHI 20-066-011-

C074 WallerCounty

Activity Title: Buyout Program - Housing Incentives

Activity Type:

Housing incentives to encourage resettlement

Project Number:

0007

Projected Start Date:

11/20/2019

Project Draw Block by HUD:

Not Blocked

Activity Draw Block by HUD:

Not Blocked

Block Drawdown By Grantee:

Not Blocked

National Objective:

Low/Mod: Benefit to low- and moderate-income persons/families

Activity Status:

Under Way

Project Title:

Local Buyout/Acquisition Program

Projected End Date:

11/30/2022

Project Draw Block Date by HUD:

08/18/2024 by Denise Hall

Activity Draw Block Date by HUD:

08/18/2024 by Denise Hall

Total Budget:

Grant Number Total Budget Most Impacted and Distressed Budget

B-17-DM-48-0001 \$ 182,406.72 \$ 0.00
B-18-DP-48-0001 \$ 0.00 \$ 0.00

Total: \$ 182,406.72 \$ 0.00

Other Funds: \$ 0.00

Total: \$ 182,406.72

Benefit Report Type:

Direct (Households)

Proposed Beneficiaries	Total	Low	Mod	Low/Mod%
# Renter Households				0.0
# Owner Households	10		10	100.00
# of Households	10		10	100.00

Proposed Accomplishments
of Singlefamily Units

10

of Multifamily Units

of Housing Units 10



Proposed budgets for organizations carrying out Activity:

Responsible Organization Organization Type Proposed Budget Waller County Unknown \$ 182,406.72

Location Description:

Activities shall take place in Waller County. Zip Codes 77355, 77423, 77445, 77446, 77447, 77466, 77484 and 77493.

Activity Description:

Waller County will provide a buyout program for residential dwellings affected by Hurricane Harvey. Assistance will be provided to homeowners who are located in a floodplain or reside in a repetitive flood area and who agree to relocate to outside the floodplain or a location of reduced flood risk. These activities will meet low to moderate income national objective.

Activity Attributes: N	one
Activity Supporting Documents:	None

None



Grantee Activity Number: LBAP_SMID_LMHI_20-066-026-

C215 MilamCounty

Activity Title: Buyout Program - Housing Incentives

Activity Type:

Housing incentives to encourage resettlement

Project Number:

0007

Projected Start Date:

02/05/2020

Project Draw Block by HUD:

Not Blocked

Activity Draw Block by HUD:

Not Blocked

Block Drawdown By Grantee:

Not Blocked

National Objective:

Low/Mod: Benefit to low- and moderate-income persons/families

Activity Status:

Under Way

Project Title:

Local Buyout/Acquisition Program

Projected End Date:

04/30/2022

Project Draw Block Date by HUD:

08/18/2024 by Denise Hall

Activity Draw Block Date by HUD:

08/18/2024 by Denise Hall

Total Budget:

Grant Number Total Budget Most Impacted and Distressed Budget

B-17-DM-48-0001 \$ 163,625.00 \$ 0.00
B-18-DP-48-0001 \$ 0.00 \$ 0.00

Total: \$ 163,625.00 \$ 0.00

Other Funds: \$ 0.00

Total: \$ 163,625.00

Benefit Report Type:

Direct (Households)

Proposed Beneficiaries	Total	Low	Mod	Low/Mod%
# Renter Households				0.0
# Owner Households	8		8	100.00
# of Households	8		8	100.00

Proposed Accomplishments
of Singlefamily Units

8

of Multifamily Units

of Housing Units 8



Proposed budgets for organizations carrying out Activity:

Responsible OrganizationOrganization TypeProposed BudgetMilam CountyUnknown\$ 163,625.00

Location Description:

Activities shall take place in Milam County. Zip Codes 76511, 76518, 76519, 76520, 76523, 76556, 76557, 76567, 76577, 76578 and 77857.

Activity Description:

Milam County will provide a buyout program for residential dwellings affected by Hurricane Harvey. Assistance will be provided to homeowners who are located in a floodplain or reside in a repetitive flood area and who agree to relocate to outside the floodplain or a location of reduced flood risk. These activities will meet low to moderate income national objective.

Environmental Assessment	: UNDERWAY		
Environmental Reviews:	None		
Activity Attributes:	None		
Activity Supporting Documents:		None	



Grantee Activity Number: LBAP SMID LMHI 20-066-028-

C222 BastropCounty

Activity Title: Buyout Program - Housing Incentives

Activity Type:

Housing incentives to encourage resettlement

Project Number:

0007

Projected Start Date:

02/05/2020

Project Draw Block by HUD:

Not Blocked

Activity Draw Block by HUD:

Not Blocked

Block Drawdown By Grantee:

Not Blocked

National Objective:

Low/Mod: Benefit to low- and moderate-income persons/families

Activity Status:

Under Way

Project Title:

Local Buyout/Acquisition Program

Projected End Date:

04/30/2022

Project Draw Block Date by HUD:

08/18/2024 by Denise Hall

Activity Draw Block Date by HUD:

08/18/2024 by Denise Hall

Total Budget:

Grant Number Total Budget Most Impacted and Distressed Budget

B-17-DM-48-0001 \$ 131,457.97 \$ 0.00
B-18-DP-48-0001 \$ 0.00 \$ 0.00

Total: \$ 131,457.97 \$ 0.00

Other Funds: \$ 0.00

Total: \$ 131,457.97

Benefit Report Type:

Direct (Households)

Proposed Beneficiaries	Total	Low	Mod	Low/Mod%
# Renter Households				0.0
# Owner Households	8		8	100.00
# of Households	8		8	100.00

Proposed Accomplishments
of Singlefamily Units

Total

of Multifamily Units

of Housing Units 8



Proposed budgets for organizations carrying out Activity:

Responsible Organization

Organization Type

Proposed Budget

Bastrop County

Local Government \$ 131,457.97

Location Description:

Activities shall take place in Bastrop County. Zip Codes 78602, 78612, 78616, 78617, 78621, 78650, 78653, 78659, 78662, 78941, 78953 and 78957.

Activity Description:

Environmental Reviews:

Bastrop County will provide a buyout program for residential dwellings affected by Hurricane Harvey. Assistance will be provided to homeowners who are located in a floodplain or reside in a repetitive flood area and who agree to relocate to outside the floodplain or a location of reduced flood risk. These activities will meet low to moderate income national objective.

Environmental Assessment:	UNDERWAY

None

Activity Attributes: None



Grantee Activity Number: LBAP_SMID_UN_20-066-002-

B957 AustinCounty

Activity Title: Buyout Program

Activity Type:

Acquisition - buyout of residential properties

Project Number:

0007

Projected Start Date:

11/04/2019

Project Draw Block by HUD:

Not Blocked

Activity Draw Block by HUD:

Not Blocked

Block Drawdown By Grantee:

Not Blocked

National Objective:

Urgent Need: A community development need having a particular urgency because existing conditions pose a serious and immediate

threat to the health and welfare of the community

Activity Status:

Under Way

Project Title:

Local Buyout/Acquisition Program

Projected End Date:

10/31/2022

Project Draw Block Date by HUD:

08/18/2024 by Denise Hall

Activity Draw Block Date by HUD:

08/18/2024 by Denise Hall

Total Budget:

Grant Number Total Budget Most Impacted and Distressed Budget

B-17-DM-48-0001 \$ 372,396.20 \$ 0.00
B-18-DP-48-0001 \$ 0.00 \$ 0.00

Total: \$ 372,396.20 \$ 0.00

Other Funds: \$ 0.00

Total: \$ 372,396.20

Benefit Report Type:

Direct (Households)

Proposed BeneficiariesTotalLowModLow/Mod%# Renter Households0.0# Owner Households50.00# of Households50.00

Total

Proposed Accomplishments

of Singlefamily Units 5

of Multifamily Units



of Housing Units 5

Activity funds eligible for DREF (Ike Only)

Total acquisition compensation to owners

of Parcels acquired voluntarily

of Parcels acquired by admin settlement

of Parcels acquired by condemnation

of Properties

Proposed budgets for organizations carrying out Activity:

Responsible Organization Type Proposed Budget

Austin County Local Government \$ 372,396.20

Location Description:

Activities shall take place in Austin County. Zip Codes 77418, 77452, 77473, 77474, 77485,78931, 78933, 78944 and 78950.

Activity Description:

Austin County will provide a buyout program for residential dwellings affected by Hurricane Harvey. Assistance will be provided to homeowners who are located in a floodplain or reside in a repetitive flood area and who agree to relocate to outside the floodplain or a location of reduced flood risk. These activities will meet the urgent need national objective.

Environmental Assessment: UNDERWAY

Environmental Reviews: None

Activity Attributes: None



Grantee Activity Number: LBAP_SMID_UN_20-066-002-

B957 AustinCounty HI

Activity Title: Buyout Program - Housing Incentives

Activity Type:

Housing incentives to encourage resettlement

Project Number:

0007

Projected Start Date:

11/04/2019

Project Draw Block by HUD:

Not Blocked

Activity Draw Block by HUD:

Not Blocked

Block Drawdown By Grantee:

Not Blocked

National Objective:

Urgent Need: A community development need having a particular urgency because existing conditions pose a serious and immediate

threat to the health and welfare of the community

Activity Status:

Under Way

Project Title:

Local Buyout/Acquisition Program

Projected End Date:

10/31/2022

Project Draw Block Date by HUD:

08/18/2024 by Denise Hall

Activity Draw Block Date by HUD:

08/18/2024 by Denise Hall

Total Budget:

Grant Number Total Budget Most Impacted and Distressed Budget

B-17-DM-48-0001 \$ 58,171.43 \$ 0.00 B-18-DP-48-0001 \$ 0.00 \$ 0.00 Total: \$ 58,171.43 \$ 0.00

Other Funds: \$ 0.00

Total: \$ 58,171.43

Benefit Report Type:

Direct (Households)

Proposed Beneficiaries

Renter Households

Owner Households

Total

Low

Mod

Low/Mod%

0.0

0.00

Owner Households 5 0.00
of Households 5 0.00

Proposed Accomplishments Total

of Singlefamily Units 5

of Multifamily Units



of Housing Units 5

Proposed budgets for organizations carrying out Activity:

Responsible Organization

Organization Type Proposed Budget

Austin County Local Government \$ 58,171.43

Location Description:

Activities shall take place in Austin County. Zip Codes 77418, 77452, 77473, 77474, 77485,78931, 78933, 78944 and 78950.

Activity Description:

Austin County will provide a buyout program for residential dwellings affected by Hurricane Harvey. Assistance will be provided to homeowners who are located in a floodplain or reside in a repetitive flood area and who agree to relocate to outside the floodplain or a location of reduced flood risk. These activities will meet the urgent need national objective.

Environmental Assessment: UNDERWAY

Environmental Reviews: None

Activity Attributes: None



Grantee Activity Number: LBAP_SMID_UN_20-066-011-

C074 WallerCounty

Activity Title: Buyout Program

Activity Type:

Acquisition - buyout of residential properties

Project Number:

0007

Projected Start Date:

11/20/2019

Project Draw Block by HUD:

Not Blocked

Activity Draw Block by HUD:

Not Blocked

Block Drawdown By Grantee:

Not Blocked

National Objective:

Urgent Need: A community development need having a particular urgency because existing conditions pose a serious and immediate

threat to the health and welfare of the community

Activity Status:

Under Way

Project Title:

Local Buyout/Acquisition Program

Projected End Date:

11/30/2022

Project Draw Block Date by HUD:

08/18/2024 by Denise Hall

Activity Draw Block Date by HUD:

08/18/2024 by Denise Hall

Total Budget:

Grant Number Total Budget Most Impacted and Distressed Budget

B-17-DM-48-0001 \$ 540,017.51 \$ 0.00
B-18-DP-48-0001 \$ 0.00 \$ 0.00

Total: \$ 540,017.51 \$ 0.00

Other Funds: \$ 0.00

Total: \$ 540,017.51

Benefit Report Type:

Direct (Households)

Proposed BeneficiariesTotalLowModLow/Mod%# Renter Households0.0# Owner Households40.00# of Households40.00

Total

Proposed Accomplishments

of Singlefamily Units 4

of Multifamily Units



of Housing Units 4

Activity funds eligible for DREF (Ike Only)

Total acquisition compensation to owners

of Parcels acquired voluntarily

of Parcels acquired by admin settlement

of Parcels acquired by condemnation

of Properties

Proposed budgets for organizations carrying out Activity:

Responsible Organization Organization Proposed Budget

Waller County Unknown \$ 540,017.51

Location Description:

Activities shall take place in Waller County. Zip Codes 77355, 77423, 77445, 77446, 77447, 77466, 77484 and 77493.

Activity Description:

Waller County will provide a buyout program for residential dwellings affected by Hurricane Harvey. Assistance will be provided to homeowners who are located in a floodplain or reside in a repetitive flood area and who agree to relocate to outside the floodplain or a location of reduced flood risk. These activities will meet the urgent need national objective.

Environmental Assessment: UNDERWAY

Environmental Reviews: None

Activity Attributes: None



Grantee Activity Number: LBAP SMID UN 20-066-011-

C074 WallerCounty HI

Activity Title: Buyout Program - Housing Incentives

Activity Type:

Housing incentives to encourage resettlement

Project Number:

0007

Projected Start Date:

11/20/2019

Project Draw Block by HUD:

Not Blocked

Activity Draw Block by HUD:

Not Blocked

Block Drawdown By Grantee:

Not Blocked

National Objective:

Urgent Need: A community development need having a particular urgency because existing conditions pose a serious and immediate

threat to the health and welfare of the community

Activity Status:

Under Way

Project Title:

Local Buyout/Acquisition Program

Projected End Date:

11/30/2022

Project Draw Block Date by HUD:

08/18/2024 by Denise Hall

Activity Draw Block Date by HUD:

08/18/2024 by Denise Hall

Total Budget:

Grant Number Total Budget Most Impacted and Distressed Budget

B-17-DM-48-0001 \$ 71,428.48 \$ 0.00 B-18-DP-48-0001 \$ 0.00 \$ 0.00 \$ 71,428.48 Total: \$ 0.00

Other Funds: \$ 0.00

Total: \$ 71,428.48

Benefit Report Type:

Direct (Households)

Total Proposed Beneficiaries Mod Low/Mod% Low # Renter Households 0.0 # Owner Households 0.00

0.00 # of Households

Proposed Accomplishments Total

of Singlefamily Units 4

of Multifamily Units



of Housing Units 4

Proposed budgets for organizations carrying out Activity:

Responsible Organization Organization Type Proposed Budget

Waller County Unknown \$71,428.48

Location Description:

Activities shall take place in Waller County. Zip Codes 77355, 77423, 77445, 77446, 77447, 77466, 77484 and 77493.

Activity Description:

Waller County will provide a buyout program for residential dwellings affected by Hurricane Harvey. Assistance will be provided to homeowners who are located in a floodplain or reside in a repetitive flood area and who agree to relocate to outside the floodplain or a location of reduced flood risk. These activities will meet the urgent need national objective.

Environmental Assessment: UNDERWAY

Environmental Reviews: None

Activity Attributes: None



Grantee Activity Number: LBAP_SMID_UN_20-066-016-

C112_TylerCounty

Activity Title: Buyout Program

Activity Type:

Acquisition - buyout of residential properties

Project Number:

0007

Projected Start Date:

11/26/2019

Project Draw Block by HUD:

Not Blocked

Activity Draw Block by HUD:

Not Blocked

Block Drawdown By Grantee:

Not Blocked

National Objective:

Urgent Need: A community development need having a particular urgency because existing conditions pose a serious and immediate

threat to the health and welfare of the community

Activity Status:

Under Way

Project Title:

Local Buyout/Acquisition Program

Projected End Date:

11/30/2022

Project Draw Block Date by HUD:

08/18/2024 by Denise Hall

Activity Draw Block Date by HUD:

08/18/2024 by Denise Hall

Total Budget:

Grant Number Total Budget Most Impacted and Distressed Budget

B-17-DM-48-0001 \$ 1,011,000.95 \$ 0.00
B-18-DP-48-0001 \$ 0.00 \$ 0.00

Total: \$ 1,011,000.95 \$ 0.00

Other Funds: \$ 0.00

Total: \$ 1,011,000.95

Benefit Report Type:

Direct (Households)

Proposed Beneficiaries
Total Low Mod Low/Mod%
#Renter Households
0.0

Owner Households 11 0.00
of Households 11 0.00

Proposed Accomplishments Total

of Singlefamily Units 11
of Multifamily Units



of Housing Units 11

Activity funds eligible for DREF (Ike Only)

Total acquisition compensation to owners

of Parcels acquired voluntarily

of Parcels acquired by admin settlement

of Parcels acquired by condemnation

of Properties

Proposed budgets for organizations carrying out Activity:

Responsible Organization Organization Type Proposed Budget

Tyler County Unknown \$1,011,000.95

Location Description:

Activities shall take place in Tyler County. Zip Codes 75936, 75938, 75942, 75979, 77616, 77624, 77656, 77660, 77663 and 77664.

Activity Description:

Tyler County will provide a buyout program for residential dwellings affected by Hurricane Harvey. Assistance will be provided to homeowners who are located in a floodplain or reside in a repetitive flood area and who agree to relocate to outside the floodplain or a location of reduced flood risk. These activities will meet the urgent need national objective.

Environmental Assessment: UNDERWAY

Environmental Reviews: None

Activity Attributes: None



Grantee Activity Number: LBAP_SMID_UN_20-066-018-C125_PolkCounty

Activity Title: Buyout Program

Activity Type:

Acquisition - buyout of residential properties

Project Number:

0007

Projected Start Date:

12/17/2019

Project Draw Block by HUD:

Not Blocked

Activity Draw Block by HUD:

Not Blocked

Block Drawdown By Grantee:

Not Blocked

National Objective:

Urgent Need: A community development need having a particular urgency because existing conditions pose a serious and immediate

threat to the health and welfare of the community

Activity Status:

Under Way

Project Title:

Local Buyout/Acquisition Program

Projected End Date:

11/30/2022

Project Draw Block Date by HUD:

08/18/2024 by Denise Hall

Activity Draw Block Date by HUD:

08/18/2024 by Denise Hall

Total Budget:

Total:

Grant Number Total Budget Most Impacted and Distressed Budget

B-17-DM-48-0001 \$ 1,424,361.60 \$ 0.00 B-18-DP-48-0001 \$ 0.00 \$ 0.00

\$ 1,424,361.60

Other Funds: \$ 0.00

Total: \$ 1,424,361.60

Benefit Report Type:

Direct (Households)

Proposed BeneficiariesTotalLowModLow/Mod%# Renter Households0.0# Owner Households150.00

15

\$ 0.00

of Households 15 0.00

Proposed Accomplishments Total

of Singlefamily Units # of Multifamily Units

of Housing Units 15



Activity funds eligible for DREF (Ike Only)

Total acquisition compensation to owners

of Parcels acquired voluntarily

of Parcels acquired by admin settlement

of Parcels acquired by condemnation

of Properties

Proposed budgets for organizations carrying out Activity:

Responsible OrganizationOrganization TypeProposed BudgetPolk CountyUnknown\$ 1,424,361.60

Location Description:

Activities shall take place in Polk County. Zip Codes 75934, 75939, 75960, 77326, 77332, 77335, 77350, 77351, 77360 and 77399.

Activity Description:

Environmental Reviews:

Polk County will provide a buyout program for residential dwellings affected by Hurricane Harvey. Assistance will be provided to homeowners who are located in a floodplain or reside in a repetitive flood area and who agree to relocate to outside the floodplain or a location of reduced flood risk. These activities will meet the urgent need national objective.

Environmental Assessment: UNDERWAY

Activity Attributes: None

Activity Supporting Documents: None

None



Grantee Activity Number: LBAP_SMID_UN_20-066-026-

C215_MilamCounty

Activity Title: Buyout Program

Activity Type:

Acquisition - buyout of residential properties

Project Number:

0007

Projected Start Date:

02/05/2020

Project Draw Block by HUD:

Not Blocked

Activity Draw Block by HUD:

Not Blocked

Block Drawdown By Grantee:

Not Blocked

National Objective:

Urgent Need: A community development need having a particular urgency because existing conditions pose a serious and immediate

threat to the health and welfare of the community

Activity Status:

Under Way

Project Title:

Local Buyout/Acquisition Program

Projected End Date:

04/30/2022

Project Draw Block Date by HUD:

08/18/2024 by Denise Hall

Activity Draw Block Date by HUD:

08/18/2024 by Denise Hall

Total Budget:

Grant Number Total Budget Most Impacted and Distressed Budget

B-17-DM-48-0001 \$ 328,316.00 \$ 0.00
B-18-DP-48-0001 \$ 0.00 \$ 0.00

Total: \$ 328,316.00 \$ 0.00

Other Funds: \$ 0.00

Total: \$ 328,316.00

Benefit Report Type:

Direct (Households)

Proposed BeneficiariesTotalLowModLow/Mod%# Renter Households0.0# Owner Households30.00# of Households30.00

Total

Proposed Accomplishments

of Singlefamily Units 3

of Multifamily Units



of Housing Units 3

Activity funds eligible for DREF (Ike Only)

Total acquisition compensation to owners

of Parcels acquired voluntarily

of Parcels acquired by admin settlement

of Parcels acquired by condemnation

of Properties

Proposed budgets for organizations carrying out Activity:

Responsible OrganizationOrganization TypeProposed BudgetMilam CountyUnknown\$ 328,316.00

Location Description:

Activities shall take place in Milam County. Zip Codes 76511, 76518, 76519, 76520, 76523, 76556, 76557, 76567, 76578 and 77857.

Activity Description:

Milam County will provide a buyout program for residential dwellings affected by Hurricane Harvey. Assistance will be provided to homeowners who are located in a floodplain or reside in a repetitive flood area and who agree to relocate to outside the floodplain or a location of reduced flood risk. These activities will meet the urgent need national objective.

Environmental Assessment: UNDERWAY

Environmental Reviews: None

Activity Attributes: None



Grantee Activity Number: LBAP SMID UN 20-066-026-

C215 MilamCounty HI

Activity Title: Buyout Program - Housing Incentives

Activity Type:

Housing incentives to encourage resettlement

Project Number:

0007

Projected Start Date:

02/05/2020

Project Draw Block by HUD:

Not Blocked

Activity Draw Block by HUD:

Not Blocked

Block Drawdown By Grantee:

Not Blocked

National Objective:

Urgent Need: A community development need having a particular urgency because existing conditions pose a serious and immediate

threat to the health and welfare of the community

Activity Status:

Under Way

Project Title:

Local Buyout/Acquisition Program

Projected End Date:

04/30/2022

Project Draw Block Date by HUD:

08/18/2024 by Denise Hall

Activity Draw Block Date by HUD:

08/18/2024 by Denise Hall

Total Budget:

Grant Number Total Budget Most Impacted and Distressed Budget

B-17-DM-48-0001 \$ 64,343.00 \$ 0.00 B-18-DP-48-0001 \$ 0.00 \$ 0.00 \$ 64,343.00 Total: \$ 0.00

Other Funds: \$ 0.00

Total: \$ 64,343.00

Benefit Report Type:

Direct (Households)

Total Proposed Beneficiaries Mod Low/Mod% Low # Renter Households 0.0 # Owner Households 0.00 3 0.00

Proposed Accomplishments Total

of Singlefamily Units 3

of Multifamily Units

of Households



of Housing Units 3

Proposed budgets for organizations carrying out Activity:

Responsible Organization Organization Type Proposed Budget

Milam County Unknown \$ 64,343.00

Location Description:

Activities shall take place in Milam County. Zip Codes 76511, 76518, 76519, 76520, 76523, 76556, 76557, 76567, 76578 and 77857.

Activity Description:

Milam County will provide a buyout program for residential dwellings affected by Hurricane Harvey. Assistance will be provided to homeowners who are located in a floodplain or reside in a repetitive flood area and who agree to relocate to outside the floodplain or a location of reduced flood risk. These activities will meet the urgent need national objective.

Environmental Assessment: UNDERWAY

Environmental Reviews: None

Activity Attributes: None



Grantee Activity Number: LBAP_SMID_UN_20-066-027-

C220 GoliadCounty

Activity Title: Buyout Program

Activity Type:

Acquisition - buyout of residential properties

Project Number:

0007

Projected Start Date:

01/23/2020

Project Draw Block by HUD:

Not Blocked

Activity Draw Block by HUD:

Not Blocked

Block Drawdown By Grantee:

Not Blocked

National Objective:

Urgent Need: A community development need having a particular urgency because existing conditions pose a serious and immediate

threat to the health and welfare of the community

Activity Status:

Under Way

Project Title:

Local Buyout/Acquisition Program

Projected End Date:

04/30/2022

Project Draw Block Date by HUD:

08/18/2024 by Denise Hall

Activity Draw Block Date by HUD:

08/18/2024 by Denise Hall

Total Budget:

Grant Number Total Budget Most Impacted and Distressed Budget

B-17-DM-48-0001 \$ 237,204.00 \$ 0.00
B-18-DP-48-0001 \$ 0.00 \$ 0.00

Total: \$ 237,204.00 \$ 0.00

Other Funds: \$ 0.00

Total: \$ 237,204.00

Benefit Report Type:

Direct (Households)

Proposed BeneficiariesTotalLowModLow/Mod%# Renter Households0.0# Owner Households10.00

Total

Proposed Accomplishments

of Singlefamily Units 1

of Multifamily Units

of Households



0.00

of Housing Units 1

Activity funds eligible for DREF (Ike Only)

Total acquisition compensation to owners

of Parcels acquired voluntarily

of Parcels acquired by admin settlement

of Parcels acquired by condemnation

of Properties

Proposed budgets for organizations carrying out Activity:

Responsible Organization Organization Type Proposed Budget

Goliad, County of Local Government \$237,204.00

Location Description:

Activities shall take place in Goliad County. Zip Codes 77905, 77960, 77963, 77993 and 78107.

Activity Description:

Goliad County will provide a buyout program for residential dwellings affected by Hurricane Harvey. Assistance will be provided to homeowners who are located in a floodplain or reside in a repetitive flood area and who agree to relocate to outside the floodplain or a location of reduced flood risk. These activities will meet the urgent need national objective.

Environmental Assessment: UNDERWAY

Environmental Reviews: None

Activity Attributes: None



Grantee Activity Number: LBAP_SMID_UN_20-066-027-

C220 GoliadCounty RA

Activity Title: Buyout Program - Relocation Assistance

Activity Type:

Relocation payments and assistance

Project Number:

0007

Projected Start Date:

01/23/2020

Project Draw Block by HUD:

Not Blocked

Activity Draw Block by HUD:

Not Blocked

Block Drawdown By Grantee:

Not Blocked

National Objective:

Urgent Need: A community development need having a particular urgency because existing conditions pose a serious and immediate

threat to the health and welfare of the community

Activity Status:

Under Way

Project Title:

Local Buyout/Acquisition Program

Projected End Date:

04/30/2022

Project Draw Block Date by HUD:

08/18/2024 by Denise Hall

Activity Draw Block Date by HUD:

08/18/2024 by Denise Hall

Total Budget:

Grant Number Total Budget Most Impacted and Distressed Budget

B-17-DM-48-0001 \$ 27,737.84 \$ 0.00 B-18-DP-48-0001 \$ 0.00 \$ 0.00 Total: \$ 27,737.84 \$ 0.00

Other Funds: \$ 0.00

Total: \$ 27,737.84

Benefit Report Type:

Direct (Households)

Proposed Beneficiaries	Total	Low	Mod	Low/Mod%
# Renter Households				0.0
# Owner Households	1			0.00
# of Households	1			0.00



Responsible Organization

Organization Type

Proposed Budget

Goliad, County of

Local Government

\$ 27,737.84

Location Description:

Activities shall take place in Goliad County. Zip Codes 77905, 77960, 77963, 77993 and 78107.

Activity Description:

Goliad County will provide a buyout program for residential dwellings affected by Hurricane Harvey. Assistance will be provided to homeowners who are located in a floodplain or reside in a repetitive flood area and who agree to relocate to outside the floodplain or a location of reduced flood risk. These activities will meet the urgent need national objective.

Environmental Assessment: UNDERWAY

Environmental Reviews: None

Activity Attributes: None



Grantee Activity Number: LBAP_SMID_UN_20-066-028-

C222 BastropCounty

Activity Title: Buyout Program

Activity Type:

Acquisition - buyout of residential properties

Project Number:

0007

Projected Start Date:

02/05/2020

Project Draw Block by HUD:

Not Blocked

Activity Draw Block by HUD:

Not Blocked

Block Drawdown By Grantee:

Not Blocked

National Objective:

Urgent Need: A community development need having a particular urgency because existing conditions pose a serious and immediate

threat to the health and welfare of the community

Activity Status:

Under Way

Project Title:

Local Buyout/Acquisition Program

Projected End Date:

04/30/2022

Project Draw Block Date by HUD:

08/18/2024 by Denise Hall

Activity Draw Block Date by HUD:

08/18/2024 by Denise Hall

Total Budget:

Grant Number Total Budget Most Impacted and Distressed Budget

B-17-DM-48-0001 \$ 370,525.79 \$ 0.00
B-18-DP-48-0001 \$ 0.00 \$ 0.00

Total: \$ 370,525.79 \$ 0.00

Other Funds: \$ 0.00

Total: \$ 370,525.79

Benefit Report Type:

Direct (Households)

Proposed BeneficiariesTotalLowModLow/Mod%# Renter Households0.0# Owner Households20.00

of Households 2 0.00

Proposed Accomplishments Total

of Singlefamily Units 2

of Multifamily Units



of Housing Units 2

Activity funds eligible for DREF (Ike Only)

Total acquisition compensation to owners

of Parcels acquired voluntarily

of Parcels acquired by admin settlement

of Parcels acquired by condemnation

of Properties

Proposed budgets for organizations carrying out Activity:

Bastrop County Local Government \$ 370,525.79

Location Description:

Activities shall take place in Bastrop County. Zip Codes 78602, 78612, 78616, 78617, 78621, 78650, 78653, 78659, 78662, 78941, 78953 and 78957.

Activity Description:

Bastrop County will provide a buyout program for residential dwellings affected by Hurricane Harvey. Assistance will be provided to homeowners who are located in a floodplain or reside in a repetitive flood area and who agree to relocate to outside the floodplain or a location of reduced flood risk. These activities will meet the urgent need national objective.

Environmental Assessment: UNDERWAY

Environmental Reviews: None

Activity Attributes: None



Grantee Activity Number: LBAP_SMID_UN_20-066-028-

C222 BastropCounty HI

Activity Title: Buyout Program - Housing Incentives

Activity Type:

Housing incentives to encourage resettlement

Project Number:

0007

Projected Start Date:

02/05/2020

Project Draw Block by HUD:

Not Blocked

Activity Draw Block by HUD:

Not Blocked

Block Drawdown By Grantee:

Not Blocked

National Objective:

Urgent Need: A community development need having a particular urgency because existing conditions pose a serious and immediate

threat to the health and welfare of the community

Activity Status:

Under Way

Project Title:

Local Buyout/Acquisition Program

Projected End Date:

04/30/2022

Project Draw Block Date by HUD:

08/18/2024 by Denise Hall

Activity Draw Block Date by HUD:

08/18/2024 by Denise Hall

Total Budget:

Grant Number Total Budget Most Impacted and Distressed Budget

B-17-DM-48-0001 \$ 32,664.41 \$ 0.00
B-18-DP-48-0001 \$ 0.00 \$ 0.00

Total: \$ 32,664.41 \$ 0.00

Other Funds: \$ 0.00

Total: \$ 32,664.41

Benefit Report Type:

Direct (Households)

Proposed Beneficiaries
Total Low Mod Low/Mod%
#Renter Households
0.0

Owner Households 2 0.00 # of Households 2 0.00

Proposed Accomplishments Total

of Singlefamily Units 2

of Multifamily Units



of Housing Units 2

Proposed budgets for organizations carrying out Activity:

Responsible Organization Organization Type Proposed Budget

Bastrop County Local Government \$ 32,664.41

Location Description:

Activities shall take place in Bastrop County. Zip Codes 78602, 78612, 78616, 78617, 78621, 78650, 78653, 78659, 78662, 78941, 78953 and 78957.

Activity Description:

Bastrop County will provide a buyout program for residential dwellings affected by Hurricane Harvey. Assistance will be provided to homeowners who are located in a floodplain or reside in a repetitive flood area and who agree to relocate to outside the floodplain or a location of reduced flood risk. These activities will meet the urgent need national objective.

Environmental Assessment: UNDERWAY

Environmental Reviews: None

Activity Attributes: None



Grantee Activity Number: LBAP_SMID_UN_20-066-032-

C226 Karnes County

Activity Title: Buyout Program

Activity Type:

Acquisition - buyout of residential properties

Project Number:

0007

Projected Start Date:

02/14/2020

Project Draw Block by HUD:

Not Blocked

Activity Draw Block by HUD:

Not Blocked

Block Drawdown By Grantee:

Not Blocked

National Objective:

Urgent Need: A community development need having a particular urgency because existing conditions pose a serious and immediate

threat to the health and welfare of the community

Activity Status:

Under Way

Project Title:

Local Buyout/Acquisition Program

Projected End Date:

04/30/2022

Project Draw Block Date by HUD:

08/18/2024 by Denise Hall

Activity Draw Block Date by HUD:

08/18/2024 by Denise Hall

Total Budget:

Grant Number Total Budget Most Impacted and Distressed Budget

B-17-DM-48-0001 \$ 366,958.41 \$ 0.00
B-18-DP-48-0001 \$ 0.00 \$ 0.00

Total: \$ 366,958.41 \$ 0.00

Other Funds: \$ 0.00

Total: \$ 366,958.41

Benefit Report Type:

Direct (Households)

Proposed BeneficiariesTotalLowModLow/Mod%# Renter Households0.0# Owner Households30.00

Proposed Accomplishments Total

of Singlefamily Units 3

of Multifamily Units

of Households



0.00

of Housing Units 3

Activity funds eligible for DREF (Ike Only)

Total acquisition compensation to owners

of Parcels acquired voluntarily

of Parcels acquired by admin settlement

of Parcels acquired by condemnation

of Properties

Proposed budgets for organizations carrying out Activity:

Responsible Organization Organization Type Proposed Budget

Karnes, County of Local Government \$ 366,958.41

Location Description:

Activities shall take place in Karnes County. Zip Codes 78111, 78113, 78116 - 78119, 78144 and 78151.

Activity Description:

Karnes County will provide a buyout program for residential dwellings affected by Hurricane Harvey. Assistance will be provided to homeowners who are located in a floodplain or reside in a repetitive flood area and who agree to relocate to outside the floodplain or a location of reduced flood risk. These activities will meet the urgent need national objective.

Environmental Assessment: UNDERWAY

Environmental Reviews: None

Activity Attributes: None



Grantee Activity Number: LBAP_SMID_UN_20-066-032-

C226 KarnesCounty RA

Activity Title: Buyout Program - Relocation Assistance

Activity Type:

Relocation payments and assistance

Project Number:

0007

Projected Start Date:

02/14/2020

Project Draw Block by HUD:

Not Blocked

Activity Draw Block by HUD:

Not Blocked

Block Drawdown By Grantee:

Not Blocked

National Objective:

Urgent Need: A community development need having a particular urgency because existing conditions pose a serious and immediate

threat to the health and welfare of the community

Activity Status:

Under Way

Project Title:

Local Buyout/Acquisition Program

Projected End Date:

04/30/2022

Project Draw Block Date by HUD:

08/18/2024 by Denise Hall

Activity Draw Block Date by HUD:

08/18/2024 by Denise Hall

Total Budget:

Grant Number Total Budget Most Impacted and Distressed Budget

B-17-DM-48-0001 \$ 66,167.62 \$ 0.00
B-18-DP-48-0001 \$ 0.00 \$ 0.00

Total: \$ 66,167.62 \$ 0.00

Other Funds: \$ 0.00

Total: \$ 66,167.62

Benefit Report Type:

Direct (Households)

Proposed Beneficiaries	Total	Low	Mod	Low/Mod%
# Renter Households				0.0
# Owner Households	3			0.00
# of Households	3			0.00



Responsible Organization

Organization Type

Proposed Budget

Karnes, County of

Local Government

\$ 66,167.62

Location Description:

Activities shall take place in Karnes County. Zip Codes 78111, 78113, 78116 - 78119, 78144 and 78151.

Activity Description:

Karnes County will provide a buyout program for residential dwellings affected by Hurricane Harvey. Assistance will be provided to homeowners who are located in a floodplain or reside in a repetitive flood area and who agree to relocate to outside the floodplain or a location of reduced flood risk. These activities will meet the urgent need national objective.

Environmental Assessment: UNDERWAY

Environmental Reviews: None

Activity Attributes: None



Grantee Activity Number: LBAP_SMID_UN_20-066-033-

C229 Gonzales County

Activity Title: Buyout Program

Activity Type:

Acquisition - buyout of residential properties

Project Number:

0007

Projected Start Date:

02/05/2020

Project Draw Block by HUD:

Not Blocked

Activity Draw Block by HUD:

Not Blocked

Block Drawdown By Grantee:

Not Blocked

National Objective:

Urgent Need: A community development need having a particular urgency because existing conditions pose a serious and immediate threat to the health and welfare of the community

Activity Status:

Under Way

Project Title:

Local Buyout/Acquisition Program

Projected End Date:

04/30/2022

Project Draw Block Date by HUD:

08/18/2024 by Denise Hall

Activity Draw Block Date by HUD:

08/18/2024 by Denise Hall

Total Budget:

Grant Number Total Budget Most Impacted and Distressed Budget

B-17-DM-48-0001 \$ 270,135.74 \$ 0.00 B-18-DP-48-0001 \$ 0.00 \$ 0.00 Total: \$ 270,135.74 \$ 0.00

Other Funds: \$ 0.00

Total: \$ 270,135.74

Benefit Report Type:

Direct (Households)

Proposed BeneficiariesTotalLowModLow/Mod%# Renter Households0.0# Owner Households10.00# of Households10.00

Total

Proposed Accomplishments

of Singlefamily Units 1

of Multifamily Units



of Housing Units 1

Activity funds eligible for DREF (Ike Only)

Total acquisition compensation to owners

of Parcels acquired voluntarily

of Parcels acquired by admin settlement

of Parcels acquired by condemnation

of Properties

Proposed budgets for organizations carrying out Activity:

Gonzales County Local Government \$ 270,135.74

Location Description:

Activities shall take place in Gonzales County. Zip Codes 78122, 78140, 78159, 78604, 78614, 78629, 78632, 78658, 78677 and 78959.

Activity Description:

Gonzales County will provide an Buyout program for residential dwellings affected by Hurricane Harvey. Assistance will be provided to homeowners who are located in a floodplain or reside in a repetitive flood area and who agree to relocate to outside the floodplain or a location of reduced flood risk. These activities will meet the urgent need national objective.

Environmental Assessment: UNDERWAY

Environmental Reviews: None

Activity Attributes: None



Grantee Activity Number: LBAP_SMID_UN_20-066-033-

C229 Gonzales County RA

Activity Title: Buyout Program - Relocation Assistance

Activity Type:

Relocation payments and assistance

Project Number:

0007

Projected Start Date:

02/05/2020

Project Draw Block by HUD:

Not Blocked

Activity Draw Block by HUD:

Not Blocked

Block Drawdown By Grantee:

Not Blocked

National Objective:

Urgent Need: A community development need having a particular urgency because existing conditions pose a serious and immediate threat to the health and welfare of the community

Activity Status:

Under Way

Project Title:

Local Buyout/Acquisition Program

Projected End Date:

04/30/2022

Project Draw Block Date by HUD:

08/18/2024 by Denise Hall

Activity Draw Block Date by HUD:

08/18/2024 by Denise Hall

Total Budget:

Grant Number Total Budget Most Impacted and Distressed Budget

B-17-DM-48-0001 \$ 16,606.81 \$ 0.00
B-18-DP-48-0001 \$ 0.00 \$ 0.00

Total: \$ 16,606.81 \$ 0.00

Other Funds: \$ 0.00

Total: \$ 16,606.81

Benefit Report Type:

Direct (Households)

Proposed Beneficiaries	Total	Low	Mod	Low/Mod%
# Renter Households				0.0
# Owner Households	1			0.00
# of Households	1			0.00



Responsible Organization

Organization Type

Proposed Budget

Gonzales County

Local Government

\$ 16,606.81

Location Description:

Activities shall take place in Gonzales County. Zip Codes 78122, 78140, 78159, 78604, 78614, 78629, 78632, 78658, 78677 and 78959.

Activity Description:

Gonzales County will provide an Buyout program for residential dwellings affected by Hurricane Harvey. Assistance will be provided to homeowners who are located in a floodplain or reside in a repetitive flood area and who agree to relocate to outside the floodplain or a location of reduced flood risk. These activities will meet the urgent need national objective.

Environmental Assessment:

Environmental Reviews: None

Activity Attributes: None

Activity Supporting Documents: None

Project #/

0008 / Economic Revitalization Program



Grantee Activity Number: ERP HMID LMI

Activity Title: Economic Revitalization Program

Activity Type:

Econ. development or recovery activity that creates/retains jobs

Project Number:

8000

Projected Start Date:

05/01/2019

Project Draw Block by HUD:

Not Blocked

Activity Draw Block by HUD:

Not Blocked

Block Drawdown By Grantee:

Not Blocked

National Objective:

Low/Mod: Benefit to low- and moderate-income persons/families

Activity Status:

Under Way

Project Title:

Economic Revitalization Program

Projected End Date:

12/31/2021

Project Draw Block Date by HUD:

08/18/2024 by Denise Hall

Activity Draw Block Date by HUD:

08/18/2024 by Denise Hall

Total Budget:

Grant Number Total Budget Most Impacted and Distressed Budget

B-17-DM-48-0001 \$80,000,000.00 \$80,000,000.00

B-18-DP-48-0001 \$ 0.00 \$ 0.00

Total: \$80,000,000.00 \$80,000,000.00

Other Funds: \$ 0.00

Total: \$80,000,000.00

Benefit Report Type:

Direct (Person)

Proposed Beneficiaries Total Mod Low/Mod% Low # of Persons 800 400 400 100.00 # of Permanent Jobs Retained 100.00 400 200 200 # of Permanent Jobs Created 400 200 200 100.00

Total

Proposed Accomplishments

of Businesses 600



Texas General Land Office \$80,000,000.00

Location Description:

Areas impacted by the disaster.

Organization Type

Proposed Budget

Activity Description:

Responsible Organization

The economic revitalization program will provide interim assistance to businesses impacted by Hurricane Harvey through deferred forgivable loans and loans in exchange for job creation or retention for low to moderate income employees. These activities will meet low to moderate income national objective.

activities will meet low to moderate income national objective.			
Environmental Assessment:			
Environmental Reviews:	None		
Activity Attributes:	None		
Activity Supporting Documents	:	None	



Grantee Activity Number: ERP_SMID_LMI

Economic Revitalization Program Activity Title:

Activity Type:

Econ. development or recovery activity that creates/retains jobs

Project Number:

8000

Projected Start Date:

05/01/2019

Project Draw Block by HUD:

Not Blocked

Activity Draw Block by HUD:

Not Blocked

Block Drawdown By Grantee:

Not Blocked

National Objective:

Low/Mod: Benefit to low- and moderate-income persons/families

Activity Status:

Under Way

Project Title:

Economic Revitalization Program

Projected End Date:

12/31/2021

Project Draw Block Date by HUD:

08/18/2024 by Denise Hall

Activity Draw Block Date by HUD:

08/18/2024 by Steven Edwards

Total Budget:

Grant Number Total Budget Most Impacted and Distressed Budget

B-17-DM-48-0001 \$ 20,000,000.00 \$ 0.00 B-18-DP-48-0001 \$ 0.00 \$ 0.00

\$ 20,000,000.00 Total: \$ 0.00

Other Funds: \$ 0.00

\$ 20,000,000.00 Total:

Benefit Report Type:

Direct (Person)

Proposed Beneficiaries # of Persons 200 100 100 100.00 # of Permanent Jobs Retained 100.00 100 50 50 # of Permanent Jobs Created

Proposed Accomplishments

of Businesses

of buildings (non-residential)

Total Mod Low Low/Mod% 100 50 50 100.00

Total

1



Responsible OrganizationOrganization TypeProposed BudgetTexas General Land OfficeState Agency\$ 20,000,000.00

Location Description:

Areas impacted by the disaster.

Activity Description:

The economic revitalization program will provide interim assistance to businesses impacted by Hurricane Harvey through deferred forgivable loans and loans in exchange for job creation or retention for low to moderate income employees. These activities will meet low to moderate income national objective.

Environmental Assessment:

Environmental Reviews: None

Activity Attributes: None

Activity Supporting Documents: None

Project # / 0009 / Homeowner Reimbursement Program



Grantee Activity Number: HRP_HMID_LMI

Activity Title: Homeowner Reimbursement Program

Activity Type:

Rehabilitation/reconstruction of residential structures

Project Number:

0009

Projected Start Date:

04/29/2019

Project Draw Block by HUD:

Not Blocked

Activity Draw Block by HUD:

Not Blocked

Block Drawdown By Grantee:

Not Blocked

National Objective:

Low/Mod: Benefit to low- and moderate-income persons/families

Activity Status:

Under Way

Project Title:

Homeowner Reimbursement Program

Projected End Date:

12/29/2021

Project Draw Block Date by HUD:

08/18/2024 by Denise Hall

Activity Draw Block Date by HUD:

08/18/2024 by Denise Hall

Total Budget:

Grant Number Total Budget Most Impacted and Distressed Budget

B-17-DM-48-0001 \$ 36,000,000.00 \$ 36,000,000.00

B-18-DP-48-0001 \$ 0.00 \$ 0.00

Total: \$36,000,000.00 \$36,000,000.00

Other Funds: \$ 0.00

Total: \$ 36,000,000.00

Benefit Report Type:

Direct (Households)

 Proposed Beneficiaries
 Total
 Low
 Mod
 Low/Mod%

 # Owner Households
 303
 131
 172
 100.00

 # of Households
 303
 131
 172
 100.00

Proposed AccomplishmentsTotal# of Singlefamily Units303# of Housing Units303# of Properties303



Responsible OrganizationOrganization TypeProposed BudgetTexas General Land OfficeState Agency\$ 36,000,000.00

Location Description:

Homeowner Reimbursement Program in impacted areas.

Activity Description:

The homeowner reimbursement program will reimburse eligible expenses incurred by homeowners for repairs to a primary residence prior to application for these funds. These activities will meet low to moderate income national objective.

Environmental Assessment: UNDERWAY

Environmental Reviews: None

Activity Attributes: None



Grantee Activity Number: HRP HMID UN

Activity Title: Homeowner Reimbursement Program

Activity Type:

Rehabilitation/reconstruction of residential structures

Project Number:

0009

Projected Start Date:

07/17/2019

Project Draw Block by HUD:

Not Blocked

Activity Draw Block by HUD:

Not Blocked

Block Drawdown By Grantee:

Not Blocked

National Objective:

Urgent Need: A community development need having a particular urgency because existing conditions pose a serious and immediate threat to the health and welfare of the community

Activity Status:

Under Way

Project Title:

Homeowner Reimbursement Program

Projected End Date:

09/21/2021

Project Draw Block Date by HUD:

08/18/2024 by Denise Hall

Activity Draw Block Date by HUD:

08/18/2024 by Denise Hall

Total Budget:

Grant Number Total Budget Most Impacted and Distressed Budget

B-17-DM-48-0001 \$ 68,000,000.00 \$ 68,000,000.00

B-18-DP-48-0001 \$ 0.00 \$ 0.00

Total: \$68,000,000.00 \$68,000,000.00

Other Funds: \$ 0.00

Total: \$ 68,000,000.00

Benefit Report Type:

Direct (Households)

Proposed Beneficiaries Total Low Mod Low/Mod%

Owner Households 616 0.00
of Households 616 0.00

Proposed Accomplishments

of Singlefamily Units

616

of Singlefamily Units 616
of Housing Units 616
of Properties 616



Activity Supporting Documents:

Responsible Organization Organization Type Proposed Budget Development 2000 Inc Unknown \$ 0.00 Texas General Land Office \$ 66,100,000.00 State Agency **Location Description:** Homeowner Reimbursement Program in impacted areas. **Activity Description:** The homeowner reimbursement program will reimburse eligible expenses incurred by homeowners for repairs to a primary residence prior to application for these funds. These activities will meet the urgent need national objective. **Environmental Assessment: UNDERWAY Environmental Reviews:** None **Activity Attributes:** None

None



Grantee Activity Number: HRP_SMID_LMI

Activity Title: Homeowner Reimbursement Program

Activity Type:

Rehabilitation/reconstruction of residential structures

Project Number:

0009

Projected Start Date:

04/29/2019

Project Draw Block by HUD:

Not Blocked

Activity Draw Block by HUD:

Not Blocked

Block Drawdown By Grantee:

Not Blocked

National Objective:

Low/Mod: Benefit to low- and moderate-income persons/families

Activity Status:

Under Way

Project Title:

Homeowner Reimbursement Program

Projected End Date:

12/29/2021

Project Draw Block Date by HUD:

08/18/2024 by Denise Hall

Activity Draw Block Date by HUD:

08/18/2024 by Denise Hall

Total Budget:

Grant Number Total Budget Most Impacted and Distressed Budget

B-17-DM-48-0001 \$ 500,000.00 \$ 0.00 B-18-DP-48-0001 \$ 0.00 \$ 0.00

<u>Total:</u> **\$ 500,000.00 \$ 0.00**

Other Funds: \$ 0.00

Total: \$ 500,000.00

Benefit Report Type:

Direct (Households)

Proposed BeneficiariesTotalLowModLow/Mod%# Owner Households44100.00

4

of Households 4 4 100.00

Proposed Accomplishments Total

of Singlefamily Units 4

of Housing Units

of Properties



Responsible OrganizationOrganization TypeProposed BudgetTexas General Land OfficeState Agency\$ 500,000.00

Location Description:

Homeowner Reimbursement Program in impacted areas.

Activity Description:

The homeowner reimbursement program will reimburse eligible expenses incurred by homeowners for repairs to a primary residence prior to application for these funds. These activities will meet low to moderate income national objective.

Environmental Assessment: UNDERWAY

Environmental Reviews: None

Activity Attributes: None



Grantee Activity Number: HRP SMID UN

Activity Title: Homeowner Reimbursement Program

Activity Type:

Rehabilitation/reconstruction of residential structures

Project Number:

0009

Projected Start Date:

05/13/2019

Project Draw Block by HUD:

Not Blocked

Activity Draw Block by HUD:

Not Blocked

Block Drawdown By Grantee:

Not Blocked

National Objective:

Urgent Need: A community development need having a particular urgency because existing conditions pose a serious and immediate threat to the health and welfare of the community

Activity Status:

Under Way

Project Title:

Homeowner Reimbursement Program

Projected End Date:

08/02/2021

Project Draw Block Date by HUD:

08/18/2024 by Denise Hall

Activity Draw Block Date by HUD:

08/18/2024 by Denise Hall

Total Budget:

Grant Number Total Budget Most Impacted and Distressed Budget

B-17-DM-48-0001 \$ 500,000.00 \$ 0.00
B-18-DP-48-0001 \$ 0.00 \$ 0.00

Total: \$ 500,000.00 \$ 0.00

Other Funds: \$ 0.00

Total: \$ 500,000.00

Benefit Report Type:

Direct (Households)

Proposed BeneficiariesTotalLowModLow/Mod%# Owner Households60.00

of Households 6 0.00

Proposed Accomplishments
of Singlefamily Units

Total

of Housing Units 6

of Properties 6



Jasper Pioneer Crossing, LLC Other \$ 0.00

Texas General Land Office State Agency \$600,000.00

Location Description:

Homeowner Reimbursement Program in impacted areas.

Activity Description:

The homeowner reimbursement program will reimburse eligible expenses incurred by homeowners for repairs to a primary residence prior to application for these funds. These activities will meet the urgent need national objective.

Environmental Assessment: UNDERWAY

Environmental Reviews: None

Activity Attributes: None

Activity Supporting Documents: None

Project #/ 0010 / PREPS Program



Grantee Activity Number: PREPS_HMID_UN
Activity Title: PREPS Program

Activity Type:

Rehabilitation/reconstruction of residential structures

Project Number:

0010

Projected Start Date:

11/16/2017

Project Draw Block by HUD:

Not Blocked

Activity Draw Block by HUD:

Not Blocked

Block Drawdown By Grantee:

Not Blocked

National Objective:

Urgent Need: A community development need having a particular urgency because existing conditions pose a serious and immediate threat to the health and welfare of the community

Activity Status:

Completed

Project Title:

PREPS Program

Projected End Date:

06/26/2020

Project Draw Block Date by HUD:

08/18/2024 by Denise Hall

Activity Draw Block Date by HUD:

08/18/2024 by Denise Hall

Total Budget:

Grant Number Total Budget Most Impacted and Distressed Budget

B-17-DM-48-0001 \$ 22,443,328.20 \$ 22,443,328.20

B-18-DP-48-0001 \$ 0.00 \$ 0.00

<u>Total:</u> **\$22,443,328.20 \$22,443,328.20**

Other Funds: \$ 0.00

Total: \$ 22,443,328.20

Benefit Report Type:

Direct (Households)

Proposed Beneficiaries Total Low Mod Low/Mod%

Owner Households 15566 0.00 # of Households 15566 0.00

Proposed Accomplishments Total

of Singlefamily Units 15566 # of Housing Units 15566



Responsible Organization Organization Type Proposed Budget

Texas General Land Office State Agency \$22,443,328.20

Location Description:

HUD MID counties and zip codes: Aransas, Brazoria, Chambers, Fayette, Fort Bend, Galveston, Hardin, Harris, Jasper, Jefferson, Liberty, Montgomery, Newton, Nueces, Orange, Refugio, San Jacinto, San Patricio, Victoria, and Wharton Counties; 75979, 77320, 77335, 77351, 77414, 77423, 77482, 77493, 77979, and 78934

Activity Description:

PREPS provides temporary repairs of up to \$20,000 for homes with less than \$17,000 in FEMA Verified Loss. The State cost share for this program is 10%.

Environmental Assessment:	COMPLETED
Environmental Reviews:	None
Activity Attributes:	one
Activity Supporting Documents:	None



Grantee Activity Number: PREPS_SMID_UN
Activity Title: PREPS Program

Activity Type:

Rehabilitation/reconstruction of residential structures

Project Number:

0010

Projected Start Date:

11/18/2017

Project Draw Block by HUD:

Not Blocked

Activity Draw Block by HUD:

Not Blocked

Block Drawdown By Grantee:

Not Blocked

National Objective:

Urgent Need: A community development need having a particular urgency because existing conditions pose a serious and immediate threat to the health and welfare of the community

Activity Status:

Completed

Project Title:

PREPS Program

Projected End Date:

06/28/2020

Project Draw Block Date by HUD:

08/18/2024 by Denise Hall

Activity Draw Block Date by HUD:

08/18/2024 by Denise Hall

Total Budget:

Grant Number Total Budget Most Impacted and Distressed Budget

B-17-DM-48-0001 \$ 144,562.50 \$ 0.00
B-18-DP-48-0001 \$ 0.00 \$ 0.00

Total: \$ 144,562.50 \$ 0.00

Other Funds: \$ 0.00

Total: \$ 144,562.50

Benefit Report Type:

Direct (Households)

Proposed BeneficiariesTotalLowModLow/Mod%# Owner Households1000.00

of Households 100 0.00

Proposed Accomplishments
of Singlefamily Units

100

of Housing Units 100



Responsible Organization

Organization Type

Proposed Budget

Texas General Land Office

State Agency

\$ 144,562.50

Location Description:

State MID counties: Austin, Bastrop, Bee, Caldwell, Calhoun, Colorado, DeWitt, Gonzales, Grimes, Jackson, Lavaca, Lee, Matagorda, Polk, Sabine, Tyler, Walker, and Waller

Activity Description:

PREPS provides temporary repairs of up to \$20,000 for homes with less than \$17,000 in FEMA Verified Loss. The State cost share for this program is 10%.

Environmental Assessment: COMPLETED

Environmental Reviews: None

Activity Attributes: None

Activity Supporting Documents: None

Project #/

0011 / Affordable Rental Program



Grantee Activity Number: ARP_HMID_LMI

Activity Title: Affordable Rental Program

Activity Type:

Affordable Rental Housing

Project Number:

0011

Projected Start Date:

02/24/2019

Project Draw Block by HUD:

Not Blocked

Activity Draw Block by HUD:

Not Blocked

Block Drawdown By Grantee:

Not Blocked

National Objective:

Low/Mod: Benefit to low- and moderate-income persons/families

Activity Status:

Under Way

Project Title:

Affordable Rental Program

Projected End Date:

10/31/2021

Project Draw Block Date by HUD:

08/18/2024 by Denise Hall

Activity Draw Block Date by HUD:

08/18/2024 by Denise Hall

Total Budget:

Grant Number Total Budget Most Impacted and Distressed Budget

B-17-DM-48-0001 \$ 469,303,597.92 \$ 469,303,597.92

B-18-DP-48-0001 \$ 0.00 \$ 0.00

<u>Total:</u> \$ 469,303,597.92 \$ 469,303,597.92

Other Funds: \$ 0.00

Total: \$ 469,303,597.92

Benefit Report Type:

Direct (Households)

Proposed Beneficiaries Total Low Mod Low/Mod%

Renter Households 5645 4489 79.52 # of Households 5645 4489 79.52

Proposed Accomplishments Total

of Multifamily Units 5645
of Housing Units 5645
of Properties 68



Proposed budgets for organizations carrying out Activity:

Activity Supporting Documents:

Responsible Organization Organization Type Proposed Budget HCS 314, LLC For Profit \$ 0.00 Texas General Land Office \$ 390,140,000.00 State Agency **Location Description:** Affordable Rental Program in impacted areas. **Activity Description:** Developer will rehabilitate, reconstruct, or construct public housing and affordable multi-family housing projects in areas impacted by Hurricane Harvey - in accordance with the terms of the Contract and all attachments, applicable laws, regulations, and guidance. These activities will meet low to moderate income national objective. **Environmental Assessment: UNDERWAY Environmental Reviews:** None **Activity Attributes:** None

None



Grantee Activity Number: ARP_SMID_LMI

Activity Title: Affordable Rental Program

Activity Type:

Affordable Rental Housing

Project Number:

0011

Projected Start Date:

07/27/2019

Project Draw Block by HUD:

Not Blocked

Activity Draw Block by HUD:

Not Blocked

Block Drawdown By Grantee:

Not Blocked

National Objective:

Low/Mod: Benefit to low- and moderate-income persons/families

Activity Status:

Under Way

Project Title:

Affordable Rental Program

Projected End Date:

10/13/2021

Project Draw Block Date by HUD:

08/18/2024 by Denise Hall

Activity Draw Block Date by HUD:

08/18/2024 by Denise Hall

Total Budget:

Grant Number Total Budget Most Impacted and Distressed Budget

B-17-DM-48-0001 \$ 117,325,899.48 \$ 0.00 B-18-DP-48-0001 \$ 0.00 \$ 0.00

Total: \$117,325,899.48 \$0.00

Other Funds: \$ 0.00

Total: \$ 117,325,899.48

Benefit Report Type:

Direct (Households)

Proposed BeneficiariesTotalLowModLow/Mod%# Renter Households32628487.12

of Households 326 284 87.12

Proposed Accomplishments

of Multifamily Units

326

of Housing Units 326

of Targeted Section 3 Labor Hours

of Section 3 Labor Hours

of Total Labor Hours



Proposed budgets for organizations carrying out Activity:

OAKS TEXAS CITY, LLC Other \$ 0.00

Texas General Land Office State Agency \$97,535,000.00

Location Description:

Affordable Rental Program in impacted areas.

Activity Description:

Developer will rehabilitate, reconstruct, or construct public housing and affordable multi-family housing projects in areas impacted by Hurricane Harvey - in accordance with the terms of the Contract and all attachments, applicable laws, regulations, and guidance. These activities will meet low to moderate income national objective.

Environmental Assessment: UNDERWAY

Environmental Reviews: None

Activity Attributes: None

Activity Supporting Documents: None

Project #/

0012 / State-Managed Harris County Homeowner Assistance



Grantee Activity Number: HAP[Harris]_HMID_LMI

Activity Title: HC HAP State Run

Activity Type:

Rehabilitation/reconstruction of residential structures

Project Number:

0012

Projected Start Date:

12/13/2020

Project Draw Block by HUD:

Not Blocked

Activity Draw Block by HUD:

Not Blocked

Block Drawdown By Grantee:

Not Blocked

National Objective:

Low/Mod: Benefit to low- and moderate-income persons/families

Activity Status:

Under Way

Project Title:

State-Managed Harris County Homeowner

Projected End Date:

12/13/2021

Project Draw Block Date by HUD:

Activity Draw Block Date by HUD:

Total Budget:

Grant Number Total Budget Most Impacted and Distressed Budget

B-17-DM-48-0001 \$ 116,441,370.00 \$ 116,441,370.00 B-18-DP-48-0001 \$ 84,000,000.00 \$ 84,000,000.00

<u>Total:</u> **\$200,441,370.00 \$200,441,370.00**

Other Funds: \$ 0.00

Total: \$ 200,441,370.00

Benefit Report Type:

Direct (Households)

Proposed Beneficiaries	Total	Low	Mod	Low/Mod%
# Renter Households				0.0
# Owner Households	350		350	100.00
# of Households	350		350	100.00

Proposed Accomplishments
of Singlefamily Units

350

of Multifamily Units

of Housing Units 350

of Targeted Section 3 Labor Hours



of Section 3 Labor Hours

of Total Labor Hours

of Elevated Structures

140

of Substantially Rehabilitated Units

ELI Households (0-30% AMI)

Activity funds eligible for DREF (Ike Only)

#Units with other green

#Units deconstructed

#Sites re-used

#Units exceeding Energy Star

#Units with bus/rail access

#Low flow showerheads

#Low flow toilets

#Units with solar panels

#Dishwashers replaced

#Clothes washers replaced

#Refrigerators replaced

#Light fixtures (outdoors) replaced

#Light Fixtures (indoors) replaced

#Replaced hot water heaters

#Replaced thermostats

#Efficient AC added/replaced

#High efficiency heating plants

#Additional Attic/Roof Insulation

#Energy Star Replacement Windows

of Properties

Proposed budgets for organizations carrying out Activity:

Responsible Organization

Organization Type

Proposed Budget

Harris, County

Local Government

\$ 200,441,370.00

Location Description:

Activities shall take place in Harris County. Zip Codes 77001 - 77009, 77011-77096, 77098-77099, 77336, 77338-77339, 77345, 77346, 77357, 77375, 77377, 77379, 77383, 77388, 77389, 77396, 77401, 77411, 77413, 77429, 77433, 77447, 77449, 77450, 77477, 77479, 77484, 77489, 77491, 77493, 77494, 77502 - 77508, 77520 - 77521, 77523, 77530, 77532, 77536, 77546, 77547, 77562, 77571, 77572, 77581, 77586, 77587 and 77598.

Activity Description:

Provider may perform housing implementation services, at the discretion of the GLO, to assist the GLO in the operation of Housing Assistance Program(s) in Harris County. These activities will meet low to moderate income national objective.



Environmental Assessment:			
Environmental Reviews:	None		
Activity Attributes:	None		
Activity Supporting Documents	:	None	



Grantee Activity Number: HAP[Harris]_HMID_UN

Activity Title: HC HAP State Run

Activity Type:

Rehabilitation/reconstruction of residential structures

Project Number:

0012

Projected Start Date:

12/13/2020

Project Draw Block by HUD:

Not Blocked

Activity Draw Block by HUD:

Not Blocked

Block Drawdown By Grantee:

Not Blocked

National Objective:

Urgent Need: A community development need having a particular urgency because existing conditions pose a serious and immediate threat to the health and welfare of the community

NOT DIOCKEG

DIOCK DIAWGOWII By GI

Total Budget:

Grant Number Total Budget Most Impacted and Distressed Budget

Activity Status:

Projected End Date:

State-Managed Harris County Homeowner

Project Draw Block Date by HUD:

Activity Draw Block Date by HUD:

Project Title:

Under Way

12/13/2021

B-17-DM-48-0001 \$ 85,903,444.00 \$ 85,903,444.00

B-18-DP-48-0001 \$ 0.00 \$ 0.00

<u>Total:</u> \$85,903,444.00 \$85,903,444.00

Other Funds: \$ 0.00

Total: \$ 85,903,444.00

Benefit Report Type:

Direct (Households)

Proposed Beneficiaries	Total	Low	Mod	Low/Mod%
# Renter Households				0.0

Owner Households 150 0.00
of Households 150 0.00

Proposed Accomplishments Total

of Singlefamily Units 150

of Multifamily Units

of Housing Units 150



of Targeted Section 3 Labor Hours

of Section 3 Labor Hours

of Total Labor Hours

of Elevated Structures

60

of Substantially Rehabilitated Units

ELI Households (0-30% AMI)

Activity funds eligible for DREF (Ike Only)

#Units with other green

#Units deconstructed

#Sites re-used

#Units exceeding Energy Star

#Units with bus/rail access

#Low flow showerheads

#Low flow toilets

#Units with solar panels

#Dishwashers replaced

#Clothes washers replaced

#Refrigerators replaced

#Light fixtures (outdoors) replaced

#Light Fixtures (indoors) replaced

#Replaced hot water heaters

#Replaced thermostats

#Efficient AC added/replaced

#High efficiency heating plants

#Additional Attic/Roof Insulation

#Energy Star Replacement Windows

of Properties

Proposed budgets for organizations carrying out Activity:

Responsible Organization

Organization Type

Proposed Budget

Harris, County

Local Government

\$85,903,444.00

Location Description:

Activities shall take place in Harris County. Zip Codes 77001 - 77009, 77011-77096, 77098-77099, 77336, 77338-77339, 77345, 77346, 77357, 77365, 77373, 77375, 77377, 77379, 77383, 77388, 77389, 77396, 77401, 77411, 77413, 77429, 77433, 77447, 77449, 77450, 77477, 77479, 77484, 77489, 77491, 77493, 77494, 77502 - 77508, 77520 - 77521, 77523, 77530, 77532, 77536, 77546, 77547, 77562, 77571, 77572, 77581, 77586, 77587 and 77598.

Activity Description:

Provider may perform housing implementation services, at the discretion of the GLO, to assist the GLO in the operation of Housing Assistance Program(s) in Harris County. These activities will meet the urgent need national objective.



Environmental	Assessment:
----------------------	--------------------

Environmental Reviews: None

Activity Attributes: None

Activity Supporting Documents: None

Project # / 0013 / State-Managed City of Houston Homeowner Assistance



Grantee Activity Number: HAP[Houston]_HMID_LMI

Activity Title: City of Houston HAP

Activity Type:

Rehabilitation/reconstruction of residential structures

Project Number:

0013

Projected Start Date:

12/15/2020

Project Draw Block by HUD:

Not Blocked

Activity Draw Block by HUD:

Not Blocked

Block Drawdown By Grantee:

Not Blocked

National Objective:

Low/Mod: Benefit to low- and moderate-income persons/families

Activity Status:

Under Way

Project Title:

State-Managed City of Houston

Projected End Date:

12/15/2021

Project Draw Block Date by HUD:

Activity Draw Block Date by HUD:

Total Budget:

Grant Number Total Budget Most Impacted and Distressed Budget

B-17-DM-48-0001 \$ 213,269,855.00 \$ 213,269,855.00 B-18-DP-48-0001 \$ 84,000,000.00 \$ 84,000,000.00

Total: \$ 297,269,855.00 \$ 297,269,855.00

Other Funds: \$ 0.00

Total: \$ 297,269,855.00

Benefit Report Type:

Direct (Households)

Proposed Beneficiaries	Total	Low	Mod	Low/Mod%
# Renter Households				0.0
# Owner Households	1411		1411	100.00
# of Households	1411		1411	100.00

Proposed Accomplishments
of Singlefamily Units

1411

of Multifamily Units

of Housing Units 1411

of Targeted Section 3 Labor Hours



of Section 3 Labor Hours

of Total Labor Hours

of Elevated Structures

705

of Substantially Rehabilitated Units

ELI Households (0-30% AMI)

Activity funds eligible for DREF (Ike Only)

#Units with other green

#Units deconstructed

#Sites re-used

#Units exceeding Energy Star

#Units with bus/rail access

#Low flow showerheads

#Low flow toilets

#Units with solar panels

#Dishwashers replaced

#Clothes washers replaced

#Refrigerators replaced

#Light fixtures (outdoors) replaced

#Light Fixtures (indoors) replaced

#Replaced hot water heaters

#Replaced thermostats

#Efficient AC added/replaced

#High efficiency heating plants

#Additional Attic/Roof Insulation

#Energy Star Replacement Windows

of Properties

Proposed budgets for organizations carrying out Activity:

Responsible Organization

Organization Type

Proposed Budget

Houston, City of

Local Government

\$ 297,269,855.00

Location Description:

Activities to take place throughout in the City of Houston. Zip Codes 77001 - 77009, 77011 - 77051, 77053 - 77096, 77098, 77099, 77339, 77345, 77373, 77377, 77489 and 77530.

Activity Description:

Provider may perform housing implementation services, at the discretion of the GLO, to assist the GLO in the operation of Housing Assistance Program(s) in The City of Houston. These activities will meet low to moderate income national objective.



Environmental Assessment:			
Environmental Reviews:	None		
Activity Attributes:	None		
Activity Supporting Documents	:	None	



Grantee Activity Number: HAP[Houston]_HMID_UN

Activity Title: City of Houston HAP

Activity Type:

Rehabilitation/reconstruction of residential structures

Project Number:

0013

Projected Start Date:

12/15/2020

Project Draw Block by HUD:

Not Blocked

Activity Draw Block by HUD:

Not Blocked

Block Drawdown By Grantee:

Not Blocked

National Objective:

Urgent Need: A community development need having a particular urgency because existing conditions pose a serious and immediate

threat to the health and welfare of the community

Activity Status:

Under Way

Project Title:

State-Managed City of Houston

Projected End Date:

12/15/2021

Project Draw Block Date by HUD:

Activity Draw Block Date by HUD:

Total Budget:

Grant Number Total Budget Most Impacted and Distressed Budget

B-17-DM-48-0001 \$ 127,401,367.00 \$ 127,401,367.00

B-18-DP-48-0001 \$ 0.00 \$ 0.00

<u>Total:</u> **\$ 127,401,367.00 \$ 127,401,367.00**

Other Funds: \$ 0.00

Total: \$ 127,401,367.00

Benefit Report Type:

Direct (Households)

 Proposed Beneficiaries
 Total
 Low
 Mod
 Low/Mod%

 # Renter Households
 0.0

 # Owner Households
 605
 605
 100.00

 # of Households
 605
 605
 100.00

Proposed Accomplishments
of Singlefamily Units

Total

of Multifamily Units

of Housing Units 605



of Targeted Section 3 Labor Hours

of Section 3 Labor Hours

of Total Labor Hours

of Elevated Structures

302

of Substantially Rehabilitated Units

ELI Households (0-30% AMI)

Activity funds eligible for DREF (Ike Only)

#Units with other green

#Units deconstructed

#Sites re-used

#Units exceeding Energy Star

#Units with bus/rail access

#Low flow showerheads

#Low flow toilets

#Units with solar panels

#Dishwashers replaced

#Clothes washers replaced

#Refrigerators replaced

#Light fixtures (outdoors) replaced

#Light Fixtures (indoors) replaced

#Replaced hot water heaters

#Replaced thermostats

#Efficient AC added/replaced

#High efficiency heating plants

#Additional Attic/Roof Insulation

#Energy Star Replacement Windows

of Properties

Proposed budgets for organizations carrying out Activity:

Responsible OrganizationOrganization TypeProposed BudgetHouston, City ofLocal Government\$ 127,401,367.00

Location Description:

Activities to take place throughout in the City of Houston. Zip Codes 77001 - 77009, 77011 - 77051, 77053 - 77096, 77098, 77099, 77339, 77345, 77373, 77377, 77489 and 77530.

Activity Description:

Provider may perform housing implementation services, at the discretion of the GLO, to assist the GLO in the operation of Housing Assistance Program(s) in The City of Houston. These activities will meet the urgent need national objective.



Environmental Assessment:

Environmental Reviews: None

Activity Attributes: None

Activity Supporting Documents: None

Action Plan History

Version	Date
P-17-TX-48-HIM1 AP#14	01/28/2022
P-17-TX-48-HIM1 AP#13	10/29/2021
P-17-TX-48-HIM1 AP#12	07/29/2021
P-17-TX-48-HIM1 AP#11	05/04/2021
P-17-TX-48-HIM1 AP#10	01/25/2021
P-17-TX-48-HIM1 AP#9	10/22/2020
P-17-TX-48-HIM1 AP#8	07/29/2020
P-17-TX-48-HIM1 AP#7	04/29/2020
P-17-TX-48-HIM1 AP#6	03/04/2020
P-17-TX-48-HIM1 AP#5	01/28/2020
P-17-TX-48-HIM1 AP#4	10/30/2019
P-17-TX-48-HIM1 AP#3	07/30/2019
P-17-TX-48-HIM1 AP#2	06/06/2019
P-17-TX-48-HIM1 AP#1	04/30/2019

