Action Plan

Grantee: Texas - GLO

Grant: P-17-TX-48-HIM1

Total Budget:

Status:	Submitted - Await for Review				
Grant Number	LOCCS Authorized Amount	Grant Award Amount	Estimated PI/RL Funds	Total Budget	
B-17-DM-48-0001	\$ 5,024,215,000.00	\$ 5,024,215,000.00	\$ 0.00	\$ 5,024,215,000.00	
B-18-DP-48-0001	\$ 652,175,000.00	\$ 652,175,000.00	\$ 0.00	\$ 652,175,000.00	
<u>Total:</u>	\$ 5,676,390,000.00	\$ 5,676,390,000.00	\$ 0.00	\$ 5,676,390,000.00	

Funding Sources

No Funding Sources Found

Narratives

Disaster Damage:

In 2017, communities that had not yet had a chance to fully recover from the 2015 and 2016 floods were impacted again. Hurricane Harvey, a regenerated tropical depression, made landfall on August 25, 2017, as a Category 4 hurricane, bringing with it extreme wind gusts and, in some places, up to 60 inches of rain in 5 days. The hurricane caused catastrophic flooding and at least 82 human fatalities,due in part to the weather system stalling over the Texas coast. The windspeeds recorded over South Texas may have been underestimated, especially near the coast and close to the eyewall of Hurricane Harvey, as many observation stations were disabled prior to landfall of the eye of the hurricane; however, a peak wind gust of 150 mph was reported near Rockport.

Hurricane Harvey made landfall twice and is viewed by many as three separate events: the initial landfall in Aransas County; unprecedented rainfall in the Houston metroplex and surrounding areas; and the second landfall on August 29, 2017, in southeast Texas near the cities of Orange, Beaumont, and Port Arthur. These events caused not only wind damage but also widespread flooding.

The 49 CDBG-DR eligible counties affected by Hurricane Harvey cover 15 percent or 39,496 square miles of land area in the state and contain approximately 32 percent of the state's population. The land area affected is roughly the size of the state of Kentucky.7 Nearly 8.9 million Texans live in the affected counties.

The two catastrophic characteristics of Hurricane Harvey: (1) hurricane-force winds and (2) a slow-moving storm bringing historic rainfall and flooding.

By the time the rain stopped, Hurricane Harvey had dumped almost a year's worth of rainfall in just a few days. So much rain fell during the hurricane that the National Weather Service had to update the color charts on their graphics in order to effectively map it. Two additional shades of purple were added to represent rainfall totals for 20-30 inches and "greater than 40 inches" ranges.



Recovery Needs:

Recognizing the state's long and well-documented history of flooding, hurricanes, wildfires, and droughts, as well as its ongoing efforts to mitigate future disaster effects in its most vulnerable Page 17 of 213 areas, the GLO continues its commitment to rebuilding while prioritizing resiliency. In assessing unmet needs, it is important to consider the additional costs of safeguarding housing and community infrastructure investments from future disasters. As such, Texas will not only assess projects and consider state-run programs that replace or repair lost property but will also seek to invest resources in efforts that promise to mitigate damage from a wide range future disaster types. Although this can increase costs initially, mitigating efforts can greatly reduce the cost of future damages by a ratio of 6:1. The success of this long-term recovery practice was seen firsthand during Hurricane Harvey. Resilient-enhanced projects from previous CDBG-DR efforts suffered less damage from Hurricane Harvey: construction projects designed to prevent future flooding, mitigate further loss, and decrease evacuation times.

Single family home resiliency solutions are expected to add approximately 10 to 15 percent to the total cost per home; multi-family resiliency solutions add 15 to 20 percent to the total cost per project; and infrastructure resiliency solutions add 15 to 20 percent to the total cost per project. Resiliency solutions are varied and dependent on the respective area's Threat and Hazard Identification and Risk Assessment (THIRA).

Single family home resiliency solutions may include elevating the first floor of habitable area; breakaway ground floor walls; reinforced roofs; storm shutters; use of ENERGY STAR appliances and fixtures; and mold and mildew resistant products. Multi-family resiliency solutions include elevation; retention basins; fire-safe landscaping; firewalls; and landscaped floodwalls.

Buyout programs support hazard mitigation, floodplain management goals, and resiliency by removing homeowners from the floodplain, thus eliminating vulnerability to future flooding situations. After homes are purchased, the structures are demolished or relocated. The land reverts to a natural floodplain, converts into a retention area, or is retained as green space for recreational purposes. The buyout option serves multiple objectives and provides a resiliency option versus rebuilding within a floodplain. Buyouts help prevent repetitive loss and extreme risk to human health and safety. Buyouts conducted sooner rather than later prevent homeowners from making repairs and investing funds in properties that they then may not want to sell.

Project Summary

Project #	Project Title	Grantee Activity #	Activity Title	Grantee Program
0001	Administration	ADMIN[INF PD HOLDING]	Administration	
		ADMIN[LBAP PD HOLDING]		
		ADMINISTRATION		
		HCADMIN_DA_NA_19-147- 002-B490 HouADMIN DA NA 21-134-	HOLL Administration	
		000-C788	1100 /tallilliotration	
0002	Planning	HCPLAN_DA_NA_19-147- 002-B490	Harris County Planning	
		HouPLN_DA_NA_21-134- 000-C788	HOU Planning	
		PLANNING	State Planning	
0003	City of Houston	HouBP_DA_LMI_21-134-000- C788_ACQ	HOU Buyout	
		HouBP_DA_LMI_21-134-000- C788 RA	HOU Relocation Assistance	
		HouERP_DA_LMI_21-134- 000-C788	HOU Economic Revitalization	
		HouHBAP_DA_LMI_21-134- 000-C788	HOU Homebuyer Assistance	
		HouHBAP_DA_UN_21-134- 000-C788		
		HouHoAP[CM]_DA_LMI_21-	HOU HAP City Managed	
		134-000-C788	Rehab. and Recon.	
		HouHoAP[CM]_DA_UN_21- 134-000-C788		
		HouHoAP[Reimb]_DA_LMI_2 1-134-000-C788	HOU HAP Reimbursement	
		HouHoAP[Reimb]_DA_UN_2 1-134-000-C788		



HouMFRP_DA_LMI_21-134- HOU Multifamily Rental 000-C788 HouPS_DA_LMI_21-134-000- HOU Public Services C788 HouSFDP_DA_LMI_21-134- HOU Single Family Development 000-C788 HouSRP_DA_LMI_21-134-**HOU Small Rental** 000-C788 0004 Harris County HCARP_DA_LMI_19-147-HC Affordable Rental Program 002-B490 HCARP_DA_LMI_19-147-002-B490_PS HCBP_DA_LMH_19-147-HC Buyout & Acquisition 002-B490_HA HCBP DA LMHI 19-147-002-B490_HI HCBP_DA_LMHI_19-147-002-B490 RA HCBP_DA_LMI_19-147-002-B490_ACQ HCComBP_DA_LMI_19-147- HC Commercial Buyout 002-B490_ACQ HCComBP_DA_LMI_19-147-002-B490_RA HCCompApp_DA_LMI_19-Flood and Drainage Facilities 147-002-B490_F&D HCCompApp_DA_LMI_19-**Public Facilities** 147-002-B490_PF HCCompApp_DA_LMI_19-**Public Services** 147-002-B490_PS HCCompApp_DA_LMI_19-Sewer Facilities 147-002-B490_SF HCCompApp DA UN 19-Flood and Drainage 147-002-B490_F&D HCHAP_DA_LMI_19-147-HC HAP 002-B490 HCHAP_DA_LMI_19-147-002-B490_PS HCHAP_DA_UN_19-147-002-B490 HCHAP DA UN 19-147-002-B490_PS HCHRP_DA_LMI_19-147-**HC** Reimbursement 002-B490 HCHRP_DA_UN_19-147-002-B490 HCMOD_DA_LMI_19-147-Flood and Drainage Facilities 002-B490_F&D HCMOD_DA_LMI_19-147-**Public Facilities** 002-B490_PF HCMOD_DA_LMI_19-147-Sewer Facilities 002-B490_SF HCMOD_DA_UN_19-147-Flood and Drainage 002-B490_F&D HCMOD_DA_UN_19-147-**Public Facilities** 002-B490_PF HCPS_DA_LMI_19-147-002- Public Services B490 HCSFNC_DA_LMI_19-147-HC Single Family New 002-B490 Construction HAP[AACOG]_SMID_LMI 0005 HAP - AACOG Homeowner Assistance Program HAP[AACOG]_SMID_UN HAP[BVCOG]_SMID_LMI HAP - BVCOG HAP[BVCOG]_SMID_UN HAP[CAPCOG]_HMID_LMI HAP - CAPCOG HAP[CAPCOG]_SMID_LMI HAP[CAPCOG]_SMID_UN HAP[CBCOG]_HMID_LMI HAP - CBCOG

3

HAP[CBCOG]_HMID_UN HAP[CBCOG]_SMID_LMI HAP[CBCOG]_SMID_UN HAP[DETCOG]_HMID_LMI HAP - DETCOG HAP[DETCOG]_HMID_UN HAP[DETCOG]_SMID_LMI HAP[DETCOG]_SMID_UN HAP[GCRPC]_HMID_LMI HAP - GCRPC HAP[GCRPC]_HMID_UN HAP[GCRPC]_SMID_LMI HAP[GCRPC]_SMID_UN HAP[HGAC]_HMID_LMI HAP - HGAC HAP[HGAC]_HMID_UN HAP[HGAC]_SMID_LMI HAP[HGAC]_SMID_UN HAP[SETRPC]_HMID_LMI HAP - SETRPC HAP[SETRPC]_HMID_UN INF[Subrecipient Reserve] Local Infrastructure Program INF_HMID_LMB_20-065-136- Buyout Program C491_MontgomeryCounty_A INF_HMID_LMH_20-065-Buyout Program -Homeownership Assistance 136-C491_MontgomeryCounty_H INF_HMID_LMH_20-065-**Buyout Program - Relocation** 136-Assistance C491_MontgomeryCounty_R INF_HMID_LMHI_20-065-Acquisition - Housing 092-C257_FortBendCounty Incentives INF_HMID_LMHI_20-065-Buyout Program - Housing 136-Incentives C491_MontgomeryCounty_HI INF_HMID_LMI_20-065-001- Street Improvements B947_Galveston INF_HMID_LMI_20-065-003- Sewer Facilities B965_Liberty INF_HMID_LMI_20-065-004-B995_Sinton INF_HMID_LMI_20-065-006- Flood and Drainage Facilities C004_GalvestonCounty INF_HMID_LMI_20-065-007- Sewer Facilities C010_ChambersCounty INF_HMID_LMI_20-065-008- Flood and Drainage Facilities C011 IowaColony INF_HMID_LMI_20-065-009-C022_Cleveland_F&D INF_HMID_LMI_20-065-009- Sewer Facilities C022_Cleveland_SF INF_HMID_LMI_20-065-010-C027 Conroe INF_HMID_LMI_20-065-013- Street Improvements C049_JasperCounty



0006

Local Infrastructure Program

C053_Shepherd INF_HMID_LMI_20-065-

INF_HMID_LMI_20-065-014- Sewer Facilities

017-C058 Anahuac

INF_HMID_LMI_20-065-018- Street Improvements C064_PolkCounty INF_HMID_LMI_20-065-022-C079_EastBernard INF_HMID_LMI_20-065-024- Sewer Facilities C083_Angleton INF_HMID_LMI_20-065-025-C086_Mathis INF_HMID_LMI_20-065-026- Flood and Drainage Facilities C093 SantaFe F&D INF_HMID_LMI_20-065-026- Street Improvements C093_SantaFe_SI INF HMID_LMI_20-065-027-C092_Nome INF_HMID_LMI_20-065-028- Water Facilities C091_FayetteCounty INF_HMID_LMI_20-065-029- Flood and Drainage Facilities C096 Dickinson INF_HMID_LMI_20-065-031-C101_Jasper INF_HMID_LMI_20-065-034- Sewer Facilities C113_Pinehurst_SF INF_HMID_LMI_20-065-034- Street Improvements C113_Pinehurst_SI INF_HMID_LMI_20-065-037-C118_Brookside INF_HMID_LMI_20-065-039-C120 Groves SI INF_HMID_LMI_20-065-040- Sewer Facilities C121_Woodloch INF_HMID_LMI_20-065-042- Flood and Drainage Facilities C128_Hitchcock_F&D INF_HMID_LMI_20-065-042- Sewer Facilities C128_Hitchcock_SF INF_HMID_LMI_20-065-043- Street Improvements C129 Liverpool INF_HMID_LMI_20-065-045- Flood and Drainage Facilities C131_HolidayLakes INF_HMID_LMI_20-065-046- Sewer Facilities C138_Rosenberg INF_HMID_LMI_20-065-049- Street Improvements C156_China INF_HMID_LMI_20-065-050- Sewer Facilities C158_Freeport INF_HMID_LMI_20-065-054- Flood and Drainage Facilities C164_Fulton_F&D INF_HMID_LMI_20-065-054- Street Improvements C164_Fulton_SI INF_HMID_LMI_20-065-055- Flood and Drainage Facilities C165_Victoria INF_HMID_LMI_20-065-057-C169_Refugio_F&D INF_HMID_LMI_20-065-057- Sewer Facilities C169_Refugio_SF INF_HMID_LMI_20-065-057- Street Improvements C169_Refugio_SI INF_HMID_LMI_20-065-057- Water Facilities C169_Refugio_WF INF HMID LMI 20-065-060- Public Facilities C175_Alvin_PF INF_HMID_LMI_20-065-060- Sewer Facilities C175_Alvin_SF INF_HMID_LMI_20-065-060- Water Facilities C175_Alvin_WF INF_HMID_LMI_20-065-061- Sewer Facilities C176_WestColumbia INF_HMID_LMI_20-065-062- Street Improvements C180_WallerCounty INF_HMID_LMI_20-065-064- Flood and Drainage Facilities C182_CalhounCounty_F&



INF HMID LMI 20-065-064- Public Facilities C182_CalhounCounty_PF

INF HMID LMI 20-065-066-C192_Robstown

INF_HMID_LMI_20-065-068- Street Improvements C194 Bayside

INF_HMID_LMI_20-065-069- Flood and Drainage Facilities C195_Lumberton

INF_HMID_LMI_20-065-070- Street Improvements

C196_Woodsboro

INF_HMID_LMI_20-065-071- Flood and Drainage Facilities

C198_PortLavaca_F&D

INF_HMID_LMI_20-065-071- Street Improvements

C198_PortLavaca_SI

INF_HMID_LMI_20-065-072- Flood and Drainage Facilities C199_VillageofJonesCreek

INF_HMID_LMI_20-065-073- Sewer Facilities

C200_Kirbyville

INF_HMID_LMI_20-065-077- Flood and Drainage Facilities C219 MissouriCity

INF_HMID_LMI_20-065-078-C221_SanPatricioCounty

INF_HMID_LMI_20-065-080- Sewer Facilities

C233_Richwood

INF_HMID_LMI_20-065-081- Flood and Drainage Facilities

C234_Wharton

INF_HMID_LMI_20-065-082- Street Improvements

C235_PattonVillage

INF_HMID_LMI_20-065-083- Flood and Drainage Facilities

C236_TexasCity

INF_HMID_LMI_20-065-084- Water Facilities

C243_PortNeches_WF

INF_HMID_LMI_20-065-086- Flood and Drainage Facilities

C247_Ingleside

INF_HMID_LMI_20-065-087- Sewer Facilities

C248_TylerCounty_SF

INF_HMID_LMI_20-065-087- Street Improvements

C248_TylerCounty_SI

INF_HMID_LMI_20-065-087- Water Facilities

C248_TylerCounty_WF

INF_HMID_LMI_20-065-088- Sewer Facilities

C249_SourLake_SF

INF_HMID_LMI_20-065-090- Flood and Drainage Facilities

C252_Rockport

INF_HMID_LMI_20-065-091- Public Facilities

C254_NuecesCounty_PF

INF_HMID_LMI_20-065-091- Street Improvements

C254_NuecesCounty_SI

INF_HMID_LMI_20-065-092- Acquisition General

C257_FortBendCounty_ACQ

C257_FortBendCounty_F&D

INF_HMID_LMI_20-065-092- Flood and Drainage Facilities

INF_HMID_LMI_20-065-093- Street Improvements

C261_SanJacintoCounty

INF_HMID_LMI_20-065-094- Flood and Drainage Facilities

C262_VictoriaCounty_F&D

6

INF_HMID_LMI_20-065-094- Street Improvements



C262_VictoriaCounty_SI Street Improvements INF_HMID_LMI_20-065-095-C264_LibertyCounty INF_HMID_LMI_20-065-097-C269_Taft INF_HMID_LMI_20-065-098- Flood and Drainage C270_AransasCounty_F&D INF_HMID_LMI_20-065-098- Street Improvements C270_AransasCounty_SI INF_HMID_LMI_20-065-101-C274_NewtonCounty INF HMID LMI 20-065-102- Flood and Drainage Facilities C275_Silsbee INF_HMID_LMI_20-065-105-C287_LaMarque INF_HMID_LMI_20-065-106-C288_Pearland INF_HMID_LMI_20-065-107-C294_WhartonCounty_F&D INF_HMID_LMI_20-065-107- Sewer Facilities C294_WhartonCounty_SF INF_HMID_LMI_20-065-109- Flood and Drainage Facilities C303_AransasPass_F&D INF_HMID_LMI_20-065-109- Sewer Facilities C303_AransasPass_SF INF_HMID_LMI_20-065-110- Flood and Drainage Facilities C306_RefugioCounty_F&D INF_HMID_LMI_20-065-110- Public Facilities C306_RefugioCounty_PF INF_HMID_LMI_20-065-110- Sewer Facilities C306_RefugioCounty_SF INF_HMID_LMI_20-065-110- Street Improvements C306_RefugioCounty_SI INF_HMID_LMI_20-065-110- Water Facilities C306_RefugioCounty_WF INF_HMID_LMI_20-065-113- Flood and Drainage Facilities C310_Baytown INF_HMID_LMI_20-065-114- Sewer Facilities C313_Gregory INF_HMID_LMI_20-065-115- Flood and Drainage Facilities C366_Austwell_F&D INF_HMID_LMI_20-065-115- Public Facilities C366_Austwell_PF INF_HMID_LMI_20-065-115- Sewer Facilities C366_Austwell_SF INF_HMID_LMI_20-065-115- Water Facilities C366_Austwell_WF INF_HMID_LMI_20-065-117- Street Improvements C378_PlumGrove INF_HMID_LMI_20-065-118- Flood and Drainage Facilities C388 BrazoriaCounty INF_HMID_LMI_20-065-119-C390_WestOrange_F&D INF_HMID_LMI_20-065-119- Public Facilities C390_WestOrange_PF INF_HMID_LMI_20-065-119- Sewer Facilities C390_WestOrange_SF INF_HMID_LMI_20-065-119- Street Improvements C390_WestOrange_SI INF_HMID_LMI_20-065-120- Flood and Drainage Facilities C407_Vidor_F&D



INF_HMID_LMI_20-065-120- Street Improvements C407_Vidor_SI INF HMID LMI 20-065-121- Flood and Drainage Facilities C408_JeffersonCounty_F&D INF_HMID_LMI_20-065-123- Street Improvements C430_MatagordaCounty_SI INF_HMID_LMI_20-065-127- Sewer Facilities C438_Danbury INF_HMID_LMI_20-065-135-C481_MontBelvieu INF_HMID_LMI_20-065-136- Flood and Drainage C491_MontgomeryCounty_F &D INF_HMID_LMI_20-065-140-C594_Orange_F&D INF_HMID_LMI_20-065-140- Public Facilities C594_Orange_PF INF_HMID_LMI_20-065-142- Flood and Drainage C782_PortArthur_F&D INF_HMID_LMI_20-065-144- Water Facilities C843_Beaumont_WF INF_HMID_LMI_20-065-145- Flood and Drainage C857_HardinCounty_F&D INF_HMID_LMI_20-065-145- Public Facilities C857_HardinCounty_PF INF HMID LMI 20-065-145- Street Improvements C857_HardinCounty_SI INF_HMID_LMI_20-065-146- Flood and Drainage C865_RoseCity_F&D INF HMID LMI 20-065-152- Sewer Facilities C921_Kountze_SF INF_HMID_LMI_20-065-152- Street Improvements C921_Kountze_SI INF_HMID_LMI_ProjectDeliv Acquisition Project Delivery ery[H5b]_ACQ INF_HMID_LMI_ProjectDeliv Project Delivery for Flood and ery[H5b]_F&D **Drainage Facilities** INF_HMID_LMI_ProjectDeliv Homeownership Assistance ery[H5b]_HA **Project Delivery** INF_HMID_LMI_ProjectDeliv Housing Incentives Project ery[H5b]_HI Delivery INF_HMID_LMI_ProjectDeliv **Public Facilities Project** ery[H5b]_PF Delivery INF_HMID_LMI_ProjectDeliv Relocation Assistance Project ery[H5b]_RA Delivery INF_HMID_LMI_ProjectDeliv Street Improvements Project ery[H5b]_SI Delivery INF_HMID_LMI_ProjectDeliv Water/Sewer Facilities Project ery[H5b]_WSF Delivery INF_HMID_NA_20-065-098-Planning Study C270_AransasCounty_PLAN INF HMID NA 20-065-107-C294_WhartonCounty_PLAN INF_HMID_NA_20-065-120-C407 Vidor PLAN

INF_HMID_NA_20-065-120-C407_Vidor_PLAN INF_HMID_NA_20-065-121-C408_JeffersonCounty_PLA N

INF_HMID_NA_ProjectDelive Planning Project Delivery ry[H5b]_PLAN



INF_HMID_SB_20-065-120-	Clearance and Demolition
C407_Vidor_C&D INF_HMID_UN_20-065-013-	Street Improvements
C049_JasperCounty INF_HMID_UN_20-065-027-	
C092_Nome INF_HMID_UN_20-065-029-	Flood and Drainage Facilities
C096_Dickinson INF_HMID_UN_20-065-039-	Sewer Facilities
C120_Groves_SF INF_HMID_UN_20-065-039-	Street Improvements
C120_Groves_SI INF_HMID_UN_20-065-049- C156_China	
INF_HMID_UN_20-065-069-	
C195_Lumberton INF_HMID_UN_20-065-079- C231_ColoradoCounty	Flood and Drainage Facilities
INF_HMID_UN_20-065-084- C243_PortNeches_SF	Sewer Facilities
INF_HMID_UN_20-065-087- C248_TylerCounty_WF	Water Facilities
INF_HMID_UN_20-065-089-	Flood and Drainage Facilities
C250_Katy INF_HMID_UN_20-065-090-	
C252_Rockport INF_HMID_UN_20-065-093- C261_SanJacintoCounty	Street Improvements
INF_HMID_UN_20-065-094- C262_VictoriaCounty_F&D	Flood and Drainage Facilities
INF_HMID_UN_20-065-095-	Street Improvements
C264_LibertyCounty INF_HMID_UN_20-065-098- C270_AransasCounty_PF	Public Facilities
INF_HMID_UN_20-065-106- C288_Pearland	Flood and Drainage Facilities
INF_HMID_UN_20-065-107- C294_WhartonCounty_F&D	
INF_HMID_UN_20-065-107- C294_WhartonCounty_SF	Sewer Facilities
INF_HMID_UN_20-065-107-	Water Facilities
C294_WhartonCounty_WF	water raciities
INF_HMID_UN_20-065-109- C303_AransasPass_F&D	Flood and Drainage Facilities
INF_HMID_UN_20-065-110- C306_RefugioCounty_PF	Public Facilities
INF_HMID_UN_20-065-110- C306_RefugioCounty_SI	Street Improvements
INF_HMID_UN_20-065-114-	Sewer Facilities
C313_Gregory INF_HMID_UN_20-065-120- C407_Vidor_F&D	Flood and Drainage Facilities
INF_HMID_UN_20-065-120-	Street Improvements
C407_Vidor_SI INF_HMID_UN_20-065-121- C408_JeffersonCounty_F&D	Flood and Drainage
INF_HMID_UN_20-065-123- C430_MatagordaCounty_S	Street Improvements



Street Improvements INF_HMID_UN_20-065-125-Water Facilities C436_WoodbranchVillage INF_HMID_UN_20-065-126- Flood and Drainage Facilities C437 Dayton INF_HMID_UN_20-065-127- Sewer Facilities C438_Danbury INF_HMID_UN_20-065-129- Flood and Drainage C440_Portland INF_HMID_UN_20-065-130- Sewer Facilities C441_Manvel_SF INF_HMID_UN_20-065-130-Water Facilities C441 Manvel WF INF_HMID_UN_20-065-131- Flood and Drainage C442_Simonton INF_HMID_UN_20-065-133-C445_CorpusChristi INF_HMID_UN_20-065-134-C451_Friendswood INF_HMID_UN_20-065-136- Buyout Program C491_MontgomeryCounty_A

INF_HMID_UN_20-065-136- Buyout Program - Housing C491_MontgomeryCounty_HI Incentives

INF_HMID_UN_20-065-136- Buyout Program - Relocation C491_MontgomeryCounty_R Assistance A

INF_HMID_UN_20-065-140- Flood and Drainage C594_Orange_F&D
INF_HMID_UN_20-065-140- Public Facilities C594_Orange_PF
INF_HMID_UN_20-065-141- Flood and Drainage C780_LeagueCity_F&D

INF_HMID_UN_20-065-143-C811_PortAransas_F&D

INF_HMID_UN_20-065-145- Public Facilities C857_HardinCounty_PF

INF_HMID_UN_20-065-147- Street Improvements C902_BevilOaks_SI INF_HMID_UN_20-065-148-C903_RoseHillAcres_SI

INF_HMID_UN_20-065-149- Flood and Drainage C905_Nederland_F&D INF_HMID_UN_20-065-150- Flood and Drainage Facilities C911_OrangeCounty_F&D

INF_HMID_UN_20-065-151- Street Improvements C916_TaylorLanding_SI

INF_HMID_UN_20-065-153- Flood and Drainage Facilities C929_BridgeCity_F&D INF_HMID_UN_20-065-153-Water Facilities C929_BridgeCity_WF INF_HMID_UN_20-065-154- Flood and Drainage C933_PineForest_F&D INF_HMID_UN_ProjectDelive Acquisition Project Delivery ry[H5b]_ACQ INF_HMID_UN_ProjectDelive Clearance and Demolition ry[H5b]_C&D **Project Delivery** INF_HMID_UN_ProjectDelive Flood and Drainage Project ry[H5b]_F&D Delivery INF_HMID_UN_ProjectDelive Housing Incentives Project

Delivery

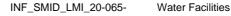


ry[H5b]_HI

INF_HMID_UN_ProjectDelive Public Facilities Project ry[H5b]_PF Delivery INF_HMID_UN_ProjectDelive Relocation Assistance Project ry[H5b]_RA Delivery INF_HMID_UN_ProjectDelive Street Improvements Project ry[H5b] SI Delivery INF_HMID_UN_ProjectDelive Water/Sewer Facilities Project ry[H5b]_WSF Delivery INF_SMID_LMI_20-065-002- Flood and Drainage Facilities B964_Moulton INF_SMID_LMI_20-065-011- Sewer Facilities C032_EagleLake INF_SMID_LMI_20-065-012- Street Improvements C039_Goliad INF_SMID_LMI_20-065-015- Flood and Drainage Facilities C054 NewWaverly INF_SMID_LMI_20-065-016- Sewer Facilities C056_BeeCounty_SF INF_SMID_LMI_20-065-016- Water Facilities C056_BeeCounty_WF INF_SMID_LMI_20-065-019- Sewer Facilities C065_PrairieView INF_SMID_LMI_20-065-020- Flood and Drainage Facilities C066_CaldwellCounty INF_SMID_LMI_20-065-023- Sewer Facilities C082_Ganado INF_SMID_LMI_20-065-030- Flood and Drainage Facilities C097_Columbus INF_SMID_LMI_20-065-032- Sewer Facilities C109_Edna INF_SMID_LMI_20-065-033-C111_LaWard_SF INF_SMID_LMI_20-065-033- Water Facilities C111 LaWard WF INF_SMID_LMI_20-065-035- Public Facilities C115_Wallis_PF INF_SMID_LMI_20-065-035- Sewer Facilities C115_Wallis_SF INF_SMID_LMI_20-065-036- Flood and Drainage Facilities C116 Hallettsville INF_SMID_LMI_20-065-038-C119_Brookshire_F&D INF_SMID_LMI_20-065-038- Street Improvements C119_Brookshire_SI INF_SMID_LMI_20-065-041- Flood and Drainage Facilities C122_KarnesCounty INF SMID LMI 20-065-044- Street Improvements C130_Smiley INF_SMID_LMI_20-065-047- Public Facilities C139_Gonzales INF_SMID_LMI_20-065-048- Flood and Drainage Facilities C142_BayCity INF_SMID_LMI_20-065-051-C160_Nixon INF_SMID_LMI_20-065-052-C162_lola INF_SMID_LMI_20-065-053-C163_Shiner INF_SMID_LMI_20-065-056-C167_Bedias INF_SMID_LMI_20-065-058-C170_Somerville INF SMID LMI 20-065-059-C171_ToddMission_F&D INF_SMID_LMI_20-065-059- Street Improvements C171_ToddMission_SI INF_SMID_LMI_20-065-063- Flood and Drainage Facilities C181_Cuero_F&D INF_SMID_LMI_20-065-063- Sewer Facilities C181 Cuero SF INF_SMID_LMI_20-065-063- Street Improvements C181_Cuero_SI



INF_SMID_LMI_20-065-063- Water Facilities C181_Cuero_WF INF_SMID_LMI_20-065-064- Flood and Drainage C182_CalhounCounty_F&D INF_SMID_LMI_20-065-065- Street Improvements C184_AustinCounty INF_SMID_LMI_20-065-067- Sewer Facilities C193_Hempstead_SF INF_SMID_LMI_20-065-067- Water Facilities C193_Hempstead_WF INF_SMID_LMI_20-065-074- Street Improvements C201_Yorktown INF_SMID_LMI_20-065-075- Sewer Facilities C203_Gonzales_SF INF_SMID_LMI_20-065-076- Flood and Drainage Facilities C218_PointComfort_F&D INF_SMID_LMI_20-065-076- Street Improvements C218_PointComfort_SI INF_SMID_LMI_20-065-076- Water Facilities C218_PointComfort_WF INF_SMID_LMI_20-065-079- Flood and Drainage Facilities C231_ColoradoCounty INF_SMID_LMI_20-065-085-C246_Yoakum_F&D INF_SMID_LMI_20-065-085- Public Facilities C246_Yoakum_PF INF_SMID_LMI_20-065-085- Sewer Facilities C246_Yoakum_SF INF_SMID_LMI_20-065-085- Street Improvements C246_Yoakum_SI INF_SMID_LMI_20-065-085- Water Facilities C246_Yoakum_WF INF_SMID_LMI_20-065-096- Street Improvements C267_JacksonCounty INF_SMID_LMI_20-065-099-C271_GoliadCounty_SI INF_SMID_LMI_20-065-099- Water Facilities C271_GoliadCounty_WF INF SMID LMI 20-065-100- Flood and Drainage Facilities C273_GrimesCounty INF_SMID_LMI_20-065-103- Public Facilities C278_Seadrift_PF INF_SMID_LMI_20-065-103- Sewer Facilities C278_Seadrift_SF INF_SMID_LMI_20-065-103- Water Facilities C278_Seadrift_WF INF_SMID_LMI_20-065-104- Street Improvements C279_WalkerCounty INF_SMID_LMI_20-065-108-C295 Palacios INF_SMID_LMI_20-065-111- Flood and Drainage Facilities C308_MilamCounty INF_SMID_LMI_20-065-112-C309_Waelder_F&D INF_SMID_LMI_20-065-112- Sewer Facilities C309_Waelder_SF INF_SMID_LMI_20-065-123- Flood and Drainage Facilities C430_MatagordaCounty_F& D INF_SMID_LMI_20-065-123- Sewer Facilities C430_MatagordaCounty_SF





123- Water Facilities C430_MatagordaCounty_WF

INF_SMID_LMI_20-065-139- Flood and Drainage C527_BastropCounty_F&D

INF_SMID_LMI_ProjectDelive Flood and Drainage Project ry[H5b]_F&D Delivery
INF_SMID_LMI_ProjectDelive Public Facilities Project ry[H5b]_PF Delivery

INF_SMID_LMI_ProjectDelive Street Improvements Project ry[H5b]_SI Delivery

INF_SMID_LMI_ProjectDelive Water/Sewer Facilities Project ry[H5b]_WSF Delivery

INF_SMID_NA_20-065-021- Infrastructure Planning Study C076_SabineCounty

INF_SMID_NA_20-065-139- Planning Study C527_BastropCounty_PLAN

INF_SMID_NA_ProjectDelive Planning Project Delivery ry[H5b]_PLAN

INF_SMID_UN_20-065-047- Water Facilities C139_Gonzales INF_SMID_UN_20-065-064- Public Facilities

C182_CalhounCounty_PF
INF_SMID_UN_20-065-065- Street Improvements
C184_AustinCounty

INF_SMID_UN_20-065-096-

C267_JacksonCounty
INF_SMID_UN_20-065-099- Public Facilities
C271_GoliadCounty_PF

INF_SMID_UN_20-065-104- Street Improvements
C279_WalkerCounty
INF_SMID_UN_20-065-104- Flood and Drainage Facilities
C279_WalkerCounty_F&D

INF_SMID_UN_20-065-111- Street Improvements C308_MilamCounty INF_SMID_UN_20-065-116- Flood and Drainage Facilities

C377_Anderson
INF_SMID_UN_20-065-123- Sewer Facilities
C430_MatagordaCounty_SF

INF_SMID_UN_20-065-124- Street Improvements C435_LeeCounty INF_SMID_UN_20-065-128- Flood and Drainage C439_Huntsville_F&D

INF_SMID_UN_20-065-128C439_Huntsville_SI
INF_SMID_UN_20-065-132Water Facilities

C443_Sealy
INF_SMID_UN_20-065-137- Flood and Drainage
C503_Katy

INF_SMID_UN_20-065-139-C527_BastropCounty_F&D INF_SMID_UN_20-065-139-C527_BastropCounty_SI INF_SMID_UN_ProjectDelive ry[H5b]_F&D

Street Improvements
Flood and Drainage Project

INF_SMID_UN_ProjectDelive Public Facilities Project ry[H5b]_PF Delivery
INF_SMID_UN_ProjectDelive Street Improvements Project pelivery
INF_SMID_UN_ProjectDelive Delivery

INF_SMID_UN_ProjectDelive Water/Sewer Facilities Project ry[H5b]_WSF Delivery

Local Buyout and Acquisition

Program

LBAP_HMID_LMA_20-066- Buyout Program

LBAP_HMID_LMA_20-066001B956_MontgomeryCounty
LBAP_HMID_LMA_20-066022-C166_RoseCity
LBAP_HMID_LMA_20-066025-C202_BridgeCity
Buyout Program - Acquisition
Buyout Program - Acquisition

0007

Local Buyout/Acquisition Program

LBAP[Subrecipient Reserve]

LBAP_HMID_LMA_20-066-Acquisition - general 029-C223_WestOrange LBAP_HMID_LMA_20-066-030-C224_Ingleside LBAP_HMID_LMA_20-066-**Acquisition Program** 034-C232_PortArthur_ACQ LBAP_HMID_LMB_20-066-**Buyout Program** 001-B956_MontgomeryCounty LBAP_HMID_LMB_20-066-004-C033_VictoriaCounty LBAP_HMID_LMB_20-066-005-C034_Wharton LBAP HMID LMB 20-066-007-C041_Victoria LBAP_HMID_LMB_20-066-008-C043_TexasCity LBAP_HMID_LMB_20-066-009-C052_WhartonCounty LBAP_HMID_LMB_20-066-010-C063_FayetteCounty LBAP_HMID_LMB_20-066-013-C095_LibertyCounty LBAP HMID LMB 20-066-015-C108_NewtonCounty LBAP_HMID_LMB_20-066-017-C123_CorpusChristi LBAP_HMID_LMB_20-066-019-C134_Nome LBAP_HMID_LMB_20-066-020-C135_SanJacintoCounty LBAP HMID LMB 20-066-021-C137_SourLake LBAP_HMID_LMB_20-066-023-C168_Vidor LBAP_HMID_LMB_20-066-024-C178_Silsbee LBAP_HMID_LMB_20-066-**Buyout Program - Acquisition** 025-C202_BridgeCity LBAP_HMID_LMB_20-066-**Buyout Program** 031-C225_Jasper LBAP_HMID_LMB_20-066-036-C242_JeffersonCounty LBAP_HMID_LMB_20-066-037-C245_Pearland LBAP_HMID_LMB_20-066-040-C259 Dickinson LBAP_HMID_LMB_20-066-043-C300_JasperCounty LBAP_HMID_LMB_20-066-044-C314_Beaumont LBAP_HMID_LMB_20-066-048-C526_OrangeCounty LBAP_HMID_LMB_20-066-Acquisition Program 049-C772_LeagueCity_ACQ LBAP_HMID_LMH_20-066-**Buyout Program - Relocation** 001-Assistance B956_MontgomeryCounty LBAP_HMID_LMH_20-066-Homeownership Assistance B956_MontgomeryCounty_D LBAP_HMID_LMH_20-066-Relocation Assistance 005-C034_Wharton_RA LBAP_HMID_LMH_20-066-008-C043_TexasCity_RA LBAP_HMID_LMH_20-066-**Buyout Program - Relocation** 009-Assistance C052_WhartonCounty_RA LBAP_HMID_LMH_20-066-



010-

C063_FayetteCounty_RA LBAP_HMID_LMH_20-066-Buyout Program - Down-015-Payment Assistance C108_NewtonCounty_DPA LBAP_HMID_LMH_20-066-**Buyout Program - Relocation** Assistance C108_NewtonCounty_RA LBAP_HMID_LMH_20-066-Acquisition Program - Down-022-C166_RoseCity_DPA Payment Assistance LBAP_HMID_LMH_20-066-Acquisition Program -022-C166_RoseCity_RA Relocation Assistance LBAP_HMID_LMH_20-066-Buyout Program - Down-023-C168_Vidor_DPA Payment Assistance LBAP HMID LMH 20-066-Buyout Program - Relocation 023-C168_Vidor_RA Assistance LBAP_HMID_LMH_20-066-024-C178_Silsbee LBAP_HMID_LMH_20-066-Buyout Program -025-C202_BridgeCity_DPA Homeownership Assistance LBAP_HMID_LMH_20-066-**Buyout Program - Relocation** 025-C202_BridgeCity_RA Assistance Acquisition Program - Down-LBAP HMID LMH 20-066-029-C223_WestOrange_HA Payment Assistance LBAP HMID LMH 20-066-Acquisition Program -029-C223_WestOrange_RA Relocation Assistance LBAP_HMID_LMH_20-066-Down-Payment Assistance 034-C232_PortArthur_DPA LBAP_HMID_LMH_20-066-Relocation Assistance 034-C232_PortArthur_RA LBAP_HMID_LMH_20-066-Acquisition Program - Down-035-C237 PineForest DPA Payment Assistance LBAP_HMID_LMH_20-066-Buyout Program - Down-Payment Assistance 036-C242_JeffersonCounty_DPA LBAP_HMID_LMH_20-066-**Buyout Program - Relocation** 036-Assistance C242_JeffersonCounty_RA LBAP HMID LMH 20-066-Acquisition Program - Down-038-C251_RoseHill_DPA Payment Assistance LBAP_HMID_LMH_20-066-Acquisition - general 039-C258_Orange Acquisition Program - Down-LBAP_HMID_LMH_20-066-039-C258_Orange_DPA Payment Assistance LBAP_HMID_LMH_20-066-Acquisition Program -039-C258_Orange_RA Relocation Payments LBAP_HMID_LMH_20-066-Acquisition Program - Down-Payment Assistance 041-C266_HardinCounty_DPA LBAP_HMID_LMH_20-066-Acquisition Program - Relation 041-C266_HardinCounty_RA Assistance LBAP HMID LMH 20-066-**Down-Payment Assistance** 048-C526_OrangeCounty_DPA LBAP_HMID_LMH_20-066-**Buyout Program - Relocation** 048-Assistance C526_OrangeCounty_RA LBAP_HMID_LMH_20-066-Homeownership Assistance 049-C772_LeagueCity_HA LBAP_HMID_LMH_20-066-Relocation Assistance 049-C772_LeagueCity_RA LBAP_HMID_LMHI_20-066-Housing Incentives B956_MontgomeryCounty_HI Buyout Program - Housing LBAP HMID LMHI 20-066-004-C033_VictoriaCounty Incentives



LBAP_HMID_LMHI_20-066-007-C041_Victoria

LBAP HMID LMHI 20-066-008-C043_TexasCity LBAP HMID LMHI 20-066-009-C052_WhartonCounty LBAP_HMID_LMHI_20-066-010-C063_FayetteCounty LBAP_HMID_LMHI_20-066-013-C095_LibertyCounty LBAP_HMID_LMHI_20-066-023-C168_Vidor_HI LBAP HMID LMHI 20-066-024-C178_Silsbee LBAP_HMID_LMHI_20-066-025-C202_BridgeCity_HI LBAP_HMID_LMHI_20-066-Acquisition Program - Housing 029-C223 WestOrange Incentives LBAP_HMID_LMHI_20-066-030-C224_Ingleside LBAP_HMID_LMHI_20-066-Buyout Program - Housing 031-C225_Jasper Incentives LBAP_HMID_LMHI_20-066-Housing Incentives 034-C232_PortArthur_HI LBAP_HMID_LMHI_20-066-Acquisition Program - Housing 035-C237 PineForest Incentives LBAP_HMID_LMHI_20-066-Acquisition Program -035-C237_PineForest_RA Relocation Assistance LBAP_HMID_LMHI_20-066-Buyout Program - Housing 036-C242_JeffersonCounty Incentives LBAP_HMID_LMHI_20-066-Acquisition Program - Housing 038-C251_RoseHill Incentives LBAP_HMID_LMHI_20-066-Acquisition Program -038-C251_RoseHill_RA Relocation Assistance LBAP_HMID_LMHI_20-066-Acquisition Program - Housing 039-C258 Orange Incentives LBAP_HMID_LMHI_20-066-**Buyout Program - Housing** 040-C259_Dickinson Incentives LBAP HMID LMHI 20-066-Acquisition Program - Housing 041-C266_HardinCounty Incentives LBAP_HMID_LMHI_20-066-Buyout Program - Housing 043-C300_JasperCounty Incentives LBAP_HMID_LMHI_20-066-044-C314_Beaumont LBAP_HMID_LMHI_20-066-048-C526_OrangeCounty_HI LBAP_HMID_LMI_20-066-Acquisition - general 035-C237_PineForest LBAP HMID LMI 20-066-**Buyout Program** 037-C245_Pearland LBAP_HMID_LMI_20-066-Acquisition - general 038-C251_RoseHill LBAP_HMID_LMI_20-066-040-C259 Dickinson LBAP_HMID_LMI_20-066-041-C266_HardinCounty LBAP_HMID_UN_20-066-**Buyout Program** 001-B956_MontgomeryCounty Homeownership Assistance LBAP_HMID_UN_20-066-001-B956_MontgomeryCounty_D PΑ LBAP_HMID_UN_20-066-Housing Incentives 001-B956_MontgomeryCounty_HI **Buyout Program - Relocation** LBAP_HMID_UN_20-066-Assistance B956_MontgomeryCounty_R LBAP_HMID_UN_20-066-**Buyout Program** 004-C033_VictoriaCounty



LBAP HMID UN 20-066-Buyout Program - Housing 004-C033_VictoriaCounty_HI Incentives LBAP_HMID_UN_20-066-**Buyout Program** 005-C034_Wharton LBAP HMID UN 20-066-006-C038_FortBendCounty LBAP HMID UN 20-066-Buyout Program - Down-006-Payment Assistance C038_FortBendCounty_DPA LBAP_HMID_UN_20-066-**Buyout Program - Housing** Incentives C038 FortBendCounty_HI **Buyout Program - Relocation** LBAP_HMID_UN_20-066-Assistance C038_FortBendCounty_RA LBAP_HMID_UN_20-066-**Buyout Program** 007-C041_Victoria LBAP_HMID_UN_20-066-Buyout Program - Housing 007-C041_Victoria_HI Incentives LBAP HMID UN 20-066-**Buyout Program** 008-C043_TexasCity LBAP_HMID_UN_20-066-Buyout Program - Housing 008-C043_TexasCity_HI Incentives LBAP_HMID_UN_20-066-Relocation Assistance 008-C043_TexasCity_RA LBAP_HMID_UN_20-066-**Buyout Program** 009-C052_WhartonCounty LBAP_HMID_UN_20-066-010-C063_FayetteCounty LBAP_HMID_UN_20-066-**Buyout Program - Housing** 010-C063_FayetteCounty_HI Incentives LBAP_HMID_UN_20-066-**Buyout Program - Relocation** 010-Assistance C063_FayetteCounty_RA LBAP_HMID_UN_20-066-**Buyout Program** 013-C095_LibertyCounty LBAP_HMID_UN_20-066-**Buyout Program - Housing** 013-C095_LibertyCounty_HI Incentives LBAP_HMID_UN_20-066-**Buyout Program** 015-C108_NewtonCounty LBAP_HMID_UN_20-066-Buyout Program - Down-Payment Assistance C108_NewtonCounty_DPA LBAP_HMID_UN_20-066-**Buyout Program - Relocation** 015-Assistance C108 NewtonCounty RA LBAP_HMID_UN_20-066-**Buyout Program** 017-C123_CorpusChristi LBAP_HMID_UN_20-066-019-C134_Nome LBAP_HMID_UN_20-066-020-C135_SanJacintoCounty LBAP_HMID_UN_20-066-021-C137 SourLake LBAP_HMID_UN_20-066-

DAF __INID_UN_20-000-021-C137_SourLake
LBAP_HMID_UN_20-066-023-C168_Vidor
LBAP_HMID_UN_20-066-023-C168_Vidor_DPA
LBAP_HMID_UN_20-066-023-C168_Vidor_HI
LBAP_HMID_UN_20-066-023-C168_Vidor_RA
LBAP_HMID_UN_20-066-024-C178_Silsbee
LBAP_HMID_UN_20-066-024-C178_Silsbee_HI
LBAP_HMID_UN_20-066-024-C178_Silsbee_HI
LBAP_HMID_UN_20-066-024-C178_Silsbee_HI

Buyout Program - Down-Payment Assistance Buyout Program - Housing Incentives Buyout Program - Relocation Assistance Buyout Program

Buyout Program - Housing Incentives Buyout Program -



024-C178_Silsbee_RA LBAP_HMID_UN_20-066-025-C202_BridgeCity_DPA

LBAP_HMID_UN_20-066-025-C202 BridgeCity HI LBAP_HMID_UN_20-066-025-C202_BridgeCity_RA LBAP_HMID_UN_20-066-030-C224_Ingleside LBAP_HMID_UN_20-066-030-C224_Ingleside_HI LBAP_HMID_UN_20-066-031-C225 Jasper LBAP_HMID_UN_20-066-031-C225_Jasper_HI LBAP_HMID_UN_20-066-035-C237_PineForest_DPA LBAP HMID UN 20-066-035-C237_PineForest_HI LBAP_HMID_UN_20-066-035-C237_PineForest_RA LBAP_HMID_UN_20-066-036-C242_JeffersonCounty LBAP_HMID_UN_20-066-036-C242_JeffersonCounty_DPA

LBAP_HMID_UN_20-066-036-C242_JeffersonCounty_HI LBAP_HMID_UN_20-066-C242_JeffersonCounty_RA LBAP_HMID_UN_20-066-038-C251 RoseHill LBAP_HMID_UN_20-066-038-C251_RoseHill_DPA LBAP_HMID_UN_20-066-038-C251_RoseHill_HI LBAP HMID UN 20-066-038-C251_RoseHill_RA LBAP_HMID_UN_20-066-039-C258_Orange LBAP_HMID_UN_20-066-039-C258_Orange_DPA LBAP_HMID_UN_20-066-039-C258_Orange_HI LBAP_HMID_UN_20-066-039-C258_Orange_RA LBAP HMID UN 20-066-040-C259_Dickinson LBAP_HMID_UN_20-066-040-C259_Dickinson_HI LBAP_HMID_UN_20-066-043-C300_JasperCounty LBAP_HMID_UN_20-066-043-C300_JasperCounty_HI

LBAP_HMID_UN_20-066-044-C314_Beaumont LBAP_HMID_UN_20-066-044-C314_Beaumont_HI LBAP_HMID_UN_20-066-045-C444_Friendswood LBAP_HMID_UN_20-066-045-C444_Friendswood_RA

LBAP_HMID_UN_20-066-046-C455_GalvestonCounty_ACQ

Relocation Assistance

Buyout Program -Homeownership Assistance

Buyout Program - Housing Incentives Buyout Program - Relocation Assistance Acquisition - general

Acquisition Program - Housing Incentives
Buyout Program

Buyout Program - Housing Incentives
Acquisition Program - Down-Payment Assistance
Acquisition Program - Housing Incentives
Acquisition Program Relocation Assistance
Buyout Program

Buyout Program - Down-Payment Assistance

Buyout Program - Housing Incentives

Buyout Program - Relocation Assistance

Acquisition - general

Acquisition Program - Down-Payment Assistance Acquisition Program - Housing Incentives Acquisition Program -Relocation Assistance Acquisition - general

Acquisition Program - Down-Payment Assistance Acquisition Program - Housing Incentives Acquisition Program -Relocation Payments Buyout Program

Buyout Program - Housing Incentives Buyout Program

Buyout Program - Housing Incentives

Buyout Program

Buyout Program - Housing Incentives Acquisition - general

Acquisition Program - Relocation Assistance

Acquisition - general



LBAP_HMID_UN_20-066-046-

C455 GalvestonCounty RA

Buyout Program

Acquisition Program -

Relocation Assistance

LBAP_HMID_UN_20-066-048-C526_OrangeCounty LBAP_HMID_UN_20-066-

048-C526_OrangeCounty_DPA

LBAP_HMID_UN_20-066-

Down-Payment Assistance

Buyout Program - Housing 048-C526_OrangeCounty_HI Incentives

LBAP_HMID_UN_20-066-048-

C526_OrangeCounty_RA LBAP_SMID_LMA_20-066-033-C229_GonzalesCounty **Buyout Program - Relocation**

Assistance

Buyout Program

LBAP_SMID_LMB_20-066-002-B957_AustinCounty LBAP_SMID_LMB_20-066-003-B966_GrimesCounty LBAP SMID LMB 20-066-011-C074_WallerCounty LBAP_SMID_LMB_20-066-012-C094_CaldwellCounty LBAP_SMID_LMB_20-066-014-C106_LeeCounty LBAP_SMID_LMB_20-066-016-C112_TylerCounty LBAP_SMID_LMB_20-066-018-C125_PolkCounty LBAP_SMID_LMB_20-066-026-C215_MilamCounty LBAP_SMID_LMB_20-066-027-C220_GoliadCounty LBAP_SMID_LMB_20-066-028-C222_BastropCounty LBAP SMID LMB 20-066-032-C226_KarnesCounty LBAP_SMID_LMH_20-066-002-B957_AustinCounty_RA

Buyout Program - Relocation Assistance

LBAP_SMID_LMH_20-066-003-

B966_GrimesCounty_DPA LBAP SMID LMH 20-066-003-B966_GrimesCounty_RA Assistance

Buyout Program - Down-Payment Assistance

Buyout Program - Relocation

LBAP_SMID_LMH_20-066-012-C094_CaldwellCounty LBAP_SMID_LMH_20-066-014-C106 LeeCounty RA LBAP_SMID_LMH_20-066-027-C220_GoliadCounty_RA

LBAP_SMID_LMH_20-066-032-C226_KarnesCounty LBAP_SMID_LMH_20-066-033-C229_GonzalesCounty

LBAP_SMID_LMHI_20-066-002-B957_AustinCounty LBAP_SMID_LMHI_20-066-011-C074_WallerCounty LBAP_SMID_LMHI_20-066-026-C215 MilamCounty LBAP_SMID_LMHI_20-066-028-C222_BastropCounty LBAP_SMID_UN_20-066-002-B957_AustinCounty LBAP_SMID_UN_20-066-002Buyout Program - Housing Incentives

Buyout Program

Buyout Program - Housing Incentives



		B957_AustinCounty_HI	Buyout Program - Housing
		LBAP_SMID_UN_20-066- 002-B957_AustinCounty_RA	Incentives Buyout Program - Relocation Assistance
		LBAP_SMID_UN_20-066-	Buyout Program
		011-C074_WallerCounty LBAP_SMID_UN_20-066- 011-C074_WallerCounty_HI	Buyout Program - Housing Incentives
		LBAP_SMID_UN_20-066- 016-C112_TylerCounty LBAP_SMID_UN_20-066- 018-C125_PolkCounty LBAP_SMID_UN_20-066- 026-C215_MilamCounty	Buyout Program
		LBAP_SMID_UN_20-066- 026-C215_MilamCounty_HI	Buyout Program - Housing Incentives
		LBAP_SMID_UN_20-066- 027-C220_GoliadCounty	Buyout Program
		LBAP_SMID_UN_20-066- 027-C220_GoliadCounty_RA	Buyout Program - Relocation Assistance
		LBAP_SMID_UN_20-066- 028-C222_BastropCounty	Buyout Program
		LBAP_SMID_UN_20-066- 028-C222_BastropCounty_HI	Buyout Program - Housing Incentives
		LBAP_SMID_UN_20-066- 032-C226_KarnesCounty	Buyout Program
		LBAP_SMID_UN_20-066- 032-C226_KarnesCounty_RA	Buyout Program - Relocation Assistance
		LBAP_SMID_UN_20-066- 033-C229_GonzalesCounty	Buyout Program
		LBAP_SMID_UN_20-066- 033- C229_GonzalesCounty_RA	Buyout Program - Relocation Assistance
0008	Economic Revitalization Program	ERP_HMID_LMI	Economic Revitalization Program
		ERP_SMID_LMI	rogram
0009	Homeowner Reimbursement	HRP_HMID_LMI	Homeowner Reimbursement Program
		HRP_HMID_UN	r rogram
		HRP_SMID_LMI	
		HRP_SMID_UN	
0010	PREPS Program	PREPS_HMID_UN	PREPS Program
		PREPS_SMID_UN	
0011	Affordable Rental Program	ARP_HMID_LMI	Affordable Rental Program
		ARP_SMID_LMI	
0012	State-Managed Harris County	HAP[Harris]_HMID_LMI HAP[Harris]_HMID_UN	HC HAP State Run
0013	State-Managed City of Houston	HAP[Houston]_HMID_LMI	City of Houston HAP
		HAP[Houston]_HMID_UN	
0100	Empty	No activities in th	nis project
0102	Empty 2	No activities in th	nis project
1111	State MI Local Buyout/Acquisition	No activities in th	nis project
1113	State MI Homeowner Assistance	No activities in th	nis project
9999	Restricted Balance	No activities in th	nis project





Activities

Project # / 0001 / Administration

Grantee Activity Number: ADMIN[INF PD HOLDING]

Activity Title: Administration

Activity Type:

Administration

Project Number:

0001

Projected Start Date:

06/24/2018

Project Draw Block by HUD:

Not Blocked

Activity Draw Block by HUD:

Not Blocked

Block Drawdown By Grantee:

Not Blocked

National Objective:

Not Applicable (for Planning/Administration or Unprogrammed

Funds only)

Activity Status:

Under Way

Project Title:

Administration

Projected End Date:

06/24/2025

Project Draw Block Date by HUD:

08/18/2024 by Denise Hall

Activity Draw Block Date by HUD:

08/18/2024 by Denise Hall

Total Budget:

Grant Number Total Budget Most Impacted and Distressed Budget

B-17-DM-48-0001 \$ 19,000,000.00 \$ 19,000,000.00

B-18-DP-48-0001 \$ 0.00 \$ 0.00

<u>Total:</u> **\$ 19,000,000.00 \$ 19,000,000.00**

Other Funds: \$ 0.00

Total: \$ 19,000,000.00

Benefit Report Type:

NΑ

Ancillary Activities

None



Proposed budgets for organizations carrying out Activity:

Responsible Organization		Organization Type	Proposed Budget
Texas General Land Office		State Agency	\$ 19,000,000.00
Location Description:			
Areas impacted by disaster.			
Activity Description:			
Administration holding for Infrastructure program	s.		
Environmental Assessment:			
Environmental Reviews: None			
Activity Attributes: None			
Activity Supporting Documents:	None		



Grantee Activity Number: ADMIN[LBAP PD HOLDING]

Activity Title: Administration

Activity Type:

Administration

Project Number:

0001

Projected Start Date:

06/27/2019

Project Draw Block by HUD:

Not Blocked

Activity Draw Block by HUD:

Not Blocked

Block Drawdown By Grantee:

Not Blocked

National Objective:

Not Applicable (for Planning/Administration or Unprogrammed Funds only)

Activity Status:

Under Way

Project Title:

Administration

Projected End Date:

06/29/2023

Project Draw Block Date by HUD:

08/18/2024 by Denise Hall

Activity Draw Block Date by HUD:

08/18/2024 by Denise Hall

Total Budget:

Grant Number Total Budget Most Impacted and Distressed Budget

B-17-DM-48-0001 \$ 7,000,000.00 \$ 7,000,000.00

B-18-DP-48-0001 \$ 0.00 \$ 0.00

<u>Total:</u> **\$7,000,000.00 \$7,000,000.00**

Other Funds: \$ 0.00

Total: \$ 7,000,000.00

Benefit Report Type:

NA

Ancillary Activities

None

Proposed budgets for organizations carrying out Activity:

Responsible Organization Organization Type Proposed Budget



Horne LLP Unknown \$ 0.00

Texas General Land Office State Agency \$5,000,000.00

Location Description:

Areas impacted by disaster.

Activity Description:

Administration holding for Buyout & Acquisition Program.

Environmental Assessment:

Environmental Reviews: None

Activity Attributes: None

Activity Supporting Documents: None



Grantee Activity Number: ADMINISTRATION

Activity Title: Administration

Activity Type:

Administration

Project Number:

0001

Projected Start Date:

06/22/2018

Project Draw Block by HUD:

Not Blocked

Activity Draw Block by HUD:

Not Blocked

Block Drawdown By Grantee:

Not Blocked

National Objective:

Not Applicable (for Planning/Administration or Unprogrammed Funds only)

Activity Status:

Under Way

Project Title:

Administration

Projected End Date:

06/22/2025

Project Draw Block Date by HUD:

08/18/2024 by Denise Hall

Activity Draw Block Date by HUD:

08/18/2024 by Denise Hall

Total Budget:

Grant Number Total Budget Most Impacted and Distressed Budget

B-17-DM-48-0001 \$ 220,833,794.00 \$ 0.00 B-18-DP-48-0001 \$ 0.00 \$ 0.00

<u>Total:</u> **\$ 220,833,794.00 \$ 0.00**

Other Funds: \$ 0.00

Total: \$ 220,833,794.00

Benefit Report Type:

NA

Ancillary Activities

None

Proposed budgets for organizations carrying out Activity:

Responsible Organization Organization Type Proposed Budget



Texas General Land Office State Agency \$ 220,833,794.00

Location Description:

Areas impacted by disaster.

Activity Description:

State administrative costs including subrecipient administration costs will not exceed five (5) percent, \$251,210,750. Planning and administrative costs combined will not exceed 20 percent. The provisions outlined under 42 U.S.C. 5306(d) and 24 CFR \$570.489(a)(1)(i) and (iii) will not apply to the extent that they cap state administration expenditures and require a dollar-fordollar match of state funds for administrative costs exceeding \$100,000. Pursuant to 24 CFR §58.34(a)(3), except for applicable requirements of 24 CFR §58.6, administrative and management activities are exempt activities under this Action Plan. Once contracted, the GLO will allow the drawdown of pre-agreement costs associated with eligible disaster recovery activities dating back to the date of the disaster for subrecipients and the GLO with appropriate documentation. The GLO will retain the full 5% allocated for administrative costs associated with the CDBG-DR allocation for purposes of oversight, management, and reporting. The only exception will be an allowance for up to 2% of program amounts for costs associated with housing activities that require administrative type activities in Harris County and the city of Houston programs. Additionally, Harris County and Houston will be allowed to spend up to 10% of program amounts for costs directly related to implementation of housing activities and 6% for non-housing and infrastructure type activities. Once programs are identified by Harris County and Houston, administrative costs will be outlined in subsequent Action Plan Amendment budgets. Engineering and design activities will be capped at 15% of the total project award unless special services are necessary; subject to GLO approval. The GLO, Harris County, and the city of Houston will limit planning costs to 5% of each respective allocation to complete projects as defined in 24 CFR 570.205.

Environmental Assessment:				
Environmental Reviews:	None			
Activity Attributes:	None			
Activity Supporting Documents	:	None		



Grantee Activity Number: HCADMIN_DA_NA_19-147-002-B490

Activity Title: Administration

Activity Type:

Administration

Project Number:

0001

Projected Start Date:

02/10/2019

Project Draw Block by HUD:

Not Blocked

Activity Draw Block by HUD:

Not Blocked

Block Drawdown By Grantee:

Not Blocked

National Objective:

Not Applicable (for Planning/Administration or Unprogrammed Funds only)

Activity Status:

Under Way

Project Title:

Administration

Projected End Date:

08/15/2025

Project Draw Block Date by HUD:

08/18/2024 by Denise Hall

Activity Draw Block Date by HUD:

08/18/2024 by Denise Hall

Total Budget:

Grant Number Total Budget Most Impacted and Distressed Budget

B-17-DM-48-0001 \$ 21,985,706.00 \$ 21,985,706.00

B-18-DP-48-0001 \$ 0.00 \$ 0.00

<u>Total:</u> **\$21,985,706.00 \$21,985,706.00**

Other Funds: \$ 0.00

Total: \$ 21,985,706.00

Benefit Report Type:

NA

Ancillary Activities

None

Proposed budgets for organizations carrying out Activity:

Responsible Organization Organization Type Proposed Budget



Harris, County Local Government \$21,985,706.00

Location Description:

Activities shall take place in Harris County. Zip Codes 77001 - 77009, 77011-77096, 77098-77099, 77336, 77338-77339, 77345, 77346, 77357, 77375, 77377, 77379, 77383, 77388, 77389, 77396, 77401, 77411, 77413, 77429, 77433, 77447, 77449, 77450, 77477, 77479, 77484, 77489, 77491, 77493, 77494, 77502 - 77508, 77520 - 77521, 77523, 77530, 77532, 77536, 77546, 77547, 77562, 77571, 77572, 77581, 77586, 77587 and 77598.

Activity Description:

Harris County will use funding for administrative activities to utilize, expend and seek reimbursement for pre-award costs, for planning, purchase, and expansion of software systems; standing up of intake and call centers for Housing Programs; Program management; and administrative functions.

management; and administrative func		ang up or make and can contell for ricasing ringgrame, ringgram	
Environmental Assessment	::		
Environmental Reviews:	None		
Activity Attributes:	None		
Activity Supporting Documents	:	None	



Grantee Activity Number: HouADMIN_DA_NA_21-134-000-C788

Activity Title: HOU Administration

Activity Type:

Administration

Project Number:

0001

Projected Start Date:

01/04/2019

Project Draw Block by HUD:

Not Blocked

Activity Draw Block by HUD:

Not Blocked

Block Drawdown By Grantee:

Not Blocked

National Objective:

Not Applicable (for Planning/Administration or Unprogrammed Funds only)

Activity Status:

Under Way

Project Title:

Administration

Projected End Date:

08/31/2025

Project Draw Block Date by HUD:

08/18/2024 by Denise Hall

Activity Draw Block Date by HUD:

08/18/2024 by Denise Hall

Total Budget:

Grant Number Total Budget Most Impacted and Distressed Budget

B-17-DM-48-0001 \$ 15,000,000.00 \$ 15,000,000.00

B-18-DP-48-0001 \$ 0.00 \$ 0.00

<u>Total:</u> **\$15,000,000.00 \$15,000,000.00**

Other Funds: \$ 0.00

Total: \$ 15,000,000.00

Benefit Report Type:

NA

Ancillary Activities

None

Proposed budgets for organizations carrying out Activity:

Responsible Organization Organization Type Proposed Budget



Houston, City of Local Government \$15,000,000.00

Location Description:

Activities to take place throughout in the City of Houston. Zip Codes 77001 - 77009, 77011 - 77051, 77053 - 77096, 77098, 77099, 77339, 77345, 77373, 77377, 77489 and 77530.

Activity Description:

The City of Houston will use funding for administrative activities to utilize, expand and seek reimbursement for pre-award cost, for planning, purchase, and expansion of software systems, standing up of intake and call centers for housing programs, program management, and administrative functions.

Environmental A	Assessment:
-----------------	-------------

Environmental Reviews: None

Activity Attributes: None

Activity Supporting Documents: None

Project # / 0002 / Planning



Grantee Activity Number: HCPLAN_DA_NA_19-147-002-B490

Activity Title: Harris County Planning

Activity Type:

Planning

Project Number:

0002

Projected Start Date:

02/09/2019

Project Draw Block by HUD:

Not Blocked

Activity Draw Block by HUD:

Not Blocked

Block Drawdown By Grantee:

Not Blocked

National Objective:

Not Applicable (for Planning/Administration or Unprogrammed Funds only)

Activity Status:

Under Way

Project Title:

Planning

Projected End Date:

08/14/2025

Project Draw Block Date by HUD:

08/18/2024 by Denise Hall

Activity Draw Block Date by HUD:

08/18/2024 by Denise Hall

Total Budget:

Grant Number Total Budget Most Impacted and Distressed Budget

B-17-DM-48-0001 \$ 37,000,000.00 \$ 37,000,000.00

B-18-DP-48-0001 \$ 0.00 \$ 0.00

<u>Total:</u> **\$ 37,000,000.00 \$ 37,000,000.00**

Other Funds: \$ 0.00

Total: \$ 37,000,000.00

Benefit Report Type:

Area Benefit (Survey)

Ancillary Activities

None

Proposed Beneficiaries Total Low Mod Low/Mod%

32

of Persons 0.0

Proposed Accomplishments Total

of community engagement meetings/events

of Plans or Planning Products

Activity funds eligible for DREF (Ike Only)





Proposed budgets for organizations carrying out Activity:

Responsible Organization

Organization Type

Proposed Budget

Harris, County Local Government \$37,000,000.00

Location Description:

Activities shall take place in Harris County. Zip Codes 77001 - 77009, 77011-77096, 77098-77099, 77336, 77338-77339, 77345, 77346, 77357, 77373, 77375, 77377, 77379, 77383, 77388, 77389, 77396, 77401, 77411, 77413, 77429, 77433, 77447, 77449, 77450, 77477, 77479, 77484, 77489, 77491, 77493, 77494, 77502 - 77508, 77520 - 77521, 77523, 77530, 77532, 77536, 77546, 77547, 77562, 77571, 77572, 77581, 77586, 77587 and 77598.

Activity Description:

Harris County will invest sufficient planning funds to accurately identify unmet needs, which will ensure that projects are implemented in a manner to achieve successful completion. Planning activities will enhance programs, operations, and knowledge for recovery. Planning activities will be prioritized as activities for planning and operations of disaster response and recovery programs, including policy-planning and management-capacity building and studies or plans for flood control, drainage improvement, affordable housing and fair housing, emergency management/operations, disaster response and recovery, health, infrastructure improvements, or other efforts to further recovery from Hurricane Harvey or mitigate future disasters and establish plans for comprehensive response and recovery efforts.

Environmental Assessmer	it:		
Environmental Reviews:	None		
Activity Attributes:	None		
Activity Supporting Document	3:	None	



Grantee Activity Number: HouPLN_DA_NA_21-134-000-C788

Activity Title: HOU Planning

Activity Type:

Planning

Project Number:

0002

Projected Start Date:

01/17/2019

Project Draw Block by HUD:

Not Blocked

Activity Draw Block by HUD:

Not Blocked

Block Drawdown By Grantee:

Not Blocked

National Objective:

Not Applicable (for Planning/Administration or Unprogrammed Funds only)

Activity Status:

Under Way

Project Title:

Planning

Projected End Date:

08/31/2025

Project Draw Block Date by HUD:

08/18/2024 by Denise Hall

Activity Draw Block Date by HUD:

08/18/2024 by Denise Hall

Total Budget:

Grant Number Total Budget Most Impacted and Distressed Budget

B-17-DM-48-0001 \$ 23,100,000.00 \$ 23,100,000.00

B-18-DP-48-0001 \$ 0.00 \$ 0.00

<u>Total:</u> **\$23,100,000.00 \$23,100,000.00**

Other Funds: \$ 0.00

Total: \$ 23,100,000.00

Benefit Report Type:

NA

Ancillary Activities

None

Proposed Accomplishments Total

of community engagement meetings/events

of Plans or Planning Products 20

Activity funds eligible for DREF (Ike Only)



Proposed budgets for organizations carrying out Activity:

Responsible Organization

Organization Type

Proposed Budget

Houston, City of

Local Government

\$ 23,100,000.00

Location Description:

Activities to take place throughout in the City of Houston. Zip Codes 77001 - 77009, 77011 - 77051, 77053 - 77096, 77098, 77099, 77339, 77345, 77373, 77377, 77489 and 77530.

Activity Description:

The City of Houston planning activities will include community engagement to inform the City's recovery plan development and to support various city-wide housing activities. The City may also use these funds to study specific topics related to mitigation or resilience or plan for specific projects that could address impacts of Hurricane Harvey or the recurring nature of disasters in Houston. The types of studies or plans could include flood control, drainage improvement, resilient housing solutions, fair housing, homelessness, surge protection, economic development, infrastructure improvements, or other efforts to further recovery from Hurricane Harvey, mitigate future damages and establish plans for comprehensive recovery efforts.

Environmental Assessment:				
Environmental Reviews:	None			
Activity Attributes:	None			
Activity Supporting Documents	:	None		



Grantee Activity Number: PLANNING

Activity Title: State Planning

Activity Type:

Planning

Project Number:

0002

Projected Start Date:

06/24/2018

Project Draw Block by HUD:

Not Blocked

Activity Draw Block by HUD:

Not Blocked

Block Drawdown By Grantee:

Not Blocked

National Objective:

Not Applicable (for Planning/Administration or Unprogrammed Funds only)

Activity Status:

Under Way

Project Title:

Planning

Projected End Date:

06/24/2025

Project Draw Block Date by HUD:

08/18/2024 by Denise Hall

Activity Draw Block Date by HUD:

08/18/2024 by Denise Hall

Total Budget:

Grant Number Total Budget Most Impacted and Distressed Budget

B-17-DM-48-0001 \$ 90,510,446.00 \$ 90,510,446.00 B-18-DP-48-0001 \$ 47,175,000.00 \$ 19,637,910.80

Total: **\$ 137,685,446.00**

Other Funds: \$ 0.00

\$ 137,685,446.00 Total:

\$ 110,148,356.80

Benefit Report Type:

Area Benefit (Survey)

Ancillary Activities

None

Proposed Beneficiaries Total Mod Low/Mod% Low

of Persons 0.0

Proposed Accomplishments Total

of community engagement meetings/events



Responsible OrganizationOrganization TypeProposed BudgetTexas General Land OfficeState Agency\$ 137,685,446.00

Location Description:

Areas impacted by disaster.

Activity Description:

The GLO has allocated 5 percent for planning activities. Because of the vast nature of Hurricane Harvey disaster and the recurring nature of disasters in the region, the GLO will concentrate on regional approaches in addition to specific local solutions to promote sound longterm recovery.

Environmental Assessment:

Environmental Reviews: None

Activity Attributes: None

Activity Supporting Documents: None

Project # / 0003 / City of Houston



Grantee Activity Number: HouBP DA LMI 21-134-000-C788 ACQ

Activity Title: HOU Buyout

Activity Type:

Acquisition - buyout of residential properties

Project Number:

0003

Projected Start Date:

01/04/2019

Project Draw Block by HUD:

Not Blocked

Activity Draw Block by HUD:

Not Blocked

Block Drawdown By Grantee:

Not Blocked

National Objective:

Low/Mod: Benefit to low- and moderate-income persons/families

Activity Status:

Under Way

Project Title:

City of Houston

Projected End Date:

08/31/2025

Project Draw Block Date by HUD:

08/18/2024 by Denise Hall

Activity Draw Block Date by HUD:

08/18/2024 by Denise Hall

Total Budget:

Grant Number Total Budget Most Impacted and Distressed Budget

B-17-DM-48-0001 \$ 53,446,133.39 \$ 53,446,133.39

B-18-DP-48-0001 \$ 0.00 \$ 0.00

\$ 53,446,133.39 Total: **\$ 53,446,133.39**

Other Funds: \$ 0.00

\$ 53,446,133.39 Total:

Benefit Report Type:

Area Benefit (Census)

Ancillary Activities

None

Proposed Beneficiaries Total Mod Low/Mod% Low 37910 82.66

of Persons 31335

Proposed Accomplishments Total

of Singlefamily Units

of Multifamily Units 750 # of Housing Units 750



Responsible Organization Organization Type Proposed Budget

Houston, City of Local Government \$53,446,133.39

Location Description:

Activities to take place throughout in the City of Houston. Zip Codes 77001 - 77009, 77011 - 77051, 77053 - 77096, 77098, 77099, 77339, 77345, 77373, 77377, 77489 and 77530.

Activity Description:

The City of Houston will offer a Buyout Program that will remove multifamily units from areas with high flood risk. The maximum assistance provided for the acquisition of each property will be limited to the current fair market value of the property, not to exceed the Program budget. Allowable costs can be applied to the following: Acquisition of existing multifamily properties and land to create green spaces and/or detention; post-closing costs related to acquiring the property; and demolition, which will serve to reduce density in vulnerable areas. The Program is voluntary and is intended to assist residents with moving out of areas that have been impacted by multiple disasters or are at high risk of flooding from future disasters. The Program is also intended to reduce the impact of future disasters while encouraging targeted revitalization efforts and the creation of open space. These activities will meet low to the moderate-income national objective.

Environmental Reviews: None

Activity Attributes: None

Activity Supporting Documents: None



Grantee Activity Number: HouBP_DA_LMI_21-134-000-C788_RA

Activity Title: HOU Relocation Assistance

Activity Type:

Relocation payments and assistance

Project Number:

0003

Projected Start Date:

12/11/2018

Project Draw Block by HUD:

Not Blocked

Activity Draw Block by HUD:

Not Blocked

Block Drawdown By Grantee:

Not Blocked

National Objective:

Low/Mod: Benefit to low- and moderate-income persons/families

Activity Status:

Under Way

Project Title:

City of Houston

Projected End Date:

08/31/2025

Project Draw Block Date by HUD:

08/18/2024 by Denise Hall

Activity Draw Block Date by HUD:

Total Budget:

Grant Number Total Budget Most Impacted and Distressed Budget

B-17-DM-48-0001 \$ 2,353,866.61 \$ 2,353,866.61

B-18-DP-48-0001 \$ 0.00 \$ 0.00

Total: \$ 2,353,866.61 \$ 2,353,866.61

Other Funds: \$ 0.00

Total: \$ 2,353,866.61

Benefit Report Type:

Direct (Households)

Ancillary Activities

None

Proposed Beneficiaries	Total	Low	Mod	Low/Mod%
# Renter Households	612		612	100.00
# Owner Households				0.0
# of Households	612		612	100.00



Responsible Organization

Organization Type

Proposed Budget

Houston, City of

Local Government

\$ 2,353,866.61

Location Description:

Activities to take place throughout in the City of Houston. Zip Codes 77001 - 77009, 77011 - 77051, 77053 - 77096, 77098, 77099, 77339, 77345, 77373, 77377, 77489 and 77530.

Activity Description:

The City of Houston will offer relocation assistance that will assist multifamily units from areas with high flood risk. The Program is voluntary and is intended to assist residents with moving out of areas that have been impacted by multiple disasters or are at high risk of flooding from future disasters. The Program is also intended to reduce the impact of future disasters while encouraging targeted revitalization efforts and the creation of open space. These activities will meet low to the moderate-income national objective.

encouraging targeted revitalization eff national objective.	orts and the creation of op	en space. These a	activities will meet l	ow to the moderate	e-income
Environmental Assessment	: UNDERWAY				
Environmental Reviews:	None				
Activity Attributes:	None				
Activity Supporting Documents	N	None			



Grantee Activity Number: HouERP_DA_LMI_21-134-000-C788

Activity Title: HOU Economic Revitalization

Activity Type:

Econ. development or recovery activity that creates/retains jobs

Project Number:

0003

Projected Start Date:

01/18/2019

Project Draw Block by HUD:

Not Blocked

Activity Draw Block by HUD:

Not Blocked

Block Drawdown By Grantee:

Not Blocked

National Objective:

Low/Mod: Benefit to low- and moderate-income persons/families

Activity Status:

Under Way

Project Title:

City of Houston

08/31/2025

Project Draw Block Date by HUD:

08/18/2024 by Denise Hall

Projected End Date:

Activity Draw Block Date by HUD:

08/18/2024 by Denise Hall

Total Budget:

Grant Number Total Budget Most Impacted and Distressed Budget

B-17-DM-48-0001 \$ 18,888,904.00 \$ 18,888,904.00

B-18-DP-48-0001 \$ 0.00 \$ 0.00

Total: \$ 18,888,904.00 \$ 18,888,904.00

Other Funds: \$ 0.00

Total: \$ 18,888,904.00

Benefit Report Type:

Direct (Person)

Ancillary Activities

None

Proposed Beneficiaries	Total	Low	Mod	Low/Mod%
# of Persons	350		350	100.00
# of Permanent Jobs Retained				0.0
# of Permanent Jobs Created	350		350	100.00

Total

Proposed Accomplishments

of Businesses



Responsible Organization Organization Type

rganization Type Proposed Budget

Houston, City of Local Government \$18,888,904.00

Location Description:

Activities to take place throughout in the City of Houston. Zip Codes 77001 - 77009, 77011 - 77051, 77053 - 77096, 77098, 77099, 77339, 77345, 77373, 77377, 77489 and 77530.

Activity Description:

The City of Houston will offer an Economic Revitalization Program, which will support a comprehensive recovery. The Activity will include creation or retention of jobs for LMI persons through the provision of capital, credit, and technical assistance to businesses, including microenterprises. Assistance may be provided through loans or grants, and assistance may be part of a revolving loan fund. Economic revitalization Activities must contribute to the long-term recovery and restoration of housing. These activities will meet low to the moderate-income national objective.

Environmental Assessment:	UNDERWAY
----------------------------------	----------

Environmental Reviews: None

Activity Attributes: None

Activity Supporting Documents: None



Grantee Activity Number: HouHBAP_DA_LMI_21-134-000-C788

Activity Title: HOU Homebuyer Assistance

Activity Type:

Homeownership Assistance to low- and moderate-income

Project Number:

0003

Projected Start Date:

01/04/2019

Project Draw Block by HUD:

Not Blocked

Activity Draw Block by HUD:

Not Blocked

Block Drawdown By Grantee:

Not Blocked

National Objective:

Low/Mod: Benefit to low- and moderate-income persons/families

Activity Status:

Under Way

Project Title:

City of Houston

Projected End Date:

08/31/2025

Project Draw Block Date by HUD:

08/18/2024 by Denise Hall

Activity Draw Block Date by HUD:

08/18/2024 by Denise Hall

Total Budget:

Grant Number Total Budget Most Impacted and Distressed Budget

B-17-DM-48-0001 \$ 10,337,760.00 \$ 10,337,760.00

B-18-DP-48-0001 \$ 0.00 \$ 0.00

<u>Total:</u> **\$ 10,337,760.00 \$ 10,337,760.00**

Other Funds: \$ 0.00

Total: \$ 10,337,760.00

Benefit Report Type:

Direct (Households)

Ancillary Activities

None

 Proposed Beneficiaries
 Total
 Low
 Mod
 Low/Mod%

 # Owner Households
 708
 708
 100.00

 # of Households
 708
 708
 100.00

Proposed Accomplishments Total

of Singlefamily Units 708
of Housing Units 708



Responsible Organization

Organization Type

Proposed Budget

Houston, City of

Local Government

\$ 10,337,760.00

Location Description:

Activities to take place throughout in the City of Houston. Zip Codes 77001 - 77009, 77011 - 77051, 77053 - 77096, 77098, 77099, 77339, 77345, 77373, 77377, 77489 and 77530.

Activity Description:

The City of Houston will provide a Homebuyer Assistance Program, which will assist eligible applicant households earning up to 120% of the AMI with purchasing a home. The Homebuyer Assistance Program will prioritize households that were impacted by Hurricane Harvey to facilitate the movement of LMI households into new homes after their homes were damaged by Hurricane Harvey. Assistance may include Down-payment Assistance, closing-cost assistance, principal buydowns, and other direct financial assistance to homebuyers to finance the purchase of a home. These activities will meet low to the moderate-income national objective.

national objective.			
Environmental Assessment	: UNDERWAY		
Environmental Reviews:	None		
Activity Attributes:	None		
Activity Supporting Documents:		None	



Grantee Activity Number: HouHBAP_DA_UN_21-134-000-C788

Activity Title: HOU Homebuyer Assistance

Activity Type:

Homeownership Assistance (with waiver only)

Project Number:

0003

Projected Start Date:

01/04/2019

Project Draw Block by HUD:

Not Blocked

Activity Draw Block by HUD:

Not Blocked

Block Drawdown By Grantee:

Not Blocked

National Objective:

Urgent Need: A community development need having a particular urgency because existing conditions pose a serious and immediate

threat to the health and welfare of the community

Activity Status:

Under Way

Project Title:

City of Houston

Projected End Date:

08/31/2025

Project Draw Block Date by HUD:

08/18/2024 by Denise Hall

Activity Draw Block Date by HUD:

08/18/2024 by Denise Hall

Total Budget:

Grant Number Total Budget Most Impacted and Distressed Budget

B-17-DM-48-0001 \$ 8,043,240.00 \$ 8,043,240.00

B-18-DP-48-0001 \$ 0.00 \$ 0.00

Total: \$8,043,240.00 \$8,043,240.00

Other Funds: \$ 0.00

Total: \$ 8,043,240.00

Benefit Report Type:

Direct (Households)

Ancillary Activities

None

Proposed Beneficiaries Total Low Mod Low/Mod%

Owner Households 303 0.00 # of Households 303 0.00

Proposed Accomplishments Total

of Singlefamily Units 303



of Housing Units 303

Proposed budgets for organizations carrying out Activity:

Responsible Organization Organization Type Proposed Budget

Houston, City of Local Government \$8,043,240.00

Location Description:

Activities to take place throughout in the City of Houston. Zip Codes 77001 - 77009, 77011 - 77051, 77053 - 77096, 77098, 77099, 77339, 77345, 77373, 77377, 77489 and 77530.

Activity Description:

Environmental Reviews:

The City of Houston will provide a Homebuyer Assistance Program, which will assist eligible applicant households earning up to 120% of the AMI with purchasing a home. The Homebuyer Assistance Program will prioritize households that were impacted by Hurricane Harvey to facilitate the movement of LMI households into new homes after their homes were damaged by Hurricane Harvey. Assistance may include Down-payment Assistance, closing-cost assistance, principal buydowns, and other direct financial assistance to homebuyers to finance the purchase of a home. These activities will meet the urgent need national objective

,	ance the purchase of a home. These activities will meet the urgent need national
Environmental Assessment:	UNDERWAY

Activity Attributes: None

Activity Supporting Documents: None

None



Grantee Activity Number: HouHoAP[CM]_DA_LMI_21-134-000-C788

Activity Title: HOU HAP City Managed Rehab. and Recon.

Activity Type:

Rehabilitation/reconstruction of residential structures

Project Number:

0003

Projected Start Date:

01/17/2019

Project Draw Block by HUD:

Not Blocked

Activity Draw Block by HUD:

Not Blocked

Block Drawdown By Grantee:

Not Blocked

National Objective:

Low/Mod: Benefit to low- and moderate-income persons/families

Activity Status:

Under Way

Project Title:

City of Houston

Projected End Date:

08/31/2025

Project Draw Block Date by HUD:

08/18/2024 by Denise Hall

Activity Draw Block Date by HUD:

08/18/2024 by Denise Hall

Total Budget:

Grant Number Total Budget Most Impacted and Distressed Budget

B-17-DM-48-0001 \$ 55,406,935.00 \$ 55,406,935.00

B-18-DP-48-0001 \$ 0.00 \$ 0.00

Total: \$55,406,935.00 \$55,406,935.00

Other Funds: \$ 0.00

Total: \$ 55,406,935.00

Benefit Report Type:

Direct (Households)

Ancillary Activities

None

 Proposed Beneficiaries
 Total
 Low
 Mod
 Low/Mod%

 # Owner Households
 360
 360
 100.00

 # of Households
 360
 360
 100.00

Proposed Accomplishments
of Singlefamily Units

Total

of Housing Units 360



of Targeted Section 3 Labor Hours

of Section 3 Labor Hours

of Total Labor Hours

of Elevated Structures

33

of Substantially Rehabilitated Units

ELI Households (0-30% AMI)

Activity funds eligible for DREF (Ike Only)

#Units with other green

#Units deconstructed

#Sites re-used

#Units exceeding Energy Star

#Units with bus/rail access

#Low flow showerheads

#Low flow toilets

#Units with solar panels

#Dishwashers replaced

#Clothes washers replaced

#Refrigerators replaced

#Light fixtures (outdoors) replaced

#Light Fixtures (indoors) replaced

#Replaced hot water heaters

#Replaced thermostats

#Efficient AC added/replaced

#High efficiency heating plants

#Additional Attic/Roof Insulation

#Energy Star Replacement Windows

of Properties

Proposed budgets for organizations carrying out Activity:

Responsible OrganizationOrganization TypeProposed BudgetHouston, City ofLocal Government\$ 55,406,935.00

Location Description:

Activities to take place throughout in the City of Houston. Zip Codes 77001 - 77009, 77011 - 77051, 77053 - 77096, 77098, 77099, 77339, 77345, 77373, 77377, 77489 and 77530.

Activity Description:

The City of Houston will manage and complete the construction process for the rehabilitation or reconstruction of damaged homes on behalf of homeowners. The City anticipates contracting with a firm(s) to provide design and construction services for the rehabilitation or reconstruction of damaged properties. These activities will meet low to the moderate-income national objective.



Environmental Assessment: UNDERWAY

Environmental Reviews: None

Activity Attributes: None

Activity Supporting Documents: None



Grantee Activity Number: HouHoAP[CM]_DA_UN_21-134-000-C788

Activity Title: HOU HAP City Managed Rehab. and Recon.

Activity Type:

Rehabilitation/reconstruction of residential structures

Project Number:

0003

Projected Start Date:

01/18/2019

Project Draw Block by HUD:

Not Blocked

Activity Draw Block by HUD:

Not Blocked

Block Drawdown By Grantee:

Not Blocked

National Objective:

Urgent Need: A community development need having a particular urgency because existing conditions pose a serious and immediate

threat to the health and welfare of the community

Activity Status:

Under Way

Project Title:

City of Houston

Projected End Date:

08/31/2025

Project Draw Block Date by HUD:

08/18/2024 by Denise Hall

Activity Draw Block Date by HUD:

08/18/2024 by Denise Hall

Total Budget:

Grant Number Total Budget Most Impacted and Distressed Budget

B-17-DM-48-0001 \$ 350,420.00 \$ 350,420.00

B-18-DP-48-0001 \$ 0.00 \$ 0.00

<u>Total:</u> \$ 350,420.00 \$ 350,420.00

Other Funds: \$ 0.00

Total: \$ 350,420.00

Benefit Report Type:

Direct (Households)

Ancillary Activities

None

Proposed Beneficiaries	Total	Low	Mod	Low/Mod%
# Renter Households				0.0
# Owner Households	11			0.00
# of Households	11			0.00

Proposed Accomplishments Total



of Singlefamily Units

of Multifamily Units

of Housing Units

of Targeted Section 3 Labor Hours

of Section 3 Labor Hours

of Total Labor Hours

of Elevated Structures

of Substantially Rehabilitated Units

ELI Households (0-30% AMI)

Activity funds eligible for DREF (Ike Only)

#Units with other green

#Units deconstructed

#Sites re-used

#Units exceeding Energy Star

#Units with bus/rail access

#Low flow showerheads

#Low flow toilets

#Units with solar panels

#Dishwashers replaced

#Clothes washers replaced

#Refrigerators replaced

#Light fixtures (outdoors) replaced

#Light Fixtures (indoors) replaced

#Replaced hot water heaters

#Replaced thermostats

#Efficient AC added/replaced

#High efficiency heating plants

#Additional Attic/Roof Insulation

#Energy Star Replacement Windows

of Properties

Proposed budgets for organizations carrying out Activity:

Responsible OrganizationOrganization TypeProposed BudgetHouston, City ofLocal Government\$ 350,420.00

Location Description:

Activities to take place throughout in the City of Houston. Zip Codes 77001 - 77009, 77011 - 77051, 77053 - 77096, 77098, 77099, 77339, 77345, 77373, 77377, 77489 and 77530.

Activity Description:

The City of Houston will manage and complete the construction process for the rehabilitation or reconstruction of damaged homes on behalf of homeowners. The City anticipates contracting with a firm(s) to provide design and construction services for the rehabilitation or reconstruction of damaged properties. These activities will



meet the urgent need national objective.

Environmental Assessment: UNDERWAY

Environmental Reviews: None

Activity Attributes: None

Activity Supporting Documents: None



Grantee Activity Number: HouHoAP[Reimb]_DA_LMI_21-134-000-C788

Activity Title: HOU HAP Reimbursement

Activity Type:

Rehabilitation/reconstruction of residential structures

Project Number:

0003

Projected Start Date:

01/18/2019

Project Draw Block by HUD:

Not Blocked

Activity Draw Block by HUD:

Not Blocked

Block Drawdown By Grantee:

Not Blocked

National Objective:

Low/Mod: Benefit to low- and moderate-income persons/families

Activity Status:

Under Way

Project Title:

City of Houston

Projected End Date:

08/31/2025

Project Draw Block Date by HUD:

08/18/2024 by Denise Hall

Activity Draw Block Date by HUD:

08/18/2024 by Denise Hall

Total Budget:

Grant Number Total Budget Most Impacted and Distressed Budget

B-17-DM-48-0001 \$ 8,214,948.00 \$ 8,214,948.00

B-18-DP-48-0001 \$ 0.00 \$ 0.00

Total: \$8,214,948.00 \$8,214,948.00

Other Funds: \$ 0.00

Total: \$ 8,214,948.00

Benefit Report Type:

Direct (Households)

Ancillary Activities

None

Proposed Beneficiaries	Total	Low	Mod	Low/Mod%
# Renter Households				0.0
# Owner Households	221		221	100.00
# of Households	221		221	100.00

Proposed Accomplishments
of Singlefamily Units

221



of Multifamily Units

of Housing Units 221

of Targeted Section 3 Labor Hours

of Section 3 Labor Hours

of Total Labor Hours

of Elevated Structures

of Substantially Rehabilitated Units

ELI Households (0-30% AMI)

Activity funds eligible for DREF (Ike Only)

#Units with other green

#Units deconstructed

#Sites re-used

#Units exceeding Energy Star

#Units with bus/rail access

#Low flow showerheads

#Low flow toilets

#Units with solar panels

#Dishwashers replaced

#Clothes washers replaced

#Refrigerators replaced

#Light fixtures (outdoors) replaced

#Light Fixtures (indoors) replaced

#Replaced hot water heaters

#Replaced thermostats

#Efficient AC added/replaced

#High efficiency heating plants

#Additional Attic/Roof Insulation

#Energy Star Replacement Windows

of Properties

Proposed budgets for organizations carrying out Activity:

Responsible OrganizationOrganization TypeProposed BudgetHouston, City ofLocal Government\$ 8,214,948.00

Location Description:

Activities to take place throughout in the City of Houston. Zip Codes 77001 - 77009, 77011 - 77051, 77053 - 77096, 77098, 77099, 77339, 77345, 77373, 77377, 77489 and 77530.

Activity Description:

The City of Houston will offer a reimbursement option to households will have completed partial or full repairs on their homes before applying to the Program. These activities will meet low to the moderate-income national objective.



Environmental Assessment: UNDERWAY

Environmental Reviews: None

Activity Attributes: None

Activity Supporting Documents: None



Grantee Activity Number: HouHoAP[Reimb]_DA_UN_21-134-000-C788

Activity Title: HOU HAP Reimbursement

Activity Type:

Rehabilitation/reconstruction of residential structures

Project Number:

0003

Projected Start Date:

01/17/2019

Project Draw Block by HUD:

Not Blocked

Activity Draw Block by HUD:

Not Blocked

Block Drawdown By Grantee:

Not Blocked

National Objective:

Urgent Need: A community development need having a particular urgency because existing conditions pose a serious and immediate

threat to the health and welfare of the community

Activity Status:

Under Way

Project Title:

City of Houston

Projected End Date:

08/31/2025

Project Draw Block Date by HUD:

08/18/2024 by Denise Hall

Activity Draw Block Date by HUD:

08/18/2024 by Denise Hall

Total Budget:

Grant Number Total Budget Most Impacted and Distressed Budget

B-17-DM-48-0001 \$ 5,216,208.00 \$ 5,216,208.00

B-18-DP-48-0001 \$ 0.00 \$ 0.00

Total: \$ 5,216,208.00 \$ 5,216,208.00

Other Funds: \$ 0.00

Total: \$ 5,216,208.00

Benefit Report Type:

Direct (Households)

Ancillary Activities

None

Proposed BeneficiariesTotalLowModLow/Mod%# Renter Households0.0# Owner Households2050.00

of Households 205 0.00

Proposed Accomplishments Total



of Singlefamily Units 205 # of Multifamily Units # of Housing Units 205 # of Targeted Section 3 Labor Hours # of Section 3 Labor Hours # of Total Labor Hours 7 # of Elevated Structures # of Substantially Rehabilitated Units # ELI Households (0-30% AMI) Activity funds eligible for DREF (Ike Only) #Units with other green **#Units deconstructed** #Sites re-used **#Units exceeding Energy Star** #Units with bus/rail access #Low flow showerheads #Low flow toilets **#Units with solar panels**

#Refrigerators replaced

#Dishwashers replaced
#Clothes washers replaced

#Light fixtures (outdoors) replaced

#Light Fixtures (indoors) replaced

#Replaced hot water heaters

#Replaced thermostats

#Efficient AC added/replaced

#High efficiency heating plants

#Additional Attic/Roof Insulation

#Energy Star Replacement Windows

of Properties

Proposed budgets for organizations carrying out Activity:

Responsible OrganizationOrganization TypeProposed BudgetHouston, City ofLocal Government\$ 5,216,208.00

Location Description:

Activities to take place throughout in the City of Houston. Zip Codes 77001 - 77009, 77011 - 77051, 77053 - 77096, 77098, 77099, 77339, 77345, 77373, 77377, 77489 and 77530.

Activity Description:

The City of Houston will offer a reimbursement option to households will have completed partial or full repairs on their homes before applying to the Program. These activities will meet the urgent need national objective.



Environmental Assessment:	UNDERWAY		
Environmental Reviews:	None		
Activity Attributes:	lone		
Activity Supporting Documents:		None	



Grantee Activity Number: HouMFRP_DA_LMI_21-134-000-C788

Activity Title: HOU Multifamily Rental

Activity Type:

Affordable Rental Housing

Project Number:

0003

Projected Start Date:

01/04/2019

Project Draw Block by HUD:

Not Blocked

Activity Draw Block by HUD:

Not Blocked

Block Drawdown By Grantee:

Not Blocked

National Objective:

Low/Mod: Benefit to low- and moderate-income persons/families

Activity Status:

Under Way

Project Title:

City of Houston

Projected End Date:

08/31/2025

Project Draw Block Date by HUD:

08/18/2024 by Denise Hall

Activity Draw Block Date by HUD:

08/18/2024 by Denise Hall

Total Budget:

Grant Number Total Budget Most Impacted and Distressed Budget

B-17-DM-48-0001 \$ 250,050,472.00 \$ 250,050,472.00 B-18-DP-48-0001 \$ 150,805,280.00 \$ 150,805,280.00

Total: \$400,855,752.00 \$400,855,752.00

Other Funds: \$ 0.00

Total: \$ 400,855,752.00

Benefit Report Type:

Direct (Households)

Ancillary Activities

None

 Proposed Beneficiaries
 Total
 Low
 Mod
 Low/Mod%

 # Renter Households
 1967
 1967
 100.00

 # of Households
 1967
 1967
 100.00

Proposed Accomplishments

of Multifamily Units

1967

of Housing Units

1967



of Targeted Section 3 Labor Hours
of Section 3 Labor Hours
of Total Labor Hours
Activity funds eligible for DREF (Ike Only)
of Properties

Proposed budgets for organizations carrying out Activity:

Responsible OrganizationOrganization TypeProposed BudgetHouston, City ofLocal Government\$ 400,855,752.00

Location Description:

Activities to take place throughout in the City of Houston. Zip Codes 77001 - 77009, 77011 - 77051, 77053 - 77096, 77098, 77099, 77339, 77345, 77373, 77377, 77489 and 77530.

Activity Description:

The City of Houston will offer a Multifamily Rental Housing Program to LMI households. The Program will include new construction, acquisition, and/or rehabilitation of multifamily rental housing, and strategic land Acquisition for multifamily developments. The Program will address the affordable housing shortage and meet the needs of disaster-impacted rental households, including those in public housing. These activities will meet low to the moderate-income national objective.

	s the affordable housing shortage and meet the needs of disaster-impacted rental using. These activities will meet low to the moderate-income national objective.
Environmental Assessment:	UNDERWAY
Environmental Reviews:	None
Activity Attributes Subject to Section 3 Requirements:	No
Activity Supporting Documents:	None



Grantee Activity Number: HouPS_DA_LMI_21-134-000-C788

Activity Title: HOU Public Services

Activity Type:

Public services

Project Number:

0003

Projected Start Date:

01/18/2019

Project Draw Block by HUD:

Not Blocked

Activity Draw Block by HUD:

Not Blocked

Block Drawdown By Grantee:

Not Blocked

National Objective:

Low/Mod: Benefit to low- and moderate-income persons/families

Activity Status:

Under Way

Project Title:

City of Houston

Projected End Date:

08/31/2025

Project Draw Block Date by HUD:

08/18/2024 by Denise Hall

Activity Draw Block Date by HUD:

08/18/2024 by Denise Hall

Total Budget:

Grant Number Total Budget Most Impacted and Distressed Budget

B-17-DM-48-0001 \$ 20,000,000.00 \$ 20,000,000.00

B-18-DP-48-0001 \$ 0.00 \$ 0.00

Total: \$20,000,000.00 \$20,000,000.00

Other Funds: \$ 0.00

Total: \$ 20,000,000.00

Benefit Report Type:

Direct (Person)

Ancillary Activities

None

Proposed BeneficiariesTotalLowModLow/Mod%# of Persons3000030000100.00# of Cases closed0.0# of Cases opened0.0



Responsible Organization

Organization Type

Proposed Budget

Houston, City of Local Government

\$ 20,000,000.00

Location Description:

Activities to take place throughout in the City of Houston. Zip Codes 77001 - 77009, 77011 - 77051, 77053 - 77096, 77098, 77099, 77339, 77345, 77373, 77377, 77489 and 77530.

Activity Description:

The City of Houston will provide public services which will provide a comprehensive approach to recovery for city residents. These services will support city residents in find housing, remedying housing issues, and/or becoming more resilient in future disasters, thus creating a stronger, more prepared community. Services will be made accessible to individuals with wide-ranging barriers through varying outreach strategies, partnerships with organizations serving people with disabilities, and accommodations, as needed. Public services may include housing counseling, legal assistance, transportation services, fair housing services, health/mental health services, employment training, workforce development, and other services to address the needs of those impacted by Hurricane Harvey. These activities will meet low to the moderate-income national objective.

Environmental Assessment	: UNDERWAY		
Environmental Reviews:	None		
Activity Attributes:	None		
Activity Supporting Documents:		None	



Grantee Activity Number: HouSFDP_DA_LMI_21-134-000-C788

Activity Title: HOU Single Family Development

Activity Type:

Construction of new housing

Project Number:

0003

Projected Start Date:

01/04/2019

Project Draw Block by HUD:

Not Blocked

Activity Draw Block by HUD:

Not Blocked

Block Drawdown By Grantee:

Not Blocked

National Objective:

Low/Mod: Benefit to low- and moderate-income persons/families

Activity Status:

Under Way

Project Title:

City of Houston

Projected End Date:

08/31/2025

Project Draw Block Date by HUD:

08/18/2024 by Denise Hall

Activity Draw Block Date by HUD:

08/18/2024 by Denise Hall

Total Budget:

Grant Number Total Budget Most Impacted and Distressed Budget

B-17-DM-48-0001 \$ 60,000,000.00 \$ 60,000,000.00

B-18-DP-48-0001 \$ 0.00 \$ 0.00

Total: \$60,000,000.00 \$60,000,000.00

Other Funds: \$ 0.00

Total: \$ 60,000,000.00

Benefit Report Type:

Direct (Households)

Ancillary Activities

None

 Proposed Beneficiaries
 Total
 Low
 Mod
 Low/Mod%

 # Owner Households
 226
 226
 100.00

 # of Households
 226
 226
 100.00

Proposed AccomplishmentsTotal# of Singlefamily Units226# of Housing Units226



of Targeted Section 3 Labor Hours
of Section 3 Labor Hours
of Total Labor Hours
of Elevated Structures
ELI Households (0-30% AMI)
Activity funds eligible for DREF (Ike Only)
#Units with other green
#Sites re-used
#Units exceeding Energy Star
#Units with bus/rail access
#Low flow showerheads

None

Responsible OrganizationOrganization TypeProposed BudgetHouston, City ofLocal Government\$ 60,000,000.00

Location Description:

#Low flow toilets

#Units with solar panels

Activities to take place throughout in the City of Houston. Zip Codes 77001 - 77009, 77011 - 77051, 77053 - 77096, 77098, 77099, 77339, 77345, 77373, 77377, 77489 and 77530.

Activity Description:

The City of Houston will offer a Single Family Development Program to LMI homebuyers. This Program will work in conjunction with other recovery programs to provide housing options for those directly impacted by Hurricane Harvey and those indirectly impacted due to the resulting shortage of available housing. These activities will meet low to the moderate-income national objective.

Environmental Assessment: UNDERWAY

Activity Attributes

Environmental Reviews:

Subject to Section 3 Requirements: No

Activity Supporting Documents: None



Grantee Activity Number: HouSRP_DA_LMI_21-134-000-C788

Activity Title: HOU Small Rental

Activity Type:

Affordable Rental Housing

Project Number:

0003

Projected Start Date:

01/04/2019

Project Draw Block by HUD:

Not Blocked

Activity Draw Block by HUD:

Not Blocked

Block Drawdown By Grantee:

Not Blocked

National Objective:

Low/Mod: Benefit to low- and moderate-income persons/families

Activity Status:

Under Way

Project Title:

City of Houston

Projected End Date:

08/31/2025

Project Draw Block Date by HUD:

08/18/2024 by Denise Hall

Activity Draw Block Date by HUD:

08/18/2024 by Denise Hall

Total Budget:

Grant Number Total Budget Most Impacted and Distressed Budget

B-17-DM-48-0001 \$ 12,943,423.00 \$ 12,943,423.00

B-18-DP-48-0001 \$ 0.00 \$ 0.00

<u>Total:</u> **\$ 12,943,423.00 \$ 12,943,423.00**

Other Funds: \$ 0.00

Total: \$ 12,943,423.00

Benefit Report Type:

Direct (Households)

Ancillary Activities

None

 Proposed Beneficiaries
 Total
 Low
 Mod
 Low/Mod%

 # Renter Households
 86
 86
 100.00

 # of Households
 86
 86
 100.00

Proposed Accomplishments
of Multifamily Units

86

of Housing Units 86



of Targeted Section 3 Labor Hours

of Section 3 Labor Hours

of Total Labor Hours

Activity funds eligible for DREF (Ike Only)

of Properties

Proposed budgets for organizations carrying out Activity:

Responsible OrganizationOrganization TypeProposed BudgetHouston, City ofLocal Government\$ 12,943,423.00

Location Description:

Activities to take place throughout in the City of Houston. Zip Codes 77001 - 77009, 77011 - 77051, 77053 - 77096, 77098, 77099, 77339, 77345, 77373, 77377, 77489 and 77530.

Activity Description:

The City of Houston will provide a Small Rental Program to rebuild the affordable rental housing stock by rehabilitating small rental properties (defined in this program as individual buildings with no more than 7 residential units) and create new housing stock through infill development of new small rental properties. The Program will provide financial assistance through forgivable loans to property owners and developers who serve an LMI market. These activities will meet low to the moderate-income national objective.

Environmental Assessment: UNDERWAY

Environmental Reviews: None

Activity Attributes

Subject to Section 3 Requirements: No

Activity Supporting Documents: None

Project # / 0004 / Harris County



Grantee Activity Number: HCARP_DA_LMI_19-147-002-B490

Activity Title: HC Affordable Rental Program

Activity Type:

Affordable Rental Housing

Project Number:

0004

Projected Start Date:

02/09/2019

Project Draw Block by HUD:

Not Blocked

Activity Draw Block by HUD:

Not Blocked

Block Drawdown By Grantee:

Not Blocked

National Objective:

Low/Mod: Benefit to low- and moderate-income persons/families

Activity Status:

Under Way

Project Title:

Harris County

Projected End Date:

08/14/2025

Project Draw Block Date by HUD:

08/18/2024 by Denise Hall

Activity Draw Block Date by HUD:

08/18/2024 by Denise Hall

Total Budget:

Grant Number Total Budget Most Impacted and Distressed Budget

B-17-DM-48-0001 \$ 144,388,178.00 \$ 144,388,178.00 B-18-DP-48-0001 \$ 100,000,000.00 \$ 100,000,000.00

Total: \$244,388,178.00 \$244,388,178.00

Other Funds: \$ 0.00

Total: \$ 244,388,178.00

Benefit Report Type:

Direct (Households)

Ancillary Activities

None

 Proposed Beneficiaries
 Total
 Low
 Mod
 Low/Mod%

 # Renter Households
 1761
 1761
 100.00

 # of Households
 1761
 1761
 100.00

Proposed Accomplishments

of Multifamily Units

1761

of Housing Units

1761



of Targeted Section 3 Labor Hours

of Section 3 Labor Hours

of Total Labor Hours

Activity funds eligible for DREF (Ike Only)

of Properties

Proposed budgets for organizations carrying out Activity:

Responsible OrganizationOrganization TypeProposed BudgetHarris, CountyLocal Government\$ 244,388,178.00

Location Description:

Activities shall take place in Harris County. Zip Codes 77001 - 77009, 77011-77096, 77098-77099, 77336, 77338-77339, 77345, 77346, 77357, 77373, 77375, 77377, 77379, 77383, 77388, 77389, 77396, 77401, 77411, 77413, 77429, 77433, 77447, 77449, 77450, 77477, 77479, 77484, 77489, 77491, 77493, 77494, 77502 - 77508, 77520 - 77521, 77523, 77530, 77532, 77536, 77546, 77547, 77562, 77571, 77572, 77581, 77586, 77587 and 77598.

Activity Description:

Harris County will offer an affordable rental program that will provide affordable housing units for low to moderate income households. The affordable rental program is designed to provide funds for case-management services for displaced renter households and acquisition, rehabilitation, reconstruction, and new construction of affordable multi-family Housing projects in areas impacted by Hurricane Harvey. These activities will meet low to moderate income national objective.

Environmental Assessment	:: UNDERWAY		
Environmental Reviews:	None		
Activity Attributes:	None		
Activity Supporting Documents	:	None	



Grantee Activity Number: HCARP_DA_LMI_19-147-002-B490_PS

Activity Title: HC Affordable Rental Program

Activity Type:

Public services

Project Number:

0004

Projected Start Date:

02/08/2019

Project Draw Block by HUD:

Not Blocked

Activity Draw Block by HUD:

Not Blocked

Block Drawdown By Grantee:

Not Blocked

National Objective:

Low/Mod: Benefit to low- and moderate-income persons/families

Activity Status:

Under Way

Project Title:

Harris County

Projected End Date:

08/13/2025

Project Draw Block Date by HUD:

08/18/2024 by Denise Hall

Activity Draw Block Date by HUD:

Total Budget:

Grant Number Total Budget Most Impacted and Distressed Budget

B-17-DM-48-0001 \$ 4,500,000.00 \$ 4,500,000.00

B-18-DP-48-0001 \$ 0.00 \$ 0.00

Total: \$4,500,000.00 \$4,500,000.00

Other Funds: \$ 0.00

Total: \$ 4,500,000.00

Benefit Report Type:

Direct (Person)

Ancillary Activities

None

Proposed Beneficiaries	Total	Low	Mod	Low/Mod%
# of Persons	500		500	100.00
# of Cases closed				0.0
# of Cases opened				0.0



Responsible Organization

Organization Type

Proposed Budget

Harris, County Local Government \$4,500,000.00

Location Description:

Activities shall take place in Harris County. Zip Codes 77001 - 77009, 77011-77096, 77098-77099, 77336, 77338-77339, 77345, 77346, 77357, 77373, 77375, 77377, 77379, 77383, 77388, 77389, 77396, 77401, 77411, 77413, 77429, 77433, 77447, 77449, 77450, 77477, 77479, 77484, 77489, 77491, 77493, 77494, 77502 - 77508, 77520 - 77521, 77523, 77530, 77532, 77536, 77546, 77547, 77562, 77571, 77572, 77581, 77586, 77587 and 77598.

Activity Description:

Harris County will offer case management services for low to moderate income households of the Affordable Rental Program. The affordable rental program is designed to provide funds for case-management services for displaced renter households and acquisition, rehabilitation, reconstruction, and new construction of affordable multi-family Housing projects in areas impacted by Hurricane Harvey. These activities will meet low to moderate income national objective.

Hurricane Harvey. These activities will n	neet low to moderate income national objective.
Environmental Assessment:	UNDERWAY
Environmental Reviews:	None
Activity Attributes:	one
Activity Supporting Documents:	None



Grantee Activity Number: HCBP_DA_LMH_19-147-002-B490_HA

Activity Title: HC Buyout & Acquisition

Activity Type:

Homeownership Assistance to low- and moderate-income

Project Number:

0004

Projected Start Date:

12/07/2020

Project Draw Block by HUD:

Not Blocked

Activity Draw Block by HUD:

Not Blocked

Block Drawdown By Grantee:

Not Blocked

National Objective:

Low/Mod: Benefit to low- and moderate-income persons/families

Activity Status:

Under Way

Project Title:

Harris County

Projected End Date:

08/15/2025

Project Draw Block Date by HUD:

08/18/2024 by Denise Hall

Activity Draw Block Date by HUD:

Total Budget:

Grant Number Total Budget Most Impacted and Distressed Budget

B-17-DM-48-0001 \$ 245,000.00 \$ 245,000.00

B-18-DP-48-0001 \$ 0.00 \$ 0.00

<u>Total:</u> **\$245,000.00 \$245,000.00**

Other Funds: \$ 0.00

Total: \$ 245,000.00

Benefit Report Type:

Direct (Households)

Ancillary Activities

None

 Proposed Beneficiaries
 Total
 Low
 Mod
 Low/Mod%

 # Owner Households
 40
 40
 100.00

 # of Households
 40
 40
 100.00

Proposed Accomplishments Total

of Singlefamily Units

of Multifamily Units



of Housing Units 40

Proposed budgets for organizations carrying out Activity:

Responsible OrganizationOrganization TypeProposed BudgetHarris CountyLocal Government\$ 0.00Harris, CountyLocal Government\$ 0.00

Location Description:

 $\begin{array}{l} \text{Activities shall take place in Harris County. Zip Codes } 77001 - 77009, 77011-77096, 77098-77099, 77336, 77338-77339, 77345, 77346, 77357, 77365, 77373, 77375, 77377, 77379, 77383, 77388, 77389, 77396, 77401, 77411, 77413, 77429, 77433, 77447, 77449, 77450, 77477, 77479, 77484, 77489, 77491, 77493, 77494, 77502 - 77508, 77520 - 77521, 77523, 77530, 77532, 77536, 77546, 77547, 77562, 77571, 77572, 77581, 77586, 77587 and 77598. \end{array}$

Activity Description:

Harris County will purchase—from voluntarily selling homeowners—homes damaged by Hurricane Harvey and/or located in areas of severe flood risk and remove the homes, which will assist the homeowners in moving out of harm's way of future disasters. These activities will meet low to the moderate-income national objective.

Environmental Assessment:				
Environmental Reviews:	None			
Activity Attributes:	None			
Activity Supporting Documents	:	None		



Grantee Activity Number: HCBP_DA_LMHI_19-147-002-B490_HI

Activity Title: HC Buyout & Acquisition

Activity Type:

Housing incentives to encourage resettlement

Project Number:

0004

Projected Start Date:

12/07/2020

Project Draw Block by HUD:

Not Blocked

Activity Draw Block by HUD:

Not Blocked

Block Drawdown By Grantee:

Not Blocked

National Objective:

Low/Mod: Benefit to low- and moderate-income persons/families

Activity Status:

Under Way

Project Title:

Harris County

Projected End Date:

08/15/2025

Project Draw Block Date by HUD:

08/18/2024 by Denise Hall

Activity Draw Block Date by HUD:

Total Budget:

Grant Number Total Budget Most Impacted and Distressed Budget

B-17-DM-48-0001 \$ 2,000,000.00 \$ 2,000,000.00

B-18-DP-48-0001 \$ 0.00 \$ 0.00

Total: \$2,000,000.00 \$2,000,000.00

Other Funds: \$ 0.00

Total: \$ 2,000,000.00

Benefit Report Type:

Direct (Households)

Ancillary Activities

None

Proposed Beneficiaries	Total	Low	Mod	Low/Mod%
# Renter Households				0.0
# Owner Households	130		130	100.00
# of Households	130		130	100.00

Proposed Accomplishments
of Singlefamily Units

130



of Housing Units 130

Proposed budgets for organizations carrying out Activity:

Responsible Organization Organization Type Proposed Budget Harris County Local Government \$ 0.00 Harris, County Local Government \$ 0.00

Location Description:

Activities shall take place in Harris County. Zip Codes 77001 - 77009, 77011-77096, 77098-77099, 77336, 77338-77339, 77345, $77346,\,77357,\,77365,\,77373,\,77375,\,77377,\,77379,\,77383,\,77388,\,77389,\,77396,\,77401,\,77411,\,77413,\,77429,\,77433,\,77447,\,77413,\,$ 77449, 77450, 77477, 77479, 77484, 77489, 77491, 77493, 77494, 77502 - 77508, 77520 - 77521, 77523, 77530, 77532, 77536, 77546, 77547, 77562, 77571, 77572, 77581, 77586, 77587 and 77598.

Activity Description:

Harris County will purchase—from voluntarily selling homeowners—homes damaged by Hurricane Harvey and/or located in

areas of severe flood risk and remove the homes, which will assist the homeowners in moving out of harm's way of future disasters. These activities will meet low to the moderate-income national objective.					
Environmental Assessment:					
Environmental Reviews:	None				
Activity Attributes:	None				
Activity Supporting Documents	N	None			



Grantee Activity Number: HCBP DA LMHI 19-147-002-B490 RA

Activity Title: HC Buyout & Acquisition

Activity Type:

Relocation payments and assistance

Project Number:

0004

Projected Start Date:

12/07/2020

Project Draw Block by HUD:

Not Blocked

Activity Draw Block by HUD:

Not Blocked

Block Drawdown By Grantee:

Not Blocked

National Objective:

Low/Mod: Benefit to low- and moderate-income persons/families

Activity Status:

Under Way

Project Title:

Harris County

Projected End Date:

08/15/2025

Project Draw Block Date by HUD:

08/18/2024 by Denise Hall

Activity Draw Block Date by HUD:

Total Budget:

Grant Number Total Budget Most Impacted and Distressed Budget

B-17-DM-48-0001 \$ 30,255,000.00 \$ 30,255,000.00 B-18-DP-48-0001 \$80,000,000.00 \$80,000,000.00

\$ 110,255,000.00 Total:

Other Funds: \$ 0.00

\$ 110,255,000.00 Total:

\$ 110,255,000.00

Benefit Report Type:

Direct (Households)

Ancillary Activities

None

Proposed Beneficiaries	Total	Low	Mod	Low/Mod%
# Renter Households				0.0
# Owner Households	600		600	100.00
# of Households	600		600	100.00



Responsible Organization Organization Type Proposed Budget Harris County Local Government \$ 0.00 Harris, County Local Government \$ 0.00

Location Description:

Activities shall take place in Harris County. Zip Codes 77001 - 77009, 77011-77096, 77098-77099, 77336, 77338-77339, 77345, 77346, 77357, 77365, 77373, 77375, 77377, 77379, 77383, 77388, 77389, 77396, 77401, 77411, 77413, 77429, 77433, 77447, 77410, 77411, 77413, 77429, 77433, 77447, 77410, 77411, 77413, 77429, 77433, 77447, 77410, 77411, 77413, 77429, 77433, 77447, 77410, 77411, 77413, 77429, 77433, 77447, 77411, 77413, 77411, 77413, 77429, 77433, 77447, 77411, 77413, 774111, 774111, 774177449, 77450, 77477, 77479, 77484, 77489, 77491, 77493, 77494, 77502 - 77508, 77520 - 77521, 77523, 77530, 77532, 77536, 77546, 77547, 77562, 77571, 77572, 77581, 77586, 77587 and 77598.

Activity Description:

Harris County purchase—from voluntarily selling homeowners—homes damaged by Hurricane Harvey and/or located in areas

of severe flood risk and remove the homes, which will assist the homeowners in moving out of harm's way of future disasters. These activities will meet low to the moderate-income national objective.						
Environmental Assessmen	Environmental Assessment:					
Environmental Reviews:	None					
Activity Attributes:	None					
Activity Supporting Documents	:	None				



Grantee Activity Number: HCBP_DA_LMI_19-147-002-B490_ACQ

Activity Title: HC Buyout & Acquisition

Activity Type:

Acquisition - buyout of residential properties

Project Number:

0004

Projected Start Date:

02/09/2019

Project Draw Block by HUD:

Not Blocked

Activity Draw Block by HUD:

Not Blocked

Block Drawdown By Grantee:

Not Blocked

National Objective:

Low/Mod: Benefit to low- and moderate-income persons/families

Activity Status:

Under Way

Project Title:

Harris County

Projected End Date:

08/14/2025

Project Draw Block Date by HUD:

08/18/2024 by Denise Hall

Activity Draw Block Date by HUD:

08/18/2024 by Denise Hall

Total Budget:

Grant Number Total Budget Most Impacted and Distressed Budget

B-17-DM-48-0001 \$ 81,510,829.00 \$ 81,510,829.00

B-18-DP-48-0001 \$ 0.00 \$ 0.00

Total: \$81,510,829.00 \$81,510,829.00

Other Funds: \$ 0.00

Total: \$81,510,829.00

Benefit Report Type:

Direct (Households)

Ancillary Activities

None

 Proposed Beneficiaries
 Total
 Low
 Mod
 Low/Mod%

 # Owner Households
 320
 320
 100.00

 # of Households
 320
 320
 100.00

Proposed Accomplishments

of Singlefamily Units

of Housing Units

320



Activity funds eligible for DREF (Ike Only)

Total acquisition compensation to owners

of Parcels acquired voluntarily

of Parcels acquired by admin settlement

of Parcels acquired by condemnation

of Properties

Proposed budgets for organizations carrying out Activity:

Responsible OrganizationOrganization TypeProposed BudgetHarris, CountyLocal Government\$ 81,510,829.00

Location Description:

Activities shall take place in Harris County. Zip Codes 77001 - 77009, 77011-77096, 77098-77099, 77336, 77338-77339, 77345, 77346, 77357, 77373, 77375, 77377, 77379, 77383, 77388, 77389, 77396, 77401, 77411, 77413, 77429, 77433, 77447, 77449, 77450, 77477, 77479, 77484, 77489, 77491, 77493, 77494, 77502 - 77508, 77520 - 77521, 77523, 77530, 77532, 77536, 77546, 77547, 77562, 77571, 77572, 77581, 77586, 77587 and 77598.

Activity Description:

Harris County will offer buyout assistance for households and commercial properties. Assistance will be provided to homeowners and commercial property owners who are located in a floodplain or reside in a repetitive flood area and who agree to relocate to outside the floodplain or a location of reduced flood risk. These activities will meet low to moderate income national objective.

to relocate to outside the floodplain or national objective.	a location of reduced flood risk. These activities will meet low to moderate income
Environmental Assessment	UNDERWAY
Environmental Reviews:	None
Activity Attributes:	None
Activity Supporting Documents:	None



Grantee Activity Number: HCComBP_DA_LMI_19-147-002-B490_ACQ

Activity Title: HC Commercial Buyout

Activity Type:

Acquisition - general

Project Number:

0004

Projected Start Date:

02/10/2019

Project Draw Block by HUD:

Not Blocked

Activity Draw Block by HUD:

Not Blocked

Block Drawdown By Grantee:

Not Blocked

National Objective:

Low/Mod: Benefit to low- and moderate-income persons/families

Activity Status:

Under Way

Project Title:

Harris County

Projected End Date:

08/15/2025

Project Draw Block Date by HUD:

08/18/2024 by Denise Hall

Activity Draw Block Date by HUD:

08/18/2024 by Denise Hall

Total Budget:

Grant Number Total Budget Most Impacted and Distressed Budget

B-17-DM-48-0001 \$ 8,797,872.00 \$ 8,797,872.00

B-18-DP-48-0001 \$ 0.00 \$ 0.00

Total: \$8,797,872.00 \$8,797,872.00

Other Funds: \$ 0.00

Total: \$ 8,797,872.00

Benefit Report Type:

Direct (Households)

Ancillary Activities

None

Proposed Beneficiaries	Total	Low	Mod	Low/Mod%
# Renter Households				0.0
# Owner Households	20		20	100.00
# of Households	20		20	100.00
# of Permanent Jobs Created				0.0

Proposed Accomplishments Total



# of Singlefamily Units	20
-------------------------	----

of Multifamily Units

of Housing Units 20

Total acquisition compensation to owners

of Parcels acquired voluntarily

of Parcels acquired by admin settlement

of Parcels acquired by condemnation

of buildings (non-residential)

of Properties

Proposed budgets for organizations carrying out Activity:

Responsible OrganizationOrganization TypeProposed BudgetHarris, CountyLocal Government\$ 8,797,872.00

Location Description:

Activities shall take place in Harris County. Zip Codes 77001 - 77009, 77011-77096, 77098-77099, 77336, 77338-77339, 77345, 77346, 77357, 77373, 77375, 77377, 77379, 77383, 77388, 77389, 77396, 77401, 77411, 77413, 77429, 77433, 77447, 77449, 77450, 77477, 77479, 77484, 77489, 77491, 77493, 77494, 77502 - 77508, 77520 - 77521, 77523, 77530, 77532, 77536, 77546, 77547, 77562, 77571, 77572, 77581, 77586, 77587 and 77598.

Activity Description:

Environmental Assessment:

Harris County will purchase—from voluntarily selling commercial property owners—commercial properties damaged by Hurricane Harvey and/or located in areas of severe flood risk and remove the structure, which will assist the owners in moving out of harm's way of future disasters. These activities will meet low to the moderate-income national objective.

Environmental Reviews: None	
Activity Attributes: None	
Activity Supporting Documents:	None



Grantee Activity Number: HCComBP_DA_LMI_19-147-002-B490_RA

Activity Title: HC Commercial Buyout

Activity Type:

Relocation payments and assistance

Project Number:

0004

Projected Start Date:

12/07/2020

Project Draw Block by HUD:

Not Blocked

Activity Draw Block by HUD:

Not Blocked

Block Drawdown By Grantee:

Not Blocked

National Objective:

Low/Mod: Benefit to low- and moderate-income persons/families

Activity Status:

Under Way

Project Title:

Harris County

Projected End Date:

08/15/2025

Project Draw Block Date by HUD:

08/18/2024 by Denise Hall

Activity Draw Block Date by HUD:

Total Budget:

Grant Number Total Budget Most Impacted and Distressed Budget

B-17-DM-48-0001 \$ 4,500,000.00 \$ 4,500,000.00

B-18-DP-48-0001 \$ 0.00 \$ 0.00

Total: \$4,500,000.00 \$4,500,000.00

Other Funds: \$ 0.00

Total: \$ 4,500,000.00

Benefit Report Type:

Direct (Households)

Ancillary Activities

None

Proposed Beneficiaries	Total	Low	Mod	Low/Mod%
# Renter Households				0.0
# Owner Households	20		20	100.00
# of Households	20		20	100.00



Responsible Organization

Organization Type

Proposed Budget

Harris, County

Local Government

\$4,500,000.00

Location Description:

Activities shall take place in Harris County. Zip Codes 77001 - 77009, 77011-77096, 77098-77099, 77336, 77338-77339, 77345, 77346, 77357, 77365, 77373, 77375, 77377, 77379, 77383, 77388, 77389, 77396, 77401, 77411, 77413, 77429, 77433, 77447, 77410, 77411, 77413, 77429, 77433, 77447, 77410, 77411, 77413, 77429, 77431, 77411, 77413, 77429, 77431, 77411, 77413, 77429, 77431, 77411, 77413, 77429, 77431, 77411, 77413, 77411, 77411, 77413, 77411, 77411, 77413, 774111, 774111, 774177449, 77450, 77477, 77479, 77484, 77489, 77491, 77493, 77494, 77502 - 77508, 77520 - 77521, 77523, 77530, 77532, 775490, 77549, 77549, 77549, 77549, 77549, 77549, 77549, 77549, 775490, 77549, 77549, 77549, 77549, 77549, 77549, 77549, 77549, 775490, 77549, 77549, 77549, 77549, 77549, 77549, 77549, 77549, 775490, 77549, 77549, 77549, 77549, 77549, 77549, 77549, 77549, 775490, 77549, 77549, 77549, 77549, 775490, 775490, 775490, 775490, 775490, 775490, 775490, 775490, 775490, 775490, 775490, 775490, 7777536, 77546, 77547, 77562, 77571, 77572, 77581, 77586, 77587 and 77598.

Activity Description:

voluntarily selling con arcial property

Harris County will purchase—from voluntarily selling commercial property owners—commercial properties damaged by Hurricane Harvey and/or located in areas of severe flood risk and remove the structure, which will assist the owners in moving out of harm's way of future disasters. These activities will meet low to the moderate-income national objective.				
Environmental Assessmen	t:			
Environmental Reviews:	None			
Activity Attributes:	None			
Activity Supporting Documents	3:	None		



Grantee Activity Number: HCCompApp DA LMI 19-147-002-B490 F&D

Activity Title: Flood and Drainage Facilities

Activity Type:

Rehabilitation/reconstruction of a public improvement

Project Number:

0004

Projected Start Date:

08/07/2019

Project Draw Block by HUD:

Not Blocked

Activity Draw Block by HUD:

Not Blocked

Block Drawdown By Grantee:

Not Blocked

National Objective:

Low/Mod: Benefit to low- and moderate-income persons/families

Activity Status:

Under Way

Project Title:

Harris County

Projected End Date:

08/16/2025

Project Draw Block Date by HUD:

08/18/2024 by Denise Hall

Activity Draw Block Date by HUD:

08/18/2024 by Denise Hall

Total Budget:

Grant Number Total Budget Most Impacted and Distressed Budget

B-17-DM-48-0001 \$ 40,130,396.55 \$ 40,130,396.55

B-18-DP-48-0001 \$ 0.00 \$ 0.00

\$ 40,130,396.55 \$ 40,130,396.55 Total:

Other Funds: \$ 0.00

Total: \$ 40,130,396.55

Benefit Report Type:

Area Benefit (Survey)

Ancillary Activities

None

Proposed Beneficiaries Total Mod Low/Mod% Low 18430 12666 68.72

of Persons

Proposed Accomplishments Total

of Elevated Structures

of Linear feet of Public Improvement 9604



Responsible Organization

Organization Type

Proposed Budget

Harris, County Local Government \$40,130,396.55

Location Description:

Activities to take place in Harris County at Harris County Flood Control District – Lauder Stormwater Detention Basin, Little York and Hopper Detention Basins and Channel - Drainage Improvements, Harris County Engineering - Street and Drainage Improvements, Harris County Flood Control District (HCFCD) – Smith Road Channel Diversion – Drainage Improvements, and Harris County Flood Control District (HCFCD) – Mercer Arboretum Detention Basin.

Activity Description:

Environmental Assessment: UNDERWAY

Harris County Flood Control District (HCFCD) – Lauder Stormwater Detention Basin Drainage Improvements - Harris County shall make improvements to the P138-01-01 tributary by constructing a new in-line stormwater detention basin for the Greens Bayou watershed, excavating material, and completing associated site work and appurtenances.

Harris County Flood Control District (HCFCD) – Little York & Hopper Detention Basins and Channel – Drainage Improvements - Harris County will construct 2 new stormwater detention basins, to include excavation of material and reshaping of land; install a culvert; and complete associated site work and appurtenances.

Harris County Engineering - Street and Drainage Improvements - Harris County shall reconstruct pavement. The project will include the acquisition of land, installation of culverts, installation of high-density polyethylene pipe, installation of outfall structures with armoring, and completion of all associated site work and appurtenances.

Harris County Flood Control District (HCFCD) – Smith Road Channel Diversion – Drainage Improvements - Harris County shall construct concrete pipe and complete all associated site work and appurtenances.

Harris County Flood Control District (HCFCD) – Mercer Arboretum Detention Basin - Harris County shall acquire several tracts of undeveloped property, construct a stormwater detention basin, and complete all associated site work and appurtenances. These activities will meet low to moderate income national objective.

Environmental Reviews:	None		
Activity Attributes:	None		
Activity Supporting Documents	:	None	



Grantee Activity Number: HCCompApp_DA_LMI_19-147-002-B490_PF

Activity Title: Public Facilities

Activity Type:

Rehabilitation/reconstruction of public facilities

Project Number:

0004

Projected Start Date:

08/07/2019

Project Draw Block by HUD:

Not Blocked

Activity Draw Block by HUD:

Not Blocked

Block Drawdown By Grantee:

Not Blocked

National Objective:

Low/Mod: Benefit to low- and moderate-income persons/families

Activity Status:

Under Way

Project Title:

Harris County

Projected End Date:

08/16/2025

Project Draw Block Date by HUD:

08/18/2024 by Denise Hall

Activity Draw Block Date by HUD:

08/18/2024 by Denise Hall

Total Budget:

Grant Number Total Budget Most Impacted and Distressed Budget

\$ 0.00

B-17-DM-48-0001 \$ 27,214,739.02 \$ 27,214,739.02

B-18-DP-48-0001 \$ 0.00

<u>Total:</u> **\$ 27,214,739.02 \$ 27,214,739.02**

Other Funds: \$ 0.00

Total: \$ 27,214,739.02

Benefit Report Type:

Area Benefit (Census)

Ancillary Activities

None

Proposed Beneficiaries Total Low Mod Low/Mod%

of Persons 159170 93270 58.60

Proposed Accomplishments Total

of Elevated Structures

of public facilities 5

LMI%: 58.6



Responsible Organization

Organization Type

Proposed Budget

Harris, County

Local Government

\$ 27,214,739.02

Location Description:

Activities to take place in Harris County at Today¿s Harbor for Children - Rebuilding Shelter Facilities - 514 Bayridge Road. Precinct2gether, Inc - Channelview Wellness Pod Complex - 16003 Lorenzo Street. HCPH/Precinct 2 - East Harris County Healthcare and Social Services Hub - 15430 East Freeway. Asian American Health Coalition of Greater Houston Area - HOPE Health and Wellness Center - 13800 Bellaire Boulevard. Covenant House Texas - Emergency Shelter - 1111 Lovett Boulevard, 29,743081.

Activity Description:

Harris County shall Today's Harbor for Children - Rebuilding Shelter Facilities - replace replace Today's Harbor for Children facilities with a gymnasium, a cafeteria and office building, and a maintenance and office facility and construct drainage improvements, including swales, headwalls, underground piping, and all associated site work and appurtenances. Precinct2gether, Inc - Channelview Wellness Pod Complex - construct 4 prefabricated, self-contained permanent medical units. Construction will include new utility connections, foundations, canopies, decking with ramps/stairs, signage, fencing, installation of an emergency generator, fencing and associated site work and appurtenances. Harris County Public Health (HCPH)/Precinct 2 - East Harris County Healthcare and Social Services Hub - acquire property and construct a healthcare and service facility. The project will include demolition, construction of parking spaces, a pad for mobile clinic access, installation of an emergency generator, and associated site work and appurtenances. Asian American Health Coalition of Greater Houston Area - HOPE Health and Wellness Center - acquire property and construct a health and wellness center. The project will include construction of an expanded detention pond, site drainage, and all associated site work and appurtenances. Covenant House Texas - Emergency Shelter - demolish the Covenant House Texas shelter facility and construct a new emergency shelter facility, including all associated site work and appurtenances. These activities will meet low to the moderate-income national objective.

Environmental Assessment	: UNDERWAY		
Environmental Reviews:	None		
Activity Attributes:	None		
Activity Supporting Documents:		None	



Grantee Activity Number: HCCompApp_DA_LMI_19-147-002-B490_PS

Activity Title: Public Services

Activity Type:

Public services

Project Number:

0004

Projected Start Date:

08/07/2019

Project Draw Block by HUD:

Not Blocked

Activity Draw Block by HUD:

Not Blocked

Block Drawdown By Grantee:

Not Blocked

National Objective:

Low/Mod: Benefit to low- and moderate-income persons/families

Activity Status:

Under Way

Project Title:

Harris County

Projected End Date:

08/16/2025

Project Draw Block Date by HUD:

08/18/2024 by Denise Hall

Activity Draw Block Date by HUD:

08/18/2024 by Denise Hall

Total Budget:

Grant Number Total Budget Most Impacted and Distressed Budget

B-17-DM-48-0001 \$ 4,097,432.98 \$ 4,097,432.98

B-18-DP-48-0001 \$ 0.00 \$ 0.00

Total: \$4,097,432.98 \$4,097,432.98

Other Funds: \$ 0.00

Total: \$ 4,097,432.98

Benefit Report Type:

Area Benefit (Census)

Ancillary Activities

None

Proposed BeneficiariesTotalLowModLow/Mod%# of Persons1591709327058.60

LMI%: 58.6



Responsible Organization

Organization Type

Proposed Budget

Harris, County

Local Government

\$ 4,097,432.98

Location Description:

Harris County Transit Services - Disaster Recovery Transportation Services- Bus Transportation services offered to the Crosby, Barrett Station, Sheldon, Channelview, Cloverleaf, Parkway and Pine Trails areas of Harris County.

Activity Description:

Harris County shall provide 5 scheduled, fixed routes using 1 bus each to provide bus service to the Crosby, Barrett Station, Sheldon, Channelview, Cloverleaf, Parkway and Pine Trails areas of Harris County. Each route will have stops designed to be serviced at least once per hour or with less headway when possible. Routes will offer transfer connections between proposed routes and the Houston METRO system and with other existing Harris county Transit Services routes. The project will include the purchase of bus service for approximately 51,150 operating hours, approximately 13,090 ADA paratransit trips, bus stop signs and pole installations, and system management. These activities will meet low to moderate income national objective.

signs and pole installations, and system	Thanagement. These detivities will meet low to moderate income national objective.
Environmental Assessment	UNDERWAY
Environmental Reviews:	None
Activity Attributes:	None
Activity Supporting Documents:	None



Grantee Activity Number: HCCompApp_DA_LMI_19-147-002-B490_SF

Activity Title: Sewer Facilities

Activity Type:

Construction/reconstruction of water/sewer lines or systems

Project Number:

0004

Projected Start Date:

08/07/2019

Project Draw Block by HUD:

Not Blocked

Activity Draw Block by HUD:

Not Blocked

Block Drawdown By Grantee:

Not Blocked

National Objective:

Low/Mod: Benefit to low- and moderate-income persons/families

Activity Status:

Under Way

Project Title:

Harris County

Projected End Date:

08/16/2025

Project Draw Block Date by HUD:

08/18/2024 by Denise Hall

Activity Draw Block Date by HUD:

08/18/2024 by Denise Hall

Total Budget:

Grant Number Total Budget Most Impacted and Distressed Budget

B-17-DM-48-0001 \$ 2,765,059.57 \$ 2,765,059.57

B-18-DP-48-0001 \$ 0.00 \$ 0.00

Total: \$ 2,765,059.57 \$ 2,765,059.57

Other Funds: \$ 0.00

Total: \$ 2,765,059.57

Benefit Report Type:

Area Benefit (Census)

Ancillary Activities

None

Proposed Beneficiaries Total Low Mod Low/Mod%

of Persons 12820 8660 67.55

Proposed Accomplishments

of Linear feet of Public Improvement

28700

LMI%: 67.55



Responsible Organization

Organization Type

Proposed Budget

Harris, County

Local Government

\$ 2,765,059.57

Location Description:

Activities to take place in Harris County at Sunbelt FWSD ¿ Fairgreen and Sunbelt FWSD ¿ High Meadows.

Activity Description:

Harris County shall replace approximately 17,600 LF of existing sanitary sewer lines with high-density polyethylene pipes throughout the Fairgreen subdivision. Additionally, shall replace approximately 11,100 LF of existing sanitary sewer lines with high-density polyethylene pipes throughout the High Meadows subdivision. Project shall include replacement of service leads and associated appurtenances. These activities will meet low to moderate income national objective.

Environmental Assessment: UNDERWAY

Environmental Reviews: None

Activity Attributes: None

Activity Supporting Documents: None



Grantee Activity Number: HCCompApp_DA_UN_19-147-002-B490_F&D

Activity Title: Flood and Drainage

Activity Type:

Rehabilitation/reconstruction of a public improvement

Project Number:

0004

Projected Start Date:

08/07/2019

Project Draw Block by HUD:

Not Blocked

Activity Draw Block by HUD:

Not Blocked

Block Drawdown By Grantee:

Not Blocked

National Objective:

Urgent Need: A community development need having a particular urgency because existing conditions pose a serious and immediate threat to the health and welfare of the community

Activity Status:

Under Way

Project Title:

Harris County

Projected End Date:

08/16/2025

Project Draw Block Date by HUD:

08/18/2024 by Denise Hall

Activity Draw Block Date by HUD:

08/18/2024 by Denise Hall

Total Budget:

Grant Number Total Budget Most Impacted and Distressed Budget

B-17-DM-48-0001 \$ 7,354,597.88 \$ 7,354,597.88

B-18-DP-48-0001 \$ 0.00 \$ 0.00

<u>Total:</u> **\$7,354,597.88 \$7,354,597.88**

Other Funds: \$ 0.00

Total: \$ 7,354,597.88

Benefit Report Type:

Area Benefit (Census)

Ancillary Activities

None

Proposed Beneficiaries Total Low Mod Low/Mod%

of Persons 5745 0.00

Proposed Accomplishments Total

of Elevated Structures

Activity funds eligible for DREF (Ike Only)



of cable feet of public utility
of Linear miles of Public Improvement

of Linear feet of Public Improvement 19021

LMI%: 10.53

Proposed budgets for organizations carrying out Activity:

Responsible Organization

Organization Type

Proposed Budget

Harris, County

Local Government

\$7,354,597.88

Location Description:

Activities to take place in Harris County at City of Southside Place – Drainage Improvements and City of West University Place – Drainage Improvements.

Activity Description:

Harris County shall improve drainage by installing approximately 2,875 LF of reinforced concrete pipe and 2,390 LF of pavement and completing associated appurtenances in the north drainage area. The project will also include installing 2,640 LF of reinforced concrete pipe and 1,985 LF of pavement and completing associated appurtenances in the south drainage area. And increase drainage system conveyance and capacity by installing approximately 13,506 LF of concrete box culverts and completing all associated site work and appurtenances. These activities will meet the urgent need national objective.

Environmental Assessment: UNDERWAY

Environmental Reviews: None

Activity Attributes: None

Activity Supporting Documents: None



Grantee Activity Number: HCHAP_DA_LMI_19-147-002-B490

Activity Title: HC HAP

Activity Type:

Rehabilitation/reconstruction of residential structures

Project Number:

0004

Projected Start Date:

02/09/2019

Project Draw Block by HUD:

Not Blocked

Activity Draw Block by HUD:

Not Blocked

Block Drawdown By Grantee:

Not Blocked

National Objective:

Low/Mod: Benefit to low- and moderate-income persons/families

Activity Status:

Under Way

Project Title:

Harris County

Projected End Date:

08/14/2025

Project Draw Block Date by HUD:

08/18/2024 by Denise Hall

Activity Draw Block Date by HUD:

08/18/2024 by Denise Hall

Total Budget:

Grant Number Total Budget Most Impacted and Distressed Budget

B-17-DM-48-0001 \$ 30,367,406.20 \$ 30,367,406.20

B-18-DP-48-0001 \$ 0.00 \$ 0.00

Total: \$30,367,406.20 \$30,367,406.20

Other Funds: \$ 0.00

Total: \$ 30,367,406.20

Benefit Report Type:

Direct (Households)

Ancillary Activities

None

 Proposed Beneficiaries
 Total
 Low
 Mod
 Low/Mod%

 # Owner Households
 105
 105
 100.00

 # of Households
 105
 105
 100.00

Proposed Accomplishments
of Singlefamily Units

Total

of Housing Units 105



of Targeted Section 3 Labor Hours

of Section 3 Labor Hours

of Total Labor Hours

of Elevated Structures

105

of Substantially Rehabilitated Units

ELI Households (0-30% AMI)

Activity funds eligible for DREF (Ike Only)

#Units with other green

#Units deconstructed

#Sites re-used

#Units exceeding Energy Star

#Units with bus/rail access

#Low flow showerheads

#Low flow toilets

#Units with solar panels

#Dishwashers replaced

#Clothes washers replaced

#Refrigerators replaced

#Light fixtures (outdoors) replaced

#Light Fixtures (indoors) replaced

#Replaced hot water heaters

#Replaced thermostats

#Efficient AC added/replaced

#High efficiency heating plants

#Additional Attic/Roof Insulation

#Energy Star Replacement Windows

of Properties

Proposed budgets for organizations carrying out Activity:

Responsible Organization

Organization Type

Proposed Budget

Harris, County

Local Government

\$ 30,367,406.20

Location Description:

Activities shall take place in Harris County. Zip Codes 77001 - 77009, 77011-77096, 77098-77099, 77336, 77338-77339, 77345, 77346, 77357, 77375, 77377, 77379, 77383, 77388, 77389, 77396, 77401, 77411, 77413, 77429, 77433, 77447, 77449, 77450, 77477, 77479, 77484, 77489, 77491, 77493, 77494, 77502 - 77508, 77520 - 77521, 77523, 77530, 77532, 77536, 77546, 77547, 77562, 77571, 77572, 77581, 77586, 77587 and 77598.

Activity Description:

Harris County will provide homeowner rehabilitation and reconstruction assistance activities. Assistance will be provided to homeowners located in Harris County and outside the city limits of Houston. These activities will meet low to moderate income national objective.



Environmental Assessment:	UNDERWAY		
Environmental Reviews:	None		
Activity Attributes:	lone		
Activity Supporting Documents:		None	



Grantee Activity Number: HCHAP_DA_LMI_19-147-002-B490_PS

Activity Title: HC HAP

Activity Type:

Public services

Project Number:

0004

Projected Start Date:

02/08/2019

Project Draw Block by HUD:

Not Blocked

Activity Draw Block by HUD:

Not Blocked

Block Drawdown By Grantee:

Not Blocked

National Objective:

Low/Mod: Benefit to low- and moderate-income persons/families

Activity Status:

Under Way

Project Title:

Harris County

Projected End Date:

08/13/2025

Project Draw Block Date by HUD:

08/18/2024 by Denise Hall

Activity Draw Block Date by HUD:

Total Budget:

Grant Number Total Budget Most Impacted and Distressed Budget

B-17-DM-48-0001 \$ 1,400,000.00 \$ 1,400,000.00

B-18-DP-48-0001 \$ 0.00 \$ 0.00

Total: \$1,400,000.00 \$1,400,000.00

Other Funds: \$ 0.00

Total: \$ 1,400,000.00

Benefit Report Type:

Direct (Person)

Ancillary Activities

None

Proposed Beneficiaries	Total	Low	Mod	Low/Mod%
# of Persons	140		140	100.00
# of Cases closed				0.0
# of Cases opened				0.0



Responsible Organization

Organization Type

Proposed Budget

Harris, County

Local Government

\$ 1,400,000.00

Location Description:

Activities shall take place in Harris County. Zip Codes 77001 - 77009, 77011-77096, 77098-77099, 77336, 77338-77339, 77345, 77346, 77357, 77373, 77375, 77377, 77379, 77383, 77388, 77389, 77396, 77401, 77411, 77413, 77429, 77433, 77447, 77449, 77450, 77477, 77479, 77484, 77489, 77491, 77493, 77494, 77502 - 77508, 77520 - 77521, 77523, 77530, 77532, 77536, 77546, 77547, 77562, 77571, 77572, 77581, 77586, 77587 and 77598.

Activity Description:

Environmental Reviews:

Harris County will provide homeowner case management services. Assistance will be provided to homeowners located in Harris County and outside the city limits of Houston who benefitted from the HAP program. These activities will meet low to moderate income national objective.

income national objective.	
Environmental Assessment:	UNDERWAY

Activity Attributes: None

Activity Supporting Documents: None

None



Grantee Activity Number: HCHAP_DA_UN_19-147-002-B490

Activity Title: HC HAP

Activity Type:

Rehabilitation/reconstruction of residential structures

Project Number:

0004

Projected Start Date:

02/09/2019

Project Draw Block by HUD:

Not Blocked

Activity Draw Block by HUD:

Not Blocked

Block Drawdown By Grantee:

Not Blocked

National Objective:

Urgent Need: A community development need having a particular urgency because existing conditions pose a serious and immediate

threat to the health and welfare of the community

Activity Status:

Under Way

Project Title:

Harris County

Projected End Date:

08/14/2025

Project Draw Block Date by HUD:

08/18/2024 by Denise Hall

Activity Draw Block Date by HUD:

08/18/2024 by Denise Hall

Total Budget:

Grant Number Total Budget Most Impacted and Distressed Budget

B-17-DM-48-0001 \$ 12,157,459.80 \$ 12,157,459.80

B-18-DP-48-0001 \$ 0.00 \$ 0.00

<u>Total:</u> **\$12,157,459.80 \$12,157,459.80**

Other Funds: \$ 0.00

Total: \$ 12,157,459.80

Benefit Report Type:

Direct (Households)

Ancillary Activities

None

Proposed Beneficiaries	Total	Low	Mod	Low/Mod%
# Renter Households				0.0
# Owner Households	45			0.00
# of Households	45			0.00

Proposed Accomplishments Total



of Singlefamily Units 45
of Multifamily Units

of Housing Units 45

of Targeted Section 3 Labor Hours

of Section 3 Labor Hours

of Total Labor Hours

of Elevated Structures 45

of Substantially Rehabilitated Units

ELI Households (0-30% AMI)

Activity funds eligible for DREF (Ike Only)

#Units with other green

#Units deconstructed

#Sites re-used

#Units exceeding Energy Star

#Units with bus/rail access

#Low flow showerheads

#Low flow toilets

#Units with solar panels

#Dishwashers replaced

#Clothes washers replaced

#Refrigerators replaced

#Light fixtures (outdoors) replaced

#Light Fixtures (indoors) replaced

#Replaced hot water heaters

#Replaced thermostats

#Efficient AC added/replaced

#High efficiency heating plants

#Additional Attic/Roof Insulation

#Energy Star Replacement Windows

of Properties

Proposed budgets for organizations carrying out Activity:

Responsible Organization

Organization Type

Harris, County

Local Government

\$12,157,459.80

Location Description:

 $\begin{array}{l} \text{Activities shall take place in Harris County. Zip Codes } 77001 - 77009, 77011-77096, 77098-77099, 77336, 77338-77339, 77345, 77346, 77357, 77365, 77375, 77377, 77379, 77383, 77388, 77389, 77396, 77401, 77411, 77413, 77429, 77433, 77447, 77449, 77450, 77477, 77479, 77484, 77489, 77491, 77493, 77494, 77502 - 77508, 77520 - 77521, 77523, 77530, 77532, 77536, 77546, 77547, 77562, 77571, 77572, 77581, 77586, 77587 and 77598. \end{array}$

Activity Description:



Harris County will provide homeowner rehabilitation and reconstruction assistance activities. Assistance will be provided to homeowners located in Harris County and outside the city limits of Houston. These activities will meet the urgent need national objective.

Environmental Assessment: UNDERWAY

Environmental Reviews: None

Activity Attributes: None

Activity Supporting Documents: None



Grantee Activity Number: HCHAP_DA_UN_19-147-002-B490_PS

Activity Title: HC HAP

Activity Type:

Public services

Project Number:

0004

Projected Start Date:

02/08/2019

Project Draw Block by HUD:

Not Blocked

Activity Draw Block by HUD:

Not Blocked

Block Drawdown By Grantee:

Not Blocked

National Objective:

Urgent Need: A community development need having a particular urgency because existing conditions pose a serious and immediate

threat to the health and welfare of the community

Activity Status:

Under Way

Project Title:

Harris County

Projected End Date:

08/13/2025

Project Draw Block Date by HUD:

08/18/2024 by Denise Hall

Activity Draw Block Date by HUD:

Total Budget:

Grant Number Total Budget Most Impacted and Distressed Budget

B-17-DM-48-0001 \$ 600,000.00 \$ 600,000.00

B-18-DP-48-0001 \$ 0.00 \$ 0.00

Total: \$600,000.00 \$600,000.00

Other Funds: \$ 0.00

Total: \$ 600,000.00

Benefit Report Type:

Direct (Person)

Ancillary Activities

None

Proposed Beneficiaries	Total	Low	Mod	Low/Mod%
# of Persons	60			0.00
# of Cases closed				0.0
# of Cases opened				0.0



Responsible Organization

Organization Type

Proposed Budget

Harris, County Local Government

\$ 600,000.00

Location Description:

Activities shall take place in Harris County. Zip Codes 77001 - 77009, 77011-77096, 77098-77099, 77336, 77338-77339, 77345, 77346, 77357, 77365, 77373, 77375, 77377, 77379, 77383, 77388, 77389, 77396, 77401, 77411, 77413, 77429, 77433, 77447, 77449, 77450, 77477, 77479, 77484, 77489, 77491, 77493, 77494, 77502 - 77508, 77520 - 77521, 77523, 77530, 77532, 77536, 77546, 77547, 77562, 77571, 77572, 77581, 77586, 77587 and 77598.

Activity Description:

Environmental Reviews:

Harris County will provide homeowner case management activities. Assistance will be provided to homeowners located in Harris County and outside the city limits of Houston who benefitted from the HAP program. These activities will meet the urgent need national objective.

need national objective.	
Environmental Assessment:	UNDERWAY

Activity Attributes: None

Activity Supporting Documents: None

None



Grantee Activity Number: HCHRP_DA_LMI_19-147-002-B490

Activity Title: HC Reimbursement

Activity Type:

Rehabilitation/reconstruction of residential structures

Project Number:

0004

Projected Start Date:

02/10/2019

Project Draw Block by HUD:

Not Blocked

Activity Draw Block by HUD:

Not Blocked

Block Drawdown By Grantee:

Not Blocked

National Objective:

Low/Mod: Benefit to low- and moderate-income persons/families

Activity Status:

Under Way

Project Title:

Harris County

Projected End Date:

08/15/2025

Project Draw Block Date by HUD:

08/18/2024 by Denise Hall

Activity Draw Block Date by HUD:

08/18/2024 by Denise Hall

Total Budget:

Grant Number Total Budget Most Impacted and Distressed Budget

B-17-DM-48-0001 \$ 27,716,119.00 \$ 27,716,119.00

B-18-DP-48-0001 \$ 0.00 \$ 0.00

<u>Total:</u> **\$27,716,119.00 \$27,716,119.00**

Other Funds: \$ 0.00

Total: \$ 27,716,119.00

Benefit Report Type:

Direct (Households)

Ancillary Activities

None

 Proposed Beneficiaries
 Total
 Low
 Mod
 Low/Mod%

 # Owner Households
 840
 840
 100.00

 # of Households
 840
 840
 100.00

Proposed Accomplishments
of Singlefamily Units

840

of Housing Units 840



of Targeted Section 3 Labor Hours

of Section 3 Labor Hours

of Total Labor Hours

of Elevated Structures

of Substantially Rehabilitated Units

ELI Households (0-30% AMI)

Activity funds eligible for DREF (Ike Only)

#Units with other green

#Units deconstructed

#Sites re-used

#Units exceeding Energy Star

#Units with bus/rail access

#Low flow showerheads

#Low flow toilets

#Units with solar panels

#Dishwashers replaced

#Clothes washers replaced

#Refrigerators replaced

#Light fixtures (outdoors) replaced

#Light Fixtures (indoors) replaced

#Replaced hot water heaters

#Replaced thermostats

#Efficient AC added/replaced

#High efficiency heating plants

#Additional Attic/Roof Insulation

#Energy Star Replacement Windows

of Properties

Proposed budgets for organizations carrying out Activity:

Responsible Organization

Organization Type

Proposed Budget

Harris, County

Local Government

\$ 27,716,119.00

Location Description:

Activities shall take place in Harris County. Zip Codes 77001 - 77009, 77011-77096, 77098-77099, 77336, 77338-77339, 77345, 77346, 77357, 77365, 77373, 77375, 77377, 77379, 77383, 77388, 77389, 77396, 77401, 77411, 77413, 77429, 77433, 77447, 77449, 77450, 77477, 77479, 77484, 77489, 77491, 77493, 77494, 77502 - 77508, 77520 - 77521, 77523, 77530, 77532, 77536, 77546, 77547, 77562, 77571, 77572, 77581, 77586, 77587 and 77598.

Activity Description:

Harris County will offer a reimbursement program to assist low to moderate income households. Assistance will be provided to homeowners located in Harris County and outside the city limits of Houston. These activities will meet low to moderate income national objective.



Environmental Assessment: UNDERWAY

Environmental Reviews: None

Activity Attributes: None

Activity Supporting Documents: None



Grantee Activity Number: HCHRP_DA_UN_19-147-002-B490

Activity Title: HC Reimbursement

Activity Type:

Rehabilitation/reconstruction of residential structures

Project Number:

0004

Projected Start Date:

02/10/2019

Project Draw Block by HUD:

Not Blocked

Activity Draw Block by HUD:

Not Blocked

Block Drawdown By Grantee:

Not Blocked

National Objective:

Urgent Need: A community development need having a particular urgency because existing conditions pose a serious and immediate

threat to the health and welfare of the community

Activity Status:

Under Way

Project Title:

Harris County

Projected End Date:

08/15/2025

Project Draw Block Date by HUD:

08/18/2024 by Denise Hall

Activity Draw Block Date by HUD:

08/18/2024 by Denise Hall

Total Budget:

Grant Number Total Budget Most Impacted and Distressed Budget

B-17-DM-48-0001 \$ 26,629,213.00 \$ 26,629,213.00

B-18-DP-48-0001 \$ 0.00 \$ 0.00

<u>Total:</u> **\$ 26,629,213.00 \$ 26,629,213.00**

Other Funds: \$ 0.00

Total: \$ 26,629,213.00

Benefit Report Type:

Direct (Households)

Ancillary Activities

None

Proposed BeneficiariesTotalLowModLow/Mod%# Renter Households0.0# Owner Households3600.00

of Households 360 0.00

Proposed Accomplishments Total



of Singlefamily Units 360

of Multifamily Units

of Housing Units 360

of Targeted Section 3 Labor Hours

of Section 3 Labor Hours

of Total Labor Hours

of Elevated Structures

of Substantially Rehabilitated Units

ELI Households (0-30% AMI)

Activity funds eligible for DREF (Ike Only)

#Units with other green

#Units deconstructed

#Sites re-used

#Units exceeding Energy Star

#Units with bus/rail access

#Low flow showerheads

#Low flow toilets

#Units with solar panels

#Dishwashers replaced

#Clothes washers replaced

#Refrigerators replaced

#Light fixtures (outdoors) replaced

#Light Fixtures (indoors) replaced

#Replaced hot water heaters

#Replaced thermostats

#Efficient AC added/replaced

#High efficiency heating plants

#Additional Attic/Roof Insulation

#Energy Star Replacement Windows

of Properties

Proposed budgets for organizations carrying out Activity:

Responsible Organization

Organization Type

Harris, County

Local Government \$ 26,629,213.00

Location Description:

Activities shall take place in Harris County. Zip Codes 77001 - 77009, 77011-77096, 77098-77099, 77336, 77338-77339, 77345, 77346, 77357, 77365, 77373, 77375, 77377, 77379, 77383, 77388, 77389, 77396, 77401, 77411, 77413, 77429, 77433, 77447, 77449, 77450, 77477, 77479, 77484, 77489, 77491, 77493, 77494, 77502 - 77508, 77520 - 77521, 77523, 77530, 77532, 77536, 77546, 77547, 77562, 77571, 77572, 77581, 77586, 77587 and 77598.

Activity Description:



Harris County will offer a reimbursement program to assist urgent need households. Assistance will be provided to homeowners located in Harris County and outside the city limits of Houston. These activities will meet the urgent need national objective.

Environmental Assessment: UNDERWAY

Environmental Reviews: None

Activity Attributes: None



Grantee Activity Number: HCMOD_DA_LMI_19-147-002-B490_F&D

Activity Title: Flood and Drainage Facilities

Activity Type:

Rehabilitation/reconstruction of a public improvement

Project Number:

0004

Projected Start Date:

08/07/2019

Project Draw Block by HUD:

Not Blocked

Activity Draw Block by HUD:

Not Blocked

Block Drawdown By Grantee:

Not Blocked

National Objective:

Low/Mod: Benefit to low- and moderate-income persons/families

Activity Status:

Under Way

Project Title:

Harris County

Projected End Date:

08/16/2025

Project Draw Block Date by HUD:

08/18/2024 by Denise Hall

Activity Draw Block Date by HUD:

08/18/2024 by Denise Hall

Total Budget:

Grant Number Total Budget Most Impacted and Distressed Budget

B-17-DM-48-0001 \$ 57,924,884.63 \$ 57,924,884.63 B-18-DP-48-0001 \$ 25,000,000.00 \$ 25,000,000.00

Total: \$82,924,884.63 \$82,924,884.63

Other Funds: \$ 0.00

Total: \$82,924,884.63

Benefit Report Type:

Area Benefit (Census)

Ancillary Activities

None

Proposed Beneficiaries Total Low Mod Low/Mod%

of Persons 59131 36840 62.30

Proposed Accomplishments Total

of Elevated Structures

of Linear feet of Public Improvement 114846

LMI%: 58.3



Proposed budgets for organizations carrying out Activity:

Responsible Organization Organization Proposed Budget

Harris County Local Government \$ 0.00

Harris, County Local Government \$67,553,764.90

Location Description:

Activities to take place in Harris County.

Beaumont Place - located southeast of the intersection of Beltway 8 and Beaumont Highway. The project area is generally bound on the north by Elderberry Lane, south by Flagstaff Lane, west by Hartman Road, and east by Rimwood Road. Kingslake Forest - located west of the intersection of Lockwood Road and N Lake Houston Parkway. The project area is generally bound on the north by Drummond Park Drive, south by N Lake Houston Parkway, east by Currin Forest Drive, and west by Haraldson Forest Drive.

High Meadows (West of JFK) - a single-family residential subdivision located west of the intersection of Lauder Road and John F. Kennedy Blvd. The project area is generally bound on the north by Lauder Road, south by Aldine Mail Route Road, east by John F. Kennedy Blvd, and west by Aldine ISD undeveloped parcels. Holderrieth Drainage is generally bound on the east by Huffsmith-Kohrville Rd and west by Hwy 249.

City of Deer Park Bayou Bend regional detention facility and drainage - generally bound on the north by Pickerton Drive, south by Temperance Lane, east by Center Street, and west by Drainage Ditch B114-00-00.

City of La Porte Northside Neighborhood drainage - generally bound on the east by North 7th Street and west by North 11th Street.

Zube Park drainage - located at 17701 Becker Road, Hockley, Texas and the project area is generally bound on the north by Bauer-Hockley Road, south by US-290, east by Becker Road, and west by Roberts Road.

City of Pasadena - Armand Bayou Upper reaches drainage area is located along Red Bluff Road and generally bound on the north by Center Street and south by Big Island Slough (Channel B-106).

City of South Houston Drainage Project Site #1 - generally bound to the north by Kolb Road, south by Avenue G, east by Dumont Street, and west by 13th Street. Project Site #2 is generally bound to the north by College Avenue, south by Genoa Street, east by State Street, and west by Austin Street. Project Site #3 is generally bound to the west by Main Street and east by Caniff Ditch.

City of Katy Drainage Improvements - bound on the north by Morton Road, on the south by Garden Villa Drive, on the east by Fortuna Drive, and on the west by Patna Drive.

Barrett Station Drainage Improvements - located in the San Jacinto River watershed.

Western Homes Drainage Improvements - located in the Greens Bayou watershed.

Cypress Place Subdivision Drainage Improvements Phase II - located in the Cypress Place Subdivision along Cypress Place Drive, Cypress Court, and Cypress Way.

Harris County Flood Control District (HCFCD) Mercer Arboretum Detention Basin - located at a site west of the Mercer Botanic Gardens in the Cypress Creek watershed. The site is east of West Hardy Street Road, north of Cypress Creek Parkway, west of Hollyberry Drive, and south of K100-00-00 Cypress Creek.

Activity Description:

Harris County at Precinct 1- Beaumont Place Drainage Improvements shall increase drainage system conveyance and capacity by regrading approximately twenty-nine thousand six hundred thirty-five linear feet (29,635 LF) of existing ditch; installing concrete and rip-rap in existing drainage ditch; upsizing existing driveway culverts and street crossings; installing concrete box stormwater storage; and completing associated appurtenances

Precinct 1 - Kingslake Forest Drainage Improvements shall increase drainage system conveyance and capacity by upsizing approximately four thousand eight hundred twenty linear feet (4,820 LF) of existing storm sewer, constructing a detention pond adjacent to the existing Harris County Flood Control District P127-00-00 channel, constructing outfalls, and completing associated appurtenances and any necessary pavement repairs

Precinct 2- High Meadows Drainage Improvements shall excavate and install new ditches, install approximately five thousand six hundred ten linear feet (5,610 LF) of enclosed storm sewer system with reinforced concrete pipes and inlets, construct outfalls, reconstruct or repair associated roads, and complete associated appurtenances.

Precinct 4 - Holderrieth Drainage Improvements improve drainage system conveyance and capacity by installing approximately 7,920 LF of storm sewer, inlets, manholes, associated street improvements, including removing and replacing the existing asphalt road with approximately 42,240 SY of concrete street, curb and gutter, median, sidewalk improvements, traffic signals, and bridge expansion, and complete associated site work and appurtenances.

City of Deer Park - Bayou Bend Regional Detention Facility and Drainage Improvements construct a new 35 AF detention pond and associated site work, rehabilitate and install approximately 3,600 LF of storm sewer with concrete pipes, grade ditches, install storm sewer inlets, culverts, and complete associated appurtenances.



City of La Porte - Northside Neighborhood Drainage Improvements shall increase drainage system conveyance and capacity by upsizing approximately two thousand six hundred fifty linear feet (2,650 LF) of storm sewer system with reinforced concrete box; constructing four off-site detention ponds; installing junction boxes with associated waterline improvements, including fire hydrant replacement and the installation of approximately four hundred linear feet (400 LF) of waterline; and completing associated appurtenances.

Zube Park Drainage Improvements increase the storage volume of the Zube Park Stormwater Detention Basin by excavating and disposing of material and completing associated site work and appurtenances.

City of Pasadena - Drainage Improvements for Armand Bayou Upper Reaches reduce flooding in the target area north of Fairmont Parkway by constructing an approximately 18,000 LF overflow flood channel. Construction shall consist of excavating and regrading material, disposing of excavated material, installing manholes and 1,800 LF of storm sewer by tunneling, and completing associated site work and appurtenances.

City of South Houston - Drainage Improvements shall increase drainage system conveyance and capacity by improving approximately fourteen thousand two hundred six linear feet (14,206 LF) of street and roadside ditches, storm sewer, storm sewer inlets and manholes and shall complete associated appurtenances.

City of Katy – Drainage Improvements shall improve sheet flow conveyance of floodwaters from Morton Road and the surrounding drainage area by installing approximately three thousand four hundred linear feet (3,400 LF) of six-inch concrete pavement, approximately four thousand four hundred linear feet (4,400 LF) of six-inch concrete curb, approximately seven hundred fifty linear feet (750 LF) of six-inch concrete driveways, approximately two thousand nine hundred linear feet (2,900 LF) of four-foot sidewalks, and approximately four thousand linear feet (4,000 LF) of main storm sewer lines and completing associated appurtenances.

Barrett Station - Drainage Improvement shall increase drainage system conveyance and capacity by cleaning and regrading approximately twelve thousand eight hundred linear feet (12,800 LF) of existing roadside and non-roadside ditches, upsizing driveway culverts, and completing associated appurtenances.

Western Homes - Drainage Improvements shall improve drainage systems by installing eight thousand four hundred eighty-five linear feet (8,485 LF) of new storm sewer under all roadway ditches, restore ditch and pipe culverts, and restore or reconstruct associated roads as needed.

Cypress Place Subdivision - Drainage Improvements Phase II - shall improve drainage systems by installing approximately six thousand seven hundred twenty linear feet (6,720 LF) of underground storm sewer, increasing the size of driveway culverts, and regrading ditches. Construction will include the installation of manholes, junction boxes, inlets, and completion of associated appurtenances.

Harris County Flood Control District (HCFCD) Mercer Arboretum Detention Basin - shall acquire several tracts of undeveloped property, construct a stormwater detention basin, and complete all associated site work and appurtenances. These activities will meet low to moderate income national objective.

Environmental Assessment: UNDERWAY

Environmental Reviews:	None		
Activity Attributes:	None		
Activity Supporting Documents	:	None	



Grantee Activity Number: HCMOD_DA_LMI_19-147-002-B490_PF

Activity Title: Public Facilities

Activity Type:

Rehabilitation/reconstruction of public facilities

Project Number:

0004

Projected Start Date:

08/07/2019

Project Draw Block by HUD:

Not Blocked

Activity Draw Block by HUD:

Not Blocked

Block Drawdown By Grantee:

Not Blocked

National Objective:

Low/Mod: Benefit to low- and moderate-income persons/families

Activity Status:

Under Way

Project Title:

Harris County

Projected End Date:

08/16/2025

Project Draw Block Date by HUD:

08/18/2024 by Denise Hall

Activity Draw Block Date by HUD:

08/18/2024 by Denise Hall

Total Budget:

Grant Number Total Budget Most Impacted and Distressed Budget

B-17-DM-48-0001 \$ 4,812,234.04 \$ 4,812,234.04

B-18-DP-48-0001 \$ 0.00 \$ 0.00

Total: \$4,812,234.04 \$4,812,234.04

Other Funds: \$ 0.00

Total: \$ 4,812,234.04

Benefit Report Type:

Area Benefit (Survey)

Ancillary Activities

None

Proposed Beneficiaries Total Low Mod Low/Mod%

of Persons 15255 9845 64.54

Proposed Accomplishments Total

of Elevated Structures

of public facilities 1



Proposed budgets for organizations carrying out Activity:

Responsible Organization

Organization Type

Proposed Budget

Harris, County

Local Government

\$ 4,812,234.04

Location Description:

Construction shall take place in Harris County at City of Humble Fire Station South Houston Ave. from north of Cedar Pond Dr. to south of Carpenter Rd.

Activity Description:

Harris County shall construct a new 15,000 sq. ft. fire station on the south side of the City of Humble and shall complete all associated site work and appurtenances. These activities will meet low to moderate income national objective.

Environmental Assessment: UNDERWAY

Environmental Reviews: None

Activity Attributes: None

Activity Supporting Documents:

Document HumbleB490_LMISD.pdf



Grantee Activity Number: HCMOD_DA_LMI_19-147-002-B490_SF

Activity Title: Sewer Facilities

Activity Type:

Construction/reconstruction of water/sewer lines or systems

Project Number:

0004

Projected Start Date:

08/07/2019

Project Draw Block by HUD:

Not Blocked

Activity Draw Block by HUD:

Not Blocked

Block Drawdown By Grantee:

Not Blocked

National Objective:

Low/Mod: Benefit to low- and moderate-income persons/families

Activity Status:

Under Way

Project Title:

Harris County

Projected End Date:

08/16/2025

Project Draw Block Date by HUD:

08/18/2024 by Denise Hall

Activity Draw Block Date by HUD:

08/18/2024 by Denise Hall

Total Budget:

Grant Number Total Budget Most Impacted and Distressed Budget

B-17-DM-48-0001 \$ 19,743,526.60 \$ 19,743,526.60

B-18-DP-48-0001 \$ 0.00 \$ 0.00

<u>Total:</u> **\$ 19,743,526.60 \$ 19,743,526.60**

Other Funds: \$ 0.00

Total: \$ 19,743,526.60

Benefit Report Type:

Area Benefit (Census)

Ancillary Activities

None

Proposed Beneficiaries Total Low Mod Low/Mod%

of Persons 35540 20865 58.71

Proposed Accomplishments

of Linear feet of Public Improvement

170122

of public facilities 5

LMI%: 58.71



Proposed budgets for organizations carrying out Activity:

Responsible Organization

Organization Type

Proposed Budget

Harris, County Local Government

\$ 19,743,526.60

Location Description:

Activities to take place in Harris County at City of Galena Park Sanitary Sewer Manor Lift Station, High School Lift Station, 3rd and Crown Lift Station and City of Galena Park Sewer Improvements. City of Jacinto City Wastewater Treatment Plant and City of Baytown - East Wastewater Treatment Plant.

Activity Description:

Harris County will provide sewer Infrastructure improvements to City of Galena Park Sanitary Sewer address inflow and infiltration issues within Galena Park by rehabilitating 3 lift stations to include the wet well structures, mechanical pumps, pipes and valves, and electrical motor control centers, and completing associated site work and appurtenances as well as sewer improvements to include replacing approximately 75,000 LF of sanitary sewer line, installing manholes and cleanouts, and completing related street repair and associated appurtenances. City of Jacinto City Wastewater Treatment Plant (WWTP) increase the processing capacity of the Jacinto City WWTP by rehabilitating the headworks and complete associated appurtenances. And City of Baytown - East Waste Water Treatment Plant repair and rehabilitate the Baytown East Waste Water Treatment Plant

(BEWWTP) by elevating and replacing the Plant Operations building; replacing the existing influent lift station (ILS) pumps and pipes with submersible pumps, appropriate piping, and an elevated ILS control panel; installing a Supervisory Control and Data Acquisition (SCADA) system; and completing associated site work and appurtenances. These activities will meet low to moderate income national objective.

Environmental Assessment:	UNDERWAY		
Environmental Reviews:	None		
Activity Attributes:	one		
Activity Supporting Documents:	1	None	



Grantee Activity Number: HCMOD_DA_UN_19-147-002-B490_F&D

Activity Title: Flood and Drainage

Activity Type:

Rehabilitation/reconstruction of a public improvement

Project Number:

0004

Projected Start Date:

08/07/2019

Project Draw Block by HUD:

Not Blocked

Activity Draw Block by HUD:

Not Blocked

Block Drawdown By Grantee:

Not Blocked

National Objective:

Urgent Need: A community development need having a particular urgency because existing conditions pose a serious and immediate

threat to the health and welfare of the community

Activity Status:

Under Way

Project Title:

Harris County

Projected End Date:

08/16/2025

Project Draw Block Date by HUD:

08/18/2024 by Denise Hall

Activity Draw Block Date by HUD:

08/18/2024 by Denise Hall

Total Budget:

Grant Number Total Budget Most Impacted and Distressed Budget

B-17-DM-48-0001 \$ 15,307,324.48 \$ 15,307,324.48

B-18-DP-48-0001 \$ 0.00 \$ 0.00

<u>Total:</u> **\$15,307,324.48 \$15,307,324.48**

Other Funds: \$ 0.00

Total: \$ 15,307,324.48

Benefit Report Type:

Area Benefit (Survey)

Ancillary Activities

None

Proposed Beneficiaries Total Low Mod Low/Mod%

of Persons 21608 2470 11.43

Proposed Accomplishments Total

of Elevated Structures

Activity funds eligible for DREF (Ike Only)



of cable feet of public utility

of Linear miles of Public Improvement

of Linear feet of Public Improvement

10085

Proposed budgets for organizations carrying out Activity:

Responsible Organization

Organization Type

Proposed Budget

Harris, County

Local Government

\$ 15,307,324.48

Location Description:

Activities to take place in Harris County. City of Friendswood Forest Bend Detention Pond - 4300 Laura Leigh Drive, and is generally bound by Ravine Drive to the north, FM 528 to the south, Townes Road to the east, and Clear Creek to the west. City of Bellaire Drainage Improvements - Mimosa Street, Chelsea Street, Cedar Street, and Larch Lane. Bernadine Drainage Improvements -project area is generally bound on the north by Craigwood Lane, south by Mile Drive, west by Tall Forest Drive, and east by East Morgan Drive. The project is in the White Oak Bayou watershed.

Activity Description:

Harris County at City of Friendswood Forest Bend Detention Pond will construct a new stormwater detention pond with associated site work, conduct excavation and installation of concrete pad and pipes and landscaping lighting, and complete associated appurtenances at the site of the Forest Bend Homeowners Association Park. City of Bellaire Drainage Improvements improve stormwater collection and drainage by replacing approximately 4,310 LF of pavement, upgrading the associated storm sewer system, and completing associated appurtenances. The streets will be designed to have a lower grade to hold more water and manage water flow. Bernadine Drainage Improvements increase drainage system conveyance and capacity by regrading approximately 14,239 LF of existing ditch; installing approximately 5,775 LF of storm sewer under existing roadside ditches, with 24 Type A inlets; and completing associated appurtenances. These activities will meet the urgent need national objective.

Environmental Assessment: UNDERWAY

Environmental Reviews: None

Activity Attributes: None

Activity Supporting Documents:

Document BernadineB490_Survey.pdf



Grantee Activity Number: HCMOD_DA_UN_19-147-002-B490_PF

Activity Title: Public Facilities

Activity Type:

Rehabilitation/reconstruction of public facilities

Project Number:

0004

Projected Start Date:

08/07/2019

Project Draw Block by HUD:

Not Blocked

Activity Draw Block by HUD:

Not Blocked

Block Drawdown By Grantee:

Not Blocked

National Objective:

Urgent Need: A community development need having a particular urgency because existing conditions pose a serious and immediate

threat to the health and welfare of the community

Activity Status:

Under Way

Project Title:

Harris County

Projected End Date:

08/16/2025

Project Draw Block Date by HUD:

08/18/2024 by Denise Hall

Activity Draw Block Date by HUD:

08/18/2024 by Denise Hall

Total Budget:

Grant Number Total Budget Most Impacted and Distressed Budget

B-17-DM-48-0001 \$ 4,871,604.25 \$ 4,871,604.25

B-18-DP-48-0001 \$ 0.00 \$ 0.00

Total: \$4,871,604.25 \$4,871,604.25

Other Funds: \$ 0.00

Total: \$ 4,871,604.25

Benefit Report Type:

Area Benefit (Census)

Ancillary Activities

None

Proposed Beneficiaries Total Low Mod Low/Mod%

of Persons 160179 0.00

Proposed Accomplishments Total

of Elevated Structures

of Non-business Organizations benefitting



of public facilities 2

LMI%: 36.22

Proposed budgets for organizations carrying out Activity:

Responsible Organization Organization Type Proposed Budget

Harris, County Local Government \$ 4,871,604.25

Location Description:

Construction shall take place in Harris County at Precinct 3 - Clay Road Community Center at 18650 Clay Road. City of Friendswood ¿ Blackhawk Property Acquisition and Rehabilitation at 15355 Blackhawk Boulevard.

Activity Description:

Harris County shall replace the Bear Creek Community Center and relocate to a lower risk area by constructing a new approximately 24,500 sq. ft. community center to include completing all associated site work and appurtenances. And in the City of Friendswood acquire and renovate the proposed property to include approximately 7,875 sq. ft. of shelter space. Renovations will include the installation of demising walls, installation of separate entry and exit points, and completion of all associated site work and appurtenances. These activities will meet the urgent need national objective.

Environmental Assessment: UNDERWAY

Environmental Reviews: None

Activity Attributes: None



Grantee Activity Number: HCPS_DA_LMI_19-147-002-B490

Activity Title: Public Services

Activity Type:

Public services

Project Number:

0004

Projected Start Date:

08/06/2019

Project Draw Block by HUD:

Not Blocked

Activity Draw Block by HUD:

Not Blocked

Block Drawdown By Grantee:

Not Blocked

National Objective:

Low/Mod: Benefit to low- and moderate-income persons/families

Activity Status:

Under Way

Project Title:

Harris County

Projected End Date:

08/15/2025

Project Draw Block Date by HUD:

08/18/2024 by Denise Hall

Activity Draw Block Date by HUD:

Total Budget:

Grant Number Total Budget Most Impacted and Distressed Budget

B-17-DM-48-0001 \$ 3,000,000.00 \$ 3,000,000.00

B-18-DP-48-0001 \$ 0.00 \$ 0.00

Total: \$3,000,000.00 \$3,000,000.00

Other Funds: \$ 0.00

Total: \$ 3,000,000.00

Benefit Report Type:

Direct (Person)

Ancillary Activities

None

Proposed Beneficiaries	Total	Low	Mod	Low/Mod%
# of Persons	1710		1710	100.00
# of Cases closed				0.0
# of Cases opened				0.0



Proposed budgets for organizations carrying out Activity:

Responsible Organization

Organization Type

Proposed Budget

Harris, County

Local Government

\$ 3,000,000.00

Location Description:

Activities shall take place in Harris County. Zip Codes 77001 - 77009, 77011-77096, 77098-77099, 77336, 77338-77339, 77345, 77346, 77357, 77373, 77375, 77377, 77379, 77383, 77388, 77389, 77396, 77401, 77411, 77413, 77429, 77433, 77447, 77449, 77450, 77477, 77479, 77484, 77489, 77491, 77493, 77494, 77502 - 77508, 77520 - 77521, 77523, 77530, 77532, 77536, 77546, 77547, 77562, 77571, 77572, 77581, 77586, 77587 and 77598.

Activity Description:

Harris County will provide public services under the Public Services Program, in addition public services rendered under other programs, to persons affected by Hurricane Harvey to support residents in finding housing, remedying housing issues, or becoming more resilient against future disasters. These activities will meet low to moderate income national objective.

becoming more resilient against future	e disasters. These activitie	es will meet low to moderate income r	national objective.
Environmental Assessmen	t:		
Environmental Reviews:	None		
Activity Attributes:	None		
Activity Supporting Documents	: 1	None	



Grantee Activity Number: HCSFNC_DA_LMI_19-147-002-B490

Activity Title: HC Single Family New Construction

Activity Type:

Construction of new housing

Project Number:

0004

Projected Start Date:

02/10/2019

Project Draw Block by HUD:

Not Blocked

Activity Draw Block by HUD:

Not Blocked

Block Drawdown By Grantee:

Not Blocked

National Objective:

Low/Mod: Benefit to low- and moderate-income persons/families

Activity Status:

Under Way

Project Title:

Harris County

Projected End Date:

08/15/2025

Project Draw Block Date by HUD:

08/18/2024 by Denise Hall

Activity Draw Block Date by HUD:

08/18/2024 by Denise Hall

Total Budget:

Grant Number Total Budget Most Impacted and Distressed Budget

B-17-DM-48-0001 \$ 91,060,401.00 \$ 91,060,401.00

B-18-DP-48-0001 \$ 0.00 \$ 0.00

Total: \$91,060,401.00 \$91,060,401.00

Other Funds: \$ 0.00

Total: \$ 91,060,401.00

Benefit Report Type:

Direct (Households)

Ancillary Activities

None

 Proposed Beneficiaries
 Total
 Low
 Mod
 Low/Mod%

 # Owner Households
 385
 385
 100.00

 # of Households
 385
 385
 100.00

Proposed Accomplishments

of Singlefamily Units

385

of Singlefamily Units 385
of Housing Units 385



of Targeted Section 3 Labor Hour
of Section 3 Labor Hours
of Total Labor Hours

of Elevated Structures

ELI Households (0-30% AMI)

Activity funds eligible for DREF (Ike Only)

#Units with other green

#Sites re-used

#Units exceeding Energy Star

#Units with bus/rail access

#Low flow showerheads

#Low flow toilets

#Units with solar panels

Proposed budgets for organizations carrying out Activity:

Responsible Organization

Organization Type

Harris, County

Local Government \$91,060,401.00

Location Description:

Activities shall take place in Harris County. Zip Codes 77001 - 77009, 77011-77096, 77098-77099, 77336, 77338-77339, 77345, 77346, 77357, 77373, 77375, 77377, 77379, 77383, 77388, 77389, 77396, 77401, 77411, 77413, 77429, 77433, 77447, 77449, 77450, 77477, 77479, 77484, 77489, 77491, 77493, 77494, 77502 - 77508, 77520 - 77521, 77523, 77530, 77532, 77536, 77546, 77547, 77562, 77571, 77572, 77581, 77586, 77587 and 77598.

Activity Description:

Harris County will provide a single family new construction program. The program will replace affordable single-family housing stock by developing new housing in areas of reduced risk of flooding. These activities will meet low to moderate income national objective.

Environmental Assessment: UNDERWAY

Environmental Reviews: None

Activity Attributes: None

Activity Supporting Documents: None

Project # / 0005 / Homeowner Assistance Program



Grantee Activity Number: HAP[AACOG]_SMID_LMI

Activity Title: HAP - AACOG

Activity Type:

Rehabilitation/reconstruction of residential structures

Project Number:

0005

Projected Start Date:

09/13/2018

Project Draw Block by HUD:

Not Blocked

Activity Draw Block by HUD:

Not Blocked

Block Drawdown By Grantee:

Not Blocked

National Objective:

Low/Mod: Benefit to low- and moderate-income persons/families

Activity Status:

Under Way

Project Title:

Homeowner Assistance Program

Projected End Date:

06/30/2023

Project Draw Block Date by HUD:

08/18/2024 by Denise Hall

Activity Draw Block Date by HUD:

08/18/2024 by Denise Hall

Total Budget:

Grant Number Total Budget Most Impacted and Distressed Budget

B-17-DM-48-0001 \$ 2,896,040.09 \$ 0.00 B-18-DP-48-0001 \$ 0.00 \$ 0.00

<u>Total:</u> **\$ 2,896,040.09 \$ 0.00**

Other Funds: \$ 0.00

Total: \$ 2,896,040.09

Benefit Report Type:

Direct (Households)

Ancillary Activities

None

 Proposed Beneficiaries
 Total
 Low
 Mod
 Low/Mod%

 # Owner Households
 9
 6
 3
 100.00

 # of Households
 9
 6
 3
 100.00

Proposed Accomplishments# of Singlefamily Units
Total

of Housing Units



9

of Elevated Structures 2

of Substantially Rehabilitated Units

Proposed budgets for organizations carrying out Activity:

Responsible Organization Organization Type Proposed Budget

Texas General Land Office State Agency \$ 2,896,040.09

Location Description:

Activities to take place throughout the Alamo Area Council of Governments (AACOG) Council of Governments (COG).

Activity Description:

Provider may perform housing implementation services, at the discretion of the GLO, to assist the GLO in the operation of Housing Assistance Program(s) in designated regions for eligible counties. These activities will meet low to moderate income national objective.

Environmental Assessment: UNDERWAY

Environmental Reviews: None

Activity Attributes: None



Grantee Activity Number: HAP[AACOG]_SMID_UN

Activity Title: HAP - AACOG

Activity Type:

Rehabilitation/reconstruction of residential structures

Project Number:

0005

Projected Start Date:

09/13/2018

Project Draw Block by HUD:

Not Blocked

Activity Draw Block by HUD:

Not Blocked

Block Drawdown By Grantee:

Not Blocked

National Objective:

Urgent Need: A community development need having a particular urgency because existing conditions pose a serious and immediate threat to the health and welfare of the community

Activity Status:

Under Way

Project Title:

Homeowner Assistance Program

Projected End Date:

06/30/2023

Project Draw Block Date by HUD:

08/18/2024 by Denise Hall

Activity Draw Block Date by HUD:

08/18/2024 by Denise Hall

Total Budget:

Grant Number Total Budget Most Impacted and Distressed Budget

B-17-DM-48-0001 \$ 798,302.90 \$ 0.00
B-18-DP-48-0001 \$ 0.00 \$ 0.00

Total: \$ 798,302.90 \$ 0.00

Other Funds: \$ 0.00

Total: \$ 798,302.90

Benefit Report Type:

Direct (Households)

Ancillary Activities

None

Proposed Beneficiaries	Total	Low	Mod	Low/Mod%
# Renter Households				0.0
# Owner Households	4			0.00
# of Households	4			0.00

Proposed Accomplishments Total



# of Singlefamily Units	4
# of Housing Units	4
# of Elevated Structures	1
# of Substantially Rehabilitated Units	

Proposed budgets for organizations carrying out Activity:

Responsible OrganizationOrganization TypeProposed BudgetTexas General Land OfficeState Agency\$ 798,302.90

Location Description:

Activities to take place throughout the Alamo Area Council of Governments (AACOG) Council of Governments (COG).

Activity Description:

Provider may perform housing implementation services, at the discretion of the GLO, to assist the GLO in the operation of Housing Assistance Program(s) in designated regions for eligible counties. These activities will meet the urgent need national objective.

Environmental Assessment: UNDERWAY

Environmental Reviews: None

Activity Attributes: None



Grantee Activity Number: HAP[BVCOG]_SMID_LMI

Activity Title: HAP - BVCOG

Activity Type:

Rehabilitation/reconstruction of residential structures

Project Number:

0005

Projected Start Date:

09/13/2018

Project Draw Block by HUD:

Not Blocked

Activity Draw Block by HUD:

Not Blocked

Block Drawdown By Grantee:

Not Blocked

National Objective:

Low/Mod: Benefit to low- and moderate-income persons/families

Activity Status:

Under Way

Project Title:

Homeowner Assistance Program

Projected End Date:

06/30/2023

Project Draw Block Date by HUD:

08/18/2024 by Denise Hall

Activity Draw Block Date by HUD:

08/18/2024 by Denise Hall

Total Budget:

Grant Number Total Budget Most Impacted and Distressed Budget

B-17-DM-48-0001 \$ 1,441,027.56 \$ 0.00 B-18-DP-48-0001 \$ 0.00 \$ 0.00

<u>Total:</u> **\$ 1,441,027.56 \$ 0.00**

Other Funds: \$ 0.00

Total: \$ 1,441,027.56

Benefit Report Type:

Direct (Households)

Ancillary Activities

None

Proposed BeneficiariesTotalLowModLow/Mod%# Owner Households642100.00# of Households642100.00

Proposed Accomplishments Total

of Singlefamily Units 6
of Housing Units 6



of Elevated Structures 2

of Substantially Rehabilitated Units

Proposed budgets for organizations carrying out Activity:

Responsible Organization Organization Type Proposed Budget

Texas General Land Office State Agency \$ 1,441,027.56

Location Description:

Activities to take place throughout the Brazos Valley Council of Governments (BVCOG) Council of Governments (COG).

Activity Description:

Provider may perform housing implementation services, at the discretion of the GLO, to assist the GLO in the operation of Housing Assistance Program(s) in designated regions for eligible counties. These activities will meet low to moderate income national objective.

Environmental Assessment: UNDERWAY

Environmental Reviews: None

Activity Attributes: None



Grantee Activity Number: HAP[BVCOG]_SMID_UN

Activity Title: HAP - BVCOG

Activity Type:

Rehabilitation/reconstruction of residential structures

Project Number:

0005

Projected Start Date:

09/13/2018

Project Draw Block by HUD:

Not Blocked

Activity Draw Block by HUD:

Not Blocked

Block Drawdown By Grantee:

Not Blocked

National Objective:

Urgent Need: A community development need having a particular urgency because existing conditions pose a serious and immediate threat to the health and welfare of the community

Activity Status:

Under Way

Project Title:

Homeowner Assistance Program

Projected End Date:

06/30/2023

Project Draw Block Date by HUD:

08/18/2024 by Denise Hall

Activity Draw Block Date by HUD:

08/18/2024 by Denise Hall

Total Budget:

Grant Number Total Budget Most Impacted and Distressed Budget

B-17-DM-48-0001 \$ 617,583.24 \$ 0.00
B-18-DP-48-0001 \$ 0.00 \$ 0.00

Total: \$ 617,583.24 \$ 0.00

Other Funds: \$ 0.00

Total: \$ 617,583.24

Benefit Report Type:

Direct (Households)

Ancillary Activities

None

Proposed BeneficiariesTotalLowModLow/Mod%# Renter Households0.0# Owner Households210.00# of Households210.00

Proposed Accomplishments Total



21 # of Singlefamily Units # of Multifamily Units # of Housing Units 21 # of Targeted Section 3 Labor Hours # of Section 3 Labor Hours # of Total Labor Hours 5 # of Elevated Structures # of Substantially Rehabilitated Units # ELI Households (0-30% AMI) Activity funds eligible for DREF (Ike Only) #Units with other green **#Units deconstructed** #Sites re-used **#Units exceeding Energy Star** #Units with bus/rail access #Low flow showerheads #Low flow toilets **#Units with solar panels** #Dishwashers replaced #Clothes washers replaced #Refrigerators replaced #Light fixtures (outdoors) replaced #Light Fixtures (indoors) replaced #Replaced hot water heaters #Replaced thermostats #Efficient AC added/replaced #High efficiency heating plants #Additional Attic/Roof Insulation **#Energy Star Replacement Windows**

Proposed budgets for organizations carrying out Activity:

Responsible OrganizationOrganization TypeProposed BudgetTexas General Land OfficeState Agency\$ 617,583.24

Location Description:

of Properties

Activities to take place throughout the Brazos Valley Council of Governments (BVCOG) Council of Governments (COG).

Activity Description:

Provider may perform housing implementation services, at the discretion of the GLO, to assist the GLO in the operation of Housing Assistance Program(s) in designated regions for eligible counties. These activities will meet the urgent need national objective.



Environmental Assessment: UNDERWAY

Environmental Reviews: None

Activity Attributes: None



Grantee Activity Number: HAP[CAPCOG]_HMID_LMI

Activity Title: HAP - CAPCOG

Activity Type:

Rehabilitation/reconstruction of residential structures

Project Number:

0005

Projected Start Date:

09/12/2018

Project Draw Block by HUD:

Not Blocked

Activity Draw Block by HUD:

Not Blocked

Block Drawdown By Grantee:

Not Blocked

National Objective:

Low/Mod: Benefit to low- and moderate-income persons/families

Activity Status:

Under Way

Project Title:

Homeowner Assistance Program

Projected End Date:

06/29/2023

Project Draw Block Date by HUD:

08/18/2024 by Denise Hall

Activity Draw Block Date by HUD:

08/18/2024 by Denise Hall

Total Budget:

Grant Number Total Budget Most Impacted and Distressed Budget

B-17-DM-48-0001 \$ 2,385,104.75 \$ 2,385,104.75

B-18-DP-48-0001 \$ 0.00 \$ 0.00

Total: \$2,385,104.75 \$2,385,104.75

Other Funds: \$ 0.00

Total: \$ 2,385,104.75

Benefit Report Type:

Direct (Households)

Ancillary Activities

None

 Proposed Beneficiaries
 Total
 Low
 Mod
 Low/Mod%

 # Owner Households
 15
 10
 5
 100.00

 # of Households
 15
 10
 5
 100.00

Proposed AccomplishmentsTotal# of Singlefamily Units15# of Housing Units15



of Elevated Structures 4

of Substantially Rehabilitated Units

Proposed budgets for organizations carrying out Activity:

Responsible Organization Organization Type Proposed Budget

Texas General Land Office State Agency \$ 2,385,104.75

Location Description:

Activities to take place throughout the Capital Area Council of Governments (CAPCOG) Council of Governments (COG).

Activity Description:

Provider may perform housing implementation services, at the discretion of the GLO, to assist the GLO in the operation of Housing Assistance Program(s) in designated regions for eligible counties. These activities will meet low to moderate income national objective.

Environmental Assessment: UNDERWAY

Environmental Reviews: None

Activity Attributes: None



Grantee Activity Number: HAP[CAPCOG]_SMID_LMI

Activity Title: HAP - CAPCOG

Activity Type:

Rehabilitation/reconstruction of residential structures

Project Number:

0005

Projected Start Date:

09/12/2018

Project Draw Block by HUD:

Not Blocked

Activity Draw Block by HUD:

Not Blocked

Block Drawdown By Grantee:

Not Blocked

National Objective:

Low/Mod: Benefit to low- and moderate-income persons/families

Activity Status:

Under Way

Project Title:

Homeowner Assistance Program

Projected End Date:

06/29/2023

Project Draw Block Date by HUD:

08/18/2024 by Denise Hall

Activity Draw Block Date by HUD:

08/18/2024 by Denise Hall

Total Budget:

Grant Number Total Budget Most Impacted and Distressed Budget

B-17-DM-48-0001 \$ 2,592,990.47 \$ 0.00 B-18-DP-48-0001 \$ 0.00 \$ 0.00

<u>Total:</u> **\$ 2,592,990.47 \$ 0.00**

Other Funds: \$ 0.00

Total: \$ 2,592,990.47

Benefit Report Type:

Direct (Households)

Ancillary Activities

None

 Proposed Beneficiaries
 Total
 Low
 Mod
 Low/Mod%

 # Owner Households
 7
 5
 2
 100.00

 # of Households
 7
 5
 2
 100.00

Proposed Accomplishments Total

of Singlefamily Units

of Housing Units



7

of Elevated Structures 2

of Substantially Rehabilitated Units

Proposed budgets for organizations carrying out Activity:

Texas General Land Office State Agency \$ 2,592,990.47

Location Description:

Activities to take place throughout the Capital Area Council of Governments (CAPCOG) Council of Governments (COG).

Activity Description:

Provider may perform housing implementation services, at the discretion of the GLO, to assist the GLO in the operation of Housing Assistance Program(s) in designated regions for eligible counties. These activities will meet low to moderate income national objective.

Environmental Assessment: UNDERWAY

Environmental Reviews: None

Activity Attributes: None



Grantee Activity Number: HAP[CAPCOG]_SMID_UN

Activity Title: HAP - CAPCOG

Activity Type:

Rehabilitation/reconstruction of residential structures

Project Number:

0005

Projected Start Date:

09/13/2018

Project Draw Block by HUD:

Not Blocked

Activity Draw Block by HUD:

Not Blocked

Block Drawdown By Grantee:

Not Blocked

National Objective:

Urgent Need: A community development need having a particular urgency because existing conditions pose a serious and immediate

threat to the health and welfare of the community

Activity Status:

Under Way

Project Title:

Homeowner Assistance Program

Projected End Date:

06/30/2023

Project Draw Block Date by HUD:

08/18/2024 by Denise Hall

Activity Draw Block Date by HUD:

08/18/2024 by Denise Hall

Total Budget:

Grant Number Total Budget Most Impacted and Distressed Budget

B-17-DM-48-0001 \$ 682,710.20 \$ 0.00
B-18-DP-48-0001 \$ 0.00 \$ 0.00

Total: \$ 682,710.20 \$ 0.00

Other Funds: \$ 0.00

Total: \$ 682,710.20

Benefit Report Type:

Direct (Households)

Ancillary Activities

None

Proposed BeneficiariesTotalLowModLow/Mod%# Owner Households30.00# of Households30.00

Proposed Accomplishments Total

of Singlefamily Units 3



# of Housing Units	3
# of Elevated Structures	1

of Substantially Rehabilitated Units

Proposed budgets for organizations carrying out Activity:

Responsible OrganizationOrganization TypeProposed BudgetTexas General Land OfficeState Agency\$ 682,710.20

Location Description:

Activities to take place throughout the Capital Area Council of Governments (CAPCOG) Council of Governments (COG).

Activity Description:

Provider may perform housing implementation services, at the discretion of the GLO, to assist the GLO in the operation of Housing Assistance Program(s) in designated regions for eligible counties. These activities will meet the urgent need national objective.

Environmental Assessment: UNDERWAY

Environmental Reviews: None

Activity Attributes: None



Grantee Activity Number: HAP[CBCOG]_HMID_LMI

Activity Title: HAP - CBCOG

Activity Type:

Rehabilitation/reconstruction of residential structures

Project Number:

0005

Projected Start Date:

09/12/2018

Project Draw Block by HUD:

Not Blocked

Activity Draw Block by HUD:

Not Blocked

Block Drawdown By Grantee:

Not Blocked

National Objective:

Low/Mod: Benefit to low- and moderate-income persons/families

Activity Status:

Under Way

Project Title:

Homeowner Assistance Program

Projected End Date:

06/29/2023

Project Draw Block Date by HUD:

08/18/2024 by Denise Hall

Activity Draw Block Date by HUD:

08/18/2024 by Denise Hall

Total Budget:

Grant Number Total Budget Most Impacted and Distressed Budget

B-17-DM-48-0001 \$ 245,758,661.41 \$ 245,758,661.41

B-18-DP-48-0001 \$ 0.00 \$ 0.00

<u>Total:</u> <u>\$ 245,758,661.41</u> <u>\$ 245,758,661.41</u>

Other Funds: \$ 0.00

Total: \$ 245,758,661.41

Benefit Report Type:

Direct (Households)

Ancillary Activities

None

 Proposed Beneficiaries
 Total
 Low
 Mod
 Low/Mod%

 # Owner Households
 751
 496
 255
 100.00

of Households 751 496 255 100.00

Proposed Accomplishments
of Singlefamily Units

751

of Housing Units 751



of Elevated Structures 188

of Substantially Rehabilitated Units

Proposed budgets for organizations carrying out Activity:

Responsible Organization Organization Type Proposed Budget

Texas General Land Office State Agency \$ 245,758,661.41

Location Description:

Activities to take place throughout the Coastal Bend Council of Governments (CBCOG) Council of Governments (COG).

Activity Description:

Provider may perform housing implementation services, at the discretion of the GLO, to assist the GLO in the operation of Housing Assistance Program(s) in designated regions for eligible counties. These activities will meet low to moderate income national objective.

Environmental Assessment: UNDERWAY

Environmental Reviews: None

Activity Attributes: None



Grantee Activity Number: HAP[CBCOG]_HMID_UN

Activity Title: HAP - CBCOG

Activity Type:

Rehabilitation/reconstruction of residential structures

Project Number:

0005

Projected Start Date:

09/12/2018

Project Draw Block by HUD:

Not Blocked

Activity Draw Block by HUD:

Not Blocked

Block Drawdown By Grantee:

Not Blocked

National Objective:

Urgent Need: A community development need having a particular urgency because existing conditions pose a serious and immediate threat to the health and welfare of the community

Activity Status:

Under Way

Project Title:

Homeowner Assistance Program

Projected End Date:

06/29/2023

Project Draw Block Date by HUD:

08/18/2024 by Denise Hall

Activity Draw Block Date by HUD:

08/18/2024 by Denise Hall

Total Budget:

Grant Number Total Budget Most Impacted and Distressed Budget

B-17-DM-48-0001 \$ 78,560,529.53 \$ 78,560,529.53

B-18-DP-48-0001 \$ 0.00 \$ 0.00

<u>Total:</u> **\$78,560,529.53 \$78,560,529.53**

Other Funds: \$ 0.00

Total: \$ 78,560,529.53

Benefit Report Type:

Direct (Households)

Ancillary Activities

None

Proposed Beneficiaries

Total Low Mod Low/Mod%
Owner Households

322
0.00

Owner Households 322 0.00 # of Households 322 0.00

Proposed Accomplishments Total

of Singlefamily Units 322



322 # of Housing Units # of Elevated Structures 81

of Substantially Rehabilitated Units

Proposed budgets for organizations carrying out Activity:

Proposed Budget Responsible Organization Organization Type Texas General Land Office State Agency \$ 78,560,529.53

Location Description:

Activities to take place throughout the Coastal Bend Council of Governments (CBCOG) Council of Governments (COG).

Activity Description:

Provider may perform housing implementation services, at the discretion of the GLO, to assist the GLO in the operation of Housing Assistance Program(s) in designated regions for eligible counties. These activities will meet the urgent need national objective.

Environmental Assessment: UNDERWAY

Environmental Reviews: None

Activity Attributes: None



Grantee Activity Number: HAP[CBCOG]_SMID_LMI

Activity Title: HAP - CBCOG

Activity Type:

Rehabilitation/reconstruction of residential structures

Project Number:

0005

Projected Start Date:

09/12/2018

Project Draw Block by HUD:

Not Blocked

Activity Draw Block by HUD:

Not Blocked

Block Drawdown By Grantee:

Not Blocked

National Objective:

Low/Mod: Benefit to low- and moderate-income persons/families

Activity Status:

Under Way

Project Title:

Homeowner Assistance Program

Projected End Date:

06/29/2023

Project Draw Block Date by HUD:

08/18/2024 by Denise Hall

Activity Draw Block Date by HUD:

08/18/2024 by Denise Hall

Total Budget:

Grant Number Total Budget Most Impacted and Distressed Budget

B-17-DM-48-0001 \$ 15,030,291.63 \$ 0.00 B-18-DP-48-0001 \$ 0.00 \$ 0.00

<u>Total:</u> **\$ 15,030,291.63 \$ 0.00**

Other Funds: \$ 0.00

Total: \$ 15,030,291.63

Benefit Report Type:

Direct (Households)

Ancillary Activities

None

 Proposed Beneficiaries
 Total
 Low
 Mod
 Low/Mod%

 # Owner Households
 48
 32
 16
 100.00

 # of Households
 48
 32
 16
 100.00

Proposed Accomplishments

of Singlefamily Units

of Housing Units

48



of Substantially Rehabilitated Units

Proposed budgets for organizations carrying out Activity:

Responsible Organization Organization Type Proposed Budget

Texas General Land Office State Agency \$15,030,291.63

Location Description:

Activities to take place throughout the Coastal Bend Council of Governments (CBCOG) Council of Governments (COG).

Activity Description:

Provider may perform housing implementation services, at the discretion of the GLO, to assist the GLO in the operation of Housing Assistance Program(s) in designated regions for eligible counties. These activities will meet low to moderate income national objective.

Environmental Assessment: UNDERWAY

Environmental Reviews: None

Activity Attributes: None



Grantee Activity Number: HAP[CBCOG]_SMID_UN

Activity Title: HAP - CBCOG

Activity Type:

Rehabilitation/reconstruction of residential structures

Project Number:

0005

Projected Start Date:

09/12/2018

Project Draw Block by HUD:

Not Blocked

Activity Draw Block by HUD:

Not Blocked

Block Drawdown By Grantee:

Not Blocked

National Objective:

Urgent Need: A community development need having a particular urgency because existing conditions pose a serious and immediate

threat to the health and welfare of the community

Activity Status:

Under Way

Project Title:

Homeowner Assistance Program

Projected End Date:

06/29/2023

Project Draw Block Date by HUD:

08/18/2024 by Denise Hall

Activity Draw Block Date by HUD:

08/18/2024 by Denise Hall

Total Budget:

Grant Number Total Budget Most Impacted and Distressed Budget

B-17-DM-48-0001 \$ 3,727,267.84 \$ 0.00 B-18-DP-48-0001 \$ 0.00 \$ 0.00

Total: \$ 3,727,267.84 \$ 0.00

Other Funds: \$ 0.00

Total: \$ 3,727,267.84

Benefit Report Type:

Direct (Households)

Ancillary Activities

None

Proposed Beneficiaries Total Mod Low/Mod% Low # Owner Households 21 0.00

of Households 21 0.00

Proposed Accomplishments Total

of Singlefamily Units 21



# of Housing Units	21
# of Elevated Structures	5

of Substantially Rehabilitated Units

Proposed budgets for organizations carrying out Activity:

Responsible OrganizationOrganization TypeProposed BudgetTexas General Land OfficeState Agency\$ 3,727,267.84

Location Description:

Activities to take place throughout the Coastal Bend Council of Governments (CBCOG) Council of Governments (COG).

Activity Description:

Provider may perform housing implementation services, at the discretion of the GLO, to assist the GLO in the operation of Housing Assistance Program(s) in designated regions for eligible counties. These activities will meet the urgent need national objective.

Environmental Assessment: UNDERWAY

Environmental Reviews: None

Activity Attributes: None



Grantee Activity Number: HAP[DETCOG]_HMID_LMI

Activity Title: HAP - DETCOG

Activity Type:

Rehabilitation/reconstruction of residential structures

Project Number:

0005

Projected Start Date:

09/18/2018

Project Draw Block by HUD:

Not Blocked

Activity Draw Block by HUD:

Not Blocked

Block Drawdown By Grantee:

Not Blocked

National Objective:

Low/Mod: Benefit to low- and moderate-income persons/families

Activity Status:

Under Way

Project Title:

Homeowner Assistance Program

Projected End Date:

06/29/2023

Project Draw Block Date by HUD:

08/18/2024 by Denise Hall

Activity Draw Block Date by HUD:

08/18/2024 by Denise Hall

Total Budget:

Grant Number Total Budget Most Impacted and Distressed Budget

B-17-DM-48-0001 \$ 126,312,872.81 \$ 126,312,872.81

B-18-DP-48-0001 \$ 0.00 \$ 0.00

<u>Total:</u> <u>\$ 126,312,872.81</u> <u>\$ 126,312,872.81</u>

Other Funds: \$ 0.00

Total: \$ 126,312,872.81

Benefit Report Type:

Direct (Households)

Ancillary Activities

None

 Proposed Beneficiaries
 Total
 Low
 Mod
 Low/Mod%

 # Owner Households
 449
 296
 153
 100.00

 # of Households
 449
 296
 153
 100.00

Proposed AccomplishmentsTotal# of Singlefamily Units449# of Housing Units449



of Substantially Rehabilitated Units

Proposed budgets for organizations carrying out Activity:

Responsible Organization Organization Type Proposed Budget

Texas General Land Office State Agency \$ 126,312,872.81

Location Description:

Activities to take place throughout the Deep East Texas Council of Governments (DETCOG) Council of Governments (COG).

Activity Description:

Provider may perform housing implementation services, at the discretion of the GLO, to assist the GLO in the operation of Housing Assistance Program(s) in designated regions for eligible counties. These activities will meet low to moderate income national objective.

Environmental Assessment: UNDERWAY

Environmental Reviews: None

Activity Attributes: None



Grantee Activity Number: HAP[DETCOG]_HMID_UN

Activity Title: HAP - DETCOG

Activity Type:

Rehabilitation/reconstruction of residential structures

Project Number:

0005

Projected Start Date:

09/18/2018

Project Draw Block by HUD:

Not Blocked

Activity Draw Block by HUD:

Not Blocked

Block Drawdown By Grantee:

Not Blocked

National Objective:

Urgent Need: A community development need having a particular urgency because existing conditions pose a serious and immediate

threat to the health and welfare of the community

Activity Status:

Under Way

Project Title:

Homeowner Assistance Program

Projected End Date:

06/29/2023

Project Draw Block Date by HUD:

08/18/2024 by Denise Hall

Activity Draw Block Date by HUD:

08/18/2024 by Denise Hall

Total Budget:

Grant Number Total Budget Most Impacted and Distressed Budget

B-17-DM-48-0001 \$ 19,276,945.49 \$ 19,276,945.49

B-18-DP-48-0001 \$ 0.00 \$ 0.00

Total: \$19,276,945.49 \$19,276,945.49

Other Funds: \$ 0.00

Total: \$ 19,276,945.49

Benefit Report Type:

Direct (Households)

Ancillary Activities

None

Proposed Beneficiaries Total Low Mod Low/Mod%

 # Owner Households
 193
 0.00

 # of Households
 193
 0.00

Proposed Accomplishments Total

of Singlefamily Units 193



of Housing Units 193 # of Elevated Structures 48

of Substantially Rehabilitated Units

Proposed budgets for organizations carrying out Activity:

Responsible Organization Proposed Budget Organization Type Texas General Land Office State Agency \$ 19,276,945.49

Location Description:

Activities to take place throughout the Deep East Texas Council of Governments (DETCOG) Council of Governments (COG).

Activity Description:

Provider may perform housing implementation services, at the discretion of the GLO, to assist the GLO in the operation of Housing Assistance Program(s) in designated regions for eligible counties. These activities will meet the urgent need national objective.

Environmental Assessment: UNDERWAY

Environmental Reviews: None

Activity Attributes: None



Grantee Activity Number: HAP[DETCOG]_SMID_LMI

Activity Title: HAP - DETCOG

Activity Type:

Rehabilitation/reconstruction of residential structures

Project Number:

0005

Projected Start Date:

09/17/2018

Project Draw Block by HUD:

Not Blocked

Activity Draw Block by HUD:

Not Blocked

Block Drawdown By Grantee:

Not Blocked

National Objective:

Low/Mod: Benefit to low- and moderate-income persons/families

Activity Status:

Under Way

Project Title:

Homeowner Assistance Program

Projected End Date:

06/28/2023

Project Draw Block Date by HUD:

08/18/2024 by Denise Hall

Activity Draw Block Date by HUD:

08/18/2024 by Denise Hall

Total Budget:

Grant Number Total Budget Most Impacted and Distressed Budget

B-17-DM-48-0001 \$ 16,325,272.00 \$ 0.00 B-18-DP-48-0001 \$ 0.00 \$ 0.00

Total: \$16,325,272.00 \$0.00

Other Funds: \$ 0.00

Total: \$ 16,325,272.00

Benefit Report Type:

Direct (Households)

Ancillary Activities

None

 Proposed Beneficiaries
 Total
 Low
 Mod
 Low/Mod%

 # Owner Households
 38
 25
 13
 100.00

 # of Households
 38
 25
 13
 100.00

Proposed Accomplishments Total

of Singlefamily Units 38
of Housing Units 38



of Substantially Rehabilitated Units

Proposed budgets for organizations carrying out Activity:

Responsible Organization Organization Type Proposed Budget

Texas General Land Office State Agency \$ 16,325,272.00

Location Description:

Activities to take place throughout the Deep East Texas Council of Governments (DETCOG) Council of Governments (COG).

Activity Description:

Provider may perform housing implementation services, at the discretion of the GLO, to assist the GLO in the operation of Housing Assistance Program(s) in designated regions for eligible counties. These activities will meet low to moderate income national objective.

Environmental Assessment: UNDERWAY

Environmental Reviews: None

Activity Attributes: None



Grantee Activity Number: HAP[DETCOG]_SMID_UN

Activity Title: HAP - DETCOG

Activity Type:

Rehabilitation/reconstruction of residential structures

Project Number:

0005

Projected Start Date:

09/17/2018

Project Draw Block by HUD:

Not Blocked

Activity Draw Block by HUD:

Not Blocked

Block Drawdown By Grantee:

Not Blocked

National Objective:

Urgent Need: A community development need having a particular urgency because existing conditions pose a serious and immediate threat to the health and welfare of the community

Activity Status:

Under Way

Project Title:

Homeowner Assistance Program

Projected End Date:

06/28/2023

Project Draw Block Date by HUD:

08/18/2024 by Denise Hall

Activity Draw Block Date by HUD:

08/18/2024 by Denise Hall

Total Budget:

Grant Number Total Budget Most Impacted and Distressed Budget

B-17-DM-48-0001 \$ 1,282,259.43 \$ 0.00 B-18-DP-48-0001 \$ 0.00 \$ 0.00

Total: **\$ 1,282,259.43 \$ 0.00**

Other Funds: \$ 0.00

Total: \$ 1,282,259.43

Benefit Report Type:

Direct (Households)

Ancillary Activities

None

Proposed BeneficiariesTotalLowModLow/Mod%# Owner Households160.00

of Households 16 0.00

Proposed Accomplishments Total

of Singlefamily Units 16



# of Housing Units	16
# of Elevated Structures	4

of Substantially Rehabilitated Units

Proposed budgets for organizations carrying out Activity:

Responsible OrganizationOrganization TypeProposed BudgetTexas General Land OfficeState Agency\$ 1,282,259.43

Location Description:

Activities to take place throughout the Deep East Texas Council of Governments (DETCOG) Council of Governments (COG).

Activity Description:

Provider may perform housing implementation services, at the discretion of the GLO, to assist the GLO in the operation of Housing Assistance Program(s) in designated regions for eligible counties. These activities will meet the urgent need national objective.

Environmental Assessment: UNDERWAY

Environmental Reviews: None

Activity Attributes: None



Grantee Activity Number: HAP[GCRPC]_HMID_LMI

Activity Title: HAP - GCRPC

Activity Type:

Rehabilitation/reconstruction of residential structures

Project Number:

0005

Projected Start Date:

09/12/2018

Project Draw Block by HUD:

Not Blocked

Activity Draw Block by HUD:

Not Blocked

Block Drawdown By Grantee:

Not Blocked

National Objective:

Low/Mod: Benefit to low- and moderate-income persons/families

Activity Status:

Under Way

Project Title:

Homeowner Assistance Program

Projected End Date:

06/29/2023

Project Draw Block Date by HUD:

08/18/2024 by Denise Hall

Activity Draw Block Date by HUD:

08/18/2024 by Denise Hall

Total Budget:

Grant Number Total Budget Most Impacted and Distressed Budget

B-17-DM-48-0001 \$ 59,126,606.04 \$ 59,126,606.04

B-18-DP-48-0001 \$ 0.00 \$ 0.00

<u>Total:</u> **\$59,126,606.04 \$59,126,606.04**

Other Funds: \$ 0.00

Total: \$ 59,126,606.04

Benefit Report Type:

Direct (Households)

Ancillary Activities

None

 Proposed Beneficiaries
 Total
 Low
 Mod
 Low/Mod%

 # Owner Households
 167
 110
 57
 100.00

 # of Households
 167
 110
 57
 100.00

Proposed Accomplishments

of Singlefamily Units

Total

of Housing Units 167



of Substantially Rehabilitated Units

Proposed budgets for organizations carrying out Activity:

Responsible Organization Organization Type Proposed Budget

Texas General Land Office State Agency \$59,126,606.04

Location Description:

Activities to take place throughout the Golden Crescent Regional Planning Commission (GCRPC) Council of Governments (COG).

Activity Description:

Provider may perform housing implementation services, at the discretion of the GLO, to assist the GLO in the operation of Housing Assistance Program(s) in designated regions for eligible counties. These activities will meet low to moderate income national objective.

Environmental Assessment: UNDERWAY

Environmental Reviews: None

Activity Attributes: None



Grantee Activity Number: HAP[GCRPC]_HMID_UN

Activity Title: HAP - GCRPC

Activity Type:

Rehabilitation/reconstruction of residential structures

Project Number:

0005

Projected Start Date:

09/12/2018

Project Draw Block by HUD:

Not Blocked

Activity Draw Block by HUD:

Not Blocked

Block Drawdown By Grantee:

Not Blocked

National Objective:

Urgent Need: A community development need having a particular urgency because existing conditions pose a serious and immediate threat to the health and welfare of the community

Activity Status:

Under Way

Project Title:

Homeowner Assistance Program

Projected End Date:

06/29/2023

Project Draw Block Date by HUD:

08/18/2024 by Denise Hall

Activity Draw Block Date by HUD:

08/18/2024 by Denise Hall

Total Budget:

Grant Number Total Budget Most Impacted and Distressed Budget

B-17-DM-48-0001 \$ 19,468,545.45 \$ 19,468,545.45

B-18-DP-48-0001 \$ 0.00 \$ 0.00

Total: \$19,468,545.45 \$19,468,545.45

Other Funds: \$ 0.00

Total: \$ 19,468,545.45

Benefit Report Type:

Direct (Households)

Ancillary Activities

None

Proposed BeneficiariesTotalLowModLow/Mod%# Owner Households720.00

of Households 72 0.00

Proposed Accomplishments Total

of Singlefamily Units 72



# of Housing Units	72
# of Elevated Structures	18

of Substantially Rehabilitated Units

Proposed budgets for organizations carrying out Activity:

Responsible OrganizationOrganization TypeProposed BudgetTexas General Land OfficeState Agency\$ 19,468,545.45

Location Description:

Activities to take place throughout the Golden Crescent Regional Planning Commission (GCRPC) Council of Governments (COG).

Activity Description:

Environmental Reviews:

Provider may perform housing implementation services, at the discretion of the GLO, to assist the GLO in the operation of Housing Assistance Program(s) in designated regions for eligible counties. These activities will meet the urgent need national objective.

Environmental Assessment: UNDERWAY

None

Activity Attributes: None



Grantee Activity Number: HAP[GCRPC]_SMID_LMI

Activity Title: HAP - GCRPC

Activity Type:

Rehabilitation/reconstruction of residential structures

Project Number:

0005

Projected Start Date:

09/12/2018

Project Draw Block by HUD:

Not Blocked

Activity Draw Block by HUD:

Not Blocked

Block Drawdown By Grantee:

Not Blocked

National Objective:

Low/Mod: Benefit to low- and moderate-income persons/families

Activity Status:

Under Way

Project Title:

Homeowner Assistance Program

Projected End Date:

06/29/2023

Project Draw Block Date by HUD:

08/18/2024 by Denise Hall

Activity Draw Block Date by HUD:

08/18/2024 by Denise Hall

Total Budget:

Grant Number Total Budget Most Impacted and Distressed Budget

B-17-DM-48-0001 \$ 14,306,651.51 \$ 0.00 B-18-DP-48-0001 \$ 0.00 \$ 0.00

<u>Total:</u> **\$ 14,306,651.51 \$ 0.00**

Other Funds: \$ 0.00

Total: \$ 14,306,651.51

Benefit Report Type:

Direct (Households)

Ancillary Activities

None

 Proposed Beneficiaries
 Total
 Low
 Mod
 Low/Mod%

 # Owner Households
 42
 28
 14
 100.00

 # of Households
 42
 28
 14
 100.00

Proposed Accomplishments

of Singlefamily Units

of Housing Units

42



of Substantially Rehabilitated Units

Proposed budgets for organizations carrying out Activity:

Responsible Organization Organization Type Proposed Budget

Texas General Land Office State Agency \$14,306,651.51

Location Description:

Activities to take place throughout the Golden Crescent Regional Planning Commission (GCRPC) Council of Governments (COG).

Activity Description:

Provider may perform housing implementation services, at the discretion of the GLO, to assist the GLO in the operation of Housing Assistance Program(s) in designated regions for eligible counties. These activities will meet low to moderate income national objective.

Environmental Assessment: UNDERWAY

Environmental Reviews: None

Activity Attributes: None



Grantee Activity Number: HAP[GCRPC]_SMID_UN

Activity Title: HAP - GCRPC

Activity Type:

Rehabilitation/reconstruction of residential structures

Project Number:

0005

Projected Start Date:

09/12/2018

Project Draw Block by HUD:

Not Blocked

Activity Draw Block by HUD:

Not Blocked

Block Drawdown By Grantee:

Not Blocked

National Objective:

Urgent Need: A community development need having a particular urgency because existing conditions pose a serious and immediate threat to the health and welfare of the community

Activity Status:

Under Way

Project Title:

Homeowner Assistance Program

Projected End Date:

06/29/2023

Project Draw Block Date by HUD:

08/18/2024 by Denise Hall

Activity Draw Block Date by HUD:

08/18/2024 by Denise Hall

Total Budget:

Grant Number Total Budget Most Impacted and Distressed Budget

B-17-DM-48-0001 \$ 3,417,136.36 \$ 0.00 B-18-DP-48-0001 \$ 0.00 \$ 0.00

<u>Total:</u> **\$ 3,417,136.36 \$ 0.00**

Other Funds: \$ 0.00

Total: \$ 3,417,136.36

Benefit Report Type:

Direct (Households)

Ancillary Activities

None

Proposed BeneficiariesTotalLowModLow/Mod%# Renter Households0.0# Owner Households470.00# of Households470.00

Proposed Accomplishments Total



47 # of Singlefamily Units # of Multifamily Units # of Housing Units 47 # of Targeted Section 3 Labor Hours # of Section 3 Labor Hours # of Total Labor Hours # of Elevated Structures 12 # of Substantially Rehabilitated Units # ELI Households (0-30% AMI) Activity funds eligible for DREF (Ike Only) #Units with other green **#Units deconstructed** #Sites re-used **#Units exceeding Energy Star** #Units with bus/rail access #Low flow showerheads #Low flow toilets **#Units with solar panels** #Dishwashers replaced #Clothes washers replaced #Refrigerators replaced #Light fixtures (outdoors) replaced

#Replaced hot water heaters

#Light Fixtures (indoors) replaced

#Replaced thermostats

#Efficient AC added/replaced

#High efficiency heating plants

#Additional Attic/Roof Insulation

#Energy Star Replacement Windows

of Properties

Proposed budgets for organizations carrying out Activity:

Responsible OrganizationOrganization TypeProposed BudgetTexas General Land OfficeState Agency\$ 3,417,136.36

Location Description:

Activities to take place throughout the Golden Crescent Regional Planning Commission (GCRPC) Council of Governments (COG).

Activity Description:

Provider may perform housing implementation services, at the discretion of the GLO, to assist the GLO in the operation of Housing Assistance Program(s) in designated regions for eligible counties. These activities will meet the urgent need national objective.



Environmental Assessment: UNDERWAY

Environmental Reviews: None

Activity Attributes: None



Grantee Activity Number: HAP[HGAC]_HMID_LMI

Activity Title: HAP - HGAC

Activity Type:

Rehabilitation/reconstruction of residential structures

Project Number:

0005

Projected Start Date:

09/16/2018

Project Draw Block by HUD:

Not Blocked

Activity Draw Block by HUD:

Not Blocked

Block Drawdown By Grantee:

Not Blocked

National Objective:

Low/Mod: Benefit to low- and moderate-income persons/families

Activity Status:

Under Way

Project Title:

Homeowner Assistance Program

Projected End Date:

06/29/2023

Project Draw Block Date by HUD:

08/18/2024 by Denise Hall

Activity Draw Block Date by HUD:

08/18/2024 by Denise Hall

Total Budget:

Grant Number Total Budget Most Impacted and Distressed Budget

B-17-DM-48-0001 \$ 358,538,127.90 \$ 358,538,127.90

B-18-DP-48-0001 \$ 0.00 \$ 0.00

<u>Total:</u> **\$ 358,538,127.90 \$ 358,538,127.90**

Other Funds: \$ 0.00

Total: \$ 358,538,127.90

Benefit Report Type:

Direct (Households)

Ancillary Activities

None

 Proposed Beneficiaries
 Total
 Low
 Mod
 Low/Mod%

 # Owner Households
 1698
 1121
 577
 100.00

 # of Households
 1698
 1121
 577
 100.00

Proposed Accomplishments Total

of Singlefamily Units 1698
of Housing Units 1698



of Substantially Rehabilitated Units

Proposed budgets for organizations carrying out Activity:

Texas General Land Office State Agency \$ 358,538,127.90

Location Description:

Activities to take place throughout the Houston-Galveston Area Council (H-GAC) Council of Governments (COG).

Activity Description:

Provider may perform housing implementation services, at the discretion of the GLO, to assist the GLO in the operation of Housing Assistance Program(s) in designated regions for eligible counties. These activities will meet low to moderate income national objective.

Environmental Assessment: UNDERWAY

Environmental Reviews: None

Activity Attributes: None



Grantee Activity Number: HAP[HGAC]_HMID_UN

HAP - HGAC Activity Title:

Activity Type:

Rehabilitation/reconstruction of residential structures

Project Number:

0005

Projected Start Date:

09/16/2018

Project Draw Block by HUD:

Not Blocked

Activity Draw Block by HUD:

Not Blocked

Block Drawdown By Grantee:

Not Blocked

National Objective:

Urgent Need: A community development need having a particular urgency because existing conditions pose a serious and immediate

threat to the health and welfare of the community

Activity Status:

Under Way

Project Title:

Homeowner Assistance Program

Projected End Date:

06/29/2023

Project Draw Block Date by HUD:

08/18/2024 by Denise Hall

Activity Draw Block Date by HUD:

08/18/2024 by Denise Hall

Total Budget:

Grant Number Total Budget Most Impacted and Distressed Budget

B-17-DM-48-0001 \$ 78,373,440.53 \$ 78,373,440.53

B-18-DP-48-0001 \$ 0.00 \$ 0.00

Total: \$ 78,373,440.53 \$ 78,373,440.53

Other Funds: \$ 0.00

Total: \$ 78,373,440.53

Benefit Report Type:

Direct (Households)

Ancillary Activities

None

Proposed Beneficiaries Total Mod Low/Mod% Low

Owner Households 728 0.00 # of Households 728 0.00

Proposed Accomplishments Total 728

of Singlefamily Units



of Housing Units 728
of Elevated Structures 182

of Substantially Rehabilitated Units

Proposed budgets for organizations carrying out Activity:

Responsible OrganizationOrganization TypeProposed BudgetTexas General Land OfficeState Agency\$ 78,373,440.53

Location Description:

Activities to take place throughout the Houston-Galveston Area Council (H-GAC) Council of Governments (COG).

Activity Description:

Provider may perform housing implementation services, at the discretion of the GLO, to assist the GLO in the operation of Housing Assistance Program(s) in designated regions for eligible counties. These activities will meet the urgent need national objective.

Environmental Assessment: UNDERWAY

Environmental Reviews: None

Activity Attributes: None



Grantee Activity Number: HAP[HGAC]_SMID_LMI

Activity Title: HAP - HGAC

Activity Type:

Rehabilitation/reconstruction of residential structures

Project Number:

0005

Projected Start Date:

09/16/2018

Project Draw Block by HUD:

Not Blocked

Activity Draw Block by HUD:

Not Blocked

Block Drawdown By Grantee:

Not Blocked

National Objective:

Low/Mod: Benefit to low- and moderate-income persons/families

Activity Status:

Under Way

Project Title:

Homeowner Assistance Program

Projected End Date:

06/29/2023

Project Draw Block Date by HUD:

08/18/2024 by Denise Hall

Activity Draw Block Date by HUD:

08/18/2024 by Denise Hall

Total Budget:

Grant Number Total Budget Most Impacted and Distressed Budget

B-17-DM-48-0001 \$ 32,993,072.74 \$ 0.00 B-18-DP-48-0001 \$ 0.00 \$ 0.00

Total: \$32,993,072.74 \$0.00

Other Funds: \$ 0.00

Total: \$ 32,993,072.74

Benefit Report Type:

Direct (Households)

Ancillary Activities

None

 Proposed Beneficiaries
 Total
 Low
 Mod
 Low/Mod%

 # Owner Households
 143
 94
 49
 100.00

 # of Households
 143
 94
 49
 100.00

Proposed AccomplishmentsTotal# of Singlefamily Units143# of Housing Units143



of Substantially Rehabilitated Units

Proposed budgets for organizations carrying out Activity:

Texas General Land Office State Agency \$32,993,072.74

Location Description:

Activities to take place throughout the Houston-Galveston Area Council (H-GAC) Council of Governments (COG).

Activity Description:

Provider may perform housing implementation services, at the discretion of the GLO, to assist the GLO in the operation of Housing Assistance Program(s) in designated regions for eligible counties. These activities will meet low to moderate income national objective.

Environmental Assessment: UNDERWAY

Environmental Reviews: None

Activity Attributes: None



Grantee Activity Number: HAP[HGAC]_SMID_UN

Activity Title: HAP - HGAC

Activity Type:

Rehabilitation/reconstruction of residential structures

Project Number:

0005

Projected Start Date:

09/16/2018

Project Draw Block by HUD:

Not Blocked

Activity Draw Block by HUD:

Not Blocked

Block Drawdown By Grantee:

Not Blocked

National Objective:

Urgent Need: A community development need having a particular urgency because existing conditions pose a serious and immediate

threat to the health and welfare of the community

Activity Status:

Under Way

Project Title:

Homeowner Assistance Program

Projected End Date:

06/29/2023

Project Draw Block Date by HUD:

08/18/2024 by Denise Hall

Activity Draw Block Date by HUD:

08/18/2024 by Denise Hall

Total Budget:

Grant Number Total Budget Most Impacted and Distressed Budget

\$ 0.00

B-17-DM-48-0001 \$ 9,139,788.32 \$ 0.00 B-18-DP-48-0001 \$ 0.00 \$ 0.00

Total: \$ 9,139,788.32

Other Funds: \$ 0.00

Total: \$ 9,139,788.32

Benefit Report Type:

Direct (Households)

Ancillary Activities

None

Proposed Beneficiaries Total Mod Low/Mod% Low # Owner Households 61 0.00 # of Households 61 0.00

Proposed Accomplishments Total 61

of Singlefamily Units



of Housing Units 61
of Elevated Structures 15

of Substantially Rehabilitated Units

Proposed budgets for organizations carrying out Activity:

Responsible OrganizationOrganization TypeProposed BudgetTexas General Land OfficeState Agency\$ 9,139,788.32

Location Description:

Activities to take place throughout the Houston-Galveston Area Council (H-GAC) Council of Governments (COG).

Activity Description:

Provider may perform housing implementation services, at the discretion of the GLO, to assist the GLO in the operation of Housing Assistance Program(s) in designated regions for eligible counties. These activities will meet the urgent need national objective.

Environmental Assessment: UNDERWAY

Environmental Reviews: None

Activity Attributes: None



Grantee Activity Number: HAP[SETRPC]_HMID_LMI

Activity Title: HAP - SETRPC

Activity Type:

Rehabilitation/reconstruction of residential structures

Project Number:

0005

Projected Start Date:

09/16/2018

Project Draw Block by HUD:

Not Blocked

Activity Draw Block by HUD:

Not Blocked

Block Drawdown By Grantee:

Not Blocked

National Objective:

Low/Mod: Benefit to low- and moderate-income persons/families

Activity Status:

Under Way

Project Title:

Homeowner Assistance Program

Projected End Date:

06/29/2023

Project Draw Block Date by HUD:

08/18/2024 by Denise Hall

Activity Draw Block Date by HUD:

08/18/2024 by Denise Hall

Total Budget:

Grant Number Total Budget Most Impacted and Distressed Budget

B-17-DM-48-0001 \$ 205,499,697.76 \$ 205,499,697.76

B-18-DP-48-0001 \$ 0.00 \$ 0.00

\$ 205,499,697.76 Total: \$ 205,499,697.76

Other Funds: \$ 0.00

Total: \$ 205,499,697.76

Benefit Report Type:

Direct (Households)

Ancillary Activities

None

Proposed Beneficiaries Total Mod Low/Mod% Low # Owner Households 686 453 233 100.00 100.00 # of Households 686 453 233

Proposed Accomplishments Total

of Singlefamily Units 686 # of Housing Units 686



of Substantially Rehabilitated Units

Proposed budgets for organizations carrying out Activity:

Responsible Organization Organization Type Proposed Budget

Texas General Land Office State Agency \$ 205,499,697.76

Location Description:

Activities to take place throughout the South East Texas Regional Planning Commission (SETRPC) Council of Governments (COG).

Activity Description:

Provider may perform housing implementation services, at the discretion of the GLO, to assist the GLO in the operation of Housing Assistance Program(s) in designated regions for eligible counties. These activities will meet low to moderate income national objective.

Environmental Assessment: UNDERWAY

Environmental Reviews: None

Activity Attributes: None



Grantee Activity Number: HAP[SETRPC]_HMID_UN

Activity Title: HAP - SETRPC

Activity Type:

Rehabilitation/reconstruction of residential structures

Project Number:

0005

Projected Start Date:

09/16/2018

Project Draw Block by HUD:

Not Blocked

Activity Draw Block by HUD:

Not Blocked

Block Drawdown By Grantee:

Not Blocked

National Objective:

Urgent Need: A community development need having a particular urgency because existing conditions pose a serious and immediate

threat to the health and welfare of the community

Activity Status:

Under Way

Project Title:

Homeowner Assistance Program

Projected End Date:

06/29/2023

Project Draw Block Date by HUD:

08/18/2024 by Denise Hall

Activity Draw Block Date by HUD:

08/18/2024 by Denise Hall

Total Budget:

Grant Number Total Budget Most Impacted and Distressed Budget

B-17-DM-48-0001 \$ 65,671,299.04 \$ 65,671,299.04

B-18-DP-48-0001 \$ 0.00 \$ 0.00

<u>Total:</u> **\$65,671,299.04 \$65,671,299.04**

Other Funds: \$ 0.00

Total: \$ 65,671,299.04

Benefit Report Type:

Direct (Households)

Ancillary Activities

None

Proposed Beneficiaries Total Low Mod Low/Mod%

 # Owner Households
 294
 0.00

 # of Households
 294
 0.00

Proposed Accomplishments Total

of Singlefamily Units 294



of Housing Units 294
of Elevated Structures 74

of Substantially Rehabilitated Units

Proposed budgets for organizations carrying out Activity:

Responsible OrganizationOrganization TypeProposed BudgetTexas General Land OfficeState Agency\$ 65,671,299.04

Location Description:Activities to take place throughout the South East Texas Regional Planning Commission (SETRPC) Council of Governments (COG).

Activity Description:

Provider may perform housing implementation services, at the discretion of the GLO, to assist the GLO in the operation of Housing Assistance Program(s) in designated regions for eligible counties. These activities will meet the urgent need national objective.

Environmental Assessment: UNDERWAY

Environmental Reviews: None

Activity Attributes: None

Activity Supporting Documents: None

Project #/

0006 / Local Infrastructure Program



Grantee Activity Number: INF[Subrecipient Reserve]

Activity Title: Local Infrastructure Program

Activity Type:

Rehabilitation/reconstruction of a public improvement

Project Number:

0006

Projected Start Date:

04/29/2019

Project Draw Block by HUD:

Not Blocked

Activity Draw Block by HUD:

Not Blocked

Block Drawdown By Grantee:

Not Blocked

National Objective:

Low/Mod: Benefit to low- and moderate-income persons/families

Activity Status:

Under Way

Project Title:

Local Infrastructure Program

Projected End Date:

12/29/2022

Project Draw Block Date by HUD:

08/18/2024 by Denise Hall

Activity Draw Block Date by HUD:

08/18/2024 by Denise Hall

Total Budget:

Grant Number Total Budget Most Impacted and Distressed Budget

B-17-DM-48-0001 \$ 1,000,000.00 \$ 0.00 B-18-DP-48-0001 \$ 0.00 \$ 0.00

<u>Total:</u> **\$ 1,000,000.00 \$ 0.00**

Other Funds: \$ 0.00

Total: \$ 1,000,000.00

Benefit Report Type:

NA

Ancillary Activities

None

Proposed Accomplishments

of Elevated Structures

Total



Proposed budgets for organizations carrying out Activity:

Responsible Organization			Organization Type	Proposed Budget
Texas General Land Office			State Agency	\$ 1,000,000.00
Location Description:				
Local Infrastructure Program				
Activity Description:				
Local Infrastructure Program				
Environmental Assessm	ent:			
Environmental Reviews:	None			
Activity Attributes:	None			
Activity Supporting Docume	nts:	None		



Grantee Activity Number: INF_HMID_LMB_20-065-136-

C491 MontgomeryCounty ACQ

Activity Title: Buyout Program

Activity Type:

Acquisition - general

Project Number:

0006

Projected Start Date:

07/14/2020

Project Draw Block by HUD:

Not Blocked

Activity Draw Block by HUD:

Not Blocked

Block Drawdown By Grantee:

Not Blocked

National Objective:

Low/Mod: Benefit to low- and moderate-income persons/families

Activity Status:

Under Way

Project Title:

Local Infrastructure Program

Projected End Date:

08/31/2024

Project Draw Block Date by HUD:

08/18/2024 by Denise Hall

Activity Draw Block Date by HUD:

Total Budget:

Grant Number Total Budget Most Impacted and Distressed Budget

B-17-DM-48-0001 \$ 3,632,954.65 \$ 3,632,954.65

B-18-DP-48-0001 \$ 0.00 \$ 0.00

<u>Total:</u> \$ 3,632,954.65 \$ 3,632,954.65

Other Funds: \$ 0.00

Total: \$ 3,632,954.65

Benefit Report Type:

Direct (Households)

Ancillary Activities

None

Proposed Beneficiaries	Total	Low	Mod	Low/Mod%
# Renter Households				0.0
# Owner Households	17		17	100.00
# of Households	17		17	100.00
# of Permanent Jobs Created				0.0



Proposed Accomplishments

of Singlefamily Units

17

of Multifamily Units

of Housing Units 17

Total acquisition compensation to owners

of Parcels acquired voluntarily

of Parcels acquired by admin settlement

of Parcels acquired by condemnation

of buildings (non-residential)

of Properties

Proposed budgets for organizations carrying out Activity:

Responsible OrganizationOrganization TypeProposed BudgetMontgomeryUnknown\$ 3,632,954.65Montgomery CountyLocal Government\$ 3,632,954.65

Location Description:

Activities shall take place in Montgomery County. Zip Codes 77301 - 77306, 77316, 77318, 77328, 77333, 77339, 77535 - 77538, 77362, 77365, 77372, 77378, 77380 - 77382, 77384 - 77386, 77387 and 77447.

Activity Description:

Montgomery County will provide an acquisition program for residential properties affected by Hurricane Harvey. Assistance will be provided to residential property owners who are located in a floodway or reside in a repetitive flood area and who agree to relocate to outside the floodway or a location of reduced flood risk. These activities will meet low to moderate income national objective.

Environmental Assessment: UNDERWAY

Environmental Reviews: None

Activity Attributes: None



Grantee Activity Number: INF_HMID_LMH_20-065-136-

C491_MontgomeryCounty_HA

Activity Title: Buyout Program - Homeownership Assistance

Activity Type:

Homeownership Assistance to low- and moderate-income

Project Number:

0006

Projected Start Date:

07/14/2020

Project Draw Block by HUD:

Not Blocked

Activity Draw Block by HUD:

Not Blocked

Block Drawdown By Grantee:

Not Blocked

National Objective:

Low/Mod: Benefit to low- and moderate-income persons/families

Activity Status:

Under Way

Project Title:

Local Infrastructure Program

Projected End Date:

08/31/2024

Project Draw Block Date by HUD:

08/18/2024 by Denise Hall

Activity Draw Block Date by HUD:

Total Budget:

Grant Number Total Budget Most Impacted and Distressed Budget

B-17-DM-48-0001 \$ 562,461.47 \$ 562,461.47

B-18-DP-48-0001 \$ 0.00 \$ 0.00

<u>Total:</u> **\$ 562,461.47 \$ 562,461.47**

Other Funds: \$ 0.00

Total: \$ 562,461.47

Benefit Report Type:

Direct (Households)

Ancillary Activities

None

 Proposed Beneficiaries
 Total
 Low
 Mod
 Low/Mod%

 # Owner Households
 17
 17
 100.00

 # of Households
 17
 17
 100.00

Proposed Accomplishments
of Singlefamily Units

17



of Multifamily Units

of Housing Units 17

Proposed budgets for organizations carrying out Activity:

Responsible Organization Organization Type Proposed Budget

Montgomery County Local Government \$ 562,461.47

Location Description:

Activities shall take place in Montgomery County. Zip Codes 77301 - 77306, 77316, 77318, 77328, 77333, 77339, 77535 -77538, 77362, 77365, 77372, 77378, 77380 - 77382, 77384 - 77386, 77387 and 77447.

Activity Description:

Montgomery County will provide an acquisition program for residential properties affected by Hurricane Harvey. Assistance will be provided to residential property owners who are located in a floodway or reside in a repetitive flood area and who agree to relocate to outside the floodway or a location of reduced flood risk. These activities will meet low to moderate income national objective.

Environmental Assessment:	UNDERWAY	

Environmental	Poviowe:	None
Environmentai	Reviews:	None

Activity	Attributes:	None
,	, ((() ID (() () ()	1 10110

Activity Supporting Documents:	None

Grantee Activity Number: INF_HMID_LMH_20-065-136-

C491 MontgomeryCounty RA

Activity Title: Buyout Program - Relocation Assistance

Activity Type:

Relocation payments and assistance

Project Number:

0006

Projected Start Date:

07/14/2020

Project Draw Block by HUD:

Not Blocked

Activity Draw Block by HUD:

Not Blocked

Block Drawdown By Grantee:

Not Blocked

National Objective:

Low/Mod: Benefit to low- and moderate-income persons/families

Activity Status:

Under Way

Project Title:

Local Infrastructure Program

Projected End Date:

08/31/2024

Project Draw Block Date by HUD:

08/18/2024 by Denise Hall

Activity Draw Block Date by HUD:

Total Budget:

Grant Number Total Budget Most Impacted and Distressed Budget

B-17-DM-48-0001 \$ 610,000.00 \$ 610,000.00

B-18-DP-48-0001 \$ 0.00 \$ 0.00

<u>Total:</u> **\$ 610,000.00 \$ 610,000.00**

Other Funds: \$ 0.00

Total: \$ 610,000.00

Benefit Report Type:

Direct (Households)

Ancillary Activities

None

Proposed Beneficiaries	Total	Low	Mod	Low/Mod%
# Renter Households				0.0
# Owner Households	17		17	100.00
# of Households	17		17	100.00



Responsible Organization

Organization Type

Proposed Budget

Montgomery County

Local Government

\$ 610,000.00

Location Description:

Activities shall take place in Montgomery County. Zip Codes 77301 - 77306, 77316, 77318, 77328, 77333, 77339, 77535 - 77538, 77362, 77365, 77372, 77378, 77380 - 77382, 77384 - 77386, 77387 and 77447.

Activity Description:

Montgomery County will provide an acquisition program for residential properties affected by Hurricane Harvey. Assistance will be provided to residential property owners who are located in a floodway or reside in a repetitive flood area and who agree to relocate to outside the floodway or a location of reduced flood risk. These activities will meet low to moderate income national objective.

objective.	
Environmental Assessment:	UNDERWAY
Environmental Reviews:	None
Activity Attributes:	None
Activity Supporting Documents:	None



Grantee Activity Number: INF_HMID_LMHI 20-065-092-

C257 FortBendCounty

Activity Title: Acquisition - Housing Incentives

Activity Type:

Acquisition - general

Project Number:

0006

Projected Start Date:

03/11/2020

Project Draw Block by HUD:

Not Blocked

Activity Draw Block by HUD:

Not Blocked

Block Drawdown By Grantee:

Not Blocked

National Objective:

Low/Mod: Benefit to low- and moderate-income persons/families

Activity Status:

Under Way

Project Title:

Local Infrastructure Program

Projected End Date:

05/31/2025

Project Draw Block Date by HUD:

08/18/2024 by Denise Hall

Activity Draw Block Date by HUD:

08/18/2024 by Denise Hall

Total Budget:

Grant Number Total Budget Most Impacted and Distressed Budget

B-17-DM-48-0001 \$ 93,916.00 \$ 93,916.00 B-18-DP-48-0001 \$ 0.00 \$ 0.00

Total: \$ 93,916.00 \$ 93,916.00

Other Funds: \$ 0.00

Total: \$ 93,916.00

Benefit Report Type:

Direct (Households)

Ancillary Activities

None

Proposed Beneficiaries	Total	Low	Mod	Low/Mod%
# Renter Households				0.0
# Owner Households	19		19	100.00
# of Households	19		19	100.00
# of Permanent Jobs Created				0.0



Proposed Accomplishments

of Singlefamily Units

of Multifamily Units

of Housing Units

19

Total acquisition compensation to owners

of Parcels acquired voluntarily

of Parcels acquired by admin settlement

of Parcels acquired by condemnation

of buildings (non-residential)

of Properties

Proposed budgets for organizations carrying out Activity:

Responsible OrganizationOrganization TypeProposed BudgetFort Bend CountyLocal Government\$ 93,916.00

Location Description:

Activities shall take place in Fort Bend County. Zip Codes 77053, 77083, 77099, 77406, 77407, 77417, 77423, 77435, 77441, 77444, 77450, 77451, 77459, 77461, 77464, 77469, 77471, 77476, 77477, 77478, 77479, 77481, 77485, 77487, 77489, 77494, 77498, 77545, 77583 and 77584.

Activity Description:

Fort Bend County will provide an acquisition program for non-residential properties affected by Hurricane Harvey. Assistance will be provided to non-residential property owners who are located in a floodway or reside in a repetitive flood area and who agree to relocate to outside the floodway or a location of reduced flood risk. These activities will meet low to moderate income national objective.

Environmental Assessment:	UNDERWAY
----------------------------------	----------

Environmental Reviews: None

Activity Attributes: None



Grantee Activity Number: INF_HMID_LMHI_20-065-136-

C491 MontgomeryCounty HI

Activity Title: Buyout Program - Housing Incentives

Activity Type:

Housing incentives to encourage resettlement

Project Number:

0006

Projected Start Date:

07/14/2020

Project Draw Block by HUD:

Not Blocked

Activity Draw Block by HUD:

Not Blocked

Block Drawdown By Grantee:

Not Blocked

National Objective:

Low/Mod: Benefit to low- and moderate-income persons/families

Activity Status:

Under Way

Project Title:

Local Infrastructure Program

Projected End Date:

08/31/2024

Project Draw Block Date by HUD:

08/18/2024 by Denise Hall

Activity Draw Block Date by HUD:

Total Budget:

Grant Number Total Budget Most Impacted and Distressed Budget

B-17-DM-48-0001 \$ 805,000.00 \$ 805,000.00

B-18-DP-48-0001 \$ 0.00 \$ 0.00

<u>Total:</u> \$805,000.00 \$805,000.00

Other Funds: \$ 0.00

Total: \$805,000.00

Benefit Report Type:

Direct (Households)

Ancillary Activities

None

Proposed Beneficiaries	Total	Low	Mod	Low/Mod%
# Renter Households				0.0
# Owner Households	17		17	100.00
# of Households	17		17	100.00

Proposed Accomplishments Total



# of Singlefamily Units	17

of Housing Units 17

Proposed budgets for organizations carrying out Activity:

Responsible Organization Organization Type Proposed Budget

Montgomery County Local Government \$805,000.00

Location Description:

of Multifamily Units

Activities shall take place in Montgomery County. Zip Codes 77301 - 77306, 77316, 77318, 77328, 77333, 77339, 77535 - 77538, 77365, 77372, 77378, 77380 - 77382, 77384 - 77386, 77387 and 77447.

Activity Description:

Montgomery County will provide an acquisition program for residential properties affected by Hurricane Harvey. Assistance will be provided to residential property owners who are located in a floodway or reside in a repetitive flood area and who agree to relocate to outside the floodway or a location of reduced flood risk. These activities will meet low to moderate income national objective.

objective.	
Environmental Assessment:	LINDERWAY

Environmental Reviews: None

Activity Attributes: None



Grantee Activity Number: INF_HMID_LMI_20-065-001-B947_Galveston

Activity Title: Street Improvements

Activity Type:

Construction/reconstruction of streets

Project Number:

0006

Projected Start Date:

11/18/2019

Project Draw Block by HUD:

Not Blocked

Activity Draw Block by HUD:

Not Blocked

Block Drawdown By Grantee:

Not Blocked

National Objective:

Low/Mod: Benefit to low- and moderate-income persons/families

Activity Status:

Under Way

Project Title:

Local Infrastructure Program

Projected End Date:

05/31/2023

Project Draw Block Date by HUD:

08/18/2024 by Denise Hall

Activity Draw Block Date by HUD:

08/18/2024 by Denise Hall

Total Budget:

Grant Number Total Budget Most Impacted and Distressed Budget

B-17-DM-48-0001 \$ 848,073.00 \$ 848,073.00

B-18-DP-48-0001 \$ 0.00 \$ 0.00

<u>Total:</u> **\$848,073.00 \$848,073.00**

Other Funds: \$ 0.00

Total: \$ 848,073.00

Benefit Report Type:

Area Benefit (Census)

Ancillary Activities

None

Proposed Beneficiaries Total Low Mod Low/Mod%

of Persons 47630 26550 55.74

Proposed Accomplishments

of Linear feet of Public Improvement

4635

LMI%: 63.25



Responsible Organization

Organization Type

Proposed Budget

City of Galveston

Local Government

\$ 848,073.00

Location Description:

Construction shall take place in the City of Galveston at 60th Street, Avenue P 1/2 (Heards), 59th Street, Avenue Q 1/2 and Avenue Q.

Activity Description:

The City of Galveston shall repair and reconstruct the driving surface, sub-grade, and road base by milling, applying asphalt, and striping of several streets with incidental repairs to roadside ditches located city-wide. These activities will meet low to moderate income national objective.

Environmental Assessment: UNDERWAY

Environmental Reviews: None

Activity Attributes: None



Grantee Activity Number: INF_HMID_LMI_20-065-003-B965_Liberty

Activity Title: Sewer Facilities

Activity Type:

Construction/reconstruction of water/sewer lines or systems

Project Number:

0006

Projected Start Date:

11/22/2019

Project Draw Block by HUD:

Not Blocked

Activity Draw Block by HUD:

Not Blocked

Block Drawdown By Grantee:

Not Blocked

National Objective:

Low/Mod: Benefit to low- and moderate-income persons/families

Activity Status:

Under Way

Project Title:

Local Infrastructure Program

Projected End Date:

10/31/2022

Project Draw Block Date by HUD:

08/18/2024 by Denise Hall

Activity Draw Block Date by HUD:

08/18/2024 by Denise Hall

Total Budget:

Grant Number Total Budget Most Impacted and Distressed Budget

B-17-DM-48-0001 \$ 420,912.00 \$ 420,912.00

B-18-DP-48-0001 \$ 0.00 \$ 0.00

<u>Total:</u> **\$420,912.00 \$420,912.00**

Other Funds: \$ 0.00

Total: \$ 420,912.00

Benefit Report Type:

Area Benefit (Census)

Ancillary Activities

None

Proposed Beneficiaries Total Low Mod Low/Mod%

of Persons 1915 1195 62.40

Proposed Accomplishments

of Linear feet of Public Improvement

1810

of public facilities 7

LMI%: 62.4



Responsible Organization Type Proposed Budget

Liberty Unknown \$ 420,912.00

Location Description:

Construction shall take place in the City of Liberty at Site 1 Open Area South of Beaumont Street, Site 2 North Side of MLK Drive (East to West), Site 3 MLK Drive (North to South), Site 4 South Side of MLK Drive, Site 5 Parking Lot of the Tomoe Engineering USA, Inc. and Manhole Cover Replacements (Multiple Locations).

Activity Description:

The City of Liberty shall remove and replace existing sanitary sewer line with new PVC sewer line, replace existing manholes with new pre-cast manholes, and complete associated appurtenances. These activities will meet low to moderate income national objective.

Environmental Assessment	UNDERWAY		
Environmental Reviews:	None		
Activity Attributes:	None		
Activity Supporting Documents:		None	



Grantee Activity Number: INF_HMID_LMI_20-065-004-B995_Sinton

Activity Title: Sewer Facilities

Activity Type:

Construction/reconstruction of water/sewer lines or systems

Project Number:

0006

Projected Start Date:

10/29/2019

Project Draw Block by HUD:

Not Blocked

Activity Draw Block by HUD:

Not Blocked

Block Drawdown By Grantee:

Not Blocked

National Objective:

Low/Mod: Benefit to low- and moderate-income persons/families

Activity Status:

Under Way

Project Title:

Local Infrastructure Program

Projected End Date:

07/31/2024

Project Draw Block Date by HUD:

08/18/2024 by Denise Hall

Activity Draw Block Date by HUD:

08/18/2024 by Denise Hall

Total Budget:

Grant Number Total Budget Most Impacted and Distressed Budget

B-17-DM-48-0001 \$ 475,228.00 \$ 475,228.00

B-18-DP-48-0001 \$ 0.00 \$ 0.00

<u>Total:</u> **\$ 475,228.00 \$ 475,228.00**

Other Funds: \$ 0.00

Total: \$ 475,228.00

Benefit Report Type:

Area Benefit (Census)

Ancillary Activities

None

Proposed Beneficiaries Total Low Mod Low/Mod%

of Persons 2145 1467 68.39

Proposed Accomplishments

of Linear feet of Public Improvement

of public facilities

13

LMI%: 68.45



Responsible Organization

Organization Type

Proposed Budget

City of Sinton

Local Government

\$ 475,228.00

Location Description:

Construction shall take place in the City of Sinton at Inter. E. Lewis & N. Sunshine to inter. E. Welder & N. Russ, Inter. E. Welder & N. Russ to inter. E. Welder & WWTP Service Road, Inter. E. Welder & WWTP Service Road, then north 925' on WWTP Service Road, From WWTP, south on WWTP Service Road 1,145' and Manhole Cover Replacements (multiple locations).

Activity Description:

The City of Sinton shall rehabilitate approximately 500 linear feet of 10-inch sewer line and approximately 2,500 linear feet of 15-inch sewer line, rehabilitate manholes, and complete associated appurtenances. These activities will meet low to moderate income national objective.

income national objective.	and complete account	ad apparterialisess. These delivities will most low to moderate
Environmental Assessment	: UNDERWAY	
Environmental Reviews:	None	
Activity Attributes:	None	
Activity Supporting Documents:		None



Grantee Activity Number: INF_HMID_LMI_20-065-006-

C004 GalvestonCounty

Activity Title: Flood and Drainage Facilities

Activity Type:

Rehabilitation/reconstruction of a public improvement

Project Number:

0006

Projected Start Date:

12/16/2019

Project Draw Block by HUD:

Not Blocked

Activity Draw Block by HUD:

Not Blocked

Block Drawdown By Grantee:

Not Blocked

National Objective:

Low/Mod: Benefit to low- and moderate-income persons/families

Activity Status:

Under Way

Project Title:

Local Infrastructure Program

Projected End Date:

06/30/2024

Project Draw Block Date by HUD:

08/18/2024 by Denise Hall

Activity Draw Block Date by HUD:

08/18/2024 by Denise Hall

Total Budget:

Grant Number Total Budget Most Impacted and Distressed Budget

B-17-DM-48-0001 \$ 3,401,405.00 \$ 3,401,405.00

B-18-DP-48-0001 \$ 0.00 \$ 0.00

<u>Total:</u> **\$ 3,401,405.00 \$ 3,401,405.00**

Other Funds: \$ 0.00

Total: \$ 3,401,405.00

Benefit Report Type:

Area Benefit (Census)

Ancillary Activities

None

Proposed BeneficiariesTotalLowModLow/Mod%# of Persons3075206567.15

Proposed Accomplishments Total

of Elevated Structures

of Linear feet of Public Improvement 2625



LMI%:	67.15
-------	-------

Galveston County Local Government \$ 3,401,405.00

Location Description:

Construction shall take place in Galveston County at Jackson Avenue.

Activity Description:

Galveston County shall excavate existing road and drainage system, install reinforced concrete pipe and reinforced concrete boxes with junction box and inlets and outfall structure, repair waterline and sanitary sewer conflicts, replace asphalt surface, base, and geomembrane asphalt, regrade existing ditch, establish turf, restore surface, and complete associated appurtenances. These activities will meet low to moderate income national objective.

Environmental Assessment: UNDERWAY

Environmental Reviews: None

Activity Attributes: None



Grantee Activity Number: INF_HMID_LMI_20-065-007-

C010 ChambersCounty

Activity Title: Sewer Facilities

Activity Type:

Construction/reconstruction of water/sewer lines or systems

Project Number:

0006

Projected Start Date:

12/16/2019

Project Draw Block by HUD:

Not Blocked

Activity Draw Block by HUD:

Not Blocked

Block Drawdown By Grantee:

Not Blocked

National Objective:

Low/Mod: Benefit to low- and moderate-income persons/families

Activity Status:

Under Way

Project Title:

Local Infrastructure Program

Projected End Date:

11/30/2024

Project Draw Block Date by HUD:

08/18/2024 by Denise Hall

Activity Draw Block Date by HUD:

08/18/2024 by Denise Hall

Total Budget:

Grant Number Total Budget Most Impacted and Distressed Budget

B-17-DM-48-0001 \$ 2,703,753.00 \$ 2,703,753.00

B-18-DP-48-0001 \$ 0.00 \$ 0.00

<u>Total:</u> **\$ 2,703,753.00 \$ 2,703,753.00**

Other Funds: \$ 0.00

Total: \$ 2,703,753.00

Benefit Report Type:

Area Benefit (Census)

Ancillary Activities

None

Proposed Beneficiaries Total Low Mod Low/Mod%

of Persons 660 370 56.06

Proposed Accomplishments Total

of public facilities 1

LMI%: 56.06



Responsible Organization

Organization Type

Proposed Budget

Chambers County

Unknown

\$ 2,703,753.00

Location Description:

Construction shall take place in Chambers County at the Hankamer Wastewater Treatment Plant.

Activity Description:

Chambers County shall install a modular .03 MGD design consisting of four aeration basins, four digestor basins, two clarifiers, one chlorine contact basin, one elevated headworks facility, and one outfall facility and complete all associated appurtenances. These activities will meet low to moderate income national objective.

Environmental Assessment: UNDERWAY

Environmental Reviews: None

Activity Attributes: None



Grantee Activity Number: INF_HMID_LMI_20-065-008-C011_lowaColony

Activity Title: Flood and Drainage Facilities

Activity Type:

Rehabilitation/reconstruction of a public improvement

Project Number:

0006

Projected Start Date:

11/04/2019

Project Draw Block by HUD:

Not Blocked

Activity Draw Block by HUD:

Not Blocked

Block Drawdown By Grantee:

Not Blocked

National Objective:

Low/Mod: Benefit to low- and moderate-income persons/families

Activity Status:

Under Way

Project Title:

Local Infrastructure Program

Projected End Date:

01/31/2024

Project Draw Block Date by HUD:

08/18/2024 by Denise Hall

Activity Draw Block Date by HUD:

08/18/2024 by Denise Hall

Total Budget:

Grant Number Total Budget Most Impacted and Distressed Budget

B-17-DM-48-0001 \$ 131,675.00 \$ 131,675.00

B-18-DP-48-0001 \$ 0.00 \$ 0.00

<u>Total:</u> **\$ 131,675.00 \$ 131,675.00**

Other Funds: \$ 0.00

Total: \$ 131,675.00

Benefit Report Type:

Area Benefit (Census)

Ancillary Activities

None

Proposed Beneficiaries Total Low Mod Low/Mod%

of Persons 194 127 65.46

Proposed Accomplishments Total

of Elevated Structures

of Linear feet of Public Improvement 220

LMI%: 65.84



Responsible Organization

Organization Type

Proposed Budget

City of Iowa Colony

Local Government

\$ 131,675.00

Location Description:

Construction shall take place at the City of Iowa Colony at Ames Boulevard Crossing of Hayes Creek

Activity Description:

The City of Iowa Colony shall replace storm sewer culverts, regrade roadside ditches, install outfall ditches with associated pavement repair, and complete associated appurtenances. These activities will meet low to moderate income national objective.

Environmental Assessment: UNDERWAY

Environmental Reviews: None

Activity Attributes: None



Grantee Activity Number: INF_HMID_LMI_20-065-009-

C022 Cleveland F&D

Activity Title: Flood and Drainage Facilities

Activity Type:

Rehabilitation/reconstruction of a public improvement

Project Number:

0006

Projected Start Date:

11/06/2019

Project Draw Block by HUD:

Not Blocked

Activity Draw Block by HUD:

Not Blocked

Block Drawdown By Grantee:

Not Blocked

National Objective:

Low/Mod: Benefit to low- and moderate-income persons/families

Activity Status:

Under Way

Project Title:

Local Infrastructure Program

Projected End Date:

01/31/2023

Project Draw Block Date by HUD:

08/18/2024 by Denise Hall

Activity Draw Block Date by HUD:

08/18/2024 by Denise Hall

Total Budget:

Grant Number Total Budget Most Impacted and Distressed Budget

B-17-DM-48-0001 \$ 139,086.00 \$ 139,086.00

B-18-DP-48-0001 \$ 0.00 \$ 0.00

<u>Total:</u> **\$ 139,086.00 \$ 139,086.00**

Other Funds: \$ 0.00

Total: \$ 139,086.00

Benefit Report Type:

Area Benefit (Census)

Ancillary Activities

None

Proposed Beneficiaries Total Low Mod Low/Mod%

of Persons 7130 5070 71.11

Proposed Accomplishments Total

of Elevated Structures

of Linear feet of Public Improvement 55



LMI%:	58.69
-------	-------

Cleveland Unknown \$139,086.00

Location Description:

Construction shall take place in the City of Cleveland at East Houston Street.

Activity Description:

The City of Cleveland shall replace undersized culverts, reset the elevation, and complete associated appurtenances. These activities will meet low to moderate income national objective.

Environmental Assessment: UNDERWAY

Environmental Reviews: None

Activity Attributes: None



Grantee Activity Number: INF_HMID_LMI_20-065-009-

C022 Cleveland SF

Activity Title: Sewer Facilities

Activity Type:

Construction/reconstruction of water/sewer lines or systems

Project Number:

0006

Projected Start Date:

11/06/2019

Project Draw Block by HUD:

Not Blocked

Activity Draw Block by HUD:

Not Blocked

Block Drawdown By Grantee:

Not Blocked

National Objective:

Low/Mod: Benefit to low- and moderate-income persons/families

Activity Status:

Under Way

Project Title:

Local Infrastructure Program

Projected End Date:

01/31/2023

Project Draw Block Date by HUD:

08/18/2024 by Denise Hall

Activity Draw Block Date by HUD:

08/18/2024 by Denise Hall

Total Budget:

Grant Number Total Budget Most Impacted and Distressed Budget

B-17-DM-48-0001 \$ 184,075.00 \$ 184,075.00

B-18-DP-48-0001 \$ 0.00 \$ 0.00

<u>Total:</u> **\$ 184,075.00 \$ 184,075.00**

Other Funds: \$ 0.00

Total: \$ 184,075.00

Benefit Report Type:

Area Benefit (Census)

Ancillary Activities

None

Proposed BeneficiariesTotalLowModLow/Mod%# of Persons7130507071.11

Proposed Accomplishments Total

of public facilities 1

LMI%: 58.69



Activity Supporting Documents:

Responsible Organization Cleveland		Organization Type Unknown	Proposed Budget \$ 184,075.00			
Location Description: Construction shall take place in the Cit	v of Cleveland at Water Plant #3					
Activity Description:	y of Glovoland at Water Flank no.					
The City of Cleveland shall install a new backup generator at a higher elevation and complete all associated appurtenances. These activities will meet low to moderate income national objective.						
Environmental Assessment	: UNDERWAY					
Environmental Reviews:	None					
Activity Attributes:	None					

None



Grantee Activity Number: INF_HMID_LMI_20-065-010-C027_Conroe

Activity Title: Sewer Facilities

Activity Type:

Construction/reconstruction of water/sewer lines or systems

Project Number:

0006

Projected Start Date:

12/09/2019

Project Draw Block by HUD:

Not Blocked

Activity Draw Block by HUD:

Not Blocked

Block Drawdown By Grantee:

Not Blocked

National Objective:

Low/Mod: Benefit to low- and moderate-income persons/families

Activity Status:

Under Way

Project Title:

Local Infrastructure Program

Projected End Date:

10/31/2022

Project Draw Block Date by HUD:

08/18/2024 by Denise Hall

Activity Draw Block Date by HUD:

08/18/2024 by Denise Hall

Total Budget:

Grant Number Total Budget Most Impacted and Distressed Budget

B-17-DM-48-0001 \$ 392,348.00 \$ 392,348.00

B-18-DP-48-0001 \$ 0.00 \$ 0.00

<u>Total:</u> \$ 392,348.00 \$ 392,348.00

Other Funds: \$ 0.00

Total: \$ 392,348.00

Benefit Report Type:

Area Benefit (Census)

Ancillary Activities

None

Proposed Beneficiaries Total Low Mod Low/Mod%

of Persons 1925 1400 72.73

Proposed Accomplishments

of Linear feet of Public Improvement

of public facilities

21

LMI%: 72.73



Responsible OrganizationOrganization TypeProposed BudgetConroeUnknown\$ 392,348.00

Location Description:

Construction shall take place in the City of Conroe at Cable Street, McCall Avenue, Lewis Street, Alley between Lewis St. and Austin St., Dallas St., Waco and Manhole Rehabilitation.

Activity Description:

The City of Conroe shall reconstruct the sanitary sewer lines, rehabilitate manholes, provide 22 service reconnections, and complete all associated appurtenances. These activities will meet low to moderate income national objective.

Environmental Assessment: UNDERWAY

Environmental Reviews: None

Activity Attributes: None



Grantee Activity Number: INF HMID LMI 20-065-013-

C049 JasperCounty

Activity Title: Street Improvements

Activity Type:

Construction/reconstruction of streets

Project Number:

0006

Projected Start Date:

11/05/2019

Project Draw Block by HUD:

Not Blocked

Activity Draw Block by HUD:

Not Blocked

Block Drawdown By Grantee:

Not Blocked

National Objective:

Low/Mod: Benefit to low- and moderate-income persons/families

Activity Status:

Under Way

Project Title:

Local Infrastructure Program

Projected End Date:

02/28/2023

Project Draw Block Date by HUD:

08/18/2024 by Denise Hall

Activity Draw Block Date by HUD:

08/18/2024 by Denise Hall

Total Budget:

Grant Number Most Impacted and Distressed Budget Total Budget

B-17-DM-48-0001 \$ 868,495.90 \$ 868,495.90

B-18-DP-48-0001 \$ 0.00 \$ 0.00

Total: \$ 868,495.90 \$868,495.90

Other Funds: \$ 0.00

Total: \$868,495.90

Benefit Report Type:

Area Benefit (Census)

Ancillary Activities

None

Proposed Beneficiaries Total Mod Low Low/Mod% # of Persons 274 156 56.93

Proposed Accomplishments Total # of Linear feet of Public Improvement 2100

LMI%: 41.98



Responsible Organization

Organization Type

Proposed Budget

Jasper County

Local Government

\$ 868,495.90

Location Description:

Construction shall take place in Jasper County at CR 425 Bridge, CR 443 Bridge and CR 715 Road.

Activity Description:

Jasper County shall repair and reconstruct the driving surface, sub-grade, and road base by milling, applying asphalt, and striping; replace a culvert for one street; replace three bridges to include repairs to roadside ditches; and complete all associated appurtenances. These activities will meet low to moderate income national objective.

Environmental Assessment: UNDERWAY

Environmental Reviews: None

Activity Attributes: None



Grantee Activity Number: INF_HMID_LMI_20-065-014-C053_Shepherd

Activity Title: Sewer Facilities

Activity Type:

Construction/reconstruction of water/sewer lines or systems

Project Number:

0006

Projected Start Date:

11/18/2019

Project Draw Block by HUD:

Not Blocked

Activity Draw Block by HUD:

Not Blocked

Block Drawdown By Grantee:

Not Blocked

National Objective:

Low/Mod: Benefit to low- and moderate-income persons/families

Activity Status:

Under Way

Project Title:

Local Infrastructure Program

Projected End Date:

11/18/2022

Project Draw Block Date by HUD:

08/18/2024 by Denise Hall

Activity Draw Block Date by HUD:

08/18/2024 by Denise Hall

Total Budget:

Grant Number Total Budget Most Impacted and Distressed Budget

B-17-DM-48-0001 \$ 110,893.00 \$ 110,893.00

B-18-DP-48-0001 \$ 0.00 \$ 0.00

<u>Total:</u> **\$ 110,893.00 \$ 110,893.00**

Other Funds: \$ 0.00

Total: \$ 110,893.00

Benefit Report Type:

Area Benefit (Census)

Ancillary Activities

None

Proposed Beneficiaries Total Low Mod Low/Mod%

of Persons 2805 1835 65.42

Proposed Accomplishments Total

of public facilities 1

LMI%: 59.63



Responsible OrganizationOrganization TypeProposed BudgetShepherdUnknown\$ 110,893.00

Location Description:

Construction shall take place in the City of Shepherd at City Wastewater Treatment Plant.

Activity Description:

The City of Shepherd shall remove sediment from the main treatment plant unit at the wastewater treatment plant and complete associated appurtenances. These activities will meet low to moderate income national objective.

Environmental Assessment: UNDERWAY

Environmental Reviews: None

Activity Attributes: None



Grantee Activity Number: INF_HMID_LMI_20-065-017-C058_Anahuac

Activity Title: Sewer Facilities

Activity Type:

Construction/reconstruction of water/sewer lines or systems

Project Number:

0006

Projected Start Date:

11/14/2019

Project Draw Block by HUD:

Not Blocked

Activity Draw Block by HUD:

Not Blocked

Block Drawdown By Grantee:

Not Blocked

National Objective:

Low/Mod: Benefit to low- and moderate-income persons/families

Activity Status:

Under Way

Project Title:

Local Infrastructure Program

Projected End Date:

11/30/2022

Project Draw Block Date by HUD:

08/18/2024 by Denise Hall

Activity Draw Block Date by HUD:

08/18/2024 by Denise Hall

Total Budget:

Grant Number Total Budget Most Impacted and Distressed Budget

B-17-DM-48-0001 \$ 193,271.00 \$ 193,271.00

B-18-DP-48-0001 \$ 0.00 \$ 0.00

<u>Total:</u> **\$ 193,271.00 \$ 193,271.00**

Other Funds: \$ 0.00

Total: \$ 193,271.00

Benefit Report Type:

Area Benefit (Census)

Ancillary Activities

None

Proposed Beneficiaries Total Low Mod Low/Mod%

of Persons 594 400 67.34

Proposed Accomplishments

of Linear feet of Public Improvement

1647

of public facilities 6

LMI%: 67.44



Responsible OrganizationOrganization TypeProposed BudgetAnahuacUnknown\$ 193,271.00

Location Description:

Construction shall take place in the City of Anahuac at North Texas Avenue and Manhole Replacements.

Activity Description:

The City of Anahuac shall rehabilitate sanitary sewer line with joint-less high-density polyethylene lines, replace or construct manholes, and complete all associated appurtenances. These activities will meet low to moderate income national objective.

Environmental Assessment: UNDERWAY

Environmental Reviews: None

Activity Attributes: None



Grantee Activity Number: INF_HMID_LMI_20-065-018-C064_PolkCounty

Activity Title: Street Improvements

Activity Type:

Construction/reconstruction of streets

Project Number:

0006

Projected Start Date:

11/07/2019

Project Draw Block by HUD:

Not Blocked

Activity Draw Block by HUD:

Not Blocked

Block Drawdown By Grantee:

Not Blocked

National Objective:

Low/Mod: Benefit to low- and moderate-income persons/families

Activity Status:

Under Way

Project Title:

Local Infrastructure Program

Projected End Date:

05/31/2024

Project Draw Block Date by HUD:

08/18/2024 by Denise Hall

Activity Draw Block Date by HUD:

08/18/2024 by Denise Hall

Total Budget:

Grant Number Total Budget Most Impacted and Distressed Budget

B-17-DM-48-0001 \$ 995,241.00 \$ 995,241.00

B-18-DP-48-0001 \$ 0.00 \$ 0.00

<u>Total:</u> \$ 995,241.00 \$ 995,241.00

Other Funds: \$ 0.00

Total: \$ 995,241.00

Benefit Report Type:

Area Benefit (Census)

Ancillary Activities

None

Proposed Beneficiaries Total Low Mod Low/Mod%

of Persons 68 53 77.94

Proposed Accomplishments

of Linear feet of Public Improvement

3790

LMI%: 31.7



Responsible Organization Type Proposed Budget

Polk County Unknown \$995,241.00

Location Description:

Construction shall take place in Polk County at River Road and Taylor Lake Road.

Activity Description:

Polk County shall repair and reconstruct the driving surface, sub-grade, and road base by milling, applying asphalt, and striping of several streets with incidental repairs to roadside ditches located city-wide and complete all associated appurtenances. These activities will meet low to moderate income national objective.

Environmental Assessment: UNDERWAY

Environmental Reviews: None

Activity Attributes: None



Grantee Activity Number: INF_HMID_LMI_20-065-022-C079_EastBernard

Activity Title: Street Improvements

Activity Type:

Construction/reconstruction of streets

Project Number:

0006

Projected Start Date:

11/14/2019

Project Draw Block by HUD:

Not Blocked

Activity Draw Block by HUD:

Not Blocked

Block Drawdown By Grantee:

Not Blocked

National Objective:

Low/Mod: Benefit to low- and moderate-income persons/families

Activity Status:

Under Way

Project Title:

Local Infrastructure Program

Projected End Date:

01/31/2023

Project Draw Block Date by HUD:

08/18/2024 by Denise Hall

Activity Draw Block Date by HUD:

08/18/2024 by Denise Hall

Total Budget:

Grant Number Total Budget Most Impacted and Distressed Budget

B-17-DM-48-0001 \$ 158,358.00 \$ 158,358.00

B-18-DP-48-0001 \$ 0.00 \$ 0.00

<u>Total:</u> **\$ 158,358.00 \$ 158,358.00**

Other Funds: \$ 0.00

Total: \$ 158,358.00

Benefit Report Type:

Area Benefit (Census)

Ancillary Activities

None

Proposed Beneficiaries Total Low Mod Low/Mod%

of Persons 19 13 68.42

Proposed Accomplishments

of Linear feet of Public Improvement

1000

LMI%: 58.21



Responsible Organization

Organization Type

Proposed Budget

East Bernard City Hall

Local Government

\$ 158,358.00

Location Description:

Construction shall take place in the City of East Bernard at Vacek Street and North Urbanec St.

Activity Description:

The City of East Bernard shall repair and reconstruct the driving surface, sub-grade, and road base by scarifying and cement treating the existing street base, installing a lime sub-grade and an asphalt surface, and cleaning and performing incidental repairs to roadside ditches. These activities will meet low to moderate income national objective.

Environmental Assessment: UNDERWAY

Environmental Reviews: None

Activity Attributes: None



Grantee Activity Number: INF_HMID_LMI_20-065-024-C083_Angleton

Activity Title: Sewer Facilities

Activity Type:

Construction/reconstruction of water/sewer lines or systems

Project Number:

0006

Projected Start Date:

11/20/2019

Project Draw Block by HUD:

Not Blocked

Activity Draw Block by HUD:

Not Blocked

Block Drawdown By Grantee:

Not Blocked

National Objective:

Low/Mod: Benefit to low- and moderate-income persons/families

Activity Status:

Under Way

Project Title:

Local Infrastructure Program

Projected End Date:

01/31/2023

Project Draw Block Date by HUD:

08/18/2024 by Denise Hall

Activity Draw Block Date by HUD:

08/18/2024 by Denise Hall

Total Budget:

Grant Number Total Budget Most Impacted and Distressed Budget

B-17-DM-48-0001 \$ 155,334.00 \$ 155,334.00

B-18-DP-48-0001 \$ 0.00 \$ 0.00

<u>Total:</u> **\$ 155,334.00 \$ 155,334.00**

Other Funds: \$ 0.00

Total: \$ 155,334.00

Benefit Report Type:

Area Benefit (Census)

Ancillary Activities

None

Proposed Beneficiaries Total Low Mod Low/Mod%

of Persons 208 141 67.79

Proposed Accomplishments

of Linear feet of Public Improvement

2800

of public facilities 2

LMI%: 39.88



None

Responsible OrganizationOrganization TypeProposed BudgetAngletonLocal Government\$ 155,334.00

Location Description:

Construction shall take place in the City of Angleton at North Columbia Street, North Parrish Street, West Magnolia Street and Manholes.

Activity Description:

Environmental Reviews:

The City of Angleton shall remove and install new sewer lines, manholes, and sewer service reconnects and complete associated appurtenances. These activities will meet low to moderate income national objective.

Environmental Assessment: UNDERWAY

Activity Attributes: None



Grantee Activity Number: INF_HMID_LMI_20-065-025-C086_Mathis

Activity Title: Sewer Facilities

Activity Type:

Construction/reconstruction of water/sewer lines or systems

Project Number:

0006

Projected Start Date:

11/19/2019

Project Draw Block by HUD:

Not Blocked

Activity Draw Block by HUD:

Not Blocked

Block Drawdown By Grantee:

Not Blocked

National Objective:

Low/Mod: Benefit to low- and moderate-income persons/families

Activity Status:

Under Way

Project Title:

Local Infrastructure Program

Projected End Date:

11/30/2022

Project Draw Block Date by HUD:

08/18/2024 by Denise Hall

Activity Draw Block Date by HUD:

08/18/2024 by Denise Hall

Total Budget:

Grant Number Total Budget Most Impacted and Distressed Budget

B-17-DM-48-0001 \$ 101,790.00 \$ 101,790.00

B-18-DP-48-0001 \$ 0.00 \$ 0.00

<u>Total:</u> **\$ 101,790.00 \$ 101,790.00**

Other Funds: \$ 0.00

Total: \$ 101,790.00

Benefit Report Type:

Area Benefit (Census)

Ancillary Activities

None

Proposed Beneficiaries Total Low Mod Low/Mod%

of Persons 854 651 76.23

Proposed Accomplishments
of public facilities

2

LMI%: 57.18



Responsible OrganizationOrganization TypeProposed BudgetMathis, City ofLocal Government\$ 101,790.00

Location Description:

Installation shall take place in the City of Mathis at Campbell Lift Station and Lee Lift Station.

Activity Description:

The City of Mathis shall install 2 emergency generators and complete associated appurtenances. These activities will meet low to moderate income national objective.

Environmental Assessment: UNDERWAY

Environmental Reviews: None

Activity Attributes: None



Grantee Activity Number: INF_HMID_LMI_20-065-026-

C093 SantaFe F&D

Activity Title: Flood and Drainage Facilities

Activity Type:

Rehabilitation/reconstruction of a public improvement

Project Number:

0006

Projected Start Date:

11/11/2019

Project Draw Block by HUD:

Not Blocked

Activity Draw Block by HUD:

Not Blocked

Block Drawdown By Grantee:

Not Blocked

National Objective:

Low/Mod: Benefit to low- and moderate-income persons/families

Activity Status:

Under Way

Project Title:

Local Infrastructure Program

Projected End Date:

01/31/2024

Project Draw Block Date by HUD:

08/18/2024 by Denise Hall

Activity Draw Block Date by HUD:

08/18/2024 by Denise Hall

Total Budget:

Grant Number Total Budget Most Impacted and Distressed Budget

B-17-DM-48-0001 \$ 139,637.00 \$ 139,637.00

B-18-DP-48-0001 \$ 0.00 \$ 0.00

<u>Total:</u> **\$ 139,637.00 \$ 139,637.00**

Other Funds: \$ 0.00

Total: \$ 139,637.00

Benefit Report Type:

Area Benefit (Census)

Ancillary Activities

None

Proposed BeneficiariesTotalLowModLow/Mod%# of Persons32917653,50

Proposed Accomplishments Total

of Elevated Structures

of Linear feet of Public Improvement 5365



Responsible Organization Organization Type Proposed Budget

Santa Fe Unknown \$ 139,637.00

Location Description:

Construction shall take place in the City of Santa Fe at 21st Street Site 1, 25th Street Site 2 and Outfall Ditch Upgrade Site 3.

Activity Description:

The City of Santa Fe shall replace storm sewer culverts, regrade roadside ditches, install outfall ditches with associated pavement repair, and complete associated appurtenances. These activities will meet low to moderate income national objective.

Environmental Assessment: UNDERWAY

Environmental Reviews: None

Activity Attributes: None



Grantee Activity Number: INF_HMID_LMI_20-065-026-C093_SantaFe_SI

Activity Title: Street Improvements

Activity Type:

Construction/reconstruction of streets

Project Number:

0006

Projected Start Date:

11/11/2019

Project Draw Block by HUD:

Not Blocked

Activity Draw Block by HUD:

Not Blocked

Block Drawdown By Grantee:

Not Blocked

National Objective:

Low/Mod: Benefit to low- and moderate-income persons/families

Activity Status:

Under Way

Project Title:

Local Infrastructure Program

Projected End Date:

01/31/2024

Project Draw Block Date by HUD:

08/18/2024 by Denise Hall

Activity Draw Block Date by HUD:

08/18/2024 by Denise Hall

Total Budget:

Grant Number Total Budget Most Impacted and Distressed Budget

B-17-DM-48-0001 \$ 1,250,989.00 \$ 1,250,989.00

B-18-DP-48-0001 \$ 0.00 \$ 0.00

Total: \$ 1,250,989.00 \$ 1,250,989.00

Other Funds: \$ 0.00

Total: \$ 1,250,989.00

Benefit Report Type:

Area Benefit (Census)

Ancillary Activities

None

Proposed Beneficiaries Total Low Mod Low/Mod%

of Persons 329 176 53.50

Proposed Accomplishments

of Linear feet of Public Improvement

12281

LMI%: 13.75



Responsible OrganizationOrganization TypeProposed BudgetSanta FeUnknown\$ 1,250,989.00

Location Description:

Construction shall take place in the City of Santa Fe at 21st Street Site 1, 22nd Street Site 2, 23rd Street Site 3, 24th Street Site 4, 25th Street Site 5, Avenue I Site 6, Avenue G-1/2 Site 6 and Avenue F Site 8.

Activity Description:

The City of Santa Fe shall repair and reconstruct the driving surface, sub-grade, and road base by milling, applying asphalt, and striping of several streets with incidental repairs to roadside ditches located on the east side of the city and complete all associated appurtenances. These activities will meet low to moderate income national objective.

Environmental Assessment	: UNDERWAY		
Environmental Reviews:	None		
Activity Attributes:	None		
Activity Supporting Documents:		None	



Grantee Activity Number: INF_HMID_LMI_20-065-027-C092_Nome

Activity Title: Street Improvements

Activity Type:

Construction/reconstruction of streets

Project Number:

0006

Projected Start Date:

11/14/2019

Project Draw Block by HUD:

Not Blocked

Activity Draw Block by HUD:

Not Blocked

Block Drawdown By Grantee:

Not Blocked

National Objective:

Low/Mod: Benefit to low- and moderate-income persons/families

Activity Status:

Under Way

Project Title:

Local Infrastructure Program

Projected End Date:

11/30/2022

Project Draw Block Date by HUD:

08/18/2024 by Denise Hall

Activity Draw Block Date by HUD:

08/18/2024 by Denise Hall

Total Budget:

Grant Number Total Budget Most Impacted and Distressed Budget

B-17-DM-48-0001 \$ 429,350.49 \$ 429,350.49

B-18-DP-48-0001 \$ 0.00 \$ 0.00

<u>Total:</u> **\$429,350.49 \$429,350.49**

Other Funds: \$ 0.00

Total: \$ 429,350.49

Benefit Report Type:

Area Benefit (Census)

Ancillary Activities

None

Proposed Beneficiaries Total Low Mod Low/Mod%

of Persons 63 45 71.43

Proposed Accomplishments

of Linear feet of Public Improvement

6620

LMI%: 26.88



Responsible Organization Organization Type Proposed Budget

Nome Local Government \$ 429,350.49

Location Description:

Construction shall take place in the City of Nome at 3rd Street, Alabama Street, 4th Street and Carolina Street.

Activity Description:

The City of Nome shall repair and reconstruct the driving surface, sub-grade, and road base by milling, applying 2¿ Hot Mix Asphalt Concrete, striping of several streets with incidental repairs, and completing associated appurtenances. These activities will meet low to moderate income national objective.

Environmental Assessment: UNDERWAY

Environmental Reviews: None

Activity Attributes: None



Grantee Activity Number: INF_HMID_LMI_20-065-028-

C091 FayetteCounty

Activity Title: Water Facilities

Activity Type:

Construction/reconstruction of water/sewer lines or systems

Project Number:

0006

Projected Start Date:

12/11/2019

Project Draw Block by HUD:

Not Blocked

Activity Draw Block by HUD:

Not Blocked

Block Drawdown By Grantee:

Not Blocked

National Objective:

Low/Mod: Benefit to low- and moderate-income persons/families

Activity Status:

Under Way

Project Title:

Local Infrastructure Program

Projected End Date:

03/31/2023

Project Draw Block Date by HUD:

08/18/2024 by Denise Hall

Activity Draw Block Date by HUD:

08/18/2024 by Denise Hall

Total Budget:

Grant Number Total Budget Most Impacted and Distressed Budget

B-17-DM-48-0001 \$ 931,846.13 \$ 931,846.13

B-18-DP-48-0001 \$ 0.00 \$ 0.00

<u>Total:</u> **\$ 931,846.13 \$ 931,846.13**

Other Funds: \$ 0.00

Total: \$ 931,846.13

Benefit Report Type:

Area Benefit (Census)

Ancillary Activities

None

Proposed Beneficiaries

Total Low Mod Low/Mod%
of Persons

885
640
72.32

Proposed Accomplishments Total

Activity funds eligible for DREF (Ike Only)

of Linear miles of Public Improvement



# of Linear feet of Public Improvement	4575
# of public facilities	9
LMI%:	66.06

Responsible Organization Organization Type Proposed Budget

Fayette, County of Local Government \$ 931,846.13

Location Description:

Construction will take place in Fayette County at W. Northline Street and Fire Hydrant, N. Main Street and Fire Hydrant and W. Colorado and Fire Hydrant.

Activity Description:

Fayette County shall install water distribution lines, bore and case, gate valves, hydrants, utility relocation and reconnections and complete associated appurtenances. These activities will meet low to moderate income national objective.

Environmental Assessment: UNDERWAY

Environmental Reviews: None

Activity Attributes: None



Grantee Activity Number: INF_HMID_LMI_20-065-029-C096_Dickinson

Activity Title: Flood and Drainage Facilities

Activity Type:

Rehabilitation/reconstruction of a public improvement

Project Number:

0006

Projected Start Date:

11/19/2019

Project Draw Block by HUD:

Not Blocked

Activity Draw Block by HUD:

Not Blocked

Block Drawdown By Grantee:

Not Blocked

National Objective:

Low/Mod: Benefit to low- and moderate-income persons/families

Activity Status:

Under Way

Project Title:

Local Infrastructure Program

Projected End Date:

08/31/2024

Project Draw Block Date by HUD:

08/18/2024 by Denise Hall

Activity Draw Block Date by HUD:

08/18/2024 by Denise Hall

Total Budget:

Grant Number Total Budget Most Impacted and Distressed Budget

B-17-DM-48-0001 \$ 7,606,409.00 \$ 7,606,409.00

B-18-DP-48-0001 \$ 0.00 \$ 0.00

Total: \$7,606,409.00 \$7,606,409.00

Other Funds: \$ 0.00

Total: \$ 7,606,409.00

Benefit Report Type:

Area Benefit (Census)

Ancillary Activities

None

Proposed Beneficiaries Total Low Mod Low/Mod%

of Persons 11550 6050 52.38

Proposed Accomplishments Total

of Targeted Section 3 Labor Hours

of Section 3 Labor Hours

of Total Labor Hours



of Elevated Structures

Activity funds eligible for DREF (Ike Only)

of cable feet of public utility

of Linear miles of Public Improvement

of Linear feet of Public Improvement 20900

LMI%: 53.64

Proposed budgets for organizations carrying out Activity:

Dickinson Unknown \$7,606,409.00

Location Description:

Construction shall take place in the City of Dickinson at the Tributary to Gum Bayou Widening and Nicholstone Drainage Improvements

Activity Description:

The City of Dickinson shall increase conveyance and storage capacity, excavate a new channel crosssection, replace storm sewer culverts, and complete associated appurtenances for Tributary to Gum Bayou. Subrecipient shall provide improved surface transportation and roadside drainage by clearing roadside ditches, installing culverts with associated pavement repair, and completing associated appurtenances. These activities will meet low to moderate income national objective.

Environmental Assessment: UNDERWAY

Environmental Reviews: None

Activity Attributes: None



Grantee Activity Number: INF_HMID_LMI_20-065-031-C101_Jasper

Activity Title: Flood and Drainage Facilities

Activity Type:

Rehabilitation/reconstruction of a public improvement

Project Number:

0006

Projected Start Date:

11/26/2019

Project Draw Block by HUD:

Not Blocked

Activity Draw Block by HUD:

Not Blocked

Block Drawdown By Grantee:

Not Blocked

National Objective:

Low/Mod: Benefit to low- and moderate-income persons/families

Activity Status:

Under Way

Project Title:

Local Infrastructure Program

Projected End Date:

11/30/2022

Project Draw Block Date by HUD:

08/18/2024 by Denise Hall

Activity Draw Block Date by HUD:

08/18/2024 by Denise Hall

Total Budget:

Grant Number Total Budget Most Impacted and Distressed Budget

B-17-DM-48-0001 \$ 175,194.00 \$ 175,194.00

B-18-DP-48-0001 \$ 0.00 \$ 0.00

<u>Total:</u> **\$ 175,194.00 \$ 175,194.00**

Other Funds: \$ 0.00

Total: \$ 175,194.00

Benefit Report Type:

Area Benefit (Census)

Ancillary Activities

None

Proposed Beneficiaries Total Low Mod Low/Mod%

of Persons 7440 4305 57.86

Proposed Accomplishments Total

of Elevated Structures

of Linear feet of Public Improvement 1200

LMI%: 46.35



Responsible OrganizationOrganization TypeProposed BudgetJasperUnknown\$ 175,194.00

Location Description:

Construction shall take place in the City of Jasper at Sandy Creek.

Activity Description:

The City of Jasper shall replace storm sewer culverts, regrade roadside ditches, install outfall ditches with associated pavement repair, and complete associated appurtenances. These activities will meet low to moderate income national objective.

Environmental Assessment: UNDERWAY

Environmental Reviews: None

Activity Attributes: None



Grantee Activity Number: INF_HMID_LMI_20-065-034-

C113 Pinehurst SF

Activity Title: Sewer Facilities

Activity Type:

Construction/reconstruction of water/sewer lines or systems

Project Number:

0006

Projected Start Date:

01/27/2020

Project Draw Block by HUD:

Not Blocked

Activity Draw Block by HUD:

Not Blocked

Block Drawdown By Grantee:

Not Blocked

National Objective:

Low/Mod: Benefit to low- and moderate-income persons/families

Activity Status:

Under Way

Project Title:

Local Infrastructure Program

Projected End Date:

04/30/2024

Project Draw Block Date by HUD:

08/18/2024 by Denise Hall

Activity Draw Block Date by HUD:

08/18/2024 by Denise Hall

Total Budget:

Grant Number Total Budget Most Impacted and Distressed Budget

B-17-DM-48-0001 \$ 3,934,542.45 \$ 3,934,542.45

B-18-DP-48-0001 \$ 0.00 \$ 0.00

<u>Total:</u> \$ 3,934,542.45 \$ 3,934,542.45

Other Funds: \$ 0.00

Total: \$ 3,934,542.45

Benefit Report Type:

Area Benefit (Survey)

Ancillary Activities

None

Proposed BeneficiariesTotalLowModLow/Mod%# of Persons2453192778.56

Proposed AccomplishmentsTotal# of Linear feet of Public Improvement20294# of public facilities71



Responsible Organization

Organization Type

Proposed Budget

Pinehurst Unknown \$ 3,934,542.45

Location Description:

Construction shall take place in the City of Pinehurst at City Wastewater Treatment Plant, Site #1 West Park Avenue, Site #2 Pin Oak Drive, Site #3 Pin Oak Circle, Site #4 30th Street, Site #5 Lancelot Street, Site #6 Camelot Street, Site #7 Old Castle Lane, Site #8 King Arthur Court, Site #9 East Martin Street, Site #10 South of Bayou Bend Drive, Site #11 Bayou Bend Drive, Site #12 South of Somerset Street, Site #13 Somerset Street, Site #14 Enchanted Oaks Street, Site #15 Dal Sasso Drive, Site #16 MacArthur Drive, Site #17 East Harding Circle, Site #18 Elma Ave., Site #19 Between Elma Ave. and East Harding Circle, Site #20 33rd Street, Site #21 Redbird Street, Site #22 Camelot Street, Site #23 Camelot Street, Site #24 King Arthur Court, Site #25 East Martin Street and Project Wide Manhole Rehabilitation - 3461 Nightingale Street.

Activity Description:

The City of Pinehurst shall replace blowers and valves and relocate the electrical controls at the wastewater treatment plant, remove and replace existing manholes, install new manholes, replace sewer collection lines, and complete associated appurtenances. These activities will meet low to moderate income national objective.

Environmental Assessment: UNDERWAY

Environmental Reviews: None

Activity Attributes: None

Activity Supporting Documents:

Document Pinehurst Survey Summary.pdf



Grantee Activity Number: INF_HMID_LMI_20-065-034-C113_Pinehurst_SI

Activity Title: Street Improvements

Activity Type:

Construction/reconstruction of streets

Project Number:

0006

Projected Start Date:

01/27/2020

Project Draw Block by HUD:

Not Blocked

Activity Draw Block by HUD:

Not Blocked

Block Drawdown By Grantee:

Not Blocked

National Objective:

Low/Mod: Benefit to low- and moderate-income persons/families

Activity Status:

Under Way

Project Title:

Local Infrastructure Program

Projected End Date:

04/30/2024

Project Draw Block Date by HUD:

08/18/2024 by Denise Hall

Activity Draw Block Date by HUD:

08/18/2024 by Denise Hall

Total Budget:

Grant Number Total Budget Most Impacted and Distressed Budget

B-17-DM-48-0001 \$ 2,958,753.91 \$ 2,958,753.91

B-18-DP-48-0001 \$ 0.00 \$ 0.00

<u>Total:</u> **\$ 2,958,753.91 \$ 2,958,753.91**

Other Funds: \$ 0.00

Total: \$ 2,958,753.91

Benefit Report Type:

Area Benefit (Census)

Ancillary Activities

None

Proposed Beneficiaries Total Low Mod Low/Mod%

of Persons 2453 1927 78.56

Proposed Accomplishments

of Linear feet of Public Improvement

42091

LMI%: 38.72



Responsible Organization

Organization Type

Proposed Budget

Pinehurst Unknown \$ 2,958,753.91

Location Description:

Construction shall take place in the City of Pinehurst at Site #1 Redbird Street, Site #2 Whippoorwill Street, Site #3 41st Street, Site #4 Peacock Street, Site #5 34th Street, Site #6 Pheasant Street, Site #7 34th Street, Site #8 33rd Street, Site #9 Somerset Street, Site #10 Shadow Wood Lane, Site #11 34th Street, Site #12 Enchanted Oaks Street, Site #13 Unnamed Street, Site #14 Concord Street, Site #15 Lexington Street, Site #16 Cardinal Street, Site #17 40th Street, Site #18 Sparrow Street, Site #19 Starling Street, Site #20 Swallow Street, Site #21 Redbird Street, Site #22 35th Street, Site #23 Warbler Street, Site #24 Raven Street, Site #25 Harding Circle, Site #26 33rd Street, Site #27 Elma Avenue, Site #28 Worley Lane, Site #29 Pheasant Street, Site #30 30th Street, Site #31 30th Street, Site #32 29th Street, Site #33 Bayou Bend Drive, Site #34 W. Park Avenue and Site #35 Lark Street.

Activity Description:

The City of Pinehurst shall repair and reconstruct the driving surface, sub-grade, and road; strip several streets with incidental repairs to roadside ditches located city-wide; and complete associated appurtenances. These activities will meet low to moderate income national objective.

moderate income national objective.			
Environmental Assessment:	UNDERWAY		
Environmental Reviews:	None		
Activity Attributes:	lone		
Activity Supporting Documents:		None	



Grantee Activity Number: INF_HMID_LMI_20-065-037-C118_Brookside

Activity Title: Street Improvements

Activity Type:

Construction/reconstruction of streets

Project Number:

0006

Projected Start Date:

11/25/2019

Project Draw Block by HUD:

Not Blocked

Activity Draw Block by HUD:

Not Blocked

Block Drawdown By Grantee:

Not Blocked

National Objective:

Low/Mod: Benefit to low- and moderate-income persons/families

Activity Status:

Under Way

Project Title:

Local Infrastructure Program

Projected End Date:

05/31/2024

Project Draw Block Date by HUD:

08/18/2024 by Denise Hall

Activity Draw Block Date by HUD:

08/18/2024 by Denise Hall

Total Budget:

Grant Number Total Budget Most Impacted and Distressed Budget

B-17-DM-48-0001 \$ 1,000,629.00 \$ 1,000,629.00

B-18-DP-48-0001 \$ 0.00 \$ 0.00

Total: \$1,000,629.00 \$1,000,629.00

Other Funds: \$ 0.00

Total: \$ 1,000,629.00

Benefit Report Type:

Area Benefit (Census)

Ancillary Activities

None

Proposed Beneficiaries Total Low Mod Low/Mod%

of Persons 265 163 61.51

Proposed Accomplishments Total

of Targeted Section 3 Labor Hours

of Section 3 Labor Hours

of Total Labor Hours



Activity funds eligible for DREF (Ike Only)

of Linear miles of Public Improvement

of Linear feet of Public Improvement 8960

LMI%:	54.0	7	
-------	------	---	--

Proposed budgets for organizations carrying out Activity:

Responsible Organization

Organization Type

Proposed Budget

CITY OF BROOKSIDE

Local Government

\$ 1,000,629.00

Location Description:

Construction shall take place in the City of Brookside at Woody Drive, Isla Street, Lila Street, and Ella Street.

Activity Description:

The City of Brookside shall repair and reconstruct the driving surface, sub-grade, and road base by milling, applying asphalt, and striping of several streets with incidental repairs to roadside ditches located city-wide and complete all associated appurtenances. These activities will meet low to moderate income national objective.

Environmental Assessment: UNDERWAY

Environmental Reviews: None

Activity Attributes: None



Grantee Activity Number: INF_HMID_LMI_20-065-039-C120_Groves_SI

Activity Title: Street Improvements

Activity Type:

Construction/reconstruction of streets

Project Number:

0006

Projected Start Date:

12/27/2019

Project Draw Block by HUD:

Not Blocked

Activity Draw Block by HUD:

Not Blocked

Block Drawdown By Grantee:

Not Blocked

National Objective:

Low/Mod: Benefit to low- and moderate-income persons/families

Activity Status:

Under Way

Project Title:

Local Infrastructure Program

Projected End Date:

01/31/2024

Project Draw Block Date by HUD:

08/18/2024 by Denise Hall

Activity Draw Block Date by HUD:

08/18/2024 by Denise Hall

Total Budget:

Grant Number Total Budget Most Impacted and Distressed Budget

B-17-DM-48-0001 \$850,792.59 \$850,792.59

B-18-DP-48-0001 \$ 0.00 \$ 0.00

<u>Total:</u> \$850,792.59 \$850,792.59

Other Funds: \$ 0.00

Total: \$850,792.59

Benefit Report Type:

Area Benefit (Census)

Ancillary Activities

None

Proposed Beneficiaries Total Low Mod Low/Mod%

of Persons 345 192 55.65

Proposed Accomplishments

of Linear feet of Public Improvement

6613

LMI%: 57.24



Responsible Organization Type Proposed Budget

Groves

Unknown \$850,792.59

Location Description:

Construction shall take place in the City of Groves at Pearl Street, Dave Street, East Drive, Curt Drive and Orange Acres.

Activity Description:

The City of Groves shall rework existing base, add additional flexible base, install two-course surface treatment, adjust water valve boxes and manhole tops, and complete all associated appurtenances. These activities will meet low to moderate income national objective.

Environmental Assessment: UNDERWAY

Environmental Reviews: None

Activity Attributes: None



Grantee Activity Number: INF_HMID_LMI_20-065-040-C121_Woodloch

Activity Title: Sewer Facilities

Activity Type:

Construction/reconstruction of water/sewer lines or systems

Project Number:

0006

Projected Start Date:

11/27/2019

Project Draw Block by HUD:

Not Blocked

Activity Draw Block by HUD:

Not Blocked

Block Drawdown By Grantee:

Not Blocked

National Objective:

Low/Mod: Benefit to low- and moderate-income persons/families

Activity Status:

Under Way

Project Title:

Local Infrastructure Program

Projected End Date:

06/30/2024

Project Draw Block Date by HUD:

08/18/2024 by Denise Hall

Activity Draw Block Date by HUD:

08/18/2024 by Denise Hall

Total Budget:

Grant Number Total Budget Most Impacted and Distressed Budget

B-17-DM-48-0001 \$ 251,083.00 \$ 251,083.00

B-18-DP-48-0001 \$ 0.00 \$ 0.00

<u>Total:</u> **\$ 251,083.00 \$ 251,083.00**

Other Funds: \$ 0.00

Total: \$ 251,083.00

Benefit Report Type:

Area Benefit (Census)

Ancillary Activities

None

Proposed Beneficiaries Total Low Mod Low/Mod%

of Persons 689 409 59.36

Proposed Accomplishments Total

of Targeted Section 3 Labor Hours

of Section 3 Labor Hours

of Total Labor Hours



Activity funds eligible for DREF (Ike Only)
of Linear miles of Public Improvement
of Linear feet of Public Improvement
of public facilities

2

Proposed budgets for organizations carrying out Activity:

Responsible OrganizationOrganization TypeProposed BudgetWoodlochLocal Government\$ 251,083.00

Location Description:

Construction shall take place in the Town of Woodloch at City Wastewater Treatment Plant and Lift Station.

Activity Description:

The Town of Woodloch shall raise the top of the wet well and controls for the treatment plant, install a new bar screen at the headworks, install a new standby generator, rehabilitate and repair on-site lift station, and complete associated appurtenances. These activities will meet low to moderate income national objective.

Environmental Assessment: UNDERWAY

Environmental Reviews: None

Activity Attributes: None



Grantee Activity Number: INF_HMID_LMI_20-065-042-

C128 Hitchcock F&D

Activity Title: Flood and Drainage Facilities

Activity Type:

Rehabilitation/reconstruction of a public improvement

Project Number:

0006

Projected Start Date:

12/08/2019

Project Draw Block by HUD:

Not Blocked

Activity Draw Block by HUD:

Not Blocked

Block Drawdown By Grantee:

Not Blocked

National Objective:

Low/Mod: Benefit to low- and moderate-income persons/families

Activity Status:

Under Way

Project Title:

Local Infrastructure Program

Projected End Date:

02/28/2024

Project Draw Block Date by HUD:

08/18/2024 by Denise Hall

Activity Draw Block Date by HUD:

08/18/2024 by Denise Hall

Total Budget:

Grant Number Total Budget Most Impacted and Distressed Budget

B-17-DM-48-0001 \$ 458,761.95 \$ 458,761.95

B-18-DP-48-0001 \$ 0.00 \$ 0.00

<u>Total:</u> **\$ 458,761.95 \$ 458,761.95**

Other Funds: \$ 0.00

Total: \$ 458,761.95

Benefit Report Type:

Area Benefit (Census)

Ancillary Activities

None

Proposed Beneficiaries Total Low Mod Low/Mod%

of Persons 7325 3990 54.47

Proposed Accomplishments Total

of Elevated Structures

of Linear feet of Public Improvement 4763



Hitchcock Unknown \$458,761.95

Location Description:

Construction shall take place in the City of Hitchcock at 2nd Street/redfish Drive Drainage Area and Hacker and Caldwell Outfall.

Activity Description:

The City of Hitchcock shall replace storm sewer culverts, regrade roadside ditches, install outfall ditches with associated pavement repair, and complete associated appurtenances. These activities will meet low to moderate income national objective.

Environmental Assessment: UNDERWAY

Environmental Reviews: None

Activity Attributes: None



Grantee Activity Number: INF_HMID_LMI_20-065-042-

C128 Hitchcock SF

Activity Title: Sewer Facilities

Activity Type:

Construction/reconstruction of water/sewer lines or systems

Project Number:

0006

Projected Start Date:

12/08/2019

Project Draw Block by HUD:

Not Blocked

Activity Draw Block by HUD:

Not Blocked

Block Drawdown By Grantee:

Not Blocked

National Objective:

Low/Mod: Benefit to low- and moderate-income persons/families

Activity Status:

Under Way

Project Title:

Local Infrastructure Program

Projected End Date:

02/28/2024

Project Draw Block Date by HUD:

08/18/2024 by Denise Hall

Activity Draw Block Date by HUD:

08/18/2024 by Denise Hall

Total Budget:

Grant Number Total Budget Most Impacted and Distressed Budget

B-17-DM-48-0001 \$ 1,005,282.05 \$ 1,005,282.05

B-18-DP-48-0001 \$ 0.00 \$ 0.00

<u>Total:</u> **\$ 1,005,282.05 \$ 1,005,282.05**

Other Funds: \$ 0.00

Total: \$ 1,005,282.05

Benefit Report Type:

Area Benefit (Census)

Ancillary Activities

None

Proposed Beneficiaries Total Low Mod Low/Mod%

of Persons 7325 3990 54.47

Proposed Accomplishments

of Linear feet of Public Improvement

7462

LMI%: 39.77



Responsible Organization

Organization Type

Proposed Budget

Hitchcock

Unknown

\$ 1,005,282.05

Location Description:

Construction shall take place in the City of Hitchcock at Schiro Road, Second Street, Blimp Base Blvd., Avenue D, Speaker Street, Alley between Speaker and Backstrom, Avenue E and 5th Street, 10' utility eastment between Mimosa Dr. & Sycamore Dr, 10' utility eastment between Sycamore

Dr. & Cedar Dr, 10' utility eastment between Cedar Dr. and Maple Dr, 10' utility eastment 265' south of Neville Rd. and 10' utility eastment 110' south of Oak Dr.

Activity Description:

The City of Hitchcock shall install sewer lines, rehabilitate existing brick manholes, replace pavement, and complete associated appurtenances. These activities will meet low to moderate income national objective.

Environmental Assessment	: UNDERWAY		
Environmental Reviews:	None		
Activity Attributes:	None		
Activity Supporting Documents:		None	



Grantee Activity Number: INF_HMID_LMI_20-065-043-C129_Liverpool

Activity Title: Street Improvements

Activity Type:

Construction/reconstruction of streets

Project Number:

0006

Projected Start Date:

12/08/2019

Project Draw Block by HUD:

Not Blocked

Activity Draw Block by HUD:

Not Blocked

Block Drawdown By Grantee:

Not Blocked

National Objective:

Low/Mod: Benefit to low- and moderate-income persons/families

Activity Status:

Under Way

Project Title:

Local Infrastructure Program

Projected End Date:

11/30/2022

Project Draw Block Date by HUD:

08/18/2024 by Denise Hall

Activity Draw Block Date by HUD:

08/18/2024 by Denise Hall

Total Budget:

Grant Number Total Budget Most Impacted and Distressed Budget

B-17-DM-48-0001 \$ 193,186.00 \$ 193,186.00

B-18-DP-48-0001 \$ 0.00 \$ 0.00

<u>Total:</u> **\$ 193,186.00 \$ 193,186.00**

Other Funds: \$ 0.00

Total: \$ 193,186.00

Benefit Report Type:

Area Benefit (Census)

Ancillary Activities

None

Proposed Beneficiaries Total Low Mod Low/Mod%

of Persons 21 16 76.19

Proposed Accomplishments Total

of Targeted Section 3 Labor Hours

of Section 3 Labor Hours

of Total Labor Hours



Activity funds eligible for DREF (Ike Only)

of Linear miles of Public Improvement

of Linear feet of Public Improvement 1676

LMI%:	61.62
-------	-------

Proposed budgets for organizations carrying out Activity:

Responsible Organization

Organization Type

Proposed Budget

Liverpool, city of

Local Government

\$ 193,186.00

Location Description:

Construction shall take place in the City of Liverpool at Avenue H.

Activity Description:

The City of Liverpool shall reconstruct and pave road, regrade and slope shoulders, and complete associated appurtenances. These activities will meet low to moderate income national objective.

Environmental Assessment: UNDERWAY

Environmental Reviews: None

Activity Attributes: None



Grantee Activity Number: INF_HMID_LMI_20-065-045-

C131 HolidayLakes

Activity Title: Flood and Drainage Facilities

Activity Type:

Rehabilitation/reconstruction of a public improvement

Project Number:

0006

Projected Start Date:

12/13/2019

Project Draw Block by HUD:

Not Blocked

Activity Draw Block by HUD:

Not Blocked

Block Drawdown By Grantee:

Not Blocked

National Objective:

Low/Mod: Benefit to low- and moderate-income persons/families

Activity Status:

Under Way

Project Title:

Local Infrastructure Program

Projected End Date:

11/30/2023

Project Draw Block Date by HUD:

08/18/2024 by Denise Hall

Activity Draw Block Date by HUD:

08/18/2024 by Denise Hall

Total Budget:

Grant Number Total Budget Most Impacted and Distressed Budget

B-17-DM-48-0001 \$ 599,008.00 \$ 599,008.00

B-18-DP-48-0001 \$ 0.00 \$ 0.00

<u>Total:</u> **\$ 599,008.00 \$ 599,008.00**

Other Funds: \$ 0.00

Total: \$ 599,008.00

Benefit Report Type:

Area Benefit (Census)

Ancillary Activities

None

Proposed BeneficiariesTotalLowModLow/Mod%# of Persons95082586.84

Proposed Accomplishments Total

of Elevated Structures

of Linear feet of Public Improvement 10975



LMI%:	68.95
-------	-------

Holiday Lake, Town of Local Government \$599,008.00

Location Description:

Construction shall take place in the Town of Holiday Lakes at Casey Lane, Aniak Drive and Duffy Lane.

Activity Description:

The Town of Holiday Lakes shall install drainage pipes, regrade drainage ditches, restore street pavement, and complete associated appurtenances. These activities will meet low to moderate income national objective.

Environmental Assessment: UNDERWAY

Environmental Reviews: None

Activity Attributes: None



Grantee Activity Number: INF_HMID_LMI_20-065-046-C138_Rosenberg

Activity Title: Sewer Facilities

Activity Type:

Construction/reconstruction of water/sewer lines or systems

Project Number:

0006

Projected Start Date:

01/23/2020

Project Draw Block by HUD:

Not Blocked

Activity Draw Block by HUD:

Not Blocked

Block Drawdown By Grantee:

Not Blocked

National Objective:

Low/Mod: Benefit to low- and moderate-income persons/families

Activity Status:

Under Way

Project Title:

Local Infrastructure Program

Projected End Date:

01/31/2023

Project Draw Block Date by HUD:

08/18/2024 by Denise Hall

Activity Draw Block Date by HUD:

08/18/2024 by Denise Hall

Total Budget:

Grant Number Total Budget Most Impacted and Distressed Budget

B-17-DM-48-0001 \$ 299,736.00 \$ 299,736.00

B-18-DP-48-0001 \$ 0.00 \$ 0.00

<u>Total:</u> **\$299,736.00 \$299,736.00**

Other Funds: \$ 0.00

Total: \$ 299,736.00

Benefit Report Type:

Area Benefit (Census)

Ancillary Activities

None

Proposed BeneficiariesTotalLowModLow/Mod%# of Persons504284.00

Proposed Accomplishments Total

of public facilities 2

LMI%: 72.41



Rosenberg Local Government \$ 299,736.00

Location Description:

Construction shall take place in the City of Rosenberg at Lift Station No. 9 - 2311 Ave B and Lift Station No. 10 - 1911 Ave A.

Activity Description:

The City of Rosenberg shall provide improvements to Lift Stations No. 9 and No. 10, which will include the installation of elevated platforms to house new electrical controls and components and the completion of associated appurtenances. These activities will meet low to moderate income national objective.

Environmental Assessment: UNDERWAY

Environmental Reviews: None

Activity Attributes: None



Grantee Activity Number: INF_HMID_LMI_20-065-049-C156_China

Activity Title: Street Improvements

Activity Type:

Construction/reconstruction of streets

Project Number:

0006

Projected Start Date:

12/20/2019

Project Draw Block by HUD:

Not Blocked

Activity Draw Block by HUD:

Not Blocked

Block Drawdown By Grantee:

Not Blocked

National Objective:

Low/Mod: Benefit to low- and moderate-income persons/families

Activity Status:

Under Way

Project Title:

Local Infrastructure Program

Projected End Date:

01/31/2023

Project Draw Block Date by HUD:

08/18/2024 by Denise Hall

Activity Draw Block Date by HUD:

08/18/2024 by Denise Hall

Total Budget:

Grant Number Total Budget Most Impacted and Distressed Budget

B-17-DM-48-0001 \$ 202,925.65 \$ 202,925.65

B-18-DP-48-0001 \$ 0.00 \$ 0.00

<u>Total:</u> **\$ 202,925.65 \$ 202,925.65**

Other Funds: \$ 0.00

Total: \$ 202,925.65

Benefit Report Type:

Area Benefit (Census)

Ancillary Activities

None

Proposed Beneficiaries Total Low Mod Low/Mod%

of Persons 67 41 61.19

Proposed Accomplishments

of Linear feet of Public Improvement

3213

LMI%: 28.75



Responsible Organization Organization Type Proposed Budget

 China
 Unknown
 \$ 202,925.65

Location Description:

Construction shall take place in the City of China at Dallas Street - Site #1 and Site #2, Avenue A and Avenue E.

Activity Description:

The City of China shall repair and reconstruct the driving surface, re-work base material, add additional flexible base, adjust water valve boxes and manhole tops, install surface treatment and striping of several streets, and complete all associated appurtenances. These activities will meet low to moderate income national objective.

Environmental Assessment: UNDERWAY

Environmental Reviews: None

Activity Attributes: None



Grantee Activity Number: INF_HMID_LMI_20-065-050-C158_Freeport

Activity Title: Sewer Facilities

Activity Type:

Construction/reconstruction of water/sewer lines or systems

Project Number:

0006

Projected Start Date:

02/14/2020

Project Draw Block by HUD:

Not Blocked

Activity Draw Block by HUD:

Not Blocked

Block Drawdown By Grantee:

Not Blocked

National Objective:

Low/Mod: Benefit to low- and moderate-income persons/families

Activity Status:

Under Way

Project Title:

Local Infrastructure Program

Projected End Date:

05/31/2023

Project Draw Block Date by HUD:

08/18/2024 by Denise Hall

Activity Draw Block Date by HUD:

08/18/2024 by Denise Hall

Total Budget:

Grant Number Total Budget Most Impacted and Distressed Budget

B-17-DM-48-0001 \$ 193,271.00 \$ 193,271.00

B-18-DP-48-0001 \$ 0.00 \$ 0.00

<u>Total:</u> **\$ 193,271.00 \$ 193,271.00**

Other Funds: \$ 0.00

Total: \$ 193,271.00

Benefit Report Type:

Area Benefit (Census)

Ancillary Activities

None

Proposed Beneficiaries Total Low Mod Low/Mod%

of Persons 12025 8080 67.19

Proposed Accomplishments Total

of public facilities 1

LMI%: 63.24



Responsible OrganizationOrganization TypeProposed BudgetFreeportLocal Government\$ 193,271.00

Location Description:

Construction shall take place in the City of Freeport at City's Main Wastewater Treatment Plant - 931 East Floodgate Road.

Activity Description:

Environmental Reviews:

The City of Freeport shall remove and demolish the existing Parkson Helisieve screen, install and set a new screen, and complete associated appurtenances. These activities will meet low to moderate income national objective.

Environmental Assessment: UNDERWAY

None

Activity Attributes: None



Grantee Activity Number: INF_HMID_LMI_20-065-054-C164_Fulton_F&D

Activity Title: Flood and Drainage Facilities

Activity Type:

Rehabilitation/reconstruction of a public improvement

Project Number:

0006

Projected Start Date:

01/27/2020

Project Draw Block by HUD:

Not Blocked

Activity Draw Block by HUD:

Not Blocked

Block Drawdown By Grantee:

Not Blocked

National Objective:

Low/Mod: Benefit to low- and moderate-income persons/families

Activity Status:

Under Way

Project Title:

Local Infrastructure Program

Projected End Date:

12/30/2024

Project Draw Block Date by HUD:

08/18/2024 by Denise Hall

Activity Draw Block Date by HUD:

08/18/2024 by Denise Hall

Total Budget:

Grant Number Total Budget Most Impacted and Distressed Budget

B-17-DM-48-0001 \$ 3,688,403.00 \$ 3,688,403.00

B-18-DP-48-0001 \$ 0.00 \$ 0.00

Total: \$3,688,403.00 \$3,688,403.00

Other Funds: \$ 0.00

Total: \$ 3,688,403.00

Benefit Report Type:

Area Benefit (Census)

Ancillary Activities

None

Proposed Beneficiaries Total Low Mod Low/Mod%

of Persons 1795 970 54.04

257

Proposed Accomplishments Total

of Targeted Section 3 Labor Hours

of Section 3 Labor Hours

of Total Labor Hours

of Elevated Structures

Activity funds eligible for DREF (Ike Only)

of cable feet of public utility

of Linear miles of Public Improvement

of Linear feet of Public Improvement 23086

LMI%: 42.93

Proposed budgets for organizations carrying out Activity:

Responsible OrganizationOrganization TypeProposed BudgetFultonUnknown\$ 3,688,403.00

Location Description:

Construction shall take place in the Town of Fulton at Chaparral Street, Mesquite Street, Myrtle Street, Lone Star Road, Prairie Road, Sandra Lane/Sandra Drive, Dehausa Street, and Railroad ROW.

Activity Description:

The Town of Fulton shall replace storm sewer culverts, regrade roadside ditches, install area inlets/outfalls, grade ditches with associated pavement repair, and complete associated appurtenances. These activities will meet low to moderate income national objective.

Environmental Assessment: UNDERWAY

Environmental Reviews: None

Activity Attributes: None



Grantee Activity Number: INF_HMID_LMI_20-065-054-C164_Fulton_SI

Activity Title: Street Improvements

Activity Type:

Construction/reconstruction of streets

Project Number:

0006

Projected Start Date:

04/13/2022

Project Draw Block by HUD:

Not Blocked

Activity Draw Block by HUD:

Not Blocked

Block Drawdown By Grantee:

Not Blocked

National Objective:

Low/Mod: Benefit to low- and moderate-income persons/families

Activity Status:

Under Way

Project Title:

Local Infrastructure Program

Projected End Date:

12/30/2024

Project Draw Block Date by HUD:

08/18/2024 by Denise Hall

Activity Draw Block Date by HUD:

08/18/2024 by Denise Hall

Total Budget:

Grant Number Total Budget Most Impacted and Distressed Budget

B-17-DM-48-0001 \$ 1,072,187.00 \$ 1,072,187.00

B-18-DP-48-0001 \$ 0.00 \$ 0.00

Total: \$1,072,187.00 \$1,072,187.00

Other Funds: \$ 0.00

Total: \$ 1,072,187.00

Benefit Report Type:

Area Benefit (Census)

Ancillary Activities

None

Proposed BeneficiariesTotalLowModLow/Mod%# of Persons179597054.04

Proposed Accomplishments
of Targeted Section 3 Labor Hours

1

of Section 3 Labor Hours
of Total Labor Hours



13924

LMI%: 54.04

Proposed budgets for organizations carrying out Activity:

Responsible Organization Organization Type Proposed Budget

Fulton Unknown \$1,072,187.00

Location Description:

Construction shall take place at the City of Fulton at Chaparral Street, Cactus Street, Laurel Street, Mesquite Street, Myrtle Street, and 9th-12th Street.

Activity Description:

The City of Fulton shall repair and reconstruct the driving surface, sub-grade, and road base by milling and cement treating existing base, applying asphalt, with incidental repairs to roadside ditches located city-wide and complete all associated appurtenances.

Environmental Assessment: UNDERWAY

Environmental Reviews: None

Activity Attributes

Subject to Section 3 Requirements: Yes



Grantee Activity Number: INF_HMID_LMI_20-065-055-C165_Victoria

Activity Title: Flood and Drainage Facilities

Activity Type:

Rehabilitation/reconstruction of a public improvement

Project Number:

0006

Projected Start Date:

01/21/2020

Project Draw Block by HUD:

Not Blocked

Activity Draw Block by HUD:

Not Blocked

Block Drawdown By Grantee:

Not Blocked

National Objective:

Low/Mod: Benefit to low- and moderate-income persons/families

Activity Status:

Under Way

Project Title:

Local Infrastructure Program

Projected End Date:

08/31/2025

Project Draw Block Date by HUD:

08/18/2024 by Denise Hall

Activity Draw Block Date by HUD:

08/18/2024 by Denise Hall

Total Budget:

Grant Number Total Budget Most Impacted and Distressed Budget

B-17-DM-48-0001 \$ 6,058,692.00 \$ 6,058,692.00

B-18-DP-48-0001 \$ 0.00 \$ 0.00

Total: \$6,058,692.00 \$6,058,692.00

Other Funds: \$ 0.00

Total: \$ 6,058,692.00

Benefit Report Type:

Area Benefit (Survey)

Ancillary Activities

None

Proposed Beneficiaries Total Low Mod Low/Mod%

of Persons 1071 739 69.00

Proposed Accomplishments Total

of Elevated Structures



Responsible Organization

Organization Type

Proposed Budget

Victoria, City of (INC)

Local Government

\$6,058,692.00

Location Description:

Construction shall take place in the City of Victoria at Flood Gate 1 - 4 and Pump Station 1 - 3.

Activity Description:

The City of Victoria shall replace flood gates; construct stormwater pumping stations with generators, pump station force main, storm sewer main, and pump station discharge; and complete associated appurtenances. These activities will meet low to moderate income national objective.

Environmental Assessment: UNDERWAY

Environmental Reviews: None

Activity Attributes: None

Activity Supporting Documents:

Document VictoriaSurvey.pdf



Grantee Activity Number: INF_HMID_LMI_20-065-057-C169_Refugio_F&D

Activity Title: Flood and Drainage Facilities

Activity Type:

Rehabilitation/reconstruction of a public improvement

Project Number:

0006

Projected Start Date:

01/21/2020

Project Draw Block by HUD:

Not Blocked

Activity Draw Block by HUD:

Not Blocked

Block Drawdown By Grantee:

Not Blocked

National Objective:

Low/Mod: Benefit to low- and moderate-income persons/families

Activity Status:

Under Way

Project Title:

Local Infrastructure Program

Projected End Date:

09/30/2024

Project Draw Block Date by HUD:

08/18/2024 by Denise Hall

Activity Draw Block Date by HUD:

08/18/2024 by Denise Hall

Total Budget:

Grant Number Total Budget Most Impacted and Distressed Budget

B-17-DM-48-0001 \$ 886,967.00 \$ 886,967.00

B-18-DP-48-0001 \$ 0.00 \$ 0.00

<u>Total:</u> \$886,967.00 \$886,967.00

Other Funds: \$ 0.00

Total: \$886,967.00

Benefit Report Type:

Area Benefit (Census)

Ancillary Activities

None

Proposed Beneficiaries Total Low Mod Low/Mod%

of Persons 2447 1272 51.98

Proposed Accomplishments Total

of Elevated Structures

of Linear feet of Public Improvement 33525

LMI%: 42.04



Responsible Organization

Organization Type

Proposed Budget

Refugio, Town of

Local Government

\$ 886,967.00

Location Description:

Construction shall take place in the Town of Refugio at Bayou Street, Oak Street, Mesquite Street, S. Bayou Street, Power Street, Second Street, Third Street, Swift Street, W. Ward Street, E. Commons Street, W. Vance Street, W. Houston Street, E. West Street/W. West Street.

Activity Description:

The Town of Refugio shall replace storm sewer culverts, regrade roadside ditches, install outfall ditches, replace damaged water and sewer lines, install associated pavement repair, and complete associated appurtenances. These activities will meet low to moderate income national objective.

·			
Environmental Assessment	: UNDERWAY		
Environmental Reviews:	None		
Activity Attributes:	None		
Activity Supporting Documents:		None	



Grantee Activity Number: INF_HMID_LMI_20-065-057-C169_Refugio_SF

Activity Title: Sewer Facilities

Activity Type:

Construction/reconstruction of water/sewer lines or systems

Project Number:

0006

Projected Start Date:

01/21/2020

Project Draw Block by HUD:

Not Blocked

Activity Draw Block by HUD:

Not Blocked

Block Drawdown By Grantee:

Not Blocked

National Objective:

Low/Mod: Benefit to low- and moderate-income persons/families

Activity Status:

Under Way

Project Title:

Local Infrastructure Program

Projected End Date:

09/30/2024

Project Draw Block Date by HUD:

08/18/2024 by Denise Hall

Activity Draw Block Date by HUD:

08/18/2024 by Denise Hall

Total Budget:

Grant Number Total Budget Most Impacted and Distressed Budget

B-17-DM-48-0001 \$ 1,498,315.00 \$ 1,498,315.00

B-18-DP-48-0001 \$ 0.00 \$ 0.00

Total: \$1,498,315.00 \$1,498,315.00

Other Funds: \$ 0.00

Total: \$ 1,498,315.00

Benefit Report Type:

Area Benefit (Census)

Ancillary Activities

None

Proposed Beneficiaries Total Low Mod Low/Mod%

of Persons 2447 1272 51.98

Proposed Accomplishments

of Linear feet of Public Improvement

33525

LMI%: 42.04



Responsible Organization

Organization Type

Proposed Budget

Refugio, Town of

Local Government

\$ 1,498,315.00

Location Description:

Construction shall take place in the Town of Refugio at Bayou Street, Oak Street, Mesquite Street, S. Bayou Street, Power Street, Second Street, Third Street, Swift Street, W. Ward Street, E. Commons Street, W. Vance Street, W. Houston Street, E. West Street/W. West Street.

Activity Description:

The Town of Refugio shall remove and replace damaged sanitary sewer lines, damaged clean-outs, and damaged manholes and complete associated appurtenances. These activities will meet low to moderate income national objective.

Environmental Assessment: UNDERWAY

Environmental Reviews: None

Activity Attributes: None



Grantee Activity Number: INF_HMID_LMI_20-065-057-C169_Refugio_SI

Activity Title: Street Improvements

Activity Type:

Construction/reconstruction of streets

Project Number:

0006

Projected Start Date:

01/21/2020

Project Draw Block by HUD:

Not Blocked

Activity Draw Block by HUD:

Not Blocked

Block Drawdown By Grantee:

Not Blocked

National Objective:

Low/Mod: Benefit to low- and moderate-income persons/families

Activity Status:

Under Way

Project Title:

Local Infrastructure Program

Projected End Date:

09/30/2024

Project Draw Block Date by HUD:

08/18/2024 by Denise Hall

Activity Draw Block Date by HUD:

08/18/2024 by Denise Hall

Total Budget:

Grant Number Total Budget Most Impacted and Distressed Budget

B-17-DM-48-0001 \$ 4,494,787.00 \$ 4,494,787.00

B-18-DP-48-0001 \$ 0.00 \$ 0.00

Total: \$4,494,787.00 \$4,494,787.00

Other Funds: \$ 0.00

Total: \$ 4,494,787.00

Benefit Report Type:

Area Benefit (Census)

Ancillary Activities

None

Proposed Beneficiaries Total Low Mod Low/Mod%

of Persons 2447 1272 51.98

Proposed Accomplishments

of Linear feet of Public Improvement

33525

LMI%: 42.04



Responsible Organization

Organization Type

Proposed Budget

Refugio, Town of

Local Government

\$ 4,494,787.00

Location Description:

Construction shall take place in the Town of Refugio at Bayou Street, Oak Street, Mesquite Street, S. Bayou Street, Power Street, Second Street, Third Street, Swift Street, W. Ward Street, E. Commons Street, W. Vance Street, W. Houston Street and E. West Street/W. West Street.

Activity Description:

The Town of Refugio shall repair and reconstruct the driving surface, sub-grade, and road base by milling, applying asphalt, and striping streets with incidental repairs to roadside ditches and shall complete associated appurtenances. These activities will meet low to moderate income national objective.

	,		
Environmental Assessment	: UNDERWAY		
Environmental Reviews:	None		
Activity Attributes:	None		
Activity Supporting Documents:		None	



Grantee Activity Number: INF_HMID_LMI_20-065-057-C169_Refugio_WF

Activity Title: Water Facilities

Activity Type:

Construction/reconstruction of water/sewer lines or systems

Project Number:

0006

Projected Start Date:

01/21/2020

Project Draw Block by HUD:

Not Blocked

Activity Draw Block by HUD:

Not Blocked

Block Drawdown By Grantee:

Not Blocked

National Objective:

Low/Mod: Benefit to low- and moderate-income persons/families

Activity Status:

Under Way

Project Title:

Local Infrastructure Program

Projected End Date:

09/30/2024

Project Draw Block Date by HUD:

08/18/2024 by Denise Hall

Activity Draw Block Date by HUD:

08/18/2024 by Denise Hall

Total Budget:

Grant Number Total Budget Most Impacted and Distressed Budget

B-17-DM-48-0001 \$ 1,539,043.00 \$ 1,539,043.00

B-18-DP-48-0001 \$ 0.00 \$ 0.00

Total: \$1,539,043.00 \$1,539,043.00

Other Funds: \$ 0.00

Total: \$ 1,539,043.00

Benefit Report Type:

Area Benefit (Census)

Ancillary Activities

None

Proposed Beneficiaries Total Low Mod Low/Mod%

of Persons 2447 1272 51.98

Proposed Accomplishments

of Linear feet of Public Improvement

33525

LMI%: 42.04



Responsible Organization

Organization Type

Proposed Budget

Refugio, Town of

Local Government

\$ 1,539,043.00

Location Description:

Construction shall take place in the Town of Refugio at Bayou Street, Oak Street, Mesquite Street, S. Bayou Street, Power Street, Second Street, Third Street, Swift Street, W. Ward Street, E. Commons Street, W. Vance Street, W. Houston Street, E. West Street/W. West Street.

Activity Description:

The Town of Refugio shall replace damaged water lines, connections, and fittings as required and complete associated appurtenances. These activities will meet low to moderate income national objective.

appurtenances. These activities will me	et low to moderate inco	ome national objective.	
Environmental Assessment	: UNDERWAY		
Environmental Reviews:	None		
Activity Attributes:	None		
Activity Supporting Documents:		None	



Grantee Activity Number: INF_HMID_LMI_20-065-060-C175_Alvin_PF

Activity Title: Public Facilities

Activity Type:

Rehabilitation/reconstruction of public facilities

Project Number:

0006

Projected Start Date:

01/29/2020

Project Draw Block by HUD:

Not Blocked

Activity Draw Block by HUD:

Not Blocked

Block Drawdown By Grantee:

Not Blocked

National Objective:

Low/Mod: Benefit to low- and moderate-income persons/families

Activity Status:

Under Way

Project Title:

Local Infrastructure Program

Projected End Date:

03/31/2024

Project Draw Block Date by HUD:

08/18/2024 by Denise Hall

Activity Draw Block Date by HUD:

08/18/2024 by Denise Hall

Total Budget:

Grant Number Total Budget Most Impacted and Distressed Budget

B-17-DM-48-0001 \$ 12,931.24 \$ 12,931.24

B-18-DP-48-0001 \$ 0.00 \$ 0.00

<u>Total:</u> **\$12,931.24 \$12,931.24**

Other Funds: \$ 0.00

Total: \$ 12,931.24

Benefit Report Type:

Area Benefit (Census)

Ancillary Activities

None

Proposed Beneficiaries Total Low Mod Low/Mod%

of Persons 0.0

Proposed Accomplishments Total

of Targeted Section 3 Labor Hours

of Section 3 Labor Hours

of Total Labor Hours



of Elevated Structures

of Non-business Organizations benefitting

of public facilities

LMI%: 40.	.04	
-----------	-----	--

Proposed budgets for organizations carrying out Activity:

Responsible Organization

Organization Type

Proposed Budget

Alvin, City of

Local Government

\$ 12,931.24

Location Description:

Construction was cancelled.

Activity Description:

During the course of the project, rising costs and material shortages restricted the City of Alvin's ability to carry out the project scope outlined by the initial contract. The city has decided that the project is therefore unable to be completed and the remaining funds have been reallocated into the city's sewer facilities project.

Environmental Assessment: UNDERWAY

Environmental Reviews: None

Activity Attributes: None



Grantee Activity Number: INF_HMID_LMI_20-065-060-C175_Alvin_SF

Activity Title: Sewer Facilities

Activity Type:

Construction/reconstruction of water/sewer lines or systems

Project Number:

0006

Projected Start Date:

01/29/2020

Project Draw Block by HUD:

Not Blocked

Activity Draw Block by HUD:

Not Blocked

Block Drawdown By Grantee:

Not Blocked

National Objective:

Low/Mod: Benefit to low- and moderate-income persons/families

Activity Status:

Under Way

Project Title:

Local Infrastructure Program

Projected End Date:

03/31/2024

Project Draw Block Date by HUD:

08/18/2024 by Denise Hall

Activity Draw Block Date by HUD:

08/18/2024 by Denise Hall

Total Budget:

Grant Number Total Budget Most Impacted and Distressed Budget

B-17-DM-48-0001 \$ 692,915.43 \$ 692,915.43

B-18-DP-48-0001 \$ 0.00 \$ 0.00

<u>Total:</u> \$ 692,915.43 \$ 692,915.43

Other Funds: \$ 0.00

Total: \$ 692,915.43

Benefit Report Type:

Area Benefit (Census)

Ancillary Activities

None

Proposed Beneficiaries Total Low Mod Low/Mod%

of Persons 25165 15030 59.73

Proposed Accomplishments Total

of public facilities 1

LMI%: 40.04



Responsible OrganizationOrganization TypeProposed BudgetAlvin, City ofLocal Government\$ 692,915.43

Location Description:

Construction shall take place in the City of Alvin at Wastewater Treatment Plant - 4328 County Rd. 160 Alvin, TX.

Activity Description:

The City of Alvin shall install a generator and concrete foundation and complete associated appurtenances. These activities will meet low to moderate income national objective.

Environmental Assessment: UNDERWAY

Environmental Reviews: None

Activity Attributes: None



Grantee Activity Number: INF_HMID_LMI_20-065-060-C175_Alvin_WF

Activity Title: Water Facilities

Activity Type:

Construction/reconstruction of water/sewer lines or systems

Project Number:

0006

Projected Start Date:

01/29/2020

Project Draw Block by HUD:

Not Blocked

Activity Draw Block by HUD:

Not Blocked

Block Drawdown By Grantee:

Not Blocked

National Objective:

Low/Mod: Benefit to low- and moderate-income persons/families

Activity Status:

Under Way

Project Title:

Local Infrastructure Program

Projected End Date:

03/31/2024

Project Draw Block Date by HUD:

08/18/2024 by Denise Hall

Activity Draw Block Date by HUD:

08/18/2024 by Denise Hall

Total Budget:

Grant Number Total Budget Most Impacted and Distressed Budget

B-17-DM-48-0001 \$ 307,380.33 \$ 307,380.33

B-18-DP-48-0001 \$ 0.00 \$ 0.00

<u>Total:</u> **\$ 307,380.33 \$ 307,380.33**

Other Funds: \$ 0.00

Total: \$ 307,380.33

Benefit Report Type:

Area Benefit (Census)

Ancillary Activities

None

Proposed Beneficiaries Total Low Mod Low/Mod%

of Persons 25165 15030 59.73

Proposed Accomplishments Total

of Targeted Section 3 Labor Hours

of Section 3 Labor Hours

of Total Labor Hours



Activity funds eligible for DREF (Ike Only)
of Linear miles of Public Improvement

of Linear feet of Public Improvement

of public facilities 1

LMI%: 40.04

Proposed budgets for organizations carrying out Activity:

Responsible Organization Organization Type Proposed Budget

Alvin, City of Local Government \$307,380.33

Location Description:

Construction shall take place in the City of Alvin at Water Well #8 - 380 Willis Street, Alvin, TX.

Activity Description:

The City of Alvin shall install generators and concrete foundations and complete associated appurtenances. These activities will meet low to moderate income national objective.

Environmental Assessment: UNDERWAY

Environmental Reviews: None

Activity Attributes: None



Grantee Activity Number: INF_HMID_LMI_20-065-061-

C176 WestColumbia

Activity Title: Sewer Facilities

Activity Type:

Construction/reconstruction of water/sewer lines or systems

Project Number:

0006

Projected Start Date:

02/21/2020

Project Draw Block by HUD:

Not Blocked

Activity Draw Block by HUD:

Not Blocked

Block Drawdown By Grantee:

Not Blocked

National Objective:

Low/Mod: Benefit to low- and moderate-income persons/families

Activity Status:

Under Way

Project Title:

Local Infrastructure Program

Projected End Date:

03/31/2023

Project Draw Block Date by HUD:

08/18/2024 by Denise Hall

Activity Draw Block Date by HUD:

08/18/2024 by Denise Hall

Total Budget:

Grant Number Total Budget Most Impacted and Distressed Budget

B-17-DM-48-0001 \$ 159,795.00 \$ 159,795.00

B-18-DP-48-0001 \$ 0.00 \$ 0.00

<u>Total:</u> **\$ 159,795.00 \$ 159,795.00**

Other Funds: \$ 0.00

Total: \$ 159,795.00

Benefit Report Type:

Area Benefit (Census)

Ancillary Activities

None

Proposed BeneficiariesTotalLowModLow/Mod%# of Persons3975245061.64

Proposed AccomplishmentsTotal# of Linear feet of Public Improvement715# of public facilities5



LMI%:	47.14
-------	-------

Responsible Organization Organization Type Proposed Budget

West Columbia Unknown \$159,795.00

Location Description:

Construction shall take place in the City of West Columbia at Lee Street - Mattson St. to 11th St and Humble Drive and Manhole Replacement Improvements - Lee Street.

Activity Description:

The City of West Columbia shall replace and install storm sewer pipe and sewer manholes and complete associated appurtenances. These activities will meet low to moderate income national objective.

Environmental Assessment: UNDERWAY

Environmental Reviews: None

Activity Attributes: None



Grantee Activity Number: INF_HMID_LMI_20-065-062-

C180_WallerCounty

Activity Title: Street Improvements

Activity Type:

Construction/reconstruction of streets

Project Number:

0006

Projected Start Date:

02/04/2020

Project Draw Block by HUD:

Not Blocked

Activity Draw Block by HUD:

Not Blocked

Block Drawdown By Grantee:

Not Blocked

National Objective:

Low/Mod: Benefit to low- and moderate-income persons/families

Activity Status:

Under Way

Project Title:

Local Infrastructure Program

Projected End Date:

03/31/2025

Project Draw Block Date by HUD:

08/18/2024 by Denise Hall

Activity Draw Block Date by HUD:

08/18/2024 by Denise Hall

Total Budget:

Grant Number Total Budget Most Impacted and Distressed Budget

B-17-DM-48-0001 \$ 4,037,724.00 \$ 1,828,698.00

B-18-DP-48-0001 \$ 0.00 \$ 0.00

<u>Total:</u> **\$4,037,724.00 \$1,828,698.00**

Other Funds: \$ 0.00

Total: \$ 4,037,724.00

Benefit Report Type:

Area Benefit (Census)

Ancillary Activities

None

Proposed Beneficiaries Total Low Mod Low/Mod%

of Persons 710 423 59.58

Proposed AccomplishmentsTotal# of Linear feet of Public Improvement55932

LMI%: 41.87



Responsible Organization

Organization Type

Proposed Budget

Waller County

Unknown

\$ 4,037,724.00

Location Description:

Construction shall take place in Waller County at Diemer Road and Laneview Road.

Activity Description:

Waller County shall repair and reconstruct the driving surface, sub-grade, and road base by milling, applying asphalt, and striping of several streets with incidental repairs to roadside ditches located area-wide and shall complete associated appurtenances. Subrecipient shall also reroute a section of Diemer Road with use of acquisition, excavation, road base, and asphalt and shall complete associated appurtenances. These activities will meet low to moderate income national objective.

Environmental Assessment: UNDERWAY

Environmental Reviews: None

Activity Attributes: None



Grantee Activity Number: INF_HMID_LMI_20-065-064-

C182 CalhounCounty F&D

Activity Title: Flood and Drainage Facilities

Activity Type:

Rehabilitation/reconstruction of a public improvement

Project Number:

0006

Projected Start Date:

01/20/2020

Project Draw Block by HUD:

Not Blocked

Activity Draw Block by HUD:

Not Blocked

Block Drawdown By Grantee:

Not Blocked

National Objective:

Low/Mod: Benefit to low- and moderate-income persons/families

Activity Status:

Under Way

Project Title:

Local Infrastructure Program

Projected End Date:

08/31/2024

Project Draw Block Date by HUD:

08/18/2024 by Denise Hall

Activity Draw Block Date by HUD:

08/18/2024 by Denise Hall

Total Budget:

Grant Number Total Budget Most Impacted and Distressed Budget

B-17-DM-48-0001 \$ 1,345,795.76 \$ 1,345,795.76

B-18-DP-48-0001 \$ 0.00 \$ 0.00

<u>Total:</u> **\$ 1,345,795.76 \$ 1,345,795.76**

Other Funds: \$ 0.00

Total: \$ 1,345,795.76

Benefit Report Type:

Area Benefit (Census)

Ancillary Activities

None

Proposed BeneficiariesTotalLowModLow/Mod%# of Persons2240126556.47

Proposed Accomplishments Total

of Elevated Structures

of Linear feet of Public Improvement 56875



LMI%: 43.47

Proposed budgets for organizations carrying out Activity:

Responsible Organization Organization Type Proposed Budget

CALHOUN COUNTY Local Government \$ 1,345,795.76

Location Description:

Construction shall take place in Calhoun County at the Alamo Beach Drainage Area 1 - 7.

Activity Description:

Calhoun County shall install storm sewer outfalls, culverts, and end treatments, excavate ditches, and complete associated appurtenances. These activities will meet low to moderate income national objective.

Environmental Assessment: UNDERWAY

Environmental Reviews: None

Activity Attributes: None



Grantee Activity Number: INF_HMID_LMI_20-065-064-

C182_CalhounCounty_PF

Activity Title: Public Facilities

Activity Type:

Rehabilitation/reconstruction of public facilities

Project Number:

0006

Projected Start Date:

01/20/2020

Project Draw Block by HUD:

Not Blocked

Activity Draw Block by HUD:

Not Blocked

Block Drawdown By Grantee:

Not Blocked

National Objective:

Low/Mod: Benefit to low- and moderate-income persons/families

Activity Status:

Under Way

Project Title:

Local Infrastructure Program

Projected End Date:

08/31/2024

Project Draw Block Date by HUD:

08/18/2024 by Denise Hall

Activity Draw Block Date by HUD:

08/18/2024 by Denise Hall

Total Budget:

Grant Number Total Budget Most Impacted and Distressed Budget

B-17-DM-48-0001 \$ 2,139,677.85 \$ 2,139,677.85

B-18-DP-48-0001 \$ 0.00 \$ 0.00

<u>Total:</u> **\$ 2,139,677.85 \$ 2,139,677.85**

Other Funds: \$ 0.00

Total: \$ 2,139,677.85

Benefit Report Type:

Area Benefit (Census)

Ancillary Activities

None

Proposed Beneficiaries Total Low Mod Low/Mod%

of Persons 6895 3530 51.20

Proposed Accomplishments Total

of Elevated Structures

of public facilities 2



Responsible Organization Organization Type Proposed Budget

CALHOUN COUNTY Local Government \$ 2,139,677.85

Location Description:

Construction shall take place in Calhoun County at the Magnolia Beach Fire Station and Little Chocolate Bay Park.

Activity Description:

Calhoun County shall demolish and dispose of the existing Magnolia Beach Fire Station, construct a new fire station and new ADA-compliant parking lot, install a generator, and complete associated appurtenances. And furnish and install covered picnic areas, new parking facilities, playground equipment, lighted ADA-compliant walking paths, a drinking fountain, landscaping and trees, and a road bridge and pedestrian bridge; rebuild a fishing pier; and complete associated appurtenances. These activities will meet low to moderate income national objective.

Environmental Assessment: UNDERWAY

Environmental Reviews: None

Activity Attributes: None



Grantee Activity Number: INF_HMID_LMI_20-065-066-C192_Robstown

Activity Title: Public Facilities

Activity Type:

Rehabilitation/reconstruction of public facilities

Project Number:

0006

Projected Start Date:

02/14/2020

Project Draw Block by HUD:

Not Blocked

Activity Draw Block by HUD:

Not Blocked

Block Drawdown By Grantee:

Not Blocked

National Objective:

Low/Mod: Benefit to low- and moderate-income persons/families

Activity Status:

Under Way

Project Title:

Local Infrastructure Program

Projected End Date:

02/28/2024

Project Draw Block Date by HUD:

08/18/2024 by Denise Hall

Activity Draw Block Date by HUD:

08/18/2024 by Denise Hall

Total Budget:

Grant Number Total Budget Most Impacted and Distressed Budget

B-17-DM-48-0001 \$ 100,000.00 \$ 100,000.00

B-18-DP-48-0001 \$ 0.00 \$ 0.00

Total: **\$ 100,000.00 \$ 100,000.00**

Other Funds: \$ 0.00

Total: \$ 100,000.00

Benefit Report Type:

Area Benefit (Census)

Ancillary Activities

None

Proposed Beneficiaries Total Low Mod Low/Mod%

Total

of Persons 11515 6645 57.71

Proposed Accomplishments

of Targeted Section 3 Labor Hours

of Section 3 Labor Hours

of Total Labor Hours

285



of Elevated Structures

of Non-business Organizations benefitting

of public facilities 1

LMI%:	55.64
-------	-------

Proposed budgets for organizations carrying out Activity:

Responsible Organization

Organization Type

Proposed Budget

Robstown, City of

Local Government

\$ 100,000.00

Location Description:

Construction shall take place in the City of Robstown at the Police Department.

Activity Description:

The City of Robstown shall install one (1) generator and complete associated appurtenances. These activities will meet low to moderate income national objective.

Environmental Assessment: UNDERWAY

Environmental Reviews: None

Activity Attributes: None



Grantee Activity Number: INF_HMID_LMI_20-065-068-C194_Bayside

Activity Title: Street Improvements

Activity Type:

Construction/reconstruction of streets

Project Number:

0006

Projected Start Date:

01/23/2020

Project Draw Block by HUD:

Not Blocked

Activity Draw Block by HUD:

Not Blocked

Block Drawdown By Grantee:

Not Blocked

National Objective:

Low/Mod: Benefit to low- and moderate-income persons/families

Activity Status:

Under Way

Project Title:

Local Infrastructure Program

Projected End Date:

04/30/2024

Project Draw Block Date by HUD:

08/18/2024 by Denise Hall

Activity Draw Block Date by HUD:

08/18/2024 by Denise Hall

Total Budget:

Grant Number Total Budget Most Impacted and Distressed Budget

B-17-DM-48-0001 \$ 720,132.00 \$ 720,132.00

B-18-DP-48-0001 \$ 0.00 \$ 0.00

<u>Total:</u> **\$720,132.00 \$720,132.00**

Other Funds: \$ 0.00

Total: \$ 720,132.00

Benefit Report Type:

Area Benefit (Census)

Ancillary Activities

None

Proposed Beneficiaries Total Low Mod Low/Mod%

of Persons 265 139 52.45

Proposed Accomplishments Total

of Targeted Section 3 Labor Hours

of Section 3 Labor Hours

of Total Labor Hours





Activity funds eligible for DREF (Ike Only)
of Linear miles of Public Improvement

of Linear feet of Public Improvement

LMI%: 24.41

18762

Proposed budgets for organizations carrying out Activity:

Responsible Organization Organization Type Proposed Budget

Bayside Unknown \$ 720,132.00

Location Description:

Construction shall take place in the Town of Bayside at Division Street, West First Street, Spoonbill Dr., Third Street, East First Street, First St., Third St., Second St. from Spoonbill Dr. to Mitchel Dr., and Second St. from Mitchell Dr. to Park St.

Activity Description:

The Town of Bayside shall repair and reconstruct the driving surface, sub-grade, and road base by excavating; applying 4-inch limestone base, geogrid textile subgrade, and two-course asphalt surface; conducting incidental repairs to roadside ditches and culverts located city-wide; and completing all associated appurtenances. These activities will meet low to moderate income national objective.

Environmental Assessment: UNDERWAY

Environmental Reviews: None

Activity Attributes: None



Grantee Activity Number: INF_HMID_LMI_20-065-069-C195_Lumberton

Activity Title: Flood and Drainage Facilities

Activity Type:

Rehabilitation/reconstruction of a public improvement

Project Number:

0006

Projected Start Date:

01/21/2020

Project Draw Block by HUD:

Not Blocked

Activity Draw Block by HUD:

Not Blocked

Block Drawdown By Grantee:

Not Blocked

National Objective:

Low/Mod: Benefit to low- and moderate-income persons/families

Activity Status:

Under Way

Project Title:

Local Infrastructure Program

Projected End Date:

12/31/2023

Project Draw Block Date by HUD:

08/18/2024 by Denise Hall

Activity Draw Block Date by HUD:

08/18/2024 by Denise Hall

Total Budget:

Grant Number Total Budget Most Impacted and Distressed Budget

B-17-DM-48-0001 \$ 1,754,733.52 \$ 1,754,733.52

B-18-DP-48-0001 \$ 0.00 \$ 0.00

<u>Total:</u> **\$ 1,754,733.52 \$ 1,754,733.52**

Other Funds: \$ 0.00

Total: \$ 1,754,733.52

Benefit Report Type:

Area Benefit (Census)

Ancillary Activities

None

Proposed Beneficiaries Total Low Mod Low/Mod%

of Persons 1292 694 53.72

Proposed Accomplishments Total

of Elevated Structures

of Linear feet of Public Improvement 11980

LMI%: 27.6



Responsible Organization Type Proposed Budget

Lumberton Unknown

\$ 1,754,733.52

Location Description:

Construction shall take place in the City of Lumberton at Kent Street, Green Branch, Horn Road, Dan Road and Carolina Street.

Activity Description:

The City of Lumberton shall line the drainage ditch with concrete, reconstruct a detention pond levee, regrade the ditch to the original cross section along 3,800 linear feet of the detention pond, and complete associated appurtenances. These activities will meet low to moderate income national objective.

Environmental Assessment: UNDERWAY

Environmental Reviews: None

Activity Attributes: None



Grantee Activity Number: INF_HMID_LMI_20-065-070-C196_Woodsboro

Activity Title: Street Improvements

Activity Type:

Construction/reconstruction of streets

Project Number:

0006

Projected Start Date:

02/18/2020

Project Draw Block by HUD:

Not Blocked

Activity Draw Block by HUD:

Not Blocked

Block Drawdown By Grantee:

Not Blocked

National Objective:

Low/Mod: Benefit to low- and moderate-income persons/families

Activity Status:

Under Way

Project Title:

Local Infrastructure Program

Projected End Date:

10/30/2023

Project Draw Block Date by HUD:

08/18/2024 by Denise Hall

Activity Draw Block Date by HUD:

08/18/2024 by Denise Hall

Total Budget:

Grant Number Total Budget Most Impacted and Distressed Budget

B-17-DM-48-0001 \$ 1,246,217.00 \$ 1,246,217.00

B-18-DP-48-0001 \$ 0.00 \$ 0.00

<u>Total:</u> **\$ 1,246,217.00 \$ 1,246,217.00**

Other Funds: \$ 0.00

Total: \$ 1,246,217.00

Benefit Report Type:

Area Benefit (Census)

Ancillary Activities

None

Proposed Beneficiaries Total Low Mod Low/Mod%

of Persons 1396 826 59.17

Proposed Accomplishments

of Linear feet of Public Improvement

18200

LMI%: 40.56



Responsible Organization

Organization Type

Proposed Budget

Woodsboro, City of

Local Government

\$ 1,246,217.00

Location Description:

Construction shall take place in the Town of Woodsboro at Third Street (Ashby-Pugh), Fifth Street, Terminal Street, Third Street (Johnson-1360), Johnson Street, Arno Street, Driscoll Street, Davis Street, Julia Street and Magnolia Street.

Activity Description:

The Town of Woodsboro shall repair and reconstruct the driving surface, sub-grade, and road base by milling, installing new road base material, installing geogrid textile, and applying 1.5¿ HMAC pavement on several streets with associated ditch cleaning/regrading and incidental repairs to water and sewer lines and shall complete associated appurtenances. These activities will meet low to moderate income national objective.

activities will meet low to moderate income national objective.			
Environmental Assessment:	UNDERWAY		
Environmental Reviews:	None		
Activity Attributes:	one		
Activity Supporting Documents:	None		



Grantee Activity Number: INF_HMID_LMI_20-065-071-

C198 PortLavaca F&D

Activity Title: Flood and Drainage Facilities

Activity Type:

Rehabilitation/reconstruction of a public improvement

Project Number:

0006

Projected Start Date:

02/10/2020

Project Draw Block by HUD:

Not Blocked

Activity Draw Block by HUD:

Not Blocked

Block Drawdown By Grantee:

Not Blocked

National Objective:

Low/Mod: Benefit to low- and moderate-income persons/families

Activity Status:

Under Way

Project Title:

Local Infrastructure Program

Projected End Date:

04/30/2025

Project Draw Block Date by HUD:

08/18/2024 by Denise Hall

Activity Draw Block Date by HUD:

08/18/2024 by Denise Hall

Total Budget:

Grant Number Total Budget Most Impacted and Distressed Budget

B-17-DM-48-0001 \$ 2,176,194.83 \$ 2,176,194.83

B-18-DP-48-0001 \$ 0.00 \$ 0.00

<u>Total:</u> **\$ 2,176,194.83 \$ 2,176,194.83**

Other Funds: \$ 0.00

Total: \$ 2,176,194.83

Benefit Report Type:

Area Benefit (Census)

Ancillary Activities

None

Proposed Beneficiaries Total Low Mod Low/Mod%

of Persons 745 465 62.42

Proposed Accomplishments Total

of Targeted Section 3 Labor Hours

of Section 3 Labor Hours



of Total Labor Hours

of Elevated Structures

Activity funds eligible for DREF (Ike Only)

of cable feet of public utility

of Linear miles of Public Improvement

of Linear feet of Public Improvement

LMI%: 73.08

14900

Proposed budgets for organizations carrying out Activity:

Responsible OrganizationOrganization TypeProposed BudgetPort LavacaUnknown\$ 2,176,194.83

Location Description:

Construction shall take place in the City of Port Lavaca at East Chestnut Street, South Street, Benavides Street, Ann Street, Center Street, MLK Drive, West Alice Wilkens Street, Trinity Street, Nueces Street, San Antonio Street, Benavides Street, Ann Street, Center Street, MLK Drive, Lavaca Street, Juanita Street, Trinity Street, and Mulberry Street.

Activity Description:

The City of Port Lavaca shall install reinforced concrete pipe, box culverts, inlets, junction boxes, outfall structures, curbs, utility relocation, and drainage ditch improvements and shall complete associated appurtenances. These activities will meet low to moderate income national objective.

Environmental Assessment: UNDERWAY

Environmental Reviews: None

Activity Attributes: None



Grantee Activity Number: INF_HMID_LMI_20-065-071-

C198_PortLavaca_SI

Activity Title: Street Improvements

Activity Type:

Construction/reconstruction of streets

Project Number:

0006

Projected Start Date:

02/10/2020

Project Draw Block by HUD:

Not Blocked

Activity Draw Block by HUD:

Not Blocked

Block Drawdown By Grantee:

Not Blocked

National Objective:

Low/Mod: Benefit to low- and moderate-income persons/families

Activity Status:

Under Way

Project Title:

Local Infrastructure Program

Projected End Date:

04/30/2025

Project Draw Block Date by HUD:

08/18/2024 by Denise Hall

Activity Draw Block Date by HUD:

08/18/2024 by Denise Hall

Total Budget:

Grant Number Total Budget Most Impacted and Distressed Budget

B-17-DM-48-0001 \$ 2,938,095.17 \$ 2,938,095.17

B-18-DP-48-0001 \$ 0.00 \$ 0.00

<u>Total:</u> **\$ 2,938,095.17 \$ 2,938,095.17**

Other Funds: \$ 0.00

Total: \$ 2,938,095.17

Benefit Report Type:

Area Benefit (Census)

Ancillary Activities

None

Proposed BeneficiariesTotalLowModLow/Mod%# of Persons74546562.42

Proposed Accomplishments Total

of Targeted Section 3 Labor Hours

of Section 3 Labor Hours



of Total Labor Hours
Activity funds eligible for DREF (lke Only)

of Linear miles of Public Improvement

of Linear feet of Public Improvement 14180

LMI%: 73.08

Proposed budgets for organizations carrying out Activity:

Responsible OrganizationOrganization TypeProposed BudgetPort LavacaUnknown\$ 2,938,095.17

Location Description:

Construction shall take place in the City of Port Lavaca at East Chestnut Street, South Street, Benavides Street, Ann Street, Center Street, MLK Drive, West Alice Wilkens Street, Trinity Street, Nueces Street, San Antonio Street, Benavides Street, Ann Street, Center Street, MLK Drive, Lavaca Street, Juanita Street, Trinity Street, and Mulberry Street.

Activity Description:

The City of Port Lavaca shall repair and reconstruct the driving surface, sub-grade, and road base by milling, applying asphalt, and installing driveways and shall complete associated appurtenances. These activities will meet low to moderate income national objective.

Environmental Assessment: UNDERWAY

Environmental Reviews: None

Activity Attributes: None



Grantee Activity Number: INF_HMID_LMI_20-065-072-

C199_VillageofJonesCreek

Activity Title: Flood and Drainage Facilities

Activity Type:

Rehabilitation/reconstruction of a public improvement

Project Number:

0006

Projected Start Date:

02/27/2020

Project Draw Block by HUD:

Not Blocked

Activity Draw Block by HUD:

Not Blocked

Block Drawdown By Grantee:

Not Blocked

National Objective:

Low/Mod: Benefit to low- and moderate-income persons/families

Activity Status:

Under Way

Project Title:

Local Infrastructure Program

Projected End Date:

04/30/2023

Project Draw Block Date by HUD:

08/18/2024 by Denise Hall

Activity Draw Block Date by HUD:

08/18/2024 by Denise Hall

Total Budget:

Grant Number Total Budget Most Impacted and Distressed Budget

B-17-DM-48-0001 \$ 200,859.00 \$ 200,859.00

B-18-DP-48-0001 \$ 0.00 \$ 0.00

<u>Total:</u> **\$ 200,859.00 \$ 200,859.00**

Other Funds: \$ 0.00

Total: \$ 200,859.00

Benefit Report Type:

Area Benefit (Census)

Ancillary Activities

None

Proposed Beneficiaries

Total Low Mod Low/Mod%

of Persons

105

74

70.48

Proposed Accomplishments Total

of Elevated Structures

of Linear feet of Public Improvement 5625



Responsible Organization

Organization Type

Proposed Budget

Jones Creek, Village of

Local Government

\$ 200,859.00

Location Description:

Construction shall take place in the Village of Jones Creek at Stephen F. Austin Road and Frontier Lane.

Activity Description:

The Village of Jones Creek shall remove and replace deteriorated and/or undersized culverts, clean/regrade ditches, and complete associated appurtenances. These activities will meet low to moderate income national objective.

Environmental Assessment: UNDERWAY

Environmental Reviews: None

Activity Attributes: None



Grantee Activity Number: INF HMID LMI 20-065-073-C200 Kirbyville

Activity Title: Sewer Facilities

Activity Type:

Construction/reconstruction of water/sewer lines or systems

Project Number:

0006

Projected Start Date:

01/15/2020

Project Draw Block by HUD:

Not Blocked

Activity Draw Block by HUD:

Not Blocked

Block Drawdown By Grantee:

Not Blocked

National Objective:

Low/Mod: Benefit to low- and moderate-income persons/families

Activity Status:

Under Way

Project Title:

Local Infrastructure Program

Projected End Date:

02/28/2023

Project Draw Block Date by HUD:

08/18/2024 by Denise Hall

Activity Draw Block Date by HUD:

08/18/2024 by Denise Hall

Total Budget:

Grant Number Total Budget Most Impacted and Distressed Budget

B-17-DM-48-0001 \$ 103,492.00 \$ 103,492.00

B-18-DP-48-0001 \$ 0.00 \$ 0.00

Total: **\$ 103,492.00** \$ 103,492.00

Other Funds: \$ 0.00

Total: \$ 103,492.00

Benefit Report Type:

Area Benefit (Census)

Ancillary Activities

None

Proposed Beneficiaries Total Mod Low/Mod% Low

1

of Persons 2330 1505 64.59

Proposed Accomplishments Total # of public facilities

LMI%: 41.71



Responsible OrganizationOrganization TypeProposed BudgetKirbyvilleUnknown\$ 103,492.00

Location Description:

Construction shall take place in the City of Kirbyville at City Wastewater Treatment Plant - 304 S. Smith Street.

Activity Description:

The City of Kirbyville shall abandon the damaged main trunk line and the wet well; install new sewer main and manholes, manifold connections to sludge drying beds, and one sludge drying bed filter media; conduct pavement repairs; and complete associated appurtenances. These activities will meet low to moderate income national objective.

Environmental Assessment	UNDERWAY		
Environmental Reviews:	None		
Activity Attributes:	None		
Activity Supporting Documents:		None	



Grantee Activity Number: INF_HMID_LMI_20-065-077-C219_MissouriCity

Activity Title: Flood and Drainage Facilities

Activity Type:

Rehabilitation/reconstruction of a public improvement

Project Number:

0006

Projected Start Date:

02/18/2020

Project Draw Block by HUD:

Not Blocked

Activity Draw Block by HUD:

Not Blocked

Block Drawdown By Grantee:

Not Blocked

National Objective:

Low/Mod: Benefit to low- and moderate-income persons/families

Activity Status:

Under Way

Project Title:

Local Infrastructure Program

Projected End Date:

07/30/2024

Project Draw Block Date by HUD:

08/18/2024 by Denise Hall

Activity Draw Block Date by HUD:

08/18/2024 by Denise Hall

Total Budget:

Grant Number Total Budget Most Impacted and Distressed Budget

B-17-DM-48-0001 \$ 954,306.00 \$ 954,306.00

B-18-DP-48-0001 \$ 0.00 \$ 0.00

<u>Total:</u> \$ 954,306.00 \$ 954,306.00

Other Funds: \$ 0.00

Total: \$ 954,306.00

Benefit Report Type:

Area Benefit (Census)

Ancillary Activities

None

Proposed Beneficiaries Total Low Mod Low/Mod%

of Persons 4195 2055 48.99

Proposed Accomplishments Total

of Elevated Structures

of Linear feet of Public Improvement 6000

LMI%: 41.57



Responsible Organization

Organization Type

Proposed Budget

Missouri City

Local Government

\$ 954,306.00

Location Description:

Construction shall take place in the City of Missouri City at Cangelosi Ditch.

Activity Description:

The City of Missouri City shall widen the existing Cangelosi Ditch by extending it approximately 6,000 linear feet, widen the channel bottom width, raise the banks, and complete associated appurtenances. These activities will meet low to moderate income national objective.

Environmental Assessment: UNDERWAY

Environmental Reviews: None

Activity Attributes: None



Grantee Activity Number: INF_HMID_LMI_20-065-078-

C221_SanPatricioCounty

Activity Title: Flood and Drainage Facilities

Activity Type:

Rehabilitation/reconstruction of a public improvement

Project Number:

0006

Projected Start Date:

02/03/2020

Project Draw Block by HUD:

Not Blocked

Activity Draw Block by HUD:

Not Blocked

Block Drawdown By Grantee:

Not Blocked

National Objective:

Low/Mod: Benefit to low- and moderate-income persons/families

Activity Status:

Under Way

Project Title:

Local Infrastructure Program

Projected End Date:

12/31/2023

Project Draw Block Date by HUD:

08/18/2024 by Denise Hall

Activity Draw Block Date by HUD:

08/18/2024 by Denise Hall

Total Budget:

Grant Number Total Budget Most Impacted and Distressed Budget

B-17-DM-48-0001 \$ 2,039,235.00 \$ 2,039,235.00

B-18-DP-48-0001 \$ 0.00 \$ 0.00

<u>Total:</u> **\$ 2,039,235.00 \$ 2,039,235.00**

Other Funds: \$ 0.00

Total: \$ 2,039,235.00

Benefit Report Type:

Area Benefit (Census)

Ancillary Activities

None

Proposed Beneficiaries Total Low Mod Low/Mod%

of Persons 1870 1190 63.64

Proposed Accomplishments Total

of Targeted Section 3 Labor Hours

of Section 3 Labor Hours



of Total Labor Hours

of Elevated Structures

Activity funds eligible for DREF (Ike Only)

of cable feet of public utility

of Linear miles of Public Improvement

of Linear feet of Public Improvement

LMI%: 45.78

Proposed budgets for organizations carrying out Activity:

Responsible OrganizationOrganization TypeProposed BudgetSan Patricio CountyUnknown\$ 2,039,235.00

Location Description:

Construction shall take place in San Patricio County at Rancho Chico Site 1 5th St, Rancho Chico Site 2 Gonzalez St, Rancho Chico Site 3 Mary's St., Rancho Chico Site 4 Naranjo St., Rancho Chico Site 5 Villarreal St., Rancho Chico Site 6 Antonia St, Rancho Chico Site 7 Ricardo Ave, Rancho Chico Site 8 Esperanza St., Rancho Chico Site 9 Railroad Ave, Taft SW Site 1 Wilburn St., Taft SW Bravo St. Site 2, Taft SW Site 3 Bravo St., Taft SW Dolores St. Site 4, Taft SW Dolores St. Site 5, Taft SW Walnut St. Site 6, Taft SW Pecan St. Site 7, Taft SW Peach St. Site 8 and Taft SW Rubio St. Site 9.

Activity Description:

San Patricio County shall replace storm sewer culverts, regrade roadside ditches, install outfall ditches with associated pavement repair, and complete associated appurtenances. These activities will meet low to moderate income national objective.

Environmental Assessment: UNDERWAY

Environmental Reviews: None

Activity Attributes: None



Grantee Activity Number: INF_HMID_LMI_20-065-080-C233_Richwood

Activity Title: Sewer Facilities

Activity Type:

Construction/reconstruction of water/sewer lines or systems

Project Number:

0006

Projected Start Date:

02/20/2020

Project Draw Block by HUD:

Not Blocked

Activity Draw Block by HUD:

Not Blocked

Block Drawdown By Grantee:

Not Blocked

National Objective:

Low/Mod: Benefit to low- and moderate-income persons/families

Activity Status:

Under Way

Project Title:

Local Infrastructure Program

Projected End Date:

04/30/2023

Project Draw Block Date by HUD:

08/18/2024 by Denise Hall

Activity Draw Block Date by HUD:

08/18/2024 by Denise Hall

Total Budget:

Grant Number Total Budget Most Impacted and Distressed Budget

B-17-DM-48-0001 \$ 603,153.00 \$ 603,153.00

B-18-DP-48-0001 \$ 0.00 \$ 0.00

<u>Total:</u> \$ 603,153.00 \$ 603,153.00

Other Funds: \$ 0.00

Total: \$ 603,153.00

Benefit Report Type:

Area Benefit (Census)

Ancillary Activities

None

Proposed Beneficiaries Total Low Mod Low/Mod%

of Persons 95 68 71.58

Proposed Accomplishments

of Linear feet of Public Improvement

2816

LMI%: 30.79



Responsible Organization

Organization Type

Proposed Budget

Richwood, City of

Local Government

\$ 603,153.00

Location Description:

Construction shall take place in the City of Richwood at Easement off Briar Creek Dr. - 500 LF Southeast of Magnolia Ln. to manhole 135 LF Northwest, Easement Parallel to Briar Creek Dr. - End point of Site 1 to the manhole off Oyster Creek Dr., Quail Run Dr. - Oyster Creek Dr. to manhole 525 LF East, Easement off Quail Run Dr. - End point of Site 3 to 132 LF South, Easement parallel to Quail Run Dr. - Ending point of Site 4 to 275 LF East, Cypress Ct. - Cypress Dr. to 337 LF North and Cypress Ct. - Sycamore Dr. to 490 LF South.

Activity Description:

The City of Richwood shall replace sewer lines by pipe-bursting, manholes, and reconnections and complete associated

appurtenances. These activities will meet low to moderate income national objective.			
Environmental Assessment:	UNDERWAY		
Environmental Reviews:	None		
Activity Attributes:	lone		
Activity Supporting Documents:	١	None	



Grantee Activity Number: INF_HMID_LMI_20-065-081-C234_Wharton

Activity Title: Flood and Drainage Facilities

Activity Type:

Rehabilitation/reconstruction of a public improvement

Project Number:

0006

Projected Start Date:

02/26/2020

Project Draw Block by HUD:

Not Blocked

Activity Draw Block by HUD:

Not Blocked

Block Drawdown By Grantee:

Not Blocked

National Objective:

Low/Mod: Benefit to low- and moderate-income persons/families

Activity Status:

Under Way

Project Title:

Local Infrastructure Program

Projected End Date:

04/30/2025

Project Draw Block Date by HUD:

08/18/2024 by Denise Hall

Activity Draw Block Date by HUD:

08/18/2024 by Denise Hall

Total Budget:

Grant Number Total Budget Most Impacted and Distressed Budget

B-17-DM-48-0001 \$ 1,651,067.00 \$ 1,651,067.00

B-18-DP-48-0001 \$ 0.00 \$ 0.00

Total: \$ 1,651,067.00 \$ 1,651,067.00

Other Funds: \$ 0.00

Total: \$ 1,651,067.00

Benefit Report Type:

Area Benefit (Census)

Ancillary Activities

None

Proposed Beneficiaries Total Low Mod Low/Mod%

of Persons 1081 674 62.35

Proposed Accomplishments Total

of Elevated Structures

of Linear feet of Public Improvement 9777

LMI%: 51.91



Responsible Organization

Organization Type

Proposed Budget

Wharton

Local Government

\$ 1,651,067.00

Location Description:

Construction shall take place in the City of Wharton at SH 60, Armstrong Street, FM 102, SH 60, FM 102, N. Walnut Street, N. Bell Street and Speed Street.

Activity Description:

The City of Wharton shall replace storm sewer culverts, regrade roadside ditches, install outfall ditches with associated pavement repair, and complete associated appurtenances. These activities will meet low to moderate income national objective.

Environmental Assessment: UNDERWAY

Environmental Reviews: None

Activity Attributes: None



Grantee Activity Number: INF HMID LMI 20-065-082-

C235_PattonVillage

Activity Title: Street Improvements

Activity Type:

Construction/reconstruction of streets

Project Number:

0006

Projected Start Date:

02/10/2020

Project Draw Block by HUD:

Not Blocked

Activity Draw Block by HUD:

Not Blocked

Block Drawdown By Grantee:

Not Blocked

National Objective:

Low/Mod: Benefit to low- and moderate-income persons/families

Activity Status:

Under Way

Project Title:

Local Infrastructure Program

Projected End Date:

04/30/2024

Project Draw Block Date by HUD:

08/18/2024 by Denise Hall

Activity Draw Block Date by HUD:

08/18/2024 by Denise Hall

Total Budget:

Grant Number Total Budget Most Impacted and Distressed Budget

B-17-DM-48-0001 \$ 473,136.00 \$ 473,136.00

B-18-DP-48-0001 \$ 0.00 \$ 0.00

<u>Total:</u> **\$ 473,136.00 \$ 473,136.00**

Other Funds: \$ 0.00

Total: \$ 473,136.00

Benefit Report Type:

Area Benefit (Census)

Ancillary Activities

None

Proposed Beneficiaries Total Low Mod Low/Mod%

of Persons 1925 1365 70.91

Proposed Accomplishments Total

of Targeted Section 3 Labor Hours

of Section 3 Labor Hours



of Total Labor Hours
Activity funds eligible for DREF (Ike Only)
of Linear miles of Public Improvement

of Linear feet of Public Improvement

LMI%: 44.36

5758

Proposed budgets for organizations carrying out Activity:

Responsible Organization Organization Type Proposed Budget

Patton Village, City of Local Government \$473,136.00

Location Description:

Construction shall take place in the City of Patton Village at 1st Street, Twin Oaks Road, Nomie, Poole Street, and Smith Street.

Activity Description:

The City of Patton Village shall repair and reconstruct the driving surface, sub-grade, and road base by milling, applying asphalt, and striping of several streets with incidental repairs to roadside ditches located city-wide and shall complete all associated appurtenances. These activities will meet low to moderate income national objective.

Environmental Assessment: UNDERWAY

Environmental Reviews: None

Activity Attributes: None



Grantee Activity Number: INF_HMID_LMI_20-065-083-C236_TexasCity

Activity Title: Flood and Drainage Facilities

Activity Type:

Rehabilitation/reconstruction of a public improvement

Project Number:

0006

Projected Start Date:

02/05/2020

Project Draw Block by HUD:

Not Blocked

Activity Draw Block by HUD:

Not Blocked

Block Drawdown By Grantee:

Not Blocked

National Objective:

Low/Mod: Benefit to low- and moderate-income persons/families

Activity Status:

Under Way

Project Title:

Local Infrastructure Program

Projected End Date:

04/30/2023

Project Draw Block Date by HUD:

08/18/2024 by Denise Hall

Activity Draw Block Date by HUD:

08/18/2024 by Denise Hall

Total Budget:

Grant Number Total Budget Most Impacted and Distressed Budget

B-17-DM-48-0001 \$ 2,211,686.00 \$ 2,211,686.00

B-18-DP-48-0001 \$ 0.00 \$ 0.00

<u>Total:</u> **\$ 2,211,686.00 \$ 2,211,686.00**

Other Funds: \$ 0.00

Total: \$ 2,211,686.00

Benefit Report Type:

Area Benefit (Census)

Ancillary Activities

None

Proposed Beneficiaries Total Low Mod Low/Mod%

of Persons 108 69 63.89

Proposed Accomplishments Total

of Elevated Structures

of Linear feet of Public Improvement 2600

LMI%: 81.55



Texas City Unknown \$ 2,211,686.00

Location Description:

Construction shall take place in the City of Texas City at the Texas Avenue Drainage Improvements.

Activity Description:

The City of Texas City shall install storm sewer culverts, sidewalks, a wheel chair ramp, and two large storm manholes; make associated pavement repairs; and complete associated appurtenances. These activities will meet low to moderate income national objective.

Environmental Assessment: UNDERWAY

Environmental Reviews: None

Activity Attributes: None



Grantee Activity Number: INF_HMID_LMI_20-065-084-

C243 PortNeches WF

Activity Title: Water Facilities

Activity Type:

Construction/reconstruction of water/sewer lines or systems

Project Number:

0006

Projected Start Date:

02/05/2020

Project Draw Block by HUD:

Not Blocked

Activity Draw Block by HUD:

Not Blocked

Block Drawdown By Grantee:

Not Blocked

National Objective:

Low/Mod: Benefit to low- and moderate-income persons/families

Activity Status:

Under Way

Project Title:

Local Infrastructure Program

Projected End Date:

07/31/2024

Project Draw Block Date by HUD:

08/18/2024 by Denise Hall

Activity Draw Block Date by HUD:

08/18/2024 by Denise Hall

Total Budget:

Grant Number Total Budget Most Impacted and Distressed Budget

B-17-DM-48-0001 \$ 2,078,292.65 \$ 2,078,292.65

B-18-DP-48-0001 \$ 0.00 \$ 0.00

<u>Total:</u> **\$ 2,078,292.65 \$ 2,078,292.65**

Other Funds: \$ 0.00

Total: \$ 2,078,292.65

Benefit Report Type:

Area Benefit (Survey)

Ancillary Activities

None

Proposed Beneficiaries Total Low Mod Low/Mod%

of Persons 3516 1858 52.84

Proposed Accomplishments

of Linear feet of Public Improvement

of public facilities

10000



Responsible Organization

Organization Type

Proposed Budget

Port Neches Unknown \$ 2,078,292.65

Location Description:

Construction shall take place in the City of Port Neches at Water Tower #2 - 2310 Magnolia Port Neches, Texas, Easement along DD#7 Drainage Channel - DD#7 - Easement North of Twin City Hwy and Little Abbeyville - Georgia Avenue and Mockingbird Lane to Alabama Avenue and Hogaboom Road.

Activity Description:

The City of Port Neches shall demolish and remove the existing 250,000-gal water tower; install a new 300,000-gal elevated water tower with mixing system, piping, and electrical components and complete associated appurtenances. Subrecipient shall replace existing water lines and install 10" water lines by open cut, construct 600 LF of 10" water line by boring, connect new water lines to existing lines, install gate valves and fire hydrants and complete associated appurtenances. These activities will meet low to moderate income national objective.

Environmental Assessment: COMPLETED

Environmental Reviews: None

Activity Attributes: None

Activity Supporting Documents:

Document Port Neches Survey Summary.pdf



Grantee Activity Number: INF_HMID_LMI_20-065-086-C247_Ingleside

Activity Title: Flood and Drainage Facilities

Activity Type:

Rehabilitation/reconstruction of a public improvement

Project Number:

0006

Projected Start Date:

02/05/2020

Project Draw Block by HUD:

Not Blocked

Activity Draw Block by HUD:

Not Blocked

Block Drawdown By Grantee:

Not Blocked

National Objective:

Low/Mod: Benefit to low- and moderate-income persons/families

Activity Status:

Under Way

Project Title:

Local Infrastructure Program

Projected End Date:

04/30/2024

Project Draw Block Date by HUD:

08/18/2024 by Denise Hall

Activity Draw Block Date by HUD:

08/18/2024 by Denise Hall

Total Budget:

Grant Number Total Budget Most Impacted and Distressed Budget

B-17-DM-48-0001 \$ 1,956,296.00 \$ 1,956,296.00

B-18-DP-48-0001 \$ 0.00 \$ 0.00

Total: \$1,956,296.00 \$1,956,296.00

Other Funds: \$ 0.00

Total: \$ 1,956,296.00

Benefit Report Type:

Area Benefit (Census)

Ancillary Activities

None

Proposed Beneficiaries Total Low Mod Low/Mod%

of Persons 453 290 64.02

Proposed Accomplishments Total

of Targeted Section 3 Labor Hours

of Section 3 Labor Hours

of Total Labor Hours



of Elevated Structures

Activity funds eligible for DREF (Ike Only)

of cable feet of public utility

of Linear miles of Public Improvement

of Linear feet of Public Improvement

LMI%: 14.94

8065

Proposed budgets for organizations carrying out Activity:

Responsible Organization Organization Type Proposed Budget

Ingleside Local Government \$ 1,956,296.00

Location Description:

Construction shall take place in the City of Ingleside at Humble Street Earth Ditch Regrading, Amarillo Street Earth Ditch Regrading, Waco Street Earth Ditch Regrading, San Antonio Ave. Underground Drainage Improvements, Waco Street Underground Drainage Improvements, Mustang Drive Underground Drainage Improvement, 215 West of San Angelo Ave. & Mustang Drive Underground Drainage Improvements, 165 LF West of San Angelo Ave. in City ROW Concrete Lined Channel, 165 LF West of San Angelo Ave. in City ROW Concrete lined Channel.

Activity Description:

The City of Ingleside shall re-grade drainage ditches, concrete line earthen channels and redirect drainage flow to a new outfall location south of the project area. These activities will meet low to moderate income national objective.

Environmental Assessment: UNDERWAY

Environmental Reviews: None

Activity Attributes: None



Grantee Activity Number: INF HMID LMI 20-065-087-

C248 TylerCounty SF

Activity Title: Sewer Facilities

Activity Type:

Construction/reconstruction of water/sewer lines or systems

Project Number:

0006

Projected Start Date:

03/02/2020

Project Draw Block by HUD:

Not Blocked

Activity Draw Block by HUD:

Not Blocked

Block Drawdown By Grantee:

Not Blocked

National Objective:

Low/Mod: Benefit to low- and moderate-income persons/families

Activity Status:

Under Way

Project Title:

Local Infrastructure Program

Projected End Date:

02/28/2024

Project Draw Block Date by HUD:

08/18/2024 by Denise Hall

Activity Draw Block Date by HUD:

08/18/2024 by Denise Hall

Total Budget:

Grant Number Most Impacted and Distressed Budget Total Budget

B-17-DM-48-0001 \$ 103,259.37 \$ 103,259.37

B-18-DP-48-0001 \$ 0.00 \$ 0.00

Total: **\$ 103,259.37** \$ 103,259.37

Other Funds: \$ 0.00

Total: \$ 103,259.37

Benefit Report Type:

Area Benefit (Census)

Ancillary Activities

None

Proposed Beneficiaries Total Mod Low Low/Mod% 52 # of Persons 66 78.79

Proposed Accomplishments Total # of Linear feet of Public Improvement 1290

LMI%: 70.65



Responsible Organization Type Proposed Budget

Tyler County Unknown \$103,259.37

Location Description:

Construction shall take place in Tyler County along W. Live Oak Street, along S. Reid Street and Along Johnson Street.

Activity Description:

Tyler County shall rehabilitate sanitary sewer line and manholes, replace manholes, reconnect sewer service taps, remove and replace sewer main line cleanout, and complete associated appurtenances. These activities will meet low to moderate income national objective.

Environmental Assessment: UNDERWAY

Environmental Reviews: None

Activity Attributes: None



Grantee Activity Number: INF_HMID_LMI_20-065-087-

C248_TylerCounty_SI

Activity Title: Street Improvements

Activity Type:

Construction/reconstruction of streets

Project Number:

0006

Projected Start Date:

03/02/2020

Project Draw Block by HUD:

Not Blocked

Activity Draw Block by HUD:

Not Blocked

Block Drawdown By Grantee:

Not Blocked

National Objective:

Low/Mod: Benefit to low- and moderate-income persons/families

Activity Status:

Under Way

Project Title:

Local Infrastructure Program

Projected End Date:

02/28/2024

Project Draw Block Date by HUD:

08/18/2024 by Denise Hall

Activity Draw Block Date by HUD:

08/18/2024 by Denise Hall

Total Budget:

Grant Number Total Budget Most Impacted and Distressed Budget

B-17-DM-48-0001 \$ 249,596.55 \$ 249,596.55

B-18-DP-48-0001 \$ 0.00 \$ 0.00

<u>Total:</u> **\$ 249,596.55 \$ 249,596.55**

Other Funds: \$ 0.00

Total: \$ 249,596.55

Benefit Report Type:

Area Benefit (Census)

Ancillary Activities

None

Proposed Beneficiaries Total Low Mod Low/Mod%

of Persons 66 57 86.36

Proposed Accomplishments

of Linear feet of Public Improvement

5600

LMI%: 25.67



Responsible Organization

Organization Type

Proposed Budget

Tyler County

Unknown

\$ 249,596.55

Location Description:

Construction shall take place in Tyler County at 16th Street, 17th Street, 19th Street and Lakeview Circle.

Activity Description:

Tyler County shall repair and reconstruct the driving surface, subgrade, and road base by milling, applying asphalt, and striping of several streets with incidental repairs to roadside ditches, and complete all associated appurtenances. These activities will meet low to moderate income national objective.

Environmental Assessment: UNDERWAY

Environmental Reviews: None

Activity Attributes: None



Grantee Activity Number: INF_HMID_LMI_20-065-087-

C248 TylerCounty WF

Activity Title: Water Facilities

Activity Type:

Construction/reconstruction of water/sewer lines or systems

Project Number:

0006

Projected Start Date:

03/02/2020

Project Draw Block by HUD:

Not Blocked

Activity Draw Block by HUD:

Not Blocked

Block Drawdown By Grantee:

Not Blocked

National Objective:

Low/Mod: Benefit to low- and moderate-income persons/families

Activity Status:

Under Way

Project Title:

Local Infrastructure Program

Projected End Date:

02/28/2024

Project Draw Block Date by HUD:

08/18/2024 by Denise Hall

Activity Draw Block Date by HUD:

08/18/2024 by Denise Hall

Total Budget:

Grant Number Total Budget Most Impacted and Distressed Budget

B-17-DM-48-0001 \$ 214,753.43 \$ 214,753.43

B-18-DP-48-0001 \$ 0.00 \$ 0.00

<u>Total:</u> **\$ 214,753.43 \$ 214,753.43**

Other Funds: \$ 0.00

Total: \$ 214,753.43

Benefit Report Type:

Area Benefit (Census)

Ancillary Activities

None

Proposed Beneficiaries Total Low Mod Low/Mod%

of Persons 1480 945 63.85

Proposed Accomplishments

of Linear feet of Public Improvement

41600

LMI%: 55.33



Activity Supporting Documents:

Responsible Organization		Organization Type	Proposea Buage
Tyler County		Unknown	\$ 214,753.43
Location Description:			
Construction shall take place in Tyl	er County at FM 256.		
Activity Description:			
Tyler County shall construct an intellow to moderate income national of	•	complete associated appurtenances. The	se activities will meet
Environmental Assessme	ent: UNDERWAY		
Environmental Reviews:	None		
Activity Attributes:	None		

None



Grantee Activity Number: INF_HMID_LMI_20-065-088-C249_SourLake_SF

Activity Title: Sewer Facilities

Activity Type:

Construction/reconstruction of water/sewer lines or systems

Project Number:

0006

Projected Start Date:

02/14/2020

Project Draw Block by HUD:

Not Blocked

Activity Draw Block by HUD:

Not Blocked

Block Drawdown By Grantee:

Not Blocked

National Objective:

Low/Mod: Benefit to low- and moderate-income persons/families

Activity Status:

Under Way

Project Title:

Local Infrastructure Program

Projected End Date:

04/30/2024

Project Draw Block Date by HUD:

08/18/2024 by Denise Hall

Activity Draw Block Date by HUD:

08/18/2024 by Denise Hall

Total Budget:

Grant Number Total Budget Most Impacted and Distressed Budget

B-17-DM-48-0001 \$ 2,325,172.50 \$ 2,325,172.50

B-18-DP-48-0001 \$ 0.00 \$ 0.00

Total: \$2,325,172.50 \$2,325,172.50

Other Funds: \$ 0.00

Total: \$ 2,325,172.50

Benefit Report Type:

Area Benefit (Census)

Ancillary Activities

None

Proposed Beneficiaries Total Low Mod Low/Mod%

of Persons 1906 983 51.57

Proposed Accomplishments Total

of public facilities 1

LMI%: 35.82



Responsible Organization

Organization Type

Proposed Budget

Sour Lake Unknown \$ 2,325,172.50

Location Description:

Construction shall take place in the City of Sour Lake at City Wastewater Treatment Plant.

Activity Description:

The City of Sour Lake shall construct a 3.5-million-gallon earthen wet-weather flow-storage basin with concrete lining; install a floating aerator; construct a bypass return pump station; replace piping; construct an electrical and control system, security fencing, and access driveway; and complete associated appurtenances. These activities will meet low to moderate income national objective.

Environmental Assessment:	UNDERWAY

Environmental Reviews: None

Activity Attributes: None



Grantee Activity Number: INF_HMID_LMI_20-065-090-C252_Rockport

Activity Title: Flood and Drainage Facilities

Activity Type:

Rehabilitation/reconstruction of a public improvement

Project Number:

0006

Projected Start Date:

01/21/2020

Project Draw Block by HUD:

Not Blocked

Activity Draw Block by HUD:

Not Blocked

Block Drawdown By Grantee:

Not Blocked

National Objective:

Low/Mod: Benefit to low- and moderate-income persons/families

Activity Status:

Under Way

Project Title:

Local Infrastructure Program

Projected End Date:

10/31/2024

Project Draw Block Date by HUD:

08/18/2024 by Denise Hall

Activity Draw Block Date by HUD:

08/18/2024 by Denise Hall

Total Budget:

Grant Number Total Budget Most Impacted and Distressed Budget

B-17-DM-48-0001 \$ 6,156,435.00 \$ 6,156,435.00

B-18-DP-48-0001 \$ 0.00 \$ 0.00

Total: \$6,156,435.00 \$6,156,435.00

Other Funds: \$ 0.00

Total: \$ 6,156,435.00

Benefit Report Type:

Area Benefit (Census)

Ancillary Activities

None

Proposed Beneficiaries Total Low Mod Low/Mod%

of Persons 5565 3627 65.18

Proposed Accomplishments Total

of Elevated Structures

of Linear feet of Public Improvement 10450

LMI%: 46.38



Responsible Organization Organization Type Proposed Budget

Rockport Local Government \$6,156,435.00

Location Description:

Construction shall take place in the City of Rockport at Market Street, Hackberry Street, Sabinal Street, Ann Street, Orleans Street, Laurel Street and Magnolia Street.

Activity Description:

The City of Rockport shall replace storm sewer culverts; regrade roadside ditches; install outfall ditches, manholes, and junction boxes with associated pavement repair; and complete associated appurtenances. These activities will meet low to moderate income national objective.

Environmental Assessment	UNDERWAY		
Environmental Reviews:	None		
Activity Attributes:	None		
Activity Supporting Documents:		None	

None



Grantee Activity Number: INF_HMID_LMI_20-065-091-

C254 NuecesCounty PF

Activity Title: Public Facilities

Activity Type:

Rehabilitation/reconstruction of public facilities

Project Number:

0006

Projected Start Date:

03/03/2020

Project Draw Block by HUD:

Not Blocked

Activity Draw Block by HUD:

Not Blocked

Block Drawdown By Grantee:

Not Blocked

National Objective:

Low/Mod: Benefit to low- and moderate-income persons/families

Activity Status:

Under Way

Project Title:

Local Infrastructure Program

Projected End Date:

05/31/2023

Project Draw Block Date by HUD:

08/18/2024 by Denise Hall

Activity Draw Block Date by HUD:

08/18/2024 by Denise Hall

Total Budget:

Grant Number Total Budget Most Impacted and Distressed Budget

B-17-DM-48-0001 \$ 385,067.00 \$ 385,067.00

B-18-DP-48-0001 \$ 0.00 \$ 0.00

<u>Total:</u> **\$ 385,067.00 \$ 385,067.00**

Other Funds: \$ 0.00

Total: \$ 385,067.00

Benefit Report Type:

Area Benefit (Census)

Ancillary Activities

None

Proposed Beneficiaries Total Low Mod Low/Mod%

of Persons 11515 6645 57.71

Proposed Accomplishments Total

of Elevated Structures

of public facilities 1



LMI%:	55.64
-------	-------

Nueces County Unknown \$385,067.00

Location Description:

Construction shall take place in Nueces County at Nueces County Emergency Notification Marquee Robstown, Texas.

Activity Description:

Nueces County shall replace and install a new emergency notification marquee sign designed to withstand strong winds and heavy rains and shall complete associated appurtenances. These activities will meet low to moderate income national objective.

Environmental Assessment: UNDERWAY

Environmental Reviews: None

Activity Attributes: None



Grantee Activity Number: INF_HMID_LMI_20-065-091-

C254_NuecesCounty_SI

Activity Title: Street Improvements

Activity Type:

Construction/reconstruction of streets

Project Number:

0006

Projected Start Date:

03/03/2020

Project Draw Block by HUD:

Not Blocked

Activity Draw Block by HUD:

Not Blocked

Block Drawdown By Grantee:

Not Blocked

National Objective:

Low/Mod: Benefit to low- and moderate-income persons/families

Activity Status:

Under Way

Project Title:

Local Infrastructure Program

Projected End Date:

05/31/2023

Project Draw Block Date by HUD:

08/18/2024 by Denise Hall

Activity Draw Block Date by HUD:

08/18/2024 by Denise Hall

Total Budget:

Grant Number Total Budget Most Impacted and Distressed Budget

B-17-DM-48-0001 \$ 4,260,488.59 \$ 4,260,488.59

B-18-DP-48-0001 \$ 0.00 \$ 0.00

<u>Total:</u> **\$4,260,488.59 \$4,260,488.59**

Other Funds: \$ 0.00

Total: \$ 4,260,488.59

Benefit Report Type:

Area Benefit (Census)

Ancillary Activities

None

Proposed Beneficiaries Total Low Mod Low/Mod%

of Persons 47895 26035 54.36

Proposed Accomplishments Total

of Targeted Section 3 Labor Hours

of Section 3 Labor Hours



of Total Labor Hours

Activity funds eligible for DREF (Ike Only)

of Linear miles of Public Improvement

of Linear feet of Public Improvement 26111

LMI%: 49.49

Proposed budgets for organizations carrying out Activity:

Responsible OrganizationOrganization TypeProposed BudgetNueces CountyUnknown\$ 4,260,488.59

Location Description:

Construction shall take place in Nueces County at County Road 67, County Road 69, Bauer Project and County Road 77 all in Robstown, Texas.

Activity Description:

Nueces County shall repair and reconstruct the driving surface, sub-grade, and road base by milling, applying asphalt, and striping of several streets with incidental repairs to roadside ditches and shall complete all associated appurtenances. These activities will meet low to moderate income national objective.

Environmental Assessment: UNDERWAY

Environmental Reviews: None

Activity Attributes: None



Grantee Activity Number: INF_HMID_LMI_20-065-092-

C257_FortBendCounty_ACQ

Activity Title: Acquisition General

Activity Type:

Acquisition - general

Project Number:

0006

Projected Start Date:

03/10/2020

Project Draw Block by HUD:

Not Blocked

Activity Draw Block by HUD:

Not Blocked

Block Drawdown By Grantee:

Not Blocked

National Objective:

Low/Mod: Benefit to low- and moderate-income persons/families

Activity Status:

Under Way

Project Title:

Local Infrastructure Program

Projected End Date:

05/31/2025

Project Draw Block Date by HUD:

08/18/2024 by Denise Hall

Activity Draw Block Date by HUD:

08/18/2024 by Denise Hall

Total Budget:

Grant Number Total Budget Most Impacted and Distressed Budget

B-17-DM-48-0001 \$ 3,582,281.05 \$ 3,582,281.05

B-18-DP-48-0001 \$ 0.00 \$ 0.00

<u>Total:</u> **\$ 3,582,281.05 \$ 3,582,281.05**

Other Funds: \$ 0.00

Total: \$ 3,582,281.05

Benefit Report Type:

Direct (Households)

Ancillary Activities

None

Proposed Beneficiaries	Total	Low	Mod	Low/Mod%
# Renter Households				0.0
# Owner Households	19		19	100.00
# of Households	19		19	100.00
# of Permanent Jobs Created				0.0



Proposed Accomplishments
of Singlefamily Units

of Multifamily Units

Total

19

Total acquisition compensation to owners

of Parcels acquired voluntarily

of Parcels acquired by admin settlement

of Parcels acquired by condemnation

of buildings (non-residential)

of Properties

of Housing Units

Proposed budgets for organizations carrying out Activity:

Responsible OrganizationOrganization TypeProposed BudgetFort Bend CountyLocal Government\$ 3,582,281.05

19

Location Description:

Activities shall take place in Fort Bend County. Zip Codes 77053, 77083, 77099, 77406, 77407, 77417, 77423, 77435, 77441, 77444, 77450, 77451, 77459, 77461, 77464, 77469, 77471, 77476, 77477, 77478, 77479, 77481, 77485, 77487, 77489, 77494, 77498, 77545, 77583 and 77584.

Activity Description:

Fort Bend County will provide an acquisition program for non-residential properties affected by Hurricane Harvey. Assistance will be provided to non-residential property owners who are located in a floodway or reside in a repetitive flood area and who agree to relocate to outside the floodway or a location of reduced flood risk. These activities will meet low to moderate income national objective.

Environmental Assessment: UNDERWAY

Environmental Reviews: None

Activity Attributes: None



Grantee Activity Number: INF_HMID_LMI_20-065-092-

C257_FortBendCounty_F&D

Activity Title: Flood and Drainage Facilities

Activity Type:

Rehabilitation/reconstruction of a public improvement

Project Number:

0006

Projected Start Date:

03/11/2020

Project Draw Block by HUD:

Not Blocked

Activity Draw Block by HUD:

Not Blocked

Block Drawdown By Grantee:

Not Blocked

National Objective:

Low/Mod: Benefit to low- and moderate-income persons/families

Activity Status:

Under Way

Project Title:

Local Infrastructure Program

Projected End Date:

05/31/2025

Project Draw Block Date by HUD:

08/18/2024 by Denise Hall

Activity Draw Block Date by HUD:

08/18/2024 by Denise Hall

Total Budget:

Grant Number Total Budget Most Impacted and Distressed Budget

B-17-DM-48-0001 \$ 13,740,994.95 \$ 13,740,994.95

B-18-DP-48-0001 \$ 0.00 \$ 0.00

<u>Total:</u> **\$ 13,740,994.95 \$ 13,740,994.95**

Other Funds: \$ 0.00

Total: \$ 13,740,994.95

Benefit Report Type:

Area Benefit (Census)

Ancillary Activities

None

Proposed Beneficiaries Total Low Mod Low/Mod%

of Persons 18680 8800 47.11

Proposed Accomplishments Total

of Elevated Structures

of Linear feet of Public Improvement 29375



LMI%:	48.0
LMI%:	48.

Responsible Organization Type Proposed Budget

Fort Bend County Local Government \$13,740,994.95

Location Description:

Construction shall take place in Fort Bend County at Big Creek Expansion.

Activity Description:

Fort Bend County shall widen and deepen the existing Big Creek watershed channel. These activities will meet low to moderate income national objective.

Environmental Assessment: UNDERWAY

Environmental Reviews: None

Activity Attributes: None



Grantee Activity Number: INF_HMID_LMI_20-065-093-

C261_SanJacintoCounty

Activity Title: Street Improvements

Activity Type:

Construction/reconstruction of streets

Project Number:

0006

Projected Start Date:

03/07/2020

Project Draw Block by HUD:

Not Blocked

Activity Draw Block by HUD:

Not Blocked

Block Drawdown By Grantee:

Not Blocked

National Objective:

Low/Mod: Benefit to low- and moderate-income persons/families

Activity Status:

Under Way

Project Title:

Local Infrastructure Program

Projected End Date:

01/31/2024

Project Draw Block Date by HUD:

08/18/2024 by Denise Hall

Activity Draw Block Date by HUD:

08/18/2024 by Denise Hall

Total Budget:

Grant Number Total Budget Most Impacted and Distressed Budget

B-17-DM-48-0001 \$ 1,596,139.00 \$ 1,596,139.00

B-18-DP-48-0001 \$ 0.00 \$ 0.00

<u>Total:</u> **\$ 1,596,139.00 \$ 1,596,139.00**

Other Funds: \$ 0.00

Total: \$ 1,596,139.00

Benefit Report Type:

Area Benefit (Census)

Ancillary Activities

None

Proposed Beneficiaries

Total
Low
Mod
Low/Mod%
of Persons

394
228
57.87

Proposed Accomplishments

of Linear feet of Public Improvement

34460

LMI%: 46.37



Responsible Organization

Organization Type

Proposed Budget

San Jacinto County

Unknown

\$ 1,596,139.00

Location Description:

Construction shall take place in San Jacinto County at Butch Arthur Road, Ellis Lovett Road and Jenette Road.

Activity Description:

San Jacinto County shall repair and reconstruct the driving surface, sub-grade, and road base by scarifying and reshaping roadway, adding lime treatment to existing base, and installing HMAC/two-course chip seal surface; replace and install culverts; replace driveway culverts; clean and reshape ditches; install improvements at low water crossing; conduct erosion and sediment control; and complete all associated appurtenances. These activities will meet low to moderate income national objective.

Environmental Assessment: UNDERWAY

Environmental Reviews: None

Activity Attributes: None



Grantee Activity Number: INF_HMID_LMI_20-065-094-

C262_VictoriaCounty_F&D

Activity Title: Flood and Drainage Facilities

Activity Type:

Rehabilitation/reconstruction of a public improvement

Project Number:

0006

Projected Start Date:

03/11/2020

Project Draw Block by HUD:

Not Blocked

Activity Draw Block by HUD:

Not Blocked

Block Drawdown By Grantee:

Not Blocked

National Objective:

Low/Mod: Benefit to low- and moderate-income persons/families

Activity Status:

Under Way

Project Title:

Local Infrastructure Program

Projected End Date:

03/01/2025

Project Draw Block Date by HUD:

08/18/2024 by Denise Hall

Activity Draw Block Date by HUD:

08/18/2024 by Denise Hall

Total Budget:

Grant Number Total Budget Most Impacted and Distressed Budget

B-17-DM-48-0001 \$ 1,295,886.24 \$ 1,295,886.24

B-18-DP-48-0001 \$ 0.00 \$ 0.00

<u>Total:</u> **\$ 1,295,886.24 \$ 1,295,886.24**

Other Funds: \$ 0.00

Total: \$ 1,295,886.24

Benefit Report Type:

Area Benefit (Census)

Ancillary Activities

None

Proposed BeneficiariesTotalLowModLow/Mod%# of Persons54435465.07

Proposed Accomplishments Total

of Targeted Section 3 Labor Hours

of Section 3 Labor Hours



of Total Labor Hours # of Elevated Structures Activity funds eligible for DREF (Ike Only) # of cable feet of public utility # of Linear miles of Public Improvement # of Linear feet of Public Improvement 7101 LMI%: Proposed budgets for organizations carrying out Activity: **Responsible Organization Organization Type Proposed Budget** Victoria County Unknown \$1,295,886.24 **Location Description:** Construction shall take place in Victoria County at McFaddin Street, Commerce Street (FM 616), Drainage Ditch 75 LF NE of US 87 Between US 87 and Old Port Lavaca Rd, Preston Street, and Culvert 1: Ninemile Creek.

Activity Description:

Environmental Reviews:

Victoria County shall clean, elevate, and excavate drainage ditches; install storm sewer pipe; replace culverts, with incidental street improvements; and complete associated appurtenances. These activities will meet low to moderate income national

objective. Environmental Assessment: UNDERWAY

Activity Attributes: None

Activity Supporting Documents: None

None



33.06

Grantee Activity Number: INF_HMID_LMI_20-065-094-

C262_VictoriaCounty_SI

Activity Title: Street Improvements

Activity Type:

Construction/reconstruction of streets

Project Number:

0006

Projected Start Date:

03/11/2020

Project Draw Block by HUD:

Not Blocked

Activity Draw Block by HUD:

Not Blocked

Block Drawdown By Grantee:

Not Blocked

National Objective:

Low/Mod: Benefit to low- and moderate-income persons/families

Activity Status:

Under Way

Project Title:

Local Infrastructure Program

Projected End Date:

03/01/2025

Project Draw Block Date by HUD:

08/18/2024 by Denise Hall

Activity Draw Block Date by HUD:

08/18/2024 by Denise Hall

Total Budget:

Grant Number Total Budget Most Impacted and Distressed Budget

B-17-DM-48-0001 \$ 1,800,801.52 \$ 1,800,801.52

B-18-DP-48-0001 \$ 0.00 \$ 0.00

<u>Total:</u> **\$ 1,800,801.52 \$ 1,800,801.52**

Other Funds: \$ 0.00

Total: \$ 1,800,801.52

Benefit Report Type:

Area Benefit (Census)

Ancillary Activities

None

Proposed BeneficiariesTotalLowModLow/Mod%# of Persons1176958.97

Proposed Accomplishments

of Linear feet of Public Improvement

57325

LMI%: 33.42



Responsible Organization

Organization Type

Proposed Budget

Victoria County

Unknown

\$ 1,800,801.52

Location Description:

Construction shall take place in Victoria County at Nursery Road, Minatre Road, Hiller Road, Gin Road, Leita Road 1, Leita Road 2, and Midway Road.

Activity Description:

Activity Attributes:

Victoria County shall rehabilitate and increase road elevation of existing road with flexbase, cement treatment, prime, and seal coat; remove and replace cross-culverts; and complete associated appurtenances. And shall increase road elevations, rebuild with a crown, and complete associated appurtenances. These activities will meet low to moderate income national objective.

Activity Supporting Documents: None

None



Grantee Activity Number: INF_HMID_LMI_20-065-095-

C264_LibertyCounty

Activity Title: Street Improvements

Activity Type:

Construction/reconstruction of streets

Project Number:

0006

Projected Start Date:

02/25/2020

Project Draw Block by HUD:

Not Blocked

Activity Draw Block by HUD:

Not Blocked

Block Drawdown By Grantee:

Not Blocked

National Objective:

Low/Mod: Benefit to low- and moderate-income persons/families

Activity Status:

Under Way

Project Title:

Local Infrastructure Program

Projected End Date:

04/30/2023

Project Draw Block Date by HUD:

08/18/2024 by Denise Hall

Activity Draw Block Date by HUD:

08/18/2024 by Denise Hall

Total Budget:

Grant Number Total Budget Most Impacted and Distressed Budget

B-17-DM-48-0001 \$ 4,822,272.00 \$ 4,822,272.00

B-18-DP-48-0001 \$ 0.00 \$ 0.00

<u>Total:</u> **\$4,822,272.00 \$4,822,272.00**

Other Funds: \$ 0.00

Total: \$ 4,822,272.00

Benefit Report Type:

Area Benefit (Census)

Ancillary Activities

None

Proposed Beneficiaries

Total

Low

Mod

Low/Mod%

of Persons

1453

823

56.64

Proposed Accomplishments

of Linear feet of Public Improvement

93270

LMI%: 43.65



None

Responsible Organization

Organization Type

Proposed Budget

Liberty, County of

Local Government

\$ 4,822,272.00

Location Description:

Construction shall take place in Liberty County at CR 401, CR 2071, CR 2174, CR 2050, CR 2850, CR 2132, CR 373, CR 3731, CR 3709, CR 3737, CR 3732, CR 3707, CR 4801, CR 4882 N, CR 4882 S, CR 487, CR 4876 and CR 2176.

Activity Description:

Environmental Reviews:

Liberty County shall repair and reconstruct the driving surface, sub-grade, and road base by milling, applying asphalt, and striping of several streets with incidental repairs to roadside ditches located city-wide and shall complete associated appurtenances. These activities will meet low to moderate income national objective.

appurtenances. These activities will mee	t low to moderate income national objective.
Environmental Assessment:	UNDERWAY

Activity Attributes: None



Grantee Activity Number: INF_HMID_LMI_20-065-097-C269_Taft

Activity Title: Street Improvements

Activity Type:

Construction/reconstruction of streets

Project Number:

0006

Projected Start Date:

04/30/2020

Project Draw Block by HUD:

Not Blocked

Activity Draw Block by HUD:

Not Blocked

Block Drawdown By Grantee:

Not Blocked

National Objective:

Low/Mod: Benefit to low- and moderate-income persons/families

Activity Status:

Under Way

Project Title:

Local Infrastructure Program

Projected End Date:

12/31/2023

Project Draw Block Date by HUD:

08/18/2024 by Denise Hall

Activity Draw Block Date by HUD:

08/18/2024 by Denise Hall

Total Budget:

Grant Number Total Budget Most Impacted and Distressed Budget

B-17-DM-48-0001 \$ 283,664.00 \$ 283,664.00

B-18-DP-48-0001 \$ 0.00 \$ 0.00

<u>Total:</u> **\$ 283,664.00 \$ 283,664.00**

Other Funds: \$ 0.00

Total: \$ 283,664.00

Benefit Report Type:

Area Benefit (Census)

Ancillary Activities

None

Proposed Beneficiaries Total Low Mod Low/Mod%

of Persons 1165 730 62.66

Proposed Accomplishments Total

of Targeted Section 3 Labor Hours

of Section 3 Labor Hours

of Total Labor Hours



Activity funds eligible for DREF (Ike Only)

of Linear miles of Public Improvement

of Linear feet of Public Improvement 5300

Proposed budgets for organizations carrying out Activity:

Responsible Organization

Organization Type

Proposed Budget

TAFT, CITY OF

Local Government

\$ 283,664.00

Location Description:

Construction shall take place in the City of Taft at 1st Street, 2nd Street, 3rd Street and Walnut Street. Concrete gutter to be installed at 3rd and Walnut Street.

Activity Description:

The City of Taft shall repair and reconstruct the driving surface, sub-grade, and road base by milling, applying asphalt, and striping of several streets with incidental repairs to roadside ditches located city-wide, install a concrete gutter, and shall complete all associated appurtenances. These activities will meet low to moderate income national objective.

Environmental Assessment: UNDERWAY

Environmental Reviews: None

Activity Attributes: None



Grantee Activity Number: INF_HMID_LMI_20-065-098-

C270 Aransas County F&D

Activity Title: Flood and Drainage

Activity Type:

Rehabilitation/reconstruction of a public improvement

Project Number:

0006

Projected Start Date:

06/23/2020

Project Draw Block by HUD:

Not Blocked

Activity Draw Block by HUD:

Not Blocked

Block Drawdown By Grantee:

Not Blocked

National Objective:

Low/Mod: Benefit to low- and moderate-income persons/families

Activity Status:

Under Way

Project Title:

Local Infrastructure Program

Projected End Date:

08/31/2025

Project Draw Block Date by HUD:

08/18/2024 by Denise Hall

Activity Draw Block Date by HUD:

08/18/2024 by Denise Hall

Total Budget:

Grant Number Total Budget Most Impacted and Distressed Budget

B-17-DM-48-0001 \$ 29,327,197.77 \$ 29,327,197.77

B-18-DP-48-0001 \$ 0.00 \$ 0.00

<u>Total:</u> **\$29,327,197.77 \$29,327,197.77**

Other Funds: \$ 0.00

Total: \$ 29,327,197.77

Benefit Report Type:

Area Benefit (Census)

Ancillary Activities

None

Proposed Beneficiaries Total Low Mod Low/Mod%

of Persons 7058 3732 52.88

Proposed Accomplishments Total

of Targeted Section 3 Labor Hours

of Section 3 Labor Hours



of Total Labor Hours

of Elevated Structures

Activity funds eligible for DREF (Ike Only)

of cable feet of public utility

of Linear miles of Public Improvement

of Linear feet of Public Improvement 114908

LMI%: 33.48

Proposed budgets for organizations carrying out Activity:

Responsible Organization Organization Type Proposed Budget

Aransas, County Of Local Government \$29,327,197.77

Location Description:

Construction shall take place in Aransas County at E. Linden Street, FM 2165 (Pearl St.) Culvert, Maple Street, Ruby Allen Ditch, Traylor Ditch (Traylor Ave.), Traylor Ruby Allen Ditch Interconnect, A-1 Hill Road, Sawyer Lane, Jocelyn Road, Murphy Road, Armstrong Road, Smith Road, Johnson Road, Holden Road, Kirby Road, FM 1069 Culvert #1-5, Mack Road, S. Walker Road, Lee Road #1, Lee Road #2, Shaver Road, Mohawk Avenue, Rodeo Drive, Arena Road, Longoria Road, Rabbit Run Road, Adolfo Road Channel, Banty Lane, Jacoby Lane, and Railroad Culvert.

Activity Description:

Aransas County shall install new storm sewer pipe; replace storm sewer culverts; regrade roadside ditches; install outfall ditches and inlet boxes; provide fill and embankment work, topsoil, and associated pavement repair; and complete all associated appurtenances. These activities will meet low to moderate income national objective.

Environmental Assessment: UNDERWAY

Environmental Reviews: None

Activity Attributes: None



Grantee Activity Number: INF_HMID_LMI_20-065-098-

C270_AransasCounty_SI

Activity Title: Street Improvements

Activity Type:

Construction/reconstruction of streets

Project Number:

0006

Projected Start Date:

06/23/2020

Project Draw Block by HUD:

Not Blocked

Activity Draw Block by HUD:

Not Blocked

Block Drawdown By Grantee:

Not Blocked

National Objective:

Low/Mod: Benefit to low- and moderate-income persons/families

Activity Status:

Under Way

Project Title:

Local Infrastructure Program

Projected End Date:

08/31/2025

Project Draw Block Date by HUD:

08/18/2024 by Denise Hall

Activity Draw Block Date by HUD:

08/18/2024 by Denise Hall

Total Budget:

Grant Number Total Budget Most Impacted and Distressed Budget

B-17-DM-48-0001 \$ 17,299,840.01 \$ 17,299,840.01

B-18-DP-48-0001 \$ 0.00 \$ 0.00

<u>Total:</u> **\$17,299,840.01 \$17,299,840.01**

Other Funds: \$ 0.00

Total: \$ 17,299,840.01

Benefit Report Type:

Area Benefit (Survey)

Ancillary Activities

None

Proposed Beneficiaries Total Low Mod Low/Mod%

of Persons 2472 1362 55.10

Proposed Accomplishments Total

of Targeted Section 3 Labor Hours

of Section 3 Labor Hours



of Total Labor Hours

Activity funds eligible for DREF (Ike Only)

of Linear miles of Public Improvement

of Linear feet of Public Improvement

92510

Proposed budgets for organizations carrying out Activity:

Responsible Organization

Organization Type

Proposed Budget

Aransas, County Of

Local Government

\$ 17,299,840.01

Location Description:

Construction shall take place in Aransas County at Copano Heights, Northview Drive, Forest Oak Lane, Palmetto Point Road, Holiday Beach Boulevard, Northwest Drive, Northside Drive, Hillcrest Drive, Mesquite Tree Drive, Southview Drive, Sherwood Drive, Charles Loop West, St. Charles Loop South, St. Charles Loop East, Rattle Snake Point Road/Lido Road, Four way stop, Outfall Channel #2, and Loop 1781.

Census Tract(s) 9501.00 Block Groups 1 & 3 identified for beneficiary data in Holiday Beach Drainage & Streets and Loop 1781 Drainage & Streets.

Activity Description:

Aransas County shall construct roadway base, subgrade prep, and asphalt pavement; install side drainpipe and embankment; conduct drainage excavation and pipe removal; and complete all associated appurtenances. These activities will meet low to moderate income national objective.

Environmental Assessment: UNDERWAY

Environmental Reviews: None

Activity Attributes: None

Activity Supporting Documents:

Document Aransas County Survey Summary.pdf



Grantee Activity Number: INF_HMID_LMI_20-065-101-

C274_NewtonCounty

Activity Title: Street Improvements

Activity Type:

Construction/reconstruction of streets

Project Number:

0006

Projected Start Date:

02/26/2020

Project Draw Block by HUD:

Not Blocked

Activity Draw Block by HUD:

Not Blocked

Block Drawdown By Grantee:

Not Blocked

National Objective:

Low/Mod: Benefit to low- and moderate-income persons/families

Activity Status:

Under Way

Project Title:

Local Infrastructure Program

Projected End Date:

02/28/2023

Project Draw Block Date by HUD:

08/18/2024 by Denise Hall

Activity Draw Block Date by HUD:

08/18/2024 by Denise Hall

Total Budget:

Grant Number Total Budget Most Impacted and Distressed Budget

B-17-DM-48-0001 \$ 1,610,294.00 \$ 1,610,294.00

B-18-DP-48-0001 \$ 0.00 \$ 0.00

<u>Total:</u> **\$ 1,610,294.00 \$ 1,610,294.00**

Other Funds: \$ 0.00

Total: \$ 1,610,294.00

Benefit Report Type:

Area Benefit (Census)

Ancillary Activities

None

Proposed BeneficiariesTotalLowModLow/Mod%# of Persons17912167.60

Proposed Accomplishments Total

of Linear feet of Public Improvement 26700

LMI%: 28.7



Responsible Organization

Organization Type

Proposed Budget

Newton County

Local Government

\$ 1,610,294.00

Location Description:

Construction shall take place in Newton County at Precinct 1 County Road 3016, Precinct 2 County Road 1022, Precinct 3 County Road 2001 and Precinct 4 County Road 4128 and County Road 4129.

Activity Description:

Newton County shall repair and reconstruct the driving surface by regrading, scarifying, and reshaping roadway sections; placing stabilization material, two-course surface treatment, and hot mix asphalt pavement; installing oil sand; regrading roadside ditches, removing and replacing driveway culverts; and completing associated appurtenances. These activities will meet low to moderate income national objective.

Activity Supporting Documents:		None	
Activity Attributes:	None		
Environmental Reviews:	None		
Environmental Assessment	UNDERWAY		
meet low to moderate income national	objective.		



Grantee Activity Number: INF_HMID_LMI_20-065-102-C275_Silsbee

Activity Title: Flood and Drainage Facilities

Activity Type:

Rehabilitation/reconstruction of a public improvement

Project Number:

0006

Projected Start Date:

03/11/2020

Project Draw Block by HUD:

Not Blocked

Activity Draw Block by HUD:

Not Blocked

Block Drawdown By Grantee:

Not Blocked

National Objective:

Low/Mod: Benefit to low- and moderate-income persons/families

Activity Status:

Under Way

Project Title:

Local Infrastructure Program

Projected End Date:

08/31/2024

Project Draw Block Date by HUD:

08/18/2024 by Denise Hall

Activity Draw Block Date by HUD:

08/18/2024 by Denise Hall

Total Budget:

Grant Number Total Budget Most Impacted and Distressed Budget

B-17-DM-48-0001 \$ 718,806.38 \$ 718,806.38

B-18-DP-48-0001 \$ 0.00 \$ 0.00

<u>Total:</u> **\$718,806.38 \$718,806.38**

Other Funds: \$ 0.00

Total: \$ 718,806.38

Benefit Report Type:

Area Benefit (Census)

Ancillary Activities

None

Proposed Beneficiaries Total Low Mod Low/Mod%

of Persons 110 57 51.82

Proposed Accomplishments Total

of Elevated Structures

of Linear feet of Public Improvement 4900

LMI%:



Responsible Organization Type Proposed Budget

Silsbee Unknown \$ 718,806.38

Location Description:

Construction shall take place in the City of Silsbee at Rainbow Circle, Lee Miller Road, Sunset Blvd. and Twilight Blvd.

Activity Description:

The City of Silsbee shall increase the flow capacity of existing channels by excavating, clearing, and grubbing; installing concrete linings, structural rock backfill, cement stabilized sand, and hydromulch, with associated street and culvert improvements; and completing associated appurtenances. These activities will meet low to moderate income national objective.

Environmental Assessment: UNDERWAY

Environmental Reviews: None

Activity Attributes: None



Grantee Activity Number: INF_HMID_LMI_20-065-105-C287_LaMarque

Activity Title: Flood and Drainage Facilities

Activity Type:

Rehabilitation/reconstruction of a public improvement

Project Number:

0006

Projected Start Date:

04/09/2020

Project Draw Block by HUD:

Not Blocked

Activity Draw Block by HUD:

Not Blocked

Block Drawdown By Grantee:

Not Blocked

National Objective:

Low/Mod: Benefit to low- and moderate-income persons/families

Activity Status:

Under Way

Project Title:

Local Infrastructure Program

Projected End Date:

06/30/2024

Project Draw Block Date by HUD:

08/18/2024 by Denise Hall

Activity Draw Block Date by HUD:

08/18/2024 by Denise Hall

Total Budget:

Grant Number Total Budget Most Impacted and Distressed Budget

B-17-DM-48-0001 \$ 1,447,527.00 \$ 1,447,527.00

B-18-DP-48-0001 \$ 0.00 \$ 0.00

Total: \$ 1,447,527.00 \$ 1,447,527.00

Other Funds: \$ 0.00

Total: \$ 1,447,527.00

Benefit Report Type:

Area Benefit (Census)

Ancillary Activities

None

Proposed Beneficiaries Total Low Mod Low/Mod%

of Persons 4000 2645 66.13

Proposed Accomplishments Total

of Elevated Structures

of Linear feet of Public Improvement 7617

LMI%: 46.01



Responsible Organization

Organization Type

Proposed Budget

La Marque, City of

Local Government

\$ 1,447,527.00

Location Description:

Construction shall take place in the City of La Marque at Site 1 Cedar Dr, Site 2 Westward Ave. (West side), Site 3 Westward Ave. (East side), Site 4 Melody Dr. (North), Site 5 Melody Dr. (South), Site 6 Easement (East & South) off Westward Ave., Site 7 Easement (South & East) off Magnolia Dr., Site 8 Easement (South) off Houston Dr., Site 9 Lamar Dr./ Fannin St., Site 10 Easement (South) off Fannin and Site 11 - 16.

Activity Description:

The City of LaMarque shall replace storm sewer culverts, regrade roadside ditches, install outfall ditches with associated pavement repair, and complete associated appurtenances. These activities will meet low to moderate income national objective.

pavement repair, and complete associated appurtenances. These activities will meet low to moderate income national objective.				
Environmental Assessment	: UNDERWAY			
Environmental Reviews:	None			
Activity Attributes:	None			
Activity Supporting Documents:		None		



Grantee Activity Number: INF_HMID_LMI_20-065-106-C288_Pearland

Activity Title: Flood and Drainage Facilities

Activity Type:

Rehabilitation/reconstruction of a public improvement

Project Number:

0006

Projected Start Date:

04/26/2020

Project Draw Block by HUD:

Not Blocked

Activity Draw Block by HUD:

Not Blocked

Block Drawdown By Grantee:

Not Blocked

National Objective:

Low/Mod: Benefit to low- and moderate-income persons/families

Activity Status:

Under Way

Project Title:

Local Infrastructure Program

Projected End Date:

05/31/2024

Project Draw Block Date by HUD:

08/18/2024 by Denise Hall

Activity Draw Block Date by HUD:

08/18/2024 by Denise Hall

Total Budget:

Grant Number Total Budget Most Impacted and Distressed Budget

B-17-DM-48-0001 \$ 2,357,154.00 \$ 2,357,154.00

B-18-DP-48-0001 \$ 0.00 \$ 0.00

Total: \$ 2,357,154.00 \$ 2,357,154.00

Other Funds: \$ 0.00

Total: \$ 2,357,154.00

Benefit Report Type:

Area Benefit (Census)

Ancillary Activities

None

Proposed Beneficiaries Total Low Mod Low/Mod%

of Persons 3175 1480 46.61

Proposed Accomplishments Total

of Elevated Structures

of Linear feet of Public Improvement 20011

LMI%: 45.68



Responsible Organization

Organization Type

Proposed Budget

PEARLAND, CITY OF

Local Government

\$ 2,357,154.00

Location Description:

Construction shall take place in the City of Pearland at Garden Road, O'Day Road, Scott Lane and Woody Road.

Activity Description:

The City of Pearland shall replace storm sewer culverts, regrade roadside ditches, install outfall ditches with associated pavement repair, and complete associated appurtenances. These activities will meet low to moderate income national objective.

Environmental Assessment: UNDERWAY

Environmental Reviews: None

Activity Attributes: None



Grantee Activity Number: INF_HMID_LMI_20-065-107-

C294 WhartonCounty F&D

Activity Title: Flood and Drainage Facilities

Activity Type:

Rehabilitation/reconstruction of a public improvement

Project Number:

0006

Projected Start Date:

04/29/2020

Project Draw Block by HUD:

Not Blocked

Activity Draw Block by HUD:

Not Blocked

Block Drawdown By Grantee:

Not Blocked

National Objective:

Low/Mod: Benefit to low- and moderate-income persons/families

Activity Status:

Under Way

Project Title:

Local Infrastructure Program

Projected End Date:

07/31/2023

Project Draw Block Date by HUD:

08/18/2024 by Denise Hall

Activity Draw Block Date by HUD:

08/18/2024 by Denise Hall

Total Budget:

Grant Number Total Budget Most Impacted and Distressed Budget

B-17-DM-48-0001 \$ 1,417,998.00 \$ 1,417,998.00

B-18-DP-48-0001 \$ 0.00 \$ 0.00

<u>Total:</u> **\$ 1,417,998.00 \$ 1,417,998.00**

Other Funds: \$ 0.00

Total: \$ 1,417,998.00

Benefit Report Type:

Area Benefit (Census)

Ancillary Activities

None

Proposed BeneficiariesTotalLowModLow/Mod%# of Persons18110155.80

Proposed Accomplishments Total

of Targeted Section 3 Labor Hours

of Section 3 Labor Hours



# of Total Labor Hours		
# of Elevated Structures		
Activity funds eligible for DREF (Ike Only)		
# of cable feet of public utility		
# of Linear miles of Public Improvement		
# of Linear feet of Public Improvement	13800	
LMI%:		43.89
Proposed budgets for organizations carrying out A	Activity:	
Responsible Organization	Organization Type	Proposed Budget
Wharton, County of	Local Government	\$ 1,417,998.00
Location Description:		
Construction shall take place in Wharton County at CR 130 Diversion C	hannel and Lake Nette Ditch.	

Activity Description:

Environmental Reviews:

Wharton County shall widen an existing 4,500-foot-long diversion channel, construct a new 8,000 LF diversion channel, improve existing culvert channels, and complete associated appurtenances. These activities will meet low to moderate income national

objective. **Environmental Assessment: UNDERWAY**

Activity Attributes: None

Activity Supporting Documents: None

None



Grantee Activity Number: INF HMID LMI 20-065-107-

C294 WhartonCounty SF

Activity Title: Sewer Facilities

Activity Type:

Construction/reconstruction of water/sewer lines or systems

Project Number:

0006

Projected Start Date:

04/28/2020

Project Draw Block by HUD:

Not Blocked

Activity Draw Block by HUD:

Not Blocked

Block Drawdown By Grantee:

Not Blocked

National Objective:

Low/Mod: Benefit to low- and moderate-income persons/families

Activity Status:

Under Way

Project Title:

Local Infrastructure Program

Projected End Date:

07/30/2023

Project Draw Block Date by HUD:

08/18/2024 by Denise Hall

Activity Draw Block Date by HUD:

08/18/2024 by Denise Hall

Total Budget:

Grant Number Most Impacted and Distressed Budget Total Budget

B-17-DM-48-0001 \$ 101,302.13 \$ 101,302.13

B-18-DP-48-0001 \$ 0.00 \$ 0.00

Total: \$ 101,302.13 \$ 101,302.13

Other Funds: \$ 0.00

Total: \$ 101,302.13

Benefit Report Type:

Area Benefit (Census)

Ancillary Activities

None

Proposed Beneficiaries Total Mod Low Low/Mod% 505 # of Persons 960 52.60

Proposed Accomplishments Total

of public facilities

LMI%: 44.17



Responsible Organization

Organization Type

Proposed Budget

Wharton, County of

Local Government

\$ 101,302.13

Location Description:

Construction shall take place in Wharton County at Boling WWTP - 315 Gulf Street.

Activity Description:

Wharton County shall install generators and concrete foundations and shall complete associated appurtenances. These activities will meet low to moderate income national objective.

Environmental Assessment: UNDERWAY

Environmental Reviews: None

Activity Attributes: None



Grantee Activity Number: INF_HMID_LMI_20-065-109-

C303_AransasPass_F&D

Activity Title: Flood and Drainage Facilities

Activity Type:

Rehabilitation/reconstruction of a public improvement

Project Number:

0006

Projected Start Date:

05/01/2020

Project Draw Block by HUD:

Not Blocked

Activity Draw Block by HUD:

Not Blocked

Block Drawdown By Grantee:

Not Blocked

National Objective:

Low/Mod: Benefit to low- and moderate-income persons/families

Activity Status:

Under Way

Project Title:

Local Infrastructure Program

Projected End Date:

07/31/2024

Project Draw Block Date by HUD:

08/18/2024 by Denise Hall

Activity Draw Block Date by HUD:

08/18/2024 by Denise Hall

Total Budget:

Grant Number Total Budget Most Impacted and Distressed Budget

B-17-DM-48-0001 \$ 8,602,014.60 \$ 8,602,014.60

B-18-DP-48-0001 \$ 0.00 \$ 0.00

<u>Total:</u> \$ 8,602,014.60 \$ 8,602,014.60

Other Funds: \$ 0.00

Total: \$ 8,602,014.60

Benefit Report Type:

Area Benefit (Census)

Ancillary Activities

None

Proposed Beneficiaries Total Low Mod Low/Mod%

of Persons 235 148 62.98

Proposed Accomplishments Total

of Targeted Section 3 Labor Hours

of Section 3 Labor Hours



LMI%:			
# of Linear feet of Public Improvement	15530		
# of Linear miles of Public Improvement			
# of cable feet of public utility			
Activity funds eligible for DREF (Ike Only)			
# of Elevated Structures			
# of Total Labor Hours			

None

Responsible Organization Organization Type Proposed Budget \$ 8,602,014.60 Aransas Pass Local Government

Location Description:

Construction shall take place in the City of Aransas Pass at W. Highland TA, W. Deberry Ave., S. Saunders St., W. Greenwood Ave., W. Nelson Ave., W. Wilson Ave., N. McCampbell St., E. Stapp Ave., N. Rife St. and Unnamed Road.

Activity Description:

Environmental Reviews:

The City of Aransas Pass shall replace storm sewer culverts, regrade roadside ditches, install outfall ditches with associated pavement repair, and complete associated appurtenances. These activities will meet low to moderate income national objective.

Environmental Assessment: UNDERWAY

Activity Attributes: None

Activity Supporting Documents: None



40.49

Grantee Activity Number: INF_HMID_LMI_20-065-109-

C303 Aransas Pass SF

Activity Title: Sewer Facilities

Activity Type:

Construction/reconstruction of water/sewer lines or systems

Project Number:

0006

Projected Start Date:

05/01/2020

Project Draw Block by HUD:

Not Blocked

Activity Draw Block by HUD:

Not Blocked

Block Drawdown By Grantee:

Not Blocked

National Objective:

Low/Mod: Benefit to low- and moderate-income persons/families

Activity Status:

Under Way

Project Title:

Local Infrastructure Program

Projected End Date:

07/31/2024

Project Draw Block Date by HUD:

08/18/2024 by Denise Hall

Activity Draw Block Date by HUD:

08/18/2024 by Denise Hall

Total Budget:

Grant Number Total Budget Most Impacted and Distressed Budget

B-17-DM-48-0001 \$ 316,369.24 \$ 316,369.24

B-18-DP-48-0001 \$ 0.00 \$ 0.00

<u>Total:</u> **\$ 316,369.24 \$ 316,369.24**

Other Funds: \$ 0.00

Total: \$ 316,369.24

Benefit Report Type:

Area Benefit (Census)

Ancillary Activities

None

Proposed BeneficiariesTotalLowModLow/Mod%# of Persons442659.09

Proposed Accomplishments

of Linear feet of Public Improvement

2400

LMI%: 41.07



Responsible OrganizationOrganization TypeProposed BudgetAransas PassLocal Government\$ 316,369.24

Location Description:

Construction shall take place in the City of Aransas Pass at Whering Ln., Wheeler (1) and Wheeler (2).

Activity Description:

The City of Aransas Pass shall install sanitary sewer lines, manholes, and service reconnections and shall complete associated appurtenances. These activities will meet low to moderate income national objective.

Environmental Assessment: UNDERWAY

Environmental Reviews: None

Activity Attributes: None



Grantee Activity Number: INF HMID LMI 20-065-110-

C306 RefugioCounty F&D

Activity Title: Flood and Drainage Facilities

Activity Type:

Rehabilitation/reconstruction of a public improvement

Project Number:

0006

Projected Start Date:

04/02/2020

Project Draw Block by HUD:

Not Blocked

Activity Draw Block by HUD:

Not Blocked

Block Drawdown By Grantee:

Not Blocked

National Objective:

Low/Mod: Benefit to low- and moderate-income persons/families

Activity Status:

Under Way

Project Title:

Local Infrastructure Program

Projected End Date:

02/28/2025

Project Draw Block Date by HUD:

08/18/2024 by Denise Hall

Activity Draw Block Date by HUD:

08/18/2024 by Denise Hall

Total Budget:

Grant Number Most Impacted and Distressed Budget Total Budget

B-17-DM-48-0001 \$ 1,083,398.58 \$ 1,083,398.58

B-18-DP-48-0001 \$ 0.00 \$ 0.00

Total: \$ 1,083,398.58 \$ 1,083,398.58

Other Funds: \$ 0.00

Total: \$ 1,083,398.58

Benefit Report Type:

Area Benefit (Census)

Ancillary Activities

None

Proposed Beneficiaries Total Mod Low Low/Mod% 67.42 # of Persons 89 60

Proposed Accomplishments Total

of Targeted Section 3 Labor Hours

of Section 3 Labor Hours



# of Total Labor Hours	
# of Elevated Structures	
Activity funds eligible for DREF (Ike Only)	
# of cable feet of public utility	
# of Linear miles of Public Improvement	
# of Linear feet of Public Improvement	8600
F	
LMI%:	

None

None

Responsible OrganizationOrganization TypeProposed BudgetRefugio CountyUnknown\$ 1,083,398.58

Location Description:

Construction shall take place in Refugio County at Northside Woodsboro Drainage Ditch on backside of Ashby St. and Chaparral St. and Chaparral St Properties, and Autry Road Culvert.

Activity Description:

Environmental Reviews:

Activity Attributes:

Refugio County shall install new culverts, regrade ditches, and complete associated appurtenances. These activities will meet low to moderate income national objective.

Environmental Assessment: UNDERWAY

Activity Supporting Documents: None



24.41

Grantee Activity Number: INF_HMID_LMI_20-065-110-

C306 RefugioCounty PF

Activity Title: Public Facilities

Activity Type:

Rehabilitation/reconstruction of public facilities

Project Number:

0006

Projected Start Date:

04/02/2020

Project Draw Block by HUD:

Not Blocked

Activity Draw Block by HUD:

Not Blocked

Block Drawdown By Grantee:

Not Blocked

National Objective:

Low/Mod: Benefit to low- and moderate-income persons/families

Activity Status:

Under Way

Project Title:

Local Infrastructure Program

Projected End Date:

02/28/2025

Project Draw Block Date by HUD:

08/18/2024 by Denise Hall

Activity Draw Block Date by HUD:

08/18/2024 by Denise Hall

Total Budget:

Grant Number Total Budget Most Impacted and Distressed Budget

B-17-DM-48-0001 \$ 3,917,153.00 \$ 3,917,153.00

B-18-DP-48-0001 \$ 0.00 \$ 0.00

<u>Total:</u> **\$ 3,917,153.00 \$ 3,917,153.00**

Other Funds: \$ 0.00

Total: \$ 3,917,153.00

Benefit Report Type:

Area Benefit (Census)

Ancillary Activities

None

Proposed BeneficiariesTotalLowModLow/Mod%# of Persons3435179352.20

5455

Proposed Accomplishments Total

of Elevated Structures

of public facilities 4



LMI%:	37.16
-------	-------

Responsible Organization Organization Type Proposed Budget

Refugio County Unknown \$ 3,917,153.00

Location Description:

Construction shall take place in Refugio County at Mission River Park, Austwell Pier, Bayside Tower and Tivoli Tower.

Activity Description:

Refugio County shall make repairs to the Austwell Pier Parking Lot in compliance with ADA standards and shall demolish the Mission River Park Pier. Subrecipient shall repair the existing Bayside communication tower, purchase or upgrade equipment for the building and the tower, and complete associated appurtenances. Subrecipient shall construct one new Tivoli communication tower, including buildings and communications equipment, and complete associated appurtenances. These activities will meet low to moderate income national objective.

Environmental Assessment: UNDERWAY

Environmental Reviews: None

Activity Attributes: None



Grantee Activity Number: INF_HMID_LMI_20-065-110-

C306 RefugioCounty SF

Activity Title: Sewer Facilities

Activity Type:

Construction/reconstruction of water/sewer lines or systems

Project Number:

0006

Projected Start Date:

04/02/2020

Project Draw Block by HUD:

Not Blocked

Activity Draw Block by HUD:

Not Blocked

Block Drawdown By Grantee:

Not Blocked

National Objective:

Low/Mod: Benefit to low- and moderate-income persons/families

Activity Status:

Under Way

Project Title:

Local Infrastructure Program

Projected End Date:

02/28/2025

Project Draw Block Date by HUD:

08/18/2024 by Denise Hall

Activity Draw Block Date by HUD:

08/18/2024 by Denise Hall

Total Budget:

Grant Number Total Budget Most Impacted and Distressed Budget

B-17-DM-48-0001 \$ 1,012,195.00 \$ 1,012,195.00

B-18-DP-48-0001 \$ 0.00 \$ 0.00

<u>Total:</u> **\$ 1,012,195.00 \$ 1,012,195.00**

Other Funds: \$ 0.00

Total: \$ 1,012,195.00

Benefit Report Type:

Area Benefit (Census)

Ancillary Activities

None

Proposed BeneficiariesTotalLowModLow/Mod%# of Persons60532052.89

Proposed Accomplishments Total

of public facilities 1

LMI%: 45.86



Responsible OrganizationOrganization TypeProposed BudgetRefugio CountyUnknown\$ 1,012,195.00

Location Description:

Contruction shall take place in Refugio County at the following location. Refugio County WCID #1 Wastewater Treatment Plant.

Activity Description:

Refugio County shall replace perimeter fencing; enhance the chlorination system, electrical system, generator, plant lift station, pumps system, headworks, and drying bed; and complete associated appurtenances. These activities will meet low to moderate income national objective.

Environmental Assessment: UNDERWAY

Environmental Reviews: None

Activity Attributes: None



Grantee Activity Number: INF_HMID_LMI_20-065-110-

C306_RefugioCounty_SI

Activity Title: Street Improvements

Activity Type:

Construction/reconstruction of streets

Project Number:

0006

Projected Start Date:

04/02/2020

Project Draw Block by HUD:

Not Blocked

Activity Draw Block by HUD:

Not Blocked

Block Drawdown By Grantee:

Not Blocked

National Objective:

Low/Mod: Benefit to low- and moderate-income persons/families

Activity Status:

Under Way

Project Title:

Local Infrastructure Program

Projected End Date:

02/28/2025

Project Draw Block Date by HUD:

08/18/2024 by Denise Hall

Activity Draw Block Date by HUD:

08/18/2024 by Denise Hall

Total Budget:

Grant Number Total Budget Most Impacted and Distressed Budget

B-17-DM-48-0001 \$ 2,527,542.35 \$ 2,527,542.35

B-18-DP-48-0001 \$ 0.00 \$ 0.00

<u>Total:</u> **\$ 2,527,542.35 \$ 2,527,542.35**

Other Funds: \$ 0.00

Total: \$ 2,527,542.35

Benefit Report Type:

Area Benefit (Census)

Ancillary Activities

None

Proposed Beneficiaries Total Low Mod Low/Mod%

of Persons 309 165 53.40

Proposed Accomplishments

of Linear feet of Public Improvement

27500

LMI%: 31.19



Responsible Organization Organization Type Proposed Budget

Refugio County Unknown \$ 2,527,542.35

Location Description:

Contruction shall take place in Refugio County at Vega Road, Autry Road, Austwell Cemetery Road, Williams Road-Tivoli, Bayside Cemetery Road and Rancho Grande Road.

Activity Description:

Refugio County shall repair and reconstruct the driving surface, sub-grade, and road base by milling, installing new compacted base material, installing new geo-grid, and applying asphalt to several streets and roads with incidental repairs to roadside ditches and shall complete associated appurtenances. These activities will meet low to moderate income national objective.

Environmental Assessment	UNDERWAY		
Environmental Reviews:	None		
Activity Attributes:	None		
Activity Supporting Documents:		None	



Grantee Activity Number: INF_HMID_LMI_20-065-110-

C306 RefugioCounty WF

Activity Title: Water Facilities

Activity Type:

Construction/reconstruction of water/sewer lines or systems

Project Number:

0006

Projected Start Date:

04/02/2020

Project Draw Block by HUD:

Not Blocked

Activity Draw Block by HUD:

Not Blocked

Block Drawdown By Grantee:

Not Blocked

National Objective:

Low/Mod: Benefit to low- and moderate-income persons/families

Activity Status:

Under Way

Project Title:

Local Infrastructure Program

Projected End Date:

06/30/2023

Project Draw Block Date by HUD:

08/18/2024 by Denise Hall

Activity Draw Block Date by HUD:

08/18/2024 by Denise Hall

Total Budget:

Grant Number Total Budget Most Impacted and Distressed Budget

B-17-DM-48-0001 \$ 798,750.00 \$ 798,750.00

B-18-DP-48-0001 \$ 0.00 \$ 0.00

<u>Total:</u> **\$ 798,750.00 \$ 798,750.00**

Other Funds: \$ 0.00

Total: \$ 798,750.00

Benefit Report Type:

Area Benefit (Census)

Ancillary Activities

None

Proposed Beneficiaries Total Low Mod Low/Mod%

of Persons 605 320 52.89

Proposed Accomplishments Total

of public facilities 1

LMI%: 45.86



Responsible OrganizationOrganization TypeProposed BudgetRefugio CountyUnknown\$ 798,750.00

Location Description:

Contruction shall take place in Refugio County at Refugio County WCID #1 Water Treatment Plant.

Activity Description:

Refugio County shall replace perimeter fencing, the pump building, two pumps, and the chlorination system; provide upgrades to electrical and pump controls; and complete associated appurtenances. These activities will meet low to moderate income national objective.

Environmental Assessment: UNDERWAY

Environmental Reviews: None

Activity Attributes: None



Grantee Activity Number: INF_HMID_LMI_20-065-113-C310_Baytown

Activity Title: Flood and Drainage Facilities

Activity Type:

Rehabilitation/reconstruction of a public improvement

Project Number:

0006

Projected Start Date:

04/15/2020

Project Draw Block by HUD:

Not Blocked

Activity Draw Block by HUD:

Not Blocked

Block Drawdown By Grantee:

Not Blocked

National Objective:

Low/Mod: Benefit to low- and moderate-income persons/families

Activity Status:

Under Way

Project Title:

Local Infrastructure Program

Projected End Date:

12/31/2023

Project Draw Block Date by HUD:

08/18/2024 by Denise Hall

Activity Draw Block Date by HUD:

08/18/2024 by Denise Hall

Total Budget:

Grant Number Total Budget Most Impacted and Distressed Budget

B-17-DM-48-0001 \$ 1,785,864.00 \$ 1,785,864.00

B-18-DP-48-0001 \$ 0.00 \$ 0.00

Total: \$ 1,785,864.00 \$ 1,785,864.00

Other Funds: \$ 0.00

Total: \$ 1,785,864.00

Benefit Report Type:

Area Benefit (Census)

Ancillary Activities

None

Proposed Beneficiaries Total Low Mod Low/Mod%

of Persons 200 126 63.00

Proposed Accomplishments Total

of Elevated Structures

of Linear feet of Public Improvement 3620

LMI%: 13.32

375



Responsible OrganizationOrganization TypeProposed BudgetBaytownLocal Government\$ 1,785,864.00

Location Description:

Construction shall take place in the City of Baytown at Lincoln Cedars Drive, Booker Street/Carver Street, Site 1 Outfall (Southwest), Site 2 South and East Circle Drive, Site 3 Outfall (East) and Site 4 Drainage Ditch (East of East Circle Drive).

Activity Description:

The City of Baytown shall replace storm sewer culverts, regrade roadside ditches, rehab outfall ditches with associated pavement repair, and complete associated appurtenances. These activities will meet low to moderate income national objective.

Environmental Assessment	: UNDERWAY		
Environmental Reviews:	None		
Activity Attributes:	None		
Activity Supporting Documents:		None	



Grantee Activity Number: INF_HMID_LMI_20-065-114-C313_Gregory

Activity Title: Sewer Facilities

Activity Type:

Construction/reconstruction of water/sewer lines or systems

Project Number:

0006

Projected Start Date:

04/29/2020

Project Draw Block by HUD:

Not Blocked

Activity Draw Block by HUD:

Not Blocked

Block Drawdown By Grantee:

Not Blocked

National Objective:

Low/Mod: Benefit to low- and moderate-income persons/families

Activity Status:

Under Way

Project Title:

Local Infrastructure Program

Projected End Date:

02/28/2024

Project Draw Block Date by HUD:

08/18/2024 by Denise Hall

Activity Draw Block Date by HUD:

08/18/2024 by Denise Hall

Total Budget:

Grant Number Total Budget Most Impacted and Distressed Budget

B-17-DM-48-0001 \$ 33,500.00 \$ 33,500.00

B-18-DP-48-0001 \$ 0.00 \$ 0.00

<u>Total:</u> **\$ 33,500.00 \$ 33,500.00**

Other Funds: \$ 0.00

Total: \$ 33,500.00

Benefit Report Type:

Area Benefit (Census)

Ancillary Activities

None

Proposed Beneficiaries Total Low Mod Low/Mod%

of Persons 94 94 100.00

Proposed Accomplishments Total

of public facilities 1

LMI%: 52.35



 Proposed Budget

GREGORY, CITY OF Local Government \$33,500.00

Location Description:

Installation shall take place in the City of Gregory at Orchid Circle Lift Station - Orchid Circle.

Activity Description:

The City of Gregory shall install 2 emergency backup generators and shall complete associated appurtenances. These activities will meet low to moderate income national objective.

Environmental Assessment: UNDERWAY

Environmental Reviews: None

Activity Attributes: None



Grantee Activity Number: INF_HMID_LMI_20-065-115-

C366 Austwell F&D

Activity Title: Flood and Drainage Facilities

Activity Type:

Rehabilitation/reconstruction of a public improvement

Project Number:

0006

Projected Start Date:

06/01/2020

Project Draw Block by HUD:

Not Blocked

Activity Draw Block by HUD:

Not Blocked

Block Drawdown By Grantee:

Not Blocked

National Objective:

Low/Mod: Benefit to low- and moderate-income persons/families

Activity Status:

Under Way

Project Title:

Local Infrastructure Program

Projected End Date:

08/31/2023

Project Draw Block Date by HUD:

08/18/2024 by Denise Hall

Activity Draw Block Date by HUD:

08/18/2024 by Denise Hall

Total Budget:

Grant Number Total Budget Most Impacted and Distressed Budget

B-17-DM-48-0001 \$ 218,929.00 \$ 218,929.00

B-18-DP-48-0001 \$ 0.00 \$ 0.00

<u>Total:</u> **\$ 218,929.00 \$ 218,929.00**

Other Funds: \$ 0.00

Total: \$ 218,929.00

Benefit Report Type:

Area Benefit (Census)

Ancillary Activities

None

Proposed BeneficiariesTotalLowModLow/Mod%# of Persons643960.94

Proposed Accomplishments Total

of Elevated Structures

of Linear feet of Public Improvement 16380



45.

Responsible Organization Organization Type Proposed Budget

Austwell, City of Local Government \$ 218,929.00

Location Description:

Construction shall take place in the Town of Austwell at Bay Street - From Stevens St. to appx 720 LF south along Bay St., McDowell Street (both sides of the street) - From Stevens St. to Gisler St., Main Street - From Stevens St. to Gisler St., Proctor Street (both sides of the street) - From Mernitz St. to Gisler St., Vandenberge Street (both sides of the street) - From Stevens St. to Gisler St., Mernitz Street (both sides of the street) - From Bay St. to F.M. 239, Austin Street (both sides of the street) - From Bay St. to Proctor St. and Hexter Street - From Bay St. to Luthardt St.

Activity Description:

The Town of Austwell shall conduct ditch improvements, install new culverts, and install safety end treatments with associated pavement repair, and shall complete associated appurtenances. These activities will meet low to moderate income national objective.

Environmental Assessment: UNDERWAY

Environmental Reviews: None

Activity Attributes: None



Grantee Activity Number: INF_HMID_LMI_20-065-115-C366_Austwell_PF

Activity Title: Public Facilities

Activity Type:

Rehabilitation/reconstruction of public facilities

Project Number:

0006

Projected Start Date:

06/01/2020

Project Draw Block by HUD:

Not Blocked

Activity Draw Block by HUD:

Not Blocked

Block Drawdown By Grantee:

Not Blocked

National Objective:

Low/Mod: Benefit to low- and moderate-income persons/families

Activity Status:

Under Way

Project Title:

Local Infrastructure Program

Projected End Date:

08/31/2023

Project Draw Block Date by HUD:

08/18/2024 by Denise Hall

Activity Draw Block Date by HUD:

08/18/2024 by Denise Hall

Total Budget:

Grant Number Total Budget Most Impacted and Distressed Budget

B-17-DM-48-0001 \$ 32,855.00 \$ 32,855.00

B-18-DP-48-0001 \$ 0.00 \$ 0.00

Total: \$ 32,855.00 \$ 32,855.00

Other Funds: \$ 0.00

Total: \$ 32,855.00

Benefit Report Type:

Area Benefit (Census)

Ancillary Activities

None

Proposed Beneficiaries Total Low Mod Low/Mod%

of Persons 118 62 52.54

Proposed Accomplishments Total

of Elevated Structures

of public facilities 1

LMI%: 45.86



Austwell, City of Local Government \$32,855.00

Location Description:

Construction shall take place in the Town of Austwell at Community Center - 311 Bay Street.

Activity Description:

The Town of Austwell shall install a permanent emergency generator and shall complete all associated appurtenances. These activities will meet low to moderate income national objective.

Environmental Assessment: UNDERWAY

Environmental Reviews: None

Activity Attributes: None



Grantee Activity Number: INF_HMID_LMI_20-065-115-C366_Austwell_SF

Activity Title: Sewer Facilities

Activity Type:

Construction/reconstruction of water/sewer lines or systems

Project Number:

0006

Projected Start Date:

06/01/2020

Project Draw Block by HUD:

Not Blocked

Activity Draw Block by HUD:

Not Blocked

Block Drawdown By Grantee:

Not Blocked

National Objective:

Low/Mod: Benefit to low- and moderate-income persons/families

Activity Status:

Under Way

Project Title:

Local Infrastructure Program

Projected End Date:

08/31/2023

Project Draw Block Date by HUD:

08/18/2024 by Denise Hall

Activity Draw Block Date by HUD:

08/18/2024 by Denise Hall

Total Budget:

Grant Number Total Budget Most Impacted and Distressed Budget

B-17-DM-48-0001 \$ 157,954.00 \$ 157,954.00

B-18-DP-48-0001 \$ 0.00 \$ 0.00

<u>Total:</u> **\$ 157,954.00 \$ 157,954.00**

Other Funds: \$ 0.00

Total: \$ 157,954.00

Benefit Report Type:

Area Benefit (Census)

Ancillary Activities

None

Proposed Beneficiaries Total Low Mod Low/Mod%

of Persons 118 62 52.54

Proposed Accomplishments Total

of public facilities 3

LMI%: 45.86



Responsible Organization

Organization Type

Proposed Budget

Austwell, City of

Local Government

\$ 157,954.00

Location Description:

Construction shall take place in the Town of Austwell at Wastewater Treatment Plant - 814 Main Street, North Lift Station - 510 McDowell Street and South Lift Station - 317 Proctor Street.

Activity Description:

The Town of Austwell shall construct a new windstorm rated wastewater treatment equipment building, install permanent emergency generators at two lift stations with intruder resistant fencing, and shall completed all associated appurtenances. These activities will meet low to moderate income national objective.

Environment	al Assessment:		t:	UNDERWAY	

Environmental Reviews: None

Activity Attributes: None



Grantee Activity Number: INF_HMID_LMI_20-065-115-C366_Austwell_WF

Activity Title: Water Facilities

Activity Type:

Construction/reconstruction of water/sewer lines or systems

Project Number:

0006

Projected Start Date:

06/01/2020

Project Draw Block by HUD:

Not Blocked

Activity Draw Block by HUD:

Not Blocked

Block Drawdown By Grantee:

Not Blocked

National Objective:

Low/Mod: Benefit to low- and moderate-income persons/families

Activity Status:

Under Way

Project Title:

Local Infrastructure Program

Projected End Date:

08/31/2023

Project Draw Block Date by HUD:

08/18/2024 by Denise Hall

Activity Draw Block Date by HUD:

08/18/2024 by Denise Hall

Total Budget:

Grant Number Total Budget Most Impacted and Distressed Budget

B-17-DM-48-0001 \$ 181,963.00 \$ 181,963.00

B-18-DP-48-0001 \$ 0.00 \$ 0.00

<u>Total:</u> **\$ 181,963.00 \$ 181,963.00**

Other Funds: \$ 0.00

Total: \$ 181,963.00

Benefit Report Type:

Area Benefit (Census)

Ancillary Activities

None

Proposed Beneficiaries Total Low Mod Low/Mod%

of Persons 118 62 52.54

Proposed Accomplishments Total

of public facilities 1

LMI%: 45.86



Responsible Organization

Organization Type

Proposed Budget

Austwell, City of

Local Government

\$ 181,963.00

Location Description:

Construction shall take place in the Town of Austwell at Water Treatment Plant - 601 Main Street.

Activity Description:

The Town of Austwell shall construct a new windstorm rated water treatment equipment building, install a permanent emergency generator, and shall complete all associated appurtenances. These activities will meet low to moderate income national objective.

Environmental Assessment: UNDERWAY

Environmental Reviews: None

Activity Attributes: None



Grantee Activity Number: INF_HMID_LMI_20-065-117-C378_PlumGrove

Activity Title: Street Improvements

Activity Type:

Construction/reconstruction of streets

Project Number:

0006

Projected Start Date:

06/07/2020

Project Draw Block by HUD:

Not Blocked

Activity Draw Block by HUD:

Not Blocked

Block Drawdown By Grantee:

Not Blocked

National Objective:

Low/Mod: Benefit to low- and moderate-income persons/families

Activity Status:

Under Way

Project Title:

Local Infrastructure Program

Projected End Date:

08/30/2023

Project Draw Block Date by HUD:

08/18/2024 by Denise Hall

Activity Draw Block Date by HUD:

08/18/2024 by Denise Hall

Total Budget:

Grant Number Total Budget Most Impacted and Distressed Budget

B-17-DM-48-0001 \$ 406,185.00 \$ 406,185.00

B-18-DP-48-0001 \$ 0.00 \$ 0.00

<u>Total:</u> \$ 406,185.00 \$ 406,185.00

Other Funds: \$ 0.00

Total: \$ 406,185.00

Benefit Report Type:

Area Benefit (Census)

Ancillary Activities

None

Proposed BeneficiariesTotalLowModLow/Mod%# of Persons47024051.06

Proposed Accomplishments Total

of Linear feet of Public Improvement 2360

LMI%: 41.44



Responsible Organization

Organization Type

Proposed Budget

City of Plum Grove

Local Government

\$ 406,185.00

Location Description:

Construction shall take place in the City of Plum Grove at FM 1010/Plum Grove Street and CR 351.

Activity Description:

The City of Plum Grove shall repair and reconstruct the driving surface and road base by applying asphalt, chip-seal over a limestone flex base, and replacing all cross-culverts, driveway culverts and intersection culverts, with incidental repairs to roadside ditches located adjacent to street improvements and complete associated appurtenances. These activities will meet low to moderate income national objective.

Environmental Assessment: COMPLETED

Environmental Reviews: None

Activity Attributes: None



Grantee Activity Number: INF_HMID_LMI_20-065-118-

C388 BrazoriaCounty

Activity Title: Flood and Drainage Facilities

Activity Type:

Rehabilitation/reconstruction of a public improvement

Project Number:

0006

Projected Start Date:

06/05/2020

Project Draw Block by HUD:

Not Blocked

Activity Draw Block by HUD:

Not Blocked

Block Drawdown By Grantee:

Not Blocked

National Objective:

Low/Mod: Benefit to low- and moderate-income persons/families

Activity Status:

Under Way

Project Title:

Local Infrastructure Program

Projected End Date:

08/31/2025

Project Draw Block Date by HUD:

08/18/2024 by Denise Hall

Activity Draw Block Date by HUD:

08/18/2024 by Denise Hall

Total Budget:

Grant Number Total Budget Most Impacted and Distressed Budget

B-17-DM-48-0001 \$ 10,917,829.00 \$ 10,917,829.00

B-18-DP-48-0001 \$ 0.00 \$ 0.00

<u>Total:</u> **\$ 10,917,829.00 \$ 10,917,829.00**

Other Funds: \$ 0.00

Total: \$ 10,917,829.00

Benefit Report Type:

Area Benefit (Census)

Ancillary Activities

None

Proposed Beneficiaries Total Low Mod Low/Mod%

of Persons 4459 2784 62.44

Proposed Accomplishments

of Targeted Section 3 Labor Hours

1

of Section 3 Labor Hours



of Total Labor Hours 1

of Elevated Structures

of Linear feet of Public Improvement 49070

LMI%: 46.76

Proposed budgets for organizations carrying out Activity:

Brazoria County Local Government \$ 10,917,829.00

Location Description:

Construction shall take place in Brazoria County at Wild Peach Village Drainage Improvements, Choate and Chigger Roadway and Ditch Improvements, and Hastings Roadway and Ditch Improvements.

Activity Description:

Brazoria County shall perform culvert improvements, roadside ditch regrading, roadway improvments, widen and improve channels, increase capacity of the roadside ditch, and complete all associated appurtenances. These activities will meet low to moderate income national objective.

Environmental Assessment: UNDERWAY

Environmental Reviews: None

Activity Attributes: None



Grantee Activity Number: INF_HMID_LMI_20-065-119-

C390 WestOrange F&D

Activity Title: Flood and Drainage Facilities

Activity Type:

Rehabilitation/reconstruction of a public improvement

Project Number:

0006

Projected Start Date:

06/01/2020

Project Draw Block by HUD:

Not Blocked

Activity Draw Block by HUD:

Not Blocked

Block Drawdown By Grantee:

Not Blocked

National Objective:

Low/Mod: Benefit to low- and moderate-income persons/families

Activity Status:

Under Way

Project Title:

Local Infrastructure Program

Projected End Date:

12/31/2024

Project Draw Block Date by HUD:

08/18/2024 by Denise Hall

Activity Draw Block Date by HUD:

08/18/2024 by Denise Hall

Total Budget:

Grant Number Total Budget Most Impacted and Distressed Budget

B-17-DM-48-0001 \$ 2,883,130.30 \$ 2,883,130.30

B-18-DP-48-0001 \$ 0.00 \$ 0.00

<u>Total:</u> **\$ 2,883,130.30 \$ 2,883,130.30**

Other Funds: \$ 0.00

Total: \$ 2,883,130.30

Benefit Report Type:

Area Benefit (Census)

Ancillary Activities

None

Proposed Beneficiaries

Total

Low

Mod

Low/Mod%

of Persons

3374

2606

77.24

Proposed Accomplishments Total

of Elevated Structures

of Linear feet of Public Improvement 59335



52.95

Responsible Organization Organization Type Proposed Budget

West Orange Unknown \$ 2,883,130.30

Location Description:

Construction shall take place in the City of West Orange at Edgar Brown Dr., MacArthur Dr., South Ave., Linda St., Katherine St., Joyce St., Irene St., Henrietta St., Gloria St., Tanglewood Ave. 1-3, Ester St., Donnell St., Carol St., Broad St., Alder St., Stakes St., Sims St., Holley Ln., Broussard St., Mulberry St., Plum St., Crabtree Ave., Bradford St, Dayton St., Western Ave., Jasper St., Bowie Ave., Milam Ave. and Dowling St.

Activity Description:

The City of West Orange shall deepen, widen, and regrade ditches, remove debris and replace culverts, repair driveways and shall complete all associated appurtenances. These activities will meet low to moderate income national objective.

Environmental Assessment: UNDERWAY

Environmental Reviews: None

Activity Attributes: None



Grantee Activity Number: INF_HMID_LMI_20-065-119-

C390 WestOrange PF

Activity Title: Public Facilities

Activity Type:

Rehabilitation/reconstruction of public facilities

Project Number:

0006

Projected Start Date:

06/01/2020

Project Draw Block by HUD:

Not Blocked

Activity Draw Block by HUD:

Not Blocked

Block Drawdown By Grantee:

Not Blocked

National Objective:

Low/Mod: Benefit to low- and moderate-income persons/families

Activity Status:

Under Way

Project Title:

Local Infrastructure Program

Projected End Date:

12/31/2024

Project Draw Block Date by HUD:

08/18/2024 by Denise Hall

Activity Draw Block Date by HUD:

08/18/2024 by Denise Hall

Total Budget:

Grant Number Total Budget Most Impacted and Distressed Budget

B-17-DM-48-0001 \$ 476,242.00 \$ 476,242.00

B-18-DP-48-0001 \$ 0.00 \$ 0.00

<u>Total:</u> **\$ 476,242.00 \$ 476,242.00**

Other Funds: \$ 0.00

Total: \$ 476,242.00

Benefit Report Type:

Area Benefit (Census)

Ancillary Activities

None

Proposed BeneficiariesTotalLowModLow/Mod%# of Persons3374260677.24

Proposed Accomplishments Total

of Elevated Structures

of public facilities 1



52.95

Responsible Organization Organization Type Proposed Budget

West Orange Unknown \$476,242.00

Location Description:

Construction shall take place in the City of West Orange at Fire Department Equipment Compound - 2700 Austin Ave.

Activity Description:

The City of West Orange shall procure a pumper truck, a rescue boat, air packs and bunker gear and shall complete all associated appurtenances. These activities will meet low to moderate income national objective.

Environmental Assessment: UNDERWAY

Environmental Reviews: None

Activity Attributes: None



Grantee Activity Number: INF_HMID_LMI_20-065-119-

C390 WestOrange SF

Activity Title: Sewer Facilities

Activity Type:

Construction/reconstruction of water/sewer lines or systems

Project Number:

0006

Projected Start Date:

06/01/2020

Project Draw Block by HUD:

Not Blocked

Activity Draw Block by HUD:

Not Blocked

Block Drawdown By Grantee:

Not Blocked

National Objective:

Low/Mod: Benefit to low- and moderate-income persons/families

Activity Status:

Under Way

Project Title:

Local Infrastructure Program

Projected End Date:

12/31/2024

Project Draw Block Date by HUD:

08/18/2024 by Denise Hall

Activity Draw Block Date by HUD:

08/18/2024 by Denise Hall

Total Budget:

Grant Number Total Budget Most Impacted and Distressed Budget

B-17-DM-48-0001 \$ 1,360,895.00 \$ 1,360,895.00

B-18-DP-48-0001 \$ 0.00 \$ 0.00

<u>Total:</u> **\$ 1,360,895.00 \$ 1,360,895.00**

Other Funds: \$ 0.00

Total: \$ 1,360,895.00

Benefit Report Type:

Area Benefit (Census)

Ancillary Activities

None

Proposed BeneficiariesTotalLowModLow/Mod%# of Persons3374260677.24

Proposed Accomplishments Total

of public facilities 1

LMI%: 52.95



None

Responsible OrganizationOrganization TypeProposed BudgetWest OrangeUnknown\$ 1,360,895.00

Location Description:

Construction shall take place in the City of West Orange at WWTP.

Activity Description:

Environmental Reviews:

The City of West Orange shall reconstruct and elevate the wastewater treatment facility to include site fill, concrete paving, a precast concrete building and motor control center, a generator with automatic transfer switch and shall complete all associated appurtenances. These activities will meet low to moderate income national objective.

Environmental Assessment: UNDERWAY

Activity Attributes: None



Grantee Activity Number: INF_HMID_LMI_20-065-119-

C390_WestOrange_SI

Activity Title: Street Improvements

Activity Type:

Construction/reconstruction of streets

Project Number:

0006

Projected Start Date:

06/01/2020

Project Draw Block by HUD:

Not Blocked

Activity Draw Block by HUD:

Not Blocked

Block Drawdown By Grantee:

Not Blocked

National Objective:

Low/Mod: Benefit to low- and moderate-income persons/families

Activity Status:

Under Way

Project Title:

Local Infrastructure Program

Projected End Date:

12/31/2024

Project Draw Block Date by HUD:

08/18/2024 by Denise Hall

Activity Draw Block Date by HUD:

08/18/2024 by Denise Hall

Total Budget:

Grant Number Total Budget Most Impacted and Distressed Budget

B-17-DM-48-0001 \$ 2,620,034.00 \$ 2,620,034.00

B-18-DP-48-0001 \$ 0.00 \$ 0.00

<u>Total:</u> \$ 2,620,034.00 \$ 2,620,034.00

Other Funds: \$ 0.00

Total: \$ 2,620,034.00

Benefit Report Type:

Area Benefit (Census)

Ancillary Activities

None

Proposed BeneficiariesTotalLowModLow/Mod%# of Persons3374260677.24

Proposed Accomplishments

of Linear feet of Public Improvement

29533

LMI%: 52.95



Responsible Organization

Organization Type

Proposed Budget

West Orange Unknown \$ 2,620,034.00

Location Description:

Construction shall take place in the City of West Orange at South Avenue, Western Avenue, Flint St., Dayton St., Travis St., Burnet St., Smith St., Dowling St., Milam St., Newton St., Alamo Circle, Buffalo St., Mustang St., Longhorn Ave., Westmore Ave., Greenbriar St., South Ave at Adams Bayou and Western Ave at Adams Bayou.

Activity Description:

The City of West Orange shall repair and reconstruct driving surfaces by installing new compacted base material, milling,

11, 0 1	complete all associated appurtenances. These activities will meet low to moderate income
Environmental Assessment	: UNDERWAY
Environmental Reviews:	None
Activity Attributes:	None
Activity Supporting Documents:	None



Grantee Activity Number: INF_HMID_LMI_20-065-120-C407_Vidor_F&D

Activity Title: Flood and Drainage Facilities

Activity Type:

Rehabilitation/reconstruction of a public improvement

Project Number:

0006

Projected Start Date:

06/15/2020

Project Draw Block by HUD:

Not Blocked

Activity Draw Block by HUD:

Not Blocked

Block Drawdown By Grantee:

Not Blocked

National Objective:

Low/Mod: Benefit to low- and moderate-income persons/families

Activity Status:

Under Way

Project Title:

Local Infrastructure Program

Projected End Date:

12/31/2024

Project Draw Block Date by HUD:

08/18/2024 by Denise Hall

Activity Draw Block Date by HUD:

08/18/2024 by Denise Hall

Total Budget:

Grant Number Total Budget Most Impacted and Distressed Budget

B-17-DM-48-0001 \$ 1,081,198.52 \$ 1,081,198.52

B-18-DP-48-0001 \$ 0.00 \$ 0.00

Total: \$ 1,081,198.52 \$ 1,081,198.52

Other Funds: \$ 0.00

Total: \$ 1,081,198.52

Benefit Report Type:

Area Benefit (Census)

Ancillary Activities

None

Proposed Beneficiaries Total Low Mod Low/Mod%

of Persons 3200 1855 57.97

Proposed Accomplishments Total

of Elevated Structures

of Linear feet of Public Improvement 735

LMI%: 48.32



Responsible OrganizationOrganization TypeProposed BudgetVidorUnknown\$ 1,081,198.52

Location Description:

Construction shall take place in the City of Vidor at Elgie Street, Tiger Creek Crossing and Orange Street.

Activity Description:

The City of Vidor shall install new storm sewer pipe; replace storm sewer culverts; regrade roadside ditches; install outfall ditches and inlet boxes; provide fill and embankment work, topsoil, and associated pavement repair; and shall complete all associated appurtenances. These activities will meet low to moderate income national objective.

Activity Supporting Documents:	None
Activity Attributes:	one
Environmental Reviews:	None
Environmental Assessment:	UNDERWAY



Grantee Activity Number: INF_HMID_LMI_20-065-120-C407_Vidor_SI

Activity Title: Street Improvements

Activity Type:

Construction/reconstruction of streets

Project Number:

0006

Projected Start Date:

06/15/2020

Project Draw Block by HUD:

Not Blocked

Activity Draw Block by HUD:

Not Blocked

Block Drawdown By Grantee:

Not Blocked

National Objective:

Low/Mod: Benefit to low- and moderate-income persons/families

Activity Status:

Under Way

Project Title:

Local Infrastructure Program

Projected End Date:

12/31/2024

Project Draw Block Date by HUD:

08/18/2024 by Denise Hall

Activity Draw Block Date by HUD:

08/18/2024 by Denise Hall

Total Budget:

Grant Number Total Budget Most Impacted and Distressed Budget

B-17-DM-48-0001 \$ 3,381,956.00 \$ 3,381,956.00

B-18-DP-48-0001 \$ 0.00 \$ 0.00

<u>Total:</u> **\$ 3,381,956.00 \$ 3,381,956.00**

Other Funds: \$ 0.00

Total: \$ 3,381,956.00

Benefit Report Type:

Area Benefit (Census)

Ancillary Activities

None

Proposed Beneficiaries Total Low Mod Low/Mod%

of Persons 3980 2170 54.52

Proposed Accomplishments

of Linear feet of Public Improvement

3390

LMI%: 43.88



Responsible Organization

Organization Type

Proposed Budget

Vidor

Unknown

\$ 3,381,956.00

Location Description:

Construction shall take place in the City of Vidor at North Archie Street, Elgie Street and Alamo Street Bridge.

Activity Description:

The City of Vidor shall conduct roadway improvements by reconstructing the driving surface, subgrade, road base milling, applying asphalt, reconstructing manholes, and striping of several streets and shall complete all associated appurtenances. Subrecipient shall also replace and install concrete bridges with slope paving and rip rap and shall complete all associated appurtenances. These activities will meet low to moderate income national objective.

Environmental Assessment: UNDERWAY

Environmental Reviews: None

Activity Attributes: None



Grantee Activity Number: INF_HMID_LMI_20-065-121-

C408_JeffersonCounty_F&D

Activity Title: Flood and Drainage Facilities

Activity Type:

Rehabilitation/reconstruction of a public improvement

Project Number:

0006

Projected Start Date:

05/28/2020

Project Draw Block by HUD:

Not Blocked

Activity Draw Block by HUD:

Not Blocked

Block Drawdown By Grantee:

Not Blocked

National Objective:

Low/Mod: Benefit to low- and moderate-income persons/families

Activity Status:

Under Way

Project Title:

Local Infrastructure Program

Projected End Date:

08/30/2023

Project Draw Block Date by HUD:

08/18/2024 by Denise Hall

Activity Draw Block Date by HUD:

08/18/2024 by Denise Hall

Total Budget:

Grant Number Total Budget Most Impacted and Distressed Budget

B-17-DM-48-0001 \$ 4,488,109.60 \$ 4,488,109.60

B-18-DP-48-0001 \$ 0.00 \$ 0.00

<u>Total:</u> **\$4,488,109.60 \$4,488,109.60**

Other Funds: \$ 0.00

Total: \$ 4,488,109.60

Benefit Report Type:

Area Benefit (Census)

Ancillary Activities

None

Proposed BeneficiariesTotalLowModLow/Mod%# of Persons1886121764.53

Proposed Accomplishments Total

of Elevated Structures

of Linear feet of Public Improvement 2750



36.75
36.7

Jefferson County Unknown \$ 4,488,109.60

Location Description:

Construction shall take placein Jefferson County at Crane Bayou.

Activity Description:

Jefferson County shall increase the capacity of existing ditches and crossings; reconstruct and elevate a bridge; replace culverts; reconstruct existing ditches; add concrete lining; provide fill; complete embankment work; install transfer switches, tanks, two generators, SCADA, and electrical components; construct generator housing; and complete associated appurtenances. These activities will meet the urgent need national objective.

Environmental Assessment: UNDERWAY

Environmental Reviews: None

Activity Attributes: None



Grantee Activity Number: INF_HMID_LMI_20-065-123-

C430_MatagordaCounty_SI

Activity Title: Street Improvements

Activity Type:

Construction/reconstruction of streets

Project Number:

0006

Projected Start Date:

06/10/2020

Project Draw Block by HUD:

Not Blocked

Activity Draw Block by HUD:

Not Blocked

Block Drawdown By Grantee:

Not Blocked

National Objective:

Low/Mod: Benefit to low- and moderate-income persons/families

Activity Status:

Under Way

Project Title:

Local Infrastructure Program

Projected End Date:

08/31/2025

Project Draw Block Date by HUD:

08/18/2024 by Denise Hall

Activity Draw Block Date by HUD:

08/18/2024 by Denise Hall

Total Budget:

Grant Number Total Budget Most Impacted and Distressed Budget

B-17-DM-48-0001 \$ 352,206.00 \$ 352,206.00

B-18-DP-48-0001 \$ 0.00 \$ 0.00

<u>Total:</u> **\$ 352,206.00 \$ 352,206.00**

Other Funds: \$ 0.00

Total: \$ 352,206.00

Benefit Report Type:

Area Benefit (Census)

Ancillary Activities

None

Proposed BeneficiariesTotalLowModLow/Mod%# of Persons1005252.00

Proposed Accomplishments

of Linear feet of Public Improvement

2300

LMI%: 32.32



Responsible Organization Organization Type Proposed Budget \$ 352,206.00

Matagorda County Unknown

Location Description:

Construction shall take place Matagorda County in the City of Sargent at Marlin Drive.

Activity Description:

Matagorda County shall reclaim and stabilize existing roadway with concrete, limestone base, roadway prime coat, and 2-course seal coat and shall complete all associated appurtenances. These activities will meet low to moderate income national objective.

Environmental Assessment: UNDERWAY

Environmental Reviews: None

Activity Attributes: None



Grantee Activity Number: INF_HMID_LMI_20-065-127-C438_Danbury

Activity Title: Sewer Facilities

Activity Type:

Construction/reconstruction of water/sewer lines or systems

Project Number:

0006

Projected Start Date:

07/23/2020

Project Draw Block by HUD:

Not Blocked

Activity Draw Block by HUD:

Not Blocked

Block Drawdown By Grantee:

Not Blocked

National Objective:

Low/Mod: Benefit to low- and moderate-income persons/families

Activity Status:

Under Way

Project Title:

Local Infrastructure Program

Projected End Date:

02/28/2024

Project Draw Block Date by HUD:

08/18/2024 by Denise Hall

Activity Draw Block Date by HUD:

08/18/2024 by Denise Hall

Total Budget:

Grant Number Total Budget Most Impacted and Distressed Budget

B-17-DM-48-0001 \$ 149,805.00 \$ 149,805.00

B-18-DP-48-0001 \$ 0.00 \$ 0.00

<u>Total:</u> **\$ 149,805.00 \$ 149,805.00**

Other Funds: \$ 0.00

Total: \$ 149,805.00

Benefit Report Type:

Area Benefit (Census)

Ancillary Activities

None

Proposed Beneficiaries Total Low Mod Low/Mod%

of Persons 84 54 64.29

Proposed Accomplishments Total

of Targeted Section 3 Labor Hours

of Section 3 Labor Hours

of Total Labor Hours

407



Activity funds eligible for DREF (Ike Only)

of Linear miles of Public Improvement

of Linear feet of Public Improvement

of public facilities

LMI%: 50.5

Proposed budgets for organizations carrying out Activity:

Responsible Organization

Organization Type

Proposed Budget

DANBURY, CITY OF

Local Government

1415

\$ 149,805.00

Location Description:

Construction shall take place in the City of Danbury at Alley between Avenue J and Avenue K, Alley between Avenue K and Avenue L, and Novak Road and Alley between Ave C and Ave D.

Activity Description:

The City of Danbury shall rehabilitate sanitary sewer line, replace manholes and shall complete all associated appurtenances. These activities will meet low to moderate income national objective.

Environmental Assessment: UNDERWAY

Environmental Reviews: None

Activity Attributes: None



Grantee Activity Number: INF_HMID_LMI_20-065-135-C481_MontBelvieu

Activity Title: Sewer Facilities

Activity Type:

Construction/reconstruction of water/sewer lines or systems

Project Number:

0006

Projected Start Date:

06/15/2020

Project Draw Block by HUD:

Not Blocked

Activity Draw Block by HUD:

Not Blocked

Block Drawdown By Grantee:

Not Blocked

National Objective:

Low/Mod: Benefit to low- and moderate-income persons/families

Activity Status:

Under Way

Project Title:

Local Infrastructure Program

Projected End Date:

08/31/2023

Project Draw Block Date by HUD:

08/18/2024 by Denise Hall

Activity Draw Block Date by HUD:

08/18/2024 by Denise Hall

Total Budget:

Grant Number Total Budget Most Impacted and Distressed Budget

B-17-DM-48-0001 \$ 534,732.00 \$ 534,732.00

B-18-DP-48-0001 \$ 0.00 \$ 0.00

<u>Total:</u> **\$ 534,732.00 \$ 534,732.00**

Other Funds: \$ 0.00

Total: \$ 534,732.00

Benefit Report Type:

Area Benefit (Census)

Ancillary Activities

None

Proposed Beneficiaries Total Low Mod Low/Mod%

of Persons 678 561 82.74

Proposed Accomplishments

of Linear feet of Public Improvement

5664

LMI%: 41.06



Responsible OrganizationOrganization TypeProposed BudgetMONT BELVIEU, CITY OFLocal Government\$ 534,732.00

Location Description:

Construction shall take place in the City of Mont Belvieu at Hwy 147 - North Main St. to Langston Dr.

Activity Description:

The City of Mont Belvieu shall construct a gravity sewer line and shall complete all associated appurtenances. These activities will meet low to moderate income national objective.

Environmental Assessment: UNDERWAY

Environmental Reviews: None

Activity Attributes: None



Grantee Activity Number: INF_HMID_LMI_20-065-136-

C491 MontgomeryCounty F&D

Activity Title: Flood and Drainage

Activity Type:

Rehabilitation/reconstruction of a public improvement

Project Number:

0006

Projected Start Date:

07/14/2020

Project Draw Block by HUD:

Not Blocked

Activity Draw Block by HUD:

Not Blocked

Block Drawdown By Grantee:

Not Blocked

National Objective:

Low/Mod: Benefit to low- and moderate-income persons/families

Activity Status:

Under Way

Project Title:

Local Infrastructure Program

Projected End Date:

08/31/2024

Project Draw Block Date by HUD:

08/18/2024 by Denise Hall

Activity Draw Block Date by HUD:

Total Budget:

Grant Number Total Budget Most Impacted and Distressed Budget

B-17-DM-48-0001 \$ 5,589,506.60 \$ 5,589,506.60

B-18-DP-48-0001 \$ 0.00 \$ 0.00

<u>Total:</u> \$ 5,589,506.60 \$ 5,589,506.60

Other Funds: \$ 0.00

Total: \$ 5,589,506.60

Benefit Report Type:

Area Benefit (Census)

Ancillary Activities

None

Proposed BeneficiariesTotalLowModLow/Mod%# of Persons8895496555.82

Total

of Elevated Structures

Proposed Accomplishments

Activity funds eligible for DREF (Ike Only)



# of cable feet of public utility					
# of Linear miles of Public Improvemen	nt				
# of Linear feet of Public Improvement			37300		
LMI%:					
Proposed budgets for orga	anizations carrying	out Activity	:		
Responsible Organization			Organization Type	Proposed Budget	
Montgomery County			Local Government	\$ 5,589,506.60	
Location Description:					
Construction shall take place in Mont Louise Lane, Porter Heights, Tamina				ne, Alexander Lane,	
Activity Description:					
Montgomery County shall install new ditches and inlet boxes; provide fill ar and a lift station with back-up general activities will meet low to moderate in	nd embankment work, tops tor for storm water convey	soil, and associate	d pavement repair; creat	e detention ponds,	
Environmental Assessmen	t: UNDERWAY				
Environmental Reviews:	None				
Activity Attributes:	None				
Activity Supporting Documents	s:	None			



Grantee Activity Number: INF_HMID_LMI_20-065-140-C594_Orange_F&D

Activity Title: Flood and Drainage

Activity Type:

Rehabilitation/reconstruction of a public improvement

Project Number:

0006

Projected Start Date:

09/13/2020

Project Draw Block by HUD:

Not Blocked

Activity Draw Block by HUD:

Not Blocked

Block Drawdown By Grantee:

Not Blocked

National Objective:

Low/Mod: Benefit to low- and moderate-income persons/families

Activity Status:

Under Way

Project Title:

Local Infrastructure Program

Projected End Date:

01/31/2025

Project Draw Block Date by HUD:

08/18/2024 by Denise Hall

Activity Draw Block Date by HUD:

08/18/2024 by Denise Hall

Total Budget:

Grant Number Total Budget Most Impacted and Distressed Budget

B-17-DM-48-0001 \$ 5,929,847.40 \$ 5,929,847.40

B-18-DP-48-0001 \$ 0.00 \$ 0.00

Total: \$5,929,847.40 \$5,929,847.40

Other Funds: \$ 0.00

Total: \$ 5,929,847.40

Benefit Report Type:

Area Benefit (Census)

Ancillary Activities

None

Proposed Beneficiaries Total Low Mod Low/Mod%

of Persons 6445 3650 56.63

Proposed Accomplishments Total

of Elevated Structures

of Linear feet of Public Improvement 6588

LMI%: 46.99



None

Responsible Organization Organization Type Proposed Budget Orange Unknown \$5,929,847.40

Location Description:

Construction shall take place in the City of Orange at Coopers Gully Channel Phase 2 and Coopers Gully Channel Phase 2.B.

Activity Description:

The City of Orangeshall widen existing ditches and add concrete lining, repair bridge rip-rap and slope protection (bridge headwalls), and complete all associated appurtenances. These activities will meet low to moderate income national objective.

Environmental Assessment: UNDERWAY Environmental Reviews:

Activity Attributes: None



Grantee Activity Number: INF_HMID_LMI_20-065-140-C594_Orange_PF

Activity Title: Public Facilities

Activity Type:

Rehabilitation/reconstruction of public facilities

Project Number:

0006

Projected Start Date:

09/13/2020

Project Draw Block by HUD:

Not Blocked

Activity Draw Block by HUD:

Not Blocked

Block Drawdown By Grantee:

Not Blocked

National Objective:

Low/Mod: Benefit to low- and moderate-income persons/families

Activity Status:

Under Way

Project Title:

Local Infrastructure Program

Projected End Date:

01/31/2025

Project Draw Block Date by HUD:

08/18/2024 by Denise Hall

Activity Draw Block Date by HUD:

08/18/2024 by Denise Hall

Total Budget:

Grant Number Total Budget Most Impacted and Distressed Budget

B-17-DM-48-0001 \$809,000.00 \$809,000.00

B-18-DP-48-0001 \$ 0.00 \$ 0.00

<u>Total:</u> \$809,000.00 \$809,000.00

Other Funds: \$ 0.00

Total: \$809,000.00

Benefit Report Type:

Area Benefit (Census)

Ancillary Activities

None

Proposed Beneficiaries Total Low Mod Low/Mod%

of Persons 10575 6290 59.48

Proposed Accomplishments Total

of Elevated Structures

of public facilities 3

LMI%: 50.18



Responsible OrganizationOrganization TypeProposed BudgetOrangeUnknown\$ 809,000.00

Location Description:

Equipment will be housed in the City of Orange at HC Pumper - 501 7th Street and HC SAR Vehicle - 1705 MacArthur Drive.

Activity Description:

The City of Orange shall purchase a custom high clearance fire pumper truck, and 2 high ground clearance vehicles. These activities will meet low to moderate income national objective.

Environmental Assessment: UNDERWAY

Environmental Reviews: None

Activity Attributes: None



Grantee Activity Number: INF_HMID_LMI_20-065-142-

C782 PortArthur F&D

Activity Title: Flood and Drainage

Activity Type:

Rehabilitation/reconstruction of a public improvement

Project Number:

0006

Projected Start Date:

02/24/2021

Project Draw Block by HUD:

Not Blocked

Activity Draw Block by HUD:

Not Blocked

Block Drawdown By Grantee:

Not Blocked

National Objective:

Low/Mod: Benefit to low- and moderate-income persons/families

Activity Status:

Under Way

Project Title:

Local Infrastructure Program

Projected End Date:

02/28/2024

Project Draw Block Date by HUD:

08/18/2024 by Denise Hall

Activity Draw Block Date by HUD:

08/18/2024 by Denise Hall

Total Budget:

Grant Number Total Budget Most Impacted and Distressed Budget

B-17-DM-48-0001 \$ 11,294,842.12 \$ 11,294,842.12

B-18-DP-48-0001 \$ 0.00 \$ 0.00

<u>Total:</u> **\$ 11,294,842.12 \$ 11,294,842.12**

Other Funds: \$ 0.00

Total: \$ 11,294,842.12

Benefit Report Type:

of Targeted Section 3 Labor Hours

Area Benefit (Census)

Ancillary Activities

None

Proposed BeneficiariesTotalLowModLow/Mod%# of Persons583663286456.31

Proposed Accomplishments Total

of Section 3 Labor Hours



# of Total Labor Hours	1

of Elevated Structures

Activity funds eligible for DREF (Ike Only)

of cable feet of public utility

of Linear miles of Public Improvement

of Linear feet of Public Improvement 46864

LMI%: 51.88

Proposed budgets for organizations carrying out Activity:

Responsible OrganizationOrganization TypeProposed BudgetPort ArthurUnknown\$ 11,294,842.12

Location Description:

Construction shall take place in the City of Port Arthur at El Vista, Port Acres Community, Stonegate Retention Lake and Stonegate Golf Course.

Activity Description:

The City of Port Arthur shall install new storm sewer pipe; replace storm sewer culverts; regrade roadside ditches; install outfall ditches and inlet boxes; provide fill and embankment work, topsoil, and associated pavement repair; and shall complete all associated appurtenances. Subrecipient will also re-shape and create new retention basins. These activities will meet low to moderate income national objective.

Environmental Reviews: None

Environmental Assessment: UNDERWAY

Activity Attributes

Subject to Section 3 Requirements: Yes



Grantee Activity Number: INF_HMID_LMI_20-065-144-

C843 Beaumont WF

Activity Title: Water Facilities

Activity Type:

Construction/reconstruction of water/sewer lines or systems

Project Number:

0006

Projected Start Date:

03/10/2021

Project Draw Block by HUD:

Not Blocked

Activity Draw Block by HUD:

Not Blocked

Block Drawdown By Grantee:

Not Blocked

National Objective:

Low/Mod: Benefit to low- and moderate-income persons/families

Activity Status:

Under Way

Project Title:

Local Infrastructure Program

Projected End Date:

03/31/2024

Project Draw Block Date by HUD:

08/18/2024 by Denise Hall

Activity Draw Block Date by HUD:

08/18/2024 by Denise Hall

Total Budget:

Grant Number Total Budget Most Impacted and Distressed Budget

B-17-DM-48-0001 \$ 9,861,717.39 \$ 9,861,717.39

B-18-DP-48-0001 \$ 0.00 \$ 0.00

<u>Total:</u> **\$ 9,861,717.39 \$ 9,861,717.39**

Other Funds: \$ 0.00

Total: \$ 9,861,717.39

Benefit Report Type:

Area Benefit (Census)

Ancillary Activities

None

Proposed BeneficiariesTotalLowModLow/Mod%# of Persons1329057882559.31

Proposed Accomplishments
of Targeted Section 3 Labor Hours

1

of Section 3 Labor Hours



of Total Labor Hours 1

Activity funds eligible for DREF (Ike Only)

of Linear miles of Public Improvement

of Linear feet of Public Improvement 17340

of public facilities

LMI%: 47.29

Proposed budgets for organizations carrying out Activity:

Responsible Organization Organization Type Proposed Budget

Beaumont Unknown \$ 9,861,717.39

Location Description:

Construction shall take place in the City of Beaumont at Pine Street Water Treatment Plant - 1550 Pine Street, Beaumont, Texas 77703.

Activity Description:

The City of Beaumont shall install a 42-in steel pipe waterline, a 36-in steel pipe waterline, manholes, dish head plug, pavement replacement and site work associated with construction and complete associated appurtenances. These activities will meet low to moderate income national objective.

Environmental Assessment: UNDERWAY

Environmental Reviews: None

Activity Attributes

Subject to Section 3 Requirements: Yes



Grantee Activity Number: INF_HMID_LMI_20-065-145-

C857_HardinCounty_F&D

Activity Title: Flood and Drainage

Activity Type:

Rehabilitation/reconstruction of a public improvement

Project Number:

0006

Projected Start Date:

02/26/2021

Project Draw Block by HUD:

Not Blocked

Activity Draw Block by HUD:

Not Blocked

Block Drawdown By Grantee:

Not Blocked

National Objective:

Low/Mod: Benefit to low- and moderate-income persons/families

Activity Status:

Under Way

Project Title:

Local Infrastructure Program

Projected End Date:

05/31/2024

Project Draw Block Date by HUD:

08/18/2024 by Denise Hall

Activity Draw Block Date by HUD:

08/18/2024 by Denise Hall

Total Budget:

Grant Number Total Budget Most Impacted and Distressed Budget

B-17-DM-48-0001 \$ 3,331,962.52 \$ 3,331,962.52

B-18-DP-48-0001 \$ 0.00 \$ 0.00

<u>Total:</u> **\$ 3,331,962.52 \$ 3,331,962.52**

Other Funds: \$ 0.00

Total: \$ 3,331,962.52

Benefit Report Type:

Area Benefit (Census)

Ancillary Activities

None

Proposed BeneficiariesTotalLowModLow/Mod%# of Persons113558551.54

Proposed Accomplishments

of Targeted Section 3 Labor Hours

1

of Section 3 Labor Hours



of Total Labor Hours 1

of Elevated Structures

Activity funds eligible for DREF (Ike Only)

of cable feet of public utility

of Linear miles of Public Improvement

of Linear feet of Public Improvement

LMI%: 52.38

Proposed budgets for organizations carrying out Activity:

Responsible Organization Organization Type Proposed Budget

Hardin, County of Local Government \$ 3,331,962.52

Location Description:

Construction shall take place in Hardin County at Saratoga Detention Pond - North Tomlinson Road.

Activity Description:

Hardin County shall construct a detention pond and shall complete all associated appurtenances. These activities will meet low to moderate income national objective.

Environmental Assessment: UNDERWAY

Environmental Reviews: None

Activity Attributes

Subject to Section 3 Requirements: Yes



Grantee Activity Number: INF_HMID_LMI_20-065-145-

C857_HardinCounty_PF

Activity Title: Public Facilities

Activity Type:

Rehabilitation/reconstruction of public facilities

Project Number:

0006

Projected Start Date:

02/26/2021

Project Draw Block by HUD:

Not Blocked

Activity Draw Block by HUD:

Not Blocked

Block Drawdown By Grantee:

Not Blocked

National Objective:

Low/Mod: Benefit to low- and moderate-income persons/families

Activity Status:

Under Way

Project Title:

Local Infrastructure Program

Projected End Date:

05/31/2024

Project Draw Block Date by HUD:

08/18/2024 by Denise Hall

Activity Draw Block Date by HUD:

08/18/2024 by Denise Hall

Total Budget:

Grant Number Total Budget Most Impacted and Distressed Budget

B-17-DM-48-0001 \$ 2,137,076.60 \$ 2,137,076.60

B-18-DP-48-0001 \$ 0.00 \$ 0.00

<u>Total:</u> **\$ 2,137,076.60 \$ 2,137,076.60**

Other Funds: \$ 0.00

Total: \$ 2,137,076.60

Benefit Report Type:

Area Benefit (Census)

Ancillary Activities

None

Proposed BeneficiariesTotalLowModLow/Mod%# of Persons2370122551.69

Proposed Accomplishments
of Targeted Section 3 Labor Hours

1

of Section 3 Labor Hours



# of Total Labor Hours 1	
# of Elevated Structures	
# of Non-business Organizations benefitting	
# of public facilities 3	3
LMI%:	28.63

Responsible OrganizationOrganization TypeProposed BudgetHardin, County ofLocal Government\$ 2,137,076.60

Location Description:

Improvements shall take place in Hardin County at Saratoga Fire Department , Kountze Fire Department and Fire Protection Radio Tower and Equipment in Silsbee.

Activity Description:

Hardin County shall purchase a high clearance fire truck and truck mounted radios. And shall construct a free-standing radio tower and install equipmentand shall complete all associated appurtenances. These activities will meet low to moderate income national objective.

Environmental Assessment: UNDERWAY

Environmental Reviews: None

Activity Attributes

Subject to Section 3 Requirements: Yes



Grantee Activity Number: INF_HMID_LMI_20-065-145-

C857_HardinCounty_SI

Activity Title: Street Improvements

Activity Type:

Construction/reconstruction of streets

Project Number:

0006

Projected Start Date:

02/26/2021

Project Draw Block by HUD:

Not Blocked

Activity Draw Block by HUD:

Not Blocked

Block Drawdown By Grantee:

Not Blocked

National Objective:

Low/Mod: Benefit to low- and moderate-income persons/families

Activity Status:

Under Way

Project Title:

Local Infrastructure Program

Projected End Date:

05/31/2024

Project Draw Block Date by HUD:

08/18/2024 by Denise Hall

Activity Draw Block Date by HUD:

08/18/2024 by Denise Hall

Total Budget:

Grant Number Total Budget Most Impacted and Distressed Budget

B-17-DM-48-0001 \$ 2,775,192.79 \$ 2,775,192.79

B-18-DP-48-0001 \$ 0.00 \$ 0.00

<u>Total:</u> **\$2,775,192.79 \$2,775,192.79**

Other Funds: \$ 0.00

Total: \$ 2,775,192.79

Benefit Report Type:

Area Benefit (Census)

Ancillary Activities

None

Proposed BeneficiariesTotalLowModLow/Mod%# of Persons64543567.44

Proposed AccomplishmentsTotal# of Targeted Section 3 Labor Hours1# of Section 3 Labor Hours1



of Total Labor Hours 1

Activity funds eligible for DREF (Ike Only)

of Linear miles of Public Improvement

of Linear feet of Public Improvement 24000

LMI%: 11.85

Proposed budgets for organizations carrying out Activity:

Hardin, County of Local Government \$ 2,775,192.79

Location Description:

Construction shall take place in Hardin County at Gorse Store Road.

Activity Description:

Hardin County shall conduct roadway improvements by reconstructing the driving surface, sub-grade, road base milling, applying asphalt, and striping of several streets, repair a bridge and complete all associated appurtenances. These activities will meet low to moderate income national objective.

Environmental Assessment: UNDERWAY

Environmental Reviews: None

Activity Attributes

Subject to Section 3 Requirements: Yes



Grantee Activity Number: INF_HMID_LMI_20-065-146-

C865_RoseCity_F&D

Activity Title: Flood and Drainage

Activity Type:

Rehabilitation/reconstruction of a public improvement

Project Number:

0006

Projected Start Date:

02/01/2021

Project Draw Block by HUD:

Not Blocked

Activity Draw Block by HUD:

Not Blocked

Block Drawdown By Grantee:

Not Blocked

National Objective:

Low/Mod: Benefit to low- and moderate-income persons/families

Activity Status:

Under Way

Project Title:

Local Infrastructure Program

Projected End Date:

03/31/2024

Project Draw Block Date by HUD:

08/18/2024 by Denise Hall

Activity Draw Block Date by HUD:

08/18/2024 by Denise Hall

Total Budget:

Grant Number Total Budget Most Impacted and Distressed Budget

B-17-DM-48-0001 \$ 2,000,000.00 \$ 2,000,000.00

B-18-DP-48-0001 \$ 0.00 \$ 0.00

<u>Total:</u> **\$2,000,000.00 \$2,000,000.00**

Other Funds: \$ 0.00

Total: \$ 2,000,000.00

Benefit Report Type:

Area Benefit (Census)

Ancillary Activities

None

Proposed BeneficiariesTotalLowModLow/Mod%# of Persons39731378.84

Proposed AccomplishmentsTotal# of Targeted Section 3 Labor Hours1# of Section 3 Labor Hours1



# of Total Labor Hours	1
# of Elevated Structures	
Activity funds eligible for DREF (Ike Only)	
# of cable feet of public utility	
# of Linear miles of Public Improvement	
# of Linear feet of Public Improvement	5600

None

Responsible OrganizationOrganization TypeProposed BudgetRose CityUnknown\$ 2,000,000.00

Location Description:

LMI%:

Construction shall take place in the City of Rose City at Existing channel between Rose City Dr. and Peacock St., Existing channel parallel to Camellia St., Existing Channel between Rose City Dr. and Cardinal Dr. and Existing Channel between Rose City Dr and Cardinal Dr.

Activity Description:

Environmental Reviews:

The City of Rose City shall improve existing drainage facilities by clearing, grubbing and excavating the drainage channel, installing concrete lining and road crossings and complete associated appurtenances. These activities will meet low to moderate income national objective.

Environmental Assessment: UNDERWAY

Activity Attributes

Subject to Section 3 Requirements: Yes

Activity Supporting Documents: None



26.83

Grantee Activity Number: INF_HMID_LMI_20-065-152-C921_Kountze_SF

Activity Title: Sewer Facilities

Activity Type:

Construction/reconstruction of water/sewer lines or systems

Project Number:

0006

Projected Start Date:

03/31/2021

Project Draw Block by HUD:

Not Blocked

Activity Draw Block by HUD:

Not Blocked

Block Drawdown By Grantee:

Not Blocked

National Objective:

Low/Mod: Benefit to low- and moderate-income persons/families

Activity Status:

Under Way

Project Title:

Local Infrastructure Program

Projected End Date:

06/30/2024

Project Draw Block Date by HUD:

08/18/2024 by Denise Hall

Activity Draw Block Date by HUD:

08/18/2024 by Denise Hall

Total Budget:

Grant Number Total Budget Most Impacted and Distressed Budget

B-17-DM-48-0001 \$ 1,414,984.00 \$ 1,414,984.00

B-18-DP-48-0001 \$ 0.00 \$ 0.00

Total: \$ 1,414,984.00 \$ 1,414,984.00

Other Funds: \$ 0.00

Total: \$ 1,414,984.00

Benefit Report Type:

Area Benefit (Census)

Ancillary Activities

None

Proposed BeneficiariesTotalLowModLow/Mod%# of Persons58531153.16

Proposed Accomplishments

of Targeted Section 3 Labor Hours

1

of Section 3 Labor Hours

1

of Total Labor Hours



Activity funds eligible for DREF (Ike Only) # of Linear miles of Public Improvement # of Linear feet of Public Improvement 5440 # of public facilities 1 LMI%: 52.21 Proposed budgets for organizations carrying out Activity: **Responsible Organization Organization Type Proposed Budget** Kountze Unknown \$ 1,414,984.00 **Location Description:** Construction shall take place in the City of Kountze at City Wastewater Treatment Plant and Sewer Collection System Improvements thought out the city. **Activity Description:** The City of Kountze shall rehabilitate sewer lines; demolish the existing lift station and construct a new lift station to include submersible sewage pumps, piping, a wet well extension top, a steel access platform with stairs and railings, electrical systems, and chain link fence and gate complete associated appurtenances. These activities will meet low to moderate income national objective. **Environmental Assessment: UNDERWAY Environmental Reviews:** None **Activity Attributes**

None

Yes



Subject to Section 3 Requirements:

Grantee Activity Number: INF_HMID_LMI_20-065-152-C921_Kountze_SI

Activity Title: Street Improvements

Activity Type:

Construction/reconstruction of streets

Project Number:

0006

Projected Start Date:

03/31/2021

Project Draw Block by HUD:

Not Blocked

Activity Draw Block by HUD:

Not Blocked

Block Drawdown By Grantee:

Not Blocked

National Objective:

Low/Mod: Benefit to low- and moderate-income persons/families

Activity Status:

Under Way

Project Title:

Local Infrastructure Program

Projected End Date:

06/30/2024

Project Draw Block Date by HUD:

08/18/2024 by Denise Hall

Activity Draw Block Date by HUD:

08/18/2024 by Denise Hall

Total Budget:

Grant Number Total Budget Most Impacted and Distressed Budget

B-17-DM-48-0001 \$ 313,320.28 \$ 313,320.28

B-18-DP-48-0001 \$ 0.00 \$ 0.00

<u>Total:</u> **\$ 313,320.28 \$ 313,320.28**

Other Funds: \$ 0.00

Total: \$ 313,320.28

Benefit Report Type:

Area Benefit (Census)

Ancillary Activities

None

Proposed BeneficiariesTotalLowModLow/Mod%# of Persons281657.14

Proposed Accomplishments

of Targeted Section 3 Labor Hours

1

of Section 3 Labor Hours

of Total Labor Hours



Activity funds eligible for DREF (Ike Only)
of Linear miles of Public Improvement

of Linear feet of Public Improvement 2250

42.1	/
41	ノ 1

Proposed budgets for organizations carrying out Activity:

Responsible Organization Organization Type Proposed Budget

Kountze Unknown \$313,320.28

Location Description:

Construction shall take place in the City of Kountze at Walter Lane.

Activity Description:

The City of Kountze shall repair and reconstruction a street with sediment control fence, lime-fly ash treatment, two-inch HMAC, reinforced concrete pipe, box culvert and headwalls, and complete all associated appurtenances. These activities will meet low to moderate income national objective.

Environmental Assessment: UNDERWAY

Environmental Reviews: None

Activity Attributes

Subject to Section 3 Requirements: Yes



Grantee Activity Number: INF HMID LMI ProjectDelivery[H5b] ACQ

Activity Title: Acquisition Project Delivery

Activity Type: Activity Status:

Acquisition - general Under Way

Project Number: Project Title:

0006 Local Infrastructure Program

Projected Start Date: Projected End Date:

05/16/2022 01/01/2026

Project Draw Block by HUD: Project Draw Block Date by HUD:

Not Blocked 08/18/2024 by Denise Hall

Activity Draw Block by HUD: Activity Draw Block Date by HUD:

Not Blocked

Block Drawdown By Grantee: Total Budget: \$ 0.00

Not Blocked Most Impacted and

National Objective: Distressed Budget: \$ 0.00

Low/Mod: Benefit to low- and moderate-income persons/families

Other Funds: \$ 0.00

Total Funds: \$ 0.00

Benefit Report Type:

NA

Ancillary Activities

None

Proposed budgets for organizations carrying out Activity:

Responsible Organization Organization Proposed Budget

Texas General Land Office State Agency \$ 0.00

Location Description:

Project delivery costs based on the program, activity type, national objective, and most impacted and distressed designation, will be assessed by the GLO for all applicable subrecipient construction locations.

Activity Description:

GLO project delivery costs in support of the delivery of subrecipient HMID LMI acquisition projects.

Environmental Assessment:

Environmental Reviews: None



Environmental Reviews:	None		
Activity Supporting Documents:		Nana	
Activity Supporting Documents.		None	



Grantee Activity Number: INF_HMID_LMI_ProjectDelivery[H5b]_F&D

Activity Title: Project Delivery for Flood and Drainage

Facilities

Activity Type:

Rehabilitation/reconstruction of a public improvement

Project Number:

0006

Projected Start Date:

05/16/2022

Project Draw Block by HUD:

Not Blocked

Activity Draw Block by HUD:

Not Blocked

Block Drawdown By Grantee:

Not Blocked

National Objective:

Low/Mod: Benefit to low- and moderate-income persons/families

Activity Status:

Under Way

Project Title:

Local Infrastructure Program

Projected End Date:

01/01/2026

Project Draw Block Date by HUD:

08/18/2024 by Denise Hall

Activity Draw Block Date by HUD:

Total Budget:		
Grant Number	Total Budget	Most Impacted and Distressed Budget
B-17-DM-48-0001	\$ 0.00	\$ 0.00
B-18-DP-48-0001	\$ 0.00	\$ 0.00
<u>Total:</u>	<u>\$ 0.00</u>	<u>\$ 0.00</u>
Other Funds:	\$ 0.00	
Total:	\$ 0.00	

Benefit Report Type:

NA

Ancillary Activities

None

Proposed Accomplishments

of Elevated Structures

Total



Responsible Organization

Activity Supporting Documents:

Texas General Land Office		State Agency	\$ 0.00
Location Description:			
Project delivery costs based on the be assessed by the GLO for all approximately appro		ional objective, and most impacted and dis uction locations.	stressed designation, will
Activity Description:			
GLO project delivery costs in sup	port of the delivery of subrec	ipient HMID LMI flood and drainage projec	ts.
Environmental Assessm	ent:		
Environmental Reviews:	None		
Activity Attributes:	None		

None

Organization Type

Proposed Budget



Grantee Activity Number: INF_HMID_LMI_ProjectDelivery[H5b]_HA

Activity Title: Homeownership Assistance Project Delivery

Activity Type:

Homeownership Assistance to low- and moderate-income

Project Number:

0006

Projected Start Date:

05/16/2022

Project Draw Block by HUD:

Not Blocked

Activity Draw Block by HUD:

Not Blocked

Block Drawdown By Grantee:

Not Blocked

National Objective:

Low/Mod: Benefit to low- and moderate-income persons/families

Activity Status:

Under Way

Project Title:

Local Infrastructure Program

Projected End Date:

01/01/2026

Project Draw Block Date by HUD:

08/18/2024 by Denise Hall

Activity Draw Block Date by HUD:

Total Budget: \$ 0.00

Most Impacted and

Distressed Budget: \$ 0.00 **Other Funds:** \$ 0.00 **Total Funds:** \$ 0.00

Benefit Report Type:

NA

Ancillary Activities

None

Proposed budgets for organizations carrying out Activity:

Responsible Organization Organization Proposed Budget

Texas General Land Office State Agency \$ 0.00

Location Description:

Project delivery costs based on the program, activity type, national objective, and most impacted and distressed designation, will be assessed by the GLO for all applicable subrecipient construction locations.

Activity Description:

GLO project delivery costs in support of the delivery of subrecipient HMID LMI homeownership assistance projects.



Environmental Assessment:			
Environmental Reviews:	None		
Activity Attributes:	None		
Activity Supporting Documents	:	None	



Grantee Activity Number: INF_HMID_LMI_ProjectDelivery[H5b]_HI

Activity Title: Housing Incentives Project Delivery

Activity Type:

Housing incentives to encourage resettlement

Project Number:

0006

Projected Start Date:

05/16/2022

Project Draw Block by HUD:

Not Blocked

Activity Draw Block by HUD:

Not Blocked

Block Drawdown By Grantee:

Not Blocked

National Objective:

Low/Mod: Benefit to low- and moderate-income persons/families

Activity Status:

Under Way

Project Title:

Local Infrastructure Program

Projected End Date:

01/01/2026

Project Draw Block Date by HUD:

08/18/2024 by Denise Hall

Activity Draw Block Date by HUD:

Total Budget: \$ 0.00

Most Impacted and

Distressed Budget: \$ 0.00 **Other Funds:** \$ 0.00 **Total Funds:** \$ 0.00

Benefit Report Type:

NA

Ancillary Activities

None

Proposed budgets for organizations carrying out Activity:

Responsible Organization Organization Proposed Budget

Texas General Land Office State Agency \$ 0.00

Location Description:

Project delivery costs based on the program, activity type, national objective, and most impacted and distressed designation, will be assessed by the GLO for all applicable subrecipient construction locations.

Activity Description:

GLO project delivery costs in support of the delivery of subrecipient HMID LMI housing incentives projects.

Environmental Assessment:

Environmental Reviews: None



Environmental Reviews:	None		
Activity Supporting Documents:		None	



Grantee Activity Number: INF_HMID_LMI_ProjectDelivery[H5b]_PF

Activity Title: Public Facilities Project Delivery

Activity Type:

Rehabilitation/reconstruction of public facilities

Project Number:

0006

Projected Start Date:

05/16/2022

Project Draw Block by HUD:

Not Blocked

Activity Draw Block by HUD:

Not Blocked

Block Drawdown By Grantee:

Not Blocked

National Objective:

Low/Mod: Benefit to low- and moderate-income persons/families

Activity Status:

Under Way

Project Title:

Local Infrastructure Program

Projected End Date:

01/01/2026

Project Draw Block Date by HUD:

08/18/2024 by Denise Hall

Activity Draw Block Date by HUD:

Total Budget: \$ 0.00

Most Impacted and

Distressed Budget: \$ 0.00 **Other Funds:** \$ 0.00 **Total Funds:** \$ 0.00

Benefit Report Type:

NA

Ancillary Activities

None

Proposed Accomplishments

of Elevated Structures

Total

Proposed budgets for organizations carrying out Activity:

Responsible Organization Organization Proposed Budget

Texas General Land Office State Agency \$ 0.00

Location Description:

Project delivery costs based on the program, activity type, national objective, and most impacted and distressed designation, will be assessed by the GLO for all applicable subrecipient construction locations.

Activity Description:

GLO project delivery costs in support of the delivery of subrecipient HMID LMI public facilities projects.



Environmental Assessment:			
Environmental Reviews:	None		
Activity Attributes:	None		
Activity Supporting Documents	:	None	



Grantee Activity Number: INF_HMID_LMI_ProjectDelivery[H5b]_RA Activity Title: Relocation Assistance Project Delivery

Activity Type:

Relocation payments and assistance

Project Number:

0006

Projected Start Date:

05/16/2022

Project Draw Block by HUD:

Not Blocked

Activity Draw Block by HUD:

Not Blocked

Block Drawdown By Grantee:

Not Blocked

National Objective:

Low/Mod: Benefit to low- and moderate-income persons/families

Activity Status:

Under Way

Project Title:

Local Infrastructure Program

Projected End Date:

01/01/2026

Project Draw Block Date by HUD:

08/18/2024 by Denise Hall

Activity Draw Block Date by HUD:

Total Budget: \$ 0.00

Most Impacted and

Distressed Budget: \$ 0.00 **Other Funds:** \$ 0.00 **Total Funds:** \$ 0.00

Benefit Report Type:

NA

Ancillary Activities

None

Proposed budgets for organizations carrying out Activity:

Responsible Organization Organization Type Proposed Budget

Texas General Land Office State Agency \$ 0.00

Location Description:

Project delivery costs based on the program, activity type, national objective, and most impacted and distressed designation, will be assessed by the GLO for all applicable subrecipient construction locations.

Activity Description:

GLO project delivery costs in support of the delivery of subrecipient HMID LMI relocation assistance projects.

Environmental Assessment:

Environmental Reviews: None



Environmental Reviews:	None		
Activity Supporting Documents:		None	



Grantee Activity Number: INF_HMID_LMI_ProjectDelivery[H5b]_SI Activity Title: Street Improvements Project Delivery

Activity Type:

Construction/reconstruction of streets

Project Number:

0006

Projected Start Date:

05/16/2022

Project Draw Block by HUD:

Not Blocked

Activity Draw Block by HUD:

Not Blocked

Block Drawdown By Grantee:

Not Blocked

National Objective:

Low/Mod: Benefit to low- and moderate-income persons/families

Activity Status:

Under Way

Project Title:

Local Infrastructure Program

Projected End Date:

01/01/2026

Project Draw Block Date by HUD:

08/18/2024 by Denise Hall

Activity Draw Block Date by HUD:

Total Budget: \$ 0.00

Most Impacted and

Distressed Budget: \$ 0.00 **Other Funds:** \$ 0.00 **Total Funds:** \$ 0.00

Benefit Report Type:

NA

Ancillary Activities

None

Proposed budgets for organizations carrying out Activity:

Responsible Organization Organization Proposed Budget

Texas General Land Office State Agency \$ 0.00

Location Description:

Project delivery costs based on the program, activity type, national objective, and most impacted and distressed designation, will be assessed by the GLO for all applicable subrecipient construction locations.

Activity Description:

GLO project delivery costs in support of the delivery of subrecipient HMID LMI street improvement projects.

Environmental Assessment:

Environmental Reviews: None



Environmental Reviews:	None		
Activity Supporting Documents:		None	



Grantee Activity Number: INF_HMID_LMI_ProjectDelivery[H5b]_WSF

Activity Title: Water/Sewer Facilities Project Delivery

Activity Type:

Construction/reconstruction of water/sewer lines or systems

Project Number:

0006

Projected Start Date:

05/16/2022

Project Draw Block by HUD:

Not Blocked

Activity Draw Block by HUD:

Not Blocked

Block Drawdown By Grantee:

Not Blocked

National Objective:

Low/Mod: Benefit to low- and moderate-income persons/families

Activity Status:

Under Way

Project Title:

Local Infrastructure Program

Projected End Date:

01/01/2026

Project Draw Block Date by HUD:

08/18/2024 by Denise Hall

Activity Draw Block Date by HUD:

Total Budget: \$ 0.00

Most Impacted and

Distressed Budget: \$ 0.00 **Other Funds:** \$ 0.00 **Total Funds:** \$ 0.00

Benefit Report Type:

NA

Ancillary Activities

None

Proposed budgets for organizations carrying out Activity:

Responsible Organization Organization Proposed Budget

Texas General Land Office State Agency \$ 0.00

Location Description:

Project delivery costs based on the program, activity type, national objective, and most impacted and distressed designation, will be assessed by the GLO for all applicable subrecipient construction locations.

Activity Description:

GLO project delivery costs in support of the delivery of subrecipient HMID LMI water/sewer facilities projects.

Environmental Assessment:

Environmental Reviews: None



Environmental Reviews:	None		
Activity Supporting Documents:		None	



Grantee Activity Number: INF HMID NA 20-065-098-

C270 AransasCounty PLAN

Activity Title: Planning Study

Activity Type:

Planning

Project Number:

0006

Projected Start Date:

06/23/2020

Project Draw Block by HUD:

Not Blocked

Activity Draw Block by HUD:

Not Blocked

Block Drawdown By Grantee:

Not Blocked

National Objective:

Not Applicable (for Planning/Administration or Unprogrammed Funds only)

Activity Status:

Under Way

Project Title:

Local Infrastructure Program

Projected End Date:

08/31/2025

Project Draw Block Date by HUD:

08/18/2024 by Denise Hall

Activity Draw Block Date by HUD:

08/18/2024 by Denise Hall

Total Budget:

Grant Number Most Impacted and Distressed Budget Total Budget

B-17-DM-48-0001 \$ 398,925.00 \$ 398,925.00

B-18-DP-48-0001 \$ 0.00 \$ 0.00

Total: \$ 398,925.00 \$ 398,925.00

Other Funds: \$ 0.00

Total: \$ 398,925.00

Benefit Report Type:

Area Benefit (Census)

Ancillary Activities

None

Proposed Beneficiaries Total Mod Low Low/Mod%

of Persons 0.0

Proposed Accomplishments Total

of community engagement meetings/events

of Plans or Planning Products



LMI%: 39.04

Proposed budgets for organizations carrying out Activity:

Responsible Organization Organization Type Proposed Budget

Aransas, County Of Local Government \$ 398,925.00

Location Description:

Activities shall take place in Aransas County. Zip Codes 78336, 78358 and 78382.

Activity Description:

Aransas County will conduct a Feasibility/Planning Study to determine how a protected fiber optic communications loop could prevent failure of communications systems in future storms.

Environmental Assessment: UNDERWAY

Environmental Reviews: None

Activity Attributes: None



Grantee Activity Number: INF_HMID_NA_20-065-107-

C294_WhartonCounty_PLAN

Activity Title: Planning Study

Activity Type:

Planning

Project Number:

0006

Projected Start Date:

04/28/2020

Project Draw Block by HUD:

Not Blocked

Activity Draw Block by HUD:

Not Blocked

Block Drawdown By Grantee:

Not Blocked

National Objective:

Not Applicable (for Planning/Administration or Unprogrammed Funds only)

Activity Status:

Under Way

Project Title:

Local Infrastructure Program

Projected End Date:

07/30/2023

Project Draw Block Date by HUD:

08/18/2024 by Denise Hall

Activity Draw Block Date by HUD:

08/18/2024 by Denise Hall

Total Budget:

Grant Number Total Budget Most Impacted and Distressed Budget

B-17-DM-48-0001 \$ 103,189.00 \$ 103,189.00

B-18-DP-48-0001 \$ 0.00 \$ 0.00

<u>Total:</u> **\$ 103,189.00 \$ 103,189.00**

Other Funds: \$ 0.00

Total: \$ 103,189.00

Benefit Report Type:

Area Benefit (Census)

Ancillary Activities

None

Proposed Beneficiaries Total Low Mod Low/Mod%

of Persons 0.0

Proposed Accomplishments Total

of community engagement meetings/events

of Plans or Planning Products



LMI%: 42.29

Proposed budgets for organizations carrying out Activity:

Wharton, County of Local Government \$ 103,189.00

Location Description:

Activities shall take place in Wharton County at Lower Peach Creek - Upstream by Lee & Lane to Downstream to the San Bernard River.

Activity Description:

Wharton County shall conduct a Hydraulic Analysis Study of Lower Peach Creek from Lee¿s Lane to the San Bernard River. The study will include development of an unsteady HEC-RAS/2D hydraulic model, which will be used to evaluate localized rainfall flooding and regional Colorado River flooding and to evaluate the 2-year, 10-year, 25-year, 100-year, and 500-year flood risk in the region.

Environmental Assessment: UNDERWAY

Environmental Reviews: None

Activity Attributes: None



Grantee Activity Number: INF_HMID_NA_20-065-120-C407_Vidor_PLAN

Activity Title: Planning Study

Activity Type:

Planning

Project Number:

0006

Projected Start Date:

06/14/2020

Project Draw Block by HUD:

Not Blocked

Activity Draw Block by HUD:

Not Blocked

Block Drawdown By Grantee:

Not Blocked

National Objective:

Not Applicable (for Planning/Administration or Unprogrammed Funds only)

Activity Status:

Under Way

Project Title:

Local Infrastructure Program

Projected End Date:

12/31/2024

Project Draw Block Date by HUD:

08/18/2024 by Denise Hall

Activity Draw Block Date by HUD:

08/18/2024 by Denise Hall

Total Budget:

Grant Number Total Budget Most Impacted and Distressed Budget

B-17-DM-48-0001 \$ 424,000.00 \$ 424,000.00

B-18-DP-48-0001 \$ 0.00 \$ 0.00

<u>Total:</u> **\$424,000.00 \$424,000.00**

Other Funds: \$ 0.00

Total: \$ 424,000.00

Benefit Report Type:

Area Benefit (Census)

Ancillary Activities

None

Proposed Beneficiaries Total Low Mod Low/Mod%

of Persons 0.0

Proposed Accomplishments Total

of community engagement meetings/events

of Plans or Planning Products

Activity funds eligible for DREF (Ike Only)



47.12

Vidor Unknown \$ 424,000.00

Location Description:

Activities shall take place at Anderson Gully in the City of Vidor.

Activity Description:

The City of Vidor will conduct a planning study of an inundated area affected by Hurricane Harvey. The City will utilize the information gained to construct improvements to reduce risk and loss.

Environmental Assessment: UNDERWAY

Environmental Reviews: None

Activity Attributes: None



Grantee Activity Number: INF HMID NA 20-065-121-

C408 JeffersonCounty PLAN

Activity Title: Planning Study

Activity Type:

Planning

Project Number:

0006

Projected Start Date:

05/28/2020

Project Draw Block by HUD:

Not Blocked

Activity Draw Block by HUD:

Not Blocked

Block Drawdown By Grantee:

Not Blocked

National Objective:

Not Applicable (for Planning/Administration or Unprogrammed

Funds only)

Activity Status:

Under Way

Project Title:

Local Infrastructure Program

Projected End Date:

08/31/2024

Project Draw Block Date by HUD:

08/18/2024 by Denise Hall

Activity Draw Block Date by HUD:

08/18/2024 by Denise Hall

Total Budget:

Grant Number Most Impacted and Distressed Budget Total Budget

B-17-DM-48-0001 \$ 227,582.00 \$ 227,582.00

B-18-DP-48-0001 \$ 0.00 \$ 0.00

Total: \$ 227,582.00 \$ 227,582.00

Other Funds: \$ 0.00

Total: \$ 227,582.00

Benefit Report Type:

Area Benefit (Census)

Ancillary Activities

None

Proposed Beneficiaries Total Mod Low Low/Mod%

of Persons 0.0

Proposed Accomplishments Total

of community engagement meetings/events

of Plans or Planning Products



LMI%: 36.6

Proposed budgets for organizations carrying out Activity:

Jefferson County Unknown \$227,582.00

Location Description:

Activities shall take place at Mayhaw Bayou Drainage Study Update.

Activity Description:

Jefferson County will conduct a drainage study to assess the downstream effects of culvert crossings located at IH-10 and Ditch M400 and Ditch M400A, lateral of Mayhaw Bayou.

Environmental Assessment: UNDERWAY

Environmental Reviews: None

Activity Attributes: None



Grantee Activity Number: INF_HMID_NA_ProjectDelivery[H5b]_PLAN

Activity Title: Planning Project Delivery

Activity Type: Activity Status:

Planning Under Way

Project Number: Project Title:

0006 Local Infrastructure Program

Projected Start Date: Projected End Date:

05/16/2022 01/01/2026

Project Draw Block by HUD: Project Draw Block Date by HUD:

Not Blocked 08/18/2024 by Denise Hall

Activity Draw Block by HUD: Activity Draw Block Date by HUD:

Not Blocked

Block Drawdown By Grantee: Total Budget: \$ 0.00

Not Blocked Most Impacted and

National Objective: Distressed Budget: \$ 0.00

Not Applicable (for Planning/Administration or Unprogrammed Funds only)

Other Funds: \$ 0.00

Total Funds: \$ 0.00

Benefit Report Type:

NA

Ancillary Activities

None

Proposed budgets for organizations carrying out Activity:

Responsible Organization Organization Proposed Budget

Texas General Land Office State Agency \$ 0.00

Location Description:

Project delivery costs based on the program, activity type, national objective, and most impacted and distressed designation, will be assessed by the GLO for all applicable subrecipient construction locations.

Activity Description:

GLO project delivery costs in support of the delivery of subrecipient HMID planning projects.

Environmental Assessment:

Environmental Reviews: None



Environmental Reviews:	None		
Activity Supporting Documents:		None	



Grantee Activity Number: INF HMID SB 20-065-120-C407 Vidor C&D

Activity Title: Clearance and Demolition

Activity Type:

Clearance and Demolition

Project Number:

0006

Projected Start Date:

06/15/2020

Project Draw Block by HUD:

Not Blocked

Activity Draw Block by HUD:

Not Blocked

Block Drawdown By Grantee:

Not Blocked

National Objective:

Slums and Blight: Aid in the elimination/prevention of slums and blight

Activity Status:

Under Way

Project Title:

Local Infrastructure Program

Projected End Date:

12/31/2024

Project Draw Block Date by HUD:

08/18/2024 by Denise Hall

Activity Draw Block Date by HUD:

08/18/2024 by Denise Hall

Total Budget:

Grant Number Total Budget Most Impacted and Distressed Budget

B-17-DM-48-0001 \$ 700,943.50 \$ 700,943.50

B-18-DP-48-0001 \$ 0.00 \$ 0.00

<u>Total:</u> **\$700,943.50 \$700,943.50**

Other Funds: \$ 0.00

Total: \$ 700,943.50

Benefit Report Type:

Area Benefit (Census)

Ancillary Activities

None

Proposed Beneficiaries Total Low Mod Low/Mod%

of Persons 10730 0.00

Proposed Accomplishments Total

of Singlefamily Units 38

of Multifamily Units

of Housing Units 38



LMI%:	37.77

 Vidor
 Unknown
 \$ 700,943.50

Location Description:

Activities shall take place in the City of Vidor. Zip Code 77662.

Activity Description:

The City of Vidor shall conduct clearance and demolition activities on abandoned homes on a slum and blight spot basis. These activities will meet the slum and blight national objective.

Environmental Assessment: UNDERWAY

Environmental Reviews: None

Activity Attributes: None



Grantee Activity Number: INF_HMID_UN_20-065-013-C049_JasperCounty

Activity Title: Street Improvements

Activity Type:

Construction/reconstruction of streets

Project Number:

0006

Projected Start Date:

11/05/2019

Project Draw Block by HUD:

Not Blocked

Activity Draw Block by HUD:

Not Blocked

Block Drawdown By Grantee:

Not Blocked

National Objective:

Urgent Need: A community development need having a particular urgency because existing conditions pose a serious and immediate

threat to the health and welfare of the community

Activity Status:

Under Way

Project Title:

Local Infrastructure Program

Projected End Date:

02/28/2023

Project Draw Block Date by HUD:

08/18/2024 by Denise Hall

Activity Draw Block Date by HUD:

08/18/2024 by Denise Hall

Total Budget:

Grant Number Total Budget Most Impacted and Distressed Budget

B-17-DM-48-0001 \$ 430,466.10 \$ 430,466.10

B-18-DP-48-0001 \$ 0.00 \$ 0.00

Total: \$430,466.10 \$430,466.10

Other Funds: \$ 0.00

Total: \$ 430,466.10

Benefit Report Type:

Area Benefit (Census)

Ancillary Activities

None

Proposed Beneficiaries Total Low Mod Low/Mod%

of Persons 163 0.00

Proposed Accomplishments

of Linear feet of Public Improvement

70



Jasper County Local Government \$ 430,466.10

Location Description:

Construction shall take place in Jasper County at CR 826 Bridge.

Activity Description:

Jasper County shall repair and reconstruct the driving surface, sub-grade, and road base by milling, applying asphalt, and striping; replace a culvert for one street; replace three bridges to include repairs to roadside ditches; and complete all associated appurtenances. These activities will meet the urgent need national objective.

Environmental Assessment: UNDERWAY

Environmental Reviews: None

Activity Attributes: None



Grantee Activity Number: INF_HMID_UN_20-065-027-C092_Nome

Activity Title: Street Improvements

Activity Type:

Construction/reconstruction of streets

Project Number:

0006

Projected Start Date:

11/14/2019

Project Draw Block by HUD:

Not Blocked

Activity Draw Block by HUD:

Not Blocked

Block Drawdown By Grantee:

Not Blocked

National Objective:

Urgent Need: A community development need having a particular urgency because existing conditions pose a serious and immediate

threat to the health and welfare of the community

Activity Status:

Under Way

Project Title:

Local Infrastructure Program

Projected End Date:

11/30/2022

Project Draw Block Date by HUD:

08/18/2024 by Denise Hall

Activity Draw Block Date by HUD:

08/18/2024 by Denise Hall

Total Budget:

Grant Number Total Budget Most Impacted and Distressed Budget

B-17-DM-48-0001 \$ 58,516.80 \$ 58,516.80

B-18-DP-48-0001 \$ 0.00 \$ 0.00

<u>Total:</u> **\$ 58,516.80 \$ 58,516.80**

Other Funds: \$ 0.00

Total: \$ 58,516.80

Benefit Report Type:

Area Benefit (Census)

Ancillary Activities

None

Proposed Beneficiaries Total Low Mod Low/Mod%

of Persons 7 0.00

Proposed Accomplishments

of Linear feet of Public Improvement

715



LMI%:	31.76
-------	-------

Nome Local Government \$58,516.80

Location Description:

Construction shall take place in the City of Nome at South Briarwood.

Activity Description:

The City of Nome shall repair and reconstruct the driving surface, sub-grade, and road base by milling, applying 2¿ Hot Mix Asphalt Concrete, striping of several streets with incidental repairs, and completing associated appurtenances. These activities will meet the urgent need national objective.

Environmental Assessment: UNDERWAY

Environmental Reviews: None

Activity Attributes: None



Grantee Activity Number: INF_HMID_UN_20-065-029-C096_Dickinson

Activity Title: Flood and Drainage Facilities

Activity Type:

Rehabilitation/reconstruction of a public improvement

Project Number:

0006

Projected Start Date:

11/19/2019

Project Draw Block by HUD:

Not Blocked

Activity Draw Block by HUD:

Not Blocked

Block Drawdown By Grantee:

Not Blocked

National Objective:

Urgent Need: A community development need having a particular urgency because existing conditions pose a serious and immediate

threat to the health and welfare of the community

Activity Status:

Under Way

Project Title:

Local Infrastructure Program

Projected End Date:

08/31/2024

Project Draw Block Date by HUD:

08/18/2024 by Denise Hall

Activity Draw Block Date by HUD:

08/18/2024 by Denise Hall

Total Budget:

Grant Number Total Budget Most Impacted and Distressed Budget

B-17-DM-48-0001 \$ 1,377,150.00 \$ 1,377,150.00

B-18-DP-48-0001 \$ 0.00 \$ 0.00

<u>Total:</u> **\$ 1,377,150.00 \$ 1,377,150.00**

Other Funds: \$ 0.00

Total: \$ 1,377,150.00

Benefit Report Type:

Area Benefit (Census)

Ancillary Activities

None

Proposed Beneficiaries Total Low Mod Low/Mod%

of Persons 855 0.00

Proposed Accomplishments Total

of Targeted Section 3 Labor Hours

" or rangeted occiton a Labor mount

of Section 3 Labor Hours



# of Total Labor Hours			
# of Elevated Structures			
Activity funds eligible for DREF (Ike Only)		
# of cable feet of public utility			
# of Linear miles of Public Improvement			
# of Linear feet of Public Improvement		7400	
LMI%:			22.75
Proposed budgets for organ	nizations carrying out Activit	:y:	
Responsible Organization		Organization Type	Proposed Budget
Dickinson		Unknown	\$ 1,377,150.00
Location Description:			
Construction shall take place in the City	y of Dickinson at the Pin Oak Drive Drain	nage Improvements.	
Activity Description:			
	orced concrete pipe, modify existing culvernances. These activities meet the urge		associated pavement
Environmental Assessment	: UNDERWAY		
Environmental Reviews:	None		
Activity Attributes:	None		

None



Grantee Activity Number: INF_HMID_UN_20-065-039-C120_Groves_SF

Activity Title: Sewer Facilities

Activity Type:

Construction/reconstruction of water/sewer lines or systems

Project Number:

0006

Projected Start Date:

12/27/2019

Project Draw Block by HUD:

Not Blocked

Activity Draw Block by HUD:

Not Blocked

Block Drawdown By Grantee:

Not Blocked

National Objective:

Urgent Need: A community development need having a particular urgency because existing conditions pose a serious and immediate threat to the health and welfare of the community

Activity Status:

Under Way

Project Title:

Local Infrastructure Program

Projected End Date:

01/31/2024

Project Draw Block Date by HUD:

08/18/2024 by Denise Hall

Activity Draw Block Date by HUD:

08/18/2024 by Denise Hall

Total Budget:

Grant Number Total Budget Most Impacted and Distressed Budget

B-17-DM-48-0001 \$ 1,073,689.01 \$ 1,073,689.01

B-18-DP-48-0001 \$ 0.00 \$ 0.00

<u>Total:</u> **\$ 1,073,689.01 \$ 1,073,689.01**

Other Funds: \$ 0.00

Total: \$ 1,073,689.01

Benefit Report Type:

Area Benefit (Census)

Ancillary Activities

None

Proposed Beneficiaries Total Low Mod Low/Mod%

of Persons 15685 0.00

Proposed Accomplishments Total

of public facilities 1



Groves Unknown \$1,073,689.01

Location Description:

Construction shall take place in the City of Groves at Taft Lift Station - 2661 Taft Street.

Activity Description:

The City of Groves shall bypass the current facility, construct a new flow control box, rehabilitate the existing junction box, abandon the existing wet well at the Taft Lift Station, and complete associated appurtenances. These activities will meet the urgent need national objective.

Environmental Assessment: UNDERWAY

Environmental Reviews: None

Activity Attributes: None



Grantee Activity Number: INF_HMID_UN_20-065-039-C120_Groves_SI

Activity Title: Street Improvements

Activity Type:

Construction/reconstruction of streets

Project Number:

0006

Projected Start Date:

12/27/2019

Project Draw Block by HUD:

Not Blocked

Activity Draw Block by HUD:

Not Blocked

Block Drawdown By Grantee:

Not Blocked

National Objective:

Urgent Need: A community development need having a particular urgency because existing conditions pose a serious and immediate

threat to the health and welfare of the community

Activity Status:

Under Way

Project Title:

Local Infrastructure Program

Projected End Date:

01/31/2024

Project Draw Block Date by HUD:

08/18/2024 by Denise Hall

Activity Draw Block Date by HUD:

08/18/2024 by Denise Hall

Total Budget:

Grant Number Total Budget Most Impacted and Distressed Budget

B-17-DM-48-0001 \$ 2,193,793.06 \$ 2,193,793.06

B-18-DP-48-0001 \$ 0.00 \$ 0.00

<u>Total:</u> **\$2,193,793.06 \$2,193,793.06**

Other Funds: \$ 0.00

Total: \$ 2,193,793.06

Benefit Report Type:

Area Benefit (Census)

Ancillary Activities

None

Proposed Beneficiaries Total Low Mod Low/Mod%

of Persons 5000 0.00

Proposed Accomplishments

of Linear feet of Public Improvement

15042



LMI%:	32.9

Responsible Organization Organization Type Proposed Budget

Groves Unknown \$ 2,193,793.06

Location Description:

Construction shall take place in the City of Groves at South Avenue, Bay Street, Woodlawn Street, Allison Street, Real Boulevard, Jackson Boulevard, Mire Street, Willis Street, Ruby Drive, Cooley Avenue, Smith Street, 25th Street, and Graves Avenue.

Activity Description:

The City of Groves shall rework existing base, add additional flexible base, install two-course surface treatment, adjust water valve boxes and manhole tops, and complete all associated appurtenances. These activities will meet the urgent need national objective.

Environmental Assessment: UNDERWAY

Environmental Reviews: None

Activity Attributes: None



Grantee Activity Number: INF_HMID_UN_20-065-049-C156_China

Activity Title: Street Improvements

Activity Type:

Construction/reconstruction of streets

Project Number:

0006

Projected Start Date:

12/20/2019

Project Draw Block by HUD:

Not Blocked

Activity Draw Block by HUD:

Not Blocked

Block Drawdown By Grantee:

Not Blocked

National Objective:

Urgent Need: A community development need having a particular urgency because existing conditions pose a serious and immediate

threat to the health and welfare of the community

Activity Status:

Under Way

Project Title:

Local Infrastructure Program

Projected End Date:

01/31/2023

Project Draw Block Date by HUD:

08/18/2024 by Denise Hall

Activity Draw Block Date by HUD:

08/18/2024 by Denise Hall

Total Budget:

Grant Number Total Budget Most Impacted and Distressed Budget

B-17-DM-48-0001 \$ 86,453.69 \$ 86,453.69

B-18-DP-48-0001 \$ 0.00 \$ 0.00

<u>Total:</u> \$86,453.69 \$86,453.69

Other Funds: \$ 0.00

Total: \$86,453.69

Benefit Report Type:

Area Benefit (Census)

Ancillary Activities

None

Proposed Beneficiaries Total Low Mod Low/Mod%

of Persons 14 0.00

Proposed Accomplishments

of Linear feet of Public Improvement

2010



 China
 Unknown
 \$ 86,453.69

Location Description:

Construction shall take place in the City of China at Barnett Road.

Activity Description:

The City of China shall repair and reconstruct the driving surface, re-work base material, add additional flexible base, adjust water valve boxes and manhole tops, install surface treatment and striping of several streets, and complete all associated appurtenances. These activities will meet the urgent need national objective.

Environmental Assessment: UNDERWAY

Environmental Reviews: None

Activity Attributes: None



Grantee Activity Number: INF_HMID_UN_20-065-069-C195_Lumberton

Activity Title: Street Improvements

Activity Type:

Construction/reconstruction of streets

Project Number:

0006

Projected Start Date:

01/21/2020

Project Draw Block by HUD:

Not Blocked

Activity Draw Block by HUD:

Not Blocked

Block Drawdown By Grantee:

Not Blocked

National Objective:

Urgent Need: A community development need having a particular urgency because existing conditions pose a serious and immediate

threat to the health and welfare of the community

Activity Status:

Under Way

Project Title:

Local Infrastructure Program

Projected End Date:

12/31/2023

Project Draw Block Date by HUD:

08/18/2024 by Denise Hall

Activity Draw Block Date by HUD:

08/18/2024 by Denise Hall

Total Budget:

Grant Number Total Budget Most Impacted and Distressed Budget

B-17-DM-48-0001 \$ 751,529.39 \$ 751,529.39

B-18-DP-48-0001 \$ 0.00 \$ 0.00

<u>Total:</u> **\$751,529.39 \$751,529.39**

Other Funds: \$ 0.00

Total: \$ 751,529.39

Benefit Report Type:

Area Benefit (Census)

Ancillary Activities

None

Proposed Beneficiaries Total Low Mod Low/Mod%

of Persons 177 0.00

Proposed Accomplishments

of Linear feet of Public Improvement

8409



LMI%: 11.08

Responsible Organization Organization Type Proposed Budget

Lumberton Unknown \$751,529.39

Location Description:

Construction shall take place in the City of Lumberton at Mark Loop, Michael Loop (1), Michael Loop (2), John Loop and Taft Ave.

Activity Description:

The City of Lumberton shall repair and reconstruct the driving surface, sub-grade, and road base by milling, applying asphalt, and striping of several streets with incidental repairs to roadside ditches, and complete all associated appurtenances. These activities will meet the urgent need national objective.

Environmental Assessment: UNDERWAY

Environmental Reviews: None

Activity Attributes: None



Grantee Activity Number: INF_HMID_UN_20-065-079-

C231_ColoradoCounty

Activity Title: Flood and Drainage Facilities

Activity Type:

Rehabilitation/reconstruction of a public improvement

Project Number:

0006

Projected Start Date:

02/24/2020

Project Draw Block by HUD:

Not Blocked

Activity Draw Block by HUD:

Not Blocked

Block Drawdown By Grantee:

Not Blocked

National Objective:

Urgent Need: A community development need having a particular urgency because existing conditions pose a serious and immediate

threat to the health and welfare of the community

Activity Status:

Under Way

Project Title:

Local Infrastructure Program

Projected End Date:

04/29/2023

Project Draw Block Date by HUD:

08/18/2024 by Denise Hall

Activity Draw Block Date by HUD:

08/18/2024 by Denise Hall

Total Budget:

Grant Number Total Budget Most Impacted and Distressed Budget

B-17-DM-48-0001 \$ 227,232.00 \$ 227,232.00

B-18-DP-48-0001 \$ 0.00 \$ 0.00

<u>Total:</u> **\$ 227,232.00 \$ 227,232.00**

Other Funds: \$ 0.00

Total: \$ 227,232.00

Benefit Report Type:

Area Benefit (Census)

Ancillary Activities

None

Proposed Beneficiaries Total Low Mod Low/Mod%

of Persons 9 0.00

Proposed Accomplishments Total

of Elevated Structures



LMI%: 41.18

Proposed budgets for organizations carrying out Activity:

Responsible Organization Organization Type Proposed Budget

Colorado, County of Local Government \$ 227,232.00

Location Description:

Construction shall take place in Colorado County in the City of Alleyton at CR 103.

Activity Description:

Colorado County shall remove existing culverts, install new larger culverts and wingwalls with associated ancillary road work, and complete associated appurtenances. These activities meets the urgent need national objective.

Environmental Assessment: UNDERWAY

Environmental Reviews: None

Activity Attributes: None



Grantee Activity Number: INF_HMID_UN_20-065-084-

C243 PortNeches SF

Activity Title: Sewer Facilities

Activity Type:

Construction/reconstruction of water/sewer lines or systems

Project Number:

0006

Projected Start Date:

07/28/2022

Project Draw Block by HUD:

Not Blocked

Activity Draw Block by HUD:

Not Blocked

Block Drawdown By Grantee:

Not Blocked

National Objective:

Urgent Need: A community development need having a particular urgency because existing conditions pose a serious and immediate

threat to the health and welfare of the community

Activity Status:

Under Way

Project Title:

Local Infrastructure Program

Projected End Date:

07/31/2024

Project Draw Block Date by HUD:

08/18/2024 by Denise Hall

Activity Draw Block Date by HUD:

08/18/2024 by Denise Hall

Total Budget:

Grant Number Total Budget Most Impacted and Distressed Budget

B-17-DM-48-0001 \$888,784.91 \$888,784.91

B-18-DP-48-0001 \$ 0.00 \$ 0.00

<u>Total:</u> **\$ 888,784.91 \$ 888,784.91**

Other Funds: \$ 0.00

Total: \$ 888,784.91

Benefit Report Type:

Area Benefit (Census)

Ancillary Activities

None

Proposed Beneficiaries Total Low Mod Low/Mod%

of Persons 12825 0.00

Proposed Accomplishments Total

of Targeted Section 3 Labor Hours 1



# of Section 3 Labor Hours	1	
# of Total Labor Hours	1	
Activity funds eligible for DREF (Ike Only)		
# of Linear miles of Public Improvement		
# of Linear feet of Public Improvement		
# of public facilities	1	
LMI%:		14.97
Proposed budgets for organizations carrying out A	Activity:	
Responsible Organization	Organization Type	Proposed Budge
Port Neches	Unknown	\$ 888,784.91
Location Description:		
Construction shall take place in the City of Port Neches at the Wastewa	ter Treatment Plant at the end of G	Seorgia Avenue.
Activity Description:		
Port Neches shall remove and replace the existing chlorination system building, chlorine feed equipment, and storage tanks—and complete as urgent need national objective.		



Environmental Assessment:

Subject to Section 3 Requirements:

Activity Supporting Documents:

None

Yes

None

Environmental Reviews:

Activity Attributes



Grantee Activity Number: INF_HMID_UN_20-065-087-

C248 TylerCounty WF

Activity Title: Water Facilities

Activity Type:

Construction/reconstruction of water/sewer lines or systems

Project Number:

0006

Projected Start Date:

03/02/2020

Project Draw Block by HUD:

Not Blocked

Activity Draw Block by HUD:

Not Blocked

Block Drawdown By Grantee:

Not Blocked

National Objective:

Urgent Need: A community development need having a particular urgency because existing conditions pose a serious and immediate

threat to the health and welfare of the community

Activity Status:

Under Way

Project Title:

Local Infrastructure Program

Projected End Date:

02/28/2024

Project Draw Block Date by HUD:

08/18/2024 by Denise Hall

Activity Draw Block Date by HUD:

08/18/2024 by Denise Hall

Total Budget:

Grant Number Total Budget Most Impacted and Distressed Budget

B-17-DM-48-0001 \$ 190,787.65 \$ 190,787.65

B-18-DP-48-0001 \$ 0.00 \$ 0.00

<u>Total:</u> **\$ 190,787.65 \$ 190,787.65**

Other Funds: \$ 0.00

Total: \$ 190,787.65

Benefit Report Type:

Area Benefit (Census)

Ancillary Activities

None

Proposed Beneficiaries Total Low Mod Low/Mod%

of Persons 2465 0.00

Proposed Accomplishments Total

of public facilities 2



Tyler County Unknown \$190,787.65

Location Description:

Construction shall take place in Tyler County at Hwy 190 Pumping Station and Industrial Park Water Well.

Activity Description:

Tyler County shall install new natural gas generators, perform SCADA system modifications, and complete associated appurtenances. These activities will meet the urgent need national objective.

Environmental Assessment: UNDERWAY

Environmental Reviews: None

Activity Attributes: None



Grantee Activity Number: INF_HMID_UN_20-065-089-C250_Katy

Activity Title: Flood and Drainage Facilities

Activity Type:

Rehabilitation/reconstruction of a public improvement

Project Number:

0006

Projected Start Date:

02/21/2020

Project Draw Block by HUD:

Not Blocked

Activity Draw Block by HUD:

Not Blocked

Block Drawdown By Grantee:

Not Blocked

National Objective:

Urgent Need: A community development need having a particular urgency because existing conditions pose a serious and immediate

threat to the health and welfare of the community

Activity Status:

Under Way

Project Title:

Local Infrastructure Program

Projected End Date:

04/30/2023

Project Draw Block Date by HUD:

08/18/2024 by Denise Hall

Activity Draw Block Date by HUD:

08/18/2024 by Denise Hall

Total Budget:

Grant Number Total Budget Most Impacted and Distressed Budget

B-17-DM-48-0001 \$ 237,014.00 \$ 237,014.00

B-18-DP-48-0001 \$ 0.00 \$ 0.00

<u>Total:</u> **\$ 237,014.00 \$ 237,014.00**

Other Funds: \$ 0.00

Total: \$ 237,014.00

Benefit Report Type:

Area Benefit (Census)

Ancillary Activities

None

Proposed Beneficiaries Total Low Mod Low/Mod%

of Persons 36 0.00

Proposed Accomplishments Total

of Elevated Structures

of Linear feet of Public Improvement 1345



Responsible Organization Organization Type Proposed Budget

Katy, City of Local Government \$237,014.00

Location Description:

Construction shall take place in the City of Katy at Danover Storm Sewer.

Activity Description:

The City of Katy shall replace storm sewer pipes with associated pavement repair and complete associated appurtenances. These activities meets the urgent need national objective.

Environmental Assessment: UNDERWAY

Environmental Reviews: None

Activity Attributes: None



Grantee Activity Number: INF HMID UN 20-065-090-C252 Rockport

Flood and Drainage Facilities **Activity Title:**

Activity Type:

Rehabilitation/reconstruction of a public improvement

Project Number:

0006

Projected Start Date:

01/21/2020

Project Draw Block by HUD:

Not Blocked

Activity Draw Block by HUD:

Not Blocked

Block Drawdown By Grantee:

Not Blocked

National Objective:

Urgent Need: A community development need having a particular urgency because existing conditions pose a serious and immediate

threat to the health and welfare of the community

Activity Status:

Under Way

Project Title:

Local Infrastructure Program

Projected End Date:

10/31/2024

Project Draw Block Date by HUD:

08/18/2024 by Denise Hall

Activity Draw Block Date by HUD:

08/18/2024 by Denise Hall

Total Budget:

Grant Number Total Budget Most Impacted and Distressed Budget

B-17-DM-48-0001 \$ 2,165,386.00 \$ 2,165,386.00

B-18-DP-48-0001 \$ 0.00 \$ 0.00

Total: \$ 2,165,386.00 \$ 2,165,386.00

Other Funds: \$ 0.00

Total: \$ 2,165,386.00

Benefit Report Type:

Area Benefit (Census)

Ancillary Activities

None

Proposed Beneficiaries Total Mod Low/Mod% Low

10589 0.00 # of Persons

Proposed Accomplishments Total

of Elevated Structures

of Linear feet of Public Improvement 8898



Responsible Organization Organization Type Proposed Budget

Rockport Local Government \$ 2,165,386.00

Location Description:

Construction shall take place in the City of Rockport at the Tule Ditch System, Outfall Repairs in Drainage Basin 39-Drainage Channel from Salt Lake to Drainage Retention Basin, Outfall Repairs in Drainage Basin 39-Drainage Channel from Drainage Retention Basin to 2nd Retainage Basin to Drainage Retention Pond and Nassau Drive Bulkhead Replacement.

Activity Description:

The City of Rockport shall replace storm sewer culverts; regrade roadside ditches; install outfall ditches and crossings, manholes, and junction boxes with associated pavement repair; and complete associated appurtenances. For the Bulkhead Replacement project, Subrecipient shall demolish existing bulkhead, regrade as required, install erosion controls and install new bulkhead with reinforcements and all associated appurtenances. These activities meets the urgent need national objective.

Environmental Assessment: UNDERWAY

Environmental Reviews: None

Activity Attributes: None



Grantee Activity Number: INF_HMID_UN_20-065-093-

C261_SanJacintoCounty

Activity Title: Street Improvements

Activity Type:

Construction/reconstruction of streets

Project Number:

0006

Projected Start Date:

03/07/2020

Project Draw Block by HUD:

Not Blocked

Activity Draw Block by HUD:

Not Blocked

Block Drawdown By Grantee:

Not Blocked

National Objective:

Urgent Need: A community development need having a particular urgency because existing conditions pose a serious and immediate

threat to the health and welfare of the community

Activity Status:

Under Way

Project Title:

Local Infrastructure Program

Projected End Date:

01/31/2024

Project Draw Block Date by HUD:

08/18/2024 by Denise Hall

Activity Draw Block Date by HUD:

08/18/2024 by Denise Hall

Total Budget:

Grant Number Total Budget Most Impacted and Distressed Budget

B-17-DM-48-0001 \$ 559,660.00 \$ 559,660.00

B-18-DP-48-0001 \$ 0.00 \$ 0.00

<u>Total:</u> \$ 559,660.00 \$ 559,660.00

Other Funds: \$ 0.00

Total: \$ 559,660.00

Benefit Report Type:

Area Benefit (Census)

Ancillary Activities

None

Proposed Beneficiaries Total Low Mod Low/Mod%

of Persons 1115 0.00

Proposed Accomplishments

of Linear feet of Public Improvement

4500



LMI%:	51.68

Responsible Organization Organization Type Proposed Budget

San Jacinto County Unknown \$559,660.00

Location Description:

Construction shall take place in San Jacinto County at Morris Creek Road, Waterwood Parkway Culvert #1 and Waterwood Parkway Culvert #2.

Activity Description:

San Jacinto County shall repair and reconstruct the driving surface, sub-grade, and road base by scarifying and reshaping roadway, adding lime treatment to existing base, and installing HMAC/two-course chip seal surface; replace and install culverts; replace driveway culverts; clean and reshape ditches; install improvements at low water crossing; conduct erosion and sediment control; and complete all associated appurtenances. Subrecipient shall replace culverts, replace grate inlet with junction box, cut and restore asphalt pavement, install cement stabilized backfill and rock rip rap slope protection, and complete all associated appurtenances. These activities will meet the urgent need national objective.

Environmental	Assessment:	UNDERWAY
---------------	-------------	----------

Environmental Reviews: None

Activity Attributes: None



Grantee Activity Number: INF HMID UN 20-065-094-

C262 VictoriaCounty F&D

Activity Title: Flood and Drainage Facilities

Activity Type:

Rehabilitation/reconstruction of a public improvement

Project Number:

0006

Projected Start Date:

03/11/2020

Project Draw Block by HUD:

Not Blocked

Activity Draw Block by HUD:

Not Blocked

Block Drawdown By Grantee:

Not Blocked

National Objective:

Urgent Need: A community development need having a particular urgency because existing conditions pose a serious and immediate

threat to the health and welfare of the community

Activity Status:

Under Way

Project Title:

Local Infrastructure Program

Projected End Date:

03/01/2025

Project Draw Block Date by HUD:

08/18/2024 by Denise Hall

Activity Draw Block Date by HUD:

08/18/2024 by Denise Hall

Total Budget:

Grant Number Total Budget Most Impacted and Distressed Budget

B-17-DM-48-0001 \$ 419,858.24 \$ 419,858.24

B-18-DP-48-0001 \$ 0.00 \$ 0.00

\$ 419,858.24 \$ 419,858.24 Total:

Other Funds: \$ 0.00

Total: \$ 419,858.24

Benefit Report Type:

Area Benefit (Census)

Ancillary Activities

None

Proposed Beneficiaries Total Mod Low Low/Mod%

of Persons 875 0.00

Proposed Accomplishments Total

of Elevated Structures



45.11

Victoria County Unknown \$419,858.24

Location Description:

Construction shall take place in Victoria County at Fordyce Road.

Activity Description:

Victoria County shall remove and replace the existing culverts with larger culverts, install multiple new box culverts and a pedestrian handrail, and complete associated appurtenances. These activities will meet the urgent need national objective.

Environmental Assessment: UNDERWAY

Environmental Reviews: None

Activity Attributes: None



Grantee Activity Number: INF HMID UN 20-065-095-

C264 LibertyCounty

Activity Title: Street Improvements

Activity Type:

Construction/reconstruction of streets

Project Number:

0006

Projected Start Date:

02/25/2020

Project Draw Block by HUD:

Not Blocked

Activity Draw Block by HUD:

Not Blocked

Block Drawdown By Grantee:

Not Blocked

National Objective:

Urgent Need: A community development need having a particular urgency because existing conditions pose a serious and immediate

threat to the health and welfare of the community

Activity Status:

Under Way

Project Title:

Local Infrastructure Program

Projected End Date:

04/30/2023

Project Draw Block Date by HUD:

08/18/2024 by Denise Hall

Activity Draw Block Date by HUD:

08/18/2024 by Denise Hall

Total Budget:

Grant Number Total Budget Most Impacted and Distressed Budget

B-17-DM-48-0001 \$ 99,231.00 \$ 99,231.00

B-18-DP-48-0001 \$ 0.00 \$ 0.00

\$ 99,231.00 \$ 99,231.00 Total:

Other Funds: \$ 0.00

Total: \$ 99,231.00

Benefit Report Type:

Area Benefit (Census)

Ancillary Activities

None

Proposed Beneficiaries Total Mod Low Low/Mod%

of Persons 21 0.00

Proposed Accomplishments Total 6900 # of Linear feet of Public Improvement



49.85

Responsible Organization Organization Type Proposed Budget

Liberty, County of Local Government \$99,231.00

Location Description:

Construction shall take place in Liberty County at CR 2319.

Activity Description:

Liberty County shall repair and reconstruct the driving surface, sub-grade, and road base by milling, applying asphalt, and striping of several streets with incidental repairs to roadside ditches located city-wide and shall complete associated appurtenances. These activities will meet the urgent need national objective.

Environmental Assessment: UNDERWAY

Environmental Reviews: None

Activity Attributes: None



Grantee Activity Number: INF_HMID_UN_20-065-098-

C270 AransasCounty PF

Activity Title: Public Facilities

Activity Type:

Rehabilitation/reconstruction of public facilities

Project Number:

0006

Projected Start Date:

06/23/2020

Project Draw Block by HUD:

Not Blocked

Activity Draw Block by HUD:

Not Blocked

Block Drawdown By Grantee:

Not Blocked

National Objective:

Urgent Need: A community development need having a particular urgency because existing conditions pose a serious and immediate

threat to the health and welfare of the community

Activity Status:

Under Way

Project Title:

Local Infrastructure Program

Projected End Date:

08/31/2025

Project Draw Block Date by HUD:

08/18/2024 by Denise Hall

Activity Draw Block Date by HUD:

08/18/2024 by Denise Hall

Total Budget:

Grant Number Total Budget Most Impacted and Distressed Budget

B-17-DM-48-0001 \$ 6,838,686.22 \$ 6,838,686.22

B-18-DP-48-0001 \$ 0.00 \$ 0.00

Total: \$ 6,838,686.22 \$ 6,838,686.22

Other Funds: \$ 0.00

Total: \$ 6,838,686.22

Benefit Report Type:

Area Benefit (Census)

Ancillary Activities

None

Proposed Beneficiaries Total Low Mod Low/Mod%

of Persons 23835 0.00

Proposed Accomplishments Total

of Targeted Section 3 Labor Hours



of Section 3 Labor Hours

of Total Labor Hours

of Elevated Structures

of Non-business Organizations benefitting

of public facilities 3

LMI%: 39.04

Proposed budgets for organizations carrying out Activity:

Responsible Organization Organization Type Proposed Budget

Aransas, County Of Local Government \$ 6,838,686.22

Location Description:

Construction shall take place in Aransas County at Rockport VFD Radio Tower, Rockport, Rockport Center for the Arts Parking, and Downtown Anchor Public Areas.

Activity Description:

Aransas County shall construct a radio tower; install foundation, grounding, and tower communications equipment; and complete associated appurtenances. Construct and install underground water, sewer, and gas lines; install storm drains, traffic controls, and light poles; provide street repairs; construct parking lot improvements, including curb, gutter, and sidewalks; construct a public meeting room and public bathrooms; install signage, landscaping, and irrigation systems; relocate gas mains, drainage pipes, and inlets; and complete all associated appurtenances. These activities meet the urgent need national objective.

Environmental Assessment: UNDERWAY

Environmental Reviews: None

Activity Attributes: None



Grantee Activity Number: INF_HMID_UN_20-065-106-C288_Pearland

Activity Title: Flood and Drainage Facilities

Activity Type:

Rehabilitation/reconstruction of a public improvement

Project Number:

0006

Projected Start Date:

04/26/2020

Project Draw Block by HUD:

Not Blocked

Activity Draw Block by HUD:

Not Blocked

Block Drawdown By Grantee:

Not Blocked

National Objective:

Urgent Need: A community development need having a particular urgency because existing conditions pose a serious and immediate

threat to the health and welfare of the community

Activity Status:

Under Way

Project Title:

Local Infrastructure Program

Projected End Date:

05/31/2024

Project Draw Block Date by HUD:

08/18/2024 by Denise Hall

Activity Draw Block Date by HUD:

08/18/2024 by Denise Hall

Total Budget:

Grant Number Total Budget Most Impacted and Distressed Budget

B-17-DM-48-0001 \$ 299,993.00 \$ 299,993.00

B-18-DP-48-0001 \$ 0.00 \$ 0.00

<u>Total:</u> **\$299,993.00 \$299,993.00**

Other Funds: \$ 0.00

Total: \$ 299,993.00

Benefit Report Type:

Area Benefit (Census)

Ancillary Activities

None

Proposed Beneficiaries Total Low Mod Low/Mod%

of Persons 1215 0.00

Proposed Accomplishments Total

of Targeted Section 3 Labor Hours

Of Targeted Dection 3 Eabor Hours

of Section 3 Labor Hours



# of Total Labor Hours			
# of Elevated Structures			
Activity funds eligible for DREF (Ike Only	y)		
# of cable feet of public utility			
# of Linear miles of Public Improvement			
# of Linear feet of Public Improvement		2660	
LMI%:			43.52
Proposed budgets for organ	nizations carrying out Activity	<i>r</i> :	
Responsible Organization		Organization Type	Proposed Budget
PEARLAND, CITY OF		Local Government	\$ 299,993.00
Location Description:			
Construction shall take place in the City	y of Pearland at Woody Road/Mimosa Acr	res.	
Activity Description:			
	m sewer culverts, regrade roadside ditche ated appurtenances. These activities will n		
Environmental Assessment	: UNDERWAY		
Environmental Reviews:	None		
Activity Attributes:	None		

None



Grantee Activity Number: INF_HMID_UN_20-065-107-

C294_WhartonCounty_F&D

Activity Title: Flood and Drainage Facilities

Activity Type:

Rehabilitation/reconstruction of a public improvement

Project Number:

0006

Projected Start Date:

04/29/2020

Project Draw Block by HUD:

Not Blocked

Activity Draw Block by HUD:

Not Blocked

Block Drawdown By Grantee:

Not Blocked

National Objective:

Urgent Need: A community development need having a particular urgency because existing conditions pose a serious and immediate

threat to the health and welfare of the community

Activity Status:

Under Way

Project Title:

Local Infrastructure Program

Projected End Date:

07/31/2023

Project Draw Block Date by HUD:

08/18/2024 by Denise Hall

Activity Draw Block Date by HUD:

08/18/2024 by Denise Hall

Total Budget:

Grant Number Total Budget Most Impacted and Distressed Budget

B-17-DM-48-0001 \$ 274,984.00 \$ 274,984.00

B-18-DP-48-0001 \$ 0.00 \$ 0.00

<u>Total:</u> **\$ 274,984.00 \$ 274,984.00**

Other Funds: \$ 0.00

Total: \$ 274,984.00

Benefit Report Type:

Area Benefit (Census)

Ancillary Activities

None

Proposed Beneficiaries Total Low Mod Low/Mod%

of Persons 132 61 46.21

Proposed Accomplishments Total

of Targeted Section 3 Labor Hours



# of Section 3 Labor Hours			
# of Total Labor Hours			
# of Elevated Structures			
Activity funds eligible for DREF (Ike Only)			
# of cable feet of public utility			
# of Linear miles of Public Improvement			
# of Linear feet of Public Improvement		150	
LMI%:			40.99
Proposed budgets for organi	izations carrying out Activi	ty:	
Responsible Organization		Organization Type	Proposed Budget
Wharton, County of		Local Government	\$ 274,984.00
Location Description:			
Construction shall take place in Wharton	County at CR 150/CR 133 and CR 13	33.	
Activity Description:			
Wharton County shall widen an existing existing culvert channels, and complete	•		•
Environmental Assessment:	UNDERWAY		
Environmental Reviews:	None		

None

Activity Attributes:



Grantee Activity Number: INF_HMID_UN_20-065-107-

C294_WhartonCounty_SF

Activity Title: Sewer Facilities

Activity Type:

Construction/reconstruction of water/sewer lines or systems

Project Number:

0006

Projected Start Date:

04/29/2020

Project Draw Block by HUD:

Not Blocked

Activity Draw Block by HUD:

Not Blocked

Block Drawdown By Grantee:

Not Blocked

National Objective:

Urgent Need: A community development need having a particular urgency because existing conditions pose a serious and immediate

threat to the health and welfare of the community

Activity Status:

Under Way

Project Title:

Local Infrastructure Program

Projected End Date:

07/31/2023

Project Draw Block Date by HUD:

08/18/2024 by Denise Hall

Activity Draw Block Date by HUD:

08/18/2024 by Denise Hall

Total Budget:

Grant Number Total Budget Most Impacted and Distressed Budget

B-17-DM-48-0001 \$ 10,017.80 \$ 10,017.80

B-18-DP-48-0001 \$ 0.00 \$ 0.00

<u>Total:</u> **\$ 10,017.80 \$ 10,017.80**

Other Funds: \$ 0.00

Total: \$ 10,017.80

Benefit Report Type:

Area Benefit (Census)

Ancillary Activities

None

Proposed Beneficiaries Total Low Mod Low/Mod%

of Persons 1 0.00

Proposed Accomplishments Total

of Targeted Section 3 Labor Hours



of Section 3 Labor Hours # of Total Labor Hours Activity funds eligible for DREF (Ike Only) # of Linear miles of Public Improvement # of Linear feet of Public Improvement # of public facilities LMI%: 31.49 Proposed budgets for organizations carrying out Activity: **Responsible Organization Organization Type Proposed Budget** Wharton, County of Local Government \$ 10,017.80 **Location Description:** Construction shall take place in Wharton County at Louise WWTP - 300 FM 160. **Activity Description:** Wharton County shall install generators and concrete foundations and shall complete associated appurtenances. These activities will meet the urgent need national objective.

Environmental Assessment: UNDERWAY

Environmental Reviews: None

Activity Attributes: None



Grantee Activity Number: INF_HMID_UN_20-065-107-

C294_WhartonCounty_WF

Activity Title: Water Facilities

Activity Type:

Construction/reconstruction of water/sewer lines or systems

Project Number:

0006

Projected Start Date:

04/29/2020

Project Draw Block by HUD:

Not Blocked

Activity Draw Block by HUD:

Not Blocked

Block Drawdown By Grantee:

Not Blocked

National Objective:

Urgent Need: A community development need having a particular urgency because existing conditions pose a serious and immediate

threat to the health and welfare of the community

Activity Status:

Under Way

Project Title:

Local Infrastructure Program

Projected End Date:

07/31/2023

Project Draw Block Date by HUD:

08/18/2024 by Denise Hall

Activity Draw Block Date by HUD:

08/18/2024 by Denise Hall

Total Budget:

Grant Number Total Budget Most Impacted and Distressed Budget

B-17-DM-48-0001 \$ 121,638.07 \$ 121,638.07

B-18-DP-48-0001 \$ 0.00 \$ 0.00

Total: \$ 121,638.07 \$ 121,638.07

Other Funds: \$ 0.00

Total: \$ 121,638.07

Benefit Report Type:

Area Benefit (Census)

Ancillary Activities

None

Proposed Beneficiaries Total Low Mod Low/Mod%

of Persons 600 175 29.17

Proposed Accomplishments

Total

of public facilities



Responsible Organization Organization Type Proposed Budget

Wharton, County of Local Government \$ 121,638.07

Location Description:

Construction shall take place in Wharton County at Louise Water Plant #2 - 206 S. Colorado Street.

Activity Description:

Wharton County shall install a generator and concrete foundation and shall complete associated appurtenances. These activities will meet the urgent need national objective.

Environmental Assessment: UNDERWAY

Environmental Reviews: None

Activity Attributes: None



Grantee Activity Number: INF_HMID_UN_20-065-109-

C303 AransasPass F&D

Activity Title: Flood and Drainage Facilities

Activity Type:

Rehabilitation/reconstruction of a public improvement

Project Number:

0006

Projected Start Date:

05/01/2020

Project Draw Block by HUD:

Not Blocked

Activity Draw Block by HUD:

Not Blocked

Block Drawdown By Grantee:

Not Blocked

National Objective:

Urgent Need: A community development need having a particular urgency because existing conditions pose a serious and immediate threat to the health and welfare of the community

Activity Status:

Under Way

Project Title:

Local Infrastructure Program

Projected End Date:

07/31/2024

Project Draw Block Date by HUD:

08/18/2024 by Denise Hall

Activity Draw Block Date by HUD:

08/18/2024 by Denise Hall

Total Budget:

Grant Number Total Budget Most Impacted and Distressed Budget

B-17-DM-48-0001 \$ 1,778,713.16 \$ 1,778,713.16

B-18-DP-48-0001 \$ 0.00 \$ 0.00

<u>Total:</u> **\$ 1,778,713.16 \$ 1,778,713.16**

Other Funds: \$ 0.00

Total: \$ 1,778,713.16

Benefit Report Type:

Area Benefit (Census)

Ancillary Activities

None

Proposed Beneficiaries Total Low Mod Low/Mod%

of Persons 71 0.00

Proposed Accomplishments Total

of Targeted Section 3 Labor Hours



# of Section 3 Labor Hours				
# of Total Labor Hours				
# of Elevated Structures				
Activity funds eligible for DREF (Ike	Only)			
# of cable feet of public utility				
# of Linear miles of Public Improvem	nent			
# of Linear feet of Public Improvement		3625	3625	
LMI%:			32.3	
Proposed budgets for or	ganizations carrying	out Activity:		
Responsible Organization		Organization Type	Proposed Budget	
Aransas Pass		Local Government	\$ 1,778,713.16	
Location Description:				
Construction shall take place in the	e City of Aransas Pass at W.	Johnson and S. 13th Street.		
Activity Description:				
		egrade roadside ditches, install outfall ditch se activities will meet the urgent need nati		
Environmental Assessme	ent: UNDERWAY			
Environmental Reviews:	None			
Activity Attributes:	None			

None



Grantee Activity Number: INF_HMID_UN_20-065-110-

C306_RefugioCounty_PF

Activity Title: Public Facilities

Activity Type:

Rehabilitation/reconstruction of public facilities

Project Number:

0006

Projected Start Date:

04/01/2020

Project Draw Block by HUD:

Not Blocked

Activity Draw Block by HUD:

Not Blocked

Block Drawdown By Grantee:

Not Blocked

National Objective:

Urgent Need: A community development need having a particular urgency because existing conditions pose a serious and immediate

threat to the health and welfare of the community

Activity Status:

Under Way

Project Title:

Local Infrastructure Program

Projected End Date:

02/28/2025

Project Draw Block Date by HUD:

08/18/2024 by Denise Hall

Activity Draw Block Date by HUD:

08/18/2024 by Denise Hall

Total Budget:

Grant Number Total Budget Most Impacted and Distressed Budget

B-17-DM-48-0001 \$ 600,000.00 \$ 600,000.00

B-18-DP-48-0001 \$ 0.00 \$ 0.00

<u>Total:</u> \$600,000.00 \$600,000.00

Other Funds: \$ 0.00

Total: \$ 600,000.00

Benefit Report Type:

Area Benefit (Census)

Ancillary Activities

None

Proposed Beneficiaries Total Low Mod Low/Mod%

of Persons 7120 0.00

Proposed Accomplishments Total

of Elevated Structures



of public facilities 1

LMI%: 35.67

Proposed budgets for organizations carrying out Activity:

Refugio County Unknown \$600,000.00

Location Description:

Construction shall take place in Refugio County at the Dispatch Center in the Refugio County Courthouse.

Activity Description:

Refugio County shall remove and replace exisiting equipment and systems at Dispatch Center located in the Refugio County Courthouse. These activities will meet the urgent need national objective.

Environmental Assessment: UNDERWAY

Environmental Reviews: None

Activity Attributes: None



Grantee Activity Number: INF_HMID_UN_20-065-110-

C306_RefugioCounty_SI

Activity Title: Street Improvements

Activity Type:

Construction/reconstruction of streets

Project Number:

0006

Projected Start Date:

04/02/2020

Project Draw Block by HUD:

Not Blocked

Activity Draw Block by HUD:

Not Blocked

Block Drawdown By Grantee:

Not Blocked

National Objective:

Urgent Need: A community development need having a particular urgency because existing conditions pose a serious and immediate

threat to the health and welfare of the community

Activity Status:

Under Way

Project Title:

Local Infrastructure Program

Projected End Date:

02/28/2025

Project Draw Block Date by HUD:

08/18/2024 by Denise Hall

Activity Draw Block Date by HUD:

08/18/2024 by Denise Hall

Total Budget:

Grant Number Total Budget Most Impacted and Distressed Budget

B-17-DM-48-0001 \$ 2,022,566.07 \$ 2,022,566.07

B-18-DP-48-0001 \$ 0.00 \$ 0.00

<u>Total:</u> **\$ 2,022,566.07 \$ 2,022,566.07**

Other Funds: \$ 0.00

Total: \$ 2,022,566.07

Benefit Report Type:

Area Benefit (Census)

Ancillary Activities

None

Proposed Beneficiaries Total Low Mod Low/Mod%

of Persons 12 0.00

Proposed Accomplishments

of Linear feet of Public Improvement

34400



LMI%:	31.19
-------	-------

Refugio County Unknown \$ 2,022,566.07

Location Description:

Construction shall take place in Refugio County at Suntide Road, Oakwood Cemetery Road, Toups Road and River Road.

Activity Description:

Refugio County shall repair and reconstruct the driving surface, sub-grade, and road base by milling, installing new compacted base material, installing new geo-grid, and applying asphalt to several streets and roads with incidental repairs to roadside ditches and shall complete associated appurtenances. These activities will meet the urgent need national objective.

Environmental Assessment: UNDERWAY

Environmental Reviews: None

Activity Attributes: None



Grantee Activity Number: INF_HMID_UN_20-065-114-C313_Gregory

Activity Title: Sewer Facilities

Activity Type:

Construction/reconstruction of water/sewer lines or systems

Project Number:

0006

Projected Start Date:

04/29/2020

Project Draw Block by HUD:

Not Blocked

Activity Draw Block by HUD:

Not Blocked

Block Drawdown By Grantee:

Not Blocked

National Objective:

Urgent Need: A community development need having a particular urgency because existing conditions pose a serious and immediate

threat to the health and welfare of the community

Activity Status:

Under Way

Project Title:

Local Infrastructure Program

Projected End Date:

02/28/2024

Project Draw Block Date by HUD:

08/18/2024 by Denise Hall

Activity Draw Block Date by HUD:

08/18/2024 by Denise Hall

Total Budget:

Grant Number Total Budget Most Impacted and Distressed Budget

B-17-DM-48-0001 \$ 66,500.00 \$ 66,500.00

B-18-DP-48-0001 \$ 0.00 \$ 0.00

Total: \$ 66,500.00 \$ 66,500.00

Other Funds: \$ 0.00

Total: \$ 66,500.00

Benefit Report Type:

Area Benefit (Census)

Ancillary Activities

None

Proposed Beneficiaries Total Low Mod Low/Mod%

of Persons 663 0.00

Proposed Accomplishments Total

of public facilities 1



LMI%:	56.63
-------	-------

GREGORY, CITY OF Local Government \$ 66,500.00

Location Description:

Installation shall take place in the City of Gregory at North and Liberty Lift Station - North and Liberty Street.

Activity Description:

The City of Gregory shall install 2 emergency backup generators and shall complete associated appurtenances. These activities will meet the urgent need national objective.

Environmental Assessment: UNDERWAY

Environmental Reviews: None

Activity Attributes: None



Grantee Activity Number: INF_HMID_UN_20-065-120-C407_Vidor_F&D

Activity Title: Flood and Drainage Facilities

Activity Type:

Rehabilitation/reconstruction of a public improvement

Project Number:

0006

Projected Start Date:

06/15/2020

Project Draw Block by HUD:

Not Blocked

Activity Draw Block by HUD:

Not Blocked

Block Drawdown By Grantee:

Not Blocked

National Objective:

Urgent Need: A community development need having a particular urgency because existing conditions pose a serious and immediate

threat to the health and welfare of the community

Activity Status:

Under Way

Project Title:

Local Infrastructure Program

Projected End Date:

12/31/2024

Project Draw Block Date by HUD:

08/18/2024 by Denise Hall

Activity Draw Block Date by HUD:

08/18/2024 by Denise Hall

Total Budget:

Grant Number Total Budget Most Impacted and Distressed Budget

B-17-DM-48-0001 \$ 1,278.98 \$ 1,278.98 B-18-DP-48-0001 \$ 0.00 \$ 0.00

<u>Total:</u> **\$ 1,278.98 \$ 1,278.98**

Other Funds: \$ 0.00

Total: \$ 1,278.98

Benefit Report Type:

Area Benefit (Census)

Ancillary Activities

None

Proposed Beneficiaries Total Low Mod Low/Mod%

of Persons 1020 0.00

Proposed Accomplishments Total

of Targeted Section 3 Labor Hours

or rangeled decilon 3 Labor flour

of Section 3 Labor Hours



# of Total Labor Hours			
# of Elevated Structures			
Activity funds eligible for DREF (lke Only)		
# of cable feet of public utility			
# of Linear miles of Public Improvement			
# of Linear feet of Public Improvement			
LMI%:			17.15
Proposed budgets for organ	izations carrying out Activity	:	
Responsible Organization		Organization Type	Proposed Budge
Vidor		Unknown	\$ 1,278.98
Location Description:			
Construction shall take place in the City	of Vidor at S. Dewitt Road.		
Activity Description:			
ditches and inlet boxes; provide fill and	sewer pipe; replace storm sewer culverts embankment work, topsoil, and associate ities will meet the urgent need national ob	d pavement repair; and s	
Environmental Assessment:	UNDERWAY		
Environmental Reviews:	None		
Activity Attributes:	None		

None



Grantee Activity Number: INF_HMID_UN_20-065-120-C407_Vidor_SI

Activity Title: Street Improvements

Activity Type:

Construction/reconstruction of streets

Project Number:

0006

Projected Start Date:

06/15/2020

Project Draw Block by HUD:

Not Blocked

Activity Draw Block by HUD:

Not Blocked

Block Drawdown By Grantee:

Not Blocked

National Objective:

Urgent Need: A community development need having a particular urgency because existing conditions pose a serious and immediate

threat to the health and welfare of the community

Activity Status:

Under Way

Project Title:

Local Infrastructure Program

Projected End Date:

12/31/2024

Project Draw Block Date by HUD:

08/18/2024 by Denise Hall

Activity Draw Block Date by HUD:

08/18/2024 by Denise Hall

Total Budget:

Grant Number Total Budget Most Impacted and Distressed Budget

B-17-DM-48-0001 \$ 60,490.00 \$ 60,490.00

B-18-DP-48-0001 \$ 0.00 \$ 0.00

Total: \$60,490.00 \$60,490.00

Other Funds: \$ 0.00

Total: \$ 60,490.00

Benefit Report Type:

Area Benefit (Census)

Ancillary Activities

None

Proposed Beneficiaries Total Low Mod Low/Mod%

of Persons 2095 0.00

Proposed Accomplishments

of Linear feet of Public Improvement

3141



LMI%: 30.79

Responsible Organization Organization Type Proposed Budget

Vidor Unknown \$ 60,490.00

Location Description:

Construction shall take place the City of Vidor at Avery Street, Oakland Street and North Lakeside Street.

Activity Description:

The City of Vidor shall conduct roadway improvements by reconstructing the driving surface, subgrade, road base milling, applying asphalt, reconstructing manholes, and striping of several streets and shall complete all associated appurtenances. Subrecipient shall also replace and install concrete bridges with slope paving and rip rap and shall complete all associated appurtenances. These activities will meet the urgent need national objective.

Environmental Assessment: UNDERWAY

Environmental Reviews: None

Activity Attributes: None



Grantee Activity Number: INF_HMID_UN_20-065-121-

C408_JeffersonCounty_F&D

Activity Title: Flood and Drainage

Activity Type:

Rehabilitation/reconstruction of a public improvement

Project Number:

0006

Projected Start Date:

05/28/2020

Project Draw Block by HUD:

Not Blocked

Activity Draw Block by HUD:

Not Blocked

Block Drawdown By Grantee:

Not Blocked

National Objective:

Urgent Need: A community development need having a particular urgency because existing conditions pose a serious and immediate

threat to the health and welfare of the community

Activity Status:

Under Way

Project Title:

Local Infrastructure Program

Projected End Date:

08/31/2024

Project Draw Block Date by HUD:

08/18/2024 by Denise Hall

Activity Draw Block Date by HUD:

08/18/2024 by Denise Hall

Total Budget:

Grant Number Total Budget Most Impacted and Distressed Budget

B-17-DM-48-0001 \$ 1,219,000.00 \$ 1,219,000.00

B-18-DP-48-0001 \$ 0.00 \$ 0.00

Total: \$ 1,219,000.00 \$ 1,219,000.00

Other Funds: \$ 0.00

Total: \$ 1,219,000.00

Benefit Report Type:

Area Benefit (Census)

Ancillary Activities

None

Proposed Beneficiaries Total Low Mod Low/Mod%

of Persons 12615 0.00

Proposed Accomplishments Total

of Elevated Structures



LMI%: 38.23

Jefferson County Unknown \$1,219,000.00

Location Description:

Construction shall take place in Jefferson County at Crane Bayou.

Activity Description:

Jefferson County shall increase the capacity of existing ditches and crossings; reconstruct and elevate a bridge; replace culverts; reconstruct existing ditches; add concrete lining; provide fill; complete embankment work; install transfer switches, tanks, two generators, SCADA, and electrical components; construct generator housing; and complete associated appurtenances. These activities will meet the urgent need national objective.

Environmental Assessment: UNDERWAY

Environmental Reviews: None

Activity Attributes: None



Grantee Activity Number: INF HMID UN 20-065-123-

C430 MatagordaCounty SI

Activity Title: Street Improvements

Activity Type:

Construction/reconstruction of streets

Project Number:

0006

Projected Start Date:

06/10/2020

Project Draw Block by HUD:

Not Blocked

Activity Draw Block by HUD:

Not Blocked

Block Drawdown By Grantee:

Not Blocked

National Objective:

Urgent Need: A community development need having a particular urgency because existing conditions pose a serious and immediate

threat to the health and welfare of the community

Activity Status:

Under Way

Project Title:

Local Infrastructure Program

Projected End Date:

08/31/2025

Project Draw Block Date by HUD:

08/18/2024 by Denise Hall

Activity Draw Block Date by HUD:

08/18/2024 by Denise Hall

Total Budget:

Grant Number Total Budget Most Impacted and Distressed Budget

B-17-DM-48-0001 \$ 1,021,275.00 \$ 1,021,275.00

B-18-DP-48-0001 \$ 0.00 \$ 0.00

\$ 1,021,275.00 \$ 1,021,275.00 Total:

Other Funds: \$ 0.00

Total: \$ 1,021,275.00

Benefit Report Type:

Area Benefit (Census)

Ancillary Activities

None

Proposed Beneficiaries Total Mod Low Low/Mod% # of Persons 234 0.00

LMI%: 41.48



Responsible OrganizationOrganization TypeProposed BudgetMatagorda CountyUnknown\$ 1,021,275.00

Location Description:

Construction shall take place in Matagorda County in the City of Sargent at Carancahua Street Bridge.

Activity Description:

Matagorda County shall remove existing bridge pilings, install sheet piling for bridge abutments, install a concrete bridge, and complete all associated appurtenances. These activities will meet the urgent need national objective.

Environmental Assessment: UNDERWAY

Environmental Reviews: None

Activity Attributes: None



Grantee Activity Number: INF_HMID_UN_20-065-125-

C436 WoodbranchVillage

Activity Title: Water Facilities

Activity Type:

Construction/reconstruction of water/sewer lines or systems

Project Number:

0006

Projected Start Date:

06/09/2020

Project Draw Block by HUD:

Not Blocked

Activity Draw Block by HUD:

Not Blocked

Block Drawdown By Grantee:

Not Blocked

National Objective:

Urgent Need: A community development need having a particular urgency because existing conditions pose a serious and immediate

threat to the health and welfare of the community

Activity Status:

Under Way

Project Title:

Local Infrastructure Program

Projected End Date:

08/30/2023

Project Draw Block Date by HUD:

08/18/2024 by Denise Hall

Activity Draw Block Date by HUD:

08/18/2024 by Denise Hall

Total Budget:

Grant Number Total Budget Most Impacted and Distressed Budget

\$ 250,753.00

B-17-DM-48-0001 \$ 250,753.00 \$ 250,753.00

B-18-DP-48-0001 \$ 0.00 \$ 0.00

<u>Total:</u> **\$ 250,753.00**

Other Funds: \$ 0.00

Total: \$ 250,753.00

Benefit Report Type:

Area Benefit (Census)

Ancillary Activities

None

Proposed Beneficiaries Total Low Mod Low/Mod%

1

of Persons 1430 0.00

Proposed Accomplishments Total

of public facilities



LMI%: 28.17

Proposed budgets for organizations carrying out Activity:

Responsible Organization

Organization Type

Proposed Budget

WOODBRANCH VILLAGE, CITY HALL

Local Government

\$ 250,753.00

Location Description:

Construction shall take place at the City of Woodbranch Village at Wood Branch Village Water Treatment Facility - 58 Well Branch Blvd.

Activity Description:

The City of Woodbranch Village shall install a new generator and shall complete all associated appurtenances. These activities will meet the urgent need national objective.

Environmental Assessment: UNDERWAY

Environmental Reviews: None

Activity Attributes: None



Grantee Activity Number: INF_HMID_UN_20-065-126-C437_Dayton

Activity Title: Flood and Drainage Facilities

Activity Type:

Rehabilitation/reconstruction of a public improvement

Project Number:

0006

Projected Start Date:

06/05/2020

Project Draw Block by HUD:

Not Blocked

Activity Draw Block by HUD:

Not Blocked

Block Drawdown By Grantee:

Not Blocked

National Objective:

Urgent Need: A community development need having a particular urgency because existing conditions pose a serious and immediate

threat to the health and welfare of the community

Activity Status:

Under Way

Project Title:

Local Infrastructure Program

Projected End Date:

02/28/2025

Project Draw Block Date by HUD:

08/18/2024 by Denise Hall

Activity Draw Block Date by HUD:

08/18/2024 by Denise Hall

Total Budget:

Grant Number Total Budget Most Impacted and Distressed Budget

B-17-DM-48-0001 \$ 498,578.00 \$ 498,578.00

B-18-DP-48-0001 \$ 0.00 \$ 0.00

<u>Total:</u> **\$498,578.00 \$498,578.00**

Other Funds: \$ 0.00

Total: \$ 498,578.00

Benefit Report Type:

Area Benefit (Census)

Ancillary Activities

None

Proposed Beneficiaries Total Low Mod Low/Mod%

of Persons 1360 0.00

Proposed Accomplishments Total

of Targeted Section 3 Labor Hours

of Section 3 Labor Hours



# of Elevated Structures				
Activity funds eligible for DREF (Ike O	nly)			
# of cable feet of public utility				
# of Linear miles of Public Improvement	nt			
# of Linear feet of Public Improvement			200	
LMI%:				51.09
Proposed budgets for orga	anizations carryin	g out Activity	:	
Responsible Organization			Organization Type	Proposed Budget
Dayton			Unknown	\$ 498,578.00
Location Description:				
Construction shall take place in the C	City of Dayton at Luke Stre	eet.		
Activity Description:				
The City of Dayton shall replace a sefurther erosion, installing an energy of the receiving stream, and shall compobjective.	dissipation structure to mit	tigate the high velo	city of runoff due to the s	teep natural grades to
Environmental Assessmen	nt: UNDERWAY			
Environmental Reviews:	None			
Activity Attributes:	None			
Activity Supporting Documents	s:	None		

None



of Total Labor Hours

Grantee Activity Number: INF HMID UN 20-065-127-C438 Danbury

Activity Title: Sewer Facilities

Activity Type:

Construction/reconstruction of water/sewer lines or systems

Project Number:

0006

Projected Start Date:

07/23/2020

Project Draw Block by HUD:

Not Blocked

Activity Draw Block by HUD:

Not Blocked

Block Drawdown By Grantee:

Not Blocked

National Objective:

Urgent Need: A community development need having a particular urgency because existing conditions pose a serious and immediate

threat to the health and welfare of the community

Activity Status:

Under Way

Project Title:

Local Infrastructure Program

Projected End Date:

02/28/2024

Project Draw Block Date by HUD:

08/18/2024 by Denise Hall

Activity Draw Block Date by HUD:

08/18/2024 by Denise Hall

Total Budget:

Grant Number Total Budget Most Impacted and Distressed Budget

B-17-DM-48-0001 \$ 30,080.00 \$ 30,080.00

B-18-DP-48-0001 \$ 0.00 \$ 0.00

Total: \$30,080.00 \$30,080.00

Other Funds: \$ 0.00

Total: \$ 30,080.00

Benefit Report Type:

Area Benefit (Census)

Ancillary Activities

None

Proposed Beneficiaries Total Low Mod Low/Mod%

of Persons 7 0.00

Proposed Accomplishments Total

of Targeted Section 3 Labor Hours

of Section 3 Labor Hours



of Total Labor Hours

Activity funds eligible for DREF (Ike Only)

of Linear miles of Public Improvement

of Linear feet of Public Improvement

of public facilities

LMI%: 50.5

260

Proposed budgets for organizations carrying out Activity:

Responsible Organization Organization Type Proposed Budget

DANBURY, CITY OF Local Government \$30,080.00

Location Description:

Construction shall take place in the City of Danbury at Alley between Ave A to Ave B.

Activity Description:

The City of Danbury shall rehabilitate sanitary sewer line, replace manholes and shall complete all associated appurtenances. These activities will meet the urgent need national objective.

Environmental Assessment: UNDERWAY

Environmental Reviews: None

Activity Attributes: None



Grantee Activity Number: INF_HMID_UN_20-065-129-C440_Portland

Activity Title: Flood and Drainage

Activity Type:

Rehabilitation/reconstruction of a public improvement

Project Number:

0006

Projected Start Date:

07/06/2020

Project Draw Block by HUD:

Not Blocked

Activity Draw Block by HUD:

Not Blocked

Block Drawdown By Grantee:

Not Blocked

National Objective:

Urgent Need: A community development need having a particular urgency because existing conditions pose a serious and immediate

threat to the health and welfare of the community

Activity Status:

Under Way

Project Title:

Local Infrastructure Program

Projected End Date:

12/31/2024

Project Draw Block Date by HUD:

08/18/2024 by Denise Hall

Activity Draw Block Date by HUD:

08/18/2024 by Denise Hall

Total Budget:

Grant Number Total Budget Most Impacted and Distressed Budget

B-17-DM-48-0001 \$ 2,540,072.00 \$ 2,540,072.00

B-18-DP-48-0001 \$ 0.00 \$ 0.00

<u>Total:</u> **\$2,540,072.00 \$2,540,072.00**

Other Funds: \$ 0.00

Total: \$ 2,540,072.00

Benefit Report Type:

Area Benefit (Census)

Ancillary Activities

None

Proposed Beneficiaries Total Low Mod Low/Mod%

of Persons 2160 0.00

Proposed Accomplishments Total

of Elevated Structures

of Linear feet of Public Improvement 6200



LMI%:	41.8
-MI%:	41.

Responsible Organization Organization Type Proposed Budget

PORTLAND, CITY OF Local Government \$2,540,072.00

Location Description:

Construction shall take place in the City of Portland at Hunt Airport Outfall.

Activity Description:

The City of Portland shall replace concrete box culverts and construct a ditch with associated pavement repair and shall complete all associated appurtenances. These activities will meet the urgent need national objective.

Environmental Assessment: UNDERWAY

Environmental Reviews: None

Activity Attributes: None



Grantee Activity Number: INF_HMID_UN_20-065-130-C441_Manvel_SF

Activity Title: Sewer Facilities

Activity Type:

Construction/reconstruction of water/sewer lines or systems

Project Number:

0006

Projected Start Date:

06/17/2020

Project Draw Block by HUD:

Not Blocked

Activity Draw Block by HUD:

Not Blocked

Block Drawdown By Grantee:

Not Blocked

National Objective:

Urgent Need: A community development need having a particular urgency because existing conditions pose a serious and immediate

threat to the health and welfare of the community

Activity Status:

Under Way

Project Title:

Local Infrastructure Program

Projected End Date:

08/31/2023

Project Draw Block Date by HUD:

08/18/2024 by Denise Hall

Activity Draw Block Date by HUD:

08/18/2024 by Denise Hall

Total Budget:

Grant Number Total Budget Most Impacted and Distressed Budget

B-17-DM-48-0001 \$ 38,250.00 \$ 38,250.00

B-18-DP-48-0001 \$ 0.00 \$ 0.00

Total: \$ 38,250.00 \$ 38,250.00

Other Funds: \$ 0.00

Total: \$ 38,250.00

Benefit Report Type:

Area Benefit (Census)

Ancillary Activities

None

Proposed Beneficiaries Total Low Mod Low/Mod%

Total

of Persons 6690 0.00

Proposed Accomplishments

of public facilities 1



LMI%:	31.76
-------	-------

MANVEL, CITY OF Local Government \$38,250.00

Location Description:

Construction shall take place in the City of Manvel at City Wastewater Treatment Plant - 7309 Corporate Dr.

Activity Description:

The City of Manvel shall add a Supervisory Control and Data Acquisition (SCADA) system with remote terminals, install lightning protection, and shall complete all associated appurtenances. These activities meets the urgent need national objective.

Environmental Assessment: UNDERWAY

Environmental Reviews: None

Activity Attributes: None



Grantee Activity Number: INF_HMID_UN_20-065-130-C441_Manvel_WF

Activity Title: Water Facilities

Activity Type:

Construction/reconstruction of water/sewer lines or systems

Project Number:

0006

Projected Start Date:

06/17/2020

Project Draw Block by HUD:

Not Blocked

Activity Draw Block by HUD:

Not Blocked

Block Drawdown By Grantee:

Not Blocked

National Objective:

Urgent Need: A community development need having a particular urgency because existing conditions pose a serious and immediate threat to the health and welfare of the community

Activity Status:

Under Way

Project Title:

Local Infrastructure Program

Projected End Date:

08/31/2023

Project Draw Block Date by HUD:

08/18/2024 by Denise Hall

Activity Draw Block Date by HUD:

08/18/2024 by Denise Hall

Total Budget:

Grant Number Total Budget Most Impacted and Distressed Budget

B-17-DM-48-0001 \$ 284,464.00 \$ 284,464.00

B-18-DP-48-0001 \$ 0.00 \$ 0.00

<u>Total:</u> **\$ 284,464.00 \$ 284,464.00**

Other Funds: \$ 0.00

Total: \$ 284,464.00

Benefit Report Type:

Area Benefit (Census)

Ancillary Activities

None

Proposed Beneficiaries Total Low Mod Low/Mod%

of Persons 6690 0.00

Proposed Accomplishments Total

of public facilities 3



LMI%:	31.76
-------	-------

Responsible Organization Organization Type Proposed Budget

MANVEL, CITY OF Local Government \$ 284,464.00

Location Description:

Construction shall take place in the City of Manvel at Water Treatment Plant - 7157 1/2; School Road, Lakeland Lift Station - 6655 1/2; Charlotte Street and Lewis Lane Lift Station - 7380 Lewis Lane.

Activity Description:

The City of Manvel shall add a Supervisory Control and Data Acquisition (SCADA) system with remote terminals, install lightning protection and back-up generators and shall complete all associated appurtenances. These activities meets the urgent need national objective.

Environmental Assessment: UNDERWAY

Environmental Reviews: None

Activity Attributes: None



Grantee Activity Number: INF HMID UN 20-065-131-C442 Simonton

Activity Title: Flood and Drainage

Activity Type:

Rehabilitation/reconstruction of a public improvement

Project Number:

0006

Projected Start Date:

07/14/2020

Project Draw Block by HUD:

Not Blocked

Activity Draw Block by HUD:

Not Blocked

Block Drawdown By Grantee:

Not Blocked

National Objective:

Urgent Need: A community development need having a particular urgency because existing conditions pose a serious and immediate

threat to the health and welfare of the community

Activity Status:

Under Way

Project Title:

Local Infrastructure Program

Projected End Date:

08/30/2023

Project Draw Block Date by HUD:

08/18/2024 by Denise Hall

Activity Draw Block Date by HUD:

08/18/2024 by Denise Hall

Total Budget:

Grant Number Total Budget Most Impacted and Distressed Budget

B-17-DM-48-0001 \$ 516,432.00 \$ 516,432.00

B-18-DP-48-0001 \$ 0.00 \$ 0.00

Total: \$516,432.00 \$516,432.00

Other Funds: \$ 0.00

Total: \$ 516,432.00

Benefit Report Type:

Area Benefit (Census)

Ancillary Activities

None

Proposed Beneficiaries Total Mod Low/Mod% Low

0.00 # of Persons ጸጸበ

Proposed Accomplishments Total

of Elevated Structures

of Linear feet of Public Improvement 15622



LMI%:	25.98
-------	-------

Responsible Organization Organization Type Proposed Budget

Simonton, City of Local Government \$ 516,432.00

Location Description:

Construction shall take place in the City of Simonton at Pony Lane, Maverick Rd., Surrey, Lariat Rd., Broncho Rd. and Sagebrush Rd.

Activity Description:

The City of Simonton shall replace storm sewer culverts, regrade roadside ditches with associated pavement repair, and shall complete all associated appurtenances. These activities will meet the urgent need national objective.

Environmental Assessment: UNDERWAY

Environmental Reviews: None

Activity Attributes: None



Grantee Activity Number: INF_HMID_UN_20-065-133-C445_CorpusChristi

Activity Title: Flood and Drainage

Activity Type:

Rehabilitation/reconstruction of a public improvement

Project Number:

0006

Projected Start Date:

06/16/2020

Project Draw Block by HUD:

Not Blocked

Activity Draw Block by HUD:

Not Blocked

Block Drawdown By Grantee:

Not Blocked

National Objective:

Urgent Need: A community development need having a particular urgency because existing conditions pose a serious and immediate

threat to the health and welfare of the community

Activity Status:

Under Way

Project Title:

Local Infrastructure Program

Projected End Date:

03/31/2025

Project Draw Block Date by HUD:

08/18/2024 by Denise Hall

Activity Draw Block Date by HUD:

08/18/2024 by Denise Hall

Total Budget:

Grant Number Total Budget Most Impacted and Distressed Budget

B-17-DM-48-0001 \$ 7,234,755.00 \$ 7,234,755.00

B-18-DP-48-0001 \$ 0.00 \$ 0.00

<u>Total:</u> **\$7,234,755.00 \$7,234,755.00**

Other Funds: \$ 0.00

Total: \$ 7,234,755.00

Benefit Report Type:

Area Benefit (Census)

Ancillary Activities

None

Proposed Beneficiaries Total Low Mod Low/Mod%

of Persons 309365 0.00

Proposed Accomplishments Total

of Elevated Structures



LMI%:	42.57

Responsible Organization

Organization Type

Proposed Budget

CORPUS CHRISTI, CITY OF

Local Government

\$ 7,234,755.00

Location Description:

Construction shall take place in the City of Corpus Christi at the Airport Tributary Detention Pond .

Activity Description:

The City of Corpus Christi shall construct a regional detention pond through the excavation of existing soils, create a control structure and a grade control structure and shall complete all associated appurtenances. These activities will meet the urgent need national objective.

Environmental Assessment: UNDERWAY

Environmental Reviews: None

Activity Attributes: None



Grantee Activity Number: INF_HMID_UN_20-065-134-C451_Friendswood

Activity Title: Flood and Drainage

Activity Type:

Rehabilitation/reconstruction of a public improvement

Project Number:

0006

Projected Start Date:

06/23/2020

Project Draw Block by HUD:

Not Blocked

Activity Draw Block by HUD:

Not Blocked

Block Drawdown By Grantee:

Not Blocked

National Objective:

Urgent Need: A community development need having a particular urgency because existing conditions pose a serious and immediate

threat to the health and welfare of the community

Activity Status:

Under Way

Project Title:

Local Infrastructure Program

Projected End Date:

12/31/2024

Project Draw Block Date by HUD:

08/18/2024 by Denise Hall

Activity Draw Block Date by HUD:

08/18/2024 by Denise Hall

Total Budget:

Grant Number Total Budget Most Impacted and Distressed Budget

B-17-DM-48-0001 \$ 2,691,517.00 \$ 2,691,517.00

B-18-DP-48-0001 \$ 0.00 \$ 0.00

Total: \$ 2,691,517.00 \$ 2,691,517.00

Other Funds: \$ 0.00

Total: \$ 2,691,517.00

Benefit Report Type:

Area Benefit (Census)

Ancillary Activities

None

Proposed Beneficiaries Total Low Mod Low/Mod%

of Persons 11740 0.00

Proposed Accomplishments Total

of Elevated Structures



LMI%:	4.37
	-

Responsible Organization Organization Type Proposed Budget

Friendswood Unknown \$ 2,691,517.00

Location Description:

Construction shall take place in the City of Friendswood at the Deepwood Flood Control Project and Utility Relocation.

Activity Description:

The City of Friendswood shall construct a flood control shelving project to add in-line detention capacity to the creek, including hydro-mulching, excavation and install three new pipelines to be buried under the creek and demolish existing pipe rack bridge and shall complete all associated appurtenances. These activities will meet the urgent need national objective.

Environmental Assessment: UNDERWAY

Environmental Reviews: None

Activity Attributes: None



Grantee Activity Number: INF HMID UN 20-065-136-

C491 MontgomeryCounty ACQ

Activity Title: Buyout Program

Activity Type:

Acquisition - general

Project Number:

0006

Projected Start Date:

07/14/2020

Project Draw Block by HUD:

Not Blocked

Activity Draw Block by HUD:

Not Blocked

Block Drawdown By Grantee:

Not Blocked

National Objective:

Urgent Need: A community development need having a particular urgency because existing conditions pose a serious and immediate

threat to the health and welfare of the community

Activity Status:

Under Way

Project Title:

Local Infrastructure Program

Projected End Date:

08/31/2024

Project Draw Block Date by HUD:

08/18/2024 by Denise Hall

Activity Draw Block Date by HUD:

Total Budget:

Grant Number Total Budget Most Impacted and Distressed Budget

B-17-DM-48-0001 \$ 1,017,472.38 \$ 1,017,472.38

B-18-DP-48-0001 \$ 0.00 \$ 0.00

<u>Total:</u> **\$ 1,017,472.38 \$ 1,017,472.38**

Other Funds: \$ 0.00

Total: \$ 1,017,472.38

Benefit Report Type:

Direct (Households)

Ancillary Activities

None

Proposed Beneficiaries	Total	Low	Mod	Low/Mod%
# Renter Households				0.0
# Owner Households	7			0.00
# of Households	7			0.00



of Permanent Jobs Created 0.0

Proposed Accomplishments Total

of Singlefamily Units 7

of Multifamily Units

of Housing Units 7

Total acquisition compensation to owners

of Parcels acquired voluntarily

of Parcels acquired by admin settlement

of Parcels acquired by condemnation

of buildings (non-residential)

of Properties

Proposed budgets for organizations carrying out Activity:

Responsible Organization Organization Type Proposed Budget

Montgomery County Local Government \$1,017,472.38

Location Description:

Activities shall take place in Montgomery County. Zip Codes 77301 - 77306, 77316, 77318, 77328, 77333, 77339, 77535 - 77538, 77362, 77365, 77372, 77378, 77380 - 77382, 77384 - 77386, 77387 and 77447.

Activity Description:

Montgomery County will provide an acquisition program for residential properties affected by Hurricane Harvey. Assistance will be provided to residential property owners who are located in a floodway or reside in a repetitive flood area and who agree to relocate to outside the floodway or a location of reduced flood risk. These activities will meet the urgent need national objective.

Environmental Assessment: UNDERWAY

Environmental Reviews: None

Activity Attributes: None



Grantee Activity Number: INF HMID UN 20-065-136-

C491 MontgomeryCounty HI

Activity Title: Buyout Program - Housing Incentives

Activity Type:

Housing incentives to encourage resettlement

Project Number:

0006

Projected Start Date:

07/14/2020

Project Draw Block by HUD:

Not Blocked

Activity Draw Block by HUD:

Not Blocked

Block Drawdown By Grantee:

Not Blocked

National Objective:

Urgent Need: A community development need having a particular urgency because existing conditions pose a serious and immediate

threat to the health and welfare of the community

Activity Status:

Under Way

Project Title:

Local Infrastructure Program

Projected End Date:

08/31/2024

Project Draw Block Date by HUD:

08/18/2024 by Denise Hall

Activity Draw Block Date by HUD:

Total Budget:

Grant Number Total Budget Most Impacted and Distressed Budget

\$ 245,000.00 B-17-DM-48-0001 \$ 245,000.00

B-18-DP-48-0001 \$ 0.00 \$ 0.00

\$ 245,000.00 \$ 245,000.00 Total:

Other Funds: \$ 0.00

Total: \$ 245,000.00

Benefit Report Type:

Direct (Households)

Ancillary Activities

None

Proposed Beneficiaries	Total	Low	Mod	Low/Mod%
# Renter Households				0.0
# Owner Households	7			0.00
# of Households	7			0.00



Proposed Accomplishments

of Singlefamily Units

of Multifamily Units

of Housing Units

7

Proposed budgets for organizations carrying out Activity:

Responsible OrganizationOrganization TypeProposed BudgetMontgomery CountyLocal Government\$ 245,000.00

Location Description:

Activities shall take place in Montgomery County. Zip Codes 77301 - 77306, 77316, 77318, 77328, 77333, 77339, 77535 - 77538, 77362, 77365, 77372, 77378, 77380 - 77382, 77384 - 77386, 77387 and 77447.

Activity Description:

Montgomery County will provide an acquisition program for residential properties affected by Hurricane Harvey. Assistance will be provided to residential property owners who are located in a floodway or reside in a repetitive flood area and who agree to relocate to outside the floodway or a location of reduced flood risk. These activities will meet the urgent need national objective.

Environmental Assessment: UNDERWAY

Environmental Reviews: None

Activity Attributes: None



Grantee Activity Number: INF_HMID_UN_20-065-136-

C491 MontgomeryCounty RA

Activity Title: Buyout Program - Relocation Assistance

Activity Type:

Relocation payments and assistance

Project Number:

0006

Projected Start Date:

07/14/2020

Project Draw Block by HUD:

Not Blocked

Activity Draw Block by HUD:

Not Blocked

Block Drawdown By Grantee:

Not Blocked

National Objective:

Urgent Need: A community development need having a particular urgency because existing conditions pose a serious and immediate

threat to the health and welfare of the community

Activity Status:

Under Way

Project Title:

Local Infrastructure Program

Projected End Date:

08/31/2024

Project Draw Block Date by HUD:

08/18/2024 by Denise Hall

Activity Draw Block Date by HUD:

Total Budget:

Grant Number Total Budget Most Impacted and Distressed Budget

B-17-DM-48-0001 \$ 35,000.00 \$ 35,000.00 B-18-DP-48-0001 \$ 0.00 \$ 0.00

<u>Total:</u> \$35,000.00 \$35,000.00

Other Funds: \$ 0.00

Total: \$ 35,000.00

Benefit Report Type:

Direct (Households)

Ancillary Activities

None

Proposed Beneficiaries	Total	Low	Mod	Low/Mod%
# Renter Households				0.0
# Owner Households	7			0.00
# of Households	7			0.00



Responsible Organization

Organization Type

Proposed Budget

Montgomery County

Local Government

\$ 35,000.00

Location Description:

Activities shall take place in Montgomery County. Zip Codes 77301 - 77306, 77316, 77318, 77328, 77333, 77339, 77535 - 77538, 77362, 77365, 77372, 77378, 77380 - 77382, 77384 - 77386, 77387 and 77447.

Activity Description:

Montgomery County will provide an acquisition program for residential properties affected by Hurricane Harvey. Assistance will be provided to residential property owners who are located in a floodway or reside in a repetitive flood area and who agree to relocate to outside the floodway or a location of reduced flood risk. These activities will meet the urgent need national objective.

Environmental Assessment	: UNDERWAY		
Environmental Reviews:	None		
Activity Attributes:	None		
Activity Supporting Documents:		None	



Grantee Activity Number: INF_HMID_UN_20-065-140-C594_Orange_F&D

Activity Title: Flood and Drainage

Activity Type:

Rehabilitation/reconstruction of a public improvement

Project Number:

0006

Projected Start Date:

09/13/2020

Project Draw Block by HUD:

Not Blocked

Activity Draw Block by HUD:

Not Blocked

Block Drawdown By Grantee:

Not Blocked

National Objective:

Urgent Need: A community development need having a particular urgency because existing conditions pose a serious and immediate

threat to the health and welfare of the community

Activity Status:

Under Way

Project Title:

Local Infrastructure Program

Projected End Date:

01/31/2025

Project Draw Block Date by HUD:

08/18/2024 by Denise Hall

Activity Draw Block Date by HUD:

08/18/2024 by Denise Hall

Total Budget:

Grant Number Total Budget Most Impacted and Distressed Budget

B-17-DM-48-0001 \$ 270,467.96 \$ 270,467.96

B-18-DP-48-0001 \$ 0.00 \$ 0.00

<u>Total:</u> **\$ 270,467.96 \$ 270,467.96**

Other Funds: \$ 0.00

Total: \$ 270,467.96

Benefit Report Type:

Area Benefit (Census)

Ancillary Activities

None

Proposed Beneficiaries Total Low Mod Low/Mod%

of Persons 1015 0.00

Proposed Accomplishments Total

of Elevated Structures



LMI%:	69.19
-------	-------

Orange Unknown \$ 270,467.96

Location Description:

Construction shall take place in the City of Orange at Orangefield Road (FM 105).

Activity Description:

The City of Orange shall replace storm sewer culverts and shall complete all associated appurtenances. These activities meets the urgent need national objective.

Environmental Assessment: UNDERWAY

Environmental Reviews: None

Activity Attributes: None



Grantee Activity Number: INF_HMID_UN_20-065-140-C594_Orange_PF

Activity Title: Public Facilities

Activity Type:

Rehabilitation/reconstruction of public facilities

Project Number:

0006

Projected Start Date:

09/15/2020

Project Draw Block by HUD:

Not Blocked

Activity Draw Block by HUD:

Not Blocked

Block Drawdown By Grantee:

Not Blocked

National Objective:

Urgent Need: A community development need having a particular urgency because existing conditions pose a serious and immediate

threat to the health and welfare of the community

Activity Status:

Under Way

Project Title:

Local Infrastructure Program

Projected End Date:

01/31/2025

Project Draw Block Date by HUD:

08/18/2024 by Denise Hall

Activity Draw Block Date by HUD:

08/18/2024 by Denise Hall

Total Budget:

Grant Number Total Budget Most Impacted and Distressed Budget

B-17-DM-48-0001 \$ 913,371.89 \$ 913,371.89

B-18-DP-48-0001 \$ 0.00 \$ 0.00

<u>Total:</u> **\$ 913,371.89 \$ 913,371.89**

Other Funds: \$ 0.00

Total: \$ 913,371.89

Benefit Report Type:

Area Benefit (Census)

Ancillary Activities

None

Proposed Beneficiaries Total Low Mod Low/Mod%

of Persons 82405 0.00

Proposed Accomplishments Total

of Elevated Structures

of public facilities 1



LMI%:	37.7

Responsible Organization Organization Proposed Budget

Orange Unknown \$ 913,371.89

Orange County Unknown \$ 913,371.89

Location Description:

Construction shall take place in the City of Orange at Regional Emergency Radio Tower 4103 Meeks Dr. Orange, TX 77632

Activity Description:

The City of Orange shall install foundation, construct a radio tower, relocate tower communications equipment, install cambium microwave, decommission old equipment and complete all associated appurtenances. These activities meets the urgent need national objective.

Environmental Assessment: UNDERWAY

Environmental Reviews: None

Activity Attributes: None



Grantee Activity Number: INF HMID UN 20-065-141-

C780 LeagueCity F&D

Activity Title: Flood and Drainage

Activity Type:

Rehabilitation/reconstruction of a public improvement

Project Number:

0006

Projected Start Date:

02/24/2021

Project Draw Block by HUD:

Not Blocked

Activity Draw Block by HUD:

Not Blocked

Block Drawdown By Grantee:

Not Blocked

National Objective:

Urgent Need: A community development need having a particular urgency because existing conditions pose a serious and immediate

threat to the health and welfare of the community

Activity Status:

Under Way

Project Title:

Local Infrastructure Program

Projected End Date:

02/28/2024

Project Draw Block Date by HUD:

08/18/2024 by Denise Hall

Activity Draw Block Date by HUD:

08/18/2024 by Denise Hall

Total Budget:

Grant Number Total Budget Most Impacted and Distressed Budget

B-17-DM-48-0001 \$ 6,807,796.00 \$ 6,807,796.00

B-18-DP-48-0001 \$ 0.00 \$ 0.00

<u>Total:</u> \$ 6,807,796.00 \$ 6,807,796.00

Other Funds: \$ 0.00

Total: \$ 6,807,796.00

Benefit Report Type:

Area Benefit (Census)

Ancillary Activities

None

Proposed Beneficiaries Total Low Mod Low/Mod%

of Persons 18767 0.00

Proposed Accomplishments Total



# of Section 3 Labor Hours	1	
# of Total Labor Hours	1	
# of Elevated Structures		
Activity funds eligible for DREF (Ike Only)		
# of cable feet of public utility		
# of Linear miles of Public Improvement		
# of Linear feet of Public Improvement	3360	
LMI%:		27
B-111701		

Responsible OrganizationOrganization TypeProposed BudgetLeague CityUnknown\$ 6,807,796.00

Location Description:

Construction shall take place in the City of League City at the North League City Drainage Improvements and Oaks of Clear Creek Detention Ponds.

Activity Description:

The City of League City shall install new storm sewer pipe; replace storm sewer culverts; regrade roadside ditches; install outfall ditches; provide fill and embankment work, topsoil, and associated pavement repair; sidewalk and manholes improvements; create detention ponds; and complete associated appurtenances. These activities meets the urgent need national objective.

Environmental Assessment: UNDERWAY

Environmental Reviews: None

Activity Attributes

Subject to Section 3 Requirements: Yes



Grantee Activity Number: INF HMID UN 20-065-143-

C811 PortAransas F&D

Activity Title: Flood and Drainage

Activity Type:

Rehabilitation/reconstruction of a public improvement

Project Number:

0006

Projected Start Date:

02/01/2021

Project Draw Block by HUD:

Not Blocked

Activity Draw Block by HUD:

Not Blocked

Block Drawdown By Grantee:

Not Blocked

National Objective:

Urgent Need: A community development need having a particular urgency because existing conditions pose a serious and immediate

threat to the health and welfare of the community

Activity Status:

Under Way

Project Title:

Local Infrastructure Program

Projected End Date:

03/31/2024

Project Draw Block Date by HUD:

08/18/2024 by Denise Hall

Activity Draw Block Date by HUD:

08/18/2024 by Denise Hall

Total Budget:

Grant Number Total Budget Most Impacted and Distressed Budget

B-17-DM-48-0001 \$ 4,930,189.98 \$ 4,930,189.98

B-18-DP-48-0001 \$ 0.00 \$ 0.00

\$4,930,189.98 \$ 4,930,189.98 Total:

Other Funds: \$ 0.00

Total: \$ 4,930,189.98

Benefit Report Type:

Area Benefit (Census)

Ancillary Activities

None

Proposed Beneficiaries Total Mod Low Low/Mod%

of Persons 3770 0.00

Proposed Accomplishments Total # of Targeted Section 3 Labor Hours 1



LMI%:		43.40
# of Linear feet of Public Improvement	5611	
# of Linear miles of Public Improvement		
# of cable feet of public utility		
Activity funds eligible for DREF (Ike Only)		
# of Elevated Structures		
# of Total Labor Hours	1	
# of Section 3 Labor Hours	1	

Responsible OrganizationOrganization TypeProposed BudgetPort AransasUnknown\$ 4,930,189.98

Location Description:

Construction shall take place in the City of Port Aransas at the Port Aransas Drainage System Improvements Site 1 - 5.

Activity Description:

The City of Port Aransas shall install new storm sewer pipe; replace storm sewer culverts; regrade roadside ditches; install outfall ditches; and complete all associated appurtenances. These activities meets the urgent need national objective.

Environmental Assessment: UNDERWAY

Environmental Reviews: None

Activity Attributes

Subject to Section 3 Requirements: Yes



Grantee Activity Number: INF HMID UN 20-065-145-

C857 HardinCounty PF

Activity Title: Public Facilities

Activity Type:

Rehabilitation/reconstruction of public facilities

Project Number:

0006

Projected Start Date:

02/26/2021

Project Draw Block by HUD:

Not Blocked

Activity Draw Block by HUD:

Not Blocked

Block Drawdown By Grantee:

Not Blocked

National Objective:

Urgent Need: A community development need having a particular urgency because existing conditions pose a serious and immediate

threat to the health and welfare of the community

Activity Status:

Under Way

Project Title:

Local Infrastructure Program

Projected End Date:

05/31/2024

Project Draw Block Date by HUD:

08/18/2024 by Denise Hall

Activity Draw Block Date by HUD:

08/18/2024 by Denise Hall

Total Budget:

Grant Number Total Budget Most Impacted and Distressed Budget

B-17-DM-48-0001 \$ 341,320.20 \$ 341,320.20

B-18-DP-48-0001 \$ 0.00 \$ 0.00

\$ 341,320.20 \$ 341,320.20 Total:

Other Funds: \$ 0.00

Total: \$ 341,320.20

Benefit Report Type:

Area Benefit (Census)

Ancillary Activities

None

Proposed Beneficiaries Total Mod Low Low/Mod%

of Persons 62610 0.00

Proposed Accomplishments Total 1



LMI%:	28.86
# of public facilities	81
# of Non-business Organizations benefitting	
# of Elevated Structures	
# of Total Labor Hours	1
# of Section 3 Labor Hours	1

Responsible OrganizationOrganization TypeProposed BudgetHardin, County ofLocal Government\$ 341,320.20

Location Description:

Improvements will take place in Hardin County at Silsbee Fire Department and Urgent Need Radios in Kountze.

Activity Description:

Hardin County shall purchase a high clearance fire truck and truck mounted radios. Subrecipient shall construct a free-standing radio tower and install equipment and shall complete all associated appurtenances. These activities will meet the urgent need national objectives.

Environmental Assessment: UNDERWAY

Environmental Reviews: None

Activity Attributes

Subject to Section 3 Requirements: Yes



Grantee Activity Number: INF_HMID_UN_20-065-147-C902_BevilOaks_SI

Activity Title: Street Improvements

Activity Type:

Construction/reconstruction of streets

Project Number:

0006

Projected Start Date:

03/26/2021

Project Draw Block by HUD:

Not Blocked

Activity Draw Block by HUD:

Not Blocked

Block Drawdown By Grantee:

Not Blocked

National Objective:

Urgent Need: A community development need having a particular urgency because existing conditions pose a serious and immediate

threat to the health and welfare of the community

Activity Status:

Under Way

Project Title:

Local Infrastructure Program

Projected End Date:

06/30/2024

Project Draw Block Date by HUD:

08/18/2024 by Denise Hall

Activity Draw Block Date by HUD:

08/18/2024 by Denise Hall

Total Budget:

Grant Number Total Budget Most Impacted and Distressed Budget

B-17-DM-48-0001 \$ 2,000,000.00 \$ 2,000,000.00

B-18-DP-48-0001 \$ 0.00 \$ 0.00

Total: \$2,000,000.00 \$2,000,000.00

Other Funds: \$ 0.00

Total: \$ 2,000,000.00

Benefit Report Type:

Area Benefit (Census)

Ancillary Activities

None

Proposed Beneficiaries Total Low Mod Low/Mod%

of Persons 1411 0.00

Proposed Accomplishments Total

of Targeted Section 3 Labor Hours

of Section 3 Labor Hours 1



of Total Labor Hours 1

Activity funds eligible for DREF (Ike Only)

of Linear miles of Public Improvement

of Linear feet of Public Improvement 66732

LMI%: 18.4

Proposed budgets for organizations carrying out Activity:

Responsible Organization Organization Type Proposed Budget

Bevil Oaks Local Government \$2,000,000.00

Location Description:

Construction shall take place in the City of Bevil Oaks at Alaskan Drive, Black Gum Ave, Capitol Drive, Carroll Lane, Craig Lane, Davida Drive, Inwood Drive, Leaning Oaks Dr., Moss Hill Drive, Natchez Drive, North Riverbend, River Road, River Oaks Blvd., Riverbend Drive, Rolling Hills Dr., Saddlewood, Shipley Drive, Sweetgum Drive, Thousand Oaks Dr., Village Lane, Wayside Drive, Yellowstone Drive and Chimney Rock Dr.

Activity Description:

The City of Bevil Oaks shall repair and reconstruct the driving surface, sub-grade, and road base by milling, reshaping, add limestone base, applying asphalt, prime coat and two course chip seal with incidental repairs to roadside ditches and shall complete all associated appurtenances. These activities will meet the urgent need national objective.

Environmental Assessment: UNDERWAY

Environmental Reviews: None

Activity Attributes

Subject to Section 3 Requirements: Yes



Grantee Activity Number: INF HMID UN 20-065-148-

C903 RoseHillAcres SI

Activity Title: Street Improvements

Activity Type:

Construction/reconstruction of streets

Project Number:

0006

Projected Start Date:

03/31/2021

Project Draw Block by HUD:

Not Blocked

Activity Draw Block by HUD:

Not Blocked

Block Drawdown By Grantee:

Not Blocked

National Objective:

Urgent Need: A community development need having a particular urgency because existing conditions pose a serious and immediate

threat to the health and welfare of the community

Activity Status:

Under Way

Project Title:

Local Infrastructure Program

Projected End Date:

06/30/2024

Project Draw Block Date by HUD:

08/18/2024 by Denise Hall

Activity Draw Block Date by HUD:

08/18/2024 by Denise Hall

Total Budget:

Grant Number Total Budget Most Impacted and Distressed Budget

\$ 2,000,000.00 B-17-DM-48-0001 \$ 2,000,000.00

B-18-DP-48-0001 \$ 0.00 \$ 0.00

\$ 2,000,000.00 \$ 2,000,000.00 Total:

Other Funds: \$ 0.00

Total: \$ 2,000,000.00

Benefit Report Type:

Area Benefit (Census)

Ancillary Activities

None

Proposed Beneficiaries Total Mod Low Low/Mod%

of Persons 153 0.00

Proposed Accomplishments Total 1



# of Section 3 Labor Hours	1
# of Total Labor Hours	1
Activity funds eligible for DREF (Ike Only)	
# of Linear miles of Public Improvement	
# of Linear feet of Public Improvement	15502

Responsible OrganizationOrganization TypeProposed BudgetRose Hill Acres, City ofLocal Government\$ 2,000,000.00

Location Description:

LMI%:

Construction shall take place in the City of Rose Hill Acres at Jordan Road, Dorothy Drive, Masterson Drive, Edna Drive, Lena Drive, Ridge Road, Cunningham Ave., Neel Avenue, Bayou Drive, Oakcrest Street, Pine Avenue, Morris Drive (West), and Morris Drive (East).

Activity Description:

Activity Supporting Documents:

The City of Rose Hill Acres shall rehabilitate existing road sections by reworking the existing roadway base, including stabilization, installation of additional compacted base, and application of HMAC surfacing, including driveway and street turnouts; regradingroadside drainage; and replacingdriveway culvers and some culvert crossings and shall complete all associated appurtenances. These activities will meet the urgent need national objective.

Environmental Assessment:	UNDERWAY
Environmental Reviews:	None
Activity Attributes Subject to Section 3 Requirements:	Yes



None

33.99

Grantee Activity Number: INF HMID UN 20-065-149-

C905 Nederland F&D

Activity Title: Flood and Drainage

Activity Type:

Rehabilitation/reconstruction of a public improvement

Project Number:

0006

Projected Start Date:

03/26/2021

Project Draw Block by HUD:

Not Blocked

Activity Draw Block by HUD:

Not Blocked

Block Drawdown By Grantee:

Not Blocked

National Objective:

Urgent Need: A community development need having a particular urgency because existing conditions pose a serious and immediate

threat to the health and welfare of the community

Activity Status:

Under Way

Project Title:

Local Infrastructure Program

Projected End Date:

06/30/2024

Project Draw Block Date by HUD:

08/18/2024 by Denise Hall

Activity Draw Block Date by HUD:

08/18/2024 by Denise Hall

Total Budget:

Grant Number Total Budget Most Impacted and Distressed Budget

B-17-DM-48-0001 \$ 4,259,659.00 \$ 4,259,659.00

B-18-DP-48-0001 \$ 0.00 \$ 0.00

\$ 4,259,659.00 \$ 4,259,659.00 Total:

Other Funds: \$ 0.00

Total: \$ 4,259,659.00

Benefit Report Type:

Area Benefit (Census)

Ancillary Activities

None

Proposed Beneficiaries Total Mod Low Low/Mod%

of Persons 2065 0.00

Proposed Accomplishments Total



# of Section 3 Labor Hours	1
# of Total Labor Hours	1
# of Elevated Structures	
Activity funds eligible for DREF (Ike Only)	
# of cable feet of public utility	
# of Linear miles of Public Improvement	
# of Linear feet of Public Improvement	7817

ı	_MI%:	27.85

Responsible OrganizationOrganization TypeProposed BudgetNederland, City ofLocal Government\$ 4,259,659.00

Location Description:

Construction shall take place in the City of Nederland at the Hill Terrace/Hilldale Site 1 -2 and Nederland Site 1 - 5.

Activity Description:

The City of Nederland shall replace storm sewer culverts, regrade roadside ditches, install outfall ditches with associated pavement repair, and complete associated appurtenances. These activities meets the urgent need national objective.

Environmental Assessment: UNDERWAY

Environmental Reviews: None

Activity Attributes

Subject to Section 3 Requirements: Yes



Grantee Activity Number: INF_HMID_UN_20-065-150-

C911 OrangeCounty F&D

Activity Title: Flood and Drainage Facilities

Activity Type:

Rehabilitation/reconstruction of a public improvement

Project Number:

0006

Projected Start Date:

03/26/2021

Project Draw Block by HUD:

Not Blocked

Activity Draw Block by HUD:

Not Blocked

Block Drawdown By Grantee:

Not Blocked

National Objective:

Urgent Need: A community development need having a particular urgency because existing conditions pose a serious and immediate

threat to the health and welfare of the community

Activity Status:

Under Way

Project Title:

Local Infrastructure Program

Projected End Date:

06/30/2024

Project Draw Block Date by HUD:

08/18/2024 by Denise Hall

Activity Draw Block Date by HUD:

08/18/2024 by Denise Hall

Total Budget:

Grant Number Total Budget Most Impacted and Distressed Budget

B-17-DM-48-0001 \$ 10,934,201.04 \$ 10,934,201.04

B-18-DP-48-0001 \$ 0.00 \$ 0.00

Total: \$10,934,201.04 \$10,934,201.04

Other Funds: \$ 0.00

Total: \$ 10,934,201.04

Benefit Report Type:

Area Benefit (Census)

Ancillary Activities

None

Proposed Beneficiaries Total Low Mod Low/Mod%

of Persons 27825 0.00

Proposed Accomplishments Total



# of Section 3 Labor Hours	1
# of Total Labor Hours	1
# of Elevated Structures	
Activity funds eligible for DREF (Ike Only)	
# of cable feet of public utility	
# of Linear miles of Public Improvement	

LMI%: 31.89

150189

Proposed budgets for organizations carrying out Activity:

Responsible OrganizationOrganization TypeProposed BudgetOrange, County ofLocal Government\$ 10,934,201.04

Location Description:

of Linear feet of Public Improvement

Construction shall take place in Orange County at Saxon Circle, Dixie Drive, Linscomb Road, S. Teal Road, N. Teal Road, N. Bilbo Road, N. Linscomb Road, Stallion Road, Rebel Road, Earsel Lane, Honeybee Lane, Linscomb ¿South¿ Road, Tulane Road, Granger Lane, JB Arrington Road, Duncanwoods Lane, Cajun Way, Lawn Oak Drive and Simmons TCC.

Activity Description:

Orange County shall replace storm sewer culverts, regrade roadside ditches, install outfall ditches with associated pavement repair, and complete associated appurtenances. These activities meets the urgent need national objective.

Environmental Assessment: UNDERWAY

Environmental Reviews: None

Activity Attributes

Subject to Section 3 Requirements: Yes



Grantee Activity Number: INF_HMID_UN_20-065-151-

C916_TaylorLanding_SI

Activity Title: Street Improvements

Activity Type:

Construction/reconstruction of streets

Project Number:

0006

Projected Start Date:

03/30/2021

Project Draw Block by HUD:

Not Blocked

Activity Draw Block by HUD:

Not Blocked

Block Drawdown By Grantee:

Not Blocked

National Objective:

Urgent Need: A community development need having a particular urgency because existing conditions pose a serious and immediate

threat to the health and welfare of the community

Activity Status:

Under Way

Project Title:

Local Infrastructure Program

Projected End Date:

06/30/2024

Project Draw Block Date by HUD:

08/18/2024 by Denise Hall

Activity Draw Block Date by HUD:

08/18/2024 by Denise Hall

Total Budget:

Grant Number Total Budget Most Impacted and Distressed Budget

B-17-DM-48-0001 \$ 1,173,343.00 \$ 1,173,343.00

B-18-DP-48-0001 \$ 0.00 \$ 0.00

<u>Total:</u> **\$ 1,173,343.00 \$ 1,173,343.00**

Other Funds: \$ 0.00

Total: \$ 1,173,343.00

Benefit Report Type:

Area Benefit (Census)

Ancillary Activities

None

Proposed Beneficiaries Total Low Mod Low/Mod%

of Persons 255 0.00

Proposed Accomplishments Total



# of Section 3 Labor Hours	1
# of Total Labor Hours	1
Activity funds eligible for DREF (Ike Only)	
# of Linear miles of Public Improvement	

7620

Proposed budgets for organizations carrying out Activity:

Responsible OrganizationOrganization TypeProposed BudgetTaylor LandingUnknown\$ 0.00Taylor Landing, City ofLocal Government\$ 1,173,343.00

Location Description:

of Linear feet of Public Improvement

Construction shall take place in the City of Taylor Landing at Country Club Road.

Activity Description:

The City of Taylor Landing shall repair and reconstruct the driving surface, sub-grade, and road base by milling, applying asphalt, and striping of several streets with incidental repairs to roadside ditches located city-wide and shall complete all associated appurtenances. These activities will meet the urgent need national objective.

Environmental Assessment: UNDERWAY

Environmental Reviews: None

Activity Attributes

Subject to Section 3 Requirements: Yes



Grantee Activity Number: INF HMID UN 20-065-153-

C929 BridgeCity F&D

Activity Title: Flood and Drainage Facilities

Activity Type:

Rehabilitation/reconstruction of a public improvement

Project Number:

0006

Projected Start Date:

07/15/2021

Project Draw Block by HUD:

Not Blocked

Activity Draw Block by HUD:

Not Blocked

Block Drawdown By Grantee:

Not Blocked

National Objective:

Urgent Need: A community development need having a particular urgency because existing conditions pose a serious and immediate

threat to the health and welfare of the community

Activity Status:

Under Way

Project Title:

Local Infrastructure Program

Projected End Date:

07/31/2024

Project Draw Block Date by HUD:

08/18/2024 by Denise Hall

Activity Draw Block Date by HUD:

08/18/2024 by Denise Hall

Total Budget:

Grant Number Total Budget Most Impacted and Distressed Budget

B-17-DM-48-0001 \$ 793,012.50 \$ 793,012.50

B-18-DP-48-0001 \$ 0.00 \$ 0.00

<u>Total:</u> **\$ 793,012.50 \$ 793,012.50**

Other Funds: \$ 0.00

Total: \$ 793,012.50

Benefit Report Type:

Area Benefit (Census)

Ancillary Activities

None

Proposed Beneficiaries Total Low Mod Low/Mod%

1

of Persons 7905 0.00

Proposed Accomplishments Total



# of Section 3 Labor Hours	1
# of Total Labor Hours	1
# of Elevated Structures	
Activity funds eligible for DREF (Ike Only)	
# of cable feet of public utility	
# of Linear miles of Public Improvement	
# of Lincon fact of Dublic Improvement	404547
# of Linear feet of Public Improvement	101547

LMI%:	36.73
-------	-------

Responsible OrganizationOrganization TypeProposed BudgetBridge CityLocal Government\$ 793,012.50

Location Description:

Construction shall take place in the following locations. Hell Ditch, Hell Ditch Tributary 1, Hell Ditch Tributary 2, Hell Ditch Tributary 3, Hell Ditch Outfall, Fernwood Ditch, Fernwood Ditch Tributary 1, Gilmer Street Ditch, Gilmer Street Ditch Tributary 1, Gum Street Ditch, Dobbyn Street Ditch, Remington Drive Ditch, Remington Drive Ditch Tributary 1, Remington Drive Ditch Tributary 2, W. Roundbunch Road Ditch, Charlotte Lane Ditch, Louise Street Ditch, Louise Street Ditch Tributary, Nancy Drive Ditch, Nancy Drive Ditch Tributary 1, Nancy Drive Ditch Tributary 2, Nevils Street Ditch, Austin Avenue Ditch, Austin Avenue Ditch Tributary 1, Center Street Ditch, Sunnyside Drive Ditch, Sunnyside Drive Ditch Tributary 1, Sunnyside Drive Ditch Tributary 2, Clark Street Ditch, Lapointe Street Ditch, and Lapointe Street Ditch Tributary 1.

Activity Description:

Bridge City will conduct water and drainage Infrastructure improvements to facilitate proper stormwater conveyance, reduce the impact of future flooding, and ensure potable water is available in emergency situations. These activities will meet low to moderate income and urgent need national objective.

moderate income and digent need hation	iai objective.
Environmental Assessment:	UNDERWAY

Activity Attributes

Environmental Reviews:

Subject to Section 3 Requirements: Yes

None



Grantee Activity Number: INF_HMID_UN_20-065-153-

C929_BridgeCity_WF

Activity Title: Water Facilities

Activity Type:

Construction/reconstruction of water/sewer lines or systems

Project Number:

0006

Projected Start Date:

07/15/2021

Project Draw Block by HUD:

Not Blocked

Activity Draw Block by HUD:

Not Blocked

Block Drawdown By Grantee:

Not Blocked

National Objective:

Urgent Need: A community development need having a particular urgency because existing conditions pose a serious and immediate

threat to the health and welfare of the community

Activity Status:

Under Way

Project Title:

Local Infrastructure Program

Projected End Date:

07/31/2024

Project Draw Block Date by HUD:

08/18/2024 by Denise Hall

Activity Draw Block Date by HUD:

08/18/2024 by Denise Hall

Total Budget:

Grant Number Total Budget Most Impacted and Distressed Budget

B-17-DM-48-0001 \$ 1,241,170.04 \$ 1,241,170.04

B-18-DP-48-0001 \$ 0.00 \$ 0.00

Total: \$ 1,241,170.04 \$ 1,241,170.04

Other Funds: \$ 0.00

Total: \$ 1,241,170.04

Benefit Report Type:

Area Benefit (Census)

Ancillary Activities

None

Proposed Beneficiaries Total Low Mod Low/Mod%

of Persons 2995 0.00

Proposed Accomplishments Total



LMI%:	32.14
# of public facilities	1
# of Linear feet of Public Improvement	
# of Linear miles of Public Improvement	
Activity funds eligible for DREF (Ike Only)	
# of Total Labor Hours	1
# Of Section 3 Labor Hours	ı

Responsible OrganizationOrganization TypeProposed BudgetBridge CityLocal Government\$ 1,241,170.04

Location Description:

of Cootion 2 Labor Hausa

Construction shall take place in the following locations. Sunnyside Water Well - Sunnyside Dr. and W.Roundbunch Rd. 30.033845, -93.841642.

Activity Description:

Bridge City will conduct water and drainage Infrastructure improvements to facilitate proper stormwater conveyance, reduce the impact of future flooding, and ensure potable water is available in emergency situations. These activities will meet low to moderate income and urgent need national objective.

Environmental Assessment: UNDERWAY

Environmental Reviews: None

Activity Attributes

Subject to Section 3 Requirements: Yes



Grantee Activity Number: INF_HMID_UN_20-065-154-

C933 PineForest F&D

Activity Title: Flood and Drainage

Activity Type:

Rehabilitation/reconstruction of a public improvement

Project Number:

0006

Projected Start Date:

04/09/2021

Project Draw Block by HUD:

Not Blocked

Activity Draw Block by HUD:

Not Blocked

Block Drawdown By Grantee:

Not Blocked

National Objective:

Urgent Need: A community development need having a particular urgency because existing conditions pose a serious and immediate

threat to the health and welfare of the community

Activity Status:

Under Way

Project Title:

Local Infrastructure Program

Projected End Date:

06/30/2024

Project Draw Block Date by HUD:

08/18/2024 by Denise Hall

Activity Draw Block Date by HUD:

08/18/2024 by Denise Hall

Total Budget:

Grant Number Total Budget Most Impacted and Distressed Budget

B-17-DM-48-0001 \$ 2,000,000.00 \$ 2,000,000.00

B-18-DP-48-0001 \$ 0.00 \$ 0.00

<u>Total:</u> **\$2,000,000.00 \$2,000,000.00**

Other Funds: \$ 0.00

Total: \$ 2,000,000.00

Benefit Report Type:

Area Benefit (Census)

Ancillary Activities

None

Proposed Beneficiaries Total Low Mod Low/Mod%

of Persons 605 0.00

Proposed Accomplishments Total



LMI%:		22.07
# of Linear feet of Public Improvement	19550	
# of Linear miles of Public Improvement		
# of cable feet of public utility		
Activity funds eligible for DREF (Ike Only)		
# of Elevated Structures		
# of Total Labor Hours	1	
# of Section 3 Labor Hours	1	

Responsible OrganizationOrganization TypeProposed BudgetPine ForestUnknown\$ 2,000,000.00

Location Description:

Construction shall take place in the City of Pine Forest at the Lakeview Cutoff Road, LeeAnn St. Outfall, Clarence St. Outfall and Sugarmill Rd. Outfall.

Activity Description:

The City of Pine Forest shall provide clearing and grubbing work, channel excavation, replacement of storm sewer culverts, regrading of roadside ditches, installation of concrete lining in specific ditch locations, installation of outfall ditches with associated pavement repair, and related appurtenances. These activities meets the urgent need national objective.

Environmental Assessment: UNDERWAY

Environmental Reviews: None

Activity Attributes

Subject to Section 3 Requirements: Yes



Grantee Activity Number: INF HMID UN ProjectDelivery[H5b] ACQ

Activity Title: Acquisition Project Delivery

Activity Type:

Acquisition - general

Project Number:

0006

Projected Start Date:

05/16/2022

Project Draw Block by HUD:

Not Blocked

Activity Draw Block by HUD:

Not Blocked

Block Drawdown By Grantee:

Not Blocked

National Objective:

Urgent Need: A community development need having a particular urgency because existing conditions pose a serious and immediate

threat to the health and welfare of the community

Activity Status:

Under Way

Project Title:

Local Infrastructure Program

Projected End Date:

01/01/2026

Project Draw Block Date by HUD:

08/18/2024 by Denise Hall

Activity Draw Block Date by HUD:

Total Budget: \$ 0.00

Most Impacted and

Distressed Budget: \$ 0.00 **Other Funds:** \$ 0.00 **Total Funds:** \$ 0.00

Benefit Report Type:

NA

Ancillary Activities

None

Proposed budgets for organizations carrying out Activity:

Texas General Land Office State Agency \$ 0.00

Location Description:

Project delivery costs based on the program, activity type, national objective, and most impacted and distressed designation, will be assessed by the GLO for all applicable subrecipient construction locations.

Activity Description:

GLO project delivery costs in support of the delivery of subrecipient HMID UN acquisition projects.



Environmental Assessment:			
Environmental Reviews:	None		
Activity Attributes:	None		
Activity Supporting Documents	:	None	



Grantee Activity Number: INF_HMID_UN_ProjectDelivery[H5b]_C&D

Activity Title: Clearance and Demolition Project Delivery

Activity Type:

Clearance and Demolition

Project Number:

0006

Projected Start Date:

05/16/2022

Project Draw Block by HUD:

Not Blocked

Activity Draw Block by HUD:

Not Blocked

Block Drawdown By Grantee:

Not Blocked

National Objective:

Urgent Need: A community development need having a particular urgency because existing conditions pose a serious and immediate

threat to the health and welfare of the community

Activity Status:

Under Way

Project Title:

Local Infrastructure Program

Projected End Date:

01/01/2026

Project Draw Block Date by HUD:

08/18/2024 by Denise Hall

Activity Draw Block Date by HUD:

Total Budget: \$ 0.00

Most Impacted and

Distressed Budget: \$ 0.00 **Other Funds:** \$ 0.00 **Total Funds:** \$ 0.00

Benefit Report Type:

NA

Ancillary Activities

None

Proposed budgets for organizations carrying out Activity:

Responsible Organization Organization Type Proposed Budget

Texas General Land Office State Agency \$ 0.00

Location Description:

Project delivery costs based on the program, activity type, national objective, and most impacted and distressed designation, will be assessed by the GLO for all applicable subrecipient construction locations.

Activity Description:

GLO project delivery costs in support of the delivery of subrecipient HMID UN clearance and demolition projects.



Environmental Assessment:			
Environmental Reviews:	None		
Activity Attributes:	None		
Activity Supporting Documents	::	None	



Grantee Activity Number: INF_HMID_UN_ProjectDelivery[H5b]_F&D

Activity Title: Flood and Drainage Project Delivery

Activity Type:

Rehabilitation/reconstruction of a public improvement

Project Number:

0006

Projected Start Date:

05/16/2022

Project Draw Block by HUD:

Not Blocked

Activity Draw Block by HUD:

Not Blocked

Block Drawdown By Grantee:

Not Blocked

National Objective:

Urgent Need: A community development need having a particular urgency because existing conditions pose a serious and immediate

threat to the health and welfare of the community

Activity Status:

Under Way

Project Title:

Local Infrastructure Program

Projected End Date:

01/01/2026

Project Draw Block Date by HUD:

08/18/2024 by Denise Hall

Activity Draw Block Date by HUD:

Total Budget: \$ 0.00

Most Impacted and

Distressed Budget: \$ 0.00 **Other Funds:** \$ 0.00 **Total Funds:** \$ 0.00

Benefit Report Type:

NA

Ancillary Activities

None

Proposed Accomplishments

of Elevated Structures

Total

Proposed budgets for organizations carrying out Activity:

Responsible Organization Organization Proposed Budget

Texas General Land Office State Agency \$ 0.00

Location Description:

Project delivery costs based on the program, activity type, national objective, and most impacted and distressed designation, will be assessed by the GLO for all applicable subrecipient construction locations.

Activity Description:

GLO project delivery costs in support of the delivery of subrecipient HMID UN flood and drainage projects.



Environmental Assessment:			
Environmental Reviews:	None		
Activity Attributes:	None		
Activity Supporting Documents	:	None	



Grantee Activity Number: INF_HMID_UN_ProjectDelivery[H5b]_HI

Activity Title: Housing Incentives Project Delivery

Activity Type:

Housing incentives to encourage resettlement

Project Number:

0006

Projected Start Date:

05/16/2022

Project Draw Block by HUD:

Not Blocked

Activity Draw Block by HUD:

Not Blocked

Block Drawdown By Grantee:

Not Blocked

National Objective:

Urgent Need: A community development need having a particular urgency because existing conditions pose a serious and immediate

threat to the health and welfare of the community

Activity Status:

Under Way

Project Title:

Local Infrastructure Program

Projected End Date:

01/01/2026

Project Draw Block Date by HUD:

08/18/2024 by Denise Hall

Activity Draw Block Date by HUD:

Total Budget: \$ 0.00

Most Impacted and

Distressed Budget: \$ 0.00 **Other Funds:** \$ 0.00 **Total Funds:** \$ 0.00

Benefit Report Type:

NA

Ancillary Activities

None

Proposed budgets for organizations carrying out Activity:

Responsible Organization Organization Type Proposed Budget

Texas General Land Office State Agency \$ 0.00

Location Description:

Project delivery costs based on the program, activity type, national objective, and most impacted and distressed designation, will be assessed by the GLO for all applicable subrecipient construction locations.

Activity Description:

GLO project delivery costs in support of the delivery of subrecipient HMID UN housing incentives projects.



Environmental Assessment:			
Environmental Reviews:	None		
Activity Attributes:	None		
Activity Supporting Documents	:	None	



Grantee Activity Number: INF_HMID_UN_ProjectDelivery[H5b]_PF

Activity Title: Public Facilities Project Delivery

Activity Type:

Rehabilitation/reconstruction of public facilities

Project Number:

0006

Projected Start Date:

05/16/2022

Project Draw Block by HUD:

Not Blocked

Activity Draw Block by HUD:

Not Blocked

Block Drawdown By Grantee:

Not Blocked

National Objective:

Urgent Need: A community development need having a particular urgency because existing conditions pose a serious and immediate

threat to the health and welfare of the community

Activity Status:

Under Way

Project Title:

Local Infrastructure Program

Projected End Date:

01/01/2026

Project Draw Block Date by HUD:

08/18/2024 by Denise Hall

Activity Draw Block Date by HUD:

Total Budget: \$ 0.00

Most Impacted and

Distressed Budget: \$ 0.00 **Other Funds:** \$ 0.00 **Total Funds:** \$ 0.00

Benefit Report Type:

NA

Ancillary Activities

None

Proposed Accomplishments

of Elevated Structures

Total

Proposed budgets for organizations carrying out Activity:

Responsible Organization Organization Proposed Budget

Texas General Land Office State Agency \$ 0.00

Location Description:

Project delivery costs based on the program, activity type, national objective, and most impacted and distressed designation, will be assessed by the GLO for all applicable subrecipient construction locations.

Activity Description:

GLO project delivery costs in support of the delivery of subrecipient HMID UN public facilities projects.



Environmental Assessment:			
Environmental Reviews:	None		
Activity Attributes:	None		
Activity Supporting Documents	:	None	



Grantee Activity Number: INF_HMID_UN_ProjectDelivery[H5b]_RA
Activity Title: Relocation Assistance Project Delivery

Activity Type:

Relocation payments and assistance

Project Number:

0006

Projected Start Date:

05/16/2022

Project Draw Block by HUD:

Not Blocked

Activity Draw Block by HUD:

Not Blocked

Block Drawdown By Grantee:

Not Blocked

National Objective:

Urgent Need: A community development need having a particular urgency because existing conditions pose a serious and immediate

threat to the health and welfare of the community

Activity Status:

Under Way

Project Title:

Local Infrastructure Program

Projected End Date:

01/01/2026

Project Draw Block Date by HUD:

08/18/2024 by Denise Hall

Activity Draw Block Date by HUD:

Total Budget: \$ 0.00

Most Impacted and

Distressed Budget: \$ 0.00 **Other Funds:** \$ 0.00 **Total Funds:** \$ 0.00

Benefit Report Type:

NA

Ancillary Activities

None

Proposed budgets for organizations carrying out Activity:

Responsible Organization Organization Type Proposed Budget

Texas General Land Office State Agency \$ 0.00

Location Description:

Project delivery costs based on the program, activity type, national objective, and most impacted and distressed designation, will be assessed by the GLO for all applicable subrecipient construction locations.

Activity Description:

GLO project delivery costs in support of the delivery of subrecipient HMID UN relocation assistance projects.



Environmental Assessment:				
Environmental Reviews:	None			
Activity Attributes:	None			
Activity Supporting Documents	:	None		



Grantee Activity Number: INF_HMID_UN_ProjectDelivery[H5b]_SI

Activity Title: Street Improvements Project Delivery

Activity Type:

Construction/reconstruction of streets

Project Number:

0006

Projected Start Date:

05/16/2022

Project Draw Block by HUD:

Not Blocked

Activity Draw Block by HUD:

Not Blocked

Block Drawdown By Grantee:

Not Blocked

National Objective:

Urgent Need: A community development need having a particular urgency because existing conditions pose a serious and immediate

threat to the health and welfare of the community

Activity Status:

Under Way

Project Title:

Local Infrastructure Program

Projected End Date:

01/01/2026

Project Draw Block Date by HUD:

08/18/2024 by Denise Hall

Activity Draw Block Date by HUD:

Total Budget: \$ 0.00

Most Impacted and

Distressed Budget: \$ 0.00 **Other Funds:** \$ 0.00 **Total Funds:** \$ 0.00

Benefit Report Type:

NA

Ancillary Activities

None

Proposed budgets for organizations carrying out Activity:

Responsible Organization Organization Type Proposed Budget

Texas General Land Office State Agency \$ 0.00

Location Description:

Project delivery costs based on the program, activity type, national objective, and most impacted and distressed designation, will be assessed by the GLO for all applicable subrecipient construction locations.

Activity Description:

GLO project delivery costs in support of the delivery of subrecipient HMID UN street improvement projects.



Environmental Assessment:				
Environmental Reviews:	None			
Activity Attributes:	None			
Activity Supporting Documents	:	None		



Grantee Activity Number: INF_HMID_UN_ProjectDelivery[H5b]_WSF

Activity Title: Water/Sewer Facilities Project Delivery

Activity Type:

Construction/reconstruction of water/sewer lines or systems

Project Number:

0006

Projected Start Date:

05/16/2022

Project Draw Block by HUD:

Not Blocked

Activity Draw Block by HUD:

Not Blocked

Block Drawdown By Grantee:

Not Blocked

National Objective:

Urgent Need: A community development need having a particular urgency because existing conditions pose a serious and immediate

threat to the health and welfare of the community

Activity Status:

Under Way

Project Title:

Local Infrastructure Program

Projected End Date:

01/01/2026

Project Draw Block Date by HUD:

08/18/2024 by Denise Hall

Activity Draw Block Date by HUD:

Total Budget: \$ 0.00

Most Impacted and

Distressed Budget: \$ 0.00 **Other Funds:** \$ 0.00 **Total Funds:** \$ 0.00

Benefit Report Type:

NA

Ancillary Activities

None

Proposed budgets for organizations carrying out Activity:

Responsible Organization Organization Type Proposed Budget

Texas General Land Office State Agency \$ 0.00

Location Description:

Project delivery costs based on the program, activity type, national objective, and most impacted and distressed designation, will be assessed by the GLO for all applicable subrecipient construction locations.

Activity Description:

GLO project delivery costs in support of the delivery of subrecipient HMID UN water/sewer facilities projects.



Environmental Assessment:				
Environmental Reviews:	None			
Activity Attributes:	None			
Activity Supporting Documents	:	None		



Grantee Activity Number: INF_SMID_LMI_20-065-002-B964_Moulton

Activity Title: Flood and Drainage Facilities

Activity Type:

Rehabilitation/reconstruction of a public improvement

Project Number:

0006

Projected Start Date:

11/06/2019

Project Draw Block by HUD:

Not Blocked

Activity Draw Block by HUD:

Not Blocked

Block Drawdown By Grantee:

Not Blocked

National Objective:

Low/Mod: Benefit to low- and moderate-income persons/families

Activity Status:

Under Way

Project Title:

Local Infrastructure Program

Projected End Date:

10/31/2022

Project Draw Block Date by HUD:

08/18/2024 by Denise Hall

Activity Draw Block Date by HUD:

08/18/2024 by Denise Hall

Total Budget:

Grant Number Total Budget Most Impacted and Distressed Budget

B-17-DM-48-0001 \$ 263,295.00 \$ 0.00 B-18-DP-48-0001 \$ 0.00 \$ 0.00

<u>Total:</u> **\$ 263,295.00 \$ 0.00**

Other Funds: \$ 0.00

Total: \$ 263,295.00

Benefit Report Type:

Area Benefit (Census)

Ancillary Activities

None

Proposed Beneficiaries Total Low Mod Low/Mod%

of Persons 869 453 52.13

Proposed Accomplishments Total

of Elevated Structures

of Linear feet of Public Improvement 950

LMI%: 43.69



Responsible Organization

Organization Type

Proposed Budget

Moulton, City of

Local Government

\$ 263,295.00

Location Description:

Construction shall take place in the City of Moulton on Cockrill Street.

Activity Description:

The City of Moulton shall install concrete lining on existing bar ditches, add new culverts along the roadway and driveway intersections, add a surface course pavement topping on Cockrill Street to restore the street to pre-construction condition, and complete associated appurtenances. These activities will meet low to moderate income national objective.

Environmental Assessment: UNDERWAY

Environmental Reviews: None

Activity Attributes: None



Grantee Activity Number: INF_SMID_LMI_20-065-011-C032_EagleLake

Activity Title: Sewer Facilities

Activity Type:

Construction/reconstruction of water/sewer lines or systems

Project Number:

0006

Projected Start Date:

12/02/2019

Project Draw Block by HUD:

Not Blocked

Activity Draw Block by HUD:

Not Blocked

Block Drawdown By Grantee:

Not Blocked

National Objective:

Low/Mod: Benefit to low- and moderate-income persons/families

Activity Status:

Under Way

Project Title:

Local Infrastructure Program

Projected End Date:

11/30/2022

Project Draw Block Date by HUD:

08/18/2024 by Denise Hall

Activity Draw Block Date by HUD:

08/18/2024 by Denise Hall

Total Budget:

Grant Number Total Budget Most Impacted and Distressed Budget

B-17-DM-48-0001 \$ 220,089.00 \$ 0.00
B-18-DP-48-0001 \$ 0.00 \$ 0.00

Total: \$ 220,089.00 \$ 0.00

Other Funds: \$ 0.00

Total: \$ 220,089.00

Benefit Report Type:

Area Benefit (Census)

Ancillary Activities

None

Proposed Beneficiaries Total Low Mod Low/Mod%

of Persons 3610 1965 54.43

Proposed Accomplishments

of public facilities

38

LMI%: 44.02



Responsible Organization

Organization Type

Proposed Budget

Eagle Lake, City of

Local Government

\$ 220,089.00

Location Description:

Construction shall take place in the City of Eagle Lake at Site 1 - Approximately 200 feet SE from the corner of W. Main Street and Austin Road, Site 2 - Approximately 435 feet SE from the corner of W. Main Street and Austin Road, Site 3 - Approximately 590 feet SE from the corner of W. Main Street and Austin Road, Site 4 - Approximately 115 feet SW of W.A. Street, between 509 W.A. Street and 511 W.A. Street, Site 5 - Approximately 150 feet WSW of the corner of W.A. Street and Hubbards Ferry Road, Site 6 - At the end of 415 W.A. Street, Site 7 - At the end of 315 W.A. Street, Site 8 - This site is within the Eagle Lake Golf Course, Site 9 - This site is within the Eagle Lake Golf Course, Site 11 - This site is within the Eagle Lake Golf Course, Site 12 - This site is within the Eagle Lake Golf Course, Site 13 - This site is within the Eagle

Lake Golf Course, Site 14 - Corner of Golf Course Road and Boothe Drive, Site 15 - At the end of 600 Partridge Lane, Site 16 - 601 S. McCarty Avenue, Site 17 - Approximately 250 feet SE of the Golf Course Road and S. McCarty Avenue intersection, Site 18 - This site is by Eagle Lake Park on an unnamed street, Site 19 - This site is by Eagle Lake Park on an unnamed street, Site 20 - This site is by Eagle Lake Park by an unnamed street, Site 21 - This site is by Eagle Lake Park by an unnamed street, Site 22 - This site is approximately 75 feet NW of the intersection of S. Lake Avenue and E.D. Street, Site 23 - Intersection of S. Lake Avenue and E.D. Street, Site 24 - Corner of 1st Street and E.C. Street, Site 25 - Approximately 40 feet WSW of where S. Lake Avenue ends, Site 26 - Approximately 90 feet SSW of where S. Lake Avenue ends, Site 27 - Approximately 100 feet South of where S. Lake Avenue ends, Site 28 - Approximately 175 feet SSW of where S. Lake Avenue ends, Site 29 - Corner of 1st Street and E.D. Street, Site 30 - Located at the dead end of 1st Street, Site 31 - Corner of 2nd Street and E.D. Street, Site 32 - Approximately 35 feet WSW of where 2nd Street dead-ends, Site 33 - Approximately 40 feet north of the 3rd Street and E.D. Street intersection, Site 34 - Approximately 35 feet WNW of the 3rd Street and E.D. Street intersection, Site 35 - Approximately 65 feet NNW of 7th Street.

Activity Description:

The City of Eagle Lake shall rehabilitate or replace brick manholes to include cover, frame, chimney, and barrel rehabilitation and complete associated appurtenances through reconstruction techniques that shall depend on the severity of the damage. In addition, improvements may include raising manhole rim elevation, installing stormwater-exclusion devices, and completing associated appurtenances. These activities will meet low to moderate income national objective.

associated apparterial terms and	
Environmental Assessment	: UNDERWAY
Environmental Reviews:	None
Activity Attributes:	None
Activity Supporting Documents:	None



Grantee Activity Number: INF_SMID_LMI_20-065-012-C039_Goliad

Activity Title: Street Improvements

Activity Type:

Construction/reconstruction of streets

Project Number:

0006

Projected Start Date:

11/04/2019

Project Draw Block by HUD:

Not Blocked

Activity Draw Block by HUD:

Not Blocked

Block Drawdown By Grantee:

Not Blocked

National Objective:

Low/Mod: Benefit to low- and moderate-income persons/families

Activity Status:

Under Way

Project Title:

Local Infrastructure Program

Projected End Date:

10/31/2022

Project Draw Block Date by HUD:

08/18/2024 by Denise Hall

Activity Draw Block Date by HUD:

08/18/2024 by Denise Hall

Total Budget:

Grant Number Total Budget Most Impacted and Distressed Budget

B-17-DM-48-0001 \$ 477,108.00 \$ 0.00 B-18-DP-48-0001 \$ 0.00 \$ 0.00

<u>Total:</u> **\$ 477,108.00 \$ 0.00**

Other Funds: \$ 0.00

Total: \$ 477,108.00

Benefit Report Type:

Area Benefit (Census)

Ancillary Activities

None

Proposed Beneficiaries Total Low Mod Low/Mod%

of Persons 52 30 57.69

Proposed AccomplishmentsTotal# of Linear feet of Public Improvement1630

LMI%: 65.64



Responsible Organization

Organization Type

Proposed Budget

Goliad, City Of

Local Government

\$ 477,108.00

Location Description:

Construction shall take place in the City of Goliad at East Franklin Street and South Duvall Street.

Activity Description:

The City of Goliad shall reconstruct the driving surface, sub-grade, and road base by excavating, salvaging, and reclaiming materials and applying concrete stabilizer, base materials, HMAC, and seal coating along East Franklin Street and South Duvall Street; excavate, regrade, and reshape adjacent drainage channel improvements and driveway approaches along South Franklin and Duvall Streets; reconstruct adjacent RCP drainage culverts; install concrete headwall, safety end treatment, and guard fencing on water crossing; and complete associated appurtenances. These activities will meet low to moderate income national objective.

national objective.	implete associated apparterialises. This is activities that the measure income
Environmental Assessment:	UNDERWAY
Environmental Reviews:	None
Activity Attributes:	lone
Activity Supporting Documents:	None



Grantee Activity Number: INF_SMID_LMI_20-065-015-C054_NewWaverly

Activity Title: Flood and Drainage Facilities

Activity Type:

Rehabilitation/reconstruction of a public improvement

Project Number:

0006

Projected Start Date:

12/08/2019

Project Draw Block by HUD:

Not Blocked

Activity Draw Block by HUD:

Not Blocked

Block Drawdown By Grantee:

Not Blocked

National Objective:

Low/Mod: Benefit to low- and moderate-income persons/families

Activity Status:

Under Way

Project Title:

Local Infrastructure Program

Projected End Date:

05/31/2023

Project Draw Block Date by HUD:

08/18/2024 by Denise Hall

Activity Draw Block Date by HUD:

08/18/2024 by Denise Hall

Total Budget:

Grant Number Total Budget Most Impacted and Distressed Budget

B-17-DM-48-0001 \$ 170,908.00 \$ 0.00 B-18-DP-48-0001 \$ 0.00 \$ 0.00

<u>Total:</u> **\$ 170,908.00 \$ 0.00**

Other Funds: \$ 0.00

Total: \$ 170,908.00

Benefit Report Type:

Area Benefit (Census)

Ancillary Activities

None

Proposed Beneficiaries Total Low Mod Low/Mod%

of Persons 1335 875 65.54

Proposed Accomplishments Total

of Elevated Structures

of Linear feet of Public Improvement 1750

LMI%: 35.51



None

Responsible OrganizationOrganization TypeProposed BudgetNew WaverlyUnknown\$ 170,908.00

Location Description:

Construction shall take place in the City of New Waverly at Longstreet Road and North East of Longstreet Road.

Activity Description:

Environmental Reviews:

The City of New Waverly shall replace storm sewer culverts, regrade roadside ditches, install outfall ditches with associated pavement repair, and complete associated appurtenances. These activities will meet low to moderate income national objective.

Environmental Assessment: UNDERWAY

Activity Attributes: None



Grantee Activity Number: INF SMID LMI 20-065-016-

C056 BeeCounty SF

Activity Title: Sewer Facilities

Activity Type:

Construction/reconstruction of water/sewer lines or systems

Project Number:

0006

Projected Start Date:

12/10/2019

Project Draw Block by HUD:

Not Blocked

Activity Draw Block by HUD:

Not Blocked

Block Drawdown By Grantee:

Not Blocked

National Objective:

Low/Mod: Benefit to low- and moderate-income persons/families

Activity Status:

Under Way

Project Title:

Local Infrastructure Program

Projected End Date:

02/28/2024

Project Draw Block Date by HUD:

08/18/2024 by Denise Hall

Activity Draw Block Date by HUD:

08/18/2024 by Denise Hall

Total Budget:

Grant Number Most Impacted and Distressed Budget Total Budget

B-17-DM-48-0001 \$ 61,664.63 \$ 0.00 B-18-DP-48-0001 \$ 0.00 \$ 0.00 Total: \$ 61,664.63 \$ 0.00

Other Funds: \$ 0.00

Total: \$ 61,664.63

Benefit Report Type:

Area Benefit (Census)

Ancillary Activities

None

Proposed Beneficiaries Total Mod Low Low/Mod% 52.45

Total

of Persons 469 246

Proposed Accomplishments

of Targeted Section 3 Labor Hours

of Section 3 Labor Hours



of Total Labor Hours

Activity funds eligible for DREF (Ike Only)

of Linear miles of Public Improvement

of Linear feet of Public Improvement

of public facilities

1

LMI%:	35.43

Proposed budgets for organizations carrying out Activity:

Responsible OrganizationOrganization TypeProposed BudgetBee, County ofLocal Government\$ 61,664.63

Location Description:

Construction shall take place at the Pettus MUD Wastewater Treatment Plant and Lift Station.

Activity Description:

Bee County shall install a new 80 KW generator with a manual transfer switch and disconnect panel, including installation of concrete padding and electrical installation of generator and transfer switch, and complete associated appurtenances. Bee County shall also install a switch and direct burial cable to tie into the Lift Station, including trenching and complete associated appurtenances.

Environmental Assessment: UNDERWAY

Environmental Reviews: None

Activity Attributes: None



Grantee Activity Number: INF_SMID_LMI_20-065-016-

C056_BeeCounty_WF

Activity Title: Water Facilities

Activity Type:

Construction/reconstruction of water/sewer lines or systems

Project Number:

0006

Projected Start Date:

12/10/2019

Project Draw Block by HUD:

Not Blocked

Activity Draw Block by HUD:

Not Blocked

Block Drawdown By Grantee:

Not Blocked

National Objective:

Low/Mod: Benefit to low- and moderate-income persons/families

Activity Status:

Under Way

Project Title:

Local Infrastructure Program

Projected End Date:

02/28/2024

Project Draw Block Date by HUD:

08/18/2024 by Denise Hall

Activity Draw Block Date by HUD:

08/18/2024 by Denise Hall

Total Budget:

Grant Number Total Budget Most Impacted and Distressed Budget

B-17-DM-48-0001 \$ 39,875.37 \$ 0.00
B-18-DP-48-0001 \$ 0.00 \$ 0.00

Total: \$ 39,875.37 \$ 0.00

Other Funds: \$ 0.00

Total: \$ 39,875.37

Benefit Report Type:

Area Benefit (Census)

Ancillary Activities

None

Proposed BeneficiariesTotalLowModLow/Mod%# of Persons46924652.45

Proposed Accomplishments

of public facilities

1

LMI%: 35.43



Responsible Organization Type Proposed Budget

Bee, County of Local Government \$39,875.37

Location Description:

Construction shall take place in Bee County at the Pettus MUD Water Treatment Plant.

Activity Description:

Bee County shall install new 60 KW generator including installation of concrete padding and electrical installation of generator and all other associated appurtenances. These activities will meet low to moderate income national objective.

Environmental Assessment: UNDERWAY

Environmental Reviews: None

Activity Attributes: None



Grantee Activity Number: INF_SMID_LMI_20-065-019-C065_PrairieView

Activity Title: Sewer Facilities

Activity Type:

Construction/reconstruction of water/sewer lines or systems

Project Number:

0006

Projected Start Date:

11/14/2019

Project Draw Block by HUD:

Not Blocked

Activity Draw Block by HUD:

Not Blocked

Block Drawdown By Grantee:

Not Blocked

National Objective:

Low/Mod: Benefit to low- and moderate-income persons/families

Activity Status:

Under Way

Project Title:

Local Infrastructure Program

Projected End Date:

04/30/2023

Project Draw Block Date by HUD:

08/18/2024 by Denise Hall

Activity Draw Block Date by HUD:

08/18/2024 by Denise Hall

Total Budget:

Grant Number Total Budget Most Impacted and Distressed Budget

B-17-DM-48-0001 \$ 743,141.00 \$ 0.00 B-18-DP-48-0001 \$ 0.00 \$ 0.00

<u>Total:</u> **\$ 743,141.00 \$ 0.00**

Other Funds: \$ 0.00

Total: \$ 743,141.00

Benefit Report Type:

Area Benefit (Census)

Ancillary Activities

None

Proposed Beneficiaries Total Low Mod Low/Mod%

of Persons 1790 1360 75.98

Proposed AccomplishmentsTotal# of Linear feet of Public Improvement14830# of public facilities31

LMI%: 56.92



Responsible Organization

Organization Type

Proposed Budget

City of Prairie View Local Government \$ 743,141.00

Location Description:

Construction shall take place in the City of Prairie View at Site 1 - Old Houston Hwy from Rosewood Dr. to east, Site 2 - Rosewood Drive from Old Houston Hwy to Blossom Road, Site 3 - East property line from Old Houston Hwy to Blossom Road, Site 4 - Alleyway from Rosewood Drive to the dead end, Site 5 - Lily Street from Rosewood Drive to dead end, Site 6 - Ezkiel Smith Street from dead end to dead end, Site 7 - Sharon Street from dead end to dead end, Site 8 - Fernwood Street from dead end to dead end, Site 9 - Azalea Street from dead end, Manholes - Old Houston Street 4 manholes, Rosewood Drive 6 manholes, East Property Line 5 manholes, Alleyway 1 manhole, Lily Street 2 manholes, Ezkiel Smith Street 3 manholes, Sharon Street 3 manholes, Fernwood Street 3 manholes, Azalea Street 4 manholes.

Activity Description:

The City of Prairie View shall rehabilitate the existing sewer system by removing and replacing existing sewage lines, installing new manholes, providing service reconnections, and completing associated appurtenances. These activities will meet low to moderate income national objective.

moderate income national objective.	, ,		•	
Environmental Assessment:	UNDERWAY			
Environmental Reviews:	None			
Activity Attributes: N	one			
Activity Supporting Documents:		None		



Grantee Activity Number: INF_SMID_LMI_20-065-020-

C066 CaldwellCounty

Activity Title: Flood and Drainage Facilities

Activity Type:

Rehabilitation/reconstruction of a public improvement

Project Number:

0006

Projected Start Date:

11/22/2019

Project Draw Block by HUD:

Not Blocked

Activity Draw Block by HUD:

Not Blocked

Block Drawdown By Grantee:

Not Blocked

National Objective:

Low/Mod: Benefit to low- and moderate-income persons/families

Activity Status:

Under Way

Project Title:

Local Infrastructure Program

Projected End Date:

02/28/2024

Project Draw Block Date by HUD:

08/18/2024 by Denise Hall

Activity Draw Block Date by HUD:

08/18/2024 by Denise Hall

Total Budget:

Grant Number Total Budget Most Impacted and Distressed Budget

B-17-DM-48-0001 \$ 1,459,404.69 \$ 0.00
B-18-DP-48-0001 \$ 0.00 \$ 0.00

Total: \$ 1,459,404.69 \$ 0.00

Other Funds: \$ 0.00

Total: \$ 1,459,404.69

Benefit Report Type:

Area Benefit (Census)

Ancillary Activities

None

Proposed BeneficiariesTotalLowModLow/Mod%# of Persons264051602060.67

Proposed Accomplishments Total

of Elevated Structures

of Linear feet of Public Improvement 1200



LMI%:	54.91
-------	-------

Responsible Organization Organization Type Proposed Budget

Caldwell, County of Local Government \$1,459,404.69

Location Description:

Construction shall take place in Caldwell County at the San Marcos River Watershed and Plum Creek Watershed, Black Ankle Road, Biggs Road, Political Road and Witter Road.

Activity Description:

Caldwell County shall replace culverts and headwalls; conduct channel improvements, roadway reconstruction, and guardrail reconstruction; and complete associated appurtenances. These activities will meet low to moderate income national objective.

Environmental Assessment: UNDERWAY

Environmental Reviews: None

Activity Attributes: None



Grantee Activity Number: INF_SMID_LMI_20-065-023-C082_Ganado

Activity Title: Sewer Facilities

Activity Type:

Construction/reconstruction of water/sewer lines or systems

Project Number:

0006

Projected Start Date:

12/11/2019

Project Draw Block by HUD:

Not Blocked

Activity Draw Block by HUD:

Not Blocked

Block Drawdown By Grantee:

Not Blocked

National Objective:

Low/Mod: Benefit to low- and moderate-income persons/families

Activity Status:

Under Way

Project Title:

Local Infrastructure Program

Projected End Date:

02/28/2024

Project Draw Block Date by HUD:

08/18/2024 by Denise Hall

Activity Draw Block Date by HUD:

08/18/2024 by Denise Hall

Total Budget:

Grant Number Total Budget Most Impacted and Distressed Budget

B-17-DM-48-0001 \$ 419,388.00 \$ 0.00 B-18-DP-48-0001 \$ 0.00 \$ 0.00

<u>Total:</u> **\$419,388.00 \$0.00**

Other Funds: \$ 0.00

Total: \$419,388.00

Benefit Report Type:

Area Benefit (Census)

Ancillary Activities

None

Proposed Beneficiaries Total Low Mod Low/Mod%

of Persons 1755 965 54.99

Proposed Accomplishments

of public facilities

4

LMI%: 38.31



Responsible Organization

Organization Type

Proposed Budget

City of Ganado Inc Local Government

\$ 419,388.00

Location Description:

Construction shall take place in the City of Ganado at City Wastewater Treatment Plant, Ash Drive Lift Station, and 3rd Street Lift Station.

Activity Description:

The City of Ganado shall rehabilitate existing lift stations, install permanently mounted power generators, and complete associated appurtenances. These activities will meet low to moderate income national objective.

Environmental Assessment: UNDERWAY

Environmental Reviews: None

Activity Attributes: None



Grantee Activity Number: INF SMID LMI 20-065-030-C097 Columbus

Activity Title: Flood and Drainage Facilities

Activity Type:

Rehabilitation/reconstruction of a public improvement

Project Number:

0006

Projected Start Date:

11/20/2019

Project Draw Block by HUD:

Not Blocked

Activity Draw Block by HUD:

Not Blocked

Block Drawdown By Grantee:

Not Blocked

National Objective:

Low/Mod: Benefit to low- and moderate-income persons/families

Activity Status:

Under Way

Project Title:

Local Infrastructure Program

Projected End Date:

08/31/2024

Project Draw Block Date by HUD:

08/18/2024 by Denise Hall

Activity Draw Block Date by HUD:

08/18/2024 by Denise Hall

Total Budget:

Grant Number Total Budget Most Impacted and Distressed Budget

B-17-DM-48-0001 \$ 311,238.00 \$ 0.00 B-18-DP-48-0001 \$ 0.00 \$ 0.00

\$ 311,238.00 Total: \$ 0.00

Other Funds: \$ 0.00

Total: \$ 311,238.00

Benefit Report Type:

Area Benefit (Census)

Ancillary Activities

None

Proposed Beneficiaries Total Mod Low/Mod% Low # of Persons 105 89 84.76

Proposed Accomplishments

of Targeted Section 3 Labor Hours

of Section 3 Labor Hours

of Total Labor Hours

Total



of Elevated Structures

Activity funds eligible for DREF (Ike Only)

of cable feet of public utility

of Linear miles of Public Improvement

of Linear feet of Public Improvement 1940

LMI%: 51.45

Proposed budgets for organizations carrying out Activity:

Responsible Organization Organization Type Proposed Budget

Columbus, City of Local Government \$ 311,238.00

Location Description:

Construction shall take place in the City of Columbus at Rampart Street, Dewees Street, Preston Street, and Back Street Outfall.

Activity Description:

The City of Columbus shall install a new storm sewer that will tie into an existing storm sewer. And shall construct multiple inlets, install a junction box, replace storm sewer outfall line, and complete associated appurtenances. These activities will meet low to moderate income national objective.

Environmental Assessment: UNDERWAY

Environmental Reviews: None

Activity Attributes: None



Grantee Activity Number: INF SMID LMI 20-065-032-C109 Edna

Activity Title: Sewer Facilities

Activity Type:

Construction/reconstruction of water/sewer lines or systems

Project Number:

0006

Projected Start Date:

01/06/2020

Project Draw Block by HUD:

Not Blocked

Activity Draw Block by HUD:

Not Blocked

Block Drawdown By Grantee:

Not Blocked

National Objective:

Low/Mod: Benefit to low- and moderate-income persons/families

Activity Status:

Under Way

Project Title:

Local Infrastructure Program

Projected End Date:

03/31/2024

Project Draw Block Date by HUD:

08/18/2024 by Denise Hall

Activity Draw Block Date by HUD:

08/18/2024 by Denise Hall

Total Budget:

Grant Number Total Budget Most Impacted and Distressed Budget

B-17-DM-48-0001 \$ 731,792.00 \$ 0.00 B-18-DP-48-0001 \$ 0.00 \$ 0.00

\$ 731,792.00 Total: \$ 0.00

Other Funds: \$ 0.00

Total: \$ 731,792.00

Benefit Report Type:

Area Benefit (Census)

Ancillary Activities

None

Proposed Beneficiaries Total Mod Low/Mod% Low # of Persons 224 169 75.45

Proposed Accomplishments

of Targeted Section 3 Labor Hours

of Section 3 Labor Hours

of Total Labor Hours

Total



Activity funds eligible for DREF (Ike Only)
of Linear miles of Public Improvement

of Linear feet of Public Improvement 5735

of public facilities 9

LMI%: 44.91

Proposed budgets for organizations carrying out Activity:

Responsible Organization Organization Type Proposed Budget

Edna, City of Local Government \$731,792.00

Location Description:

Construction shall take place in the City of Edna at Roosevelt Street, Roosevelt Street Manhole Rehabilitation, Peabody Street, Peabody Street Manhole Rehabilitation, Williams Street, Williams Street Manhole Rehabilitation, Sample Street, Sample Street Manhole Rehabilitation, Navidad Street (FM 822), Navidad Street (FM 822) Manhole Rehabilitation, S. Bryan Street, S. Bryan Street Manhole Rehabilitation, Alley (between Kleas & N. East), Ash Street, Ash Street Manhole Rehabilitation.

Activity Description:

The City of Edna shall replace approximately 5,735 linear feet of PVC Sewer Line and 20 Manholes and complete associated appurtenances as needed. These activities will meet low to moderate income national objective.

Environmental Assessment: UNDERWAY

Environmental Reviews: None

Activity Attributes: None



Grantee Activity Number: INF_SMID_LMI_20-065-033-C111_LaWard_SF

Activity Title: Sewer Facilities

Activity Type:

Construction/reconstruction of water/sewer lines or systems

Project Number:

0006

Projected Start Date:

12/08/2019

Project Draw Block by HUD:

Not Blocked

Activity Draw Block by HUD:

Not Blocked

Block Drawdown By Grantee:

Not Blocked

National Objective:

Low/Mod: Benefit to low- and moderate-income persons/families

Activity Status:

Under Way

Project Title:

Local Infrastructure Program

Projected End Date:

02/28/2024

Project Draw Block Date by HUD:

08/18/2024 by Denise Hall

Activity Draw Block Date by HUD:

08/18/2024 by Denise Hall

Total Budget:

Grant Number Total Budget Most Impacted and Distressed Budget

B-17-DM-48-0001 \$ 225,602.31 \$ 0.00 B-18-DP-48-0001 \$ 0.00 \$ 0.00

<u>Total:</u> **\$ 225,602.31 \$ 0.00**

Other Funds: \$ 0.00

Total: \$ 225,602.31

Benefit Report Type:

Area Benefit (Census)

Ancillary Activities

None

Proposed Beneficiaries Total Low Mod Low/Mod%

of Persons 190 105 55.26

Proposed Accomplishments

of public facilities

4

LMI%: 33.33



Responsible Organization

Organization Type

Proposed Budget

Laward, City of

Local Government

\$ 225,602.31

Location Description:

Construction shall take place in the City of La Ward at City Wastewater Treatment Plant Sam Houston Street, Sewer Lift Station #1, Intersection of Rio Grande and Palacios Street, Sewer Lift Station #2 Intersection of SH 172 and W. Galveston Street and Sewer Lift Station #3, Intersection of SH 172 and FM 616.

Activity Description:

The City of La Ward shall furnish and install one 30KW permanent generator and three 35KW permanent generators, including all necessary components, and complete associated appurtenances. These activities will meet low to moderate income national objective.

Activity Supporting Documents:		None	
Activity Attributes:	None		
Environmental Reviews:	None		
Environmental Assessment	: UNDERWAY		
objective.			



Grantee Activity Number: INF_SMID_LMI_20-065-033-C111_LaWard_WF

Activity Title: Water Facilities

Activity Type:

Construction/reconstruction of water/sewer lines or systems

Project Number:

0006

Projected Start Date:

12/08/2019

Project Draw Block by HUD:

Not Blocked

Activity Draw Block by HUD:

Not Blocked

Block Drawdown By Grantee:

Not Blocked

National Objective:

Low/Mod: Benefit to low- and moderate-income persons/families

Activity Status:

Under Way

Project Title:

Local Infrastructure Program

Projected End Date:

02/28/2023

Project Draw Block Date by HUD:

08/18/2024 by Denise Hall

Activity Draw Block Date by HUD:

08/18/2024 by Denise Hall

Total Budget:

Grant Number Total Budget Most Impacted and Distressed Budget

B-17-DM-48-0001 \$ 74,194.69 \$ 0.00 B-18-DP-48-0001 \$ 0.00 \$ 0.00

<u>Total:</u> **\$ 74,194.69 \$ 0.00**

Other Funds: \$ 0.00

Total: \$ 74,194.69

Benefit Report Type:

Area Benefit (Census)

Ancillary Activities

None

Proposed Beneficiaries Total Low Mod Low/Mod%

of Persons 190 105 55.26

Proposed Accomplishments Total

of public facilities 1

LMI%: 33.33



Responsible Organization Type Proposed Budget

Laward, City of Local Government \$74,194.69

Location Description:

Construction shall take place in the City of La Ward at City Water Treatment Plant Intersection of SH 172 and Rio Grande Street.

Activity Description:

The City of La Ward shall furnish and install one 60KW permanent generator, including all necessary components, and complete associated appurtenances. These activities will meet low to moderate income national objective.

Environmental Assessment: UNDERWAY

Environmental Reviews: None

Activity Attributes: None



Grantee Activity Number: INF_SMID_LMI_20-065-035-C115_Wallis_PF

Activity Title: Public Facilities

Activity Type:

Rehabilitation/reconstruction of public facilities

Project Number:

0006

Projected Start Date:

12/09/2019

Project Draw Block by HUD:

Not Blocked

Activity Draw Block by HUD:

Not Blocked

Block Drawdown By Grantee:

Not Blocked

National Objective:

Low/Mod: Benefit to low- and moderate-income persons/families

Activity Status:

Under Way

Project Title:

Local Infrastructure Program

Projected End Date:

05/31/2024

Project Draw Block Date by HUD:

08/18/2024 by Denise Hall

Activity Draw Block Date by HUD:

08/18/2024 by Denise Hall

Total Budget:

Grant Number Total Budget Most Impacted and Distressed Budget

B-17-DM-48-0001 \$ 83,883.00 \$ 0.00 B-18-DP-48-0001 \$ 0.00 \$ 0.00

<u>Total:</u> **\$83,883.00 \$0.00**

Other Funds: \$ 0.00

Total: \$83,883.00

Benefit Report Type:

Area Benefit (Census)

Ancillary Activities

None

Proposed Beneficiaries Total Low Mod Low/Mod%

of Persons 1290 797 61.78

Proposed Accomplishments Total

of Elevated Structures

of public facilities 1

LMI%: 59.05



None

Responsible Organization

Activity Attributes:

Activity Supporting Documents:

Location Description:
Construction will take place at City of Wallis Fire Station,6409 Guyler Street.

Activity Description:
The City of Wallis shall install a permanently mounted power generator at the City of Wallis Fire Station and complete associated appurtenances. These activities will meet low to moderate income national objective.

Environmental Assessment: UNDERWAY

Environmental Reviews: None

Organization Type

Proposed Budget

None



Grantee Activity Number: INF_SMID_LMI_20-065-035-C115_Wallis_SF

Activity Title: Sewer Facilities

Activity Type:

Construction/reconstruction of water/sewer lines or systems

Project Number:

0006

Projected Start Date:

12/09/2019

Project Draw Block by HUD:

Not Blocked

Activity Draw Block by HUD:

Not Blocked

Block Drawdown By Grantee:

Not Blocked

National Objective:

Low/Mod: Benefit to low- and moderate-income persons/families

Activity Status:

Under Way

Project Title:

Local Infrastructure Program

Projected End Date:

05/31/2024

Project Draw Block Date by HUD:

08/18/2024 by Denise Hall

Activity Draw Block Date by HUD:

08/18/2024 by Denise Hall

Total Budget:

Grant Number Total Budget Most Impacted and Distressed Budget

\$ 0.00

B-17-DM-48-0001 \$ 344,844.00 \$ 0.00 B-18-DP-48-0001 \$ 0.00 \$ 0.00

<u>Total:</u> **\$ 344,844.00**

Other Funds: \$ 0.00

Total: \$ 344,844.00

Benefit Report Type:

Area Benefit (Census)

Ancillary Activities

None

Proposed Beneficiaries Total Low Mod Low/Mod%

of Persons 1290 797 61.78

Proposed Accomplishments
of public facilities

3

LMI%: 59.05



Responsible OrganizationOrganization TypeProposed BudgetWallisUnknown\$ 344,844.00

Location Description:

Construction will take place in the City of Wallis at Marek Street Lift Station - 7019 Marek Street, Janicek Street Lift Station - Janicek Street and Westfront Street and City Wastewater Treatment Plant - 7222 Railroad Street.

Activity Description:

The City of Wallis shall install permanently mounted power generators at the City Wastewater Treatment Plant and at two lift station locations and complete associated appurtenances. These activities will meet low to moderate income national objective.

Environmental Assessment:	UNDERWAY		
Environmental Reviews:	None		
Activity Attributes:	None		
Activity Supporting Documents:		None	



Grantee Activity Number: INF_SMID_LMI_20-065-036-C116_Hallettsville

Activity Title: Flood and Drainage Facilities

Activity Type:

Rehabilitation/reconstruction of a public improvement

Project Number:

0006

Projected Start Date:

02/10/2020

Project Draw Block by HUD:

Not Blocked

Activity Draw Block by HUD:

Not Blocked

Block Drawdown By Grantee:

Not Blocked

National Objective:

Low/Mod: Benefit to low- and moderate-income persons/families

Activity Status:

Under Way

Project Title:

Local Infrastructure Program

Projected End Date:

07/30/2023

Project Draw Block Date by HUD:

08/18/2024 by Denise Hall

Activity Draw Block Date by HUD:

08/18/2024 by Denise Hall

Total Budget:

Grant Number Total Budget Most Impacted and Distressed Budget

B-17-DM-48-0001 \$ 280,734.00 \$ 0.00 B-18-DP-48-0001 \$ 0.00 \$ 0.00

<u>Total:</u> **\$ 280,734.00 \$ 0.00**

Other Funds: \$ 0.00

Total: \$ 280,734.00

Benefit Report Type:

Area Benefit (Census)

Ancillary Activities

None

Proposed BeneficiariesTotalLowModLow/Mod%# of Persons694463.77

Proposed Accomplishments Total

of Targeted Section 3 Labor Hours

of Section 3 Labor Hours

of Total Labor Hours



of Elevated Structures

Activity funds eligible for DREF (Ike Only)

of cable feet of public utility

of Linear miles of Public Improvement

of Linear feet of Public Improvement 1668

LMI%: 47.61

Proposed budgets for organizations carrying out Activity:

Responsible Organization Organization Type Proposed Budget

Hallettsville, City of Local Government \$280,734.00

Location Description:

Construction shall take place in the City of Hattettsville at Dowling Street.

Activity Description:

The City of Hallettsville shall regrade 1,060 LF of roadside ditches, install 6 culvert crossings, and complete associated appurtenances. These activities will meet low to moderate income national objective.

Environmental Assessment: COMPLETED

Environmental Reviews: None

Activity Attributes: None



Grantee Activity Number: INF_SMID_LMI_20-065-038-

C119 Brookshire F&D

Activity Title: Flood and Drainage Facilities

Activity Type:

Rehabilitation/reconstruction of a public improvement

Project Number:

0006

Projected Start Date:

12/02/2019

Project Draw Block by HUD:

Not Blocked

Activity Draw Block by HUD:

Not Blocked

Block Drawdown By Grantee:

Not Blocked

National Objective:

Low/Mod: Benefit to low- and moderate-income persons/families

Activity Status:

Under Way

Project Title:

Local Infrastructure Program

Projected End Date:

01/31/2024

Project Draw Block Date by HUD:

08/18/2024 by Denise Hall

Activity Draw Block Date by HUD:

08/18/2024 by Denise Hall

Total Budget:

Grant Number Total Budget Most Impacted and Distressed Budget

B-17-DM-48-0001 \$ 180,007.45 \$ 0.00
B-18-DP-48-0001 \$ 0.00 \$ 0.00

Total: \$ 180,007.45 \$ 0.00

Other Funds: \$ 0.00

Total: \$ 180,007.45

Benefit Report Type:

Area Benefit (Census)

Ancillary Activities

None

Proposed BeneficiariesTotalLowModLow/Mod%# of Persons4785359075.03

Proposed Accomplishments Total

of Targeted Section 3 Labor Hours

of Section 3 Labor Hours

(.**A**.)

of Total Labor Hours
of Elevated Structures
Activity funds eligible for DREF (Ike Only)
of cable feet of public utility
of Linear miles of Public Improvement
of Linear feet of Public Improvement
LMI%:

65.41

866

Proposed budgets for organizations carrying out Activity:

Responsible OrganizationOrganization TypeProposed BudgetBrookshire, City ofLocal Government\$ 180,007.45

Location Description:

Construction shall take place in the City of Brookshire at Fifth Street, South Street Wingwall, South Street, Fourth Street, Lakeside Drive and Gassner Road.

Activity Description:

The City of Brookshire shall repair culvert inlet boxes; install wingwall, cement stabilization, and reinforced concrete pipe with associated pavement repair; and complete associated appurtenances. These activities will meet low to moderate income national objective.

Environmental Assessment: COMPLETED

Environmental Reviews: None

Activity Attributes: None



Grantee Activity Number: INF SMID LMI 20-065-038-

C119_Brookshire_SI

Activity Title: Street Improvements

Activity Type:

Construction/reconstruction of streets

Project Number:

0006

Projected Start Date:

12/02/2019

Project Draw Block by HUD:

Not Blocked

Activity Draw Block by HUD:

Not Blocked

Block Drawdown By Grantee:

Not Blocked

National Objective:

Low/Mod: Benefit to low- and moderate-income persons/families

Activity Status:

Under Way

Project Title:

Local Infrastructure Program

Projected End Date:

01/31/2024

Project Draw Block Date by HUD:

08/18/2024 by Denise Hall

Activity Draw Block Date by HUD:

08/18/2024 by Denise Hall

Total Budget:

Grant Number Total Budget Most Impacted and Distressed Budget

B-17-DM-48-0001 \$ 73,524.55 \$ 0.00
B-18-DP-48-0001 \$ 0.00 \$ 0.00

Total: \$ 73,524.55 \$ 0.00

Other Funds: \$ 0.00

Total: \$ 73,524.55

Benefit Report Type:

Area Benefit (Census)

Ancillary Activities

None

Proposed BeneficiariesTotalLowModLow/Mod%# of Persons4785359075.03

Proposed Accomplishments Total

of Targeted Section 3 Labor Hours

of Section 3 Labor Hours



of Total Labor Hours

Activity funds eligible for DREF (Ike Only)

of Linear miles of Public Improvement

of Linear feet of Public Improvement

LMI%: 65.41

510

Proposed budgets for organizations carrying out Activity:

Responsible Organization Organization Type Proposed Budget

Brookshire, City of Local Government \$73,524.55

Location Description:

Construction shall take place in the City of Brookshire at First Street and Intersection - Stallknecht Road and Depot Street.

Activity Description:

The City of Brookshire shall repair and reconstruct the driving surface, sub-grade, and road base by milling, applying asphalt, and striping of several streets with incidental repairs to roadside ditches located city-wide and complete all associated appurtenances. These activities will meet low to moderate income national objective.

Environmental Assessment: COMPLETED

Environmental Reviews: None

Activity Attributes: None



Grantee Activity Number: INF_SMID_LMI_20-065-041-

C122 KarnesCounty

Activity Title: Flood and Drainage Facilities

Activity Type:

Rehabilitation/reconstruction of a public improvement

Project Number:

0006

Projected Start Date:

12/11/2019

Project Draw Block by HUD:

Not Blocked

Activity Draw Block by HUD:

Not Blocked

Block Drawdown By Grantee:

Not Blocked

National Objective:

Low/Mod: Benefit to low- and moderate-income persons/families

Activity Status:

Under Way

Project Title:

Local Infrastructure Program

Projected End Date:

12/31/2022

Project Draw Block Date by HUD:

08/18/2024 by Denise Hall

Activity Draw Block Date by HUD:

08/18/2024 by Denise Hall

Total Budget:

Grant Number Total Budget Most Impacted and Distressed Budget

B-17-DM-48-0001 \$ 158,775.00 \$ 0.00
B-18-DP-48-0001 \$ 0.00 \$ 0.00

Total: \$ 158,775.00 \$ 0.00

Other Funds: \$ 0.00

Total: \$ 158,775.00

Benefit Report Type:

Area Benefit (Census)

Ancillary Activities

None

Proposed BeneficiariesTotalLowModLow/Mod%# of Persons19414574.74

Proposed Accomplishments Total

of Elevated Structures

of Linear feet of Public Improvement 90

LMI%:	53.89
-------	-------

Karnes, County of Local Government \$ 158,775.00

Location Description:

Construction shall take place in Karnes County at East Guadalupe Street and Andrews Street Intersection.

Activity Description:

Karnes County shall demolish and rebuild existing culvert, reinforce the road and area surrounding the culvert, and complete associated appurtenances. These activities will meet low to moderate income national objective.

Environmental Assessment: UNDERWAY

Environmental Reviews: None

Activity Attributes: None



Grantee Activity Number: INF_SMID_LMI_20-065-044-C130_Smiley

Activity Title: Street Improvements

Activity Type:

Construction/reconstruction of streets

Project Number:

0006

Projected Start Date:

12/30/2019

Project Draw Block by HUD:

Not Blocked

Activity Draw Block by HUD:

Not Blocked

Block Drawdown By Grantee:

Not Blocked

National Objective:

Low/Mod: Benefit to low- and moderate-income persons/families

Activity Status:

Under Way

Project Title:

Local Infrastructure Program

Projected End Date:

01/31/2023

Project Draw Block Date by HUD:

08/18/2024 by Denise Hall

Activity Draw Block Date by HUD:

08/18/2024 by Denise Hall

Total Budget:

Grant Number Total Budget Most Impacted and Distressed Budget

B-17-DM-48-0001 \$ 596,802.00 \$ 0.00
B-18-DP-48-0001 \$ 0.00 \$ 0.00

Total: \$ 596,802.00 \$ 0.00

Other Funds: \$ 0.00

Total: \$ 596,802.00

Benefit Report Type:

Area Benefit (Census)

Ancillary Activities

None

Proposed Beneficiaries Total Low Mod Low/Mod%

of Persons 580 315 54.31

Proposed AccomplishmentsTotal# of Linear feet of Public Improvement3910

LMI%: 35.33



Responsible Organization

Organization Type

Proposed Budget

Smiley, City of

Local Government

\$ 596,802.00

Location Description:

Construction shall take place in the City of Smiley at Beverly Street, Ellis Street, Bundick Street, Commerce Street and Steel Street.

Activity Description:

The City of Smiley shall repair, reconstruct, and improve the driving surface by paving and extending streets, regrading ditches, and installing driveway culverts and all associated appurtenances. These activities will meet low to moderate income national objective.

Environmental Assessment: UNDERWAY

Environmental Reviews: None

Activity Attributes: None



Grantee Activity Number: INF_SMID_LMI_20-065-047-C139_Gonzales

Activity Title: Public Facilities

Activity Type:

Rehabilitation/reconstruction of public facilities

Project Number:

0006

Projected Start Date:

01/24/2020

Project Draw Block by HUD:

Not Blocked

Activity Draw Block by HUD:

Not Blocked

Block Drawdown By Grantee:

Not Blocked

National Objective:

Low/Mod: Benefit to low- and moderate-income persons/families

Activity Status:

Under Way

Project Title:

Local Infrastructure Program

Projected End Date:

01/31/2024

Project Draw Block Date by HUD:

08/18/2024 by Denise Hall

Activity Draw Block Date by HUD:

08/18/2024 by Denise Hall

Total Budget:

Grant Number Total Budget Most Impacted and Distressed Budget

B-17-DM-48-0001 \$ 737,200.25 \$ 0.00 B-18-DP-48-0001 \$ 0.00 \$ 0.00

<u>Total:</u> **\$ 737,200.25 \$ 0.00**

Other Funds: \$ 0.00

Total: \$ 737,200.25

Benefit Report Type:

Area Benefit (Census)

Ancillary Activities

None

Proposed Beneficiaries Total Low Mod Low/Mod%

of Persons 3110 1640 52.73

Proposed Accomplishments Total

of Elevated Structures

of public facilities 1

LMI%: 53.19



Responsible Organization

Organization Type

Proposed Budget

Gonzales County

Local Government

\$ 737,200.25

Location Description:

Construction shall take place in Gonzales County at City of Smiley Wastewater Treatment Plant.

Activity Description:

Gonzales County shall install a radio communications tower and signal-boosting equipment at the City of Smiley Wastewater Treatment Plant (or Fire Station) and complete associated appurtenances. These activities will meet low to moderate income national objective.

Environmental Assessment: UNDERWAY

Environmental Reviews: None

Activity Attributes: None



Grantee Activity Number: INF_SMID_LMI_20-065-048-C142_BayCity

Activity Title: Flood and Drainage Facilities

Activity Type:

Rehabilitation/reconstruction of a public improvement

Project Number:

0006

Projected Start Date:

02/10/2020

Project Draw Block by HUD:

Not Blocked

Activity Draw Block by HUD:

Not Blocked

Block Drawdown By Grantee:

Not Blocked

National Objective:

Low/Mod: Benefit to low- and moderate-income persons/families

Activity Status:

Under Way

Project Title:

Local Infrastructure Program

Projected End Date:

04/30/2024

Project Draw Block Date by HUD:

08/18/2024 by Denise Hall

Activity Draw Block Date by HUD:

08/18/2024 by Denise Hall

Total Budget:

Grant Number Total Budget Most Impacted and Distressed Budget

B-17-DM-48-0001 \$ 287,006.00 \$ 0.00 B-18-DP-48-0001 \$ 0.00 \$ 0.00

<u>Total:</u> **\$ 287,006.00 \$ 0.00**

Other Funds: \$ 0.00

Total: \$ 287,006.00

Benefit Report Type:

Area Benefit (Census)

Ancillary Activities

None

Proposed Beneficiaries Total Low Mod Low/Mod%

of Persons 1930 1202 62.28

Proposed Accomplishments Total

of Elevated Structures

LMI%: 52.93



Bay City Local Government \$ 287,006.00

Location Description:

Construction shall take place in the City of Bay City at Cottonwood Creek.

Activity Description:

Environmental Reviews:

The City of Bay City shall install one (1) Reinforced Galvanized Trash Screen, one (1) Trash Box Foundation Slab, one (1) SCADA Tower, Driveway, sidewalks, fencing and site security, and removal and disposal of existing grate; perform site work in accordance with the SWPPP; and complete associated appurtenances. These activities will meet low to moderate income national objective.

national objective.	
Environmental Assessment:	UNDERWAY

Activity Attributes: None

Activity Supporting Documents:	None

None



Grantee Activity Number: INF_SMID_LMI_20-065-051-C160_Nixon

Activity Title: Flood and Drainage Facilities

Activity Type:

Rehabilitation/reconstruction of a public improvement

Project Number:

0006

Projected Start Date:

02/05/2020

Project Draw Block by HUD:

Not Blocked

Activity Draw Block by HUD:

Not Blocked

Block Drawdown By Grantee:

Not Blocked

National Objective:

Low/Mod: Benefit to low- and moderate-income persons/families

Activity Status:

Under Way

Project Title:

Local Infrastructure Program

Projected End Date:

04/30/2024

Project Draw Block Date by HUD:

08/18/2024 by Denise Hall

Activity Draw Block Date by HUD:

08/18/2024 by Denise Hall

Total Budget:

Grant Number Total Budget Most Impacted and Distressed Budget

B-17-DM-48-0001 \$ 672,798.00 \$ 0.00 B-18-DP-48-0001 \$ 0.00 \$ 0.00

<u>Total:</u> **\$ 672,798.00 \$ 0.00**

Other Funds: \$ 0.00

Total: \$ 672,798.00

Benefit Report Type:

Area Benefit (Census)

Ancillary Activities

None

Proposed Beneficiaries Total Low Mod Low/Mod%

of Persons 2530 1325 52.37

Proposed Accomplishments Total

of Elevated Structures

of Linear feet of Public Improvement 2400

LMI%: 71.69



Responsible Organization

Organization Type

Proposed Budget

Nixon, City of

Local Government

\$ 672,798.00

Location Description:

Construction shall take place in the City of Nixon at Lee Avenue and Alleyway Between N. Nixon Avenue and N. Washington Avenue.

Activity Description:

The City of Nixon shall replace storm sewer culverts, increase the depth and width of a 130-acre drainage channel, reshape a 480-foot drainage channel, and complete associated appurtenances. These activities will meet low to moderate income national objective.

Environmental Assessment: UNDERWAY

Environmental Reviews: None

Activity Attributes: None



Grantee Activity Number: INF_SMID_LMI_20-065-052-C162_Iola

Activity Title: Flood and Drainage Facilities

Activity Type:

Rehabilitation/reconstruction of a public improvement

Project Number:

0006

Projected Start Date:

01/16/2020

Project Draw Block by HUD:

Not Blocked

Activity Draw Block by HUD:

Not Blocked

Block Drawdown By Grantee:

Not Blocked

National Objective:

Low/Mod: Benefit to low- and moderate-income persons/families

Activity Status:

Under Way

Project Title:

Local Infrastructure Program

Projected End Date:

04/07/2024

Project Draw Block Date by HUD:

08/18/2024 by Denise Hall

Activity Draw Block Date by HUD:

08/18/2024 by Denise Hall

Total Budget:

Grant Number Total Budget Most Impacted and Distressed Budget

B-17-DM-48-0001 \$ 167,996.00 \$ 0.00 B-18-DP-48-0001 \$ 0.00 \$ 0.00

<u>Total:</u> **\$ 167,996.00 \$ 0.00**

Other Funds: \$ 0.00

Total: \$ 167,996.00

Benefit Report Type:

Area Benefit (Census)

Ancillary Activities

None

Proposed Beneficiaries Total Low Mod Low/Mod%

of Persons 82 52 63.41

Proposed Accomplishments Total

of Elevated Structures

of Linear feet of Public Improvement 7715

LMI%: 31.1



 Proposed Budget

Local Government \$ 167,996.00

Location Description:

Iola, City Of

Construction shall take place in the City of Iola at Brazos Avenue, Dallas Street, Drainage area east of FM 39, Colorado Avenue, Fort Worth Street, Houston Street and Bulldog Lane.

Activity Description:

The City of Iola shall replace storm sewer culverts, regrade roadside ditches, install outfall ditches with associated pavement repair, and complete associated appurtenances. These activities will meet low to moderate income national objective.

Environmental Assessment: UNDERWAY

Environmental Reviews: None

Activity Attributes: None



Grantee Activity Number: INF_SMID_LMI_20-065-053-C163_Shiner

Activity Title: Flood and Drainage Facilities

Activity Type:

Rehabilitation/reconstruction of a public improvement

Project Number:

0006

Projected Start Date:

02/10/2020

Project Draw Block by HUD:

Not Blocked

Activity Draw Block by HUD:

Not Blocked

Block Drawdown By Grantee:

Not Blocked

National Objective:

Low/Mod: Benefit to low- and moderate-income persons/families

Activity Status:

Under Way

Project Title:

Local Infrastructure Program

Projected End Date:

04/30/2023

Project Draw Block Date by HUD:

08/18/2024 by Denise Hall

Activity Draw Block Date by HUD:

08/18/2024 by Denise Hall

Total Budget:

Grant Number Total Budget Most Impacted and Distressed Budget

B-17-DM-48-0001 \$ 273,818.00 \$ 0.00 B-18-DP-48-0001 \$ 0.00 \$ 0.00

<u>Total:</u> **\$ 273,818.00 \$ 0.00**

Other Funds: \$ 0.00

Total: \$ 273,818.00

Benefit Report Type:

Area Benefit (Census)

Ancillary Activities

None

Proposed Beneficiaries Total Low Mod Low/Mod%

of Persons 22 13 59.09

Proposed Accomplishments Total

of Elevated Structures

of Linear feet of Public Improvement 850

LMI%: 29.81



Activity Supporting Documents:

Responsible Organization Organization Type Proposed Budget Shiner, City of Local Government \$ 273,818.00 **Location Description:** Construction shall take place in the City of Shiner at S. Mary Street. **Activity Description:** The City of Shiner shall remove and replace existing concrete; install storm sewer lines, inlets, and junctions; and complete associated appurtenances. These activities will meet low to moderate income national objective. **Environmental Assessment: UNDERWAY Environmental Reviews:** None **Activity Attributes:** None

None



Grantee Activity Number: INF_SMID_LMI_20-065-056-C167_Bedias

Activity Title: Flood and Drainage Facilities

Activity Type:

Rehabilitation/reconstruction of a public improvement

Project Number:

0006

Projected Start Date:

01/21/2020

Project Draw Block by HUD:

Not Blocked

Activity Draw Block by HUD:

Not Blocked

Block Drawdown By Grantee:

Not Blocked

National Objective:

Low/Mod: Benefit to low- and moderate-income persons/families

Activity Status:

Under Way

Project Title:

Local Infrastructure Program

Projected End Date:

03/31/2024

Project Draw Block Date by HUD:

08/18/2024 by Denise Hall

Activity Draw Block Date by HUD:

08/18/2024 by Denise Hall

Total Budget:

Grant Number Total Budget Most Impacted and Distressed Budget

B-17-DM-48-0001 \$ 167,101.00 \$ 0.00 B-18-DP-48-0001 \$ 0.00 \$ 0.00

<u>Total:</u> **\$ 167,101.00 \$ 0.00**

Other Funds: \$ 0.00

Total: \$ 167,101.00

Benefit Report Type:

Area Benefit (Census)

Ancillary Activities

None

Proposed Beneficiaries Total Low Mod Low/Mod%

of Persons 62 50 80.65

Proposed Accomplishments Total

of Elevated Structures

of Linear feet of Public Improvement 750

LMI%: 62.85



Responsible OrganizationOrganization TypeProposed BudgetBedias, City ofLocal Government\$ 167,101.00

Location Description:

Construction shall take place in the City of Bedias at West Main Loop.

Activity Description:

The City of Bedias shall replace storm sewer culverts, regrade roadside ditches, install outfall ditches with associated pavement repair, and complete associated appurtenances. These activities will meet low to moderate income national objective.

Environmental Assessment: UNDERWAY

Environmental Reviews: None

Activity Attributes: None



Grantee Activity Number: INF_SMID_LMI_20-065-058-C170_Somerville

Activity Title: Flood and Drainage Facilities

Activity Type:

Rehabilitation/reconstruction of a public improvement

Project Number:

0006

Projected Start Date:

01/23/2020

Project Draw Block by HUD:

Not Blocked

Activity Draw Block by HUD:

Not Blocked

Block Drawdown By Grantee:

Not Blocked

National Objective:

Low/Mod: Benefit to low- and moderate-income persons/families

Activity Status:

Under Way

Project Title:

Local Infrastructure Program

Projected End Date:

04/30/2023

Project Draw Block Date by HUD:

08/18/2024 by Denise Hall

Activity Draw Block Date by HUD:

08/18/2024 by Denise Hall

Total Budget:

Grant Number Total Budget Most Impacted and Distressed Budget

B-17-DM-48-0001 \$ 169,071.00 \$ 0.00 B-18-DP-48-0001 \$ 0.00 \$ 0.00

<u>Total:</u> **\$ 169,071.00 \$ 0.00**

Other Funds: \$ 0.00

Total: \$ 169,071.00

Benefit Report Type:

Area Benefit (Census)

Ancillary Activities

None

Proposed Beneficiaries Total Low Mod Low/Mod%

of Persons 237 137 57.81

Proposed Accomplishments Total

of Elevated Structures

of Linear feet of Public Improvement 3746

LMI%: 46.15



Responsible Organization Organization Type Proposed Budget

Somerville Local Government \$ 169,071.00

Location Description:

Construction shall take place in the City of Somerville at 6th Street, Ave J, 5th Street, 5th Street - Ave. I ext. SE, Ave. I ext. NE, Ave H ext. SE, 4th Street - Between Ave. H & EC, Between Ave. C & E to TX-36 and TX-36 to Tributary.

Activity Description:

The City of Somerville shall replace storm sewer culverts, regrade roadside ditches, install outfall ditches with associated pavement repair, and complete associated appurtenances. These activities will meet low to moderate income national objective.

Environmental Assessment: UNDERWAY

Environmental Reviews: None

Activity Attributes: None



Grantee Activity Number: INF_SMID_LMI_20-065-059-

C171_ToddMission_F&D

Activity Title: Flood and Drainage Facilities

Activity Type:

Rehabilitation/reconstruction of a public improvement

Project Number:

0006

Projected Start Date:

01/24/2020

Project Draw Block by HUD:

Not Blocked

Activity Draw Block by HUD:

Not Blocked

Block Drawdown By Grantee:

Not Blocked

National Objective:

Low/Mod: Benefit to low- and moderate-income persons/families

Activity Status:

Under Way

Project Title:

Local Infrastructure Program

Projected End Date:

10/07/2023

Project Draw Block Date by HUD:

08/18/2024 by Denise Hall

Activity Draw Block Date by HUD:

08/18/2024 by Denise Hall

Total Budget:

Grant Number Total Budget Most Impacted and Distressed Budget

B-17-DM-48-0001 \$ 39,380.00 \$ 0.00
B-18-DP-48-0001 \$ 0.00 \$ 0.00

Total: \$ 39,380.00 \$ 0.00

Other Funds: \$ 0.00

Total: \$ 39,380.00

Benefit Report Type:

Area Benefit (Census)

Ancillary Activities

None

Proposed BeneficiariesTotalLowModLow/Mod%# of Persons191789.47

Proposed Accomplishments Total

of Elevated Structures

of Linear feet of Public Improvement 100



_MI%:	40.1
.MI%:	40.1

Todd Mission, City of Local Government \$39,380.00

Location Description:

Construction shall take place in the City of Todd Mission at Wildwood Lane.

Activity Description:

The City of Todd Mission shall replace storm sewer culverts, regrade roadside ditches, install outfall ditches with associated pavement repair, and complete associated appurtenances. These activities will meet low to moderate income national objective.

Environmental Assessment: UNDERWAY

Environmental Reviews: None

Activity Attributes: None



Grantee Activity Number: INF_SMID_LMI_20-065-059-

C171_ToddMission_SI

Activity Title: Street Improvements

Activity Type:

Construction/reconstruction of streets

Project Number:

0006

Projected Start Date:

01/24/2020

Project Draw Block by HUD:

Not Blocked

Activity Draw Block by HUD:

Not Blocked

Block Drawdown By Grantee:

Not Blocked

National Objective:

Low/Mod: Benefit to low- and moderate-income persons/families

Activity Status:

Under Way

Project Title:

Local Infrastructure Program

Projected End Date:

10/07/2023

Project Draw Block Date by HUD:

08/18/2024 by Denise Hall

Activity Draw Block Date by HUD:

08/18/2024 by Denise Hall

Total Budget:

Grant Number Total Budget Most Impacted and Distressed Budget

B-17-DM-48-0001 \$ 129,691.00 \$ 0.00
B-18-DP-48-0001 \$ 0.00 \$ 0.00

Total: \$ 129,691.00 \$ 0.00

Other Funds: \$ 0.00

Total: \$ 129,691.00

Benefit Report Type:

Area Benefit (Census)

Ancillary Activities

None

Proposed BeneficiariesTotalLowModLow/Mod%# of Persons474085.11

Proposed Accomplishments

of Linear feet of Public Improvement

610

LMI%: 40.06



Responsible Organization

Organization Type

Proposed Budget

Todd Mission, City of

Local Government

\$ 129,691.00

Location Description:

Construction shall take place in the City of Todd Mission at Renfaire Drive.

Activity Description:

The City of Todd Mission shall repair and reconstruct the driving surface, sub-grade, and road base by milling and applying asphalt with incidental repairs to roadside ditches and shall complete associated appurtenances. These activities will meet low to moderate income national objective.

Environmental Assessment: UNDERWAY

Environmental Reviews: None

Activity Attributes: None



Grantee Activity Number: INF_SMID_LMI_20-065-063-C181_Cuero_F&D

Activity Title: Flood and Drainage Facilities

Activity Type:

Rehabilitation/reconstruction of a public improvement

Project Number:

0006

Projected Start Date:

02/14/2020

Project Draw Block by HUD:

Not Blocked

Activity Draw Block by HUD:

Not Blocked

Block Drawdown By Grantee:

Not Blocked

National Objective:

Low/Mod: Benefit to low- and moderate-income persons/families

Activity Status:

Under Way

Project Title:

Local Infrastructure Program

Projected End Date:

12/31/2023

Project Draw Block Date by HUD:

08/18/2024 by Denise Hall

Activity Draw Block Date by HUD:

08/18/2024 by Denise Hall

Total Budget:

Grant Number Total Budget Most Impacted and Distressed Budget

B-17-DM-48-0001 \$ 287,743.03 \$ 0.00 B-18-DP-48-0001 \$ 0.00 \$ 0.00

<u>Total:</u> **\$ 287,743.03 \$ 0.00**

Other Funds: \$ 0.00

Total: \$ 287,743.03

Benefit Report Type:

Area Benefit (Census)

Ancillary Activities

None

Proposed Beneficiaries Total Low Mod Low/Mod%

of Persons 830 530 63.86

Proposed Accomplishments Total

of Elevated Structures

of Linear feet of Public Improvement 4500

LMI%: 31.6



Responsible OrganizationOrganization TypeProposed BudgetCuero, City ofLocal Government\$ 287,743.03

Location Description:

Construction shall take place in the City of Cuero at Alonzo Street and Josephine Street.

None

Activity Description:

Environmental Reviews:

The City of Cuero shall install storm sewer line and inlets and complete associated appurtenances. These activities will meet low to moderate income national objective.

Environmental Assessment: UNDERWAY

Activity Attributes: None



Grantee Activity Number: INF_SMID_LMI_20-065-063-C181_Cuero_SF

Activity Title: Sewer Facilities

Activity Type:

Construction/reconstruction of water/sewer lines or systems

Project Number:

0006

Projected Start Date:

02/14/2020

Project Draw Block by HUD:

Not Blocked

Activity Draw Block by HUD:

Not Blocked

Block Drawdown By Grantee:

Not Blocked

National Objective:

Low/Mod: Benefit to low- and moderate-income persons/families

Activity Status:

Under Way

Project Title:

Local Infrastructure Program

Projected End Date:

12/31/2023

Project Draw Block Date by HUD:

08/18/2024 by Denise Hall

Activity Draw Block Date by HUD:

08/18/2024 by Denise Hall

Total Budget:

Grant Number Total Budget Most Impacted and Distressed Budget

B-17-DM-48-0001 \$ 454,977.47 \$ 0.00 B-18-DP-48-0001 \$ 0.00 \$ 0.00

<u>Total:</u> **\$ 454,977.47 \$ 0.00**

Other Funds: \$ 0.00

Total: \$ 454,977.47

Benefit Report Type:

Area Benefit (Census)

Ancillary Activities

None

Proposed Beneficiaries Total Low Mod Low/Mod%

of Persons 830 530 63.86

Proposed Accomplishments

of Linear feet of Public Improvement

4700

LMI%: 31.6



Responsible Organization

Organization Type

Proposed Budget

Cuero, City of

Local Government

\$ 454,977.47

Location Description:

Construction shall take place in the City of Cuero at Alonzo Street, Alonzo Street, Josephine Street, Clarence Street, Kathryn Street, Carolyn Street and Joseph Street.

Activity Description:

The City of Cuero shall replace sanitary sewer main lines and manholes and complete associated appurtenances. These activities will meet low to moderate income national objective.

Environmental Assessment: UNDERWAY

Environmental Reviews: None

Activity Attributes: None



Grantee Activity Number: INF_SMID_LMI_20-065-063-C181_Cuero_SI

Activity Title: Street Improvements

Activity Type:

Construction/reconstruction of streets

Project Number:

0006

Projected Start Date:

02/14/2020

Project Draw Block by HUD:

Not Blocked

Activity Draw Block by HUD:

Not Blocked

Block Drawdown By Grantee:

Not Blocked

National Objective:

Low/Mod: Benefit to low- and moderate-income persons/families

Activity Status:

Under Way

Project Title:

Local Infrastructure Program

Projected End Date:

12/31/2023

Project Draw Block Date by HUD:

08/18/2024 by Denise Hall

Activity Draw Block Date by HUD:

08/18/2024 by Denise Hall

Total Budget:

Grant Number Total Budget Most Impacted and Distressed Budget

B-17-DM-48-0001 \$ 409,150.86 \$ 0.00 B-18-DP-48-0001 \$ 0.00 \$ 0.00

<u>Total:</u> **\$409,150.86 \$0.00**

Other Funds: \$ 0.00

Total: \$ 409,150.86

Benefit Report Type:

Area Benefit (Census)

Ancillary Activities

None

Proposed BeneficiariesTotalLowModLow/Mod%# of Persons83053063.86

Proposed Accomplishments

of Linear feet of Public Improvement

3900

LMI%: 31.6



Responsible OrganizationOrganization TypeProposed BudgetCuero, City ofLocal Government\$ 409,150.86

•

Location Description:

Construction shall take place in the City of Cuero at Alonzo Street, Josephine Street, Kathryn Street, Carolyn Street and Joseph Street.

Activity Description:

The City of Cuero shall reclaim and stabilize existing roadways with prime coat, two-course seal coat, and concrete curb and shall complete associated appurtenances. These activities will meet low to moderate income national objective.

Environmental Assessment: UNDERWAY

Environmental Reviews: None

Activity Attributes: None



Grantee Activity Number: INF_SMID_LMI_20-065-063-C181_Cuero_WF

Activity Title: Water Facilities

Activity Type:

Construction/reconstruction of water/sewer lines or systems

Project Number:

0006

Projected Start Date:

02/14/2020

Project Draw Block by HUD:

Not Blocked

Activity Draw Block by HUD:

Not Blocked

Block Drawdown By Grantee:

Not Blocked

National Objective:

Low/Mod: Benefit to low- and moderate-income persons/families

Activity Status:

Under Way

Project Title:

Local Infrastructure Program

Projected End Date:

12/31/2023

Project Draw Block Date by HUD:

08/18/2024 by Denise Hall

Activity Draw Block Date by HUD:

08/18/2024 by Denise Hall

Total Budget:

Grant Number Total Budget Most Impacted and Distressed Budget

B-17-DM-48-0001 \$ 276,230.64 \$ 0.00 B-18-DP-48-0001 \$ 0.00 \$ 0.00

Total: \$ 276,230.64 \$ 0.00

Other Funds: \$ 0.00

Total: \$ 276,230.64

Benefit Report Type:

Area Benefit (Census)

Ancillary Activities

None

Proposed BeneficiariesTotalLowModLow/Mod%# of Persons83053063.86

Proposed Accomplishments Total

of Targeted Section 3 Labor Hours

of Section 3 Labor Hours

of Total Labor Hours



Activity funds eligible for DREF (Ike Only)

of Linear miles of Public Improvement

of Linear feet of Public Improvement

of public facilities

Proposed budgets for organizations carrying out Activity:

Responsible Organization

Organization Type

Proposed Budget

31.6

Cuero, City of

LMI%:

Local Government

1635

\$ 276,230.64

Location Description:

Construction shall take place in the City of Cuero at Joseph Street, Kathryn Street, and Carolyn Street.

Activity Description:

The City of Cuero shall replace a water main line, add a fire hydrant and water service, and complete associated appurtenances. These activities will meet low to moderate income national objective.

Environmental Assessment: UNDERWAY

Environmental Reviews: None

Activity Attributes: None



Grantee Activity Number: INF_SMID_LMI_20-065-064-

C182_CalhounCounty_F&D

Activity Title: Flood and Drainage

Activity Type:

Rehabilitation/reconstruction of a public improvement

Project Number:

0006

Projected Start Date:

01/19/2020

Project Draw Block by HUD:

Not Blocked

Activity Draw Block by HUD:

Not Blocked

Block Drawdown By Grantee:

Not Blocked

National Objective:

Low/Mod: Benefit to low- and moderate-income persons/families

Activity Status:

Under Way

Project Title:

Local Infrastructure Program

Projected End Date:

08/31/2024

Project Draw Block Date by HUD:

08/18/2024 by Denise Hall

Activity Draw Block Date by HUD:

08/18/2024 by Denise Hall

Total Budget:

Grant Number Total Budget Most Impacted and Distressed Budget

B-17-DM-48-0001 \$ 863,093.00 \$ 0.00
B-18-DP-48-0001 \$ 0.00 \$ 0.00

Total: \$ 863,093.00 \$ 0.00

Other Funds: \$ 0.00

Total: \$ 863,093.00

Benefit Report Type:

Area Benefit (Census)

Ancillary Activities

None

Proposed BeneficiariesTotalLowModLow/Mod%# of Persons18011563.89

Proposed Accomplishments Total

of Elevated Structures

of Linear feet of Public Improvement 21000



LMI%: 41.21

Proposed budgets for organizations carrying out Activity:

Responsible Organization Organization Type Proposed Budget

CALHOUN COUNTY Local Government \$863,093.00

Location Description:

Construction shall take place in Calhoun County at the Drainage Ditch Channel 1.5 Miles west of Lane Road, and Drainage Basin.

Activity Description:

Calhoun County shall install culverts and end treatments, excavate ditches, and complete associated appurtenances. These activities will meet the low to moderate income national objective.

Environmental Assessment: UNDERWAY

Environmental Reviews: None

Activity Attributes: None



Grantee Activity Number: INF_SMID_LMI_20-065-065-

C184_AustinCounty

Activity Title: Street Improvements

Activity Type:

Construction/reconstruction of streets

Project Number:

0006

Projected Start Date:

01/13/2020

Project Draw Block by HUD:

Not Blocked

Activity Draw Block by HUD:

Not Blocked

Block Drawdown By Grantee:

Not Blocked

National Objective:

Low/Mod: Benefit to low- and moderate-income persons/families

Activity Status:

Under Way

Project Title:

Local Infrastructure Program

Projected End Date:

04/07/2024

Project Draw Block Date by HUD:

08/18/2024 by Denise Hall

Activity Draw Block Date by HUD:

08/18/2024 by Denise Hall

Total Budget:

Grant Number Total Budget Most Impacted and Distressed Budget

B-17-DM-48-0001 \$ 3,205,976.00 \$ 0.00
B-18-DP-48-0001 \$ 0.00 \$ 0.00

Total: \$ 3,205,976.00 \$ 0.00

Other Funds: \$ 0.00

Total: \$ 3,205,976.00

Benefit Report Type:

Area Benefit (Census)

Ancillary Activities

None

Proposed BeneficiariesTotalLowModLow/Mod%# of Persons85945452.85

Proposed Accomplishments

of Linear feet of Public Improvement

360

LMI%: 28.97



Responsible Organization

Organization Type

Proposed Budget

Austin County

Local Government

\$ 3,205,976.00

Location Description:

Construction shall take place in Austin County at Wolchik Bridge, Korthauer Bridge, New Bremen Bridge, Yellow Rose Bridge, Peters San Felipe Road and Stockold Road.

Activity Description:

Austin County shall conduct roadway improvements by reconstructing the driving surface, subgrade, and road base by milling, applying asphalt, and striping of several streets and shall complete associated appurtenances. Subrecipient shall also replace and install concrete bridges with slope paving and rip rap and complete associated appurtenances. These activities will meet low to moderate income national objective.

low to moderate income national objective	ve.		
Environmental Assessment:	UNDERWAY		
Environmental Reviews:	None		
Activity Attributes: N	one		
Activity Supporting Documents:	I	None	



Grantee Activity Number: INF_SMID_LMI_20-065-067-

C193 Hempstead SF

Activity Title: Sewer Facilities

Activity Type:

Construction/reconstruction of water/sewer lines or systems

Project Number:

0006

Projected Start Date:

02/13/2020

Project Draw Block by HUD:

Not Blocked

Activity Draw Block by HUD:

Not Blocked

Block Drawdown By Grantee:

Not Blocked

National Objective:

Low/Mod: Benefit to low- and moderate-income persons/families

Activity Status:

Under Way

Project Title:

Local Infrastructure Program

Projected End Date:

04/29/2023

Project Draw Block Date by HUD:

08/18/2024 by Denise Hall

Activity Draw Block Date by HUD:

08/18/2024 by Denise Hall

Total Budget:

Grant Number Total Budget Most Impacted and Distressed Budget

B-17-DM-48-0001 \$ 230,287.34 \$ 0.00
B-18-DP-48-0001 \$ 0.00 \$ 0.00

Total: \$ 230,287.34 \$ 0.00

Other Funds: \$ 0.00

Total: \$ 230,287.34

Benefit Report Type:

Area Benefit (Census)

Ancillary Activities

None

Proposed BeneficiariesTotalLowModLow/Mod%# of Persons27926896.06

Proposed Accomplishments

of public facilities

1

LMI%: 61.28



Responsible OrganizationOrganization TypeProposed BudgetHempsteadUnknown\$ 230,287.34

Location Description:

Construction shall take place in the City of Hempstead at RSVP Lift Station - North of Business HWY 290 at 600 Business Hwy 290 B.

Activity Description:

The City of Hempstead shall install a permanently mounted power generator at the City lift station and complete associated appurtenances. These activities will meet low to moderate income national objective.

Environmental Assessment: UNDERWAY

Environmental Reviews: None

Activity Attributes: None

Activity Supporting Documents: None



Grantee Activity Number: INF_SMID_LMI_20-065-067-

C193 Hempstead WF

Activity Title: Water Facilities

Activity Type:

Construction/reconstruction of water/sewer lines or systems

Project Number:

0006

Projected Start Date:

02/13/2020

Project Draw Block by HUD:

Not Blocked

Activity Draw Block by HUD:

Not Blocked

Block Drawdown By Grantee:

Not Blocked

National Objective:

Low/Mod: Benefit to low- and moderate-income persons/families

Activity Status:

Under Way

Project Title:

Local Infrastructure Program

Projected End Date:

04/29/2023

Project Draw Block Date by HUD:

08/18/2024 by Denise Hall

Activity Draw Block Date by HUD:

08/18/2024 by Denise Hall

Total Budget:

Grant Number Total Budget Most Impacted and Distressed Budget

B-17-DM-48-0001 \$ 191,026.66 \$ 0.00
B-18-DP-48-0001 \$ 0.00 \$ 0.00

Total: \$ 191,026.66 \$ 0.00

Other Funds: \$ 0.00

Total: \$ 191,026.66

Benefit Report Type:

Area Benefit (Census)

Ancillary Activities

None

Proposed BeneficiariesTotalLowModLow/Mod%# of Persons6305452571.77

Proposed Accomplishments Total

of public facilities 1

LMI%: 61.28



Responsible OrganizationOrganization TypeProposed BudgetHempsteadUnknown\$ 191,026.66

Location Description:

Construction shall take place in the City of Hempstead Blasingame Water Treatment Plant - 21898 Blasingame Road.

Activity Description:

The City of Hempstead shall install a permanently mounted power generator at the City water treatment plant and complete associated appurtenances. These activities will meet low to moderate income national objective.

Environmental Assessment: UNDERWAY

Environmental Reviews: None

Activity Attributes: None



Grantee Activity Number: INF_SMID_LMI_20-065-074-C201_Yorktown

Activity Title: Street Improvements

Activity Type:

Construction/reconstruction of streets

Project Number:

0006

Projected Start Date:

02/03/2020

Project Draw Block by HUD:

Not Blocked

Activity Draw Block by HUD:

Not Blocked

Block Drawdown By Grantee:

Not Blocked

National Objective:

Low/Mod: Benefit to low- and moderate-income persons/families

Activity Status:

Under Way

Project Title:

Local Infrastructure Program

Projected End Date:

04/30/2023

Project Draw Block Date by HUD:

08/18/2024 by Denise Hall

Activity Draw Block Date by HUD:

08/18/2024 by Denise Hall

Total Budget:

Grant Number Total Budget Most Impacted and Distressed Budget

B-17-DM-48-0001 \$ 793,105.00 \$ 0.00 B-18-DP-48-0001 \$ 0.00 \$ 0.00

<u>Total:</u> **\$ 793,105.00 \$ 0.00**

Other Funds: \$ 0.00

Total: \$ 793,105.00

Benefit Report Type:

Area Benefit (Census)

Ancillary Activities

None

Proposed Beneficiaries Total Low Mod Low/Mod%

of Persons 56 33 58.93

Proposed Accomplishments

of Linear feet of Public Improvement

2500

LMI%: 35.76



Responsible Organization

Organization Type

Proposed Budget

Yorktown, City of

Local Government

\$ 793,105.00

Location Description:

Construction shall take place in the City of Yorktown at West 6th Street.

Activity Description:

The City of Yorktown shall repair and reconstruct the driving surface, sub-grade, and road base by milling, applying asphalt, and striping of the street with incidental repairs to roadside ditches and shall complete associated appurtenances. These activities will meet low to moderate income national objective.

Environmental Assessment: UNDERWAY

Environmental Reviews: None

Activity Attributes: None



Grantee Activity Number: INF_SMID_LMI_20-065-075-C203_Gonzales_SF

Activity Title: Sewer Facilities

Activity Type:

Construction/reconstruction of water/sewer lines or systems

Project Number:

0006

Projected Start Date:

02/10/2020

Project Draw Block by HUD:

Not Blocked

Activity Draw Block by HUD:

Not Blocked

Block Drawdown By Grantee:

Not Blocked

National Objective:

Low/Mod: Benefit to low- and moderate-income persons/families

Activity Status:

Under Way

Project Title:

Local Infrastructure Program

Projected End Date:

02/28/2024

Project Draw Block Date by HUD:

08/18/2024 by Denise Hall

Activity Draw Block Date by HUD:

08/18/2024 by Denise Hall

Total Budget:

Grant Number Total Budget Most Impacted and Distressed Budget

B-17-DM-48-0001 \$ 852,300.00 \$ 0.00 B-18-DP-48-0001 \$ 0.00 \$ 0.00

<u>Total:</u> **\$852,300.00 \$0.00**

Other Funds: \$ 0.00

Total: \$852,300.00

Benefit Report Type:

Area Benefit (Census)

Ancillary Activities

None

Proposed BeneficiariesTotalLowModLow/Mod%# of Persons3600203556.53

Proposed Accomplishments Total

of Linear feet of Public Improvement 2345

LMI%: 51.18



Responsible Organization

Organization Type

Proposed Budget

Gonzales, City Of Local Government

\$ 852,300.00

Location Description:

Construction shall take place in the City of Gonzales at St. Francis Street - St. Joseph Street to North College Street, North College Street - St. Francis Street to Cuero Street, Cuero Street - North College Street to Church Street, Church Street - Cuero Street to Fischer Street, Fischer Street - Church Street to Tinsley Creek, North College Street - Cuero Street to 270 LF south of Cuero Street and Church Street - Fischer Street to 100 LF south of Fischer Street.

Activity Description:

The City of Gonzales shall install new wastewater lines and connections, relocate waterline and a subsequent portion of the wastewater line, install new manholes and backfill trenches with limestone and hot mix asphaltic concrete, and complete associated appurtenances. These activities will meet low to moderate income national objective.

Environmental Assessment	: UNDERWAY		
Environmental Reviews:	None		
Activity Attributes:	None		
Activity Supporting Documents:		None	



Grantee Activity Number: INF_SMID_LMI_20-065-076-

C218_PointComfort_F&D

Activity Title: Flood and Drainage Facilities

Activity Type:

Rehabilitation/reconstruction of a public improvement

Project Number:

0006

Projected Start Date:

02/05/2020

Project Draw Block by HUD:

Not Blocked

Activity Draw Block by HUD:

Not Blocked

Block Drawdown By Grantee:

Not Blocked

National Objective:

Low/Mod: Benefit to low- and moderate-income persons/families

Activity Status:

Under Way

Project Title:

Local Infrastructure Program

Projected End Date:

04/30/2024

Project Draw Block Date by HUD:

08/18/2024 by Denise Hall

Activity Draw Block Date by HUD:

08/18/2024 by Denise Hall

Total Budget:

Grant Number Total Budget Most Impacted and Distressed Budget

B-17-DM-48-0001 \$ 411,506.43 \$ 0.00
B-18-DP-48-0001 \$ 0.00 \$ 0.00

Total: \$ 411,506.43 \$ 0.00

Other Funds: \$ 0.00

Total: \$ 411,506.43

Benefit Report Type:

Area Benefit (Census)

Ancillary Activities

None

Proposed BeneficiariesTotalLowModLow/Mod%# of Persons41931374.70

Proposed Accomplishments Total

of Elevated Structures

of Linear feet of Public Improvement 1000



Responsible Organization Organization Type Proposed Budget

Point Comfort City Hall Local Government \$411,506.43

Location Description:

Construction shall take place in the City of Point Comfort at Pease Street Drainage Channel.

Activity Description:

City of Point Comfort shall conduct drainage improvements consisting of ditch regrading, ditch erosion control, and construction of a concrete rip rap drainage and outfall structure and shall complete associated appurtenances. These activities will meet low to moderate income national objective.

Environmental Assessment: UNDERWAY

Environmental Reviews: None

Activity Attributes: None



Grantee Activity Number: INF_SMID_LMI_20-065-076-

C218_PointComfort_SI

Activity Title: Street Improvements

Activity Type:

Construction/reconstruction of streets

Project Number:

0006

Projected Start Date:

02/05/2020

Project Draw Block by HUD:

Not Blocked

Activity Draw Block by HUD:

Not Blocked

Block Drawdown By Grantee:

Not Blocked

National Objective:

Low/Mod: Benefit to low- and moderate-income persons/families

Activity Status:

Under Way

Project Title:

Local Infrastructure Program

Projected End Date:

04/30/2024

Project Draw Block Date by HUD:

08/18/2024 by Denise Hall

Activity Draw Block Date by HUD:

08/18/2024 by Denise Hall

Total Budget:

Grant Number Total Budget Most Impacted and Distressed Budget

B-17-DM-48-0001 \$ 202,740.20 \$ 0.00
B-18-DP-48-0001 \$ 0.00 \$ 0.00

Total: \$ 202,740.20 \$ 0.00

Other Funds: \$ 0.00

Total: \$ 202,740.20

Benefit Report Type:

Area Benefit (Census)

Ancillary Activities

None

Proposed BeneficiariesTotalLowModLow/Mod%# of Persons41931374.70

Proposed Accomplishments Total

of Targeted Section 3 Labor Hours

of Section 3 Labor Hours

of Total Labor Hours

Activity funds eligible for DREF (Ike Only)

of Linear miles of Public Improvement

of Linear feet of Public Improvement

500

LMI%:

Proposed budgets for organizations carrying out Activity:

Responsible Organization

Organization Type
Proposed Budget

Point Comfort City Hall

Local Government

\$ 202,740.20

Location Description:

Construction shall take place in the City of Point Comfort at Murrah Street.

Activity Description:

The City of Point Comfort shall repair and reconstruct several streets by installing geogrid, limestone base, and HMACP and shall complete associated appurtenances. These activities will meet low to moderate income national objective.

Environmental Assessment: UNDERWAY

Environmental Reviews: None

Activity Attributes: None



Grantee Activity Number: INF_SMID_LMI_20-065-076-

C218_PointComfort_WF

Activity Title: Water Facilities

Activity Type:

Construction/reconstruction of water/sewer lines or systems

Project Number:

0006

Projected Start Date:

02/05/2020

Project Draw Block by HUD:

Not Blocked

Activity Draw Block by HUD:

Not Blocked

Block Drawdown By Grantee:

Not Blocked

National Objective:

Low/Mod: Benefit to low- and moderate-income persons/families

Activity Status:

Under Way

Project Title:

Local Infrastructure Program

Projected End Date:

04/30/2024

Project Draw Block Date by HUD:

08/18/2024 by Denise Hall

Activity Draw Block Date by HUD:

08/18/2024 by Denise Hall

Total Budget:

Grant Number Total Budget Most Impacted and Distressed Budget

B-17-DM-48-0001 \$ 418,975.38 \$ 0.00
B-18-DP-48-0001 \$ 0.00 \$ 0.00

Total: \$ 418,975.38 \$ 0.00

Other Funds: \$ 0.00

Total: \$ 418,975.38

Benefit Report Type:

Area Benefit (Census)

Ancillary Activities

None

Proposed BeneficiariesTotalLowModLow/Mod%# of Persons67842262.24

Total

Proposed Accomplishments

of Targeted Section 3 Labor Hours

of Section 3 Labor Hours

4

of Total Labor Hours

Activity funds eligible for DREF (Ike Only)

of Linear miles of Public Improvement

of Linear feet of Public Improvement

of public facilities 1

LMI%: 30

Proposed budgets for organizations carrying out Activity:

Responsible Organization Organization Type Proposed Budget

Point Comfort City Hall Local Government \$418,975.38

Location Description:

Construction shall take place in the City of Point Comfort at Elevated Water Storage Tank.

Activity Description:

The City of Point Comfort shall repair the elevated water storage tank, including making structural repairs, preparing the interior and exterior surface, and painting, and will complete associated appurtenances. These activities will meet low to moderate income national objective.

Environmental Assessment: UNDERWAY

Environmental Reviews: None

Activity Attributes: None



Grantee Activity Number: INF SMID LMI 20-065-079-

C231 ColoradoCounty

Activity Title: Flood and Drainage Facilities

Activity Type:

Rehabilitation/reconstruction of a public improvement

Project Number:

0006

Projected Start Date:

02/25/2020

Project Draw Block by HUD:

Not Blocked

Activity Draw Block by HUD:

Not Blocked

Block Drawdown By Grantee:

Not Blocked

National Objective:

Low/Mod: Benefit to low- and moderate-income persons/families

Activity Status:

Under Way

Project Title:

Local Infrastructure Program

Projected End Date:

04/30/2023

Project Draw Block Date by HUD:

08/18/2024 by Denise Hall

Activity Draw Block Date by HUD:

08/18/2024 by Denise Hall

Total Budget:

Grant Number Total Budget Most Impacted and Distressed Budget

B-17-DM-48-0001 \$ 1,300,095.00 \$ 0.00
B-18-DP-48-0001 \$ 0.00 \$ 0.00

Total: \$ 1,300,095.00 \$ 0.00

Other Funds: \$ 0.00

Total: \$ 1,300,095.00

Benefit Report Type:

Area Benefit (Census)

Ancillary Activities

None

Proposed BeneficiariesTotalLowModLow/Mod%# of Persons31821467.30

Proposed Accomplishments Total

of Elevated Structures

of Linear feet of Public Improvement 1760



LMI%:	45.15
-------	-------

Responsible Organization Organization Type Proposed Budget

Colorado, County of Local Government \$1,300,095.00

Location Description:

Construction shall take place in Colorado County in the City of Alleyton at Camp Street, Old Alleyton Road, Evans Street, Taylor Street, CR 114 Low Water Crossing, CR 16 and Loose Cow Road.

Activity Description:

Colorado County shall remove existing culverts, install new larger culverts and wingwalls with associated ancillary road work, and complete associated appurtenances. These activities will meet low to moderate income national objective.

Environmental Assessment: UNDERWAY

Environmental Reviews: None

Activity Attributes: None



Grantee Activity Number: INF_SMID_LMI_20-065-085-C246_Yoakum_F&D

Activity Title: Flood and Drainage Facilities

Activity Type:

Rehabilitation/reconstruction of a public improvement

Project Number:

0006

Projected Start Date:

05/04/2020

Project Draw Block by HUD:

Not Blocked

Activity Draw Block by HUD:

Not Blocked

Block Drawdown By Grantee:

Not Blocked

National Objective:

Low/Mod: Benefit to low- and moderate-income persons/families

Activity Status:

Under Way

Project Title:

Local Infrastructure Program

Projected End Date:

05/31/2024

Project Draw Block Date by HUD:

08/18/2024 by Denise Hall

Activity Draw Block Date by HUD:

08/18/2024 by Denise Hall

Total Budget:

Grant Number Total Budget Most Impacted and Distressed Budget

B-17-DM-48-0001 \$ 271,992.31 \$ 0.00 B-18-DP-48-0001 \$ 0.00 \$ 0.00

<u>Total:</u> **\$ 271,992.31 \$ 0.00**

Other Funds: \$ 0.00

Total: \$ 271,992.31

Benefit Report Type:

Area Benefit (Census)

Ancillary Activities

None

Proposed Beneficiaries Total Low Mod Low/Mod%

of Persons 5300 2825 53.30

Proposed Accomplishments Total

of Elevated Structures

of Linear feet of Public Improvement 500

LMI%: 45.9



Responsible Organization

Organization Type

Proposed Budget

YOAKUM, CITY OF

Local Government

\$ 271,992.31

Location Description:

Construction shall take place in the City of Yoakum at Unnamed Tributary to Big Brushy Creek.

Activity Description:

The City of Yoakum shall install a concrete-lined ditch and rip rap, realign the current ditch, provide erosion control, clear vegetation, and complete associated appurtenances. These activities will meet low to moderate income national objective.

Environmental Assessment: UNDERWAY

Environmental Reviews: None

Activity Attributes: None



Grantee Activity Number: INF SMID LMI 20-065-085-C246 Yoakum PF

Activity Title: Public Facilities

Activity Type:

Rehabilitation/reconstruction of public facilities

Project Number:

0006

Projected Start Date:

05/03/2020

Project Draw Block by HUD:

Not Blocked

Activity Draw Block by HUD:

Not Blocked

Block Drawdown By Grantee:

Not Blocked

National Objective:

Low/Mod: Benefit to low- and moderate-income persons/families

Activity Status:

Under Way

Project Title:

Local Infrastructure Program

Projected End Date:

05/30/2024

Project Draw Block Date by HUD:

08/18/2024 by Denise Hall

Activity Draw Block Date by HUD:

08/18/2024 by Denise Hall

Total Budget:

Grant Number Total Budget Most Impacted and Distressed Budget

B-17-DM-48-0001 \$ 400,093.26 \$ 0.00 B-18-DP-48-0001 \$ 0.00 \$ 0.00

\$ 400,093.26 Total: \$ 0.00

Other Funds: \$ 0.00

Total: \$ 400,093.26

Benefit Report Type:

Area Benefit (Census)

Ancillary Activities

None

Proposed Beneficiaries Total Mod Low/Mod% Low # of Persons 10600 5650 53.30

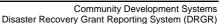
671

Proposed Accomplishments Total

of Targeted Section 3 Labor Hours

of Section 3 Labor Hours

of Total Labor Hours



of Elevated Structures

of Non-business Organizations benefitting

of public facilities 23

Proposed budgets for organizations carrying out Activity:

Responsible Organization

Organization Type

Proposed Budget

YOAKUM, CITY OF

Local Government

\$ 400,093.26

Location Description:

Construction shall take place in the City of Yoakum at Yoakum Fire Station, South Street, Electrical Substation, Circuit 130, Circuit 180 and Circuit 170.

Activity Description:

The City of Yoakum shall install a permanently mounted power generator and transfer switch at the City Fire Station and complete associated appurtenances. Subrecipient shall install a SCADA system, replace power poles, and complete associated appurtenances. These activities will meet low to moderate income national objective.

Environmental Assessment: UNDERWAY

Environmental Reviews: None

Activity Attributes: None



Grantee Activity Number: INF_SMID_LMI_20-065-085-C246_Yoakum_SF

Activity Title: Sewer Facilities

Activity Type:

Construction/reconstruction of water/sewer lines or systems

Project Number:

0006

Projected Start Date:

05/03/2020

Project Draw Block by HUD:

Not Blocked

Activity Draw Block by HUD:

Not Blocked

Block Drawdown By Grantee:

Not Blocked

National Objective:

Low/Mod: Benefit to low- and moderate-income persons/families

Activity Status:

Under Way

Project Title:

Local Infrastructure Program

Projected End Date:

05/30/2024

Project Draw Block Date by HUD:

08/18/2024 by Denise Hall

Activity Draw Block Date by HUD:

08/18/2024 by Denise Hall

Total Budget:

Grant Number Total Budget Most Impacted and Distressed Budget

B-17-DM-48-0001 \$ 106,895.70 \$ 0.00
B-18-DP-48-0001 \$ 0.00 \$ 0.00

Total: \$ 106,895.70 \$ 0.00

Other Funds: \$ 0.00

Total: \$ 106,895.70

Benefit Report Type:

Area Benefit (Census)

Ancillary Activities

None

Proposed Beneficiaries Total Low Mod Low/Mod%

of Persons 5300 2825 53.30

Proposed Accomplishments

of public facilities

Total

LMI%: 45.9



Responsible Organization

Organization Type

Proposed Budget

YOAKUM, CITY OF

Local Government

\$ 106,895.70

Location Description:

Construction shall take place in the City of Yoakum at Hickey Street Lift Station , Yoakum Waste Water Treatment Plant, HWY 111 Lift Station FM 318 Lift Station.

Activity Description:

The City of Yoakum shall install a SCADA system and complete associated appurtenances. These activities will meet low to moderate income national objective.

Environmental Assessment: UNDERWAY

Environmental Reviews: None

Activity Attributes: None



Grantee Activity Number: INF_SMID_LMI_20-065-085-C246_Yoakum_SI

Activity Title: Street Improvements

Activity Type:

Construction/reconstruction of streets

Project Number:

0006

Projected Start Date:

05/03/2020

Project Draw Block by HUD:

Not Blocked

Activity Draw Block by HUD:

Not Blocked

Block Drawdown By Grantee:

Not Blocked

National Objective:

Low/Mod: Benefit to low- and moderate-income persons/families

Activity Status:

Under Way

Project Title:

Local Infrastructure Program

Projected End Date:

05/30/2024

Project Draw Block Date by HUD:

08/18/2024 by Denise Hall

Activity Draw Block Date by HUD:

08/18/2024 by Denise Hall

Total Budget:

Grant Number Total Budget Most Impacted and Distressed Budget

B-17-DM-48-0001 \$ 481,555.86 \$ 0.00 B-18-DP-48-0001 \$ 0.00 \$ 0.00

<u>Total:</u> **\$ 481,555.86 \$ 0.00**

Other Funds: \$ 0.00

Total: \$ 481,555.86

Benefit Report Type:

Area Benefit (Census)

Ancillary Activities

None

Proposed Beneficiaries Total Low Mod Low/Mod%

of Persons 5300 2825 53.30

Proposed Accomplishments

of Linear feet of Public Improvement

765

LMI%: 45.9



Responsible Organization

Organization Type

Proposed Budget

YOAKUM, CITY OF

Local Government

\$ 481,555.86

Location Description:

Construction shall take place in the City of Yoakum at Dunn Street and Unnamed Road within the Wastewater Treatment Plant Site.

Activity Description:

The City of Yoakum shall repair and reconstruct the driving surface, sub-grade, and road base of several streets by milling, applying asphalt, and regrading earthen and concrete swale, with incidental repairs to roadside ditches and storm sewer pipes, and shall complete associated appurtenances. These activities will meet low to moderate income national objective.

Environmental Assessment: UNDERWAY

Environmental Reviews: None

Activity Attributes: None



Grantee Activity Number: INF_SMID_LMI_20-065-085-C246_Yoakum_WF

Activity Title: Water Facilities

Activity Type:

Construction/reconstruction of water/sewer lines or systems

Project Number:

0006

Projected Start Date:

05/03/2020

Project Draw Block by HUD:

Not Blocked

Activity Draw Block by HUD:

Not Blocked

Block Drawdown By Grantee:

Not Blocked

National Objective:

Low/Mod: Benefit to low- and moderate-income persons/families

Activity Status:

Under Way

Project Title:

Local Infrastructure Program

Projected End Date:

05/30/2024

Project Draw Block Date by HUD:

08/18/2024 by Denise Hall

Activity Draw Block Date by HUD:

08/18/2024 by Denise Hall

Total Budget:

Grant Number Total Budget Most Impacted and Distressed Budget

B-17-DM-48-0001 \$ 159,405.87 \$ 0.00 B-18-DP-48-0001 \$ 0.00 \$ 0.00

<u>Total:</u> **\$ 159,405.87 \$ 0.00**

Other Funds: \$ 0.00

Total: \$ 159,405.87

Benefit Report Type:

Area Benefit (Census)

Ancillary Activities

None

Proposed Beneficiaries Total Low Mod Low/Mod%

of Persons 5300 2825 53.30

Proposed Accomplishments
of public facilities

5

LMI%: 45.9



Responsible Organization

Organization Type

Proposed Budget

YOAKUM, CITY OF

Local Government

\$ 159,405.87

Location Description:

Construction shall take place in the City of Yoakum at Yoakum City Hall, Yoakum Street Elevated Tank, Airport Road Pressure Monitor, Water Well #5, Park Water Plant, Laredo Street Elevated Tank, Carroll Drive Pressure Monitor, Brushy Creek Water Treatment Plant and Water Well #7.

Activity Description:

The City of Yoakum shall install a SCADA system and complete associated appurtenances. These activities will meet low to moderate income national objective.

Environmental Assessment	: UNDERWAY		
Environmental Reviews:	None		
Activity Attributes:	None		
Activity Supporting Documents:		None	



Grantee Activity Number: INF SMID LMI 20-065-096-

C267 JacksonCounty

Activity Title: Street Improvements

Activity Type:

Construction/reconstruction of streets

Project Number:

0006

Projected Start Date:

03/04/2020

Project Draw Block by HUD:

Not Blocked

Activity Draw Block by HUD:

Not Blocked

Block Drawdown By Grantee:

Not Blocked

National Objective:

Low/Mod: Benefit to low- and moderate-income persons/families

Activity Status:

Under Way

Project Title:

Local Infrastructure Program

Projected End Date:

12/31/2023

Project Draw Block Date by HUD:

08/18/2024 by Denise Hall

Activity Draw Block Date by HUD:

08/18/2024 by Denise Hall

Total Budget:

Grant Number Most Impacted and Distressed Budget Total Budget

B-17-DM-48-0001 \$ 805,341.98 \$ 0.00 B-18-DP-48-0001 \$ 0.00 \$ 0.00 Total: \$ 805,341.98 \$ 0.00

Other Funds: \$ 0.00

Total: \$ 805,341.98

Benefit Report Type:

Area Benefit (Census)

Ancillary Activities

None

Proposed Beneficiaries Total Mod Low Low/Mod% 202 # of Persons 365 55.34

Proposed Accomplishments Total

of Targeted Section 3 Labor Hours

of Section 3 Labor Hours



of Total Labor Hours

Activity funds eligible for DREF (Ike Only)

of Linear miles of Public Improvement

of Linear feet of Public Improvement

LMI%: 38

15585

Proposed budgets for organizations carrying out Activity:

Responsible Organization Organization Type Proposed Budget

Jackson, County of Local Government \$805,341.98

Location Description:

Construction shall take place in Jackson County at CR 273 Road Improvement, Park Street, 4th Street, Lavaca Street and Navidad Street.

Activity Description:

Jackson County shall repair and reconstruct the driving surface, sub-grade, and road base; conduct ditch excavation and grading; install culverts; and complete all associated appurtenances. Improvements inclue 16,480 linear feet. These activities will meet low to moderate income national objective.

Environmental Assessment: UNDERWAY

Environmental Reviews: None

Activity Attributes: None



Grantee Activity Number: INF_SMID_LMI_20-065-099-

C271_GoliadCounty_SI

Activity Title: Street Improvements

Activity Type:

Construction/reconstruction of streets

Project Number:

0006

Projected Start Date:

03/04/2020

Project Draw Block by HUD:

Not Blocked

Activity Draw Block by HUD:

Not Blocked

Block Drawdown By Grantee:

Not Blocked

National Objective:

Low/Mod: Benefit to low- and moderate-income persons/families

Activity Status:

Under Way

Project Title:

Local Infrastructure Program

Projected End Date:

01/31/2024

Project Draw Block Date by HUD:

08/18/2024 by Denise Hall

Activity Draw Block Date by HUD:

08/18/2024 by Denise Hall

Total Budget:

Grant Number Total Budget Most Impacted and Distressed Budget

B-17-DM-48-0001 \$ 325,032.75 \$ 0.00
B-18-DP-48-0001 \$ 0.00 \$ 0.00

Total: \$ 325,032.75 \$ 0.00

Other Funds: \$ 0.00

Total: \$ 325,032.75

Benefit Report Type:

Area Benefit (Census)

Ancillary Activities

None

Proposed Beneficiaries Total Low Mod Low/Mod%

of Persons 1015 580 57.14

Proposed Accomplishments

of Linear feet of Public Improvement

7281

LMI%: 24.62



Responsible Organization

Organization Type

Proposed Budget

Goliad, County of

Local Government

\$ 325,032.75

Location Description:

Construction will take place in Goliad County at Pepe Road, Ramirez Road, Barnard Road, Camino La Bahia, San Fernando Road, Cortines Road, Perez Road and Hernandez Road.

Activity Description:

Goliad County shall remove existing asphalt pavement, scarify and reshape base material, install new hot mix asphalt concrete pavement with incidental repairs to roadside ditches, and complete associated appurtenances. These activities will meet low to moderate income national objective.

Environmental Assessment: UNDERWAY

Environmental Reviews: None

Activity Attributes: None



Grantee Activity Number: INF_SMID_LMI_20-065-099-

C271 GoliadCounty WF

Activity Title: Water Facilities

Activity Type:

Construction/reconstruction of water/sewer lines or systems

Project Number:

0006

Projected Start Date:

03/04/2020

Project Draw Block by HUD:

Not Blocked

Activity Draw Block by HUD:

Not Blocked

Block Drawdown By Grantee:

Not Blocked

National Objective:

Low/Mod: Benefit to low- and moderate-income persons/families

Activity Status:

Under Way

Project Title:

Local Infrastructure Program

Projected End Date:

05/31/2023

Project Draw Block Date by HUD:

08/18/2024 by Denise Hall

Activity Draw Block Date by HUD:

08/18/2024 by Denise Hall

Total Budget:

Grant Number Total Budget Most Impacted and Distressed Budget

B-17-DM-48-0001 \$ 190,025.34 \$ 0.00
B-18-DP-48-0001 \$ 0.00 \$ 0.00

Total: \$ 190,025.34 \$ 0.00

Other Funds: \$ 0.00

Total: \$ 190,025.34

Benefit Report Type:

Area Benefit (Census)

Ancillary Activities

None

Proposed BeneficiariesTotalLowModLow/Mod%# of Persons26717665.92

Proposed Accomplishments

of public facilities

2

LMI%: 24.62



Goliad, County of Local Government \$ 190,025.34

Location Description:

Construction will take place in Goliad County at La Bahia Water Well and Berclair Water Well.

Activity Description:

Goliad County shall install new permanent generators and complete associated appurtenances. These activities will meet low to moderate income national objective.

Environmental Assessment: UNDERWAY

Environmental Reviews: None

Activity Attributes: None



Grantee Activity Number: INF SMID LMI 20-065-100-

C273 GrimesCounty

Activity Title: Flood and Drainage Facilities

Activity Type:

Rehabilitation/reconstruction of a public improvement

Project Number:

0006

Projected Start Date:

02/20/2020

Project Draw Block by HUD:

Not Blocked

Activity Draw Block by HUD:

Not Blocked

Block Drawdown By Grantee:

Not Blocked

National Objective:

Low/Mod: Benefit to low- and moderate-income persons/families

Activity Status:

Under Way

Project Title:

Local Infrastructure Program

Projected End Date:

04/30/2023

Project Draw Block Date by HUD:

08/18/2024 by Denise Hall

Activity Draw Block Date by HUD:

08/18/2024 by Denise Hall

Total Budget:

Grant Number Total Budget Most Impacted and Distressed Budget

B-17-DM-48-0001 \$ 335,097.78 \$ 0.00
B-18-DP-48-0001 \$ 0.00 \$ 0.00

Total: \$ 335,097.78 \$ 0.00

Other Funds: \$ 0.00

Total: \$ 335,097.78

Benefit Report Type:

Area Benefit (Census)

Ancillary Activities

None

Proposed BeneficiariesTotalLowModLow/Mod%# of Persons31419160.83

Proposed Accomplishments Total

of Elevated Structures

of Linear feet of Public Improvement 4800



LMI%:	40.08
-------	-------

Responsible Organization Organization Type Proposed Budget

Grimes County Local Government \$335,097.78

Location Description:

Construction shall take place in Grimes County at Magan Road, Northwest Passage, CR 180, Pine Lane and CR 351.

Activity Description:

Grimes County shall replace storm sewer culverts, regrade roadside ditches, install outfall ditches with associated pavement repair, and complete associated appurtenances. These activities will meet low to moderate income national objective.

Environmental Assessment: UNDERWAY

Environmental Reviews: None

Activity Attributes: None



Grantee Activity Number: INF_SMID_LMI_20-065-103-C278_Seadrift_PF

Activity Title: Public Facilities

Activity Type:

Rehabilitation/reconstruction of public facilities

Project Number:

0006

Projected Start Date:

03/09/2020

Project Draw Block by HUD:

Not Blocked

Activity Draw Block by HUD:

Not Blocked

Block Drawdown By Grantee:

Not Blocked

National Objective:

Low/Mod: Benefit to low- and moderate-income persons/families

Activity Status:

Under Way

Project Title:

Local Infrastructure Program

Projected End Date:

08/31/2025

Project Draw Block Date by HUD:

08/18/2024 by Denise Hall

Activity Draw Block Date by HUD:

08/18/2024 by Denise Hall

Total Budget:

Grant Number Total Budget Most Impacted and Distressed Budget

B-17-DM-48-0001 \$ 811,571.40 \$ 0.00 B-18-DP-48-0001 \$ 0.00 \$ 0.00

<u>Total:</u> **\$ 811,571.40 \$ 0.00**

Other Funds: \$ 0.00

Total: \$811,571.40

Benefit Report Type:

Area Benefit (Census)

Ancillary Activities

None

Proposed Beneficiaries Total Low Mod Low/Mod%

of Persons 3070 1740 56.68

Proposed Accomplishments Total

of Elevated Structures

of public facilities 6

LMI%: 34.94



Responsible Organization

Organization Type

Proposed Budget

\$811,571.40

Seadrift Unknown

Location Description:

Construction shall take place in the City of Seadrift at Bayfront Park Seawall, Bayfront Park Pier, Bayfront Park Restroom, Bayfront Park Shoreline, Municipal Harbor Mooring and Jetty, Seadrift Community Center and Seadrift Visitors Center. Fire Protection Facilities and Equipment - Seadrift Fire Station - 102 E. Dallas Avenue.

Activity Description:

The City of Seadrift shall reconstruct a damaged seawall by installing reinforced concrete panels, reinforced dead man and tiebacks, reinforced concrete cap, a reinforced concrete sidewalk, and a storm drainage system with associated street repair; reconstruct a pier by removing and replacing wooden light poles, supports, and pier pilings; reconstruct a park restroom by installing a foundation subgrade, pre-fab two-stall restroom facility, reinforced concrete ADA parking, sodding, pile foundation, and a retaining wall; install limestone rip-rap at the jetty and shoreline; install a turnaround; replace pilings and moorings; repair and backfill a bulkhead; install backfill and rip-rap; remove and replace wooden footbridge rail; install sodding and concrete erosion matt; install hurricane storm shutters; and complete associated appurtenances. Subrecipient shall install a generator and hurricane shutters and shall complete associated appurtenances. These activities will meet low to moderate income national objective.

national objective.	ete associated appurteriances. These activities will meet low to moderate income
Environmental Assessment	: UNDERWAY
Environmental Reviews:	None
Activity Attributes:	None
Activity Supporting Documents:	None



Grantee Activity Number: INF SMID LMI 20-065-103-C278 Seadrift SF

Activity Title: Sewer Facilities

Activity Type:

Construction/reconstruction of water/sewer lines or systems

Project Number:

0006

Projected Start Date:

03/09/2020

Project Draw Block by HUD:

Not Blocked

Activity Draw Block by HUD:

Not Blocked

Block Drawdown By Grantee:

Not Blocked

National Objective:

Low/Mod: Benefit to low- and moderate-income persons/families

Activity Status:

Under Way

Project Title:

Local Infrastructure Program

Projected End Date:

08/31/2025

Project Draw Block Date by HUD:

08/18/2024 by Denise Hall

Activity Draw Block Date by HUD:

08/18/2024 by Denise Hall

Total Budget:

Grant Number Total Budget Most Impacted and Distressed Budget

B-17-DM-48-0001 \$ 27,137.50 \$ 0.00 B-18-DP-48-0001 \$ 0.00 \$ 0.00

Total: **\$ 27,137.50** \$ 0.00

Other Funds: \$ 0.00

Total: \$ 27,137.50

Benefit Report Type:

Area Benefit (Census)

Ancillary Activities

None

Proposed Beneficiaries Total Mod Low/Mod% Low # of Persons 1535 870 56.68

Proposed Accomplishments Total

of Targeted Section 3 Labor Hours

of Section 3 Labor Hours

of Total Labor Hours

Activity funds eligible for DREF (Ike Only)
of Linear miles of Public Improvement
of Linear feet of Public Improvement

of public facilities 6

LMI%: 34.94

Proposed budgets for organizations carrying out Activity:

Seadrift Unknown \$27,137.50

Location Description:

Construction shall take place in the City of Seadrift at Quick Connect #1 - Approx. 900 LF west of HWY 185, Quick Connect #2 - 203 Rose Street, Quick Connect #3 - 102 Grape Street, Quick Connect #4 - 301 Orange Street, Quick Connect #5 - 703 2nd Street, and Quick Connect #7 - 211-101 Bay Avenue.

Activity Description:

The City of Seadrift shall install generator quick-connect transfer switches, raise the control panel and rack above the base flood elevation, and complete associated appurtenances. These activities will meet low to moderate income national objective.

Environmental Assessment: UNDERWAY

Environmental Reviews: None

Activity Attributes: None



Grantee Activity Number: INF_SMID_LMI_20-065-103-C278_Seadrift_WF

Activity Title: Water Facilities

Activity Type:

Construction/reconstruction of water/sewer lines or systems

Project Number:

0006

Projected Start Date:

03/09/2020

Project Draw Block by HUD:

Not Blocked

Activity Draw Block by HUD:

Not Blocked

Block Drawdown By Grantee:

Not Blocked

National Objective:

Low/Mod: Benefit to low- and moderate-income persons/families

Activity Status:

Under Way

Project Title:

Local Infrastructure Program

Projected End Date:

08/31/2025

Project Draw Block Date by HUD:

08/18/2024 by Denise Hall

Activity Draw Block Date by HUD:

08/18/2024 by Denise Hall

Total Budget:

Grant Number Total Budget Most Impacted and Distressed Budget

B-17-DM-48-0001 \$ 699,562.10 \$ 0.00 B-18-DP-48-0001 \$ 0.00 \$ 0.00

<u>Total:</u> **\$ 699,562.10 \$ 0.00**

Other Funds: \$ 0.00

Total: \$ 699,562.10

Benefit Report Type:

Area Benefit (Census)

Ancillary Activities

None

Proposed Beneficiaries Total Low Mod Low/Mod%

of Persons 1535 870 56.68

Proposed Accomplishments
of public facilities

2

LMI%: 34.94



Responsible OrganizationOrganization TypeProposed BudgetSeadriftUnknown\$ 699,562.10

adriit Un

Location Description:

Construction shall take place in the City of Seadrift at Water Storage Tanks - 104 E. Dallas Avenue.

Activity Description:

The City of Seadrift shall install two ground storage tanks, each with a capacity of 80,000 gallons of water, with ancillary piping and connections and shall complete associated appurtenances. These activities will meet low to moderate income national objective.

Environmental Assessment: UNDERWAY

Environmental Reviews: None

Activity Attributes: None



Grantee Activity Number: INF SMID LMI 20-065-104-

C279_WalkerCounty

Activity Title: Street Improvements

Activity Type:

Construction/reconstruction of streets

Project Number:

0006

Projected Start Date:

03/23/2020

Project Draw Block by HUD:

Not Blocked

Activity Draw Block by HUD:

Not Blocked

Block Drawdown By Grantee:

Not Blocked

National Objective:

Low/Mod: Benefit to low- and moderate-income persons/families

Activity Status:

Under Way

Project Title:

Local Infrastructure Program

Projected End Date:

09/30/2024

Project Draw Block Date by HUD:

08/18/2024 by Denise Hall

Activity Draw Block Date by HUD:

08/18/2024 by Denise Hall

Total Budget:

Grant Number Total Budget Most Impacted and Distressed Budget

B-17-DM-48-0001 \$ 4,352,483.72 \$ 0.00
B-18-DP-48-0001 \$ 0.00 \$ 0.00

Total: \$ 4,352,483.72 \$ 0.00

Other Funds: \$ 0.00

Total: \$ 4,352,483.72

Benefit Report Type:

Area Benefit (Census)

Ancillary Activities

None

Proposed BeneficiariesTotalLowModLow/Mod%# of Persons56137166.13

Proposed Accomplishments

of Linear feet of Public Improvement

45700

LMI%: 39.99



Responsible Organization

Organization Type

Proposed Budget

Walker County

Unknown

\$ 4,352,483.72

Location Description:

Construction shall take place in Walker County at Oak Trail Road, Raintree Street, Roark Road, Whippoorwill Street, M. Williams Road, Williams Road, Wire Road Loop, Koonce Road, Plantation Road, Phelps Creek Drive, Phelps Slab Road, Harding Street and Southwood Drive.

Activity Description:

Walker County shall repair and reconstruct the driving surface, sub-grade, and road base by milling, applying asphalt, and striping of several streets with incidental repairs to roadside ditches and shall complete associated appurtenances. These activities will meet low to moderate income national objective.

activities will meet low to moderate income national objective.					
Environmental Assessment:	UNDERWAY				
Environmental Reviews:	None				
Activity Attributes:	None				
Activity Supporting Documents:		None			



Grantee Activity Number: INF SMID LMI 20-065-108-C295 Palacios

Activity Title: Street Improvements

Activity Type:

Construction/reconstruction of streets

Project Number:

0006

Projected Start Date:

04/09/2020

Project Draw Block by HUD:

Not Blocked

Activity Draw Block by HUD:

Not Blocked

Block Drawdown By Grantee:

Not Blocked

National Objective:

Low/Mod: Benefit to low- and moderate-income persons/families

Activity Status:

Under Way

Project Title:

Local Infrastructure Program

Projected End Date:

06/30/2023

Project Draw Block Date by HUD:

08/18/2024 by Denise Hall

Activity Draw Block Date by HUD:

08/18/2024 by Denise Hall

Total Budget:

Grant Number Total Budget Most Impacted and Distressed Budget

B-17-DM-48-0001 \$ 1,415,655.00 \$ 0.00 B-18-DP-48-0001 \$ 0.00 \$ 0.00

\$ 1,415,655.00 Total: \$ 0.00

Other Funds: \$ 0.00

Total: \$ 1,415,655.00

Benefit Report Type:

Area Benefit (Census)

Ancillary Activities

None

Proposed Beneficiaries Total Mod Low/Mod% Low # of Persons 184 104 56.52

Proposed Accomplishments

of Targeted Section 3 Labor Hours

of Section 3 Labor Hours

of Total Labor Hours

Total



Activity funds eligible for DREF (Ike Only)

of Linear miles of Public Improvement

of Linear feet of Public Improvement 9820

LMI%: 36.88

Proposed budgets for organizations carrying out Activity:

Responsible Organization

Organization Type

Proposed Budget

Palacios

Unknown

\$ 1,415,655.00

Location Description:

Construction shall take place in the Clty of Palacios at Gray St., Elizabeth Ave., Beecher Ave., E. Texas Ave., Harrison Street, State Hwy 35, and East Austin Avenue.

Activity Description:

The City of Palacios shall repair and reconstruct the driving surface, sub-grade, and road base by applying prime coat seal and asphalt; replace and install culverts, including driveway culverts and inlets; adjust manhole rings and covers; regrade roadside ditches; and complete associated appurtenances. These activities will meet low to moderate income national objective.

Environmental Assessment: UNDERWAY

Environmental Reviews: None

Activity Attributes: None



Grantee Activity Number: INF_SMID_LMI_20-065-111-C308_MilamCounty

Activity Title: Flood and Drainage Facilities

Activity Type:

Rehabilitation/reconstruction of a public improvement

Project Number:

0006

Projected Start Date:

04/08/2020

Project Draw Block by HUD:

Not Blocked

Activity Draw Block by HUD:

Not Blocked

Block Drawdown By Grantee:

Not Blocked

National Objective:

Low/Mod: Benefit to low- and moderate-income persons/families

Activity Status:

Under Way

Project Title:

Local Infrastructure Program

Projected End Date:

06/30/2024

Project Draw Block Date by HUD:

08/18/2024 by Denise Hall

Activity Draw Block Date by HUD:

08/18/2024 by Denise Hall

Total Budget:

Grant Number Total Budget Most Impacted and Distressed Budget

B-17-DM-48-0001 \$ 357,000.00 \$ 0.00 B-18-DP-48-0001 \$ 0.00 \$ 0.00

<u>Total:</u> **\$ 357,000.00 \$ 0.00**

Other Funds: \$ 0.00

Total: \$ 357,000.00

Benefit Report Type:

Area Benefit (Census)

Ancillary Activities

None

Proposed Beneficiaries Total Low Mod Low/Mod%

of Persons 82 66 80.49

Proposed Accomplishments Total

of Elevated Structures

of Linear feet of Public Improvement 750

LMI%: 66.47



Responsible OrganizationOrganization TypeProposed BudgetMilam CountyUnknown\$ 357,000.00

Location Description:

Construction shall take place in Milam County at W. Bell Avenue and W. Davilla Avenue.

Activity Description:

Milam County shall replace current drainage culverts with new box culverts, concrete pipes, wingwalls, riprap, rock filter dams, and concrete paving and shall complete associated appurtenances. These activities will meet low to moderate income national objective.

Environmental Assessment: UNDERWAY

Environmental Reviews: None

Activity Attributes: None



Grantee Activity Number: INF_SMID_LMI_20-065-112-

C309 Waelder F&D

Activity Title: Flood and Drainage Facilities

Activity Type:

Rehabilitation/reconstruction of a public improvement

Project Number:

0006

Projected Start Date:

03/25/2020

Project Draw Block by HUD:

Not Blocked

Activity Draw Block by HUD:

Not Blocked

Block Drawdown By Grantee:

Not Blocked

National Objective:

Low/Mod: Benefit to low- and moderate-income persons/families

Activity Status:

Under Way

Project Title:

Local Infrastructure Program

Projected End Date:

06/30/2024

Project Draw Block Date by HUD:

08/18/2024 by Denise Hall

Activity Draw Block Date by HUD:

08/18/2024 by Denise Hall

Total Budget:

Grant Number Total Budget Most Impacted and Distressed Budget

B-17-DM-48-0001 \$ 387,000.00 \$ 0.00
B-18-DP-48-0001 \$ 0.00 \$ 0.00

Total: \$ 387,000.00 \$ 0.00

Other Funds: \$ 0.00

Total: \$ 387,000.00

Benefit Report Type:

Area Benefit (Census)

Ancillary Activities

None

Proposed Beneficiaries Total Low Mod Low/Mod%

of Persons 827 732 88.51

Proposed Accomplishments

of Targeted Section 3 Labor Hours

of Section 3 Labor Hours

Total



of Total Labor Hours

of Elevated Structures

Activity funds eligible for DREF (Ike Only)

of cable feet of public utility

of Linear miles of Public Improvement

of Linear feet of Public Improvement 13940

LMI%: 49.66

Proposed budgets for organizations carrying out Activity:

Responsible Organization Organization Type Proposed Budget

Waelder, City of Local Government \$387,000.00

Location Description:

Construction shall take place in the City of Waelder at N 5th St, N Ave. C, N 4th St, N Ave. C, N 4th St, NW 3rd St, Avenue B, NW 2nd St, N Ave. D, North Side of NW 1st St, South Side of NW 1st St, S Railroad St, S. Ave B, Avenue C, South Side of S 1st St, North Side of S 1st St, South Side of Eleanor Roosevelt St, North Side of Eleanor Roosevelt St, Ralph Bunch St, N Ave. H, NE 2nd St, N 3rd St, East Side of Ave. G, West Side of Ave. G, South Side of N 4th St, North Side of N 4th St, Concrete Valley Drain 1 - 9, S 1st St Intersection, East Side of Ave. C, East Side of N. Ave. D, Avenue G Intersection, South Side of S Railroad St, East Side of NW 2nd St, North Side of NW 2nd St, South Side of N 5th St, South Side of N 5th St, East Side of Ave. G, North Side of N 3rd St.

Activity Description:

The City of Waelder shall enlarge, reshape, and regrade ditches throughout the city; install concrete valley drains and drainage piping; and complete associated appurtenances. These activities will meet low to moderate income national objective.

Environmental Assessment: UNDERWAY

Environmental Reviews: None

Activity Attributes: None



Grantee Activity Number: INF_SMID_LMI_20-065-112-C309_Waelder_SF

Activity Title: Sewer Facilities

Activity Type:

Construction/reconstruction of water/sewer lines or systems

Project Number:

0006

Projected Start Date:

03/25/2020

Project Draw Block by HUD:

Not Blocked

Activity Draw Block by HUD:

Not Blocked

Block Drawdown By Grantee:

Not Blocked

National Objective:

Low/Mod: Benefit to low- and moderate-income persons/families

Activity Status:

Under Way

Project Title:

Local Infrastructure Program

Projected End Date:

06/30/2024

Project Draw Block Date by HUD:

08/18/2024 by Denise Hall

Activity Draw Block Date by HUD:

08/18/2024 by Denise Hall

Total Budget:

Grant Number Total Budget Most Impacted and Distressed Budget

B-17-DM-48-0001 \$ 236,785.00 \$ 0.00 B-18-DP-48-0001 \$ 0.00 \$ 0.00

<u>Total:</u> **\$ 236,785.00 \$ 0.00**

Other Funds: \$ 0.00

Total: \$ 236,785.00

Benefit Report Type:

Area Benefit (Census)

Ancillary Activities

None

Proposed Beneficiaries Total Low Mod Low/Mod%

of Persons 827 732 88.51

Proposed Accomplishments
of public facilities

7

LMI%: 49.66



Responsible Organization

Organization Type

Proposed Budget

Waelder, City of

Local Government

\$ 236,785.00

Location Description:

Construction shall take place in the City of Waedler at Wastewater Treatment Plant, Ralph Bunch Lift Station, Hwy 90 East Lift Station, FM 1680 Lift Station, Park Lift Station, Government Housing Lift Station and CR 141 Lift Station.

Activity Description:

The City of Waelder shall install a permanent generator at the wastewater treatment plant, install manual transfer switches at lift stations throughout the city, and complete associated appurtenances. These activities will meet low to moderate income national objective.

Environmental Assessment: UNDERWAY

Environmental Reviews: None

Activity Attributes: None



Grantee Activity Number: INF_SMID_LMI_20-065-123-

C430_MatagordaCounty_F&D

Activity Title: Flood and Drainage Facilities

Activity Type:

Rehabilitation/reconstruction of a public improvement

Project Number:

0006

Projected Start Date:

06/10/2020

Project Draw Block by HUD:

Not Blocked

Activity Draw Block by HUD:

Not Blocked

Block Drawdown By Grantee:

Not Blocked

National Objective:

Low/Mod: Benefit to low- and moderate-income persons/families

Activity Status:

Under Way

Project Title:

Local Infrastructure Program

Projected End Date:

08/31/2025

Project Draw Block Date by HUD:

08/18/2024 by Denise Hall

Activity Draw Block Date by HUD:

08/18/2024 by Denise Hall

Total Budget:

Grant Number Total Budget Most Impacted and Distressed Budget

B-17-DM-48-0001 \$ 2,781,445.00 \$ 0.00
B-18-DP-48-0001 \$ 0.00 \$ 0.00

Total: \$ 2,781,445.00 \$ 0.00

Other Funds: \$ 0.00

Total: \$ 2,781,445.00

Benefit Report Type:

Area Benefit (Census)

Ancillary Activities

None

Proposed BeneficiariesTotalLowModLow/Mod%# of Persons79144856.64

Proposed Accomplishments Total

of Elevated Structures

of Linear feet of Public Improvement 47403



Responsible Organization Organization Type Proposed Budget

Matagorda County Unknown \$ 2,781,445.00

Location Description:

Construction shall take place in Matagorda county in the City of Van Vleck at MLK Avenue, 2nd Street, 3rd Street, 4th Street, 5th Street, 6th Street, 7th Street, 8th Street, Avenue A, Avenue B, Avenue C, Avenue D, Avenue E, Avenue F and Avenue G. And the City of Matagorda at Pumping Station #1 - #3.

Activity Description:

Matagorda County shall regrade ditches, install concrete culverts, pre-cast concrete inlet, stabilize roadway, reclaim asphalt roadway, and complete all associated appurtenances. And install ductile iron pipe, ductile iron discharge pipe, fill, concrete pads and a concrete structure for 3 pumping stations and shall complete all associated appurtenances. These activities will meet low to moderate income national objective.

Environmental Assessment: UN	DERWAY
------------------------------	--------

Environmental Reviews: None

Activity Attributes: None



Grantee Activity Number: INF_SMID_LMI_20-065-123-

C430_MatagordaCounty_SF

Activity Title: Sewer Facilities

Activity Type:

Construction/reconstruction of water/sewer lines or systems

Project Number:

0006

Projected Start Date:

06/10/2020

Project Draw Block by HUD:

Not Blocked

Activity Draw Block by HUD:

Not Blocked

Block Drawdown By Grantee:

Not Blocked

National Objective:

Low/Mod: Benefit to low- and moderate-income persons/families

Activity Status:

Under Way

Project Title:

Local Infrastructure Program

Projected End Date:

08/31/2025

Project Draw Block Date by HUD:

08/18/2024 by Denise Hall

Activity Draw Block Date by HUD:

08/18/2024 by Denise Hall

Total Budget:

Grant Number Total Budget Most Impacted and Distressed Budget

B-17-DM-48-0001 \$ 1,582,365.00 \$ 0.00
B-18-DP-48-0001 \$ 0.00 \$ 0.00

Total: \$ 1,582,365.00 \$ 0.00

Other Funds: \$ 0.00

Total: \$ 1,582,365.00

Benefit Report Type:

Area Benefit (Census)

Ancillary Activities

None

Proposed Beneficiaries Total Low Mod Low/Mod%

705

Total

of Persons 1636 1155 70.60

Proposed Accomplishments

of Targeted Section 3 Labor Hours

of Section 3 Labor Hours

of Total Labor Hours

Activity funds eligible for DREF (Ike Only)

of Linear miles of Public Improvement

of Linear feet of Public Improvement

of public facilities

3

LMI%: 45.9

Proposed budgets for organizations carrying out Activity:

Responsible OrganizationOrganization TypeProposed BudgetMatagorda CountyUnknown\$ 1,582,365.00

Location Description:

Construction shall take place in Matagorda County at the City of Markham at Sewer Main 2nd Street, the City of Blessing at Blessing WWTP, 9th Street Pump Station, 6th Street, Mulberry Street, Hickory Street, 11th Street, Live Oak Street, Avenue C, Cottonwood Street, 9th Street, Cypress Street Elm Street, 9th Street and in the City of Midfield at WWTP Generator.

Activity Description:

Environmental Reviews:

Matagorda County shall rehabilitate existing sewer main lines, manholes, and service connections and shall complete all associated appurtenances. Subrecipient shall rehabilitate a berm by reshaping and installing off-site borrowed material, concrete anti-erosion blocks, and by-pass pumping and performing required site work; shall install a generator and concrete slab at a pump station; and shall complete all associated appurtenances. Subrecipient shall install a generator and concrete slab and shall complete all associated appurtenances. These activities will meet low to moderate income national objective.

at a pump station; and shall complete all associated appurtenances. Subrecipient shall install a generator and concrete slab and shall complete all associated appurtenances. These activities will meet low to moderate income national objective.					
Environmental Assessment:	UNDERWAY				

Activity Attributes: None

Activity Supporting Documents: None

None



Grantee Activity Number: INF_SMID_LMI_20-065-123-

C430_MatagordaCounty_WF

Activity Title: Water Facilities

Activity Type:

Construction/reconstruction of water/sewer lines or systems

Project Number:

0006

Projected Start Date:

06/10/2020

Project Draw Block by HUD:

Not Blocked

Activity Draw Block by HUD:

Not Blocked

Block Drawdown By Grantee:

Not Blocked

National Objective:

Low/Mod: Benefit to low- and moderate-income persons/families

Activity Status:

Under Way

Project Title:

Local Infrastructure Program

Projected End Date:

08/31/2025

Project Draw Block Date by HUD:

08/18/2024 by Denise Hall

Activity Draw Block Date by HUD:

08/18/2024 by Denise Hall

Total Budget:

Grant Number Total Budget Most Impacted and Distressed Budget

B-17-DM-48-0001 \$ 489,130.00 \$ 0.00
B-18-DP-48-0001 \$ 0.00 \$ 0.00

Total: \$ 489,130.00 \$ 0.00

Other Funds: \$ 0.00

Total: \$ 489,130.00

Benefit Report Type:

Area Benefit (Census)

Ancillary Activities

None

Proposed BeneficiariesTotalLowModLow/Mod%# of Persons1615113970.53

Proposed Accomplishments

of public facilities

5

LMI%: 32.65



Responsible OrganizationOrganization TypeProposed BudgetMatagorda CountyUnknown\$ 489,130.00

Location Description:

Construction shall take place in Matagorda County at the City of Blessing at Water Plant #1 and #2, the City of Matagorda at Water Plant #1 and #2 and the City of Midfield Water Plant.

Activity Description:

Matagorda County shall install generators and concrete pads and shall complete all associated appurtenances. These activities will meet low to moderate income national objective.

Environmental Assessment: UNDERWAY

Environmental Reviews: None

Activity Attributes: None

Activity Supporting Documents: None



Grantee Activity Number: INF_SMID_LMI_20-065-139-

C527 BastropCounty F&D

Activity Title: Flood and Drainage

Activity Type:

Rehabilitation/reconstruction of a public improvement

Project Number:

0006

Projected Start Date:

06/29/2020

Project Draw Block by HUD:

Not Blocked

Activity Draw Block by HUD:

Not Blocked

Block Drawdown By Grantee:

Not Blocked

National Objective:

Low/Mod: Benefit to low- and moderate-income persons/families

Activity Status:

Under Way

Project Title:

Local Infrastructure Program

Projected End Date:

09/30/2024

Project Draw Block Date by HUD:

08/18/2024 by Denise Hall

Activity Draw Block Date by HUD:

08/18/2024 by Denise Hall

Total Budget:

Grant Number Total Budget Most Impacted and Distressed Budget

B-17-DM-48-0001 \$ 448,081.56 \$ 0.00
B-18-DP-48-0001 \$ 0.00 \$ 0.00

Total: \$ 448,081.56 \$ 0.00

Other Funds: \$ 0.00

Total: \$ 448,081.56

Benefit Report Type:

Area Benefit (Census)

Ancillary Activities

None

Proposed BeneficiariesTotalLowModLow/Mod%# of Persons8420509560.51

Proposed Accomplishments Total

of Elevated Structures

of Linear feet of Public Improvement 1223



LMI%:	54.75
-------	-------

Bastrop County Local Government \$ 448,081.56

Location Description:

Construction shall take place in Bastrop County at Cardinal Loop (FEMA PW 5188), Saegert Road (FEMA PW 5190), Caldwell Road and Green Valley Road.

Activity Description:

Bastrop County shall install new storm sewer pipe; replace storm sewer culverts; regrade roadside ditches; install outfall ditches and inlet boxes; install a bridge structure; provide fill and embankment work, topsoil, and associated pavement repair; and complete associated appurtenances. These activities will meet low to moderate income national objective.

Environmental Assessment: UNDERWAY

Environmental Reviews: None

Activity Attributes: None



Grantee Activity Number: INF_SMID_LMI_ProjectDelivery[H5b]_F&D

Activity Title: Flood and Drainage Project Delivery

Activity Type:

Rehabilitation/reconstruction of a public improvement

Project Number:

0006

Projected Start Date:

05/16/2022

Project Draw Block by HUD:

Not Blocked

Activity Draw Block by HUD:

Not Blocked

Block Drawdown By Grantee:

Not Blocked

National Objective:

Low/Mod: Benefit to low- and moderate-income persons/families

Activity Status:

Under Way

Project Title:

Local Infrastructure Program

Projected End Date:

01/01/2026

Project Draw Block Date by HUD:

08/18/2024 by Denise Hall

Activity Draw Block Date by HUD:

Total Budget: \$ 0.00

Most Impacted and

Distressed Budget: \$ 0.00 **Other Funds:** \$ 0.00 **Total Funds:** \$ 0.00

Benefit Report Type:

NA

Ancillary Activities

None

Proposed Accomplishments

of Elevated Structures

Total

Proposed budgets for organizations carrying out Activity:

Responsible Organization Organization Proposed Budget

Texas General Land Office State Agency \$ 0.00

Location Description:

Project delivery costs based on the program, activity type, national objective, and most impacted and distressed designation, will be assessed by the GLO for all applicable subrecipient construction locations.

Activity Description:

GLO project delivery costs in support of the delivery of subrecipient SMID LMI flood and drainage projects.



Environmental Assessment:				
Environmental Reviews:	None			
Activity Attributes:	None			
Activity Supporting Documents	:	None		



Grantee Activity Number: INF_SMID_LMI_ProjectDelivery[H5b]_PF

Activity Title: Public Facilities Project Delivery

Activity Type:

Rehabilitation/reconstruction of public facilities

Project Number:

0006

Projected Start Date:

05/16/2022

Project Draw Block by HUD:

Not Blocked

Activity Draw Block by HUD:

Not Blocked

Block Drawdown By Grantee:

Not Blocked

National Objective:

Low/Mod: Benefit to low- and moderate-income persons/families

Activity Status:

Under Way

Project Title:

Local Infrastructure Program

Projected End Date:

01/01/2026

Project Draw Block Date by HUD:

08/18/2024 by Denise Hall

Activity Draw Block Date by HUD:

Total Budget: \$ 0.00

Most Impacted and

Distressed Budget: \$ 0.00 **Other Funds:** \$ 0.00 **Total Funds:** \$ 0.00

Benefit Report Type:

NA

Ancillary Activities

None

Proposed Accomplishments

of Elevated Structures

Total

Proposed budgets for organizations carrying out Activity:

Responsible Organization Organization Proposed Budget

Texas General Land Office State Agency \$ 0.00

Location Description:

Project delivery costs based on the program, activity type, national objective, and most impacted and distressed designation, will be assessed by the GLO for all applicable subrecipient construction locations.

Activity Description:

GLO project delivery costs in support of the delivery of subrecipient SMID LMI public facilities projects.



Environmental Assessment:				
Environmental Reviews:	None			
Activity Attributes:	None			
Activity Supporting Documents	:	None		



Grantee Activity Number: INF_SMID_LMI_ProjectDelivery[H5b]_SI Activity Title: Street Improvements Project Delivery

Activity Type:

Construction/reconstruction of streets

Project Number:

0006

Projected Start Date:

05/16/2022

Project Draw Block by HUD:

Not Blocked

Activity Draw Block by HUD:

Not Blocked

Block Drawdown By Grantee:

Not Blocked

National Objective:

Low/Mod: Benefit to low- and moderate-income persons/families

Activity Status:

Under Way

Project Title:

Local Infrastructure Program

Projected End Date:

01/01/2026

Project Draw Block Date by HUD:

08/18/2024 by Denise Hall

Activity Draw Block Date by HUD:

Total Budget: \$ 0.00

Most Impacted and

Distressed Budget: \$ 0.00 **Other Funds:** \$ 0.00 **Total Funds:** \$ 0.00

Benefit Report Type:

NA

Ancillary Activities

None

Proposed budgets for organizations carrying out Activity:

Responsible Organization Organization Proposed Budget

Texas General Land Office State Agency \$ 0.00

Location Description:

Project delivery costs based on the program, activity type, national objective, and most impacted and distressed designation, will be assessed by the GLO for all applicable subrecipient construction locations.

Activity Description:

GLO project delivery costs in support of the delivery of subrecipient SMID LMI street improvement projects.

Environmental Assessment:

Environmental Reviews: None

Activity Attributes: None



Environmental Reviews:	None		
Activity Supporting Documents:		None	



Grantee Activity Number: INF_SMID_LMI_ProjectDelivery[H5b]_WSF

Activity Title: Water/Sewer Facilities Project Delivery

Activity Type:

Construction/reconstruction of water/sewer lines or systems

Project Number:

0006

Projected Start Date:

05/16/2022

Project Draw Block by HUD:

Not Blocked

Activity Draw Block by HUD:

Not Blocked

Block Drawdown By Grantee:

Not Blocked

National Objective:

Low/Mod: Benefit to low- and moderate-income persons/families

Activity Status:

Under Way

Project Title:

Local Infrastructure Program

Projected End Date:

01/01/2026

Project Draw Block Date by HUD:

08/18/2024 by Denise Hall

Activity Draw Block Date by HUD:

Total Budget: \$ 0.00

Most Impacted and

Distressed Budget: \$ 0.00 **Other Funds:** \$ 0.00 **Total Funds:** \$ 0.00

Benefit Report Type:

NA

Ancillary Activities

None

Proposed budgets for organizations carrying out Activity:

Responsible Organization Organization Type Proposed Budget

Texas General Land Office State Agency \$ 0.00

Location Description:

Project delivery costs based on the program, activity type, national objective, and most impacted and distressed designation, will be assessed by the GLO for all applicable subrecipient construction locations.

Activity Description:

GLO project delivery costs in support of the delivery of subrecipient SMID LMI water/sewer facilities projects.

Environmental Assessment:

Environmental Reviews: None

Activity Attributes: None



Environmental Reviews:	None		
Activity Supporting Documents:		None	



Grantee Activity Number: INF_SMID_NA_20-065-021-

C076 SabineCounty

Activity Title: Infrastructure Planning Study

Activity Type:

Planning

Project Number:

0006

Projected Start Date:

12/19/2019

Project Draw Block by HUD:

Not Blocked

Activity Draw Block by HUD:

Not Blocked

Block Drawdown By Grantee:

Not Blocked

National Objective:

Not Applicable (for Planning/Administration or Unprogrammed

Funds only)

Activity Status:

Under Way

Project Title:

Local Infrastructure Program

Projected End Date:

01/30/2023

Project Draw Block Date by HUD:

08/18/2024 by Denise Hall

Activity Draw Block Date by HUD:

08/18/2024 by Denise Hall

Total Budget:

Grant Number Total Budget Most Impacted and Distressed Budget

B-17-DM-48-0001 \$ 161,014.00 \$ 0.00
B-18-DP-48-0001 \$ 0.00 \$ 0.00

Total: \$ 161,014.00 \$ 0.00

Other Funds: \$ 0.00

Total: \$ 161,014.00

Benefit Report Type:

Area Benefit (Census)

Ancillary Activities

None

Proposed BeneficiariesTotalLowModLow/Mod%# of Persons10355537551.91

Proposed Accomplishments Total

of Plans or Planning Products

LMI%: 41.54



Responsible Organization

Organization Type

Proposed Budget

Sabine County

Unknown

\$ 161,014.00

Location Description:

Activities shall take place throughout Sabine County. Zip Codes 75930, 75931, 75947, 75948, 75959 and 75968.

Activity Description:

Sabine County will conduct an Infrastructure Hydrologic and Hydraulic evaluation of crossings that frequently flood throughout the county to address future flood and drainage issues and help reduce the impact of future flooding. The study will include data collection, determination of peak discharges at the identified crossings, development of hydraulic models, and determination of proposed improvements at designated locations.

Environmental Assessment: UNDERWAY

Environmental Reviews: None

Activity Attributes: None



Grantee Activity Number: INF_SMID_NA_20-065-139-

C527 BastropCounty PLAN

Activity Title: Planning Study

Activity Type:

Planning

Project Number:

0006

Projected Start Date:

06/29/2020

Project Draw Block by HUD:

Not Blocked

Activity Draw Block by HUD:

Not Blocked

Block Drawdown By Grantee:

Not Blocked

National Objective:

Not Applicable (for Planning/Administration or Unprogrammed Funds only)

Activity Status:

Under Way

Project Title:

Local Infrastructure Program

Projected End Date:

09/30/2024

Project Draw Block Date by HUD:

08/18/2024 by Denise Hall

Activity Draw Block Date by HUD:

08/18/2024 by Denise Hall

Total Budget:

Grant Number Total Budget Most Impacted and Distressed Budget

B-17-DM-48-0001 \$ 96,873.40 \$ 0.00
B-18-DP-48-0001 \$ 0.00 \$ 0.00

Total: \$ 96,873.40 \$ 0.00

Other Funds: \$ 0.00

Total: \$ 96,873.40

Benefit Report Type:

Area Benefit (Census)

Ancillary Activities

None

Proposed Beneficiaries Total Low Mod Low/Mod%

of Persons 0.0

Proposed Accomplishments Total

of community engagement meetings/events

of Plans or Planning Products



LMI%: 47.3

Proposed budgets for organizations carrying out Activity:

Bastrop County Local Government \$ 96,873.40

Location Description:

Activities shall take place at Alum Creek Study - Watershed Between City of Bastrop and City of Smithville.

Activity Description:

Bastrop County will conduct a Planning Study of an inundated area affected by Hurricane Harvey. The County will utilize the information gained to construct improvements to reduce risk and loss.

Environmental Assessment: UNDERWAY

Environmental Reviews: None

Activity Attributes: None



Grantee Activity Number: INF SMID NA ProjectDelivery[H5b] PLAN

Planning Project Delivery Activity Title:

Activity Type: Activity Status:

Planning Under Way

Project Number: Project Title:

0006 Local Infrastructure Program **Projected Start Date: Projected End Date:**

05/16/2022 01/01/2026

Project Draw Block by HUD: Project Draw Block Date by HUD:

Not Blocked 08/18/2024 by Denise Hall

Activity Draw Block by HUD: Activity Draw Block Date by HUD:

Not Blocked

Block Drawdown By Grantee: Total Budget: \$ 0.00

Not Blocked Most Impacted and

Distressed Budget: \$0.00 **National Objective:** Other Funds: \$ 0.00 Not Applicable (for Planning/Administration or Unprogrammed Funds only) **Total Funds:** \$ 0.00

Benefit Report Type:

NA

Ancillary Activities

None

Proposed budgets for organizations carrying out Activity:

Responsible Organization Organization Type Proposed Budget

Texas General Land Office State Agency \$ 0.00

Location Description:

Project delivery costs based on the program, activity type, national objective, and most impacted and distressed designation, will be assessed by the GLO for all applicable subrecipient construction locations.

Activity Description:

GLO project delivery costs in support of the delivery of subrecipient SMID planning projects.

Environmental Assessment:

Environmental Reviews: None

Activity Attributes: None



Environmental Reviews:	None		
Activity Supporting Documents:		Nana	
Activity Supporting Documents.		None	



Grantee Activity Number: INF SMID UN 20-065-047-C139 Gonzales

Activity Title: Water Facilities

Activity Type:

Construction/reconstruction of water/sewer lines or systems

Project Number:

0006

Projected Start Date:

01/24/2020

Project Draw Block by HUD:

Not Blocked

Activity Draw Block by HUD:

Not Blocked

Block Drawdown By Grantee:

Not Blocked

National Objective:

Urgent Need: A community development need having a particular urgency because existing conditions pose a serious and immediate threat to the health and welfare of the community

Activity Status:

Under Way

Project Title:

Local Infrastructure Program

Projected End Date:

01/31/2024

Project Draw Block Date by HUD:

08/18/2024 by Denise Hall

Activity Draw Block Date by HUD:

08/18/2024 by Denise Hall

Total Budget:

Grant Number Total Budget Most Impacted and Distressed Budget

B-17-DM-48-0001 \$ 168,055.75 \$ 0.00 B-18-DP-48-0001 \$ 0.00 \$ 0.00 Total: \$ 168,055.75 \$ 0.00

Other Funds: \$ 0.00

Total: \$ 168,055.75

Benefit Report Type:

Area Benefit (Census)

Ancillary Activities

None

Proposed Beneficiaries Total Mod Low/Mod% Low

3420 0.00 # of Persons

Proposed Accomplishments Total

of Targeted Section 3 Labor Hours

of Section 3 Labor Hours



of Total Labor Hours

Activity funds eligible for DREF (Ike Only)

of Linear miles of Public Improvement

of Linear feet of Public Improvement

of public facilities 2

LMI%: 47.11

Proposed budgets for organizations carrying out Activity:

Responsible Organization Organization Type Proposed Budget

Gonzales County Local Government \$ 168,055.75

Location Description:

Construction shall take place in Gonzales County at Gonzales, Texas 8523 State Hwy 97 E and Bebe, Texas 9459 State Hwy 97 E.

Activity Description:

Gonzales County shall install a permanently mounted back-up power generator and complete associated appurtenances. These activities will meet the urgent need national objective.

Environmental Assessment: UNDERWAY

Environmental Reviews: None

Activity Attributes: None



Grantee Activity Number: INF_SMID_UN_20-065-064-

C182 CalhounCounty PF

Activity Title: Public Facilities

Activity Type:

Rehabilitation/reconstruction of public facilities

Project Number:

0006

Projected Start Date:

01/21/2020

Project Draw Block by HUD:

Not Blocked

Activity Draw Block by HUD:

Not Blocked

Block Drawdown By Grantee:

Not Blocked

National Objective:

Urgent Need: A community development need having a particular urgency because existing conditions pose a serious and immediate threat to the health and welfare of the community

Activity Status:

Under Way

Project Title:

Local Infrastructure Program

Projected End Date:

08/31/2024

Project Draw Block Date by HUD:

08/18/2024 by Denise Hall

Activity Draw Block Date by HUD:

08/18/2024 by Denise Hall

Total Budget:

Grant Number Total Budget Most Impacted and Distressed Budget

B-17-DM-48-0001 \$ 1,589,901.39 \$ 0.00
B-18-DP-48-0001 \$ 0.00 \$ 0.00

Total: \$ 1,589,901.39 \$ 0.00

Other Funds: \$ 0.00

Total: \$ 1,589,901.39

Benefit Report Type:

Area Benefit (Census)

Ancillary Activities

None

Proposed Beneficiaries Total Low Mod Low/Mod%

of Persons 21405 0.00

Proposed Accomplishments Total

of Elevated Structures



of public facilities 4

LMI%: 39.65

Proposed budgets for organizations carrying out Activity:

CALHOUN COUNTY Local Government \$1,589,901.39

Location Description:

Construction shall take place in Calhoun County at the Calhoun County Courthouse Control Center, Port Lavaca Radio Tower, Port O'Connor Radio Tower and Union Carbide Radio Tower.

Activity Description:

Calhoun County shall install a specialized repeater system at the county is Radio Towers, install equipment at the command and control center, and complete associated appurtenances. These activities will meet the urgent need national objective.

Environmental Assessment: UNDERWAY

Environmental Reviews: None

Activity Attributes: None



Grantee Activity Number: INF_SMID_UN_20-065-065-C184_AustinCounty

Activity Title: Street Improvements

Activity Type:

Construction/reconstruction of streets

Project Number:

0006

Projected Start Date:

01/13/2020

Project Draw Block by HUD:

Not Blocked

Activity Draw Block by HUD:

Not Blocked

Block Drawdown By Grantee:

Not Blocked

National Objective:

Urgent Need: A community development need having a particular urgency because existing conditions pose a serious and immediate

threat to the health and welfare of the community

Activity Status:

Under Way

Project Title:

Local Infrastructure Program

Projected End Date:

04/07/2024

Project Draw Block Date by HUD:

08/18/2024 by Denise Hall

Activity Draw Block Date by HUD:

08/18/2024 by Denise Hall

Total Budget:

Total:

Grant Number Total Budget Most Impacted and Distressed Budget

\$ 0.00

B-17-DM-48-0001 \$ 1,095,199.00 \$ 0.00 B-18-DP-48-0001 \$ 0.00 \$ 0.00

\$ 1,095,199.00

Other Funds: \$ 0.00

Total: \$ 1,095,199.00

Benefit Report Type:

Area Benefit (Census)

Ancillary Activities

None

Proposed Beneficiaries

Total Low Mod Low/Mod%

of Persons

28

0.00

LMI%: 61.95



Responsible Organization

Organization Type

Proposed Budget

Austin County

Local Government

\$1,095,199.00

Location Description:

Construction shall take place in Austin County at Svoboda Bridge and Ives Creek Bridge.

Activity Description:

Austin County shall conduct roadway improvements by reconstructing the driving surface, subgrade, and road base by milling, applying asphalt, and striping of several streets and shall complete associated appurtenances. Subrecipient shall also replace

	paving and rip rap and complete associated appurtenances. These activities will meet the
Environmental Assessment	: UNDERWAY
Environmental Reviews:	None
Activity Attributes:	None
Activity Supporting Documents:	None



Grantee Activity Number: INF SMID UN 20-065-096-

C267_JacksonCounty

Activity Title: Street Improvements

Activity Type:

Construction/reconstruction of streets

Project Number:

0006

Projected Start Date:

03/04/2020

Project Draw Block by HUD:

Not Blocked

Activity Draw Block by HUD:

Not Blocked

Block Drawdown By Grantee:

Not Blocked

National Objective:

Urgent Need: A community development need having a particular urgency because existing conditions pose a serious and immediate threat to the health and welfare of the community

Activity Status:

Under Way

Project Title:

Local Infrastructure Program

Projected End Date:

12/31/2023

Project Draw Block Date by HUD:

08/18/2024 by Denise Hall

Activity Draw Block Date by HUD:

08/18/2024 by Denise Hall

Total Budget:

Grant Number Total Budget Most Impacted and Distressed Budget

B-17-DM-48-0001 \$ 35,823.02 \$ 0.00
B-18-DP-48-0001 \$ 0.00 \$ 0.00

Total: \$ 35,823.02 \$ 0.00

Other Funds: \$ 0.00

Total: \$ 35,823.02

Benefit Report Type:

Area Benefit (Survey)

Ancillary Activities

None

Proposed Beneficiaries

Total

Low Mod

Low/Mod%

of Persons

or Persons

Proposed Accomplishments Total

of Targeted Section 3 Labor Hours



of Section 3 Labor Hours

of Total Labor Hours

Activity funds eligible for DREF (Ike Only)

of Linear miles of Public Improvement

of Linear feet of Public Improvement

Proposed budgets for organizations carrying out Activity:

None

Responsible OrganizationOrganization TypeProposed BudgetJackson, County ofLocal Government\$ 35,823.02

Location Description:

Construction shall take place in Jackson County at CR 307 Road Improvement and CR 311 Road Improvement.

Activity Description:

Environmental Reviews:

Jackson County shall repair and reconstruct the driving surface, sub-grade, and road base; conduct ditch excavation and grading; install culverts; and complete all associated appurtenances. These activities will meet the urgent need national objective.

objective.

Environmental Assessment: UNDERWAY

Activity Attributes: None



Grantee Activity Number: INF_SMID_UN_20-065-099-

C271_GoliadCounty_PF

Activity Title: Public Facilities

Activity Type:

Rehabilitation/reconstruction of public facilities

Project Number:

0006

Projected Start Date:

03/04/2020

Project Draw Block by HUD:

Not Blocked

Activity Draw Block by HUD:

Not Blocked

Block Drawdown By Grantee:

Not Blocked

National Objective:

Urgent Need: A community development need having a particular urgency because existing conditions pose a serious and immediate

threat to the health and welfare of the community

Activity Status:

Under Way

Project Title:

Local Infrastructure Program

Projected End Date:

01/31/2024

Project Draw Block Date by HUD:

08/18/2024 by Denise Hall

Activity Draw Block Date by HUD:

08/18/2024 by Denise Hall

Total Budget:

Grant Number Total Budget Most Impacted and Distressed Budget

B-17-DM-48-0001 \$ 209,561.91 \$ 0.00
B-18-DP-48-0001 \$ 0.00 \$ 0.00

Total: \$ 209,561.91 \$ 0.00

Other Funds: \$ 0.00

Total: \$ 209,561.91

Benefit Report Type:

Area Benefit (Census)

Ancillary Activities

None

Proposed Beneficiaries Total Low Mod Low/Mod%

of Persons 7305 0.00

Proposed Accomplishments Total

of Elevated Structures



of public facilities 1

LMI%: 30.93

Proposed budgets for organizations carrying out Activity:

Responsible Organization Organization Type Proposed Budget

Goliad, County of Local Government \$ 209,561.91

Location Description:

Construction will take place in Goliad County at Goliad County Emergency Shelter.

Activity Description:

Goliad County shall replace damaged flooring, upgrade bathrooms to be ADA compliant, install new plumbing and fixtures, install a new generator, and complete associated appurtenances. These activities will meet the urgent need national objective.

Environmental Assessment: UNDERWAY

Environmental Reviews: None

Activity Attributes: None



Grantee Activity Number: INF SMID UN 20-065-104-

C279 WalkerCounty

Activity Title: Street Improvements

Activity Type:

Construction/reconstruction of streets

Project Number:

0006

Projected Start Date:

03/24/2020

Project Draw Block by HUD:

Not Blocked

Activity Draw Block by HUD:

Not Blocked

Block Drawdown By Grantee:

Not Blocked

National Objective:

Urgent Need: A community development need having a particular urgency because existing conditions pose a serious and immediate

threat to the health and welfare of the community

Activity Status:

Under Way

Project Title:

Local Infrastructure Program

Projected End Date:

09/30/2024

Project Draw Block Date by HUD:

08/18/2024 by Denise Hall

Activity Draw Block Date by HUD:

08/18/2024 by Denise Hall

Total Budget:

Grant Number Total Budget Most Impacted and Distressed Budget

B-17-DM-48-0001 \$82,506.20 \$ 0.00 B-18-DP-48-0001 \$ 0.00 \$ 0.00 \$ 82,506.20 Total: \$ 0.00

Other Funds: \$ 0.00

Total: \$82,506.20

Benefit Report Type:

Area Benefit (Census)

Ancillary Activities

None

Proposed Beneficiaries Total Mod Low Low/Mod%

of Persons 7 0.00

Proposed Accomplishments Total 1600 # of Linear feet of Public Improvement



LMI%:	36.19
-------	-------

Walker County Unknown \$82,506.20

Location Description:

Construction shall take place in Walker County at Mike Slott Road.

Activity Description:

Walker County shall repair and reconstruct the driving surface, sub-grade, and road base by milling, applying asphalt, and striping of several streets with incidental repairs to roadside ditches and shall complete associated appurtenances. These activities will meet the urgent need national objective.

Environmental Assessment: UNDERWAY

Environmental Reviews: None

Activity Attributes: None



Grantee Activity Number: INF_SMID_UN_20-065-104-

C279 WalkerCounty F&D

Activity Title: Flood and Drainage Facilities

Activity Type:

Rehabilitation/reconstruction of a public improvement

Project Number:

0006

Projected Start Date:

03/24/2020

Project Draw Block by HUD:

Not Blocked

Activity Draw Block by HUD:

Not Blocked

Block Drawdown By Grantee:

Not Blocked

National Objective:

Urgent Need: A community development need having a particular urgency because existing conditions pose a serious and immediate

threat to the health and welfare of the community

Activity Status:

Under Way

Project Title:

Local Infrastructure Program

Projected End Date:

09/30/2024

Project Draw Block Date by HUD:

08/18/2024 by Denise Hall

Activity Draw Block Date by HUD:

08/18/2024 by Denise Hall

Total Budget:

Grant Number Total Budget Most Impacted and Distressed Budget

B-17-DM-48-0001 \$ 12,605.08 \$ 0.00
B-18-DP-48-0001 \$ 0.00 \$ 0.00

Total: \$ 12,605.08 \$ 0.00

Other Funds: \$ 0.00

Total: \$ 12,605.08

Benefit Report Type:

Area Benefit (Census)

Ancillary Activities

None

Proposed Beneficiaries Total Low Mod Low/Mod%

of Persons 4418 0.00

Proposed Accomplishments Total

of Elevated Structures



LMI%:	54.71
-------	-------

Responsible Organization Organization Type Proposed Budget

Walker County Unknown \$12,605.08

Location Description:

Construction shall take place in Walker County at Bedias Flood Gauge.

Activity Description:

Walker County shall install 1 flood gauge at the FM 247 Bridge for flood awareness. These activities will meet the urgent need national objective.

Environmental Assessment: UNDERWAY

Environmental Reviews: None

Activity Attributes: None



Grantee Activity Number: INF_SMID_UN_20-065-111-C308_MilamCounty

Activity Title: Street Improvements

Activity Type:

Construction/reconstruction of streets

Project Number:

0006

Projected Start Date:

04/08/2020

Project Draw Block by HUD:

Not Blocked

Activity Draw Block by HUD:

Not Blocked

Block Drawdown By Grantee:

Not Blocked

National Objective:

Urgent Need: A community development need having a particular urgency because existing conditions pose a serious and immediate

threat to the health and welfare of the community

Activity Status:

Under Way

Project Title:

Local Infrastructure Program

Projected End Date:

06/30/2024

Project Draw Block Date by HUD:

08/18/2024 by Denise Hall

Activity Draw Block Date by HUD:

08/18/2024 by Denise Hall

Total Budget:

Grant Number Total Budget Most Impacted and Distressed Budget

B-17-DM-48-0001 \$ 153,000.00 \$ 0.00
B-18-DP-48-0001 \$ 0.00 \$ 0.00

Total: \$ 153,000.00 \$ 0.00

Other Funds: \$ 0.00

Total: \$ 153,000.00

Benefit Report Type:

Area Benefit (Census)

Ancillary Activities

None

Proposed BeneficiariesTotalLowModLow/Mod%# of Persons181554530.03

Proposed Accomplishments

of Linear feet of Public Improvement

1500



LMI%:	35.94
-------	-------

Milam County Unknown \$153,000.00

Location Description:

Construction shall take place in Milam County at Brushy Slough Bridge.

Activity Description:

Milam County shall remove damaged bridge, relocate and reconstruct a new bridge with associated road improvements, and complete associated appurtenances. These activities will meet the urgent need national objective.

Environmental Assessment: UNDERWAY

Environmental Reviews: None

Activity Attributes: None



Grantee Activity Number: INF_SMID_UN_20-065-116-C377_Anderson

Activity Title: Flood and Drainage Facilities

Activity Type:

Rehabilitation/reconstruction of a public improvement

Project Number:

0006

Projected Start Date:

06/17/2020

Project Draw Block by HUD:

Not Blocked

Activity Draw Block by HUD:

Not Blocked

Block Drawdown By Grantee:

Not Blocked

National Objective:

Urgent Need: A community development need having a particular urgency because existing conditions pose a serious and immediate threat to the health and welfare of the community

Activity Status:

Under Way

Project Title:

Local Infrastructure Program

Projected End Date:

08/31/2023

Project Draw Block Date by HUD:

08/18/2024 by Denise Hall

Activity Draw Block Date by HUD:

08/18/2024 by Denise Hall

Total Budget:

Grant Number Total Budget Most Impacted and Distressed Budget

B-17-DM-48-0001 \$ 167,996.39 \$ 0.00 B-18-DP-48-0001 \$ 0.00 \$ 0.00

<u>Total:</u> **\$ 167,996.39 \$ 0.00**

Other Funds: \$ 0.00

Total: \$ 167,996.39

Benefit Report Type:

Area Benefit (Census)

Ancillary Activities

None

Proposed Beneficiaries Total Low Mod Low/Mod%

741

of Persons 302 0.00

Proposed Accomplishments Total

of Targeted Section 3 Labor Hours

of Section 3 Labor Hours



of Total Labor Hours # of Elevated Structures Activity funds eligible for DREF (Ike Only) # of cable feet of public utility # of Linear miles of Public Improvement # of Linear feet of Public Improvement 500 LMI%: 41.12 Proposed budgets for organizations carrying out Activity: **Responsible Organization Organization Type Proposed Budget** Anderson, City Of Local Government \$ 167,996.39 **Location Description:** Construction shall take place in the City of Anderson at West Johnson Street, Cedar Lane and Fanthrop Street. **Activity Description:** The City of Anderson shall install concrete headwalls and culverts and regrade ditches and channel, with associated pavement repair, and complete associated appurtenances. These activities will meet the urgent need national objective. **Environmental Assessment: UNDERWAY Environmental Reviews:** None

None

Activity Supporting Documents:

None

Activity Attributes:



Grantee Activity Number: INF SMID UN 20-065-123-

C430 MatagordaCounty SF

Activity Title: Sewer Facilities

Activity Type:

Construction/reconstruction of water/sewer lines or systems

Project Number:

0006

Projected Start Date:

06/10/2020

Project Draw Block by HUD:

Not Blocked

Activity Draw Block by HUD:

Not Blocked

Block Drawdown By Grantee:

Not Blocked

National Objective:

Urgent Need: A community development need having a particular urgency because existing conditions pose a serious and immediate

threat to the health and welfare of the community

Activity Status:

Under Way

Project Title:

Local Infrastructure Program

Projected End Date:

08/31/2025

Project Draw Block Date by HUD:

08/18/2024 by Denise Hall

Activity Draw Block Date by HUD:

08/18/2024 by Denise Hall

Total Budget:

Grant Number Total Budget Most Impacted and Distressed Budget

B-17-DM-48-0001 \$ 722,184.00 \$ 0.00 B-18-DP-48-0001 \$ 0.00 \$ 0.00 \$ 722,184.00 Total: \$ 0.00

Other Funds: \$ 0.00

Total: \$ 722,184.00

Benefit Report Type:

Area Benefit (Census)

Ancillary Activities

None

Proposed Beneficiaries Total Mod Low Low/Mod%

of Persons 2105 0.00

Proposed Accomplishments Total

of Singlefamily Units



# of Multifamily Units			
# of Housing Units			
# of Linear feet of Public Improvement		2835	
# of public facilities		6	
LMI%:			16.06
Proposed budgets for organi	zations carrying out Activity	/ :	
Responsible Organization		Organization Type	Proposed Budget
Matagorda County		Unknown	\$ 722,184.00
Location Description:			
Construction shall take place in Matagor Main Avenue E and the City of Van Vlec MLK Avenue Lift Station, Holly Street Lif	k at Hermon Loop Lift Station, Avenue I		
Activity Description:			
Matagorda County shall rehabilitate exis associated appurtenances. Subrecipient mechanical upgrades and shall complete objective.	shall rehabilitate existing lift station area	as with access road, fencir	ng, and electrical and
Environmental Assessment:	UNDERWAY		
Environmental Reviews:	None		
Activity Attributes: N	one		

None



Grantee Activity Number: INF_SMID_UN_20-065-124-C435_LeeCounty

Activity Title: Street Improvements

Activity Type:

Construction/reconstruction of streets

Project Number:

0006

Projected Start Date:

06/25/2020

Project Draw Block by HUD:

Not Blocked

Activity Draw Block by HUD:

Not Blocked

Block Drawdown By Grantee:

Not Blocked

National Objective:

Urgent Need: A community development need having a particular urgency because existing conditions pose a serious and immediate

threat to the health and welfare of the community

Activity Status:

Under Way

Project Title:

Local Infrastructure Program

Projected End Date:

08/31/2024

Project Draw Block Date by HUD:

08/18/2024 by Denise Hall

Activity Draw Block Date by HUD:

08/18/2024 by Denise Hall

Total Budget:

Grant Number Total Budget Most Impacted and Distressed Budget

B-17-DM-48-0001 \$ 286,025.11 \$ 0.00
B-18-DP-48-0001 \$ 0.00 \$ 0.00

Total: \$ 286,025.11 \$ 0.00

Other Funds: \$ 0.00

Total: \$ 286,025.11

Benefit Report Type:

Area Benefit (Census)

Ancillary Activities

None

Proposed Beneficiaries Total Low Mod Low/Mod%

of Persons 2685 0.00

Proposed Accomplishments

of Linear feet of Public Improvement

2000



LMI%:	41.5

Responsible Organization Organization Type

Proposed Budget

Lee, County of Local Government \$ 286,025.11

Location Description:

Construction shall take place in Lee County at County Road 226.

Activity Description:

Lee County shall repair and reconstruct bridge approaches and raise elevation of roadway surface, perform road base excavation, apply base material and asphalt, and incidental repairs to roadside ditches and shall complete all associated appurtenances. These activities will meet the urgent need national objective.

Environmental Assessment: UNDERWAY

Environmental Reviews: None

Activity Attributes: None



Grantee Activity Number: INF SMID UN 20-065-128-

C439 Huntsville F&D

Activity Title: Flood and Drainage

Activity Type:

Rehabilitation/reconstruction of a public improvement

Project Number:

0006

Projected Start Date:

06/30/2020

Project Draw Block by HUD:

Not Blocked

Activity Draw Block by HUD:

Not Blocked

Block Drawdown By Grantee:

Not Blocked

National Objective:

Urgent Need: A community development need having a particular urgency because existing conditions pose a serious and immediate

threat to the health and welfare of the community

Activity Status:

Under Way

Project Title:

Local Infrastructure Program

Projected End Date:

10/31/2024

Project Draw Block Date by HUD:

08/18/2024 by Denise Hall

Activity Draw Block Date by HUD:

08/18/2024 by Denise Hall

Total Budget:

Grant Number Total Budget Most Impacted and Distressed Budget

B-17-DM-48-0001 \$ 906,661.50 \$ 0.00
B-18-DP-48-0001 \$ 0.00 \$ 0.00

Total: \$ 906,661.50 \$ 0.00

Other Funds: \$ 0.00

Total: \$ 906,661.50

Benefit Report Type:

Area Benefit (Census)

Ancillary Activities

None

Proposed Beneficiaries Total Low Mod Low/Mod%

of Persons 2275 0.00

Proposed Accomplishments Total

of Elevated Structures



1100

LMI%: 19.19

Proposed budgets for organizations carrying out Activity:

Huntsville Unknown \$906,661.50

Location Description:

Construction shall take place in the City of Huntsville at Channel off West Greenbriar Dr. and River Oaks Drive ¿ Within Prairie Branch Watershed.

Activity Description:

The City of Huntsville shall excavate, clear and grub existing channels, install erosion control measures, install reinforced concrete box culverts, headwalls, wingwalls and concrete aprons, install sodding at channel banks and bench areas, and shall complete all associated appurtenances. These activities meet the urgent need national objective.

Environmental Assessment: UNDERWAY

Environmental Reviews: None

Activity Attributes: None



Grantee Activity Number: INF_SMID_UN_20-065-128-C439_Huntsville_SI

Activity Title: Street Improvements

Activity Type:

Construction/reconstruction of streets

Project Number:

0006

Projected Start Date:

06/30/2020

Project Draw Block by HUD:

Not Blocked

Activity Draw Block by HUD:

Not Blocked

Block Drawdown By Grantee:

Not Blocked

National Objective:

Urgent Need: A community development need having a particular urgency because existing conditions pose a serious and immediate threat to the health and welfare of the community

Activity Status:

Under Way

Project Title:

Local Infrastructure Program

Projected End Date:

10/31/2024

Project Draw Block Date by HUD:

08/18/2024 by Denise Hall

Activity Draw Block Date by HUD:

08/18/2024 by Denise Hall

Total Budget:

Grant Number Total Budget Most Impacted and Distressed Budget

B-17-DM-48-0001 \$ 942,088.50 \$ 0.00
B-18-DP-48-0001 \$ 0.00 \$ 0.00

Total: \$ 942,088.50 \$ 0.00

Other Funds: \$ 0.00

Total: \$ 942,088.50

Benefit Report Type:

Area Benefit (Census)

Ancillary Activities

None

Proposed Beneficiaries Total Low Mod Low/Mod%

of Persons 2275 0.00

Proposed Accomplishments

of Linear feet of Public Improvement

800



_MI%:	19.1
.MI%:	

Responsible Organization Organization Type Proposed Budget

Huntsville Unknown \$ 942,088.50

Location Description:

Construction shall take place in the City of Huntsville at West Green Briar Drive, River Oaks Drive at Greenbriar Drive and River Oaks Drive at East Lake Drive.

Activity Description:

The City of Huntsville shall remove existing pavement and associated storm structures, install new storm sewer inlets, install new roadway with associated water and sewer line adjustments and complete all associated appurtenances. These activities will meet the urgent need national objective.

Environmental Assessment: UNDERWAY

Environmental Reviews: None

Activity Attributes: None



Grantee Activity Number: INF_SMID_UN_20-065-132-C443_Sealy

Activity Title: Water Facilities

Activity Type:

Construction/reconstruction of water/sewer lines or systems

Project Number:

0006

Projected Start Date:

07/06/2020

Project Draw Block by HUD:

Not Blocked

Activity Draw Block by HUD:

Not Blocked

Block Drawdown By Grantee:

Not Blocked

National Objective:

Urgent Need: A community development need having a particular urgency because existing conditions pose a serious and immediate threat to the health and welfare of the community

Activity Status:

Under Way

Project Title:

Local Infrastructure Program

Projected End Date:

08/30/2023

Project Draw Block Date by HUD:

08/18/2024 by Denise Hall

Activity Draw Block Date by HUD:

08/18/2024 by Denise Hall

Total Budget:

Grant Number Total Budget Most Impacted and Distressed Budget

B-17-DM-48-0001 \$ 195,731.00 \$ 0.00
B-18-DP-48-0001 \$ 0.00 \$ 0.00

Total: \$ 195,731.00 \$ 0.00

Other Funds: \$ 0.00

Total: \$ 195,731.00

Benefit Report Type:

Area Benefit (Census)

Ancillary Activities

None

Proposed Beneficiaries Total Low Mod Low/Mod%

of Persons 2235 0.00

Proposed Accomplishments

of public facilities

1



Responsible Organization Organization Type Proposed Budget

Sealy Local Government \$195,731.00

Location Description:

Construction shall take place in the City of Sealy at Silliman Water Pump Station - Well Site #7 on Silliman Street.

Activity Description:

The City of Sealy shall install new generator and shall complete all associated appurtenances. These activities will meet the urgent need national objective.

Environmental Assessment: UNDERWAY

Environmental Reviews: None

Activity Attributes: None



Grantee Activity Number: INF SMID UN 20-065-137-C503 Katy

Activity Title: Flood and Drainage

Activity Type:

Rehabilitation/reconstruction of a public improvement

Project Number:

0006

Projected Start Date:

07/27/2020

Project Draw Block by HUD:

Not Blocked

Activity Draw Block by HUD:

Not Blocked

Block Drawdown By Grantee:

Not Blocked

National Objective:

Urgent Need: A community development need having a particular urgency because existing conditions pose a serious and immediate

threat to the health and welfare of the community

Activity Status:

Under Way

Project Title:

Local Infrastructure Program

Projected End Date:

06/30/2025

Project Draw Block Date by HUD:

08/18/2024 by Denise Hall

Activity Draw Block Date by HUD:

08/18/2024 by Denise Hall

Total Budget:

Total:

Grant Number Total Budget Most Impacted and Distressed Budget

\$ 0.00

B-17-DM-48-0001 \$ 5,049,478.70 \$ 0.00 B-18-DP-48-0001 \$ 0.00 \$ 0.00

\$5,049,478.70

Other Funds: \$ 0.00

Total: \$ 5,049,478.70

Benefit Report Type:

Area Benefit (Census)

Ancillary Activities

None

Proposed Beneficiaries Total Mod Low/Mod% Low

19295 0.00 # of Persons

Proposed Accomplishments Total

of Elevated Structures

of Linear feet of Public Improvement 2700



LMI%:	25.86
-------	-------

Responsible Organization

Organization Type

Proposed Budget

\$5,049,478.70

Katy, City of

Local Government

Location Description:

Construction shall take place in the City of Katy at the Pitts Road Detention Pond and 10th Street.

Activity Description:

The City of Katy shall replace storm sewer culverts, regrade roadside ditches, install outfall ditches with associated pavement repair, create a detention pond, replace and elevate an existing bridge, and shall complete all associated appurtenances. These activities meet the urgent need national objective.

Environmental Assessment: UNDERWAY

Environmental Reviews: None

Activity Attributes: None



Grantee Activity Number: INF SMID UN 20-065-139-

C527 BastropCounty F&D

Activity Title: Flood and Drainage

Activity Type:

Rehabilitation/reconstruction of a public improvement

Project Number:

0006

Projected Start Date:

06/29/2020

Project Draw Block by HUD:

Not Blocked

Activity Draw Block by HUD:

Not Blocked

Block Drawdown By Grantee:

Not Blocked

National Objective:

Urgent Need: A community development need having a particular urgency because existing conditions pose a serious and immediate

threat to the health and welfare of the community

Activity Status:

Under Way

Project Title:

Local Infrastructure Program

Projected End Date:

09/30/2024

Project Draw Block Date by HUD:

08/18/2024 by Denise Hall

Activity Draw Block Date by HUD:

08/18/2024 by Denise Hall

Total Budget:

Grant Number Total Budget Most Impacted and Distressed Budget

B-17-DM-48-0001 \$ 978,698.21 \$ 0.00 B-18-DP-48-0001 \$ 0.00 \$ 0.00 \$ 978,698.21 Total: \$ 0.00

Other Funds: \$ 0.00

Total: \$ 978,698.21

Benefit Report Type:

Area Benefit (Census)

Ancillary Activities

None

Proposed Beneficiaries Total Mod Low Low/Mod%

of Persons 23091 0.00

Proposed Accomplishments Total

of Elevated Structures



LMI%: 46.67

Proposed budgets for organizations carrying out Activity:

Responsible Organization Organization Type Proposed Budget

Bastrop County Local Government \$ 978,698.21

Location Description:

Construction shall take place in Bastrop County at Indian Lake Spillway, Shiloh Road, O'Grady Road, Smithville 2nd Street Drainage, Bateman Road (FEMA PW 4294), Orts Lane (FEMA PW 4317), Gotier Trace Road (FEMA PW 4546), Alum Creek Road (FEMA PW 4574), Lakeside Drive FEMA (PW 5190), Country Club Drive (FEMA PW 5268), Ponderosa Road (FEMA PW 5821), Pondarosa Road (FEMA PW 5821), Lakewood Drive (FEMA PW 5821), Vyvjala Road (FEMA PW 4425), Long Trail (FEMA PW 4546), Karisch Road (FEMA PW 4574), Hidden Bluff Road (FEMA PW 5821), Powell Road (FEMA PW 5821), Keller Road (FEMA PW 5821), Powell Road (FEMA PW 5821), Pine Canyon Drive (FEMA PW 4483), Pine Valley Loop (FEMA PW 5146), Pine Valley Loop (FEMA PW 5789), John's Road (FEMA PW 5789), Wrangler Ln (FEMA PW 5190), La Reata Trail (FEMA PW 5475), Round Up Ridge (FEMA PW 5789), Pony Express Drive (FEMA PW 5475), Young School House Road (FEMA PW 5789), Farris Lane (FEMA PW 5789), Copeland Hill Drive (FEMA PW 5789), Pine Canyon Drive (FEMA PW 5789), S. Shore Road (FEMA PW 5190) and Lisa Lane (FEMA PW 5821).

Activity Description:

Bastrop County shall install new storm sewer pipe; replace storm sewer culverts; regrade roadside ditches; install outfall ditches and inlet boxes; install a bridge structure; provide fill and embankment work, topsoil, and associated pavement repair; and complete associated appurtenances. These activities will meet the urgent need national objective.

Environmental Assessment	: UNDERWAY	
Environmental Reviews:	None	
Activity Attributes:	None	
Activity Supporting Documents:	No	one



Grantee Activity Number: INF SMID UN 20-065-139-

C527 BastropCounty SI

Activity Title: Street Improvements

Activity Type:

Construction/reconstruction of streets

Project Number:

0006

Projected Start Date:

06/29/2020

Project Draw Block by HUD:

Not Blocked

Activity Draw Block by HUD:

Not Blocked

Block Drawdown By Grantee:

Not Blocked

National Objective:

Urgent Need: A community development need having a particular urgency because existing conditions pose a serious and immediate

threat to the health and welfare of the community

Activity Status:

Under Way

Project Title:

Local Infrastructure Program

Projected End Date:

09/30/2024

Project Draw Block Date by HUD:

08/18/2024 by Denise Hall

Activity Draw Block Date by HUD:

08/18/2024 by Denise Hall

Total Budget:

Grant Number Total Budget Most Impacted and Distressed Budget

B-17-DM-48-0001 \$ 110,084.90 \$ 0.00 B-18-DP-48-0001 \$ 0.00 \$ 0.00 \$ 110,084.90 Total: \$ 0.00

Other Funds: \$ 0.00

Total: \$ 110,084.90

Benefit Report Type:

Area Benefit (Census)

Ancillary Activities

None

Proposed Beneficiaries Total Mod Low Low/Mod%

of Persons 13715 0.00

Proposed Accomplishments Total 53620 # of Linear feet of Public Improvement



LMI%: 41.56

Proposed budgets for organizations carrying out Activity:

Responsible Organization Organization Proposed Budget

Bastrop County Local Government \$110,084.90

Location Description:

Construction shall take place in Bastrop County at Big Bow (FEMA PW 4029), McReynolds Rd. (FEMA PW 4043), Cedar Street (FEMA PW 4131), John Craft Rd. (FEMA PW 4294), Mueth Cemetery Road (FEMA PW 4294), Klaus Lane (FEMA PW 4294), Walter Hoffman Road (FEMA PW 4294), Mt. Olive Road (FEMA PW 4294), Blue Flame Rd. (FEMA PW 4294), Mt. Pleasant Rd. (FEMA PW 4294), Porter Road (FEMA PW 4317), Quarter Horse Loop (FEMA PW 4317), KC Drive (FEMA PW 4317), Cassel Way (FEMA PW 4317), High Timbers Rd. (FEMA PW 4317), Nugget Lane (FEMA PW 4317), S. Bob White Dr. (FEMA PW 4317), Cattlemens Drive (FEMA PW 4317), Cardinal Drive (FEMA PW 4317), Martin Lane (FEMA PW 4317), Cardinal Loop (FEMA PW 4317), N. Mockingbird Lane (FEMA PW 4317), Charolais Dr. (FEMA PW 4317), Barton Oaks Dr. (FEMA PW 4425), Winfield Thicket Rd. (FEMA PW 4425), Green Acres Loop (FEMA PW 4425), Young Road (FEMA PW 4425), Loop Road (FEMA PW 4425), Jim Bowie Dr. (FEMA PW 4425), Crafts Prairie Rd. (FEMA PW 4425), Easley Rd. (FEMA PW 4425), O'Grady Rd. (FEMA PW 4425), Ott Rd. (FEMA PW 4425), Marina Rd. (FEMA PW 4425), Farris Lane (FEMA PW 4425). Gotier Trace Road (FEMA PW 4546), Beck Road (FEMA PW 4546), Circle Road (FEMA PW 4546), Cricket Hallow Lane (FEMA PW 4546), Antioch Road (FEMA PW 4546), O'Grady Road (FEMA PW 4546), Center Union Road (FEMA PW 4574), Gotier Trace (FEMA PW 4574), Paffen Rd. (FEMA PW 4574), Pathfinders Way (FEMA PW 4574), Saegert Road (FEMA PW 4574), St. Delight Road (FEMA PW 4574), Willis Lane (FEMA PW 4574), Young Road (FEMA PW 4574), Lakewood Dr. (FEMA PW 4831), Woodland Court (FEMA PW 4831), Gotier Trace (FEMA PW 4831), Long Trail (FEMA PW 4831), O'Grady Road (FEMA PW 4831), Tejas Street (FEMA PW 4831), Center Union Road 2 (FEMA PW 4831), Karisch Road (FEMA PW 4831), Krchnak Road (FEMA PW 4831), Melissa Street (FEMA PW 4897), Pine Valley Loop (FEMA PW 5789), Young School House Road (FEMA PW 5789), Patterson Road (FEMA PW 5789), Pine Canyon Drive (FEMA PW 5789), Young School House Road (FEMA PW 5789), Pine Valley Loop (FEMA PW 5789), Patterson Road (FEMA PW 5789), Joe Cole Lane (FEMA PW 5789), Hidden Shores Road (FEMA PW 5789), John's Road (FEMA PW 5789), Easley Rd. (FEMA PW 5789), St. Mary Rd. (FEMA PW 5789), St. Mary Rd. (FEMA PW 5789), Community Center Road (FEMA PW 5789), Gotier Trace Road (FEMA PW 5821), Harmon Road (FEMA PW 5821), Ponderosa Road (FEMA PW 5821), Lakeside Road (FEMA PW 5821) and Pony Express Drive (FEMA PW 6512).

Activity Description:

Bastrop County shall conduct roadway improvements by reconstructing the driving surface, subgrade, road base milling, applying asphalt, and striping of several streets and complete associated appurtenances, and repair of a bridge. These activities will meet the urgent need national objective.

Environmental Assessment	: UNDERWAY		
Environmental Reviews:	None		
Activity Attributes:	None		
Activity Supporting Documents	:	None	



Grantee Activity Number: INF_SMID_UN_ProjectDelivery[H5b]_F&D

Activity Title: Flood and Drainage Project Delivery

Activity Type:

Rehabilitation/reconstruction of a public improvement

Project Number:

0006

Projected Start Date:

05/16/2022

Project Draw Block by HUD:

Not Blocked

Activity Draw Block by HUD:

Not Blocked

Block Drawdown By Grantee:

Not Blocked

National Objective:

Urgent Need: A community development need having a particular urgency because existing conditions pose a serious and immediate

threat to the health and welfare of the community

Activity Status:

Under Way

Project Title:

Local Infrastructure Program

Projected End Date:

01/01/2026

Project Draw Block Date by HUD:

08/18/2024 by Denise Hall

Activity Draw Block Date by HUD:

Total Budget: \$ 0.00

Most Impacted and

Distressed Budget: \$ 0.00 **Other Funds:** \$ 0.00 **Total Funds:** \$ 0.00

Benefit Report Type:

NA

Ancillary Activities

None

Proposed Accomplishments

of Elevated Structures

Total

Proposed budgets for organizations carrying out Activity:

Responsible Organization Organization Proposed Budget

Texas General Land Office State Agency \$ 0.00

Location Description:

Project delivery costs based on the program, activity type, national objective, and most impacted and distressed designation, will be assessed by the GLO for all applicable subrecipient construction locations.

Activity Description:

GLO project delivery costs in support of the delivery of subrecipient SMID UN flood and drainage projects.



Environmental Assessment:				
Environmental Reviews:	None			
Activity Attributes:	None			
Activity Supporting Documents	:	None		



Grantee Activity Number: INF_SMID_UN_ProjectDelivery[H5b]_PF

Activity Title: Public Facilities Project Delivery

Activity Type:

Rehabilitation/reconstruction of public facilities

Project Number:

0006

Projected Start Date:

05/16/2022

Project Draw Block by HUD:

Not Blocked

Activity Draw Block by HUD:

Not Blocked

Block Drawdown By Grantee:

Not Blocked

National Objective:

Urgent Need: A community development need having a particular urgency because existing conditions pose a serious and immediate

threat to the health and welfare of the community

Activity Status:

Under Way

Project Title:

Local Infrastructure Program

Projected End Date:

01/01/2026

Project Draw Block Date by HUD:

08/18/2024 by Denise Hall

Activity Draw Block Date by HUD:

Total Budget: \$ 0.00

Most Impacted and

Distressed Budget: \$ 0.00 **Other Funds:** \$ 0.00 **Total Funds:** \$ 0.00

Benefit Report Type:

NA

Ancillary Activities

None

Proposed Accomplishments

of Elevated Structures

Total

Proposed budgets for organizations carrying out Activity:

Responsible Organization Organization Proposed Budget

Texas General Land Office State Agency \$ 0.00

Location Description:

Project delivery costs based on the program, activity type, national objective, and most impacted and distressed designation, will be assessed by the GLO for all applicable subrecipient construction locations.

Activity Description:

GLO project delivery costs in support of the delivery of subrecipient SMID UN public facilities projects.



Environmental Assessment:				
Environmental Reviews:	None			
Activity Attributes:	None			
Activity Supporting Documents	:	None		



Grantee Activity Number: INF_SMID_UN_ProjectDelivery[H5b]_SI

Activity Title: Street Improvements Project Delivery

Activity Type:

Construction/reconstruction of streets

Project Number:

0006

Projected Start Date:

05/16/2022

Project Draw Block by HUD:

Not Blocked

Activity Draw Block by HUD:

Not Blocked

Block Drawdown By Grantee:

Not Blocked

National Objective:

Urgent Need: A community development need having a particular urgency because existing conditions pose a serious and immediate

threat to the health and welfare of the community

Activity Status:

Under Way

Project Title:

Local Infrastructure Program

Projected End Date:

01/01/2026

Project Draw Block Date by HUD:

08/18/2024 by Denise Hall

Activity Draw Block Date by HUD:

Total Budget: \$ 0.00

Most Impacted and

Distressed Budget: \$ 0.00 **Other Funds:** \$ 0.00 **Total Funds:** \$ 0.00

Benefit Report Type:

NA

Ancillary Activities

None

Proposed budgets for organizations carrying out Activity:

Responsible Organization Organization Type Proposed Budget

Texas General Land Office State Agency \$ 0.00

Location Description:

Project delivery costs based on the program, activity type, national objective, and most impacted and distressed designation, will be assessed by the GLO for all applicable subrecipient construction locations.

Activity Description:

GLO project delivery costs in support of the delivery of subrecipient SMID UN street improvement projects.



Environmental Assessment:				
Environmental Reviews:	None			
Activity Attributes:	None			
Activity Supporting Documents	:	None		



Grantee Activity Number: INF_SMID_UN_ProjectDelivery[H5b]_WSF

Activity Title: Water/Sewer Facilities Project Delivery

Activity Type:

Construction/reconstruction of water/sewer lines or systems

Project Number:

0006

Projected Start Date:

05/16/2022

Project Draw Block by HUD:

Not Blocked

Activity Draw Block by HUD:

Not Blocked

Block Drawdown By Grantee:

Not Blocked

National Objective:

Urgent Need: A community development need having a particular urgency because existing conditions pose a serious and immediate

threat to the health and welfare of the community

Activity Status:

Under Way

Project Title:

Local Infrastructure Program

Projected End Date:

01/01/2026

Project Draw Block Date by HUD:

08/18/2024 by Denise Hall

Activity Draw Block Date by HUD:

Total Budget: \$ 0.00

Most Impacted and

Distressed Budget: \$ 0.00 **Other Funds:** \$ 0.00 **Total Funds:** \$ 0.00

Benefit Report Type:

NA

Ancillary Activities

None

Proposed budgets for organizations carrying out Activity:

Responsible Organization Organization Type Proposed Budget

Texas General Land Office State Agency \$ 0.00

Location Description:

Project delivery costs based on the program, activity type, national objective, and most impacted and distressed designation, will be assessed by the GLO for all applicable subrecipient construction locations.

Activity Description:

GLO project delivery costs in support of the delivery of subrecipient SMID UN water/sewer facilities projects.



Environmental Assessment:

Environmental Reviews: None

Activity Attributes: None

Activity Supporting Documents: None

Project # / 0007 / Local Buyout/Acquisition Program



Grantee Activity Number: LBAP[Subrecipient Reserve]

Activity Title: Local Buyout and Acquisition Program

Activity Type:

Acquisition - buyout of residential properties

Project Number:

0007

Projected Start Date:

04/28/2019

Project Draw Block by HUD:

Not Blocked

Activity Draw Block by HUD:

Not Blocked

Block Drawdown By Grantee:

Not Blocked

National Objective:

Low/Mod: Benefit to low- and moderate-income persons/families

Activity Status:

Under Way

Project Title:

Local Buyout/Acquisition Program

Projected End Date:

12/28/2022

Project Draw Block Date by HUD:

08/18/2024 by Denise Hall

Activity Draw Block Date by HUD:

08/18/2024 by Denise Hall

Total Budget:

Grant Number Total Budget Most Impacted and Distressed Budget

B-17-DM-48-0001 \$ 2,000,000.00 \$ 0.00 B-18-DP-48-0001 \$ 0.00 \$ 0.00

<u>Total:</u> **\$ 2,000,000.00 \$ 0.00**

Other Funds: \$ 0.00

Total: \$ 2,000,000.00

Benefit Report Type:

Direct (Person)

Ancillary Activities

None

of Housing Units

Proposed BeneficiariesTotalLowModLow/Mod%# of Persons11100.00

Proposed Accomplishments
of Singlefamily Units

Total

Activity funds eligible for DREF (Ike Only)



of Parcels acquired voluntarily # of Parcels acquired by admin settlement # of Parcels acquired by condemnation # of Properties Proposed budgets for organizations carrying out Activity: **Responsible Organization Organization Type Proposed Budget** Texas General Land Office State Agency \$ 2,000,000.00 **Location Description:** Local Buyout/Acquisition Program for areas impacted by the disaster. **Activity Description:** Local Buyout/Acquisition Program for areas impacted by the disaster. **Environmental Assessment: Environmental Reviews:** None **Activity Attributes:** None

Total acquisition compensation to owners

Activity Supporting Documents:





Grantee Activity Number: LBAP_HMID_LMA_20-066-001-

B956_MontgomeryCounty

Activity Title: Buyout Program

Activity Type:

Acquisition - buyout of residential properties

Project Number:

0007

Projected Start Date:

11/24/2019

Project Draw Block by HUD:

Not Blocked

Activity Draw Block by HUD:

Not Blocked

Block Drawdown By Grantee:

Not Blocked

National Objective:

Low/Mod: Benefit to low- and moderate-income persons/families

Activity Status:

Under Way

Project Title:

Local Buyout/Acquisition Program

Projected End Date:

11/30/2025

Project Draw Block Date by HUD:

08/18/2024 by Denise Hall

Activity Draw Block Date by HUD:

Total Budget:

Grant Number Total Budget Most Impacted and Distressed Budget

B-17-DM-48-0001 \$ 1,572,503.58 \$ 1,572,503.58

B-18-DP-48-0001 \$ 0.00 \$ 0.00

<u>Total:</u> **\$ 1,572,503.58 \$ 1,572,503.58**

Other Funds: \$ 0.00

Total: \$ 1,572,503.58

Benefit Report Type:

Area Benefit (Survey)

Ancillary Activities

None

Proposed BeneficiariesTotalLowModLow/Mod%# of Persons122041035062.30

Proposed Accomplishments

of Singlefamily Units

7

of Multifamily Units



of Housing Units 7

Activity funds eligible for DREF (Ike Only)

Total acquisition compensation to owners

of Parcels acquired voluntarily

of Parcels acquired by admin settlement

of Parcels acquired by condemnation

of Properties

Proposed budgets for organizations carrying out Activity:

Montgomery County Local Government \$ 1,572,503.58

Location Description:

Activities shall take place in Montgomery County, and provide a city-wide benefit to the City of Patton Village. Zip Codes 77301 - 77306, 77316, 77318, 77328, 77333, 77339, 77535 - 77538, 77362, 77365, 77372, 77378, 77380 - 77382, 77384 - 77386, 77387 and 77447.

Activity Description:

Montgomery County will provide a buyout program for residential dwellings affected by Hurricane Harvey. Assistance will be provided to homeowners who are located in a floodplain or reside in a repetitive flood area and who agree to relocate to outside the floodplain or a location of reduced flood risk. Once these households have completed the acquisition process the land will be used as a water retention area for future flooding benefitting the City of Patton Village. These activities will meet low to moderate income area benefit national objective.

Environmental Assessment: UNDERWAY

Environmental Reviews: None

Activity Attributes: None

Activity Supporting Documents:

Document PattonVillageLMISD.pdf



Grantee Activity Number: LBAP_HMID_LMA_20-066-022-C166_RoseCity

Activity Title: Acquisition - general

Activity Type:

Acquisition - general

Project Number:

0007

Projected Start Date:

02/10/2020

Project Draw Block by HUD:

Not Blocked

Activity Draw Block by HUD:

Not Blocked

Block Drawdown By Grantee:

Not Blocked

National Objective:

Low/Mod: Benefit to low- and moderate-income persons/families

Activity Status:

Under Way

Project Title:

Local Buyout/Acquisition Program

Projected End Date:

04/30/2024

Project Draw Block Date by HUD:

08/18/2024 by Denise Hall

Activity Draw Block Date by HUD:

08/18/2024 by Denise Hall

Total Budget:

Grant Number Total Budget Most Impacted and Distressed Budget

B-17-DM-48-0001 \$ 1,560,000.00 \$ 1,560,000.00

B-18-DP-48-0001 \$ 0.00 \$ 0.00

Total: \$1,560,000.00 \$1,560,000.00

Other Funds: \$ 0.00

Total: \$ 1,560,000.00

Benefit Report Type:

Direct (Households)

Ancillary Activities

None

Proposed BeneficiariesTotalLowModLow/Mod%# Owner Households1111100.00# of Households1111100.00# of Permanent Jobs Created0.0

Proposed Accomplishments Total

of Singlefamily Units



of Housing Units 11

Total acquisition compensation to owners

of Parcels acquired voluntarily

of Parcels acquired by admin settlement

of Parcels acquired by condemnation

of buildings (non-residential)

of Properties

Proposed budgets for organizations carrying out Activity:

Rose City Unknown \$ 1,560,000.00

Location Description:

Activities shall take place in the City of Rose City. Zip Code 77662.

Activity Description:

The City of Rose City will provide an acquisition program for residential dwellings affected by Hurricane Harvey. Assistance will be provided to homeowners who are located in a floodplain or reside in a repetitive flood area and who agree to relocate to outside the floodplain or a location of reduced flood risk. These activities will meet low to moderate income national objective.

Environmental Assessment: UNDERWAY

Environmental Reviews: None

Activity Attributes: None



Grantee Activity Number: LBAP_HMID_LMA_20-066-025-

C202 BridgeCity

Activity Title: Buyout Program - Acquisition

Activity Type:

Acquisition - buyout of residential properties

Project Number:

0007

Projected Start Date:

01/27/2020

Project Draw Block by HUD:

Not Blocked

Activity Draw Block by HUD:

Not Blocked

Block Drawdown By Grantee:

Not Blocked

National Objective:

Low/Mod: Benefit to low- and moderate-income persons/families

Activity Status:

Under Way

Project Title:

Local Buyout/Acquisition Program

Projected End Date:

04/30/2024

Project Draw Block Date by HUD:

08/18/2024 by Denise Hall

Activity Draw Block Date by HUD:

08/18/2024 by Denise Hall

Total Budget:

Grant Number Total Budget Most Impacted and Distressed Budget

B-17-DM-48-0001 \$ 932,436.56 \$ 932,436.56

B-18-DP-48-0001 \$ 0.00 \$ 0.00

<u>Total:</u> **\$ 932,436.56 \$ 932,436.56**

Other Funds: \$ 0.00

Total: \$ 932,436.56

Benefit Report Type:

Area Benefit (Census)

Ancillary Activities

None

Proposed BeneficiariesTotalLowModLow/Mod%# of Persons1940112057.73

Proposed Accomplishments

of Singlefamily Units

1

of Housing Units



Activity funds eligible for DREF (Ike Only)

Total acquisition compensation to owners

of Parcels acquired voluntarily

of Parcels acquired by admin settlement

of Parcels acquired by condemnation

of Properties

LMI%: 57.73

Proposed budgets for organizations carrying out Activity:

Bridge City Local Government \$ 932,436.56

Location Description:

Activities shall take place in the City of Bridge City. Zip Code 77611.

Activity Description:

The City of Bridge City will provide an acquisition and buyout program for residential dwellings affected by Hurricane Harvey. Assistance will be provided to homeowners who are located in a floodplain or reside in a repetitive flood area and who agree to relocate to outside the floodplain or a location of reduced flood risk. These activities will meet low to moderate income national objective.

Environmental Assessment: UNDERWAY

Environmental Reviews: None

Activity Attributes: None



Grantee Activity Number: LBAP HMID LMA 20-066-029-

C223 WestOrange

Activity Title: Acquisition - general

Activity Type:

Acquisition - general

Project Number:

0007

Projected Start Date:

02/03/2020

Project Draw Block by HUD:

Not Blocked

Activity Draw Block by HUD:

Not Blocked

Block Drawdown By Grantee:

Not Blocked

National Objective:

Low/Mod: Benefit to low- and moderate-income persons/families

Activity Status:

Under Way

Project Title:

Local Buyout/Acquisition Program

Projected End Date:

12/31/2023

Project Draw Block Date by HUD:

08/18/2024 by Denise Hall

Activity Draw Block Date by HUD:

08/18/2024 by Denise Hall

Total Budget:

Grant Number Total Budget Most Impacted and Distressed Budget

B-17-DM-48-0001 \$ 2,218,416.86 \$ 2,218,416.86

B-18-DP-48-0001 \$ 0.00 \$ 0.00

<u>Total:</u> **\$ 2,218,416.86 \$ 2,218,416.86**

Other Funds: \$ 0.00

Total: \$ 2,218,416.86

Benefit Report Type:

Direct (Households)

Ancillary Activities

None

Proposed BeneficiariesTotalLowModLow/Mod%# Owner Households2020100.00# of Households2020100.00# of Permanent Jobs Created0.0

Proposed Accomplishments Total



# of Singlefamily Units	20
# of Housing Units	20

Total acquisition compensation to owners

of Parcels acquired voluntarily

of Parcels acquired by admin settlement

of Parcels acquired by condemnation

of buildings (non-residential)

of Properties

Proposed budgets for organizations carrying out Activity:

Responsible OrganizationOrganization TypeProposed BudgetWest OrangeUnknown\$ 2,218,416.86

Location Description:

Activities shall take place in the City of West Orange. Zip Code 77630.

Activity Description:

The City of West Orange will provide an acquisition program for residential dwellings affected by Hurricane Harvey. Assistance will be provided to homeowners who are located in a floodplain or reside in a repetitive flood area and who agree to relocate to outside the floodplain or a location of reduced flood risk. These activities will meet low to moderate income national objective.

Environmental Assessment: UNDERWAY

Environmental Reviews: None

Activity Attributes: None



Grantee Activity Number: LBAP_HMID_LMA_20-066-030-C224_Ingleside

Activity Title: Acquisition - general

Activity Type:

Acquisition - general

Project Number:

0007

Projected Start Date:

02/21/2020

Project Draw Block by HUD:

Not Blocked

Activity Draw Block by HUD:

Not Blocked

Block Drawdown By Grantee:

Not Blocked

National Objective:

Low/Mod: Benefit to low- and moderate-income persons/families

Activity Status:

Under Way

Project Title:

Local Buyout/Acquisition Program

Projected End Date:

04/30/2024

Project Draw Block Date by HUD:

08/18/2024 by Denise Hall

Activity Draw Block Date by HUD:

08/18/2024 by Denise Hall

Total Budget:

Grant Number Total Budget Most Impacted and Distressed Budget

B-17-DM-48-0001 \$ 724,113.15 \$ 724,113.15

B-18-DP-48-0001 \$ 0.00 \$ 0.00

<u>Total:</u> **\$ 724,113.15 \$ 724,113.15**

Other Funds: \$ 0.00

Total: \$ 724,113.15

Benefit Report Type:

Direct (Households)

Ancillary Activities

None

Proposed BeneficiariesTotalLowModLow/Mod%# Owner Households55100.00# of Households55100.00# of Permanent Jobs Created0.0

Proposed Accomplishments Total

of Singlefamily Units



5

of Housing Units 5

Total acquisition compensation to owners

- # of Parcels acquired voluntarily
- # of Parcels acquired by admin settlement
- # of Parcels acquired by condemnation
- # of buildings (non-residential)
- # of Properties

Proposed budgets for organizations carrying out Activity:

Ingleside Local Government \$ 724,113.15

Location Description:

Activities shall take place in the City of Ingleside. Zip Code 78362.

Activity Description:

The City of Ingleside will provide an acquisition program for residential dwellings affected by Hurricane Harvey. Assistance will be provided to homeowners who are located in a floodplain or reside in a repetitive flood area and who agree to relocate to outside the floodplain or a location of reduced flood risk. These activities will meet low to moderate income national objective.

Environmental Assessment: UNDERWAY

Environmental Reviews: None

Activity Attributes: None



Grantee Activity Number: LBAP_HMID_LMA_20-066-034-

C232_PortArthur_ACQ

Activity Title: Acquisition Program

Activity Type:

Acquisition - general

Project Number:

0007

Projected Start Date:

10/28/2020

Project Draw Block by HUD:

Not Blocked

Activity Draw Block by HUD:

Not Blocked

Block Drawdown By Grantee:

Not Blocked

National Objective:

Low/Mod: Benefit to low- and moderate-income persons/families

Activity Status:

Under Way

Project Title:

Local Buyout/Acquisition Program

Projected End Date:

12/30/2023

Project Draw Block Date by HUD:

08/18/2024 by Denise Hall

Activity Draw Block Date by HUD:

Total Budget:

Grant Number Total Budget Most Impacted and Distressed Budget

B-17-DM-48-0001 \$ 2,831,953.01 \$ 2,831,953.01

B-18-DP-48-0001 \$ 0.00 \$ 0.00

<u>Total:</u> **\$ 2,831,953.01 \$ 2,831,953.01**

Other Funds: \$ 0.00

Total: \$ 2,831,953.01

Benefit Report Type:

Direct (Households)

Ancillary Activities

Proposed Beneficiaries	Total	Low	Mod	Low/Mod%
# Renter Households				0.0
# Owner Households	22		22	100.00
# of Households	22		22	100.00
# of Permanent Jobs Created				0.0



Total Proposed Accomplishments # of Singlefamily Units 22 # of Multifamily Units # of Housing Units 22 Total acquisition compensation to owners # of Parcels acquired voluntarily # of Parcels acquired by admin settlement # of Parcels acquired by condemnation # of buildings (non-residential) # of Properties Proposed budgets for organizations carrying out Activity: **Responsible Organization Organization Type Proposed Budget** Port Arthur Unknown \$ 2,831,953.01 **Location Description:** Activities shall take place in the City of Port Arthur. Zip Codes 77640 - 77642. **Activity Description:** The City of Port Arthur will provide an acquisition program for residential dwellings affected by Hurricane Harvey. Assistance will be provided to homeowners who are located in a floodplain or reside in a repetitive flood area and who agree to relocate to outside the floodplain or a location of reduced flood risk. These activities will meet low to moderate income national objective. **Environmental Assessment: UNDERWAY Environmental Reviews:** None



Activity Attributes:

Activity Supporting Documents:

None

Grantee Activity Number: LBAP_HMID_LMB_20-066-001-

B956 MontgomeryCounty

Activity Title: Buyout Program

Activity Type:

Acquisition - buyout of residential properties

Project Number:

0007

Projected Start Date:

11/25/2019

Project Draw Block by HUD:

Not Blocked

Activity Draw Block by HUD:

Not Blocked

Block Drawdown By Grantee:

Not Blocked

National Objective:

Low/Mod: Benefit to low- and moderate-income persons/families

Activity Status:

Under Way

Project Title:

Local Buyout/Acquisition Program

Projected End Date:

11/30/2025

Project Draw Block Date by HUD:

08/18/2024 by Denise Hall

Activity Draw Block Date by HUD:

08/18/2024 by Denise Hall

Total Budget:

Grant Number Total Budget Most Impacted and Distressed Budget

B-17-DM-48-0001 \$ 5,523,431.00 \$ 5,523,431.00

B-18-DP-48-0001 \$ 0.00 \$ 0.00

<u>Total:</u> **\$ 5,523,431.00 \$ 5,523,431.00**

Other Funds: \$ 0.00

Total: \$ 5,523,431.00

Benefit Report Type:

Direct (Households)

Ancillary Activities

Proposed Beneficiaries	Total	Low	Mod	Low/Mod%
# Renter Households				0.0
# Owner Households	27		27	100.00
# of Persons				0.0
# of Households	27		27	100.00



Proposed Accomplishments

of Singlefamily Units

27

of Multifamily Units

of Housing Units 27

Activity funds eligible for DREF (Ike Only)

Total acquisition compensation to owners

of Parcels acquired voluntarily

of Parcels acquired by admin settlement

of Parcels acquired by condemnation

of Properties

Proposed budgets for organizations carrying out Activity:

Responsible OrganizationOrganization TypeProposed BudgetMontgomery CountyLocal Government\$ 5,523,431.00

Location Description:

Activities shall take place in Montgomery County, specifically throughout the City of Patton Village. Zip Codes 77301 - 77306, 77316, 77318, 77328, 77333, 77339, 77535 - 77538, 77362, 77365, 77372, 77378, 77380 - 77382, 77384 - 77386, 77387 and 77447.

Activity Description:

Montgomery County will provide a buyout program for residential dwellings affected by Hurricane Harvey. Assistance will be provided to homeowners who are located in a floodplain or reside in a repetitive flood area and who agree to relocate to outside the floodplain or a location of reduced flood risk. Once these households have completed the acquisition process the land will be used as a water retention area for future flooding benefitting the City of Patton Village. These activities will meet low to moderate income national objective.

Environmental Assessment: UNDERWAY

Environmental Reviews: None

Activity Attributes: None



Grantee Activity Number: LBAP_HMID_LMB_20-066-004-

C033 VictoriaCounty

Activity Title: Buyout Program

Activity Type:

Acquisition - buyout of residential properties

Project Number:

0007

Projected Start Date:

12/02/2019

Project Draw Block by HUD:

Not Blocked

Activity Draw Block by HUD:

Not Blocked

Block Drawdown By Grantee:

Not Blocked

National Objective:

Low/Mod: Benefit to low- and moderate-income persons/families

Activity Status:

Under Way

Project Title:

Local Buyout/Acquisition Program

Projected End Date:

12/31/2023

Project Draw Block Date by HUD:

08/18/2024 by Denise Hall

Activity Draw Block Date by HUD:

08/18/2024 by Denise Hall

Total Budget:

Grant Number Total Budget Most Impacted and Distressed Budget

B-17-DM-48-0001 \$ 1,492,350.22 \$ 1,492,350.22

B-18-DP-48-0001 \$ 0.00 \$ 0.00

<u>Total:</u> **\$ 1,492,350.22 \$ 1,492,350.22**

Other Funds: \$ 0.00

Total: \$ 1,492,350.22

Benefit Report Type:

Direct (Households)

Ancillary Activities

None

Proposed BeneficiariesTotalLowModLow/Mod%# Owner Households2121100.00# of Households2121100.00

Proposed Accomplishments
of Singlefamily Units
21



of Housing Units 21

Activity funds eligible for DREF (Ike Only)

Total acquisition compensation to owners

of Parcels acquired voluntarily

of Parcels acquired by admin settlement

of Parcels acquired by condemnation

of Properties

Proposed budgets for organizations carrying out Activity:

Responsible Organization Organization Type Proposed Budget

Victoria County Unknown \$1,492,350.22

Location Description:

Activities shall take place in Victoria County. Zip Codes 77901 - 77905, 77951, 77968, 77973, 77974, 77976, 77977, 77988 and 77995.

Activity Description:

Victoria County will provide a buyout program for residential dwellings affected by Hurricane Harvey. Assistance will be provided to homeowners who are located in a floodplain or reside in a repetitive flood area and who agree to relocate to outside the floodplain or a location of reduced flood risk. These activities will meet low to moderate income national objective.

Environmental Assessment: UNDERWAY

Environmental Reviews: None

Activity Attributes: None



Grantee Activity Number: LBAP_HMID_LMB_20-066-005-C034_Wharton

Activity Title: Buyout Program

Activity Type:

Acquisition - buyout of residential properties

Project Number:

0007

Projected Start Date:

11/22/2019

Project Draw Block by HUD:

Not Blocked

Activity Draw Block by HUD:

Not Blocked

Block Drawdown By Grantee:

Not Blocked

National Objective:

Low/Mod: Benefit to low- and moderate-income persons/families

Activity Status:

Under Way

Project Title:

Local Buyout/Acquisition Program

Projected End Date:

12/31/2023

Project Draw Block Date by HUD:

08/18/2024 by Denise Hall

Activity Draw Block Date by HUD:

08/18/2024 by Denise Hall

Total Budget:

Grant Number Total Budget Most Impacted and Distressed Budget

B-17-DM-48-0001 \$ 1,193,649.00 \$ 1,193,649.00

B-18-DP-48-0001 \$ 0.00 \$ 0.00

Total: \$1,193,649.00 \$1,193,649.00

Other Funds: \$ 0.00

Total: \$ 1,193,649.00

Benefit Report Type:

Direct (Households)

Ancillary Activities

None

Proposed Beneficiaries	Total	Low	Mod	Low/Mod%
# Owner Households	14		14	100.00
# of Households	14		14	100.00

Proposed AccomplishmentsTotal# of Singlefamily Units14# of Housing Units14



Activity funds eligible for DREF (Ike Only)

Total acquisition compensation to owners

of Parcels acquired voluntarily

of Parcels acquired by admin settlement

of Parcels acquired by condemnation

of Properties

Proposed budgets for organizations carrying out Activity:

Responsible OrganizationOrganization TypeProposed BudgetWhartonLocal Government\$ 1,193,649.00

Location Description:

Activities shall take place in the City of Wharton. Zip Code 77488.

Activity Description:

The City of Wharton will provide a buyout program for residential dwellings affected by Hurricane Harvey. Assistance will be provided to homeowners who are located in a floodplain or reside in a repetitive flood area and who agree to relocate to outside the floodplain or a location of reduced flood risk. These activities will meet low to moderate income national objective.

Environmental Assessment: UNDERWAY

Environmental Reviews: None

Activity Attributes: None



Grantee Activity Number: LBAP_HMID_LMB_20-066-007-C041_Victoria

Activity Title: Buyout Program

Activity Type:

Acquisition - buyout of residential properties

Project Number:

0007

Projected Start Date:

11/08/2019

Project Draw Block by HUD:

Not Blocked

Activity Draw Block by HUD:

Not Blocked

Block Drawdown By Grantee:

Not Blocked

National Objective:

Low/Mod: Benefit to low- and moderate-income persons/families

Activity Status:

Under Way

Project Title:

Local Buyout/Acquisition Program

Projected End Date:

10/31/2023

Project Draw Block Date by HUD:

08/18/2024 by Denise Hall

Activity Draw Block Date by HUD:

08/18/2024 by Denise Hall

Total Budget:

Grant Number Total Budget Most Impacted and Distressed Budget

B-17-DM-48-0001 \$ 1,408,929.29 \$ 1,408,929.29

B-18-DP-48-0001 \$ 0.00 \$ 0.00

Total: \$1,408,929.29 \$1,408,929.29

Other Funds: \$ 0.00

Total: \$ 1,408,929.29

Benefit Report Type:

Direct (Households)

Ancillary Activities

None

Proposed BeneficiariesTotalLowModLow/Mod%# Owner Households2222100.00# of Households2222100.00

Proposed AccomplishmentsTotal# of Singlefamily Units22# of Housing Units22



Activity funds eligible for DREF (Ike Only)

Total acquisition compensation to owners

of Parcels acquired voluntarily

of Parcels acquired by admin settlement

of Parcels acquired by condemnation

of Properties

Proposed budgets for organizations carrying out Activity:

Responsible OrganizationOrganization TypeProposed BudgetVictoria, City of (INC)Local Government\$ 1,408,929.29

Location Description:

Activities shall take place in the City of Victoria. Zip Codes 77901 - 77905.

Activity Description:

The City of Victoria will provide a buyout program for residential dwellings affected by Hurricane Harvey. Assistance will be provided to homeowners who are located in a floodplain or reside in a repetitive flood area and who agree to relocate to outside the floodplain or a location of reduced flood risk. These activities will meet low to moderate income national objective.

Environmental Assessment: COMPLETED

Environmental Reviews: None

Activity Attributes: None



Grantee Activity Number: LBAP_HMID_LMB_20-066-008-C043_TexasCity

Activity Title: Buyout Program

Activity Type:

Acquisition - buyout of residential properties

Project Number:

0007

Projected Start Date:

11/13/2019

Project Draw Block by HUD:

Not Blocked

Activity Draw Block by HUD:

Not Blocked

Block Drawdown By Grantee:

Not Blocked

National Objective:

Low/Mod: Benefit to low- and moderate-income persons/families

Activity Status:

Under Way

Project Title:

Local Buyout/Acquisition Program

Projected End Date:

10/31/2024

Project Draw Block Date by HUD:

08/18/2024 by Denise Hall

Activity Draw Block Date by HUD:

08/18/2024 by Denise Hall

Total Budget:

Grant Number Total Budget Most Impacted and Distressed Budget

B-17-DM-48-0001 \$ 316,163.84 \$ 316,163.84

B-18-DP-48-0001 \$ 0.00 \$ 0.00

<u>Total:</u> **\$ 316,163.84 \$ 316,163.84**

Other Funds: \$ 0.00

Total: \$ 316,163.84

Benefit Report Type:

Direct (Households)

Ancillary Activities

None

Proposed BeneficiariesTotalLowModLow/Mod%# Owner Households22100.00# of Households22100.00

Proposed Accomplishments
of Singlefamily Units

2

of Housing Units



2

Activity funds eligible for DREF (Ike Only)

Total acquisition compensation to owners

of Parcels acquired voluntarily

of Parcels acquired by admin settlement

of Parcels acquired by condemnation

of Properties

Proposed budgets for organizations carrying out Activity:

Responsible OrganizationOrganization TypeProposed BudgetTexas CityUnknown\$ 316,163.84

Location Description:

Activities shall take place in the City of Texas City. Zip Codes 77539,77568,77590 - 77592 and 77951.

None

Activity Description:

Environmental Reviews:

The City of Texas City will provide a buyout program for residential dwellings affected by Hurricane Harvey. Assistance will be provided to homeowners who are located in a floodplain or reside in a repetitive flood area and who agree to relocate to outside the floodplain or a location of reduced flood risk. These activities will meet low to moderate income national objective.

Environmental Assessment: UNDERWAY

Activity Attributes: None



Grantee Activity Number: LBAP_HMID_LMB_20-066-009-

C052 WhartonCounty

Activity Title: Buyout Program

Activity Type:

Acquisition - buyout of residential properties

Project Number:

0007

Projected Start Date:

11/14/2019

Project Draw Block by HUD:

Not Blocked

Activity Draw Block by HUD:

Not Blocked

Block Drawdown By Grantee:

Not Blocked

National Objective:

Low/Mod: Benefit to low- and moderate-income persons/families

Activity Status:

Under Way

Project Title:

Local Buyout/Acquisition Program

Projected End Date:

10/31/2024

Project Draw Block Date by HUD:

08/18/2024 by Denise Hall

Activity Draw Block Date by HUD:

08/18/2024 by Denise Hall

Total Budget:

Grant Number Total Budget Most Impacted and Distressed Budget

B-17-DM-48-0001 \$ 932,302.84 \$ 932,302.84

B-18-DP-48-0001 \$ 0.00 \$ 0.00

<u>Total:</u> **\$ 932,302.84 \$ 932,302.84**

Other Funds: \$ 0.00

Total: \$ 932,302.84

Benefit Report Type:

Direct (Households)

Ancillary Activities

None

Proposed BeneficiariesTotalLowModLow/Mod%# Owner Households44100.00# of Households44100.00

Proposed Accomplishments
of Singlefamily Units
4



of Housing Units 4

Activity funds eligible for DREF (Ike Only)

Total acquisition compensation to owners

of Parcels acquired voluntarily

of Parcels acquired by admin settlement

of Parcels acquired by condemnation

of Properties

Proposed budgets for organizations carrying out Activity:

Wharton, County of Local Government \$ 932,302.84

Location Description:

Activities shall take place in Wharton County. Zip Codes 77420, 77432, 77435, 77436, 77437, 77443, 77448, 77453, 77454, 77455, 77467 and 77488.

Activity Description:

Wharton County will provide a buyout program for residential dwellings affected by Hurricane Harvey. Assistance will be provided to homeowners who are located in a floodplain or reside in a repetitive flood area and who agree to relocate to outside the floodplain or a location of reduced flood risk. These activities will meet low to moderate income national objective.

Environmental Assessment: UNDERWAY

Environmental Reviews: None

Activity Attributes: None



Grantee Activity Number: LBAP_HMID_LMB_20-066-010-

C063 FayetteCounty

Activity Title: Buyout Program

Activity Type:

Acquisition - buyout of residential properties

Project Number:

0007

Projected Start Date:

11/22/2019

Project Draw Block by HUD:

Not Blocked

Activity Draw Block by HUD:

Not Blocked

Block Drawdown By Grantee:

Not Blocked

National Objective:

Low/Mod: Benefit to low- and moderate-income persons/families

Activity Status:

Under Way

Project Title:

Local Buyout/Acquisition Program

Projected End Date:

12/31/2023

Project Draw Block Date by HUD:

08/18/2024 by Denise Hall

Activity Draw Block Date by HUD:

08/18/2024 by Denise Hall

Total Budget:

Grant Number Total Budget Most Impacted and Distressed Budget

B-17-DM-48-0001 \$ 1,097,587.46 \$ 1,097,587.46

B-18-DP-48-0001 \$ 0.00 \$ 0.00

<u>Total:</u> **\$ 1,097,587.46 \$ 1,097,587.46**

Other Funds: \$ 0.00

Total: \$ 1,097,587.46

Benefit Report Type:

Direct (Households)

Ancillary Activities

None

Proposed BeneficiariesTotalLowModLow/Mod%# Owner Households1111100.00# of Households1111100.00

Proposed Accomplishments
of Singlefamily Units

11



of Housing Units 11

Activity funds eligible for DREF (Ike Only)

Total acquisition compensation to owners

of Parcels acquired voluntarily

of Parcels acquired by admin settlement

of Parcels acquired by condemnation

of Properties

Proposed budgets for organizations carrying out Activity:

Responsible Organization Organization Type Proposed Budget

Fayette, County of Local Government \$ 1,097,587.46

Location Description:

Activities shall take place in Fayette County. Zip Codes 78932, 78938, 78940, 78941, 78945, 78946, 78949, 78952, 78954, 78956, 78960, 78961 and 78963.

Activity Description:

Fayette County will provide a buyout program for residential dwellings affected by Hurricane Harvey. Assistance will be provided to homeowners who are located in a floodplain or reside in a repetitive flood area and who agree to relocate to outside the floodplain or a location of reduced flood risk. These activities will meet low to moderate income national objective.

Environmental Assessment: UNDERWAY

Environmental Reviews: None

Activity Attributes: None



Grantee Activity Number: LBAP_HMID_LMB_20-066-013-

C095 LibertyCounty

Activity Title: Buyout Program

Activity Type:

Acquisition - buyout of residential properties

Project Number:

0007

Projected Start Date:

11/14/2019

Project Draw Block by HUD:

Not Blocked

Activity Draw Block by HUD:

Not Blocked

Block Drawdown By Grantee:

Not Blocked

National Objective:

Low/Mod: Benefit to low- and moderate-income persons/families

Activity Status:

Under Way

Project Title:

Local Buyout/Acquisition Program

Projected End Date:

12/31/2023

Project Draw Block Date by HUD:

08/18/2024 by Denise Hall

Activity Draw Block Date by HUD:

08/18/2024 by Denise Hall

Total Budget:

Grant Number Total Budget Most Impacted and Distressed Budget

B-17-DM-48-0001 \$ 3,560,050.45 \$ 3,560,050.45

B-18-DP-48-0001 \$ 0.00 \$ 0.00

<u>Total:</u> \$ 3,560,050.45 \$ 3,560,050.45

Other Funds: \$ 0.00

Total: \$ 3,560,050.45

Benefit Report Type:

Direct (Households)

Ancillary Activities

None

 Proposed Beneficiaries
 Total
 Low
 Mod
 Low/Mod%

 # Owner Households
 45
 45
 100.00

 # of Households
 45
 45
 100.00

Proposed Accomplishments
of Singlefamily Units
45



of Housing Units 45

Activity funds eligible for DREF (Ike Only)

Total acquisition compensation to owners

of Parcels acquired voluntarily

of Parcels acquired by admin settlement

of Parcels acquired by condemnation

of Properties

Proposed budgets for organizations carrying out Activity:

Responsible Organization Organization Proposed Budget

Liberty County Local Government \$ 3,560,050.45

Location Description:

Activities shall take place in Liberty County. Zip Codes 77327, 77328, 77336, 77357, 77368, 77369, 77372, 77533, 77535, 77538, 77561, 77564, 77575 and 77582.

Activity Description:

Liberty County will provide a buyout program for residential dwellings affected by Hurricane Harvey. Assistance will be provided to homeowners who are located in a floodplain or reside in a repetitive flood area and who agree to relocate to outside the floodplain or a location of reduced flood risk. These activities will meet low to moderate income national objective.

Environmental Assessment: UNDERWAY

Environmental Reviews: None

Activity Attributes: None



Grantee Activity Number: LBAP_HMID_LMB_20-066-015-

C108 NewtonCounty

Activity Title: Buyout Program

Activity Type:

Acquisition - buyout of residential properties

Project Number:

0007

Projected Start Date:

12/06/2019

Project Draw Block by HUD:

Not Blocked

Activity Draw Block by HUD:

Not Blocked

Block Drawdown By Grantee:

Not Blocked

National Objective:

Low/Mod: Benefit to low- and moderate-income persons/families

Activity Status:

Under Way

Project Title:

Local Buyout/Acquisition Program

Projected End Date:

01/31/2025

Project Draw Block Date by HUD:

08/18/2024 by Denise Hall

Activity Draw Block Date by HUD:

08/18/2024 by Denise Hall

Total Budget:

Grant Number Total Budget Most Impacted and Distressed Budget

B-17-DM-48-0001 \$ 5,167,238.00 \$ 5,167,238.00

B-18-DP-48-0001 \$ 0.00 \$ 0.00

<u>Total:</u> **\$5,167,238.00 \$5,167,238.00**

Other Funds: \$ 0.00

Total: \$ 5,167,238.00

Benefit Report Type:

Direct (Households)

Ancillary Activities

None

 Proposed Beneficiaries
 Total
 Low
 Mod
 Low/Mod%

 # Owner Households
 47
 47
 100.00

 # of Households
 47
 47
 100.00

Proposed Accomplishments
of Singlefamily Units

47



of Housing Units 47

Activity funds eligible for DREF (Ike Only)

Total acquisition compensation to owners

of Parcels acquired voluntarily

of Parcels acquired by admin settlement

of Parcels acquired by condemnation

of Properties

Proposed budgets for organizations carrying out Activity:

Responsible OrganizationOrganization TypeProposed BudgetNewton CountyLocal Government\$ 5,167,238.00

Location Description:

Activities shall take place in Newton County. Zip Codes 75928, 75932, 75933, 75951, 75966, 75977, 77612, 77614, 77626 and 77632.

Activity Description:

Newton County will provide a buyout program for residential dwellings affected by Hurricane Harvey. Assistance will be provided to homeowners who are located in a floodplain or reside in a repetitive flood area and who agree to relocate to outside the floodplain or a location of reduced flood risk. These activities will meet low to moderate income national objective.

Environmental Assessment: UNDERWAY

Environmental Reviews: None

Activity Attributes: None



Grantee Activity Number: LBAP HMID LMB 20-066-017-

C123 CorpusChristi

Activity Title: Buyout Program

Activity Type:

Acquisition - buyout of residential properties

Project Number:

0007

Projected Start Date:

01/10/2020

Project Draw Block by HUD:

Not Blocked

Activity Draw Block by HUD:

Not Blocked

Block Drawdown By Grantee:

Not Blocked

National Objective:

Low/Mod: Benefit to low- and moderate-income persons/families

Activity Status:

Under Way

Project Title:

Local Buyout/Acquisition Program

Projected End Date:

12/31/2023

Project Draw Block Date by HUD:

08/18/2024 by Denise Hall

Activity Draw Block Date by HUD:

08/18/2024 by Denise Hall

Total Budget:

Grant Number Most Impacted and Distressed Budget Total Budget

B-17-DM-48-0001 \$ 906,537.05 \$ 906,537.05

B-18-DP-48-0001 \$ 0.00 \$ 0.00

Total: \$ 906,537.05 \$ 906,537.05

Other Funds: \$ 0.00

Total: \$ 906,537.05

Benefit Report Type:

Direct (Households)

Ancillary Activities

None

Proposed Beneficiaries Total Mod Low/Mod% Low # Owner Households 7 7 100.00 # of Households 7 7 100.00

Proposed Accomplishments Total 7

of Singlefamily Units



of Housing Units 7

Activity funds eligible for DREF (Ike Only)

Total acquisition compensation to owners

of Parcels acquired voluntarily

of Parcels acquired by admin settlement

of Parcels acquired by condemnation

of Properties

Proposed budgets for organizations carrying out Activity:

Corpus Christi, City Of Local Government \$ 906,537.05

Location Description:

Activities shall take place in the City of Corpus Christi. Zip Codes 78401 - 78419 and 78471 - 78477.

Activity Description:

The City of Corpus Christi will provide a buyout program for residential dwellings affected by Hurricane Harvey. Assistance will be provided to homeowners who are located in a floodplain or reside in a repetitive flood area and who agree to relocate to outside the floodplain or a location of reduced flood risk. These activities will meet low to moderate income national objective.

Environmental Assessment: UNDERWAY

Environmental Reviews: None

Activity Attributes: None



Grantee Activity Number: LBAP_HMID_LMB_20-066-019-C134_Nome

Activity Title: Buyout Program

Activity Type:

Acquisition - buyout of residential properties

Project Number:

0007

Projected Start Date:

01/23/2020

Project Draw Block by HUD:

Not Blocked

Activity Draw Block by HUD:

Not Blocked

Block Drawdown By Grantee:

Not Blocked

National Objective:

Low/Mod: Benefit to low- and moderate-income persons/families

Activity Status:

Under Way

Project Title:

Local Buyout/Acquisition Program

Projected End Date:

01/31/2023

Project Draw Block Date by HUD:

08/18/2024 by Denise Hall

Activity Draw Block Date by HUD:

08/18/2024 by Denise Hall

Total Budget:

Grant Number Total Budget Most Impacted and Distressed Budget

B-17-DM-48-0001 \$ 796,310.37 \$ 796,310.37

B-18-DP-48-0001 \$ 0.00 \$ 0.00

<u>Total:</u> **\$ 796,310.37 \$ 796,310.37**

Other Funds: \$ 0.00

Total: \$ 796,310.37

Benefit Report Type:

Direct (Households)

Ancillary Activities

None

Proposed BeneficiariesTotalLowModLow/Mod%# Owner Households1414100.00# of Households1414100.00

Proposed Accomplishments

of Singlefamily Units

14

of Housing Units



14

Activity funds eligible for DREF (Ike Only)

Total acquisition compensation to owners

of Parcels acquired voluntarily

of Parcels acquired by admin settlement

of Parcels acquired by condemnation

of Properties

Proposed budgets for organizations carrying out Activity:

Responsible OrganizationOrganization TypeProposed BudgetNomeLocal Government\$ 796,310.37

Location Description:

Activities shall take place in the City of Nome. Zip Code 77629.

Activity Description:

The City of Nome will provide a buyout program for residential dwellings affected by Hurricane Harvey. Assistance will be provided to homeowners who are located in a floodplain or reside in a repetitive flood area and who agree to relocate to outside the floodplain or a location of reduced flood risk. These activities will meet low to moderate income national objective.

Environmental Assessment: UNDERWAY

Environmental Reviews: None

Activity Attributes: None



Grantee Activity Number: LBAP_HMID_LMB_20-066-020-

C135 SanJacintoCounty

Activity Title: Buyout Program

Activity Type:

Acquisition - buyout of residential properties

Project Number:

0007

Projected Start Date:

01/20/2020

Project Draw Block by HUD:

Not Blocked

Activity Draw Block by HUD:

Not Blocked

Block Drawdown By Grantee:

Not Blocked

National Objective:

Low/Mod: Benefit to low- and moderate-income persons/families

Activity Status:

Under Way

Project Title:

Local Buyout/Acquisition Program

Projected End Date:

01/31/2024

Project Draw Block Date by HUD:

08/18/2024 by Denise Hall

Activity Draw Block Date by HUD:

08/18/2024 by Denise Hall

Total Budget:

Grant Number Total Budget Most Impacted and Distressed Budget

B-17-DM-48-0001 \$ 8,294,931.34 \$ 8,294,931.34

B-18-DP-48-0001 \$ 0.00 \$ 0.00

<u>Total:</u> \$ 8,294,931.34 \$ 8,294,931.34

Other Funds: \$ 0.00

Total: \$ 8,294,931.34

Benefit Report Type:

Direct (Households)

Ancillary Activities

None

 Proposed Beneficiaries
 Total
 Low
 Mod
 Low/Mod%

 # Owner Households
 78
 78
 100.00

 # of Households
 78
 78
 100.00

Proposed Accomplishments
of Singlefamily Units

78



of Housing Units 78

Activity funds eligible for DREF (Ike Only)

Total acquisition compensation to owners

of Parcels acquired voluntarily

of Parcels acquired by admin settlement

of Parcels acquired by condemnation

of Properties

Proposed budgets for organizations carrying out Activity:

San Jacinto County Unknown \$8,294,931.34

Location Description:

Activities shall take place in San Jacinto County. Zip Codes 77320, 77328, 77331, 77340, 77358, 77359, 77364, 77371 and 77378.

Activity Description:

San Jacinto County will provide a buyout program for residential dwellings affected by Hurricane Harvey. Assistance will be provided to homeowners who are located in a floodplain or reside in a repetitive flood area and who agree to relocate to outside the floodplain or a location of reduced flood risk. These activities will meet low to moderate income national objective.

Environmental Assessment: UNDERWAY

Environmental Reviews: None

Activity Attributes: None



Grantee Activity Number: LBAP_HMID_LMB_20-066-021-C137_SourLake

Activity Title: Buyout Program

Activity Type:

Acquisition - buyout of residential properties

Project Number:

0007

Projected Start Date:

02/05/2020

Project Draw Block by HUD:

Not Blocked

Activity Draw Block by HUD:

Not Blocked

Block Drawdown By Grantee:

Not Blocked

National Objective:

Low/Mod: Benefit to low- and moderate-income persons/families

Activity Status:

Under Way

Project Title:

Local Buyout/Acquisition Program

Projected End Date:

04/30/2023

Project Draw Block Date by HUD:

08/18/2024 by Denise Hall

Activity Draw Block Date by HUD:

08/18/2024 by Denise Hall

Total Budget:

Grant Number Total Budget Most Impacted and Distressed Budget

B-17-DM-48-0001 \$ 1,213,638.62 \$ 1,213,638.62

B-18-DP-48-0001 \$ 0.00 \$ 0.00

Total: \$ 1,213,638.62 \$ 1,213,638.62

Other Funds: \$ 0.00

Total: \$ 1,213,638.62

Benefit Report Type:

Direct (Households)

Ancillary Activities

None

Proposed Beneficiaries	Total	Low	Mod	Low/Mod%
# Owner Households	14		14	100.00
# of Households	14		14	100.00

Proposed AccomplishmentsTotal# of Singlefamily Units14# of Housing Units14



Activity funds eligible for DREF (Ike Only)

Total acquisition compensation to owners

of Parcels acquired voluntarily

of Parcels acquired by admin settlement

of Parcels acquired by condemnation

of Properties

Proposed budgets for organizations carrying out Activity:

Responsible OrganizationOrganization TypeProposed BudgetSour LakeUnknown\$ 1,213,638.62

Location Description:

Activities shall take place in the City of Sour Lake. Zip Code 77659.

Activity Description:

The City of Sour Lake will provide a buyout program for residential dwellings affected by Hurricane Harvey. Assistance will be provided to homeowners who are located in a floodplain or reside in a repetitive flood area and who agree to relocate to outside the floodplain or a location of reduced flood risk. These activities will meet low to moderate income national objective.

Environmental Assessment: UNDERWAY

Environmental Reviews: None

Activity Attributes: None



Grantee Activity Number: LBAP_HMID_LMB_20-066-023-C168_Vidor

Activity Title: Buyout Program

Activity Type:

Acquisition - buyout of residential properties

Project Number:

0007

Projected Start Date:

01/21/2020

Project Draw Block by HUD:

Not Blocked

Activity Draw Block by HUD:

Not Blocked

Block Drawdown By Grantee:

Not Blocked

National Objective:

Low/Mod: Benefit to low- and moderate-income persons/families

Activity Status:

Under Way

Project Title:

Local Buyout/Acquisition Program

Projected End Date:

03/31/2024

Project Draw Block Date by HUD:

08/18/2024 by Denise Hall

Activity Draw Block Date by HUD:

08/18/2024 by Denise Hall

Total Budget:

Grant Number Total Budget Most Impacted and Distressed Budget

B-17-DM-48-0001 \$ 1,263,157.00 \$ 1,263,157.00

B-18-DP-48-0001 \$ 0.00 \$ 0.00

Total: \$ 1,263,157.00 \$ 1,263,157.00

Other Funds: \$ 0.00

Total: \$ 1,263,157.00

Benefit Report Type:

Direct (Households)

Ancillary Activities

None

Proposed Beneficiaries	Total	Low	Mod	Low/Mod%
# Owner Households	14		14	100.00
# of Households	14		14	100.00

Proposed AccomplishmentsTotal# of Singlefamily Units14# of Housing Units14



Activity funds eligible for DREF (Ike Only)

Total acquisition compensation to owners

of Parcels acquired voluntarily

of Parcels acquired by admin settlement

of Parcels acquired by condemnation

of Properties

Proposed budgets for organizations carrying out Activity:

None

Responsible OrganizationOrganization TypeProposed BudgetVidorUnknown\$ 1,263,157.00

Location Description:

Activities shall take place in the City of Vidor. Zip Code 77662.

Activity Description:

Environmental Reviews:

The City of Vidor will provide a buyout program for residential dwellings affected by Hurricane Harvey. Assistance will be provided to homeowners who are located in a floodplain or reside in a repetitive flood area and who agree to relocate to outside the floodplain or a location of reduced flood risk. These activities will meet low to moderate income national objective.

Environmental Assessment: UNDERWAY

Activity Attributes: None



Grantee Activity Number: LBAP_HMID_LMB_20-066-024-C178_Silsbee

Activity Title: Buyout Program

Activity Type:

Acquisition - buyout of residential properties

Project Number:

0007

Projected Start Date:

02/10/2020

Project Draw Block by HUD:

Not Blocked

Activity Draw Block by HUD:

Not Blocked

Block Drawdown By Grantee:

Not Blocked

National Objective:

Low/Mod: Benefit to low- and moderate-income persons/families

Activity Status:

Under Way

Project Title:

Local Buyout/Acquisition Program

Projected End Date:

12/31/2023

Project Draw Block Date by HUD:

08/18/2024 by Denise Hall

Activity Draw Block Date by HUD:

08/18/2024 by Denise Hall

Total Budget:

Grant Number Total Budget Most Impacted and Distressed Budget

B-17-DM-48-0001 \$ 736,285.06 \$ 736,285.06

B-18-DP-48-0001 \$ 0.00 \$ 0.00

<u>Total:</u> **\$ 736,285.06 \$ 736,285.06**

Other Funds: \$ 0.00

Total: \$ 736,285.06

Benefit Report Type:

Direct (Households)

Ancillary Activities

None

Proposed BeneficiariesTotalLowModLow/Mod%# Owner Households66100.00# of Households66100.00

Proposed Accomplishments
of Singlefamily Units

6

of Housing Units 6



Activity funds eligible for DREF (Ike Only)

Total acquisition compensation to owners

of Parcels acquired voluntarily

of Parcels acquired by admin settlement

of Parcels acquired by condemnation

of Properties

Proposed budgets for organizations carrying out Activity:

None

Responsible OrganizationOrganization TypeProposed BudgetSilsbeeUnknown\$ 736,285.06

Location Description:

Activities shall take place in the City of Silsbee. Zip Code 77656.

Activity Description:

Environmental Reviews:

The City of Sisbee will provide a buyout program for residential dwellings affected by Hurricane Harvey. Assistance will be provided to homeowners who are located in a floodplain or reside in a repetitive flood area and who agree to relocate to outside the floodplain or a location of reduced flood risk. These activities will meet low to moderate income national objective.

Environmental Assessment: UNDERWAY

Activity Attributes: None



Grantee Activity Number: LBAP_HMID_LMB_20-066-025-

C202 BridgeCity

Activity Title: Buyout Program - Acquisition

Activity Type:

Acquisition - buyout of residential properties

Project Number:

0007

Projected Start Date:

01/26/2020

Project Draw Block by HUD:

Not Blocked

Activity Draw Block by HUD:

Not Blocked

Block Drawdown By Grantee:

Not Blocked

National Objective:

Low/Mod: Benefit to low- and moderate-income persons/families

Activity Status:

Under Way

Project Title:

Local Buyout/Acquisition Program

Projected End Date:

04/30/2024

Project Draw Block Date by HUD:

08/18/2024 by Denise Hall

Activity Draw Block Date by HUD:

Total Budget:

Grant Number Total Budget Most Impacted and Distressed Budget

B-17-DM-48-0001 \$ 234,660.15 \$ 234,660.15

B-18-DP-48-0001 \$ 0.00 \$ 0.00

<u>Total:</u> **\$ 234,660.15 \$ 234,660.15**

Other Funds: \$ 0.00

Total: \$ 234,660.15

Benefit Report Type:

Direct (Households)

Ancillary Activities

None

Proposed Beneficiaries	Total	Low	Mod	Low/Mod%
# Renter Households				0.0
# Owner Households	1		1	100.00
# of Households	1		1	100.00

Proposed Accomplishments Total



# of Singlefamily Units	1
-------------------------	---

of Multifamily Units

of Housing Units

Activity funds eligible for DREF (Ike Only)

Total acquisition compensation to owners

of Parcels acquired voluntarily

of Parcels acquired by admin settlement

of Parcels acquired by condemnation

of Properties

Proposed budgets for organizations carrying out Activity:

Responsible OrganizationOrganization TypeProposed BudgetBridge CityLocal Government\$ 234,660.15

Location Description:

Activities shall take place in the City of Bridge City. Zip Code 77611.

Activity Description:

The City of Bridge City will provide an acquisition and buyout program for residential dwellings affected by Hurricane Harvey. Assistance will be provided to homeowners who are located in a floodplain or reside in a repetitive flood area and who agree to relocate to outside the floodplain or a location of reduced flood risk. These activities will meet low to moderate income national objective.

	_		
Environmental	Assessment:	UNDFRWAY	

Environmental Reviews: None

Activity Attributes: None



Grantee Activity Number: LBAP_HMID_LMB_20-066-031-C225_Jasper

Activity Title: Buyout Program

Activity Type:

Acquisition - buyout of residential properties

Project Number:

0007

Projected Start Date:

03/11/2020

Project Draw Block by HUD:

Not Blocked

Activity Draw Block by HUD:

Not Blocked

Block Drawdown By Grantee:

Not Blocked

National Objective:

Low/Mod: Benefit to low- and moderate-income persons/families

Activity Status:

Under Way

Project Title:

Local Buyout/Acquisition Program

Projected End Date:

04/30/2024

Project Draw Block Date by HUD:

08/18/2024 by Denise Hall

Activity Draw Block Date by HUD:

08/18/2024 by Denise Hall

Total Budget:

Grant Number Total Budget Most Impacted and Distressed Budget

B-17-DM-48-0001 \$ 683,637.30 \$ 683,637.30

B-18-DP-48-0001 \$ 0.00 \$ 0.00

<u>Total:</u> \$ 683,637.30 \$ 683,637.30

Other Funds: \$ 0.00

Total: \$ 683,637.30

Benefit Report Type:

Direct (Households)

Ancillary Activities

None

Proposed BeneficiariesTotalLowModLow/Mod%# Owner Households55100.00# of Households55100.00

Proposed Accomplishments

of Singlefamily Units

5

of Housing Units



5

Activity funds eligible for DREF (Ike Only)

Total acquisition compensation to owners

of Parcels acquired voluntarily

of Parcels acquired by admin settlement

of Parcels acquired by condemnation

of Properties

Proposed budgets for organizations carrying out Activity:

Responsible OrganizationOrganization TypeProposed BudgetJasperUnknown\$ 683,637.30

Location Description:

Activities shall take place in the City of Jasper. Zip Code 75951.

Activity Description:

The City of Jasper will provide a buyout program for residential dwellings affected by Hurricane Harvey. Assistance will be provided to homeowners who are located in a floodplain or reside in a repetitive flood area and who agree to relocate to outside the floodplain or a location of reduced flood risk. These activities will meet low to moderate income national objective.

Environmental Assessment: UNDERWAY

Environmental Reviews: None

Activity Attributes: None



Grantee Activity Number: LBAP_HMID_LMB_20-066-036-

C242 JeffersonCounty

Activity Title: Buyout Program

Activity Type:

Acquisition - buyout of residential properties

Project Number:

0007

Projected Start Date:

02/05/2020

Project Draw Block by HUD:

Not Blocked

Activity Draw Block by HUD:

Not Blocked

Block Drawdown By Grantee:

Not Blocked

National Objective:

Low/Mod: Benefit to low- and moderate-income persons/families

Activity Status:

Under Way

Project Title:

Local Buyout/Acquisition Program

Projected End Date:

04/30/2024

Project Draw Block Date by HUD:

08/18/2024 by Denise Hall

Activity Draw Block Date by HUD:

08/18/2024 by Denise Hall

Total Budget:

Grant Number Total Budget Most Impacted and Distressed Budget

B-17-DM-48-0001 \$ 1,442,048.80 \$ 1,442,048.80

B-18-DP-48-0001 \$ 0.00 \$ 0.00

<u>Total:</u> **\$ 1,442,048.80 \$ 1,442,048.80**

Other Funds: \$ 0.00

Total: \$ 1,442,048.80

Benefit Report Type:

Direct (Households)

Ancillary Activities

None

 Proposed Beneficiaries
 Total
 Low
 Mod
 Low/Mod%

 # Owner Households
 16
 16
 100.00

 # of Households
 16
 16
 100.00

Proposed Accomplishments
of Singlefamily Units

16



of Housing Units 16

Activity funds eligible for DREF (Ike Only)

Total acquisition compensation to owners

of Parcels acquired voluntarily

of Parcels acquired by admin settlement

of Parcels acquired by condemnation

of Properties

Proposed budgets for organizations carrying out Activity:

Responsible OrganizationOrganization TypeProposed BudgetJefferson CountyUnknown\$ 1,442,048.80

Location Description:

Activities shall take place in Jefferson County. Zip Codes 77613, 77619, 77622, 77627, 77629, 77640 - 77642, 77651, 77655, 77665, 77701 - 77703, 77705 - 77709 and 77713.

Activity Description:

Jefferson County will provide a buyout program for residential dwellings affected by Hurricane Harvey. Assistance will be provided to homeowners who are located in a floodplain or reside in a repetitive flood area and who agree to relocate to outside the floodplain or a location of reduced flood risk. These activities will meet low to moderate income national objective.

Environmental Assessment: UNDERWAY

Environmental Reviews: None

Activity Attributes: None



Grantee Activity Number: LBAP_HMID_LMB_20-066-037-C245_Pearland

Activity Title: Buyout Program

Activity Type:

Acquisition - buyout of residential properties

Project Number:

0007

Projected Start Date:

03/25/2020

Project Draw Block by HUD:

Not Blocked

Activity Draw Block by HUD:

Not Blocked

Block Drawdown By Grantee:

Not Blocked

National Objective:

Low/Mod: Benefit to low- and moderate-income persons/families

Activity Status:

Under Way

Project Title:

Local Buyout/Acquisition Program

Projected End Date:

04/30/2024

Project Draw Block Date by HUD:

08/18/2024 by Denise Hall

Activity Draw Block Date by HUD:

08/18/2024 by Denise Hall

Total Budget:

Grant Number Total Budget Most Impacted and Distressed Budget

B-17-DM-48-0001 \$ 2,421,472.00 \$ 2,421,472.00

B-18-DP-48-0001 \$ 0.00 \$ 0.00

Total: \$2,421,472.00 \$2,421,472.00

Other Funds: \$ 0.00

Total: \$ 2,421,472.00

Benefit Report Type:

Direct (Households)

Ancillary Activities

None

 Proposed Beneficiaries
 Total
 Low
 Mod
 Low/Mod%

 # Owner Households
 10
 10
 100.00

 # of Households
 10
 10
 100.00

Proposed Accomplishments

of Singlefamily Units

10

of Housing Units

10



Activity funds eligible for DREF (Ike Only)

Total acquisition compensation to owners

of Parcels acquired voluntarily

of Parcels acquired by admin settlement

of Parcels acquired by condemnation

of Properties

Proposed budgets for organizations carrying out Activity:

Responsible OrganizationOrganization TypeProposed BudgetPEARLAND, CITY OFLocal Government\$ 2,421,472.00

Location Description:

Activities shall take place in City of Pearland. Zip Codes 77089, 77581 and 77584.

Activity Description:

The City of Pearland will provide a buyout program for residential dwellings affected by Hurricane Harvey. Assistance will be provided to homeowners who are located in a floodplain or reside in a repetitive flood area and who agree to relocate to outside the floodplain or a location of reduced flood risk. These activities will meet low to moderate income national objective.

Environmental Assessment: UNDERWAY

Environmental Reviews: None

Activity Attributes: None



Grantee Activity Number: LBAP_HMID_LMB_20-066-040-C259_Dickinson

Activity Title: Buyout Program

Activity Type:

Acquisition - buyout of residential properties

Project Number:

0007

Projected Start Date:

03/11/2020

Project Draw Block by HUD:

Not Blocked

Activity Draw Block by HUD:

Not Blocked

Block Drawdown By Grantee:

Not Blocked

National Objective:

Low/Mod: Benefit to low- and moderate-income persons/families

Activity Status:

Under Way

Project Title:

Local Buyout/Acquisition Program

Projected End Date:

08/31/2024

Project Draw Block Date by HUD:

08/18/2024 by Denise Hall

Activity Draw Block Date by HUD:

08/18/2024 by Denise Hall

Total Budget:

Grant Number Total Budget Most Impacted and Distressed Budget

B-17-DM-48-0001 \$ 3,538,783.59 \$ 3,538,783.59

B-18-DP-48-0001 \$ 0.00 \$ 0.00

Total: \$3,538,783.59 \$3,538,783.59

Other Funds: \$ 0.00

Total: \$ 3,538,783.59

Benefit Report Type:

Direct (Households)

Ancillary Activities

None

 Proposed Beneficiaries
 Total
 Low
 Mod
 Low/Mod%

 # Owner Households
 35
 35
 100.00

 # of Households
 35
 35
 100.00

Proposed AccomplishmentsTotal# of Singlefamily Units35# of Housing Units35



Proposed budgets for organizations carrying out Activity:

Responsible OrganizationOrganization TypeProposed BudgetDickinsonUnknown\$ 3,538,783.59

Location Description:

Activities shall take place in the City of Dickinson. Zip Codes 77539 and 77573.

None

Activity Description:

Environmental Reviews:

The City of Dickinson will provide a buyout program for residential dwellings affected by Hurricane Harvey. Assistance will be provided to homeowners who are located in a floodplain or reside in a repetitive flood area and who agree to relocate to outside the floodplain or a location of reduced flood risk. These activities will meet low to moderate income national objective.

Environmental Assessment: COMPLETED

Activity Attributes: None



Grantee Activity Number: LBAP_HMID_LMB_20-066-043-

C300 JasperCounty

Activity Title: Buyout Program

Activity Type:

Acquisition - buyout of residential properties

Project Number:

0007

Projected Start Date:

04/13/2020

Project Draw Block by HUD:

Not Blocked

Activity Draw Block by HUD:

Not Blocked

Block Drawdown By Grantee:

Not Blocked

National Objective:

Low/Mod: Benefit to low- and moderate-income persons/families

Activity Status:

Under Way

Project Title:

Local Buyout/Acquisition Program

Projected End Date:

06/30/2024

Project Draw Block Date by HUD:

08/18/2024 by Denise Hall

Activity Draw Block Date by HUD:

08/18/2024 by Denise Hall

Total Budget:

Grant Number Total Budget Most Impacted and Distressed Budget

B-17-DM-48-0001 \$ 4,153,351.00 \$ 4,153,351.00

B-18-DP-48-0001 \$ 0.00 \$ 0.00

<u>Total:</u> **\$4,153,351.00 \$4,153,351.00**

Other Funds: \$ 0.00

Total: \$ 4,153,351.00

Benefit Report Type:

Direct (Households)

Ancillary Activities

None

 Proposed Beneficiaries
 Total
 Low
 Mod
 Low/Mod%

 # Owner Households
 35
 35
 100.00

 # of Households
 35
 35
 100.00

Proposed Accomplishments
of Singlefamily Units

35



of Housing Units 35

Activity funds eligible for DREF (Ike Only)

Total acquisition compensation to owners

of Parcels acquired voluntarily

of Parcels acquired by admin settlement

of Parcels acquired by condemnation

of Properties

Proposed budgets for organizations carrying out Activity:

Responsible Organization Organization Type Proposed Budget

Jasper County Local Government \$ 4,153,351.00

Location Description:

Activities shall take place in Jasper County. Zip Codes 75931, 77951, 77956, 77612 and 77615.

Activity Description:

Jasper County will provide a buyout program for residential dwellings affected by Hurricane Harvey. Assistance will be provided to homeowners who are located in a floodplain or reside in a repetitive flood area and who agree to relocate to outside the floodplain or a location of reduced flood risk. These activities will meet low to moderate income national objective.

Environmental Assessment: UNDERWAY

Environmental Reviews: None

Activity Attributes: None



Grantee Activity Number: LBAP_HMID_LMB_20-066-044-C314_Beaumont

Activity Title: Buyout Program

Activity Type:

Acquisition - buyout of residential properties

Project Number:

0007

Projected Start Date:

04/30/2020

Project Draw Block by HUD:

Not Blocked

Activity Draw Block by HUD:

Not Blocked

Block Drawdown By Grantee:

Not Blocked

National Objective:

Low/Mod: Benefit to low- and moderate-income persons/families

Activity Status:

Under Way

Project Title:

Local Buyout/Acquisition Program

Projected End Date:

06/30/2024

Project Draw Block Date by HUD:

08/18/2024 by Denise Hall

Activity Draw Block Date by HUD:

08/18/2024 by Denise Hall

Total Budget:

Grant Number Total Budget Most Impacted and Distressed Budget

B-17-DM-48-0001 \$ 1,035,904.95 \$ 1,035,904.95

B-18-DP-48-0001 \$ 0.00 \$ 0.00

Total: \$ 1,035,904.95 \$ 1,035,904.95

Other Funds: \$ 0.00

Total: \$ 1,035,904.95

Benefit Report Type:

Direct (Households)

Ancillary Activities

None

Proposed BeneficiariesTotalLowModLow/Mod%# Owner Households99100.00# of Households99100.00

Proposed Accomplishments# of Singlefamily Units
Total

of Housing Units



9

Activity funds eligible for DREF (Ike Only)

Total acquisition compensation to owners

of Parcels acquired voluntarily

of Parcels acquired by admin settlement

of Parcels acquired by condemnation

of Properties

Proposed budgets for organizations carrying out Activity:

Responsible OrganizationOrganization TypeProposed BudgetBeaumontUnknown\$ 1,035,904.95

Location Description:

Activities shall take place in City of Beaumont. Zip Codes 77701 - 77703, 77705 - 77709 and 77713.

Activity Description:

The City of Beaumont will provide a buyout program for residential dwellings affected by Hurricane Harvey. Assistance will be provided to homeowners who are located in a floodplain or reside in a repetitive flood area and who agree to relocate to outside the floodplain or a location of reduced flood risk. These activities will meet low to moderate income national objective.

Environmental Assessment: UNDERWAY

Environmental Reviews: None

Activity Attributes: None



Grantee Activity Number: LBAP_HMID_LMB_20-066-048-

C526 OrangeCounty

Activity Title: Buyout Program

Activity Type:

Acquisition - buyout of residential properties

Project Number:

0007

Projected Start Date:

07/02/2020

Project Draw Block by HUD:

Not Blocked

Activity Draw Block by HUD:

Not Blocked

Block Drawdown By Grantee:

Not Blocked

National Objective:

Low/Mod: Benefit to low- and moderate-income persons/families

Activity Status:

Under Way

Project Title:

Local Buyout/Acquisition Program

Projected End Date:

12/31/2024

Project Draw Block Date by HUD:

08/18/2024 by Denise Hall

Activity Draw Block Date by HUD:

Total Budget:

Grant Number Total Budget Most Impacted and Distressed Budget

B-17-DM-48-0001 \$ 869,056.09 \$ 869,056.09

B-18-DP-48-0001 \$ 0.00 \$ 0.00

<u>Total:</u> \$869,056.09 \$869,056.09

Other Funds: \$ 0.00

Total: \$ 869,056.09

Benefit Report Type:

Direct (Households)

Ancillary Activities

None

Proposed Beneficiaries	Total	Low	Mod	Low/Mod%
# Renter Households				0.0
# Owner Households	3		3	100.00
# of Households	3		3	100.00

Proposed Accomplishments Total



# of Singlefamily Units	3
-------------------------	---

of Multifamily Units

of Housing Units 3

Activity funds eligible for DREF (Ike Only)

Total acquisition compensation to owners

of Parcels acquired voluntarily

of Parcels acquired by admin settlement

of Parcels acquired by condemnation

of Properties

Proposed budgets for organizations carrying out Activity:

Responsible OrganizationOrganization TypeProposed BudgetOrange CountyUnknown\$ 869,056.09

Location Description:

Activities shall take place in Orange County. Zip Codes 77611, 77630, 77632, 77639 and 77662.

Activity Description:

Orange County will provide a buyout program for residential dwellings affected by Hurricane Harvey. Assistance will be provided to homeowners who are located in a floodplain or reside in a repetitive flood area and who agree to relocate to outside the floodplain or a location of reduced flood risk. These activities will meet low to moderate income national objective.

Environmental	Assessment:	UNDERWAY

Environmental Reviews: None

Activity Attributes: None



Grantee Activity Number: LBAP_HMID_LMB_20-066-049-

C772_LeagueCity_ACQ

Activity Title: Acquisition Program

Activity Type:

Acquisition - buyout of residential properties

Project Number:

0007

Projected Start Date:

03/26/2021

Project Draw Block by HUD:

Not Blocked

Activity Draw Block by HUD:

Not Blocked

Block Drawdown By Grantee:

Not Blocked

National Objective:

Low/Mod: Benefit to low- and moderate-income persons/families

Activity Status:

Under Way

Project Title:

Local Buyout/Acquisition Program

Projected End Date:

04/30/2024

Project Draw Block Date by HUD:

08/18/2024 by Denise Hall

Activity Draw Block Date by HUD:

Total Budget:

Grant Number Total Budget Most Impacted and Distressed Budget

B-17-DM-48-0001 \$ 6,312,717.00 \$ 6,312,717.00

B-18-DP-48-0001 \$ 0.00 \$ 0.00

<u>Total:</u> **\$ 6,312,717.00 \$ 6,312,717.00**

Other Funds: \$ 0.00

Total: \$ 6,312,717.00

Benefit Report Type:

Direct (Households)

Ancillary Activities

None

Proposed Beneficiaries	Total	Low	Mod	Low/Mod%
# Renter Households				0.0
# Owner Households	15		15	100.00
# of Households	15		15	100.00

Proposed Accomplishments Total



of Singlefamily Units 15

of Multifamily Units

of Housing Units 15

Activity funds eligible for DREF (Ike Only)

Total acquisition compensation to owners

of Parcels acquired voluntarily

of Parcels acquired by admin settlement

of Parcels acquired by condemnation

of Properties

Proposed budgets for organizations carrying out Activity:

Responsible OrganizationOrganization TypeProposed BudgetLeague CityUnknown\$ 6,312,717.00

Location Description:

Activities shall take place in the City of League City. Zip Codes 77539, 77546 and 77573.

Activity Description:

The City of League City will provide a buyout program for residential dwellings affected by Hurricane Harvey. Assistance will be provided to homeowners who are located in a floodplain or reside in a repetitive flood area and who agree to relocate to outside the floodplain or a location of reduced flood risk. These activities will meet low to moderate income national objective.

Environmental Assessment: UNDERWAY

Environmental Reviews: None

Activity Attributes: None



Grantee Activity Number: LBAP_HMID_LMH_20-066-001-

B956 MontgomeryCounty

Activity Title: Buyout Program - Relocation Assistance

Activity Type:

Relocation payments and assistance

Project Number:

0007

Projected Start Date:

11/25/2019

Project Draw Block by HUD:

Not Blocked

Activity Draw Block by HUD:

Not Blocked

Block Drawdown By Grantee:

Not Blocked

National Objective:

Low/Mod: Benefit to low- and moderate-income persons/families

Activity Status:

Under Way

Project Title:

Local Buyout/Acquisition Program

Projected End Date:

11/30/2025

Project Draw Block Date by HUD:

08/18/2024 by Denise Hall

Activity Draw Block Date by HUD:

08/18/2024 by Denise Hall

Total Budget:

Grant Number Total Budget Most Impacted and Distressed Budget

B-17-DM-48-0001 \$ 928,491.09 \$ 928,491.09

B-18-DP-48-0001 \$ 0.00 \$ 0.00

<u>Total:</u> **\$ 928,491.09 \$ 928,491.09**

Other Funds: \$ 0.00

Total: \$ 928,491.09

Benefit Report Type:

Direct (Households)

Ancillary Activities

None

Proposed Beneficiaries	Total	Low	Mod	Low/Mod%
# Renter Households	3		3	100.00
# Owner Households	24		24	100.00
# of Households	27		27	100.00

Proposed Accomplishments Total



Activity funds eligible for DREF (Ike Only)
of Non-business Organizations benefitting
of Businesses

Proposed budgets for organizations carrying out Activity:

Responsible Organization Organization Type Proposed Budget

Montgomery Unknown \$ 0.00

Montgomery County Local Government \$ 928,491.09

Location Description:

Activities shall take place in Montgomery County. Zip Codes 77301 - 77306, 77316, 77318, 77328, 77333, 77339, 77535 - 77538, 77365, 77372, 77378, 77380 - 77382, 77384 - 77386, 77387 and 77447.

Activity Description:

Montgomery County will provide a buyout program for residential dwellings affected by Hurricane Harvey. Assistance will be provided to homeowners who are located in a floodplain or reside in a repetitive flood area and who agree to relocate to outside the floodplain or a location of reduced flood risk. These activities will meet low to moderate income national objective.

Environmental Assessment: UNDERWAY

Environmental Reviews: None

Activity Attributes: None



Grantee Activity Number: LBAP_HMID_LMH_20-066-001-

B956_MontgomeryCounty_DPA

Activity Title: Homeownership Assistance

Activity Type:

Homeownership Assistance to low- and moderate-income

Project Number:

0007

Projected Start Date:

11/24/2019

Project Draw Block by HUD:

Not Blocked

Activity Draw Block by HUD:

Not Blocked

Block Drawdown By Grantee:

Not Blocked

National Objective:

Low/Mod: Benefit to low- and moderate-income persons/families

Activity Status:

Under Way

Project Title:

Local Buyout/Acquisition Program

Projected End Date:

11/30/2025

Project Draw Block Date by HUD:

08/18/2024 by Denise Hall

Activity Draw Block Date by HUD:

Total Budget:

Grant Number Total Budget Most Impacted and Distressed Budget

B-17-DM-48-0001 \$ 247,508.91 \$ 247,508.91

B-18-DP-48-0001 \$ 0.00 \$ 0.00

<u>Total:</u> **\$247,508.91 \$247,508.91**

Other Funds: \$ 0.00

Total: \$ 247,508.91

Benefit Report Type:

Direct (Households)

Ancillary Activities

None

 Proposed Beneficiaries
 Total
 Low
 Mod
 Low/Mod%

 # Owner Households
 27
 27
 100.00

 # of Households
 27
 27
 100.00

Proposed Accomplishments
of Singlefamily Units
27



of Housing Units 27

Proposed budgets for organizations carrying out Activity:

Responsible Organization Organization Type Proposed Budget

Montgomery County Local Government \$ 247,508.91

Location Description:

Activities shall take place in Montgomery County, specifically throughout the City of Patton Village. Zip Codes 77301 - 77306, 77316, 77318, 77328, 77333, 77339, 77535 - 77538, 77362, 77365, 77372, 77378, 77380 - 77382, 77384 - 77386, 77387 and 77447.

Activity Description:

Montgomery County will provide a buyout program for residential dwellings affected by Hurricane Harvey. Assistance will be provided to homeowners who are located in a floodplain or reside in a repetitive flood area and who agree to relocate to outside the floodplain or a location of reduced flood risk. Once these households have completed the acquisition process the land will be used as a water retention area for future flooding benefitting the City of Patton Village. These activities will meet low to moderate income national objective.

Environmental Assessment: UNDERWAY

Environmental Reviews: None

Activity Attributes: None



Grantee Activity Number: LBAP_HMID_LMH_20-066-005-

C034 Wharton RA

Activity Title: Relocation Assistance

Activity Type:

Relocation payments and assistance

Project Number:

0007

Projected Start Date:

11/22/2019

Project Draw Block by HUD:

Not Blocked

Activity Draw Block by HUD:

Not Blocked

Block Drawdown By Grantee:

Not Blocked

National Objective:

Low/Mod: Benefit to low- and moderate-income persons/families

Activity Status:

Under Way

Project Title:

Local Buyout/Acquisition Program

Projected End Date:

10/31/2024

Project Draw Block Date by HUD:

08/18/2024 by Denise Hall

Activity Draw Block Date by HUD:

Total	Budget:
-------	---------

Grant Number	Total Budget	Most Impacted and Distressed Budget
B-17-DM-48-0001	\$ 0.00	\$ 0.00
B-18-DP-48-0001	\$ 0.00	\$ 0.00
<u>Total:</u>	<u>\$ 0.00</u>	<u>\$ 0.00</u>
Other Funds:	\$ 0.00	
Total:	\$ 0.00	

Benefit Report Type:

Direct (Households)

Ancillary Activities

Proposed Beneficiaries	Total	Low	Mod	Low/Mod%
# Renter Households	6		6	100.00
# Owner Households				0.0
# of Households	6		6	100.00



Wharton Local Government \$ 0.00

Location Description:

Activities shall take place in the City of Wharton. Zip Code 77488.

Activity Description:

The City of Wharton will provide a buyout program for residential dwellings affected by Hurricane Harvey. Assistance will be provided to homeowners who are located in a floodplain or reside in a repetitive flood area and who agree to relocate to outside the floodplain or a location of reduced flood risk. These activities will meet the low to moderate income housing national objective.

Environmental Assessment: UNDERWAY

Environmental Reviews: None

Activity Attributes: None



Grantee Activity Number: LBAP_HMID_LMH_20-066-008-

C043_TexasCity_RA

Activity Title: Relocation Assistance

Activity Type:

Relocation payments and assistance

Project Number:

0007

Projected Start Date:

11/13/2019

Project Draw Block by HUD:

Not Blocked

Activity Draw Block by HUD:

Not Blocked

Block Drawdown By Grantee:

Not Blocked

National Objective:

Low/Mod: Benefit to low- and moderate-income persons/families

Activity Status:

Under Way

Project Title:

Local Buyout/Acquisition Program

Projected End Date:

10/31/2024

Project Draw Block Date by HUD:

08/18/2024 by Denise Hall

Activity Draw Block Date by HUD:

Total Budget:

Grant Number Total Budget Most Impacted and Distressed Budget

B-17-DM-48-0001 \$ 115,000.00 \$ 115,000.00

B-18-DP-48-0001 \$ 0.00 \$ 0.00

<u>Total:</u> **\$ 115,000.00 \$ 115,000.00**

Other Funds: \$ 0.00

Total: \$ 115,000.00

Benefit Report Type:

Direct (Households)

Ancillary Activities

Proposed Beneficiaries	Total	Low	Mod	Low/Mod%
# Renter Households	2		2	100.00
# Owner Households				0.0
# of Households	2		2	100.00



Responsible OrganizationOrganization TypeProposed BudgetTexas CityUnknown\$ 115,000.00

Location Description:

Activities shall take place in the City of Texas City. Zip Codes 77539,77568,77590 - 77592 and 77951.

Activity Description:

The City of Texas City will provide a buyout program for residential dwellings affected by Hurricane Harvey. Assistance will be provided to homeowners who are located in a floodplain or reside in a repetitive flood area and who agree to relocate to outside the floodplain or a location of reduced flood risk. These activities will meet the low to moderate income national objective.

Environmental Assessment: UNDERWAY

Environmental Reviews: None

Activity Attributes: None

Activity Supporting Documents: None



Grantee Activity Number: LBAP_HMID_LMH_20-066-009-

C052 WhartonCounty RA

Activity Title: Buyout Program - Relocation Assistance

Activity Type:

Relocation payments and assistance

Project Number:

0007

Projected Start Date:

11/14/2019

Project Draw Block by HUD:

Not Blocked

Activity Draw Block by HUD:

Not Blocked

Block Drawdown By Grantee:

Not Blocked

National Objective:

Low/Mod: Benefit to low- and moderate-income persons/families

Activity Status:

Under Way

Project Title:

Local Buyout/Acquisition Program

Projected End Date:

10/31/2024

Project Draw Block Date by HUD:

08/18/2024 by Denise Hall

Activity Draw Block Date by HUD:

Total Budget:

Grant Number Total Budget Most Impacted and Distressed Budget

B-17-DM-48-0001 \$ 155,000.00 \$ 155,000.00

B-18-DP-48-0001 \$ 0.00 \$ 0.00

<u>Total:</u> **\$ 155,000.00 \$ 155,000.00**

Other Funds: \$ 0.00

Total: \$ 155,000.00

Benefit Report Type:

Direct (Households)

Ancillary Activities

Proposed Beneficiaries	Total	Low	Mod	Low/Mod%
# Renter Households				0.0
# Owner Households	4		4	100.00
# of Households	4		4	100.00



Responsible Organization

Organization Type

Proposed Budget

Wharton, County of

Local Government

\$ 155,000.00

Location Description:

Activities shall take place in Wharton County. Zip Codes 77420, 77432, 77435, 77436, 77437, 77443, 77448, 77453, 77454, 77455, 77467 and 77488.

Activity Description:

Wharton County will provide a buyout program for residential dwellings affected by Hurricane Harvey. Assistance will be provided to homeowners who are located in a floodplain or reside in a repetitive flood area and who agree to relocate to outside the floodplain or a location of reduced flood risk. These activities will meet low to moderate income national objective.

Environmental Assessment: UNDERWAY

Environmental Reviews: None

Activity Attributes: None



Grantee Activity Number: LBAP_HMID_LMH_20-066-010-

C063_FayetteCounty_RA

Activity Title: Buyout Program - Relocation Assistance

Activity Type:

Relocation payments and assistance

Project Number:

0007

Projected Start Date:

11/21/2019

Project Draw Block by HUD:

Not Blocked

Activity Draw Block by HUD:

Not Blocked

Block Drawdown By Grantee:

Not Blocked

National Objective:

Low/Mod: Benefit to low- and moderate-income persons/families

Activity Status:

Under Way

Project Title:

Local Buyout/Acquisition Program

Projected End Date:

12/31/2023

Project Draw Block Date by HUD:

08/18/2024 by Denise Hall

Activity Draw Block Date by HUD:

Total Budget:

Grant Number Total Budget Most Impacted and Distressed Budget

B-17-DM-48-0001 \$ 430,000.00 \$ 430,000.00

B-18-DP-48-0001 \$ 0.00 \$ 0.00

<u>Total:</u> **\$430,000.00 \$430,000.00**

Other Funds: \$ 0.00

Total: \$ 430,000.00

Benefit Report Type:

Direct (Households)

Ancillary Activities

Proposed Beneficiaries	Total	Low	Mod	Low/Mod%
# Renter Households				0.0
# Owner Households	11		11	100.00
# of Households	11		11	100.00



Responsible Organization

Organization Type

Proposed Budget

Fayette, County of

Local Government

\$ 430,000.00

Location Description:

Activities shall take place in Fayette County. Zip Codes 78932, 78938, 78940, 78941, 78945, 78946, 78949, 78952, 78954, 78956, 78960, 78961 and 78963.

Activity Description:

Fayette County will provide a buyout program for residential dwellings affected by Hurricane Harvey. Assistance will be provided to homeowners who are located in a floodplain or reside in a repetitive flood area and who agree to relocate to outside the floodplain or a location of reduced flood risk. These activities will meet low to moderate income national objective.

Environmental Assessment: UNDERWAY

Environmental Reviews: None

Activity Attributes: None



Grantee Activity Number: LBAP_HMID_LMH_20-066-015-

C108 NewtonCounty DPA

Activity Title: Buyout Program - Down-Payment Assistance

Activity Type:

Homeownership Assistance to low- and moderate-income

Project Number:

0007

Projected Start Date:

12/06/2019

Project Draw Block by HUD:

Not Blocked

Activity Draw Block by HUD:

Not Blocked

Block Drawdown By Grantee:

Not Blocked

National Objective:

Low/Mod: Benefit to low- and moderate-income persons/families

Activity Status:

Under Way

Project Title:

Local Buyout/Acquisition Program

Projected End Date:

01/31/2025

Project Draw Block Date by HUD:

08/18/2024 by Denise Hall

Activity Draw Block Date by HUD:

08/18/2024 by Denise Hall

Total Budget:

Grant Number Total Budget Most Impacted and Distressed Budget

B-17-DM-48-0001 \$ 1,360,370.00 \$ 1,360,370.00

B-18-DP-48-0001 \$ 0.00 \$ 0.00

<u>Total:</u> **\$ 1,360,370.00 \$ 1,360,370.00**

Other Funds: \$ 0.00

Total: \$ 1,360,370.00

Benefit Report Type:

Direct (Households)

Ancillary Activities

None

 Proposed Beneficiaries
 Total
 Low
 Mod
 Low/Mod%

 # Owner Households
 43
 43
 100.00

 # of Households
 43
 43
 100.00

Proposed Accomplishments
of Singlefamily Units
43



of Housing Units 43

Proposed budgets for organizations carrying out Activity:

Responsible Organization Organization Type Proposed Budget

Newton County Local Government \$ 1,360,370.00

Location Description:

Activities shall take place in Newton County. Zip Codes 75928, 75932, 75933, 75951, 75966, 75977, 77612, 77614, 77626 and 77632.

Activity Description:

Newton County will provide a buyout program for residential dwellings affected by Hurricane Harvey. Assistance will be provided to homeowners who are located in a floodplain or reside in a repetitive flood area and who agree to relocate to outside the floodplain or a location of reduced flood risk. These activities will meet low to moderate income national objective.

Environmental Assessment: UNDERWAY

Environmental Reviews: None

Activity Attributes: None



Grantee Activity Number: LBAP_HMID_LMH_20-066-015-

C108 NewtonCounty RA

Activity Title: Buyout Program - Relocation Assistance

Activity Type:

Relocation payments and assistance

Project Number:

0007

Projected Start Date:

12/06/2019

Project Draw Block by HUD:

Not Blocked

Activity Draw Block by HUD:

Not Blocked

Block Drawdown By Grantee:

Not Blocked

National Objective:

Low/Mod: Benefit to low- and moderate-income persons/families

Activity Status:

Under Way

Project Title:

Local Buyout/Acquisition Program

Projected End Date:

01/31/2025

Project Draw Block Date by HUD:

08/18/2024 by Denise Hall

Activity Draw Block Date by HUD:

08/18/2024 by Denise Hall

Total Budget:

Grant Number Total Budget Most Impacted and Distressed Budget

B-17-DM-48-0001 \$ 188,000.00 \$ 188,000.00

B-18-DP-48-0001 \$ 0.00 \$ 0.00

<u>Total:</u> **\$ 188,000.00 \$ 188,000.00**

Other Funds: \$ 0.00

Total: \$ 188,000.00

Benefit Report Type:

Direct (Households)

Ancillary Activities

Proposed Beneficiaries	Total	Low	Mod	Low/Mod%
# Owner Households	47		47	100.00
# of Households	47		47	100.00



None

Newton County Local Government \$ 188,000.00

Location Description:

Activities shall take place in Newton County. Zip Codes 75928, 75932, 75933, 75951, 75966, 75977, 77612, 77614, 77626 and 77632.

Activity Description:

Environmental Reviews:

Newton County will provide a buyout program for residential dwellings affected by Hurricane Harvey. Assistance will be provided to homeowners who are located in a floodplain or reside in a repetitive flood area and who agree to relocate to outside the floodplain or a location of reduced flood risk. These activities will meet low to moderate income national objective.

Environmental Assessment	LINDERWAY			

Activity Attributes: None



Grantee Activity Number: LBAP_HMID_LMH_20-066-022-

C166 RoseCity DPA

Activity Title: Acquisition Program - Down-Payment

Assistance

Activity Type:

Homeownership Assistance to low- and moderate-income

Project Number:

0007

Projected Start Date:

02/10/2020

Project Draw Block by HUD:

Not Blocked

Activity Draw Block by HUD:

Not Blocked

Block Drawdown By Grantee:

Not Blocked

National Objective:

Low/Mod: Benefit to low- and moderate-income persons/families

Activity Status:

Under Way

Project Title:

Local Buyout/Acquisition Program

Projected End Date:

04/30/2024

Project Draw Block Date by HUD:

08/18/2024 by Denise Hall

Activity Draw Block Date by HUD:

08/18/2024 by Denise Hall

Total Budget:

Grant Number Total Budget Most Impacted and Distressed Budget

B-17-DM-48-0001 \$ 385,000.00 \$ 385,000.00

B-18-DP-48-0001 \$ 0.00 \$ 0.00

<u>Total:</u> \$ 385,000.00 \$ 385,000.00

Other Funds: \$ 0.00

Total: \$ 385,000.00

Benefit Report Type:

Direct (Households)

Ancillary Activities

None

 Proposed Beneficiaries
 Total
 Low
 Mod
 Low/Mod%

 # Owner Households
 11
 11
 100.00

 # of Households
 11
 11
 100.00

Proposed Accomplishments Total

of Singlefamily Units 11



of Housing Units 11

Proposed budgets for organizations carrying out Activity:

Responsible Organization Organization Type Proposed Budget

Rose City Unknown \$385,000.00

Location Description:

Activities shall take place in the City of Rose City. Zip Code 77662.

Activity Description:

The City if Rose City will provide an acquisition program for residential dwellings affected by Hurricane Harvey. Assistance will be provided to homeowners who are located in a floodplain or reside in a repetitive flood area and who agree to relocate to outside the floodplain or a location of reduced flood risk. These activities will meet low to moderate income national objective.

Environmental Assessment: UNDERWAY

Environmental Reviews: None

Activity Attributes: None



Grantee Activity Number: LBAP_HMID_LMH_20-066-022-

C166 RoseCity RA

Activity Title: Acquisition Program - Relocation Assistance

Activity Type:

Relocation payments and assistance

Project Number:

0007

Projected Start Date:

02/10/2020

Project Draw Block by HUD:

Not Blocked

Activity Draw Block by HUD:

Not Blocked

Block Drawdown By Grantee:

Not Blocked

National Objective:

Low/Mod: Benefit to low- and moderate-income persons/families

Activity Status:

Under Way

Project Title:

Local Buyout/Acquisition Program

Projected End Date:

04/30/2024

Project Draw Block Date by HUD:

08/18/2024 by Denise Hall

Activity Draw Block Date by HUD:

08/18/2024 by Denise Hall

Total Budget:

Grant Number Total Budget Most Impacted and Distressed Budget

B-17-DM-48-0001 \$ 55,000.00 \$ 55,000.00 B-18-DP-48-0001 \$ 0.00 \$ 0.00

<u>Total:</u> <u>\$55,000.00</u> <u>\$55,000.00</u>

Other Funds: \$ 0.00

Total: \$ 55,000.00

Benefit Report Type:

Direct (Households)

Ancillary Activities

None

Proposed BeneficiariesTotalLowModLow/Mod%# Owner Households1111100.00# of Households1111100.00

Proposed Accomplishments Total

Activity funds eligible for DREF (Ike Only)



of Non-business Organizations benefitting

of Businesses

Proposed budgets for organizations carrying out Activity:

Rose City Unknown \$55,000.00

Location Description:

Activities shall take place in the City of Rose City. Zip Code 77662.

Activity Description:

The City of Rose City will provide an acquisition program for residential dwellings affected by Hurricane Harvey. Assistance will be provided to homeowners who are located in a floodplain or reside in a repetitive flood area and who agree to relocate to outside the floodplain or a location of reduced flood risk. These activities will meet low to moderate income national objective.

Environmental Assessment: UNDERWAY

Environmental Reviews: None

Activity Attributes: None



Grantee Activity Number: LBAP_HMID_LMH_20-066-023-

C168 Vidor DPA

Activity Title: Buyout Program - Down-Payment Assistance

Activity Type:

Homeownership Assistance to low- and moderate-income

Project Number:

0007

Projected Start Date:

01/21/2020

Project Draw Block by HUD:

Not Blocked

Activity Draw Block by HUD:

Not Blocked

Block Drawdown By Grantee:

Not Blocked

National Objective:

Low/Mod: Benefit to low- and moderate-income persons/families

Activity Status:

Under Way

Project Title:

Local Buyout/Acquisition Program

Projected End Date:

03/31/2024

Project Draw Block Date by HUD:

08/18/2024 by Denise Hall

Activity Draw Block Date by HUD:

08/18/2024 by Denise Hall

Total Budget:

Grant Number Total Budget Most Impacted and Distressed Budget

B-17-DM-48-0001 \$ 126,000.00 \$ 126,000.00

B-18-DP-48-0001 \$ 0.00 \$ 0.00

<u>Total:</u> **\$ 126,000.00 \$ 126,000.00**

Other Funds: \$ 0.00

Total: \$ 126,000.00

Benefit Report Type:

Direct (Households)

Ancillary Activities

None

Proposed BeneficiariesTotalLowModLow/Mod%# Owner Households1414100.00# of Households1414100.00

Proposed Accomplishments
of Singlefamily Units

14



of Housing Units 14

Proposed budgets for organizations carrying out Activity:

Responsible Organization Organization Type Proposed Budget

Vidor Unknown \$126,000.00

Location Description:

Activities shall take place in the City of Vidor. Zip Code 77662.

Activity Description:

The City of Vidor will provide a buyout program for residential dwellings affected by Hurricane Harvey. Assistance will be provided to homeowners who are located in a floodplain or reside in a repetitive flood area and who agree to relocate to outside the floodplain or a location of reduced flood risk. These activities will meet low to moderate income national objective.

Environmental Assessment: UNDERWAY

Environmental Reviews: None

Activity Attributes: None



Grantee Activity Number: LBAP_HMID_LMH_20-066-023-C168_Vidor_RA

Activity Title: Buyout Program - Relocation Assistance

Activity Type:

Relocation payments and assistance

Project Number:

0007

Projected Start Date:

01/21/2020

Project Draw Block by HUD:

Not Blocked

Activity Draw Block by HUD:

Not Blocked

Block Drawdown By Grantee:

Not Blocked

National Objective:

Low/Mod: Benefit to low- and moderate-income persons/families

Activity Status:

Under Way

Project Title:

Local Buyout/Acquisition Program

Projected End Date:

03/31/2024

Project Draw Block Date by HUD:

08/18/2024 by Denise Hall

Activity Draw Block Date by HUD:

08/18/2024 by Denise Hall

Total Budget:

Grant Number Total Budget Most Impacted and Distressed Budget

B-17-DM-48-0001 \$ 63,000.00 \$ 63,000.00

B-18-DP-48-0001 \$ 0.00 \$ 0.00

Total: \$63,000.00 \$63,000.00

Other Funds: \$ 0.00

Total: \$ 63,000.00

Benefit Report Type:

Direct (Households)

Ancillary Activities

Proposed Beneficiaries	Total	Low	Mod	Low/Mod%
# Owner Households	14		14	100.00
# of Households	14		14	100.00



Responsible Organization

Activity Supporting Documents:

Vidor Unknown \$63,000.00

Location Description:
Activities shall take place in the City of Vidor. Zip Code 77662.

Activity Description:
The City of Vidor will provide a buyout program for residential dwellings affected by Hurricane Harvey. Assistance will be provided to homeowners who are located in a floodplain or reside in a repetitive flood area and who agree to relocate to outside the floodplain or a location of reduced flood risk. These activities will meet low to moderate income national objective.

Environmental Assessment: UNDERWAY

Environmental Reviews: None

Activity Attributes: None

None

Organization Type

Proposed Budget



Grantee Activity Number: LBAP_HMID_LMH_20-066-024-C178_Silsbee

Activity Title: Buyout Program - Relocation Assistance

Activity Type:

Relocation payments and assistance

Project Number:

0007

Projected Start Date:

02/10/2020

Project Draw Block by HUD:

Not Blocked

Activity Draw Block by HUD:

Not Blocked

Block Drawdown By Grantee:

Not Blocked

National Objective:

Low/Mod: Benefit to low- and moderate-income persons/families

Activity Status:

Under Way

Project Title:

Local Buyout/Acquisition Program

Projected End Date:

12/31/2023

Project Draw Block Date by HUD:

08/18/2024 by Denise Hall

Activity Draw Block Date by HUD:

08/18/2024 by Denise Hall

Total Budget:

Grant Number Total Budget Most Impacted and Distressed Budget

B-17-DM-48-0001 \$ 30,000.00 \$ 30,000.00

B-18-DP-48-0001 \$ 0.00 \$ 0.00

<u>Total:</u> \$30,000.00 \$30,000.00

Other Funds: \$ 0.00

Total: \$ 30,000.00

Benefit Report Type:

Direct (Households)

Ancillary Activities

Proposed Beneficiaries	Total	Low	Mod	Low/Mod%
# Owner Households	6		6	100.00
# of Households	6		6	100.00



Responsible Organization Organization Type Proposed Budget Silsbee Unknown \$ 30,000.00

Location Description:

Activities shall take place in the City of Silsbee. Zip Code 77656.

Activity Description:

The City of Silsbee will provide a Buyout program for residential dwellings affected by Hurricane Harvey. Assistance will be provided to homeowners who are located in a floodplain or reside in a repetitive flood area and who agree to relocate to outside the floodplain or a location of reduced flood risk. These activities will meet low to moderate income national objective.

Environmental Assessment: UNDERWAY **Environmental Reviews:** None **Activity Attributes:** None **Activity Supporting Documents:**



Grantee Activity Number: LBAP_HMID_LMH_20-066-025-

C202 BridgeCity DPA

Activity Title: Buyout Program - Homeownership Assistance

Activity Type:

Homeownership Assistance to low- and moderate-income

Project Number:

0007

Projected Start Date:

01/26/2020

Project Draw Block by HUD:

Not Blocked

Activity Draw Block by HUD:

Not Blocked

Block Drawdown By Grantee:

Not Blocked

National Objective:

Low/Mod: Benefit to low- and moderate-income persons/families

Activity Status:

Under Way

Project Title:

Local Buyout/Acquisition Program

Projected End Date:

04/30/2024

Project Draw Block Date by HUD:

08/18/2024 by Denise Hall

Activity Draw Block Date by HUD:

Total Budget:

Grant Number Total Budget Most Impacted and Distressed Budget

B-17-DM-48-0001 \$ 35,000.00 \$ 35,000.00 B-18-DP-48-0001 \$ 0.00 \$ 0.00

<u>Total:</u> \$35,000.00 \$35,000.00

Other Funds: \$ 0.00

Total: \$ 35,000.00

Benefit Report Type:

Direct (Households)

Ancillary Activities

None

Proposed BeneficiariesTotalLowModLow/Mod%# Owner Households11100.00# of Households11100.00

Proposed Accomplishments
of Singlefamily Units

1



of Multifamily Units

of Housing Units 1

Proposed budgets for organizations carrying out Activity:

Bridge City Local Government \$35,000.00

Location Description:

Activities shall take place in the City of Bridge City. Zip Code 77611.

Activity Description:

The City of Bridge City will provide an acquisition and buyout program for residential dwellings affected by Hurricane Harvey. Assistance will be provided to homeowners who are located in a floodplain or reside in a repetitive flood area and who agree to relocate to outside the floodplain or a location of reduced flood risk. These activities will meet low to moderate income national objective.

Environmental Assessment: UNDERWAY

Environmental Reviews: None

Activity Attributes: None



Grantee Activity Number: LBAP_HMID_LMH_20-066-025-

C202 BridgeCity RA

Activity Title: Buyout Program - Relocation Assistance

Activity Type:

Relocation payments and assistance

Project Number:

0007

Projected Start Date:

01/27/2020

Project Draw Block by HUD:

Not Blocked

Activity Draw Block by HUD:

Not Blocked

Block Drawdown By Grantee:

Not Blocked

National Objective:

Low/Mod: Benefit to low- and moderate-income persons/families

Activity Status:

Under Way

Project Title:

Local Buyout/Acquisition Program

Projected End Date:

04/30/2024

Project Draw Block Date by HUD:

08/18/2024 by Denise Hall

Activity Draw Block Date by HUD:

08/18/2024 by Denise Hall

Total Budget:

Grant Number Total Budget Most Impacted and Distressed Budget

B-17-DM-48-0001 \$ 30,032.29 \$ 30,032.29 B-18-DP-48-0001 \$ 0.00 \$ 0.00

<u>Total:</u> **\$ 30,032.29 \$ 30,032.29**

Other Funds: \$ 0.00

Total: \$ 30,032.29

Benefit Report Type:

Direct (Households)

Ancillary Activities

Proposed Beneficiaries	Total	Low	Mod	Low/Mod%
# Renter Households	1		1	100.00
# Owner Households	1		1	100.00
# of Households	2		2	100.00



Responsible Organization

Organization Type

Proposed Budget

Bridge City

Local Government

\$ 30,032.29

Location Description:

Activities shall take place in the City of Bridge City. Zip Code 77611.

Activity Description:

The City of Bridge City will provide an acquisition and buyout program for residential dwellings affected by Hurricane Harvey. Assistance will be provided to homeowners who are located in a floodplain or reside in a repetitive flood area and who agree to relocate to outside the floodplain or a location of reduced flood risk. These activities will meet low to moderate income national objective. These activities will meet low to moderate income national objective.

Environmental Assessment: UNDERWAY

Environmental Reviews: None

Activity Attributes: None



Grantee Activity Number: LBAP_HMID_LMH_20-066-029-

C223 WestOrange HA

Activity Title: Acquisition Program - Down-Payment

Assistance

Activity Type:

Homeownership Assistance to low- and moderate-income

Project Number:

0007

Projected Start Date:

02/03/2020

Project Draw Block by HUD:

Not Blocked

Activity Draw Block by HUD:

Not Blocked

Block Drawdown By Grantee:

Not Blocked

National Objective:

Low/Mod: Benefit to low- and moderate-income persons/families

Activity Status:

Under Way

Project Title:

Local Buyout/Acquisition Program

Projected End Date:

12/31/2023

Project Draw Block Date by HUD:

08/18/2024 by Denise Hall

Activity Draw Block Date by HUD:

08/18/2024 by Denise Hall

Total Budget:

Grant Number Total Budget Most Impacted and Distressed Budget

B-17-DM-48-0001 \$ 525,000.00 \$ 525,000.00

B-18-DP-48-0001 \$ 0.00 \$ 0.00

<u>Total:</u> **\$ 525,000.00 \$ 525,000.00**

Other Funds: \$ 0.00

Total: \$ 525,000.00

Benefit Report Type:

Direct (Households)

Ancillary Activities

None

 Proposed Beneficiaries
 Total
 Low
 Mod
 Low/Mod%

 # Owner Households
 20
 20
 100.00

 # of Households
 20
 20
 100.00

Proposed Accomplishments Total

of Singlefamily Units 20



of Housing Units 20

Proposed budgets for organizations carrying out Activity:

Responsible Organization Organization Type Proposed Budget

West Orange Unknown \$525,000.00

Location Description:

Activities shall take place in the City of West Orange. Zip Code 77630.

Activity Description:

The City of West Orange will provide an acquisition program for residential dwellings affected by Hurricane Harvey. Assistance will be provided to homeowners who are located in a floodplain or reside in a repetitive flood area and who agree to relocate to outside the floodplain or a location of reduced flood risk. These activities will meet low to moderate income national objective.

Environmental Assessment: UNDERWAY

Environmental Reviews: None

Activity Attributes: None



Grantee Activity Number: LBAP_HMID_LMH_20-066-029-

C223_WestOrange_RA

Activity Title: Acquisition Program - Relocation Assistance

Activity Type:

Relocation payments and assistance

Project Number:

0007

Projected Start Date:

02/03/2020

Project Draw Block by HUD:

Not Blocked

Activity Draw Block by HUD:

Not Blocked

Block Drawdown By Grantee:

Not Blocked

National Objective:

Low/Mod: Benefit to low- and moderate-income persons/families

Activity Status:

Under Way

Project Title:

Local Buyout/Acquisition Program

Projected End Date:

12/31/2023

Project Draw Block Date by HUD:

08/18/2024 by Denise Hall

Activity Draw Block Date by HUD:

08/18/2024 by Denise Hall

Total Budget:

Grant Number Total Budget Most Impacted and Distressed Budget

B-17-DM-48-0001 \$ 100,000.00 \$ 100,000.00

B-18-DP-48-0001 \$ 0.00 \$ 0.00

<u>Total:</u> **\$ 100,000.00 \$ 100,000.00**

Other Funds: \$ 0.00

Total: \$ 100,000.00

Benefit Report Type:

Direct (Households)

Ancillary Activities

Proposed Beneficiaries	Total	Low	Mod	Low/Mod%
# Owner Households	20		20	100.00
# of Households	20		20	100.00



Responsible OrganizationOrganization TypeProposed BudgetWest OrangeUnknown\$ 100,000.00

Location Description:

Activities shall take place in the City of West Orange. Zip Code 77630.

Activity Description:

Activity Supporting Documents:

The City of West Orange will provide an acquisition program for residential dwellings affected by Hurricane Harvey. Assistance will be provided to homeowners who are located in a floodplain or reside in a repetitive flood area and who agree to relocate to outside the floodplain or a location of reduced flood risk. These activities will meet low to moderate income national objective.

Environmental Assessment	: UNDERWAY
Environmental Reviews:	None
Activity Attributes:	None



Grantee Activity Number: LBAP_HMID_LMH_20-066-034-

C232 PortArthur DPA

Activity Title: Down-Payment Assistance

Activity Type:

Homeownership Assistance to low- and moderate-income

Project Number:

0007

Projected Start Date:

10/28/2020

Project Draw Block by HUD:

Not Blocked

Activity Draw Block by HUD:

Not Blocked

Block Drawdown By Grantee:

Not Blocked

National Objective:

Low/Mod: Benefit to low- and moderate-income persons/families

Activity Status:

Under Way

Project Title:

Local Buyout/Acquisition Program

Projected End Date:

12/30/2023

Project Draw Block Date by HUD:

08/18/2024 by Denise Hall

Activity Draw Block Date by HUD:

Total Budget:

Grant Number Total Budget Most Impacted and Distressed Budget

B-17-DM-48-0001 \$ 1,085,000.00 \$ 1,085,000.00

B-18-DP-48-0001 \$ 0.00 \$ 0.00

<u>Total:</u> **\$ 1,085,000.00 \$ 1,085,000.00**

Other Funds: \$ 0.00

Total: \$ 1,085,000.00

Benefit Report Type:

Direct (Households)

Ancillary Activities

None

Proposed BeneficiariesTotalLowModLow/Mod%# Owner Households2222100.00# of Households2222100.00

Proposed Accomplishments
of Singlefamily Units
22



of Multifamily Units

of Housing Units 22

Proposed budgets for organizations carrying out Activity:

Responsible Organization Type Proposed Budget

Port Arthur Unknown \$ 1,085,000.00

Location Description:

Activities shall take place in the City of Port Arthur. Zip Codes 77640 - 77642.

Activity Description:

The City of Port Arthur will provide an acquisition program for residential dwellings affected by Hurricane Harvey. Assistance will be provided to homeowners who are located in a floodplain or reside in a repetitive flood area and who agree to relocate to outside the floodplain or a location of reduced flood risk. These activities will meet low to moderate income national objective.

Environmental Assessment: UNDERWAY

Environmental Reviews: None

Activity Attributes: None



Grantee Activity Number: LBAP_HMID_LMH_20-066-034-

C232_PortArthur_RA

Activity Title: Relocation Assistance

Activity Type:

Relocation payments and assistance

Project Number:

0007

Projected Start Date:

10/28/2020

Project Draw Block by HUD:

Not Blocked

Activity Draw Block by HUD:

Not Blocked

Block Drawdown By Grantee:

Not Blocked

National Objective:

Low/Mod: Benefit to low- and moderate-income persons/families

Activity Status:

Under Way

Project Title:

Local Buyout/Acquisition Program

Projected End Date:

12/30/2023

Project Draw Block Date by HUD:

08/18/2024 by Denise Hall

Activity Draw Block Date by HUD:

Total Budget:

Grant Number Total Budget Most Impacted and Distressed Budget

B-17-DM-48-0001 \$ 155,000.00 \$ 155,000.00

B-18-DP-48-0001 \$ 0.00 \$ 0.00

<u>Total:</u> **\$ 155,000.00 \$ 155,000.00**

Other Funds: \$ 0.00

Total: \$ 155,000.00

Benefit Report Type:

Direct (Households)

Ancillary Activities

None

Proposed Beneficiaries	Total	Low	Mod	Low/Mod%
# Renter Households				0.0
# Owner Households	22		22	100.00
# of Households	22		22	100.00



Responsible OrganizationOrganization TypeProposed BudgetPort ArthurUnknown\$ 155,000.00

Location Description:

Activities shall take place in the City of Port Arthur. Zip codes 77640 - 77642.

Activity Description:

The City of Port Arthur will provide an acquisition program for residential dwellings affected by Hurricane Harvey. Assistance will be provided to homeowners who are located in a floodplain or reside in a repetitive flood area and who agree to relocate to outside the floodplain or a location of reduced flood risk. These activities will meet low to moderate income national objective.

·			,
Environmental Assessment	: UNDERWAY		
Environmental Reviews:	None		
Activity Attributes:	None		
Activity Supporting Documents:		None	



Grantee Activity Number: LBAP HMID LMH 20-066-035-

C237 PineForest DPA

Activity Title: Acquisition Program - Down-Payment

Assistance

Activity Type:

Homeownership Assistance to low- and moderate-income

Project Number:

0007

Projected Start Date:

02/14/2020

Project Draw Block by HUD:

Not Blocked

Activity Draw Block by HUD:

Not Blocked

Block Drawdown By Grantee:

Not Blocked

National Objective:

Low/Mod: Benefit to low- and moderate-income persons/families

Activity Status:

Under Way

Project Title:

Local Buyout/Acquisition Program

Projected End Date:

04/30/2023

Project Draw Block Date by HUD:

08/18/2024 by Denise Hall

Activity Draw Block Date by HUD:

08/18/2024 by Denise Hall

Total Budget:

Grant Number Total Budget Most Impacted and Distressed Budget

B-17-DM-48-0001 \$ 140,000.00 \$ 140.000.00

B-18-DP-48-0001 \$ 0.00 \$ 0.00

Total: \$ 140,000.00 \$ 140,000.00

Other Funds: \$ 0.00

Total: \$ 140,000.00

Benefit Report Type:

Direct (Households)

Ancillary Activities

None

Proposed Beneficiaries Total Mod Low/Mod% Low # Owner Households 100.00 7 # of Households 100.00

Proposed Accomplishments Total 7

of Singlefamily Units

of Housing Units 7

Proposed budgets for organizations carrying out Activity:

Responsible Organization Organization Type Proposed Budget

Pine Forest Unknown \$140,000.00

Location Description:

Activities shall take place in the City of Pine Forest. Zip Code 77662.

Activity Description:

The City of Pine Forest will provide an acquisition program for residential dwellings affected by Hurricane Harvey. Assistance will be provided to homeowners who are located in a floodplain or reside in a repetitive flood area and who agree to relocate to outside the floodplain or a location of reduced flood risk. These activities will meet low to moderate income national objective.

Environmental Assessment: UNDERWAY

Environmental Reviews: None

Activity Attributes: None



Grantee Activity Number: LBAP_HMID_LMH_20-066-036-

C242 JeffersonCounty DPA

Activity Title: Buyout Program - Down-Payment Assistance

Activity Type:

Homeownership Assistance to low- and moderate-income

Project Number:

0007

Projected Start Date:

02/05/2020

Project Draw Block by HUD:

Not Blocked

Activity Draw Block by HUD:

Not Blocked

Block Drawdown By Grantee:

Not Blocked

National Objective:

Low/Mod: Benefit to low- and moderate-income persons/families

Activity Status:

Under Way

Project Title:

Local Buyout/Acquisition Program

Projected End Date:

04/30/2024

Project Draw Block Date by HUD:

08/18/2024 by Denise Hall

Activity Draw Block Date by HUD:

08/18/2024 by Denise Hall

Total Budget:

Grant Number Total Budget Most Impacted and Distressed Budget

B-17-DM-48-0001 \$ 560,000.00 \$ 560,000.00

B-18-DP-48-0001 \$ 0.00 \$ 0.00

<u>Total:</u> \$ 560,000.00 \$ 560,000.00

Other Funds: \$ 0.00

Total: \$ 560,000.00

Benefit Report Type:

Direct (Households)

Ancillary Activities

None

 Proposed Beneficiaries
 Total
 Low
 Mod
 Low/Mod%

 # Owner Households
 16
 16
 100.00

 # of Households
 16
 16
 100.00

Proposed Accomplishments
of Singlefamily Units

16



of Housing Units 16

Proposed budgets for organizations carrying out Activity:

Responsible Organization Organization Type Proposed Budget

Jefferson County Unknown \$560,000.00

Location Description:

Activities shall take place in Jefferson County. Zip Codes 77613, 77619, 77622, 77627, 77629, 77640 - 77642, 77651, 77655, 77665, 77701 - 77703, 77705 - 77709 and 77713.

Activity Description:

Jefferson County will provide a buyout program for residential dwellings affected by Hurricane Harvey. Assistance will be provided to homeowners who are located in a floodplain or reside in a repetitive flood area and who agree to relocate to outside the floodplain or a location of reduced flood risk. These activities will meet low to moderate income national objective.

Environmental Assessment: UNDERWAY

Environmental Reviews: None

Activity Attributes: None



Grantee Activity Number: LBAP_HMID_LMH_20-066-036-

C242 JeffersonCounty RA

Activity Title: Buyout Program - Relocation Assistance

Activity Type:

Relocation payments and assistance

Project Number:

0007

Projected Start Date:

02/05/2020

Project Draw Block by HUD:

Not Blocked

Activity Draw Block by HUD:

Not Blocked

Block Drawdown By Grantee:

Not Blocked

National Objective:

Low/Mod: Benefit to low- and moderate-income persons/families

Activity Status:

Under Way

Project Title:

Local Buyout/Acquisition Program

Projected End Date:

04/30/2024

Project Draw Block Date by HUD:

08/18/2024 by Denise Hall

Activity Draw Block Date by HUD:

08/18/2024 by Denise Hall

Total Budget:

Grant Number Total Budget Most Impacted and Distressed Budget

B-17-DM-48-0001 \$ 36,596.80 \$ 36,596.80 B-18-DP-48-0001 \$ 0.00 \$ 0.00

<u>Total:</u> **\$ 36,596.80 \$ 36,596.80**

Other Funds: \$ 0.00

Total: \$ 36,596.80

Benefit Report Type:

Direct (Households)

Ancillary Activities

None

Proposed Beneficiaries	Total	Low	Mod	Low/Mod%
# Owner Households	16		16	100.00
# of Households	16		16	100.00



Responsible Organization

Organization Type

Proposed Budget

Jefferson County

Unknown

\$ 36,596.80

Location Description:

Activities shall take place in Jefferson County. Zip Codes 77613, 77619, 77622, 77627, 77629, 77640 - 77642, 77651, 77655, 77665, 77701 - 77703, 77705 - 77709 and 77713.

Activity Description:

Jefferson County will provide a buyout program for residential dwellings affected by Hurricane Harvey. Assistance will be provided to homeowners who are located in a floodplain or reside in a repetitive flood area and who agree to relocate to outside the floodplain or a location of reduced flood risk. These activities will meet low to moderate income national objective.

Environmental Assessment: UNDERWAY

Environmental Reviews: None

Activity Attributes: None



Grantee Activity Number: LBAP HMID LMH 20-066-038-

C251 RoseHill DPA

Activity Title: Acquisition Program - Down-Payment

Assistance

Activity Type:

Homeownership Assistance to low- and moderate-income

Project Number:

0007

Projected Start Date:

06/05/2020

Project Draw Block by HUD:

Not Blocked

Activity Draw Block by HUD:

Not Blocked

Block Drawdown By Grantee:

Not Blocked

National Objective:

Low/Mod: Benefit to low- and moderate-income persons/families

Activity Status:

Under Way

Project Title:

Local Buyout/Acquisition Program

Projected End Date:

02/28/2024

Project Draw Block Date by HUD:

08/18/2024 by Denise Hall

Activity Draw Block Date by HUD:

08/18/2024 by Denise Hall

Total Budget:

Grant Number Total Budget Most Impacted and Distressed Budget

B-17-DM-48-0001 \$ 110,044.22 \$ 110,044.22

B-18-DP-48-0001 \$ 0.00 \$ 0.00

<u>Total:</u> **\$ 110,044.22 \$ 110,044.22**

Other Funds: \$ 0.00

Total: \$ 110,044.22

Benefit Report Type:

Direct (Households)

Ancillary Activities

None

Proposed BeneficiariesTotalLowModLow/Mod%# Owner Households1111100.00# of Households1111100.00

Proposed Accomplishments
of Singlefamily Units

11

873



of Housing Units 11

Proposed budgets for organizations carrying out Activity:

Responsible Organization Organization Type

Local Government \$ 110,044.22

Proposed Budget

Location Description:

Rose Hill Acres, City of

Activities shall take place in the City of Rose Hill Acres. Zip Codes 77567.

Activity Description:

The City of Rose Hill will provide an acquisition program for residential dwellings affected by Hurricane Harvey. Assistance will be provided to homeowners who are located in a floodplain or reside in a repetitive flood area and who agree to relocate to outside the floodplain or a location of reduced flood risk. These activities will meet low to moderate income national objective.

Environmental Assessment: UNDERWAY

Environmental Reviews: None

Activity Attributes: None



Grantee Activity Number: LBAP_HMID_LMH_20-066-039-C258_Orange

Activity Title: Acquisition - general

Activity Type:

Acquisition - general

Project Number:

0007

Projected Start Date:

02/25/2020

Project Draw Block by HUD:

Not Blocked

Activity Draw Block by HUD:

Not Blocked

Block Drawdown By Grantee:

Not Blocked

National Objective:

Low/Mod: Benefit to low- and moderate-income persons/families

Activity Status:

Under Way

Project Title:

Local Buyout/Acquisition Program

Projected End Date:

04/30/2024

Project Draw Block Date by HUD:

08/18/2024 by Denise Hall

Activity Draw Block Date by HUD:

08/18/2024 by Denise Hall

Total Budget:

Grant Number Total Budget Most Impacted and Distressed Budget

B-17-DM-48-0001 \$ 1,805,519.95 \$ 1,805,519.95

B-18-DP-48-0001 \$ 0.00 \$ 0.00

Total: \$ 1,805,519.95 \$ 1,805,519.95

Other Funds: \$ 0.00

Total: \$ 1,805,519.95

Benefit Report Type:

Direct (Households)

Ancillary Activities

None

Proposed Beneficiaries	Total	Low	Mod	Low/Mod%
# Renter Households				0.0
# Owner Households	27		27	100.00
# of Households	27		27	100.00
# of Permanent Jobs Created				0.0

Proposed Accomplishments Total



# of Singlefamily Units	27
-------------------------	----

of Multifamily Units

of Housing Units 27

Total acquisition compensation to owners

of Parcels acquired voluntarily

of Parcels acquired by admin settlement

of Parcels acquired by condemnation

of buildings (non-residential)

of Properties

Proposed budgets for organizations carrying out Activity:

Responsible OrganizationOrganization TypeProposed BudgetOrangeUnknown\$ 1,805,519.95

Location Description:

Activities shall take place in the City of Orange. Zip Codes 77630 and 77632.

Activity Description:

The City of Orange will provide an acquisition program for residential dwellings affected by Hurricane Harvey. Assistance will be provided to homeowners who are located in a floodplain or reside in a repetitive flood area and who agree to relocate to outside the floodplain or a location of reduced flood risk. These activities will meet low to moderate income national objective.

Environmental Assessment: UNDERWAY

Environmental Reviews: None

Activity Attributes: None



Grantee Activity Number: LBAP_HMID_LMH_20-066-039-

C258 Orange DPA

Activity Title: Acquisition Program - Down-Payment

Assistance

Activity Type:

Homeownership Assistance to low- and moderate-income

Project Number:

0007

Projected Start Date:

02/25/2020

Project Draw Block by HUD:

Not Blocked

Activity Draw Block by HUD:

Not Blocked

Block Drawdown By Grantee:

Not Blocked

National Objective:

Low/Mod: Benefit to low- and moderate-income persons/families

Activity Status:

Under Way

Project Title:

Local Buyout/Acquisition Program

Projected End Date:

04/30/2024

Project Draw Block Date by HUD:

08/18/2024 by Denise Hall

Activity Draw Block Date by HUD:

08/18/2024 by Denise Hall

Total Budget:

Grant Number Total Budget Most Impacted and Distressed Budget

B-17-DM-48-0001 \$ 270,075.41 \$ 270,075.41

B-18-DP-48-0001 \$ 0.00 \$ 0.00

<u>Total:</u> **\$ 270,075.41 \$ 270,075.41**

Other Funds: \$ 0.00

Total: \$ 270,075.41

Benefit Report Type:

Direct (Households)

Ancillary Activities

None

 Proposed Beneficiaries
 Total
 Low
 Mod
 Low/Mod%

 # Owner Households
 27
 27
 100.00

 # of Households
 27
 27
 100.00

Proposed Accomplishments Total

of Singlefamily Units 27



of Housing Units 27

Proposed budgets for organizations carrying out Activity:

Responsible Organization Organization Type Proposed Budget

Orange Unknown \$ 270,075.41

Location Description:

Activities shall take place in the City of Orange. Zip Codes 77630 and 77632.

Activity Description:

The City of Orange will provide an acquisition program for residential dwellings affected by Hurricane Harvey. Assistance will be provided to homeowners who are located in a floodplain or reside in a repetitive flood area and who agree to relocate to outside the floodplain or a location of reduced flood risk. These activities will meet low to moderate income national objective.

Environmental Assessment: UNDERWAY

Environmental Reviews: None

Activity Attributes: None



Grantee Activity Number: LBAP_HMID_LMH_20-066-039-

C258 Orange RA

Activity Title: Acquisition Program - Relocation Payments

Activity Type:

Relocation payments and assistance

Project Number:

0007

Projected Start Date:

02/25/2020

Project Draw Block by HUD:

Not Blocked

Activity Draw Block by HUD:

Not Blocked

Block Drawdown By Grantee:

Not Blocked

National Objective:

Low/Mod: Benefit to low- and moderate-income persons/families

Activity Status:

Under Way

Project Title:

Local Buyout/Acquisition Program

Projected End Date:

04/30/2024

Project Draw Block Date by HUD:

08/18/2024 by Denise Hall

Activity Draw Block Date by HUD:

08/18/2024 by Denise Hall

Total Budget:

Grant Number Total Budget Most Impacted and Distressed Budget

B-17-DM-48-0001 \$ 135,037.71 \$ 135,037.71

B-18-DP-48-0001 \$ 0.00 \$ 0.00

<u>Total:</u> **\$ 135,037.71 \$ 135,037.71**

Other Funds: \$ 0.00

Total: \$ 135,037.71

Benefit Report Type:

Direct (Households)

Ancillary Activities

None

Proposed Beneficiaries	Total	Low	Mod	Low/Mod%
# Owner Households	27		27	100.00
# of Households	27		27	100.00



Responsible Organization Organization Type Proposed Budget Orange Unknown \$ 135,037.71

Location Description:

Activities shall take place in the City of Orange. Zip Codes 77630 and 77632.

None

Activity Description:

The City of Orange will provide an acquisition program for residential dwellings affected by Hurricane Harvey. Assistance will be provided to homeowners who are located in a floodplain or reside in a repetitive flood area and who agree to relocate to outside the floodplain or a location of reduced flood risk. These activities will meet low to moderate income national objective.

Environmental Assessment: UNDERWAY **Environmental Reviews:**

Activity Attributes: None



Grantee Activity Number: LBAP_HMID_LMH_20-066-041-

C266 HardinCounty DPA

Activity Title: Acquisition Program - Down-Payment

Assistance

Activity Type:

Homeownership Assistance to low- and moderate-income

Project Number:

0007

Projected Start Date:

03/11/2020

Project Draw Block by HUD:

Not Blocked

Activity Draw Block by HUD:

Not Blocked

Block Drawdown By Grantee:

Not Blocked

National Objective:

Low/Mod: Benefit to low- and moderate-income persons/families

Activity Status:

Under Way

Project Title:

Local Buyout/Acquisition Program

Projected End Date:

02/28/2024

Project Draw Block Date by HUD:

08/18/2024 by Denise Hall

Activity Draw Block Date by HUD:

08/18/2024 by Denise Hall

Total Budget:

Grant Number Total Budget Most Impacted and Distressed Budget

B-17-DM-48-0001 \$ 300,000.00 \$ 300,000.00

B-18-DP-48-0001 \$ 0.00 \$ 0.00

<u>Total:</u> \$300,000.00 \$300,000.00

Other Funds: \$ 0.00

Total: \$ 300,000.00

Benefit Report Type:

Direct (Households)

Ancillary Activities

None

 Proposed Beneficiaries
 Total
 Low
 Mod
 Low/Mod%

 # Owner Households
 30
 30
 100.00

 # of Households
 30
 30
 100.00

Proposed Accomplishments Total

of Singlefamily Units 30



of Housing Units 30

Proposed budgets for organizations carrying out Activity:

Responsible Organization

Organization Type

Proposed Budget

Hardin, County of

Local Government

\$ 300,000.00

Location Description:

Activities shall take place in Hardin County. Zip Codes 77374, 77376, 77519, 77585, 77616, 77625, 77656, 77657, 77659, 77663 and 77664.

Activity Description:

Hardin County will provide an acquisition program for residential dwellings affected by Hurricane Harvey. Assistance will be provided to homeowners who are located in a floodplain or reside in a repetitive flood area and who agree to relocate to outside the floodplain or a location of reduced flood risk. These activities will meet low to moderate income national objective.

Environmental Assessment: UNDERWAY

Environmental Reviews: None

Activity Attributes: None



Grantee Activity Number: LBAP_HMID_LMH_20-066-041-

C266 HardinCounty RA

Activity Title: Acquisition Program - Relation Assistance

Activity Type:

Relocation payments and assistance

Project Number:

0007

Projected Start Date:

03/11/2020

Project Draw Block by HUD:

Not Blocked

Activity Draw Block by HUD:

Not Blocked

Block Drawdown By Grantee:

Not Blocked

National Objective:

Low/Mod: Benefit to low- and moderate-income persons/families

Activity Status:

Under Way

Project Title:

Local Buyout/Acquisition Program

Projected End Date:

02/28/2024

Project Draw Block Date by HUD:

08/18/2024 by Denise Hall

Activity Draw Block Date by HUD:

08/18/2024 by Denise Hall

Total Budget:

Grant Number Total Budget Most Impacted and Distressed Budget

B-17-DM-48-0001 \$ 150,000.00 \$ 150,000.00

B-18-DP-48-0001 \$ 0.00 \$ 0.00

<u>Total:</u> **\$ 150,000.00 \$ 150,000.00**

Other Funds: \$ 0.00

Total: \$ 150,000.00

Benefit Report Type:

Direct (Households)

Ancillary Activities

None

Proposed Beneficiaries	Total	Low	Mod	Low/Mod%
# Owner Households	30		30	100.00
# of Households	30		30	100.00



Responsible Organization

Organization Type

Proposed Budget

Hardin, County of

Local Government

\$ 150,000.00

Location Description:

Activities shall take place in Hardin County. Zip Codes 77374, 77376, 77519, 77585, 77616, 77625, 77656, 77657, 77659, 77663 and 77664.

Activity Description:

Hardin County will provide an acquisition program for residential dwellings affected by Hurricane Harvey. Assistance will be provided to homeowners who are located in a floodplain or reside in a repetitive flood area and who agree to relocate to outside the floodplain or a location of reduced flood risk. These activities will meet low to moderate income national objective.

Environmental Assessment: UNDERWAY

Environmental Reviews: None

Activity Attributes: None



Grantee Activity Number: LBAP HMID LMH 20-066-048-

C526 OrangeCounty DPA

Activity Title: Down-Payment Assistance

Activity Type:

Homeownership Assistance to low- and moderate-income

Project Number:

0007

Projected Start Date:

07/02/2020

Project Draw Block by HUD:

Not Blocked

Activity Draw Block by HUD:

Not Blocked

Block Drawdown By Grantee:

Not Blocked

National Objective:

Low/Mod: Benefit to low- and moderate-income persons/families

Activity Status:

Under Way

Project Title:

Local Buyout/Acquisition Program

Projected End Date:

12/31/2024

Project Draw Block Date by HUD:

08/18/2024 by Denise Hall

Activity Draw Block Date by HUD:

Total Budget:

Grant Number Most Impacted and Distressed Budget Total Budget

B-17-DM-48-0001 \$ 105,000.00 \$ 105,000.00

B-18-DP-48-0001 \$ 0.00 \$ 0.00

Total: \$ 105,000.00 \$ 105,000.00

Other Funds: \$ 0.00

Total: \$ 105,000.00

Benefit Report Type:

Direct (Households)

Ancillary Activities

None

Proposed Beneficiaries Total Mod Low Low/Mod% # Owner Households 3 3 100.00 # of Households 3 3 100.00

885

Proposed Accomplishments Total 3

of Singlefamily Units



of Multifamily Units

of Housing Units 3

Proposed budgets for organizations carrying out Activity:

Orange County Unknown \$ 105,000.00

Location Description:

Activities shall take place in Orange County. Zip Codes 77611, 77630, 77632, 77639 and 77662.

Activity Description:

Orange County will provide a buyout program for residential dwellings affected by Hurricane Harvey. Assistance will be provided to homeowners who are located in a floodplain or reside in a repetitive flood area and who agree to relocate to outside the floodplain or a location of reduced flood risk. These activities will meet the low to moderate income national objective.

Environmental Assessment: UNDERWAY

Environmental Reviews: None

Activity Attributes: None



Grantee Activity Number: LBAP_HMID_LMH_20-066-048-

C526 OrangeCounty RA

Activity Title: Buyout Program - Relocation Assistance

Activity Type:

Relocation payments and assistance

Project Number:

0007

Projected Start Date:

07/02/2020

Project Draw Block by HUD:

Not Blocked

Activity Draw Block by HUD:

Not Blocked

Block Drawdown By Grantee:

Not Blocked

National Objective:

Low/Mod: Benefit to low- and moderate-income persons/families

Activity Status:

Under Way

Project Title:

Local Buyout/Acquisition Program

Projected End Date:

12/31/2024

Project Draw Block Date by HUD:

08/18/2024 by Denise Hall

Activity Draw Block Date by HUD:

Total Budget:

Grant Number Total Budget Most Impacted and Distressed Budget

B-17-DM-48-0001 \$ 15,029.24 \$ 15,029.24 B-18-DP-48-0001 \$ 0.00 \$ 0.00

<u>Total:</u> **\$15,029.24 \$15,029.24**

Other Funds: \$ 0.00

Total: \$ 15,029.24

Benefit Report Type:

Direct (Households)

Ancillary Activities

None

Proposed Beneficiaries	Total	Low	Mod	Low/Mod%
# Renter Households				0.0
# Owner Households	3		3	100.00
# of Households	3		3	100.00



Responsible Organization Type Proposed Budget

Orange County Unknown \$15,029.24

Location Description:

Activities shall take place in Orange County. Zip Codes 77611, 77630, 77632, 77639 and 77662.

Activity Description:

Orange County will provide a buyout program for residential dwellings affected by Hurricane Harvey. Assistance will be provided to homeowners who are located in a floodplain or reside in a repetitive flood area and who agree to relocate to outside the floodplain or a location of reduced flood risk. These activities will meet low to moderate income national objective.

Environmental Assessment: UNDERWAY

Environmental Reviews: None

Activity Attributes: None



Grantee Activity Number: LBAP_HMID_LMH_20-066-049-

C772 LeagueCity HA

Activity Title: Homeownership Assistance

Activity Type:

Homeownership Assistance to low- and moderate-income

Project Number:

0007

Projected Start Date:

03/26/2021

Project Draw Block by HUD:

Not Blocked

Activity Draw Block by HUD:

Not Blocked

Block Drawdown By Grantee:

Not Blocked

National Objective:

Low/Mod: Benefit to low- and moderate-income persons/families

Activity Status:

Under Way

Project Title:

Local Buyout/Acquisition Program

Projected End Date:

04/30/2024

Project Draw Block Date by HUD:

08/18/2024 by Denise Hall

Activity Draw Block Date by HUD:

Total Budget:

Grant Number Total Budget Most Impacted and Distressed Budget

B-17-DM-48-0001 \$ 450,000.00 \$ 450,000.00

B-18-DP-48-0001 \$ 0.00 \$ 0.00

<u>Total:</u> **\$450,000.00 \$450,000.00**

Other Funds: \$ 0.00

Total: \$ 450,000.00

Benefit Report Type:

Direct (Households)

Ancillary Activities

None

 Proposed Beneficiaries
 Total
 Low
 Mod
 Low/Mod%

 # Owner Households
 15
 15
 100.00

 # of Households
 15
 15
 100.00

Proposed Accomplishments
of Singlefamily Units

15



of Multifamily Units

of Housing Units 15

Proposed budgets for organizations carrying out Activity:

League City Unknown \$450,000.00

Location Description:

Activities shall take place in the City of League City. Zip Codes 77539, 77546 and 77573.

Activity Description:

The City of League City will provide a buyout program for residential dwellings affected by Hurricane Harvey. Assistance will be provided to homeowners who are located in a floodplain or reside in a repetitive flood area and who agree to relocate to outside the floodplain or a location of reduced flood risk. These activities will meet low to moderate income national objective.

Environmental Assessment: UNDERWAY

Environmental Reviews: None

Activity Attributes: None



Grantee Activity Number: LBAP_HMID_LMH_20-066-049-

C772_LeagueCity_RA

Activity Title: Relocation Assistance

Activity Type:

Relocation payments and assistance

Project Number:

0007

Projected Start Date:

03/26/2021

Project Draw Block by HUD:

Not Blocked

Activity Draw Block by HUD:

Not Blocked

Block Drawdown By Grantee:

Not Blocked

National Objective:

Low/Mod: Benefit to low- and moderate-income persons/families

Activity Status:

Under Way

Project Title:

Local Buyout/Acquisition Program

Projected End Date:

04/30/2024

Project Draw Block Date by HUD:

08/18/2024 by Denise Hall

Activity Draw Block Date by HUD:

Total Budget:

Grant Number Total Budget Most Impacted and Distressed Budget

B-17-DM-48-0001 \$ 225,000.00 \$ 225,000.00

B-18-DP-48-0001 \$ 0.00 \$ 0.00

<u>Total:</u> **\$ 225,000.00 \$ 225,000.00**

Other Funds: \$ 0.00

Total: \$ 225,000.00

Benefit Report Type:

Direct (Households)

Ancillary Activities

None

Proposed Beneficiaries	Total	Low	Mod	Low/Mod%
# Renter Households				0.0
# Owner Households	15		15	100.00
# of Households	15		15	100.00



Responsible OrganizationOrganization TypeProposed BudgetLeague CityUnknown\$ 225,000.00

Location Description:

Activities shall take place in the City of League City. Zip Codes 77539, 77546 and 77573.

None

Activity Description:

Environmental Reviews:

The City of League City will provide a buyout program for residential dwellings affected by Hurricane Harvey. Assistance will be provided to homeowners who are located in a floodplain or reside in a repetitive flood area and who agree to relocate to outside the floodplain or a location of reduced flood risk. These activities will meet low to moderate income national objective.

Environmental Assessment: UNDERWAY

Activity Attributes: None



Grantee Activity Number: LBAP_HMID_LMHI_20-066-001-

B956 MontgomeryCounty HI

Activity Title: Housing Incentives

Activity Type:

Housing incentives to encourage resettlement

Project Number:

0007

Projected Start Date:

11/24/2019

Project Draw Block by HUD:

Not Blocked

Activity Draw Block by HUD:

Not Blocked

Block Drawdown By Grantee:

Not Blocked

National Objective:

Low/Mod: Benefit to low- and moderate-income persons/families

Activity Status:

Under Way

Project Title:

Local Buyout/Acquisition Program

Projected End Date:

11/30/2025

Project Draw Block Date by HUD:

08/18/2024 by Denise Hall

Activity Draw Block Date by HUD:

Total Budget:

Grant Number Total Budget Most Impacted and Distressed Budget

B-17-DM-48-0001 \$ 150,000.00 \$ 150,000.00

B-18-DP-48-0001 \$ 0.00 \$ 0.00

<u>Total:</u> **\$ 150,000.00 \$ 150,000.00**

Other Funds: \$ 0.00

Total: \$ 150,000.00

Benefit Report Type:

Direct (Households)

Ancillary Activities

None

Proposed Beneficiaries	Total	Low	Mod	Low/Mod%
# Renter Households				0.0
# Owner Households	27		27	100.00
# of Households	27		27	100.00

Proposed Accomplishments Total



# of Singlefamily Units	27
# of Multifamily Units	
# of Housing Units	27

Responsible Organization Organization Type Proposed Budget Montgomery County Local Government \$ 150,000.00

Location Description:

Activities shall take place in Montgomery County, specifically throughout the City of Patton Village. Zip Codes 77301 - 77306, 77316, 77318, 77328, 77333, 77339, 77535 - 77538, 77362, 77365, 77372, 77378, 77380 - 77382, 77384 - 77386, 77387 and

Activity Description:

Environmental Reviews:

Activity Attributes:

Montgomery County will provide a buyout program for residential dwellings affected by Hurricane Harvey. Assistance will be provided to homeowners who are located in a floodplain or reside in a repetitive flood area and who agree to relocate to outside the floodplain or a location of reduced flood risk. Once these households have completed the acquisition process the land will be

income national objective.	looding benefitting the City of Patton VII	illage. These activities will meet low to modera	ate
Environmental Assessment:	UNDERWAY		

Activity Supporting Documents: None

None

None



Grantee Activity Number: LBAP HMID LMHI 20-066-004-

C033 VictoriaCounty

Activity Title: Buyout Program - Housing Incentives

Activity Type:

Housing incentives to encourage resettlement

Project Number:

0007

Projected Start Date:

12/02/2019

Project Draw Block by HUD:

Not Blocked

Activity Draw Block by HUD:

Not Blocked

Block Drawdown By Grantee:

Not Blocked

National Objective:

Low/Mod: Benefit to low- and moderate-income persons/families

Activity Status:

Under Way

Project Title:

Local Buyout/Acquisition Program

Projected End Date:

12/31/2023

Project Draw Block Date by HUD:

08/18/2024 by Denise Hall

Activity Draw Block Date by HUD:

08/18/2024 by Denise Hall

Total Budget:

Grant Number Total Budget Most Impacted and Distressed Budget

B-17-DM-48-0001 \$ 308,164.31 \$ 308,164.31

B-18-DP-48-0001 \$ 0.00 \$ 0.00

<u>Total:</u> \$ 308,164.31 \$ 308,164.31

Other Funds: \$ 0.00

Total: \$ 308,164.31

Benefit Report Type:

Direct (Households)

Ancillary Activities

None

Proposed Beneficiaries	Total	Low	Mod	Low/Mod%
# Renter Households				0.0
# Owner Households	21		21	100.00
# of Households	21		21	100.00

Proposed Accomplishments Total



# of Singlefamily Units	21
# of Multifamily Units	
# of Housing Units	21

Responsible OrganizationOrganization TypeProposed BudgetVictoria CountyUnknown\$ 308,164.31

Location Description:

Activities shall take place in Victoria County. Zip Codes 77901 - 77905, 77951, 77968, 77973, 77974, 77976, 77977, 77988 and 77995.

Activity Description:

Victoria County will provide a buyout program for residential dwellings affected by Hurricane Harvey. Assistance will be provided to homeowners who are located in a floodplain or reside in a repetitive flood area and who agree to relocate to outside the floodplain or a location of reduced flood risk. These activities will meet low to moderate income national objective.

Environmental Assessment: UNDERWAY

Environmental Reviews: None

Activity Attributes: None



Grantee Activity Number: LBAP_HMID_LMHI_20-066-007-C041_Victoria

Activity Title: Buyout Program - Housing Incentives

Activity Type:

Housing incentives to encourage resettlement

Project Number:

0007

Projected Start Date:

11/08/2019

Project Draw Block by HUD:

Not Blocked

Activity Draw Block by HUD:

Not Blocked

Block Drawdown By Grantee:

Not Blocked

National Objective:

Low/Mod: Benefit to low- and moderate-income persons/families

Activity Status:

Under Way

Project Title:

Local Buyout/Acquisition Program

Projected End Date:

10/31/2023

Project Draw Block Date by HUD:

08/18/2024 by Denise Hall

Activity Draw Block Date by HUD:

08/18/2024 by Denise Hall

Total Budget:

Grant Number Total Budget Most Impacted and Distressed Budget

B-17-DM-48-0001 \$ 307,081.53 \$ 307,081.53

B-18-DP-48-0001 \$ 0.00 \$ 0.00

<u>Total:</u> \$ 307,081.53 \$ 307,081.53

Other Funds: \$ 0.00

Total: \$ 307,081.53

Benefit Report Type:

Direct (Households)

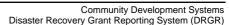
Ancillary Activities

None

Proposed Beneficiaries	Total	Low	Mod	Low/Mod%
# Renter Households				0.0
# Owner Households	22		22	100.00
# of Households	22		22	100.00

Proposed Accomplishments
of Singlefamily Units
22

897





of Multifamily Units

of Housing Units 22

Proposed budgets for organizations carrying out Activity:

Victoria, City of (INC) Local Government \$ 307,081.53

Location Description:

Activities shall take place in the City of Victoria. Zip Codes 77901 - 77905.

Activity Description:

The City of Victoria will provide a buyout program for residential dwellings affected by Hurricane Harvey. Assistance will be provided to homeowners who are located in a floodplain or reside in a repetitive flood area and who agree to relocate to outside the floodplain or a location of reduced flood risk. These activities will meet low to moderate income national objective.

Environmental Assessment: COMPLETED

Environmental Reviews: None

Activity Attributes: None



Grantee Activity Number: LBAP HMID LMHI 20-066-008-

C043 TexasCity

Activity Title: Buyout Program - Housing Incentives

Activity Type:

Housing incentives to encourage resettlement

Project Number:

0007

Projected Start Date:

11/13/2019

Project Draw Block by HUD:

Not Blocked

Activity Draw Block by HUD:

Not Blocked

Block Drawdown By Grantee:

Not Blocked

National Objective:

Low/Mod: Benefit to low- and moderate-income persons/families

Activity Status:

Under Way

Project Title:

Local Buyout/Acquisition Program

Projected End Date:

10/31/2024

Project Draw Block Date by HUD:

08/18/2024 by Denise Hall

Activity Draw Block Date by HUD:

08/18/2024 by Denise Hall

Total Budget:

Grant Number Total Budget Most Impacted and Distressed Budget

B-17-DM-48-0001 \$ 140,057.95 \$ 140,057.95

B-18-DP-48-0001 \$ 0.00 \$ 0.00

<u>Total:</u> **\$ 140,057.95 \$ 140,057.95**

Other Funds: \$ 0.00

Total: \$ 140,057.95

Benefit Report Type:

Direct (Households)

Ancillary Activities

None

Proposed Beneficiaries	Total	Low	Mod	Low/Mod%
# Renter Households				0.0
# Owner Households	2		2	100.00
# of Households	2		2	100.00

Proposed Accomplishments Total



of Singlefamily Units 14

of Multifamily Units

of Housing Units 14

Proposed budgets for organizations carrying out Activity:

Responsible Organization Organization Type Proposed Budget

Texas City Unknown \$140,057.95

Location Description:

Activities shall take place in the City of Texas City. Zip Codes 77539,77568,77590 - 77592 and 77951.

Activity Description:

The City of Texas City will provide a buyout program for residential dwellings affected by Hurricane Harvey. Assistance will be provided to homeowners who are located in a floodplain or reside in a repetitive flood area and who agree to relocate to outside the floodplain or a location of reduced flood risk. These activities will meet low to moderate income national objective.

Environmental Assessment: UNDERWAY

Environmental Reviews: None

Activity Attributes: None



Grantee Activity Number: LBAP HMID LMHI 20-066-009-

C052 WhartonCounty

Activity Title: Buyout Program - Housing Incentives

Activity Type:

Housing incentives to encourage resettlement

Project Number:

0007

Projected Start Date:

11/14/2019

Project Draw Block by HUD:

Not Blocked

Activity Draw Block by HUD:

Not Blocked

Block Drawdown By Grantee:

Not Blocked

National Objective:

Low/Mod: Benefit to low- and moderate-income persons/families

Activity Status:

Under Way

Project Title:

Local Buyout/Acquisition Program

Projected End Date:

10/31/2024

Project Draw Block Date by HUD:

08/18/2024 by Denise Hall

Activity Draw Block Date by HUD:

08/18/2024 by Denise Hall

Total Budget:

Grant Number Total Budget Most Impacted and Distressed Budget

B-17-DM-48-0001 \$ 237,636.00 \$ 237,636.00

B-18-DP-48-0001 \$ 0.00 \$ 0.00

<u>Total:</u> **\$ 237,636.00 \$ 237,636.00**

Other Funds: \$ 0.00

Total: \$ 237,636.00

Benefit Report Type:

Direct (Households)

Ancillary Activities

None

Proposed Beneficiaries	Total	Low	Mod	Low/Mod%
# Renter Households				0.0
# Owner Households	4		4	100.00
# of Households	4		4	100.00



# of Singlefamily Units	4
# of Multifamily Units	
# of Housing Units	4

Proposed budgets for organizations carrying out Activity:

Responsible OrganizationOrganization TypeProposed BudgetWharton, County ofLocal Government\$ 237,636.00

Location Description:

Activities shall take place in Wharton County. Zip Codes 77420, 77432, 77435, 77436, 77437, 77443, 77448, 77453, 77454, 77455, 77467 and 77488.

Activity Description:

Environmental Reviews:

Wharton County will provide a buyout program for residential dwellings affected by Hurricane Harvey. Assistance will be provided to homeowners who are located in a floodplain or reside in a repetitive flood area and who agree to relocate to outside the floodplain or a location of reduced flood risk. These activities will meet low to moderate income national objective.

Environmental Assessment:	UNDERWAY

None

Activity Attributes: None



Grantee Activity Number: LBAP HMID LMHI 20-066-010-

C063_FayetteCounty

Activity Title: Buyout Program - Housing Incentives

Activity Type:

Housing incentives to encourage resettlement

Project Number:

0007

Projected Start Date:

11/22/2019

Project Draw Block by HUD:

Not Blocked

Activity Draw Block by HUD:

Not Blocked

Block Drawdown By Grantee:

Not Blocked

National Objective:

Low/Mod: Benefit to low- and moderate-income persons/families

Activity Status:

Under Way

Project Title:

Local Buyout/Acquisition Program

Projected End Date:

12/31/2023

Project Draw Block Date by HUD:

08/18/2024 by Denise Hall

Activity Draw Block Date by HUD:

08/18/2024 by Denise Hall

Total Budget:

Grant Number Total Budget Most Impacted and Distressed Budget

B-17-DM-48-0001 \$ 140,084.97 \$ 140,084.97

B-18-DP-48-0001 \$ 0.00 \$ 0.00

<u>Total:</u> **\$ 140,084.97 \$ 140,084.97**

Other Funds: \$ 0.00

Total: \$ 140,084.97

Benefit Report Type:

Direct (Households)

Ancillary Activities

None

Proposed Beneficiaries	Total	Low	Mod	Low/Mod%
# Renter Households				0.0
# Owner Households	11		11	100.00
# of Households	11		11	100.00



# of Singlefamily Units	11
-------------------------	----

of Housing Units 11

Proposed budgets for organizations carrying out Activity:

Responsible Organization Organization Type Proposed Budget

Fayette, County of Local Government \$140,084.97

Location Description:

Activities shall take place in Fayette County. Zip Codes 78932, 78938, 78940, 78941, 78945, 78946, 78949, 78952, 78954, 78956, 78960, 78961 and 78963.

Activity Description:

Fayette County will provide a buyout program for residential dwellings affected by Hurricane Harvey. Assistance will be provided to homeowners who are located in a floodplain or reside in a repetitive flood area and who agree to relocate to outside the floodplain or a location of reduced flood risk. These activities will meet low to moderate income national objective.

Environmental Assessment:	UNDERWAY

Environmental Reviews: None

Activity Attributes: None



Grantee Activity Number: LBAP HMID LMHI 20-066-013-

C095 LibertyCounty

Activity Title: Buyout Program - Housing Incentives

Activity Type:

Housing incentives to encourage resettlement

Project Number:

0007

Projected Start Date:

11/14/2019

Project Draw Block by HUD:

Not Blocked

Activity Draw Block by HUD:

Not Blocked

Block Drawdown By Grantee:

Not Blocked

National Objective:

Low/Mod: Benefit to low- and moderate-income persons/families

Activity Status:

Under Way

Project Title:

Local Buyout/Acquisition Program

Projected End Date:

12/31/2023

Project Draw Block Date by HUD:

08/18/2024 by Denise Hall

Activity Draw Block Date by HUD:

08/18/2024 by Denise Hall

Total Budget:

Grant Number Total Budget Most Impacted and Distressed Budget

B-17-DM-48-0001 \$ 1,259,493.15 \$ 1,259,493.15

B-18-DP-48-0001 \$ 0.00 \$ 0.00

<u>Total:</u> **\$ 1,259,493.15 \$ 1,259,493.15**

Other Funds: \$ 0.00

Total: \$ 1,259,493.15

Benefit Report Type:

Direct (Households)

Ancillary Activities

None

Proposed Beneficiaries	Total	Low	Mod	Low/Mod%
# Renter Households				0.0
# Owner Households	45		45	100.00
# of Households	45		45	100.00



# of Singlefamily Units	45
# of Multifamily Units	

of Housing Units 45

Proposed budgets for organizations carrying out Activity:

Responsible OrganizationOrganization TypeProposed BudgetLiberty CountyLocal Government\$ 1,259,493.15

Location Description:

Activities shall take place in Liberty County. Zip Codes 77327, 77328, 77336, 77357, 77368, 77369, 77372, 77533, 77535, 77538, 77561, 77564, 77575 and 77582.

Activity Description:

Liberty County will provide a buyout program for residential dwellings affected by Hurricane Harvey. Assistance will be provided to homeowners who are located in a floodplain or reside in a repetitive flood area and who agree to relocate to outside the floodplain or a location of reduced flood risk. These activities will meet low to moderate income national objective.

Environmental Assessment: UNDERWAY

Environmental Reviews: None

Activity Attributes: None



Grantee Activity Number: LBAP_HMID_LMHI_20-066-023-C168_Vidor_HI

Activity Title: Buyout Program - Housing Incentives

Activity Type:

Housing incentives to encourage resettlement

Project Number:

0007

Projected Start Date:

01/21/2020

Project Draw Block by HUD:

Not Blocked

Activity Draw Block by HUD:

Not Blocked

Block Drawdown By Grantee:

Not Blocked

National Objective:

Low/Mod: Benefit to low- and moderate-income persons/families

Activity Status:

Under Way

Project Title:

Local Buyout/Acquisition Program

Projected End Date:

03/31/2024

Project Draw Block Date by HUD:

08/18/2024 by Denise Hall

Activity Draw Block Date by HUD:

08/18/2024 by Denise Hall

Total Budget:

Grant Number Total Budget Most Impacted and Distressed Budget

B-17-DM-48-0001 \$ 350,000.00 \$ 350,000.00

B-18-DP-48-0001 \$ 0.00 \$ 0.00

Total: \$350,000.00 \$350,000.00

Other Funds: \$ 0.00

Total: \$ 350,000.00

Benefit Report Type:

Direct (Households)

Ancillary Activities

None

Proposed Beneficiaries	Total	Low	Mod	Low/Mod%
# Renter Households				0.0
# Owner Households	14		14	100.00
# of Households	14		14	100.00

Total

Proposed Accomplishments

of Singlefamily Units 14



of Housing Units 14

Proposed budgets for organizations carrying out Activity:

Vidor Unknown \$350,000.00

Location Description:

Activities shall take place in the City of Vidor. Zip Code 77662.

Activity Description:

The City of Vidor will provide a buyout program for residential dwellings affected by Hurricane Harvey. Assistance will be provided to homeowners who are located in a floodplain or reside in a repetitive flood area and who agree to relocate to outside the floodplain or a location of reduced flood risk. These activities will meet low to moderate income national objective.

Environmental Assessment: UNDERWAY

Environmental Reviews: None

Activity Attributes: None



Grantee Activity Number: LBAP HMID LMHI 20-066-024-C178 Silsbee

Activity Title: Buyout Program - Housing Incentives

Activity Type:

Housing incentives to encourage resettlement

Project Number:

0007

Projected Start Date:

02/10/2020

Project Draw Block by HUD:

Not Blocked

Activity Draw Block by HUD:

Not Blocked

Block Drawdown By Grantee:

Not Blocked

National Objective:

Low/Mod: Benefit to low- and moderate-income persons/families

Activity Status:

Under Way

Project Title:

Local Buyout/Acquisition Program

Projected End Date:

12/31/2023

Project Draw Block Date by HUD:

08/18/2024 by Denise Hall

Activity Draw Block Date by HUD:

08/18/2024 by Denise Hall

Total Budget:

Grant Number Total Budget Most Impacted and Distressed Budget

B-17-DM-48-0001 \$ 210,000.00 \$ 210,000.00

B-18-DP-48-0001 \$ 0.00 \$ 0.00

\$ 210,000.00 \$ 210,000.00 Total:

Other Funds: \$ 0.00

\$ 210,000.00 Total:

Benefit Report Type:

Direct (Households)

Ancillary Activities

None

Proposed Beneficiaries	Total	Low	Mod	Low/Mod%
# Renter Households				0.0
# Owner Households	6		6	100.00
# of Households	6		6	100.00

Proposed Accomplishments Total 6

of Singlefamily Units



of Housing Units 6

Proposed budgets for organizations carrying out Activity:

Responsible Organization Type Proposed Budget

Silsbee Unknown \$210,000.00

Location Description:

Activities shall take place in the City of Silsbee. Zip Code 77656.

Activity Description:

The City of Silsbee will provide a Buyout program for residential dwellings affected by Hurricane Harvey. Assistance will be provided to homeowners who are located in a floodplain or reside in a repetitive flood area and who agree to relocate to outside the floodplain or a location of reduced flood risk. These activities will meet low to moderate income national objective.

Environmental Assessment: UNDERWAY

Environmental Reviews: None

Activity Attributes: None



Grantee Activity Number: LBAP HMID LMHI 20-066-025-

C202 BridgeCity HI

Activity Title: Buyout Program - Housing Incentives

Activity Type:

Housing incentives to encourage resettlement

Project Number:

0007

Projected Start Date:

01/26/2020

Project Draw Block by HUD:

Not Blocked

Activity Draw Block by HUD:

Not Blocked

Block Drawdown By Grantee:

Not Blocked

National Objective:

Low/Mod: Benefit to low- and moderate-income persons/families

Activity Status:

Under Way

Project Title:

Local Buyout/Acquisition Program

Projected End Date:

04/30/2024

Project Draw Block Date by HUD:

08/18/2024 by Denise Hall

Activity Draw Block Date by HUD:

Total Budget:

Grant Number Total Budget Most Impacted and Distressed Budget

B-17-DM-48-0001 \$ 35,000.00 \$ 35,000.00 B-18-DP-48-0001 \$ 0.00 \$ 0.00

<u>Total:</u> \$35,000.00 \$35,000.00

Other Funds: \$ 0.00

Total: \$ 35,000.00

Benefit Report Type:

Direct (Households)

Ancillary Activities

None

Proposed Beneficiaries	Total	Low	Mod	Low/Mod%
# Renter Households				0.0
# Owner Households	1		1	100.00
# of Households	1		1	100.00



# of Singlefamily Units	1
# of Multifamily Units	

of Housing Units 1

Proposed budgets for organizations carrying out Activity:

Responsible Organization Organization Type Proposed Budget

Bridge City Local Government \$35,000.00

Location Description:

Activities shall take place in the City of Bridge City. Zip Code 77611.

Activity Description:

The City of Bridge City will provide an acquisition and buyout program for residential dwellings affected by Hurricane Harvey. Assistance will be provided to homeowners who are located in a floodplain or reside in a repetitive flood area and who agree to relocate to outside the floodplain or a location of reduced flood risk. These activities will meet low to moderate income national objective.

Environmental Assessment: UNDERWAY

Environmental Reviews: None

Activity Attributes: None



Grantee Activity Number: LBAP HMID LMHI 20-066-029-

C223 WestOrange

Activity Title: Acquisition Program - Housing Incentives

Activity Type:

Housing incentives to encourage resettlement

Project Number:

0007

Projected Start Date:

02/03/2020

Project Draw Block by HUD:

Not Blocked

Activity Draw Block by HUD:

Not Blocked

Block Drawdown By Grantee:

Not Blocked

National Objective:

Low/Mod: Benefit to low- and moderate-income persons/families

Activity Status:

Under Way

Project Title:

Local Buyout/Acquisition Program

Projected End Date:

12/31/2023

Project Draw Block Date by HUD:

08/18/2024 by Denise Hall

Activity Draw Block Date by HUD:

08/18/2024 by Denise Hall

Total Budget:

Grant Number Total Budget Most Impacted and Distressed Budget

B-17-DM-48-0001 \$ 200,000.00 \$ 200,000.00

B-18-DP-48-0001 \$ 0.00 \$ 0.00

<u>Total:</u> **\$ 200,000.00 \$ 200,000.00**

Other Funds: \$ 0.00

Total: \$ 200,000.00

Benefit Report Type:

Direct (Households)

Ancillary Activities

None

Proposed Beneficiaries	Total	Low	Mod	Low/Mod%
# Renter Households				0.0
# Owner Households	20		20	100.00
# of Households	20		20	100.00



# of Singlefamily Units	20
# of Multifamily Units	

of Housing Units 20

Proposed budgets for organizations carrying out Activity:

Responsible Organization Organization Type Proposed Budget West Orange Unknown \$ 200,000.00

Location Description:

Activities shall take place in the City of West Orange. Zip Code 77630.

Activity Description:

The City of West Orange will provide an acquisition program for residential dwellings affected by Hurricane Harvey. Assistance will be provided to homeowners who are located in a floodplain or reside in a repetitive flood area and who agree to relocate to outside the floodplain or a location of reduced flood risk. These activities will meet low to moderate income national objective.

Environmental Assessment: UNDERWAY

Environmental Reviews: None

Activity Attributes: None



Grantee Activity Number: LBAP HMID LMHI 20-066-030-C224 Ingleside

Acquisition Program - Housing Incentives Activity Title:

Activity Type:

Housing incentives to encourage resettlement

Project Number:

0007

Projected Start Date:

02/21/2020

Project Draw Block by HUD:

Not Blocked

Activity Draw Block by HUD:

Not Blocked

Block Drawdown By Grantee:

Not Blocked

National Objective:

Low/Mod: Benefit to low- and moderate-income persons/families

Activity Status:

Under Way

Project Title:

Local Buyout/Acquisition Program

Projected End Date:

04/30/2024

Project Draw Block Date by HUD:

08/18/2024 by Denise Hall

Activity Draw Block Date by HUD:

08/18/2024 by Denise Hall

Total Budget:

Grant Number Total Budget Most Impacted and Distressed Budget

B-17-DM-48-0001 \$ 145,775.00 \$ 145,775.00

B-18-DP-48-0001 \$ 0.00 \$ 0.00

\$ 145,775.00 Total: **\$ 145,775.00**

Other Funds: \$ 0.00

Total: \$ 145,775.00

Benefit Report Type:

Direct (Households)

Ancillary Activities

None

Proposed Beneficiaries	Total	Low	Mod	Low/Mod%
# Renter Households				0.0
# Owner Households	5		5	100.00
# of Households	5		5	100.00

Proposed Accomplishments Total 5

of Singlefamily Units



of Housing Units 5

Proposed budgets for organizations carrying out Activity:

Ingleside Local Government \$145,775.00

Location Description:

Activities shall take place in the City of Ingleside. Zip Code 78362.

Activity Description:

The City of Ingleside will provide an acquisition program for residential dwellings affected by Hurricane Harvey. Assistance will be provided to homeowners who are located in a floodplain or reside in a repetitive flood area and who agree to relocate to outside the floodplain or a location of reduced flood risk. These activities will meet low to moderate income national objective.

Environmental Assessment: UNDERWAY

Environmental Reviews: None

Activity Attributes: None



Grantee Activity Number: LBAP HMID LMHI 20-066-031-C225 Jasper

Activity Title: Buyout Program - Housing Incentives

Activity Type:

Housing incentives to encourage resettlement

Project Number:

0007

Projected Start Date:

03/11/2020

Project Draw Block by HUD:

Not Blocked

Activity Draw Block by HUD:

Not Blocked

Block Drawdown By Grantee:

Not Blocked

National Objective:

Low/Mod: Benefit to low- and moderate-income persons/families

Activity Status:

Under Way

Project Title:

Local Buyout/Acquisition Program

Projected End Date:

04/30/2024

Project Draw Block Date by HUD:

08/18/2024 by Denise Hall

Activity Draw Block Date by HUD:

08/18/2024 by Denise Hall

Total Budget:

Grant Number Total Budget Most Impacted and Distressed Budget

B-17-DM-48-0001 \$ 145,129.78 \$ 145,129.78

B-18-DP-48-0001 \$ 0.00 \$ 0.00

\$ 145,129.78 Total: **\$ 145,129.78**

Other Funds: \$ 0.00

Total: \$ 145,129.78

Benefit Report Type:

Direct (Households)

Ancillary Activities

None

Proposed Beneficiaries	Total	Low	Mod	Low/Mod%
# Renter Households				0.0
# Owner Households	5		5	100.00
# of Households	5		5	100.00

Proposed Accomplishments Total 5

of Singlefamily Units



of Housing Units 5

Proposed budgets for organizations carrying out Activity:

Jasper Unknown \$ 145,129.78

Location Description:

Activities shall take place in the City of Jasper. Zip Code 75951.

Activity Description:

The City of Jasper will provide a buyout program for residential dwellings affected by Hurricane Harvey. Assistance will be provided to homeowners who are located in a floodplain or reside in a repetitive flood area and who agree to relocate to outside the floodplain or a location of reduced flood risk. These activities will meet low to moderate income national objective.

Environmental Assessment: UNDERWAY

Environmental Reviews: None

Activity Attributes: None



Grantee Activity Number: LBAP_HMID_LMHI_20-066-034-

C232_PortArthur_HI

Activity Title: Housing Incentives

Activity Type:

Housing incentives to encourage resettlement

Project Number:

0007

Projected Start Date:

10/28/2020

Project Draw Block by HUD:

Not Blocked

Activity Draw Block by HUD:

Not Blocked

Block Drawdown By Grantee:

Not Blocked

National Objective:

Low/Mod: Benefit to low- and moderate-income persons/families

Activity Status:

Under Way

Project Title:

Local Buyout/Acquisition Program

Projected End Date:

12/30/2023

Project Draw Block Date by HUD:

08/18/2024 by Denise Hall

Activity Draw Block Date by HUD:

Total Budget:

Grant Number Total Budget Most Impacted and Distressed Budget

B-17-DM-48-0001 \$ 70,799.99 \$ 70,799.99

B-18-DP-48-0001 \$ 0.00 \$ 0.00

<u>Total:</u> **\$70,799.99 \$70,799.99**

Other Funds: \$ 0.00

Total: \$ 70,799.99

Benefit Report Type:

Direct (Households)

Ancillary Activities

None

Proposed Beneficiaries	Total	Low	Mod	Low/Mod%
# Renter Households				0.0
# Owner Households	22		22	100.00
# of Households	22		22	100.00



# of Singlefamily Units	22
# of Multifamily Units	

of Housing Units 22

Proposed budgets for organizations carrying out Activity:

Responsible Organization Organization Type Proposed Budget

Port Arthur Unknown \$70,799.99

Location Description:

Activities shall take place in the City of Port Arthur. Zip codes 77640 - 77642.

Activity Description:

The City of Port Arthur will provide an acquisition program for residential dwellings affected by Hurricane Harvey. Assistance will be provided to homeowners who are located in a floodplain or reside in a repetitive flood area and who agree to relocate to outside the floodplain or a location of reduced flood risk. These activities will meet low to moderate income national objective.

Environmental Assessment: UNDERWAY

Environmental Reviews: None

Activity Attributes: None



Grantee Activity Number: LBAP_HMID_LMHI_20-066-035-

C237 PineForest

Activity Title: Acquisition Program - Housing Incentives

Activity Type:

Housing incentives to encourage resettlement

Project Number:

0007

Projected Start Date:

02/14/2020

Project Draw Block by HUD:

Not Blocked

Activity Draw Block by HUD:

Not Blocked

Block Drawdown By Grantee:

Not Blocked

National Objective:

Low/Mod: Benefit to low- and moderate-income persons/families

Activity Status:

Under Way

Project Title:

Local Buyout/Acquisition Program

Projected End Date:

04/30/2023

Project Draw Block Date by HUD:

08/18/2024 by Denise Hall

Activity Draw Block Date by HUD:

08/18/2024 by Denise Hall

Total Budget:

Grant Number Total Budget Most Impacted and Distressed Budget

B-17-DM-48-0001 \$ 63,000.00 \$ 63,000.00

B-18-DP-48-0001 \$ 0.00 \$ 0.00

<u>Total:</u> \$63,000.00 \$63,000.00

Other Funds: \$ 0.00

Total: \$ 63,000.00

Benefit Report Type:

Direct (Households)

Ancillary Activities

None

Proposed Beneficiaries	Total	Low	Mod	Low/Mod%
# Renter Households				0.0
# Owner Households	7		7	100.00
# of Households	7		7	100.00



# of Singlefamily Units	7
# of Multifamily Units	

of Housing Units 7

Proposed budgets for organizations carrying out Activity:

Responsible Organization Organization Type Proposed Budget

Pine Forest Unknown \$63,000.00

Location Description:

Activities shall take place in the City of Pine Forest. Zip Code 77662.

Activity Description:

The City of Pine Forest will provide an acquisition program for residential dwellings affected by Hurricane Harvey. Assistance will be provided to homeowners who are located in a floodplain or reside in a repetitive flood area and who agree to relocate to outside the floodplain or a location of reduced flood risk. These activities will meet low to moderate income national objective.

Environmental Assessment: UNDERWAY

Environmental Reviews: None

Activity Attributes: None



Grantee Activity Number: LBAP_HMID_LMHI_20-066-035-

C237 PineForest RA

Activity Title: Acquisition Program - Relocation Assistance

Activity Type:

Relocation payments and assistance

Project Number:

0007

Projected Start Date:

02/14/2020

Project Draw Block by HUD:

Not Blocked

Activity Draw Block by HUD:

Not Blocked

Block Drawdown By Grantee:

Not Blocked

National Objective:

Low/Mod: Benefit to low- and moderate-income persons/families

Activity Status:

Under Way

Project Title:

Local Buyout/Acquisition Program

Projected End Date:

04/30/2023

Project Draw Block Date by HUD:

08/18/2024 by Denise Hall

Activity Draw Block Date by HUD:

08/18/2024 by Denise Hall

Total Budget:

Grant Number Total Budget Most Impacted and Distressed Budget

B-17-DM-48-0001 \$ 35,000.00 \$ 35,000.00 B-18-DP-48-0001 \$ 0.00 \$ 0.00

<u>Total:</u> \$35,000.00 \$35,000.00

Other Funds: \$ 0.00

Total: \$ 35,000.00

Benefit Report Type:

Direct (Households)

Ancillary Activities

None

Proposed Beneficiaries	Total	Low	Mod	Low/Mod%
# Owner Households	7		7	100.00
# of Households	7		7	100.00



Proposed budgets for organizations carrying out Activity:

Responsible Organization Organization Type Proposed Budget Pine Forest Unknown \$ 35,000.00

Location Description:

Activities shall take place in the City of Pine Forest. Zip Code 77662.

Activity Description:

The City of Pine Forest will provide an acquisition program for residential dwellings affected by Hurricane Harvey. Assistance will be provided to homeowners who are located in a floodplain or reside in a repetitive flood area and who agree to relocate to outside the floodplain or a location of reduced flood risk. These activities will meet low to moderate income national objective.

Environmental Assessment: UNDERWAY **Environmental Reviews:**

None

Activity Attributes: None



Grantee Activity Number: LBAP_HMID_LMHI_20-066-036-

C242 JeffersonCounty

Activity Title: Buyout Program - Housing Incentives

Activity Type:

Housing incentives to encourage resettlement

Project Number:

0007

Projected Start Date:

02/05/2020

Project Draw Block by HUD:

Not Blocked

Activity Draw Block by HUD:

Not Blocked

Block Drawdown By Grantee:

Not Blocked

National Objective:

Low/Mod: Benefit to low- and moderate-income persons/families

Activity Status:

Under Way

Project Title:

Local Buyout/Acquisition Program

Projected End Date:

04/30/2024

Project Draw Block Date by HUD:

08/18/2024 by Denise Hall

Activity Draw Block Date by HUD:

08/18/2024 by Denise Hall

Total Budget:

Grant Number Total Budget Most Impacted and Distressed Budget

B-17-DM-48-0001 \$ 80,000.00 \$ 80,000.00 B-18-DP-48-0001 \$ 0.00 \$ 0.00

<u>Total:</u> <u>\$80,000.00</u> <u>\$80,000.00</u>

Other Funds: \$ 0.00

Total: \$80,000.00

Benefit Report Type:

Direct (Households)

Ancillary Activities

None

Proposed Beneficiaries	Total	Low	Mod	Low/Mod%
# Renter Households				0.0
# Owner Households	16		16	100.00
# of Households	16		16	100.00



# of Singlefamily Units	16
-------------------------	----

of Housing Units 16

Proposed budgets for organizations carrying out Activity:

Responsible Organization Organization Type Proposed Budget

Jefferson County Unknown \$80,000.00

Location Description:

Activities shall take place in Jefferson County. Zip Codes 77613, 77619, 77622, 77627, 77629, 77640 - 77642, 77651, 77655, 77665, 77701 - 77703, 77705 - 77709 and 77713.

Activity Description:

Jefferson County will provide a buyout program for residential dwellings affected by Hurricane Harvey. Assistance will be provided to homeowners who are located in a floodplain or reside in a repetitive flood area and who agree to relocate to outside the floodplain or a location of reduced flood risk. These activities will meet low to moderate income national objective.

Environmental Assessment: UNDERWAY

Environmental Reviews: None

Activity Attributes: None



Grantee Activity Number: LBAP_HMID_LMHI_20-066-038-C251_RoseHill

Activity Title: Acquisition Program - Housing Incentives

Activity Type:

Housing incentives to encourage resettlement

Project Number:

0007

Projected Start Date:

06/04/2020

Project Draw Block by HUD:

Not Blocked

Activity Draw Block by HUD:

Not Blocked

Block Drawdown By Grantee:

Not Blocked

National Objective:

Low/Mod: Benefit to low- and moderate-income persons/families

Activity Status:

Under Way

Project Title:

Local Buyout/Acquisition Program

Projected End Date:

02/28/2024

Project Draw Block Date by HUD:

08/18/2024 by Denise Hall

Activity Draw Block Date by HUD:

08/18/2024 by Denise Hall

Total Budget:

Grant Number Total Budget Most Impacted and Distressed Budget

B-17-DM-48-0001 \$ 275,110.56 \$ 275,110.56

B-18-DP-48-0001 \$ 0.00 \$ 0.00

<u>Total:</u> **\$ 275,110.56 \$ 275,110.56**

Other Funds: \$ 0.00

Total: \$ 275,110.56

Benefit Report Type:

Direct (Households)

Ancillary Activities

None

Proposed Beneficiaries	Total	Low	Mod	Low/Mod%
# Renter Households				0.0
# Owner Households	11		11	100.00
# of Households	11		11	100.00

Proposed Accomplishments

of Singlefamily Units

Total



of Housing Units

Proposed budgets for organizations carrying out Activity:

Rose Hill Acres, City of Local Government \$ 275,110.56

Location Description:

Activities shall take place in the City of Rose Hill Acres. Zip Codes 77567.

Activity Description:

The City of Rose Hill will provide an acquisition program for residential dwellings affected by Hurricane Harvey. Assistance will be provided to homeowners who are located in a floodplain or reside in a repetitive flood area and who agree to relocate to outside the floodplain or a location of reduced flood risk. These activities will meet low to moderate income national objective.

Environmental Assessment: UNDERWAY

Environmental Reviews: None

Activity Attributes: None



Grantee Activity Number: LBAP_HMID_LMHI_20-066-038-

C251 RoseHill RA

Activity Title: Acquisition Program - Relocation Assistance

Activity Type:

Relocation payments and assistance

Project Number:

0007

Projected Start Date:

06/05/2020

Project Draw Block by HUD:

Not Blocked

Activity Draw Block by HUD:

Not Blocked

Block Drawdown By Grantee:

Not Blocked

National Objective:

Low/Mod: Benefit to low- and moderate-income persons/families

Activity Status:

Under Way

Project Title:

Local Buyout/Acquisition Program

Projected End Date:

02/28/2024

Project Draw Block Date by HUD:

08/18/2024 by Denise Hall

Activity Draw Block Date by HUD:

08/18/2024 by Denise Hall

Total Budget:

Grant Number Total Budget Most Impacted and Distressed Budget

B-17-DM-48-0001 \$ 55,022.11 \$ 55,022.11 B-18-DP-48-0001 \$ 0.00 \$ 0.00

<u>Total:</u> **\$55,022.11 \$55,022.11**

Other Funds: \$ 0.00

Total: \$ 55,022.11

Benefit Report Type:

Direct (Households)

Ancillary Activities

None

Proposed Beneficiaries	Total	Low	Mod	Low/Mod%
# Owner Households	11		11	100.00
# of Households	11		11	100.00



Proposed budgets for organizations carrying out Activity:

Responsible Organization

Organization Type

Proposed Budget

Rose Hill Acres, City of

Local Government

\$ 55,022.11

Location Description:

Activities shall take place in the City of Rose Hill Acres. Zip Codes 77567.

Activity Description:

The City of Rose Hill will provide an acquisition program for residential dwellings affected by Hurricane Harvey. Assistance will be provided to homeowners who are located in a floodplain or reside in a repetitive flood area and who agree to relocate to outside the floodplain or a location of reduced flood risk. These activities will meet low to moderate income national objective.

Environmental Assessment: UNDERWAY

Environmental Reviews: None

Activity Attributes: None



Grantee Activity Number: LBAP_HMID_LMHI_20-066-039-C258_Orange

Activity Title: Acquisition Program - Housing Incentives

Activity Type:

Housing incentives to encourage resettlement

Project Number:

0007

Projected Start Date:

02/25/2020

Project Draw Block by HUD:

Not Blocked

Activity Draw Block by HUD:

Not Blocked

Block Drawdown By Grantee:

Not Blocked

National Objective:

Low/Mod: Benefit to low- and moderate-income persons/families

Activity Status:

Under Way

Project Title:

Local Buyout/Acquisition Program

Projected End Date:

04/30/2024

Project Draw Block Date by HUD:

08/18/2024 by Denise Hall

Activity Draw Block Date by HUD:

08/18/2024 by Denise Hall

Total Budget:

Grant Number Total Budget Most Impacted and Distressed Budget

B-17-DM-48-0001 \$ 675,188.53 \$ 675,188.53

B-18-DP-48-0001 \$ 0.00 \$ 0.00

<u>Total:</u> **\$ 675,188.53 \$ 675,188.53**

Other Funds: \$ 0.00

Total: \$ 675,188.53

Benefit Report Type:

Direct (Households)

Ancillary Activities

None

Proposed Beneficiaries	Total	Low	Mod	Low/Mod%
# Renter Households				0.0
# Owner Households	27		27	100.00
# of Households	27		27	100.00

Proposed Accomplishments
of Singlefamily Units

27



of Housing Units 27

Proposed budgets for organizations carrying out Activity:

Orange Unknown \$ 675,188.53

Location Description:

Activities shall take place in the City of Orange. Zip Codes 77630 and 77632.

Activity Description:

The City of Orange will provide an acquisition program for residential dwellings affected by Hurricane Harvey. Assistance will be provided to homeowners who are located in a floodplain or reside in a repetitive flood area and who agree to relocate to outside the floodplain or a location of reduced flood risk. These activities will meet low to moderate income national objective.

Environmental Assessment: UNDERWAY

Environmental Reviews: None

Activity Attributes: None



Grantee Activity Number: LBAP HMID LMHI 20-066-040-

C259 Dickinson

Activity Title: Buyout Program - Housing Incentives

Activity Type:

Housing incentives to encourage resettlement

Project Number:

0007

Projected Start Date:

03/11/2020

Project Draw Block by HUD:

Not Blocked

Activity Draw Block by HUD:

Not Blocked

Block Drawdown By Grantee:

Not Blocked

National Objective:

Low/Mod: Benefit to low- and moderate-income persons/families

Activity Status:

Under Way

Project Title:

Local Buyout/Acquisition Program

Projected End Date:

08/31/2024

Project Draw Block Date by HUD:

08/18/2024 by Denise Hall

Activity Draw Block Date by HUD:

08/18/2024 by Denise Hall

Total Budget:

Grant Number Total Budget Most Impacted and Distressed Budget

B-17-DM-48-0001 \$ 343,900.04 \$ 343,900.04

B-18-DP-48-0001 \$ 0.00 \$ 0.00

<u>Total:</u> **\$ 343,900.04 \$ 343,900.04**

Other Funds: \$ 0.00

Total: \$ 343,900.04

Benefit Report Type:

Direct (Households)

Ancillary Activities

None

Proposed Beneficiaries	Total	Low	Mod	Low/Mod%
# Renter Households				0.0
# Owner Households	53		53	100.00
# of Households	53		53	100.00



# of Singlefamily Units	53

of Housing Units 53

Proposed budgets for organizations carrying out Activity:

Dickinson Unknown \$343,900.04

Location Description:

Activities shall take place in the City of Dickinson. Zip Codes 77539 and 77573.

Activity Description:

The City of Dickinson will provide a buyout program for residential dwellings affected by Hurricane Harvey. Assistance will be provided to homeowners who are located in a floodplain or reside in a repetitive flood area and who agree to relocate to outside the floodplain or a location of reduced flood risk. These activities will meet low to moderate income national objective.

Environmental Assessment: COMPLETED

Environmental Reviews: None

Activity Attributes: None



Grantee Activity Number: LBAP HMID LMHI 20-066-041-

C266 HardinCounty

Activity Title: Acquisition Program - Housing Incentives

Activity Type:

Housing incentives to encourage resettlement

Project Number:

0007

Projected Start Date:

03/11/2020

Project Draw Block by HUD:

Not Blocked

Activity Draw Block by HUD:

Not Blocked

Block Drawdown By Grantee:

Not Blocked

National Objective:

Low/Mod: Benefit to low- and moderate-income persons/families

Activity Status:

Under Way

Project Title:

Local Buyout/Acquisition Program

Projected End Date:

02/28/2024

Project Draw Block Date by HUD:

08/18/2024 by Denise Hall

Activity Draw Block Date by HUD:

08/18/2024 by Denise Hall

Total Budget:

Grant Number Total Budget Most Impacted and Distressed Budget

B-17-DM-48-0001 \$ 750,000.00 \$ 750,000.00

B-18-DP-48-0001 \$ 0.00 \$ 0.00

<u>Total:</u> **\$750,000.00 \$750,000.00**

Other Funds: \$ 0.00

Total: \$ 750,000.00

Benefit Report Type:

Direct (Households)

Ancillary Activities

None

Proposed Beneficiaries	Total	Low	Mod	Low/Mod%
# Renter Households				0.0
# Owner Households	30		30	100.00
# of Households	30		30	100.00



# of Singlefamily Units	30
# of Multifamily Units	
# of Housing Units	30

Proposed budgets for organizations carrying out Activity:

Responsible OrganizationOrganization TypeProposed BudgetHardin, County ofLocal Government\$ 750,000.00

Location Description:

Activities shall take place in Hardin County. Zip Codes 77374, 77376, 77519, 77585, 77616, 77625, 77656, 77657, 77659, 77663 and 77664.

Activity Description:

Activity Attributes:

Activity Supporting Documents:

Hardin County will provide an acquisition program for residential dwellings affected by Hurricane Harvey. Assistance will be provided to homeowners who are located in a floodplain or reside in a repetitive flood area and who agree to relocate to outside the floodplain or a location of reduced flood risk. These activities will meet low to moderate income national objective.

Environmental Assessment:	UNDERWAY
Environmental Reviews:	None

None



None



Grantee Activity Number: LBAP_HMID_LMHI_20-066-043-

C300 JasperCounty

Activity Title: Buyout Program - Housing Incentives

Activity Type:

Housing incentives to encourage resettlement

Project Number:

0007

Projected Start Date:

04/13/2020

Project Draw Block by HUD:

Not Blocked

Activity Draw Block by HUD:

Not Blocked

Block Drawdown By Grantee:

Not Blocked

National Objective:

Low/Mod: Benefit to low- and moderate-income persons/families

Activity Status:

Under Way

Project Title:

Local Buyout/Acquisition Program

Projected End Date:

06/30/2024

Project Draw Block Date by HUD:

08/18/2024 by Denise Hall

Activity Draw Block Date by HUD:

08/18/2024 by Denise Hall

Total Budget:

Grant Number Total Budget Most Impacted and Distressed Budget

B-17-DM-48-0001 \$ 753,320.00 \$ 753,320.00

B-18-DP-48-0001 \$ 0.00 \$ 0.00

<u>Total:</u> **\$ 753,320.00 \$ 753,320.00**

Other Funds: \$ 0.00

Total: \$ 753,320.00

Benefit Report Type:

Direct (Households)

Ancillary Activities

None

Proposed Beneficiaries	Total	Low	Mod	Low/Mod%
# Renter Households				0.0
# Owner Households	35		35	100.00
# of Households	35		35	100.00

Proposed Accomplishments Total



of Singlefamily Units 35

of Multifamily Units

of Housing Units 35

Proposed budgets for organizations carrying out Activity:

Responsible Organization Organization Type Proposed Budget

Jasper County Local Government \$ 753,320.00

Location Description:

Activities shall take place in Jasper County. Zip Codes 75931, 77951, 77956, 77612 and 77615.

Activity Description:

Jasper County will provide a buyout program for residential dwellings affected by Hurricane Harvey. Assistance will be provided to homeowners who are located in a floodplain or reside in a repetitive flood area and who agree to relocate to outside the floodplain or a location of reduced flood risk. These activities will meet low to moderate income national objective.

Environmental Assessment: UNDERWAY

Environmental Reviews: None

Activity Attributes: None



Grantee Activity Number: LBAP HMID LMHI 20-066-044-

C314 Beaumont

Activity Title: Buyout Program - Housing Incentives

Activity Type:

Housing incentives to encourage resettlement

Project Number:

0007

Projected Start Date:

04/30/2020

Project Draw Block by HUD:

Not Blocked

Activity Draw Block by HUD:

Not Blocked

Block Drawdown By Grantee:

Not Blocked

National Objective:

Low/Mod: Benefit to low- and moderate-income persons/families

Activity Status:

Under Way

Project Title:

Local Buyout/Acquisition Program

Projected End Date:

06/30/2024

Project Draw Block Date by HUD:

08/18/2024 by Denise Hall

Activity Draw Block Date by HUD:

08/18/2024 by Denise Hall

Total Budget:

Grant Number Total Budget Most Impacted and Distressed Budget

B-17-DM-48-0001 \$ 279,000.00 \$ 279,000.00

B-18-DP-48-0001 \$ 0.00 \$ 0.00

<u>Total:</u> **\$ 279,000.00 \$ 279,000.00**

Other Funds: \$ 0.00

Total: \$ 279,000.00

Benefit Report Type:

Direct (Households)

Ancillary Activities

None

Proposed Beneficiaries	Total	Low	Mod	Low/Mod%
# Renter Households				0.0
# Owner Households	9		9	100.00
# of Households	9		9	100.00

Proposed Accomplishments Total



# of Singlefamily Units	9
# of Multifamily Units	

of Housing Units 9

Proposed budgets for organizations carrying out Activity:

Beaumont Unknown \$279,000.00

Organization Type

Proposed Budget

Location Description:

Responsible Organization

Activities shall take place in City of Beaumont. Zip Codes 77701 - 77703, 77705 - 77709 and 77713.

Activity Description:

The City of Beaumont will provide a buyout program for residential dwellings affected by Hurricane Harvey. Assistance will be provided to homeowners who are located in a floodplain or reside in a repetitive flood area and who agree to relocate to outside the floodplain or a location of reduced flood risk. These activities will meet low to moderate income national objective.

Environmental Assessment:	UNDERWAY
----------------------------------	----------

Environmental Reviews: None

Activity Attributes: None



Grantee Activity Number: LBAP HMID LMHI 20-066-048-

C526 OrangeCounty HI

Activity Title: Buyout Program - Housing Incentives

Activity Type:

Housing incentives to encourage resettlement

Project Number:

0007

Projected Start Date:

07/02/2020

Project Draw Block by HUD:

Not Blocked

Activity Draw Block by HUD:

Not Blocked

Block Drawdown By Grantee:

Not Blocked

National Objective:

Low/Mod: Benefit to low- and moderate-income persons/families

Activity Status:

Under Way

Project Title:

Local Buyout/Acquisition Program

Projected End Date:

12/31/2024

Project Draw Block Date by HUD:

08/18/2024 by Denise Hall

Activity Draw Block Date by HUD:

Total Budget:

Grant Number Total Budget Most Impacted and Distressed Budget

B-17-DM-48-0001 \$ 105,204.68 \$ 105,204.68

B-18-DP-48-0001 \$ 0.00 \$ 0.00

<u>Total:</u> **\$ 105,204.68 \$ 105,204.68**

Other Funds: \$ 0.00

Total: \$ 105,204.68

Benefit Report Type:

Direct (Households)

Ancillary Activities

None

Proposed Beneficiaries	Total	Low	Mod	Low/Mod%
# Renter Households				0.0
# Owner Households	3		3	100.00
# of Households	3		3	100.00

Proposed Accomplishments Total



# of Singlefamily Units	3
# of Multifamily Units	

Proposed budgets for organizations carrying out Activity:

Responsible Organization Organization Type Proposed Budget

3

Orange County Unknown \$ 105,204.68

Location Description:

of Housing Units

Activities shall take place in Orange County. Zip Codes 77611, 77630, 77632, 77639 and 77662.

Activity Description:

Orange County will provide a buyout program for residential dwellings affected by Hurricane Harvey. Assistance will be provided to homeowners who are located in a floodplain or reside in a repetitive flood area and who agree to relocate to outside the floodplain or a location of reduced flood risk. These activities will meet low to moderate income national objective.

Environmental Assessment: UNDERWAY

Environmental Reviews: None

Activity Attributes: None



Grantee Activity Number: LBAP_HMID_LMI_20-066-035-C237_PineForest

Activity Title: Acquisition - general

Activity Type:

Acquisition - general

Project Number:

0007

Projected Start Date:

02/14/2020

Project Draw Block by HUD:

Not Blocked

Activity Draw Block by HUD:

Not Blocked

Block Drawdown By Grantee:

Not Blocked

National Objective:

Low/Mod: Benefit to low- and moderate-income persons/families

Activity Status:

Under Way

Project Title:

Local Buyout/Acquisition Program

Projected End Date:

04/30/2023

Project Draw Block Date by HUD:

08/18/2024 by Denise Hall

Activity Draw Block Date by HUD:

08/18/2024 by Denise Hall

Total Budget:

Grant Number Total Budget Most Impacted and Distressed Budget

B-17-DM-48-0001 \$ 1,660,000.00 \$ 1,660,000.00

B-18-DP-48-0001 \$ 0.00 \$ 0.00

Total: \$ 1,660,000.00 \$ 1,660,000.00

Other Funds: \$ 0.00

Total: \$ 1,660,000.00

Benefit Report Type:

Direct (Households)

Ancillary Activities

None

Proposed BeneficiariesTotalLowModLow/Mod%# Owner Households77100.00# of Households77100.00# of Permanent Jobs Created0.0

Proposed Accomplishments Total

of Singlefamily Units



7

# of Housing Units	7
--------------------	---

Total acquisition compensation to owners

- # of Parcels acquired voluntarily
- # of Parcels acquired by admin settlement
- # of Parcels acquired by condemnation
- # of buildings (non-residential)
- # of Properties

Proposed budgets for organizations carrying out Activity:

Responsible OrganizationOrganization TypeProposed BudgetPine ForestUnknown\$ 1,660,000.00

Location Description:

Activities shall take place in the City of Pine Forest. Zip Code 77662.

Activity Description:

The City of Pine Forest will provide an acquisition program for residential dwellings affected by Hurricane Harvey. Assistance will be provided to homeowners who are located in a floodplain or reside in a repetitive flood area and who agree to relocate to outside the floodplain or a location of reduced flood risk. These activities will meet low to moderate income national objective.

Environmental Assessment: UNDERWAY

Environmental Reviews: None

Activity Attributes: None



Grantee Activity Number: LBAP_HMID_LMI_20-066-037-C245_Pearland

Activity Title: Buyout Program

Activity Type:

Acquisition - buyout of residential properties

Project Number:

0007

Projected Start Date:

03/25/2020

Project Draw Block by HUD:

Not Blocked

Activity Draw Block by HUD:

Not Blocked

Block Drawdown By Grantee:

Not Blocked

National Objective:

Low/Mod: Benefit to low- and moderate-income persons/families

Activity Status:

Under Way

Project Title:

Local Buyout/Acquisition Program

Projected End Date:

04/30/2024

Project Draw Block Date by HUD:

08/18/2024 by Denise Hall

Activity Draw Block Date by HUD:

08/18/2024 by Denise Hall

Total Budget:

Grant Number Total Budget Most Impacted and Distressed Budget

B-17-DM-48-0001 \$ 305,900.00 \$ 305,900.00

B-18-DP-48-0001 \$ 0.00 \$ 0.00

<u>Total:</u> \$305,900.00 \$305,900.00

Other Funds: \$ 0.00

Total: \$ 305,900.00

Benefit Report Type:

Direct (Households)

Ancillary Activities

None

Proposed BeneficiariesTotalLowModLow/Mod%# Owner Households66100.00# of Households66100.00

Proposed Accomplishments
of Singlefamily Units

Total

of Housing Units



6

Activity funds eligible for DREF (Ike Only)

Total acquisition compensation to owners

of Parcels acquired voluntarily

of Parcels acquired by admin settlement

of Parcels acquired by condemnation

of Properties

Proposed budgets for organizations carrying out Activity:

Responsible OrganizationOrganization TypeProposed BudgetPEARLAND, CITY OFLocal Government\$ 305,900.00

Location Description:

Activities shall take place in City of Pearland. Zip Codes 77089, 77581 and 77584.

Activity Description:

The City of Pearland will provide a buyout program for residential dwellings affected by Hurricane Harvey. Assistance will be provided to homeowners who are located in a floodplain or reside in a repetitive flood area and who agree to relocate to outside the floodplain or a location of reduced flood risk. These activities will meet low to moderate income national objective.

Environmental Assessment: UNDERWAY

Environmental Reviews: None

Activity Attributes: None



Grantee Activity Number: LBAP_HMID_LMI_20-066-038-C251_RoseHill

Activity Title: Acquisition - general

Activity Type:

Acquisition - general

Project Number:

0007

Projected Start Date:

06/05/2020

Project Draw Block by HUD:

Not Blocked

Activity Draw Block by HUD:

Not Blocked

Block Drawdown By Grantee:

Not Blocked

National Objective:

Low/Mod: Benefit to low- and moderate-income persons/families

Activity Status:

Under Way

Project Title:

Local Buyout/Acquisition Program

Projected End Date:

02/28/2024

Project Draw Block Date by HUD:

08/18/2024 by Denise Hall

Activity Draw Block Date by HUD:

08/18/2024 by Denise Hall

Total Budget:

Grant Number Total Budget Most Impacted and Distressed Budget

B-17-DM-48-0001 \$ 1,027,079.46 \$ 1,027,079.46

B-18-DP-48-0001 \$ 0.00 \$ 0.00

Total: \$ 1,027,079.46 \$ 1,027,079.46

Other Funds: \$ 0.00

Total: \$ 1,027,079.46

Benefit Report Type:

Direct (Households)

Ancillary Activities

None

Proposed BeneficiariesTotalLowModLow/Mod%# Owner Households1111100.00# of Households1111100.00

Proposed Accomplishments

of Singlefamily Units

11

of Housing Units

11



Total acquisition compensation to owners

of Parcels acquired voluntarily

of Parcels acquired by admin settlement

of Parcels acquired by condemnation

of buildings (non-residential)

of Properties

Proposed budgets for organizations carrying out Activity:

Responsible OrganizationOrganization TypeProposed BudgetRose Hill Acres, City ofLocal Government\$ 1,027,079.46

Location Description:

Activities shall take place in the City of Rose Hill Acres. Zip Codes 77567.

Activity Description:

The City of Rose Hill will provide an acquisition program for residential dwellings affected by Hurricane Harvey. Assistance will be provided to homeowners who are located in a floodplain or reside in a repetitive flood area and who agree to relocate to outside the floodplain or a location of reduced flood risk. These activities will meet low to moderate income national objective.

Environmental Assessment: UNDERWAY

Environmental Reviews: None

Activity Attributes: None



Grantee Activity Number: LBAP_HMID_LMI_20-066-040-C259_Dickinson

Activity Title: Acquisition - general

Activity Type:

Acquisition - general

Project Number:

0007

Projected Start Date:

03/11/2020

Project Draw Block by HUD:

Not Blocked

Activity Draw Block by HUD:

Not Blocked

Block Drawdown By Grantee:

Not Blocked

National Objective:

Low/Mod: Benefit to low- and moderate-income persons/families

Activity Status:

Under Way

Project Title:

Local Buyout/Acquisition Program

Projected End Date:

08/31/2024

Project Draw Block Date by HUD:

08/18/2024 by Denise Hall

Activity Draw Block Date by HUD:

08/18/2024 by Denise Hall

Total Budget:

Grant Number Total Budget Most Impacted and Distressed Budget

B-17-DM-48-0001 \$ 4,072,500.00 \$ 4,072,500.00

B-18-DP-48-0001 \$ 0.00 \$ 0.00

Total: \$4,072,500.00 \$4,072,500.00

Other Funds: \$ 0.00

Total: \$ 4,072,500.00

Benefit Report Type:

Direct (Households)

Ancillary Activities

None

 Proposed Beneficiaries
 Total
 Low
 Mod
 Low/Mod%

 # Owner Households
 50
 35
 70.00

 # of Households
 50
 35
 70.00

Proposed Accomplishments

of Singlefamily Units

of Housing Units

50



Total acquisition compensation to owners
of Parcels acquired voluntarily
of Parcels acquired by admin settlement
of Parcels acquired by condemnation
of buildings (non-residential)
of Properties

Proposed budgets for organizations carrying out Activity:

Responsible OrganizationOrganization TypeProposed BudgetDickinsonUnknown\$ 4,072,500.00

Location Description:

Activities shall take place in the City of Dickinson. Zip Codes 77539 and 77573.

None

Activity Description:

Environmental Reviews:

The City of Dickinson will provide an acquisition program for residential dwellings affected by Hurricane Harvey. Assistance will be provided to homeowners who are located in a floodplain or reside in a repetitive flood area and who agree to relocate to outside the floodplain or a location of reduced flood risk. These activities will meet low to moderate income national objective.

Environmental Assessment: COMPLETED

Activity Attributes: None



Grantee Activity Number: LBAP_HMID_LMI_20-066-041-

C266_HardinCounty

Activity Title: Acquisition - general

Activity Type:

Acquisition - general

Project Number:

0007

Projected Start Date:

03/11/2020

Project Draw Block by HUD:

Not Blocked

Activity Draw Block by HUD:

Not Blocked

Block Drawdown By Grantee:

Not Blocked

National Objective:

Low/Mod: Benefit to low- and moderate-income persons/families

Activity Status:

Under Way

Project Title:

Local Buyout/Acquisition Program

Projected End Date:

02/28/2024

Project Draw Block Date by HUD:

08/18/2024 by Denise Hall

Activity Draw Block Date by HUD:

08/18/2024 by Denise Hall

Total Budget:

Grant Number Total Budget Most Impacted and Distressed Budget

B-17-DM-48-0001 \$ 2,188,238.56 \$ 2,188,238.56

B-18-DP-48-0001 \$ 0.00 \$ 0.00

<u>Total:</u> **\$ 2,188,238.56 \$ 2,188,238.56**

Other Funds: \$ 0.00

Total: \$ 2,188,238.56

Benefit Report Type:

Direct (Households)

Ancillary Activities

None

 Proposed Beneficiaries
 Total
 Low
 Mod
 Low/Mod%

 # Owner Households
 30
 30
 100.00

 # of Households
 30
 30
 100.00

Proposed Accomplishments
of Singlefamily Units

30



of Housing Units 30

Total acquisition compensation to owners

- # of Parcels acquired voluntarily
- # of Parcels acquired by admin settlement
- # of Parcels acquired by condemnation
- # of buildings (non-residential)
- # of Properties

Proposed budgets for organizations carrying out Activity:

Hardin, County of Local Government \$ 2,188,238.56

Location Description:

Activities shall take place in Hardin County. Zip Codes 77374, 77376, 77519, 77585, 77616, 77625, 77656, 77657, 77659, 77663 and 77664.

Activity Description:

Hardin County will provide an acquisition program for residential dwellings affected by Hurricane Harvey. Assistance will be provided to homeowners who are located in a floodplain or reside in a repetitive flood area and who agree to relocate to outside the floodplain or a location of reduced flood risk. These activities will meet low to moderate income national objective.

Environmental Assessment: UNDERWAY

Environmental Reviews: None

Activity Attributes: None



Grantee Activity Number: LBAP_HMID_UN_20-066-001-

B956 MontgomeryCounty

Activity Title: Buyout Program

Activity Type:

Acquisition - buyout of residential properties

Project Number:

0007

Projected Start Date:

11/25/2019

Project Draw Block by HUD:

Not Blocked

Activity Draw Block by HUD:

Not Blocked

Block Drawdown By Grantee:

Not Blocked

National Objective:

Urgent Need: A community development need having a particular urgency because existing conditions pose a serious and immediate

threat to the health and welfare of the community

Activity Status:

Under Way

Project Title:

Local Buyout/Acquisition Program

Projected End Date:

11/30/2025

Project Draw Block Date by HUD:

08/18/2024 by Denise Hall

Activity Draw Block Date by HUD:

08/18/2024 by Denise Hall

Total Budget:

Grant Number Total Budget Most Impacted and Distressed Budget

B-17-DM-48-0001 \$ 3,203,971.10 \$ 3,203,971.10

B-18-DP-48-0001 \$ 0.00 \$ 0.00

Total: \$ 3,203,971.10 \$ 3,203,971.10

Other Funds: \$ 0.00

Total: \$ 3,203,971.10

Benefit Report Type:

Direct (Households)

Ancillary Activities

Proposed Beneficiaries	Total	Low	Mod	Low/Mod%
# Renter Households				0.0
# Owner Households	14			0.00
# of Households	14			0.00



Proposed Accomplishments

of Singlefamily Units

14

of Multifamily Units

of Housing Units 14

Activity funds eligible for DREF (Ike Only)

Total acquisition compensation to owners

of Parcels acquired voluntarily

of Parcels acquired by admin settlement

of Parcels acquired by condemnation

of Properties

Proposed budgets for organizations carrying out Activity:

Responsible OrganizationOrganization TypeProposed BudgetMontgomeryUnknown\$ 0.00

Montgomery County Local Government \$ 3,203,971.10

Location Description:

Activities shall take place in Montgomery County. Zip Codes 77301 - 77306, 77316, 77318, 77328, 77333, 77339, 77535 - 77538, 77365, 77372, 77378, 77380 - 77382, 77384 - 77386, 77387 and 77447.

Activity Description:

Montgomery County will provide a buyout program for residential dwellings affected by Hurricane Harvey. Assistance will be provided to homeowners who are located in a floodplain or reside in a repetitive flood area and who agree to relocate to outside the floodplain or a location of reduced flood risk. These activities will meet the urgent need national objective.

Environmental Assessment: UNDERWAY

Environmental Reviews: None

Activity Attributes: None



Grantee Activity Number: LBAP_HMID_UN_20-066-001-

B956 Montgomery County DPA

Activity Title: Homeownership Assistance

Activity Type:

Homeownership Assistance (with waiver only)

Project Number:

0007

Projected Start Date:

11/24/2019

Project Draw Block by HUD:

Not Blocked

Activity Draw Block by HUD:

Not Blocked

Block Drawdown By Grantee:

Not Blocked

National Objective:

Urgent Need: A community development need having a particular urgency because existing conditions pose a serious and immediate

threat to the health and welfare of the community

Activity Status:

Under Way

Project Title:

Local Buyout/Acquisition Program

Projected End Date:

11/30/2025

Project Draw Block Date by HUD:

08/18/2024 by Denise Hall

Activity Draw Block Date by HUD:

Total Budget:

Grant Number Total Budget Most Impacted and Distressed Budget

B-17-DM-48-0001 \$ 324,133.54 \$ 324,133.54

B-18-DP-48-0001 \$ 0.00 \$ 0.00

<u>Total:</u> \$ 324,133.54 \$ 324,133.54

Other Funds: \$ 0.00

Total: \$ 324,133.54

Benefit Report Type:

Direct (Households)

Ancillary Activities

None

Proposed BeneficiariesTotalLowModLow/Mod%# Owner Households180.00

of Households 18 0.00

Proposed Accomplishments Total



# of Singlefamily Units	18
-------------------------	----

of Multifamily Units

of Housing Units 18

Proposed budgets for organizations carrying out Activity:

Responsible Organization Organization Type Proposed Budget

Montgomery County Local Government \$ 324,133.54

Location Description:

Activities shall take place in Montgomery County, specifically throughout the City of Patton Village. Zip Codes 77301 - 77306, 77316, 77318, 77328, 77333, 77339, 77535 - 77538, 77362, 77365, 77372, 77378, 77380 - 77382, 77384 - 77386, 77387 and 77447.

Activity Description:

Montgomery County will provide a buyout program for residential dwellings affected by Hurricane Harvey. Assistance will be provided to homeowners who are located in a floodplain or reside in a repetitive flood area and who agree to relocate to outside the floodplain or a location of reduced flood risk. Once these households have completed the acquisition process the land will be used as a water retention area for future flooding benefitting the City of Patton Village. These activities will meet low to moderate income national objective.

Environmental Assessment:	UNDERWAY	

Environmental Reviews: None

Activity Attributes: None



Grantee Activity Number: LBAP_HMID_UN_20-066-001-

B956_MontgomeryCounty_HI

Activity Title: Housing Incentives

Activity Type:

Housing incentives to encourage resettlement

Project Number:

0007

Projected Start Date:

11/24/2019

Project Draw Block by HUD:

Not Blocked

Activity Draw Block by HUD:

Not Blocked

Block Drawdown By Grantee:

Not Blocked

National Objective:

Urgent Need: A community development need having a particular urgency because existing conditions pose a serious and immediate

threat to the health and welfare of the community

Activity Status:

Under Way

Project Title:

Local Buyout/Acquisition Program

Projected End Date:

11/30/2025

Project Draw Block Date by HUD:

08/18/2024 by Denise Hall

Activity Draw Block Date by HUD:

Total Budget:

Grant Number Total Budget Most Impacted and Distressed Budget

B-17-DM-48-0001 \$ 766,583.32 \$ 766,583.32

B-18-DP-48-0001 \$ 0.00 \$ 0.00

<u>Total:</u> **\$ 766,583.32 \$ 766,583.32**

Other Funds: \$ 0.00

Total: \$ 766,583.32

Benefit Report Type:

Direct (Households)

Ancillary Activities

Proposed Beneficiaries	Total	Low	Mod	Low/Mod%
# Renter Households				0.0
# Owner Households	18			0.00
# of Households	18			0.00



Proposed Accomplishments Total # of Singlefamily Units 18 # of Multifamily Units # of Housing Units 18

Proposed budgets for organizations carrying out Activity:

Responsible Organization Organization Type Proposed Budget Montgomery County Local Government \$ 766,583.32

Location Description:

Activities shall take place in Montgomery County, specifically throughout the City of Patton Village. Zip Codes 77301 - 77306, 77316, 77318, 77328, 77333, 77339, 77535 - 77538, 77362, 77365, 77372, 77378, 77380 - 77382, 77384 - 77386, 77387 and 77447.

Activity Description:

Montgomery County will provide a buyout program for residential dwellings affected by Hurricane Harvey. Assistance will be provided to homeowners who are located in a floodplain or reside in a repetitive flood area and who agree to relocate to outside

•	flooding benefitting the City of Patton Village. These activities will meet low to moderate
Environmental Assessment:	UNDERWAY
Environmental Reviews:	None

Activity Attributes: None



Grantee Activity Number: LBAP_HMID_UN_20-066-001-

B956 MontgomeryCounty RA

Activity Title: Buyout Program - Relocation Assistance

Activity Type:

Relocation payments and assistance

Project Number:

0007

Projected Start Date:

11/25/2019

Project Draw Block by HUD:

Not Blocked

Activity Draw Block by HUD:

Not Blocked

Block Drawdown By Grantee:

Not Blocked

National Objective:

Urgent Need: A community development need having a particular urgency because existing conditions pose a serious and immediate

threat to the health and welfare of the community

Activity Status:

Under Way

Project Title:

Local Buyout/Acquisition Program

Projected End Date:

11/30/2025

Project Draw Block Date by HUD:

08/18/2024 by Denise Hall

Activity Draw Block Date by HUD:

08/18/2024 by Denise Hall

Total Budget:

Grant Number Total Budget Most Impacted and Distressed Budget

B-17-DM-48-0001 \$ 179,866.46 \$ 179,866.46

B-18-DP-48-0001 \$ 0.00 \$ 0.00

<u>Total:</u> **\$ 179,866.46 \$ 179,866.46**

Other Funds: \$ 0.00

Total: \$ 179,866.46

Benefit Report Type:

Direct (Households)

Ancillary Activities

Proposed Beneficiaries	Total	Low	Mod	Low/Mod%
# Renter Households				0.0
# Owner Households	18			0.00
# of Households	18			0.00



Proposed Accomplishments

Activity funds eligible for DREF (Ike Only)

of Non-business Organizations benefitting

of Businesses

Proposed budgets for organizations carrying out Activity:

Total

Montgomery Unknown \$ 0.00

Montgomery County Local Government \$ 179,866.46

Location Description:

Activities shall take place in Montgomery County. Zip Codes 77301 - 77306, 77316, 77318, 77328, 77333, 77339, 77535 - 77538, 77362, 77365, 77372, 77378, 77380 - 77382, 77384 - 77386, 77387 and 77447.

Activity Description:

Montgomery County will provide a buyout program for residential dwellings affected by Hurricane Harvey. Assistance will be provided to homeowners who are located in a floodplain or reside in a repetitive flood area and who agree to relocate to outside the floodplain or a location of reduced flood risk. These activities will meet the urgent need national objective.

Environmental Assessment: UNDERWAY

Environmental Reviews: None

Activity Attributes: None



Grantee Activity Number: LBAP_HMID_UN_20-066-004-

C033 VictoriaCounty

Activity Title: Buyout Program

Activity Type:

Acquisition - buyout of residential properties

Project Number:

0007

Projected Start Date:

12/02/2019

Project Draw Block by HUD:

Not Blocked

Activity Draw Block by HUD:

Not Blocked

Block Drawdown By Grantee:

Not Blocked

National Objective:

Urgent Need: A community development need having a particular urgency because existing conditions pose a serious and immediate

threat to the health and welfare of the community

Activity Status:

Under Way

Project Title:

Local Buyout/Acquisition Program

Projected End Date:

12/31/2023

Project Draw Block Date by HUD:

08/18/2024 by Denise Hall

Activity Draw Block Date by HUD:

08/18/2024 by Denise Hall

Total Budget:

Grant Number Total Budget Most Impacted and Distressed Budget

B-17-DM-48-0001 \$ 613,855.05 \$ 613,855.05

B-18-DP-48-0001 \$ 0.00 \$ 0.00

<u>Total:</u> **\$ 613,855.05 \$ 613,855.05**

Other Funds: \$ 0.00

Total: \$ 613,855.05

Benefit Report Type:

Direct (Households)

Ancillary Activities

Proposed Beneficiaries	Total	Low	Mod	Low/Mod%
# Renter Households				0.0
# Owner Households	9			0.00
# of Households	9			0.00



Proposed Accomplishments Total # of Singlefamily Units 9 # of Multifamily Units # of Housing Units 9 Activity funds eligible for DREF (Ike Only) Total acquisition compensation to owners # of Parcels acquired voluntarily # of Parcels acquired by admin settlement # of Parcels acquired by condemnation # of Properties Proposed budgets for organizations carrying out Activity: **Responsible Organization Organization Type**

Proposed Budget Victoria County Unknown \$613,855.05

Location Description:

Activities shall take place in Victoria County. Zip Codes 77901 - 77905, 77951, 77968, 77973, 77974, 77976, 77977, 77988 and 77995.

Activity Description:

Environmental Reviews:

Activity Attributes:

Victoria County will provide a buyout program for residential dwellings affected by Hurricane Harvey. Assistance will be provided to homeowners who are located in a floodplain or reside in a repetitive flood area and who agree to relocate to outside the floodplain or a location of reduced flood risk. These activities will meet the urgent need national objective.

Environmental Assessment: UNDERWAY

Activity Supporting Documents: None

None



Grantee Activity Number: LBAP_HMID_UN_20-066-004-

C033 VictoriaCounty HI

Activity Title: Buyout Program - Housing Incentives

Activity Type:

Housing incentives to encourage resettlement

Project Number:

0007

Projected Start Date:

12/02/2019

Project Draw Block by HUD:

Not Blocked

Activity Draw Block by HUD:

Not Blocked

Block Drawdown By Grantee:

Not Blocked

National Objective:

Urgent Need: A community development need having a particular urgency because existing conditions pose a serious and immediate

threat to the health and welfare of the community

Activity Status:

Under Way

Project Title:

Local Buyout/Acquisition Program

Projected End Date:

12/31/2023

Project Draw Block Date by HUD:

08/18/2024 by Denise Hall

Activity Draw Block Date by HUD:

08/18/2024 by Denise Hall

Total Budget:

Grant Number Total Budget Most Impacted and Distressed Budget

B-17-DM-48-0001 \$ 132,070.42 \$ 132,070.42

B-18-DP-48-0001 \$ 0.00 \$ 0.00

<u>Total:</u> **\$ 132,070.42 \$ 132,070.42**

Other Funds: \$ 0.00

Total: \$ 132,070.42

Benefit Report Type:

Direct (Households)

Ancillary Activities

Proposed Beneficiaries	Total	Low	Mod	Low/Mod%
# Renter Households				0.0
# Owner Households	9			0.00
# of Households	9			0.00



Proposed Accomplishments

of Singlefamily Units

of Multifamily Units

of Housing Units

9

Proposed budgets for organizations carrying out Activity:

Responsible OrganizationOrganization TypeProposed BudgetVictoria CountyUnknown\$ 132,070.42

Location Description:

Activities shall take place in Victoria County. Zip Codes 77901 - 77905, 77951, 77968, 77973, 77974, 77976, 77977, 77988 and 77995.

Activity Description:

Environmental Reviews:

Victoria County will provide a buyout program for residential dwellings affected by Hurricane Harvey. Assistance will be provided to homeowners who are located in a floodplain or reside in a repetitive flood area and who agree to relocate to outside the floodplain or a location of reduced flood risk. These activities will meet the urgent need national objective.

Environmental Assessment: UNDERWAY

Activity Attributes: None

Activity Supporting Documents: None



Grantee Activity Number: LBAP_HMID_UN_20-066-005-C034_Wharton

Activity Title: Buyout Program

Activity Type:

Acquisition - buyout of residential properties

Project Number:

0007

Projected Start Date:

11/22/2019

Project Draw Block by HUD:

Not Blocked

Activity Draw Block by HUD:

Not Blocked

Block Drawdown By Grantee:

Not Blocked

National Objective:

Urgent Need: A community development need having a particular urgency because existing conditions pose a serious and immediate

threat to the health and welfare of the community

Activity Status:

Under Way

Project Title:

Local Buyout/Acquisition Program

Projected End Date:

12/31/2023

Project Draw Block Date by HUD:

08/18/2024 by Denise Hall

Activity Draw Block Date by HUD:

08/18/2024 by Denise Hall

Total Budget:

Grant Number Total Budget Most Impacted and Distressed Budget

B-17-DM-48-0001 \$ 500,135.00 \$ 500,135.00

B-18-DP-48-0001 \$ 0.00 \$ 0.00

<u>Total:</u> **\$500,135.00 \$500,135.00**

Other Funds: \$ 0.00

Total: \$ 500,135.00

Benefit Report Type:

Direct (Households)

Ancillary Activities

None

Proposed Beneficiaries	Total	Low	Mod	Low/Mod%
# Renter Households				0.0
# Owner Households	6			0.00
# of Households	6			0.00

Proposed Accomplishments Total



# of Singlefamily Units	6
-------------------------	---

of Multifamily Units

of Housing Units 6

Activity funds eligible for DREF (Ike Only)

Total acquisition compensation to owners

of Parcels acquired voluntarily

of Parcels acquired by admin settlement

of Parcels acquired by condemnation

of Properties

Proposed budgets for organizations carrying out Activity:

Responsible Organization

Organization Type

Understand

Understan

Location Description:

Activities shall take place in the City of Wharton. Zip Code 77488.

Activity Description:

The City of Wharton will provide a buyout program for residential dwellings affected by Hurricane Harvey. Assistance will be provided to homeowners who are located in a floodplain or reside in a repetitive flood area and who agree to relocate to outside the floodplain or a location of reduced flood risk. These activities will meet the urgent need national objective.

Environmental	Assessment:	UNDERWAY

Environmental Reviews: None

Activity Attributes: None



Grantee Activity Number: LBAP HMID UN 20-066-006-

C038 FortBendCounty

Activity Title: Buyout Program

Activity Type:

Acquisition - buyout of residential properties

Project Number:

0007

Projected Start Date:

11/06/2019

Project Draw Block by HUD:

Not Blocked

Activity Draw Block by HUD:

Not Blocked

Block Drawdown By Grantee:

Not Blocked

National Objective:

Urgent Need: A community development need having a particular urgency because existing conditions pose a serious and immediate threat to the health and welfare of the community

Activity Status:

Under Way

Project Title:

Local Buyout/Acquisition Program

Projected End Date:

10/31/2024

Project Draw Block Date by HUD:

08/18/2024 by Denise Hall

Activity Draw Block Date by HUD:

08/18/2024 by Denise Hall

Total Budget:

Grant Number Total Budget Most Impacted and Distressed Budget

B-17-DM-48-0001 \$ 2,675,575.00 \$ 2,675,575.00

B-18-DP-48-0001 \$ 0.00 \$ 0.00

\$ 2,675,575.00 \$ 2,675,575.00 Total:

Other Funds: \$ 0.00

Total: \$ 2,675,575.00

Benefit Report Type:

Direct (Households)

Ancillary Activities

Proposed Beneficiaries	Total	Low	Mod	Low/Mod%
# Renter Households				0.0
# Owner Households	3			0.00
# of Households	3			0.00



Proposed Accomplishments Total # of Singlefamily Units 3 # of Multifamily Units # of Housing Units 3 Activity funds eligible for DREF (Ike Only) Total acquisition compensation to owners # of Parcels acquired voluntarily # of Parcels acquired by admin settlement # of Parcels acquired by condemnation # of Properties Proposed budgets for organizations carrying out Activity: **Responsible Organization Organization Type Proposed Budget** Fort Bend County Local Government \$ 2,675,575.00 **Location Description:** Activities shall take place in Fort Bend County. **Activity Description:** Fort Bend County will provide a Buyout program for three(3) residential dwellings affected by Hurricane Harvey. Assistance will be provided to homeowners who are located in a flood plain or reside in a repetitive flood area and who agree to relocate to outside the flood plain or a location of reduced flood risk. These activities will meet the urgent need national objective.

Environmental Assessment: UNDERWAY

Environmental Reviews: None

Activity Attributes: None



Grantee Activity Number: LBAP_HMID_UN_20-066-006-

C038_FortBendCounty_DPA

Activity Title: Buyout Program - Down-Payment Assistance

Activity Type:

Homeownership Assistance (with waiver only)

Project Number:

0007

Projected Start Date:

11/06/2019

Project Draw Block by HUD:

Not Blocked

Activity Draw Block by HUD:

Not Blocked

Block Drawdown By Grantee:

Not Blocked

National Objective:

Urgent Need: A community development need having a particular urgency because existing conditions pose a serious and immediate

threat to the health and welfare of the community

Activity Status:

Under Way

Project Title:

Local Buyout/Acquisition Program

Projected End Date:

10/31/2024

Project Draw Block Date by HUD:

08/18/2024 by Denise Hall

Activity Draw Block Date by HUD:

08/18/2024 by Denise Hall

Total Budget:

Grant Number Total Budget Most Impacted and Distressed Budget

B-17-DM-48-0001 \$ 200,000.00 \$ 200,000.00

B-18-DP-48-0001 \$ 0.00 \$ 0.00

<u>Total:</u> **\$ 200,000.00 \$ 200,000.00**

Other Funds: \$ 0.00

Total: \$ 200,000.00

Benefit Report Type:

Direct (Households)

Ancillary Activities

None

Proposed BeneficiariesTotalLowModLow/Mod%# Owner Households30.00# of Households30.00

Proposed Accomplishments Total



# of Singlefamily Units	3
# of Multifamily Units	

of Housing Units 3

Proposed budgets for organizations carrying out Activity:

Fort Bend County Local Government \$ 200,000.00

Location Description:

Responsible Organization

Activities shall take place in Fort Bend County.

Activity Description:

Fort Bend County will provide a Buyout program for three(3) residential dwellings affected by Hurricane Harvey. Assistance will be provided to homeowners who are located in a flood plain or reside in a repetitive flood area and who agree to relocate to outside the flood plain or a location of reduced flood risk. These activities will meet the urgent need national objective.

Environmental Assessment: UNDERWAY

Environmental Reviews: None

Activity Attributes: None

Activity Supporting Documents: None



Proposed Budget

Organization Type

Grantee Activity Number: LBAP_HMID_UN_20-066-006-

C038 FortBendCounty HI

Activity Title: Buyout Program - Housing Incentives

Activity Type:

Housing incentives to encourage resettlement

Project Number:

0007

Projected Start Date:

11/06/2019

Project Draw Block by HUD:

Not Blocked

Activity Draw Block by HUD:

Not Blocked

Block Drawdown By Grantee:

Not Blocked

National Objective:

Urgent Need: A community development need having a particular urgency because existing conditions pose a serious and immediate

threat to the health and welfare of the community

Activity Status:

Under Way

Project Title:

Local Buyout/Acquisition Program

Projected End Date:

10/31/2024

Project Draw Block Date by HUD:

08/18/2024 by Denise Hall

Activity Draw Block Date by HUD:

08/18/2024 by Denise Hall

Total Budget:

Grant Number Total Budget Most Impacted and Distressed Budget

B-17-DM-48-0001 \$ 140,000.00 \$ 140,000.00

B-18-DP-48-0001 \$ 0.00 \$ 0.00

<u>Total:</u> **\$ 140,000.00 \$ 140,000.00**

Other Funds: \$ 0.00

Total: \$ 140,000.00

Benefit Report Type:

Direct (Households)

Ancillary Activities

Proposed Beneficiaries	Total	Low	Mod	Low/Mod%
# Renter Households				0.0
# Owner Households	3			0.00
# of Households	3			0.00



Proposed Accomplishments

of Singlefamily Units

of Multifamily Units

of Housing Units

3

Proposed budgets for organizations carrying out Activity:

Responsible OrganizationOrganization TypeProposed BudgetFort Bend CountyLocal Government\$ 140,000.00

Location Description:

Activities shall take place in Fort Bend County.

Activity Description:

Fort Bend County will provide a Buyout program for three(3) residential dwellings affected by Hurricane Harvey. Assistance will be provided to homeowners who are located in a flood plain or reside in a repetitive flood area and who agree to relocate to outside the flood plain or a location of reduced flood risk. These activities will meet the urgent need national objective.

Environmental Assessment: UNDERWAY

Environmental Reviews: None

Activity Attributes: None



Grantee Activity Number: LBAP_HMID_UN_20-066-006-

C038 FortBendCounty RA

Activity Title: Buyout Program - Relocation Assistance

Activity Type:

Relocation payments and assistance

Project Number:

0007

Projected Start Date:

11/06/2019

Project Draw Block by HUD:

Not Blocked

Activity Draw Block by HUD:

Not Blocked

Block Drawdown By Grantee:

Not Blocked

National Objective:

Urgent Need: A community development need having a particular urgency because existing conditions pose a serious and immediate

threat to the health and welfare of the community

Activity Status:

Under Way

Project Title:

Local Buyout/Acquisition Program

Projected End Date:

10/31/2024

Project Draw Block Date by HUD:

08/18/2024 by Denise Hall

Activity Draw Block Date by HUD:

08/18/2024 by Denise Hall

Total Budget:

Grant Number Total Budget Most Impacted and Distressed Budget

B-17-DM-48-0001 \$ 140,000.00 \$ 140,000.00

B-18-DP-48-0001 \$ 0.00 \$ 0.00

<u>Total:</u> **\$ 140,000.00 \$ 140,000.00**

Other Funds: \$ 0.00

Total: \$ 140,000.00

Benefit Report Type:

Direct (Households)

Ancillary Activities

Proposed Beneficiaries	Total	Low	Mod	Low/Mod%
# Renter Households				0.0
# Owner Households	3			0.00
# of Households	3			0.00



Proposed budgets for organizations carrying out Activity:

Responsible OrganizationOrganization TypeProposed BudgetFort Bend CountyLocal Government\$ 140,000.00

Location Description:

Activities shall take place in Fort Bend County.

Activity Description:

Fort Bend County will provide a Buyout program for three(3) residential dwellings affected by Hurricane Harvey. Assistance will be provided to homeowners who are located in a flood plain or reside in a repetitive flood area and who agree to relocate to outside the flood plain or a location of reduced flood risk. These activities will meet the urgent need national objective.

Environmental Assessment: UNDERWAY

Environmental Reviews: None

Activity Attributes: None



Grantee Activity Number: LBAP_HMID_UN_20-066-007-C041_Victoria

Activity Title: Buyout Program

Activity Type:

Acquisition - buyout of residential properties

Project Number:

0007

Projected Start Date:

11/08/2019

Project Draw Block by HUD:

Not Blocked

Activity Draw Block by HUD:

Not Blocked

Block Drawdown By Grantee:

Not Blocked

National Objective:

Urgent Need: A community development need having a particular urgency because existing conditions pose a serious and immediate

threat to the health and welfare of the community

Activity Status:

Under Way

Project Title:

Local Buyout/Acquisition Program

Projected End Date:

10/31/2023

Project Draw Block Date by HUD:

08/18/2024 by Denise Hall

Activity Draw Block Date by HUD:

08/18/2024 by Denise Hall

Total Budget:

Grant Number Total Budget Most Impacted and Distressed Budget

B-17-DM-48-0001 \$ 594,785.95 \$ 594,785.95

B-18-DP-48-0001 \$ 0.00 \$ 0.00

<u>Total:</u> **\$ 594,785.95 \$ 594,785.95**

Other Funds: \$ 0.00

Total: \$ 594,785.95

Benefit Report Type:

Direct (Households)

Ancillary Activities

None

Proposed Beneficiaries	Total	Low	Mod	Low/Mod%
# Renter Households				0.0
# Owner Households	8			0.00
# of Households	8			0.00

Proposed Accomplishments Total



# of Singlefamily Units	8
-------------------------	---

of Multifamily Units

of Housing Units 8

Activity funds eligible for DREF (Ike Only)

Total acquisition compensation to owners

of Parcels acquired voluntarily

of Parcels acquired by admin settlement

of Parcels acquired by condemnation

of Properties

Proposed budgets for organizations carrying out Activity:

Responsible OrganizationOrganization TypeProposed BudgetVictoria, City of (INC)Local Government\$ 594,785.95

Location Description:

Activities shall take place in the City of Victoria. Zip Codes 77901 - 77905.

Activity Description:

The City of Victoria will provide a buyout program for residential dwellings affected by Hurricane Harvey. Assistance will be provided to homeowners who are located in a floodplain or reside in a repetitive flood area and who agree to relocate to outside the floodplain or a location of reduced flood risk. These activities will meet the urgent need national objective.

Environmental Assess	sment: COMPLETED
-----------------------------	------------------

Environmental Reviews: None

Activity Attributes: None



Grantee Activity Number: LBAP_HMID_UN_20-066-007-C041_Victoria_HI

Activity Title: Buyout Program - Housing Incentives

Activity Type:

Housing incentives to encourage resettlement

Project Number:

0007

Projected Start Date:

11/08/2019

Project Draw Block by HUD:

Not Blocked

Activity Draw Block by HUD:

Not Blocked

Block Drawdown By Grantee:

Not Blocked

National Objective:

Urgent Need: A community development need having a particular urgency because existing conditions pose a serious and immediate

threat to the health and welfare of the community

Activity Status:

Under Way

Project Title:

Local Buyout/Acquisition Program

Projected End Date:

10/31/2023

Project Draw Block Date by HUD:

08/18/2024 by Denise Hall

Activity Draw Block Date by HUD:

08/18/2024 by Denise Hall

Total Budget:

Grant Number Total Budget Most Impacted and Distressed Budget

B-17-DM-48-0001 \$ 131,606.23 \$ 131,606.23

B-18-DP-48-0001 \$ 0.00 \$ 0.00

<u>Total:</u> **\$ 131,606.23 \$ 131,606.23**

Other Funds: \$ 0.00

Total: \$ 131,606.23

Benefit Report Type:

Direct (Households)

Ancillary Activities

None

Proposed Beneficiaries	Total	Low	Mod	Low/Mod%
# Renter Households				0.0
# Owner Households	8			0.00
# of Households	8			0.00

Proposed Accomplishments Total



# of Singlefamily Units	8
# of Multifamily Units	

of Housing Units 8

Proposed budgets for organizations carrying out Activity:

Victoria, City of (INC) Local Government \$131,606.23

Location Description:

Activities shall take place in the City of Victoria. Zip Codes 77901 - 77905.

Activity Description:

The City of Victoria will provide a buyout program for residential dwellings affected by Hurricane Harvey. Assistance will be provided to homeowners who are located in a floodplain or reside in a repetitive flood area and who agree to relocate to outside the floodplain or a location of reduced flood risk. These activities will meet the urgent need national objective.

Environmental Assessment: COMPLETED

Environmental Reviews: None

Activity Attributes: None



Grantee Activity Number: LBAP_HMID_UN_20-066-008-C043_TexasCity

Activity Title: Buyout Program

Activity Type:

Acquisition - buyout of residential properties

Project Number:

0007

Projected Start Date:

11/13/2019

Project Draw Block by HUD:

Not Blocked

Activity Draw Block by HUD:

Not Blocked

Block Drawdown By Grantee:

Not Blocked

National Objective:

Urgent Need: A community development need having a particular urgency because existing conditions pose a serious and immediate

threat to the health and welfare of the community

Activity Status:

Under Way

Project Title:

Local Buyout/Acquisition Program

Projected End Date:

10/31/2024

Project Draw Block Date by HUD:

08/18/2024 by Denise Hall

Activity Draw Block Date by HUD:

08/18/2024 by Denise Hall

Total Budget:

Grant Number Total Budget Most Impacted and Distressed Budget

B-17-DM-48-0001 \$ 625,397.17 \$ 625,397.17

B-18-DP-48-0001 \$ 0.00 \$ 0.00

<u>Total:</u> **\$ 625,397.17 \$ 625,397.17**

Other Funds: \$ 0.00

Total: \$ 625,397.17

Benefit Report Type:

Direct (Households)

Ancillary Activities

None

Proposed Beneficiaries	Total	Low	Mod	Low/Mod%
# Renter Households				0.0
# Owner Households	2			0.00
# of Households	2			0.00

Proposed Accomplishments Total



# of Singlefamily Units	2
-------------------------	---

of Multifamily Units

of Housing Units 2

Activity funds eligible for DREF (Ike Only)

Total acquisition compensation to owners

of Parcels acquired voluntarily

of Parcels acquired by admin settlement

of Parcels acquired by condemnation

of Properties

Proposed budgets for organizations carrying out Activity:

Responsible OrganizationOrganization TypeProposed BudgetTexas CityUnknown\$ 625,397.17

Location Description:

Activities shall take place in the City of Texas City. Zip Codes 77539,77568,77590 - 77592 and 77951.

Activity Description:

The City of Texas City will provide a buyout program for residential dwellings affected by Hurricane Harvey. Assistance will be provided to homeowners who are located in a floodplain or reside in a repetitive flood area and who agree to relocate to outside the floodplain or a location of reduced flood risk. These activities will meet the urgent need national objective.

Environmental	Assessment:	UNDERWAY

Environmental Reviews: None

Activity Attributes: None



Grantee Activity Number: LBAP HMID UN 20-066-008-

C043 TexasCity HI

Activity Title: Buyout Program - Housing Incentives

Activity Type:

Housing incentives to encourage resettlement

Project Number:

0007

Projected Start Date:

11/13/2019

Project Draw Block by HUD:

Not Blocked

Activity Draw Block by HUD:

Not Blocked

Block Drawdown By Grantee:

Not Blocked

National Objective:

Urgent Need: A community development need having a particular urgency because existing conditions pose a serious and immediate

threat to the health and welfare of the community

Activity Status:

Under Way

Project Title:

Local Buyout/Acquisition Program

Projected End Date:

12/31/2023

Project Draw Block Date by HUD:

08/18/2024 by Denise Hall

Activity Draw Block Date by HUD:

08/18/2024 by Denise Hall

Total Budget:

Grant Number Total Budget Most Impacted and Distressed Budget

B-17-DM-48-0001 \$ 24.84 \$ 24.84 B-18-DP-48-0001 \$ 0.00 \$ 0.00 \$ 24.84 \$ 24.84 Total:

Other Funds: \$ 0.00 Total: \$ 24.84

Benefit Report Type:

Direct (Households)

Ancillary Activities

Proposed Beneficiaries	Total	Low	Mod	Low/Mod%
# Renter Households				0.0
# Owner Households				0.0
# of Households				0.0



Pro	posed	Accom	plishments
	Dood	AUUUIII	

of Singlefamily Units

of Multifamily Units

of Housing Units

Proposed budgets for organizations carrying out Activity:

Responsible Organization

Organization Type

Proposed Budget

Texas City

Unknown

Total

\$ 24.84

Location Description:

Activities shall take place in the City of Texas City. Zip Codes 77539,77568,77590 - 77592 and 77951.

Activity Description:

The City of Texas City will provide a buyout program for residential dwellings affected by Hurricane Harvey. Assistance will be provided to homeowners who are located in a floodplain or reside in a repetitive flood area and who agree to relocate to outside the floodplain or a location of reduced flood risk. These activities will meet the urgent need national objective.

Environmental Assessment: UNDERWAY

Environmental Reviews: None

Activity Attributes: None



Grantee Activity Number: LBAP_HMID_UN_20-066-008-

C043_TexasCity_RA

Activity Title: Relocation Assistance

Activity Type:

Relocation payments and assistance

Project Number:

0007

Projected Start Date:

11/13/2019

Project Draw Block by HUD:

Not Blocked

Activity Draw Block by HUD:

Not Blocked

Block Drawdown By Grantee:

Not Blocked

National Objective:

Urgent Need: A community development need having a particular urgency because existing conditions pose a serious and immediate

threat to the health and welfare of the community

Activity Status:

Under Way

Project Title:

Local Buyout/Acquisition Program

Projected End Date:

10/31/2024

Project Draw Block Date by HUD:

08/18/2024 by Denise Hall

Activity Draw Block Date by HUD:

Total Budget:

Grant Number Total Budget Most Impacted and Distressed Budget

B-17-DM-48-0001 \$ 5,000.00 \$ 0.00
B-18-DP-48-0001 \$ 0.00 \$ 0.00

Total: \$ 5,000.00 \$ 0.00

Other Funds: \$ 0.00

Total: \$5,000.00

Benefit Report Type:

Direct (Households)

Ancillary Activities

Proposed Beneficiaries	Total	Low	Mod	Low/Mod%
# Renter Households				0.0
# Owner Households	1			0.00
# of Households	1			0.00



Proposed budgets for organizations carrying out Activity:

Responsible OrganizationOrganization TypeProposed BudgetTexas CityUnknown\$ 5,000.00

Location Description:

Activities shall take place in the City of Texas City. Zip Codes 77539,77568,77590 - 77592 and 77951.

Activity Description:

The City of Texas City will provide a buyout program for residential dwellings affected by Hurricane Harvey. Assistance will be provided to homeowners who are located in a floodplain or reside in a repetitive flood area and who agree to relocate to outside the floodplain or a location of reduced flood risk. These activities will meet the urgent need national objective.

Environmental Assessment: UNDERWAY

Environmental Reviews: None

Activity Attributes: None



Grantee Activity Number: LBAP_HMID_UN_20-066-009-

C052 WhartonCounty

Activity Title: Buyout Program

Activity Type:

Acquisition - buyout of residential properties

Project Number:

0007

Projected Start Date:

11/14/2019

Project Draw Block by HUD:

Not Blocked

Activity Draw Block by HUD:

Not Blocked

Block Drawdown By Grantee:

Not Blocked

National Objective:

Urgent Need: A community development need having a particular urgency because existing conditions pose a serious and immediate

threat to the health and welfare of the community

Activity Status:

Under Way

Project Title:

Local Buyout/Acquisition Program

Projected End Date:

10/31/2024

Project Draw Block Date by HUD:

08/18/2024 by Denise Hall

Activity Draw Block Date by HUD:

08/18/2024 by Denise Hall

Total Budget:

Grant Number Total Budget Most Impacted and Distressed Budget

B-17-DM-48-0001 \$ 673,069.50 \$ 673,069.50

B-18-DP-48-0001 \$ 0.00 \$ 0.00

<u>Total:</u> \$ 673,069.50 \$ 673,069.50

Other Funds: \$ 0.00

Total: \$ 673,069.50

Benefit Report Type:

Direct (Households)

Ancillary Activities

Proposed Beneficiaries	Total	Low	Mod	Low/Mod%
# Renter Households				0.0
# Owner Households	3			0.00
# of Households	3			0.00



Proposed Accomplishments

of Singlefamily Units

of Multifamily Units

of Housing Units

Activity funds eligible for DREF (Ike Only)

Total acquisition compensation to owners

of Parcels acquired voluntarily
of Parcels acquired by admin settlement

of Parcels acquired by condemnation

of Properties

Proposed budgets for organizations carrying out Activity:

Responsible OrganizationOrganization TypeProposed BudgetWharton, County ofLocal Government\$ 673,069.50

Location Description:

Activities shall take place in Wharton County. Zip Codes 77420, 77432, 77435, 77436, 77437, 77443, 77448, 77453, 77454, 77455, 77467 and 77488.

Activity Description:

Wharton County will provide a buyout program for residential dwellings affected by Hurricane Harvey. Assistance will be provided to homeowners who are located in a floodplain or reside in a repetitive flood area and who agree to relocate to outside the floodplain or a location of reduced flood risk. These activities will meet the urgent need national objective.

Environmental Assessment: UNDERWAY

Environmental Reviews: None

Activity Attributes: None



Grantee Activity Number: LBAP_HMID_UN_20-066-010-

C063 FayetteCounty

Activity Title: Buyout Program

Activity Type:

Acquisition - buyout of residential properties

Project Number:

0007

Projected Start Date:

11/22/2019

Project Draw Block by HUD:

Not Blocked

Activity Draw Block by HUD:

Not Blocked

Block Drawdown By Grantee:

Not Blocked

National Objective:

Urgent Need: A community development need having a particular urgency because existing conditions pose a serious and immediate

threat to the health and welfare of the community

Activity Status:

Under Way

Project Title:

Local Buyout/Acquisition Program

Projected End Date:

12/31/2023

Project Draw Block Date by HUD:

08/18/2024 by Denise Hall

Activity Draw Block Date by HUD:

08/18/2024 by Denise Hall

Total Budget:

Grant Number Total Budget Most Impacted and Distressed Budget

B-17-DM-48-0001 \$ 1,604,020.33 \$ 1,604,020.33

B-18-DP-48-0001 \$ 0.00 \$ 0.00

<u>Total:</u> **\$ 1,604,020.33 \$ 1,604,020.33**

Other Funds: \$ 0.00

Total: \$ 1,604,020.33

Benefit Report Type:

Direct (Households)

Ancillary Activities

Proposed Beneficiaries	Total	Low	Mod	Low/Mod%
# Renter Households				0.0
# Owner Households	11			0.00
# of Households	11			0.00



Proposed Accomplishments

of Singlefamily Units

of Multifamily Units

of Housing Units

Activity funds eligible for DREF (Ike Only)

Total acquisition compensation to owners

of Parcels acquired voluntarily
of Parcels acquired by admin settlement

of Parcels acquired by condemnation

of Properties

Proposed budgets for organizations carrying out Activity:

Responsible OrganizationOrganization TypeProposed BudgetFayette, County ofLocal Government\$ 1,604,020.33

Location Description:

Activities shall take place in Fayette County. Zip Codes 78932, 78938, 78940, 78941, 78945, 78946, 78949, 78952, 78954, 78956, 78960, 78961 and 78963.

Activity Description:

Environmental Reviews:

Fayette County will provide a buyout program for residential dwellings affected by Hurricane Harvey. Assistance will be provided to homeowners who are located in a floodplain or reside in a repetitive flood area and who agree to relocate to outside the floodplain or a location of reduced flood risk. These activities will meet the urgent need national objective.

Environmental Assessment: UNDERWAY

Activity Attributes: None

Activity Supporting Documents: None



Grantee Activity Number: LBAP HMID UN 20-066-010-

C063_FayetteCounty HI

Activity Title: Buyout Program - Housing Incentives

Activity Type:

Housing incentives to encourage resettlement

Project Number:

0007

Projected Start Date:

11/22/2019

Project Draw Block by HUD:

Not Blocked

Activity Draw Block by HUD:

Not Blocked

Block Drawdown By Grantee:

Not Blocked

National Objective:

Urgent Need: A community development need having a particular urgency because existing conditions pose a serious and immediate

threat to the health and welfare of the community

Activity Status:

Under Way

Project Title:

Local Buyout/Acquisition Program

Projected End Date:

12/31/2023

Project Draw Block Date by HUD:

08/18/2024 by Denise Hall

Activity Draw Block Date by HUD:

08/18/2024 by Denise Hall

Total Budget:

Grant Number Total Budget Most Impacted and Distressed Budget

B-17-DM-48-0001 \$ 29.44 \$ 29.44 B-18-DP-48-0001 \$ 0.00 \$ 0.00 \$ 29.44 \$ 29.44 Total:

Other Funds: \$ 0.00 Total: \$ 29.44

Benefit Report Type:

Direct (Households)

Ancillary Activities

Proposed Beneficiaries	Total	Low	Mod	Low/Mod%
# Renter Households				0.0
# Owner Households	1			0.00
# of Households	1			0.00



Proposed Accomplishments

of Singlefamily Units

of Multifamily Units

of Housing Units

1

Proposed budgets for organizations carrying out Activity:

Fayette, County of Local Government \$29.44

Location Description:

Activities shall take place in Fayette County. Zip Codes 78932, 78938, 78940, 78941, 78945, 78946, 78949, 78952, 78954, 78956, 78960, 78961 and 78963.

Activity Description:

Fayette County will provide a buyout program for residential dwellings affected by Hurricane Harvey. Assistance will be provided to homeowners who are located in a floodplain or reside in a repetitive flood area and who agree to relocate to outside the floodplain or a location of reduced flood risk. These activities will meet the urgent need national objective.

Environmental Assessment: UNDERWAY

Environmental Reviews: None

Activity Attributes: None



Grantee Activity Number: LBAP_HMID_UN_20-066-010-

C063_FayetteCounty_RA

Activity Title: Buyout Program - Relocation Assistance

Activity Type:

Relocation payments and assistance

Project Number:

0007

Projected Start Date:

11/21/2019

Project Draw Block by HUD:

Not Blocked

Activity Draw Block by HUD:

Not Blocked

Block Drawdown By Grantee:

Not Blocked

National Objective:

Urgent Need: A community development need having a particular urgency because existing conditions pose a serious and immediate

threat to the health and welfare of the community

Activity Status:

Under Way

Project Title:

Local Buyout/Acquisition Program

Projected End Date:

12/31/2023

Project Draw Block Date by HUD:

08/18/2024 by Denise Hall

Activity Draw Block Date by HUD:

Total Budget:

Grant Number Total Budget Most Impacted and Distressed Budget

B-17-DM-48-0001 \$ 25,000.00 \$ 25,000.00 B-18-DP-48-0001 \$ 0.00 \$ 0.00

Total: \$ 25,000.00 \$ 25,000.00

Other Funds: \$ 0.00

Total: \$ 25,000.00

Benefit Report Type:

Direct (Households)

Ancillary Activities

Proposed Beneficiaries	Total	Low	Mod	Low/Mod%
# Renter Households				0.0
# Owner Households	11			0.00
# of Households	11			0.00



Proposed budgets for organizations carrying out Activity:

Responsible Organization

Organization Type

Proposed Budget

Fayette, County of

Local Government

\$ 25,000.00

Location Description:

Activities shall take place in Fayette County. Zip Codes 78932, 78938, 78940, 78941, 78945, 78946, 78949, 78952, 78954, 78956, 78960, 78961 and 78963.

Activity Description:

Fayette County will provide a buyout program for residential dwellings affected by Hurricane Harvey. Assistance will be provided to homeowners who are located in a floodplain or reside in a repetitive flood area and who agree to relocate to outside the floodplain or a location of reduced flood risk. These activities will meet the urgent need national objective.

Environmental Assessment: UNDERWAY

Environmental Reviews: None

Activity Attributes: None



Grantee Activity Number: LBAP HMID UN 20-066-013-

C095 LibertyCounty

Activity Title: Buyout Program

Activity Type:

Acquisition - buyout of residential properties

Project Number:

0007

Projected Start Date:

11/14/2019

Project Draw Block by HUD:

Not Blocked

Activity Draw Block by HUD:

Not Blocked

Block Drawdown By Grantee:

Not Blocked

National Objective:

Urgent Need: A community development need having a particular urgency because existing conditions pose a serious and immediate

threat to the health and welfare of the community

Activity Status:

Under Way

Project Title:

Local Buyout/Acquisition Program

Projected End Date:

12/31/2023

Project Draw Block Date by HUD:

08/18/2024 by Denise Hall

Activity Draw Block Date by HUD:

08/18/2024 by Denise Hall

Total Budget:

Grant Number Total Budget Most Impacted and Distressed Budget

B-17-DM-48-0001 \$ 1,384,633.76 \$ 1,384,633.76

B-18-DP-48-0001 \$ 0.00 \$ 0.00

\$ 1,384,633.76 \$ 1,384,633.76 Total:

Other Funds: \$ 0.00

Total: \$ 1,384,633.76

Benefit Report Type:

Direct (Households)

Ancillary Activities

Proposed Beneficiaries	Total	Low	Mod	Low/Mod%
# Renter Households				0.0
# Owner Households	19			0.00
# of Households	19			0.00



Proposed Accomplishments

of Singlefamily Units

of Multifamily Units

of Housing Units

Activity funds eligible for DREF (Ike Only)

Total acquisition compensation to owners

of Parcels acquired voluntarily

Proposed budgets for organizations carrying out Activity:

Responsible OrganizationOrganization TypeProposed BudgetLiberty CountyLocal Government\$ 1,384,633.76

Location Description:

of Properties

of Parcels acquired by admin settlement
of Parcels acquired by condemnation

Activities shall take place in Liberty County. Zip Codes 77327, 77328, 77336, 77357, 77368, 77369, 77372, 77533, 77535, 77538, 77561, 77564, 77575 and 77582.

Activity Description:

Liberty County will provide a buyout program for residential dwellings affected by Hurricane Harvey. Assistance will be provided to homeowners who are located in a floodplain or reside in a repetitive flood area and who agree to relocate to outside the floodplain or a location of reduced flood risk. These activities will meet the urgent need national objective.

Environmental Assessment: UNDERWAY

Environmental Reviews: None

Activity Attributes: None



Grantee Activity Number: LBAP_HMID_UN_20-066-013-

C095 LibertyCounty HI

Activity Title: Buyout Program - Housing Incentives

Activity Type:

Housing incentives to encourage resettlement

Project Number:

0007

Projected Start Date:

11/13/2019

Project Draw Block by HUD:

Not Blocked

Activity Draw Block by HUD:

Not Blocked

Block Drawdown By Grantee:

Not Blocked

National Objective:

Urgent Need: A community development need having a particular urgency because existing conditions pose a serious and immediate

threat to the health and welfare of the community

Activity Status:

Under Way

Project Title:

Local Buyout/Acquisition Program

Projected End Date:

12/31/2023

Project Draw Block Date by HUD:

08/18/2024 by Denise Hall

Activity Draw Block Date by HUD:

08/18/2024 by Denise Hall

Total Budget:

Grant Number Total Budget Most Impacted and Distressed Budget

B-17-DM-48-0001 \$ 539,782.64 \$ 539,782.64

B-18-DP-48-0001 \$ 0.00 \$ 0.00

<u>Total:</u> \$ 539,782.64 \$ 539,782.64

Other Funds: \$ 0.00

Total: \$ 539,782.64

Benefit Report Type:

Direct (Households)

Ancillary Activities

Proposed Beneficiaries	Total	Low	Mod	Low/Mod%
# Renter Households				0.0
# Owner Households	19			0.00
# of Households	19			0.00



Proposed Accomplishments Total
of Singlefamily Units 19
of Multifamily Units
of Housing Units 19

Proposed budgets for organizations carrying out Activity:

Responsible OrganizationOrganization TypeProposed BudgetLiberty CountyLocal Government\$ 539,782.64

Location Description:

Activities shall take place in Liberty County. Zip Codes 77327, 77328, 77336, 77357, 77368, 77369, 77372, 77533, 77535, 77538, 77561, 77564, 77575 and 77582.

Activity Description:

Environmental Reviews:

Liberty County will provide a buyout program for residential dwellings affected by Hurricane Harvey. Assistance will be provided to homeowners who are located in a floodplain or reside in a repetitive flood area and who agree to relocate to outside the floodplain or a location of reduced flood risk. These activities will meet the urgent need national objective.

Environmental Assessment: UNDERWAY

None

Activity Attributes: None



Grantee Activity Number: LBAP_HMID_UN_20-066-015-

C108 NewtonCounty

Activity Title: Buyout Program

Activity Type:

Acquisition - buyout of residential properties

Project Number:

0007

Projected Start Date:

12/06/2019

Project Draw Block by HUD:

Not Blocked

Activity Draw Block by HUD:

Not Blocked

Block Drawdown By Grantee:

Not Blocked

National Objective:

Urgent Need: A community development need having a particular urgency because existing conditions pose a serious and immediate

threat to the health and welfare of the community

Activity Status:

Under Way

Project Title:

Local Buyout/Acquisition Program

Projected End Date:

01/31/2025

Project Draw Block Date by HUD:

08/18/2024 by Denise Hall

Activity Draw Block Date by HUD:

08/18/2024 by Denise Hall

Total Budget:

Grant Number Total Budget Most Impacted and Distressed Budget

B-17-DM-48-0001 \$ 968,886.00 \$ 968,886.00

B-18-DP-48-0001 \$ 0.00 \$ 0.00

<u>Total:</u> **\$ 968,886.00 \$ 968,886.00**

Other Funds: \$ 0.00

Total: \$ 968,886.00

Benefit Report Type:

Direct (Households)

Ancillary Activities

Proposed Beneficiaries	Total	Low	Mod	Low/Mod%
# Renter Households				0.0
# Owner Households	9			0.00
# of Households	9			0.00



Proposed Accomplishments

of Singlefamily Units

of Multifamily Units

of Housing Units

Activity funds eligible for DREF (Ike Only)

Total acquisition compensation to owners

of Parcels acquired voluntarily

Proposed budgets for organizations carrying out Activity:

Responsible OrganizationOrganization TypeProposed BudgetNewton CountyLocal Government\$ 968,886.00

Location Description:

of Properties

of Parcels acquired by admin settlement
of Parcels acquired by condemnation

Activities shall take place in Newton County. Zip Codes 75928, 75932, 75933, 75951, 75966, 75977, 77612, 77614, 77626 and 77632.

Activity Description:

Newton County will provide a buyout program for residential dwellings affected by Hurricane Harvey. Assistance will be provided to homeowners who are located in a floodplain or reside in a repetitive flood area and who agree to relocate to outside the floodplain or a location of reduced flood risk. These activities will meet the urgent need national objective.

Environmental Assessment: UNDERWAY

Environmental Reviews: None

Activity Attributes: None



Grantee Activity Number: LBAP_HMID_UN_20-066-015-

C108 NewtonCounty DPA

Activity Title: Buyout Program - Down-Payment Assistance

Activity Type:

Homeownership Assistance (with waiver only)

Project Number:

0007

Projected Start Date:

12/06/2019

Project Draw Block by HUD:

Not Blocked

Activity Draw Block by HUD:

Not Blocked

Block Drawdown By Grantee:

Not Blocked

National Objective:

Urgent Need: A community development need having a particular urgency because existing conditions pose a serious and immediate

threat to the health and welfare of the community

Activity Status:

Under Way

Project Title:

Local Buyout/Acquisition Program

Projected End Date:

01/31/2025

Project Draw Block Date by HUD:

08/18/2024 by Denise Hall

Activity Draw Block Date by HUD:

08/18/2024 by Denise Hall

Total Budget:

Grant Number Total Budget Most Impacted and Distressed Budget

B-17-DM-48-0001 \$ 284,730.00 \$ 284,730.00

B-18-DP-48-0001 \$ 0.00 \$ 0.00

<u>Total:</u> **\$ 284,730.00 \$ 284,730.00**

Other Funds: \$ 0.00

Total: \$ 284,730.00

Benefit Report Type:

Direct (Households)

Ancillary Activities

None

Proposed BeneficiariesTotalLowModLow/Mod%# Owner Households90.00

of Households 9 0.00

Proposed Accomplishments Total



# of Singlefamily Units		9	
# of Multifamily Units			
# of Housing Units		9	
Proposed budgets for orga	nizations carrying out Activity	/ :	
Responsible Organization		Organization Type	Proposed Budge
Newton County		Local Government	\$ 284,730.00
Location Description:			
Activities shall take place in Newton Co. 77632.	ounty. Zip Codes 75928, 75932, 75933, 7	5951, 75966, 75977, 77612,	77614, 77626 and
Activity Description:			
to homeowners who are located in a fle	rogram for residential dwellings affected be codplain or reside in a repetitive flood area d risk. These activities will meet the urgen	a and who agree to relocate	
Environmental Assessment	: UNDERWAY		
Environmental Reviews:	None		
Activity Attributes:	None		

None



Grantee Activity Number: LBAP_HMID_UN_20-066-015-

C108 NewtonCounty RA

Activity Title: Buyout Program - Relocation Assistance

Activity Type:

Relocation payments and assistance

Project Number:

0007

Projected Start Date:

12/06/2019

Project Draw Block by HUD:

Not Blocked

Activity Draw Block by HUD:

Not Blocked

Block Drawdown By Grantee:

Not Blocked

National Objective:

Urgent Need: A community development need having a particular urgency because existing conditions pose a serious and immediate

threat to the health and welfare of the community

Activity Status:

Under Way

Project Title:

Local Buyout/Acquisition Program

Projected End Date:

01/31/2025

Project Draw Block Date by HUD:

08/18/2024 by Denise Hall

Activity Draw Block Date by HUD:

08/18/2024 by Denise Hall

Total Budget:

Grant Number Total Budget Most Impacted and Distressed Budget

B-17-DM-48-0001 \$ 36,000.00 \$ 36,000.00

B-18-DP-48-0001 \$ 0.00 \$ 0.00

<u>Total:</u> \$36,000.00 \$36,000.00

Other Funds: \$ 0.00

Total: \$ 36,000.00

Benefit Report Type:

Direct (Households)

Ancillary Activities

Proposed Beneficiaries	Total	Low	Mod	Low/Mod%
# Renter Households				0.0
# Owner Households	9			0.00
# of Households	9			0.00



Proposed budgets for organizations carrying out Activity:

Responsible Organization

Organization Type

Proposed Budget

Newton County

Local Government

\$ 36,000.00

Location Description:

Activities shall take place in Newton County. Zip Codes 75928, 75932, 75933, 75951, 75966, 75977, 77612, 77614, 77626 and 77632.

Activity Description:

Newton County will provide a buyout program for residential dwellings affected by Hurricane Harvey. Assistance will be provided to homeowners who are located in a floodplain or reside in a repetitive flood area and who agree to relocate to outside the floodplain or a location of reduced flood risk. These activities will meet the urgent need national objective.

Environmental Assessment: UNDERWAY

Environmental Reviews: None

Activity Attributes: None



Grantee Activity Number: LBAP_HMID_UN_20-066-017-

C123 CorpusChristi

Activity Title: Buyout Program

Activity Type:

Acquisition - buyout of residential properties

Project Number:

0007

Projected Start Date:

01/10/2020

Project Draw Block by HUD:

Not Blocked

Activity Draw Block by HUD:

Not Blocked

Block Drawdown By Grantee:

Not Blocked

National Objective:

Urgent Need: A community development need having a particular urgency because existing conditions pose a serious and immediate threat to the health and welfare of the community

Activity Status:

Under Way

Project Title:

Local Buyout/Acquisition Program

Projected End Date:

12/31/2023

Project Draw Block Date by HUD:

08/18/2024 by Denise Hall

Activity Draw Block Date by HUD:

08/18/2024 by Denise Hall

Total Budget:

Grant Number Total Budget Most Impacted and Distressed Budget

B-17-DM-48-0001 \$ 413,021.95 \$ 413,021.95

B-18-DP-48-0001 \$ 0.00 \$ 0.00

<u>Total:</u> **\$ 413,021.95 \$ 413,021.95**

Other Funds: \$ 0.00

Total: \$ 413,021.95

Benefit Report Type:

Direct (Households)

Ancillary Activities

Proposed Beneficiaries	Total	Low	Mod	Low/Mod%
# Renter Households				0.0
# Owner Households	3			0.00
# of Households	3			0.00



Proposed Accomplishments

of Singlefamily Units

of Multifamily Units

of Housing Units

Activity funds eligible for DREF (Ike Only)

Total acquisition compensation to owners

of Parcels acquired voluntarily

Proposed budgets for organizations carrying out Activity:

Responsible OrganizationOrganization TypeProposed BudgetCorpus Christi, City OfLocal Government\$ 413,021.95

Location Description:

of Properties

of Parcels acquired by admin settlement
of Parcels acquired by condemnation

Activities shall take place in the City of Corpus Christi. Zip Codes 78401 - 78419 and 78471 - 78477.

Activity Description:

The City of Corpus Christi will provide a buyout program for residential dwellings affected by Hurricane Harvey. Assistance will be provided to homeowners who are located in a floodplain or reside in a repetitive flood area and who agree to relocate to outside the floodplain or a location of reduced flood risk. These activities will meet the urgent need national objective.

Environmental Assessment: UNDERWAY

Environmental Reviews: None

Activity Attributes: None



Grantee Activity Number: LBAP_HMID_UN_20-066-019-C134_Nome

Activity Title: Buyout Program

Activity Type:

Acquisition - buyout of residential properties

Project Number:

0007

Projected Start Date:

01/23/2020

Project Draw Block by HUD:

Not Blocked

Activity Draw Block by HUD:

Not Blocked

Block Drawdown By Grantee:

Not Blocked

National Objective:

Urgent Need: A community development need having a particular urgency because existing conditions pose a serious and immediate

threat to the health and welfare of the community

Activity Status:

Under Way

Project Title:

Local Buyout/Acquisition Program

Projected End Date:

01/31/2023

Project Draw Block Date by HUD:

08/18/2024 by Denise Hall

Activity Draw Block Date by HUD:

08/18/2024 by Denise Hall

Total Budget:

Grant Number Total Budget Most Impacted and Distressed Budget

B-17-DM-48-0001 \$ 339,188.10 \$ 339,188.10

B-18-DP-48-0001 \$ 0.00 \$ 0.00

Total: \$339,188.10 \$339,188.10

Other Funds: \$ 0.00

Total: \$ 339,188.10

Benefit Report Type:

Direct (Households)

Ancillary Activities

None

Proposed Beneficiaries	Total	Low	Mod	Low/Mod%
# Renter Households				0.0
# Owner Households	5			0.00
# of Households	5			0.00

Proposed Accomplishments Total



# of Singlefamily Units	5
-------------------------	---

of Multifamily Units

of Housing Units 5

Activity funds eligible for DREF (Ike Only)

Total acquisition compensation to owners

of Parcels acquired voluntarily

of Parcels acquired by admin settlement

of Parcels acquired by condemnation

of Properties

Proposed budgets for organizations carrying out Activity:

Responsible OrganizationOrganization TypeProposed BudgetNomeLocal Government\$ 339,188.10

Location Description:

Activities shall take place in the City of Nome. Zip Code 77629.

Activity Description:

The City of Nome will provide a buyout program for residential dwellings affected by Hurricane Harvey. Assistance will be provided to homeowners who are located in a floodplain or reside in a repetitive flood area and who agree to relocate to outside the floodplain or a location of reduced flood risk. These activities will meet the urgent need national objective.

Environmental	Assessment:	UNDERWAY

Environmental Reviews: None

Activity Attributes: None



Grantee Activity Number: LBAP_HMID_UN_20-066-020-

C135 SanJacintoCounty

Activity Title: Buyout Program

Activity Type:

Acquisition - buyout of residential properties

Project Number:

0007

Projected Start Date:

01/20/2020

Project Draw Block by HUD:

Not Blocked

Activity Draw Block by HUD:

Not Blocked

Block Drawdown By Grantee:

Not Blocked

National Objective:

Urgent Need: A community development need having a particular urgency because existing conditions pose a serious and immediate

threat to the health and welfare of the community

Activity Status:

Under Way

Project Title:

Local Buyout/Acquisition Program

Projected End Date:

01/31/2024

Project Draw Block Date by HUD:

08/18/2024 by Denise Hall

Activity Draw Block Date by HUD:

08/18/2024 by Denise Hall

Total Budget:

Grant Number Total Budget Most Impacted and Distressed Budget

B-17-DM-48-0001 \$ 3,513,452.66 \$ 3,513,452.66

B-18-DP-48-0001 \$ 0.00 \$ 0.00

<u>Total:</u> **\$ 3,513,452.66 \$ 3,513,452.66**

Other Funds: \$ 0.00

Total: \$ 3,513,452.66

Benefit Report Type:

Direct (Households)

Ancillary Activities

Proposed Beneficiaries	Total	Low	Mod	Low/Mod%
# Renter Households				0.0
# Owner Households	33			0.00
# of Households	33			0.00



Proposed Accomplishments Total # of Singlefamily Units 33 # of Multifamily Units # of Housing Units 33 Activity funds eligible for DREF (Ike Only) Total acquisition compensation to owners # of Parcels acquired voluntarily # of Parcels acquired by admin settlement # of Parcels acquired by condemnation # of Properties Proposed budgets for organizations carrying out Activity: **Responsible Organization Organization Type Proposed Budget** San Jacinto County Unknown \$ 3,513,452.66 **Location Description:** Activities shall take place in San Jacinto County. Zip Codes 77320, 77328, 77331, 77340, 77358, 77359, 77364, 77371 and 77378. **Activity Description:** San Jacinto County will provide a buyout program for residential dwellings affected by Hurricane Harvey. Assistance will be provided to homeowners who are located in a floodplain or reside in a repetitive flood area and who agree to relocate to outside the floodplain or a location of reduced flood risk. These activities will meet the urgent need national objective. **Environmental Assessment: UNDERWAY Environmental Reviews:** None **Activity Attributes:** None



Activity Supporting Documents:

Grantee Activity Number: LBAP_HMID_UN_20-066-021-C137_SourLake

Activity Title: Buyout Program

Activity Type:

Acquisition - buyout of residential properties

Project Number:

0007

Projected Start Date:

02/05/2020

Project Draw Block by HUD:

Not Blocked

Activity Draw Block by HUD:

Not Blocked

Block Drawdown By Grantee:

Not Blocked

National Objective:

Urgent Need: A community development need having a particular urgency because existing conditions pose a serious and immediate

threat to the health and welfare of the community

Activity Status:

Under Way

Project Title:

Local Buyout/Acquisition Program

Projected End Date:

04/30/2023

Project Draw Block Date by HUD:

08/18/2024 by Denise Hall

Activity Draw Block Date by HUD:

08/18/2024 by Denise Hall

Total Budget:

Grant Number Total Budget Most Impacted and Distressed Budget

B-17-DM-48-0001 \$ 433,333.13 \$ 433,333.13

B-18-DP-48-0001 \$ 0.00 \$ 0.00

<u>Total:</u> **\$ 433,333.13 \$ 433,333.13**

Other Funds: \$ 0.00

Total: \$ 433,333.13

Benefit Report Type:

Direct (Households)

Ancillary Activities

None

Proposed BeneficiariesTotalLowModLow/Mod%# Owner Households50.00

of Households 5 0.00

Proposed Accomplishments Total

of Singlefamily Units 5



of Housing Units 5

Activity funds eligible for DREF (Ike Only)

Total acquisition compensation to owners

of Parcels acquired voluntarily

of Parcels acquired by admin settlement

of Parcels acquired by condemnation

of Properties

Proposed budgets for organizations carrying out Activity:

Responsible OrganizationOrganization TypeProposed BudgetSour LakeUnknown\$ 433,333.13

Location Description:

Activities shall take place in the City of Sour Lake. Zip Code 77659.

Activity Description:

The City of Sour Lake will provide a buyout program for residential dwellings affected by Hurricane Harvey. Assistance will be provided to homeowners who are located in a floodplain or reside in a repetitive flood area and who agree to relocate to outside the floodplain or a location of reduced flood risk. These activities will meet the urgent need national objective.

Environmental Assessment: UNDERWAY

Environmental Reviews: None

Activity Attributes: None



Grantee Activity Number: LBAP_HMID_UN_20-066-023-C168_Vidor

Activity Title: Buyout Program

Activity Type:

Acquisition - buyout of residential properties

Project Number:

0007

Projected Start Date:

01/21/2020

Project Draw Block by HUD:

Not Blocked

Activity Draw Block by HUD:

Not Blocked

Block Drawdown By Grantee:

Not Blocked

National Objective:

Urgent Need: A community development need having a particular urgency because existing conditions pose a serious and immediate

threat to the health and welfare of the community

Activity Status:

Under Way

Project Title:

Local Buyout/Acquisition Program

Projected End Date:

03/31/2024

Project Draw Block Date by HUD:

08/18/2024 by Denise Hall

Activity Draw Block Date by HUD:

08/18/2024 by Denise Hall

Total Budget:

Grant Number Total Budget Most Impacted and Distressed Budget

B-17-DM-48-0001 \$ 538,900.00 \$ 538,900.00

B-18-DP-48-0001 \$ 0.00 \$ 0.00

<u>Total:</u> **\$ 538,900.00 \$ 538,900.00**

Other Funds: \$ 0.00

Total: \$ 538,900.00

Benefit Report Type:

Direct (Households)

Ancillary Activities

None

Proposed Beneficiaries	Total	Low	Mod	Low/Mod%
# Renter Households				0.0
# Owner Households	6			0.00
# of Households	6			0.00

Proposed Accomplishments Total



# Of Singleranning Offics	O	
# of Multifamily Units		
# of Housing Units	6	
Activity funds eligible for DREF (Ike Only)		
Total acquisition compensation to owners		
# of Parcels acquired voluntarily		
# of Parcels acquired by admin settlement		
# of Parcels acquired by condemnation		
# of Properties		
Proposed budgets for organizations carrying out Activity	/ :	
rioposed budgets for organizations carrying out Activity	/ -	
Responsible Organization	Organization Type	Proposed Budget
		Proposed Budget \$ 538,900.00
Responsible Organization Vidor Location Description:	Organization Type	
Responsible Organization Vidor	Organization Type	
Responsible Organization Vidor Location Description:	Organization Type	
Responsible Organization Vidor Location Description: Activities shall take place in the City of Vidor. Zip Code 77662.	Organization Type Unknown by Hurricane Harvey. Assist flood area and who agree to	\$ 538,900.00 tance will be relocate to outside



of Cinglefamily Unite

Environmental Assessment: UNDERWAY

None

None

Environmental Reviews:

Activity Supporting Documents:

Activity Attributes:

Grantee Activity Number: LBAP_HMID_UN_20-066-023-C168_Vidor_DPA

Activity Title: Buyout Program - Down- Payment Assistance

Activity Type:

Homeownership Assistance (with waiver only)

Project Number:

0007

Projected Start Date:

01/21/2020

Project Draw Block by HUD:

Not Blocked

Activity Draw Block by HUD:

Not Blocked

Block Drawdown By Grantee:

Not Blocked

National Objective:

Urgent Need: A community development need having a particular urgency because existing conditions pose a serious and immediate threat to the health and welfare of the community

Activity Status:

Under Way

Project Title:

Local Buyout/Acquisition Program

Projected End Date:

03/31/2024

Project Draw Block Date by HUD:

08/18/2024 by Denise Hall

Activity Draw Block Date by HUD:

08/18/2024 by Denise Hall

Total Budget:

Grant Number Total Budget Most Impacted and Distressed Budget

B-17-DM-48-0001 \$ 54,000.00 \$ 54,000.00

B-18-DP-48-0001 \$ 0.00 \$ 0.00

<u>Total:</u> **\$54,000.00 \$54,000.00**

Other Funds: \$ 0.00

Total: \$ 54,000.00

Benefit Report Type:

Direct (Households)

Ancillary Activities

None

Proposed BeneficiariesTotalLowModLow/Mod%# Owner Households60.00

of Households 6 0.00

Proposed Accomplishments Total

of Singlefamily Units 6



of Multifamily Units

of Housing Units 6

Proposed budgets for organizations carrying out Activity:

Vidor Unknown \$ 54,000.00

Location Description:

Activities shall take place in the City of Vidor. Zip Code 77662.

Activity Description:

The City of Vidor will provide a buyout program for residential dwellings affected by Hurricane Harvey. Assistance will be provided to homeowners who are located in a floodplain or reside in a repetitive flood area and who agree to relocate to outside the floodplain or a location of reduced flood risk. These activities will meet the urgent need national objective.

Environmental Assessment: UNDERWAY

Environmental Reviews: None

Activity Attributes: None



Grantee Activity Number: LBAP_HMID_UN_20-066-023-C168_Vidor_HI

Activity Title: Buyout Program - Housing Incentives

Activity Type:

Housing incentives to encourage resettlement

Project Number:

0007

Projected Start Date:

01/21/2020

Project Draw Block by HUD:

Not Blocked

Activity Draw Block by HUD:

Not Blocked

Block Drawdown By Grantee:

Not Blocked

National Objective:

Urgent Need: A community development need having a particular urgency because existing conditions pose a serious and immediate threat to the health and welfare of the community

Activity Status:

Under Way

Project Title:

Local Buyout/Acquisition Program

Projected End Date:

03/31/2024

Project Draw Block Date by HUD:

08/18/2024 by Denise Hall

Activity Draw Block Date by HUD:

08/18/2024 by Denise Hall

Total Budget:

Grant Number Total Budget Most Impacted and Distressed Budget

B-17-DM-48-0001 \$ 150,000.00 \$ 150,000.00

B-18-DP-48-0001 \$ 0.00 \$ 0.00

<u>Total:</u> **\$ 150,000.00 \$ 150,000.00**

Other Funds: \$ 0.00

Total: \$ 150,000.00

Benefit Report Type:

Direct (Households)

Ancillary Activities

None

Proposed Beneficiaries	Total	Low	Mod	Low/Mod%
# Renter Households				0.0
# Owner Households	6			0.00
# of Households	6			0.00

Proposed Accomplishments Total



f of Singlefamily Units		6	
of Multifamily Units			
of Housing Units		6	
Proposed hudgets for orga	nizations carrying out Activit	W'	
	mzacions carrying out Activit	-	Daniel and Davidson
Responsible Organization		Organization Type	Proposed Budge
/idor		Unknown	\$ 150,000.00
Location Description:			
Activities shall take place in the City o	f Vidor. Zip Code 77662.		
Activity Description:			
provided to homeowners who are loca	program for residential dwellings affected ted in a floodplain or reside in a repetitive flood risk. These activities will meet the u	flood area and who agree	to relocate to outside
Environmental Assessment	: UNDERWAY		
Environmental Reviews:	None		
Activity Attributes:	None		

None



Grantee Activity Number: LBAP_HMID_UN_20-066-023-C168_Vidor_RA

Activity Title: Buyout Program - Relocation Assistance

Activity Type:

Relocation payments and assistance

Project Number:

0007

Projected Start Date:

01/21/2020

Project Draw Block by HUD:

Not Blocked

Activity Draw Block by HUD:

Not Blocked

Block Drawdown By Grantee:

Not Blocked

National Objective:

Urgent Need: A community development need having a particular urgency because existing conditions pose a serious and immediate

threat to the health and welfare of the community

Activity Status:

Under Way

Project Title:

Local Buyout/Acquisition Program

Projected End Date:

03/31/2024

Project Draw Block Date by HUD:

08/18/2024 by Denise Hall

Activity Draw Block Date by HUD:

08/18/2024 by Denise Hall

Total Budget:

Grant Number Total Budget Most Impacted and Distressed Budget

B-17-DM-48-0001 \$ 27,000.00 \$ 27,000.00 B-18-DP-48-0001 \$ 0.00 \$ 0.00

<u>Total:</u> **\$ 27,000.00 \$ 27,000.00**

Other Funds: \$ 0.00

Total: \$ 27,000.00

Benefit Report Type:

Direct (Households)

Ancillary Activities

Proposed Beneficiaries	Total	Low	Mod	Low/Mod%
# Renter Households				0.0
# Owner Households	6			0.00
# of Households	6			0.00



Proposed budgets for organizations carrying out Activity:

Responsible OrganizationOrganization TypeProposed BudgetVidorUnknown\$ 27,000.00

Location Description:

Activities shall take place in the City of Vidor. Zip Code 77662.

Activity Description:

The City of Vidor will provide a buyout program for residential dwellings affected by Hurricane Harvey. Assistance will be provided to homeowners who are located in a floodplain or reside in a repetitive flood area and who agree to relocate to outside the floodplain or a location of reduced flood risk. These activities will meet the urgent need national objective.

Environmental Assessment: UNDERWAY

Environmental Reviews: None

Activity Attributes: None



Grantee Activity Number: LBAP_HMID_UN_20-066-024-C178_Silsbee

Activity Title: Buyout Program

Activity Type:

Acquisition - buyout of residential properties

Project Number:

0007

Projected Start Date:

02/10/2020

Project Draw Block by HUD:

Not Blocked

Activity Draw Block by HUD:

Not Blocked

Block Drawdown By Grantee:

Not Blocked

National Objective:

Urgent Need: A community development need having a particular urgency because existing conditions pose a serious and immediate

threat to the health and welfare of the community

Activity Status:

Under Way

Project Title:

Local Buyout/Acquisition Program

Projected End Date:

12/31/2023

Project Draw Block Date by HUD:

08/18/2024 by Denise Hall

Activity Draw Block Date by HUD:

08/18/2024 by Denise Hall

Total Budget:

Grant Number Total Budget Most Impacted and Distressed Budget

B-17-DM-48-0001 \$ 143,720.50 \$ 143,720.50

B-18-DP-48-0001 \$ 0.00 \$ 0.00

<u>Total:</u> **\$ 143,720.50 \$ 143,720.50**

Other Funds: \$ 0.00

Total: \$ 143,720.50

Benefit Report Type:

Direct (Households)

Ancillary Activities

None

Proposed Beneficiaries	Total	Low	Mod	Low/Mod%
# Renter Households				0.0
# Owner Households	2			0.00
# of Households	2			0.00

Proposed Accomplishments Total



# of Singlefamily Units	2
# of Multifamily Units	
# of Housing Units	2
Activity funds eligible for DREF (Ike Only)	

Total acquisition compensation to owners

of Parcels acquired voluntarily

of Parcels acquired by admin settlement

of Parcels acquired by condemnation

of Properties

Proposed budgets for organizations carrying out Activity:

Responsible OrganizationOrganization TypeProposed BudgetSilsbeeUnknown\$ 143,720.50

Location Description:

Activities shall take place in the City of Silsbee. Zip Code 77656.

Activity Description:

The City of Silsbee will provide a Buyout program for residential dwellings affected by Hurricane Harvey. Assistance will be provided to homeowners who are located in a floodplain or reside in a repetitive flood area and who agree to relocate to outside the floodplain or a location of reduced flood risk. These activities will meet the urgent need national objective.

the hoodplain of a location of reduced no	od risk. These delivities will meet the digent need ridiional objective.
Environmental Assessment:	UNDERWAY

Environmental Reviews: None

Activity Attributes: None



Grantee Activity Number: LBAP_HMID_UN_20-066-024-C178_Silsbee_HI

Activity Title: Buyout Program - Housing Incentives

Activity Type:

Housing incentives to encourage resettlement

Project Number:

0007

Projected Start Date:

02/10/2020

Project Draw Block by HUD:

Not Blocked

Activity Draw Block by HUD:

Not Blocked

Block Drawdown By Grantee:

Not Blocked

National Objective:

Urgent Need: A community development need having a particular urgency because existing conditions pose a serious and immediate

threat to the health and welfare of the community

Activity Status:

Under Way

Project Title:

Local Buyout/Acquisition Program

Projected End Date:

12/31/2023

Project Draw Block Date by HUD:

08/18/2024 by Denise Hall

Activity Draw Block Date by HUD:

08/18/2024 by Denise Hall

Total Budget:

Grant Number Total Budget Most Impacted and Distressed Budget

B-17-DM-48-0001 \$ 70,000.00 \$ 70,000.00

B-18-DP-48-0001 \$ 0.00 \$ 0.00

<u>Total:</u> **\$70,000.00 \$70,000.00**

Other Funds: \$ 0.00

Total: \$ 70,000.00

Benefit Report Type:

Direct (Households)

Ancillary Activities

None

Proposed Beneficiaries	Total	Low	Mod	Low/Mod%
# Renter Households				0.0
# Owner Households	2			0.00
# of Households	2			0.00

Proposed Accomplishments Total



# of Multifamily Units		
# of Housing Units	2	
Proposed budgets for organizations carrying ou	it Activity:	
Responsible Organization	Organization Type	Proposed Budge
Silsbee	Unknown	\$ 70,000.00
Location Description:		
Activities shall take place in the City of Silsbee. Zip Code 77656.		
Activity Description:		
The City of Silsbee will provide a buyout program for residential dwe provided to homeowners who are located in a floodplain or reside in the floodplain or a location of reduced flood risk. These activities will	a repetitive flood area and who agree	to relocate to outside

2

Activity Supporting Documents: None

None

None

Environmental Assessment: UNDERWAY

Environmental Reviews:

Activity Attributes:

of Singlefamily Units



Grantee Activity Number: LBAP_HMID_UN_20-066-024-C178_Silsbee_RA

Activity Title: Buyout Program - Relocation Assistance

Activity Type:

Relocation payments and assistance

Project Number:

0007

Projected Start Date:

02/10/2020

Project Draw Block by HUD:

Not Blocked

Activity Draw Block by HUD:

Not Blocked

Block Drawdown By Grantee:

Not Blocked

National Objective:

Urgent Need: A community development need having a particular urgency because existing conditions pose a serious and immediate

threat to the health and welfare of the community

Activity Status:

Under Way

Project Title:

Local Buyout/Acquisition Program

Projected End Date:

12/31/2023

Project Draw Block Date by HUD:

08/18/2024 by Denise Hall

Activity Draw Block Date by HUD:

08/18/2024 by Denise Hall

Total Budget:

Grant Number Total Budget Most Impacted and Distressed Budget

B-17-DM-48-0001 \$ 10,000.00 \$ 10,000.00

B-18-DP-48-0001 \$ 0.00 \$ 0.00

Total: \$ 10,000.00 \$ 10,000.00

Other Funds: \$ 0.00

Total: \$ 10,000.00

Benefit Report Type:

Direct (Households)

Ancillary Activities

Proposed Beneficiaries	Total	Low	Mod	Low/Mod%
# Renter Households				0.0
# Owner Households	2			0.00
# of Households	2			0.00



Proposed budgets for organizations carrying out Activity:

Responsible OrganizationOrganization TypeProposed BudgetSilsbeeUnknown\$ 10,000.00

Location Description:

Activities shall take place in the City of Silsbee. Zip Code 77656.

Activity Description:

Environmental Reviews:

The City of Silsbee will provide a Buyout program for residential dwellings affected by Hurricane Harvey. Assistance will be provided to homeowners who are located in a floodplain or reside in a repetitive flood area and who agree to relocate to outside the floodplain or a location of reduced flood risk. These activities will meet the urgent need national objective.

Environmental Assessment: UNDERWAY

None

Activity Attributes: None



Grantee Activity Number: LBAP HMID UN 20-066-025-

C202 BridgeCity DPA

Activity Title: Buyout Program - Homeownership Assistance

Activity Type:

Homeownership Assistance (with waiver only)

Project Number:

0007

Projected Start Date:

01/26/2020

Project Draw Block by HUD:

Not Blocked

Activity Draw Block by HUD:

Not Blocked

Block Drawdown By Grantee:

Not Blocked

National Objective:

Urgent Need: A community development need having a particular urgency because existing conditions pose a serious and immediate

threat to the health and welfare of the community

Activity Status:

Under Way

Project Title:

Local Buyout/Acquisition Program

Projected End Date:

04/30/2024

Project Draw Block Date by HUD:

08/18/2024 by Denise Hall

Activity Draw Block Date by HUD:

Total Budget:

Grant Number Total Budget Most Impacted and Distressed Budget

B-17-DM-48-0001 \$ 140,000.00 \$ 140,000.00

B-18-DP-48-0001 \$ 0.00 \$ 0.00

\$ 140,000.00 \$ 140,000.00 Total:

Other Funds: \$ 0.00

Total: \$ 140,000.00

Benefit Report Type:

Direct (Households)

Ancillary Activities

None

Proposed Beneficiaries Total Mod Low Low/Mod% # Owner Households 4 0.00

of Households 4 0.00

Proposed Accomplishments Total



# of Singlefamily Units	4	
# of Multifamily Units		
# of Housing Units	4	
Proposed budgets for organizations carrying out	t Activity:	
Responsible Organization	Organization Type	Proposed Budge
Bridge City	Local Government	\$ 140,000.00
Location Description:		
Activities shall take place in the City of Bridge City. Zip Code 77611.		
Activity Description:		
The City of Bridge City will provide an acquisition and buyout program Assistance will be provided to homeowners who are located in a floo relocate to outside the floodplain or a location of reduced flood risk.	dplain or reside in a repetitive flood ar	ea and who agree to

None

Activity Supporting Documents:

Environmental Reviews:

Activity Attributes:

Environmental Assessment: UNDERWAY

None



Grantee Activity Number: LBAP_HMID_UN_20-066-025-

C202 BridgeCity HI

Activity Title: Buyout Program - Housing Incentives

Activity Type:

Housing incentives to encourage resettlement

Project Number:

0007

Projected Start Date:

01/26/2020

Project Draw Block by HUD:

Not Blocked

Activity Draw Block by HUD:

Not Blocked

Block Drawdown By Grantee:

Not Blocked

National Objective:

Urgent Need: A community development need having a particular urgency because existing conditions pose a serious and immediate

threat to the health and welfare of the community

Activity Status:

Under Way

Project Title:

Local Buyout/Acquisition Program

Projected End Date:

04/30/2024

Project Draw Block Date by HUD:

08/18/2024 by Denise Hall

Activity Draw Block Date by HUD:

Total Budget:

Grant Number Total Budget Most Impacted and Distressed Budget

B-17-DM-48-0001 \$ 140,000.00 \$ 140,000.00

B-18-DP-48-0001 \$ 0.00 \$ 0.00

<u>Total:</u> **\$ 140,000.00 \$ 140,000.00**

Other Funds: \$ 0.00

Total: \$ 140,000.00

Benefit Report Type:

Direct (Households)

Ancillary Activities

Proposed Beneficiaries	Total	Low	Mod	Low/Mod%
# Renter Households				0.0
# Owner Households	4			0.00
# of Households	4			0.00



Proposed Accomplishments

of Singlefamily Units

of Multifamily Units

of Housing Units

4

None

Proposed budgets for organizations carrying out Activity:

Responsible OrganizationOrganization TypeProposed BudgetBridge CityLocal Government\$ 140,000.00

Location Description:

Activities shall take place in the City of Bridge City. Zip Code 77611.

Activity Description:

Environmental Reviews:

The City of Bridge City will provide an acquisition and buyout program for residential dwellings affected by Hurricane Harvey. Assistance will be provided to homeowners who are located in a floodplain or reside in a repetitive flood area and who agree to relocate to outside the floodplain or a location of reduced flood risk. These activities will meet the urgent need national objective.

Environmental Assessment: UNDERWAY

Activity Attributes: None



Grantee Activity Number: LBAP_HMID_UN_20-066-025-

C202 BridgeCity RA

Activity Title: Buyout Program - Relocation Assistance

Activity Type:

Relocation payments and assistance

Project Number:

0007

Projected Start Date:

01/26/2020

Project Draw Block by HUD:

Not Blocked

Activity Draw Block by HUD:

Not Blocked

Block Drawdown By Grantee:

Not Blocked

National Objective:

Urgent Need: A community development need having a particular urgency because existing conditions pose a serious and immediate

threat to the health and welfare of the community

Activity Status:

Under Way

Project Title:

Local Buyout/Acquisition Program

Projected End Date:

04/30/2024

Project Draw Block Date by HUD:

08/18/2024 by Denise Hall

Activity Draw Block Date by HUD:

Total Budget:

Grant Number Total Budget Most Impacted and Distressed Budget

B-17-DM-48-0001 \$ 20,000.00 \$ 20,000.00

B-18-DP-48-0001 \$ 0.00 \$ 0.00

<u>Total:</u> **\$20,000.00 \$20,000.00**

Other Funds: \$ 0.00

Total: \$ 20,000.00

Benefit Report Type:

Direct (Households)

Ancillary Activities

Proposed Beneficiaries	Total	Low	Mod	Low/Mod%
# Renter Households				0.0
# Owner Households	4			0.00
# of Households	4			0.00



Proposed budgets for organizations carrying out Activity:

Responsible OrganizationOrganization TypeProposed BudgetBridge CityLocal Government\$ 20,000.00

Location Description:

Activities shall take place in the City of Bridge City. Zip Code 77611.

Activity Description:

The City of Bridge City will provide an acquisition and buyout program for residential dwellings affected by Hurricane Harvey. Assistance will be provided to homeowners who are located in a floodplain or reside in a repetitive flood area and who agree to relocate to outside the floodplain or a location of reduced flood risk. These activities will meet the urgent need national objective.

Environmental Assessment: UNDERWAY

Environmental Reviews: None

Activity Attributes: None



Grantee Activity Number: LBAP_HMID_UN_20-066-030-C224_Ingleside

Activity Title: Acquisition - general

Activity Type:

Acquisition - general

Project Number:

0007

Projected Start Date:

02/21/2020

Project Draw Block by HUD:

Not Blocked

Activity Draw Block by HUD:

Not Blocked

Block Drawdown By Grantee:

Not Blocked

National Objective:

Urgent Need: A community development need having a particular urgency because existing conditions pose a serious and immediate

threat to the health and welfare of the community

Activity Status:

Under Way

Project Title:

Local Buyout/Acquisition Program

Projected End Date:

04/30/2024

Project Draw Block Date by HUD:

08/18/2024 by Denise Hall

Activity Draw Block Date by HUD:

08/18/2024 by Denise Hall

Total Budget:

Grant Number Total Budget Most Impacted and Distressed Budget

B-17-DM-48-0001 \$ 283,604.85 \$ 283,604.85

B-18-DP-48-0001 \$ 0.00 \$ 0.00

<u>Total:</u> **\$ 283,604.85 \$ 283,604.85**

Other Funds: \$ 0.00

Total: \$ 283,604.85

Benefit Report Type:

Direct (Households)

Ancillary Activities

Proposed Beneficiaries	Total	Low	Mod	Low/Mod%
# Renter Households				0.0
# Owner Households	2			0.00
# of Households	2			0.00
# of Permanent Jobs Created				0.0



Proposed Accomplishments Total # of Singlefamily Units 2 # of Multifamily Units # of Housing Units 2 Total acquisition compensation to owners # of Parcels acquired voluntarily # of Parcels acquired by admin settlement # of Parcels acquired by condemnation # of buildings (non-residential) # of Properties Proposed budgets for organizations carrying out Activity: **Responsible Organization Organization Type Proposed Budget** Ingleside Local Government \$ 283,604.85 **Location Description:** Activities shall take place in the City of Ingleside. Zip Code 78362. **Activity Description:** The City of Ingleside will provide an acquisition program for residential dwellings affected by Hurricane Harvey. Assistance will be provided to homeowners who are located in a floodplain or reside in a repetitive flood area and who agree to relocate to outside the floodplain or a location of reduced flood risk. These activities will meet the urgent need national objective. **Environmental Assessment: UNDERWAY Environmental Reviews:** None **Activity Attributes:** None



Activity Supporting Documents:

Grantee Activity Number: LBAP_HMID_UN_20-066-030-

C224 Ingleside HI

Activity Title: Acquisition Program - Housing Incentives

Activity Type:

Housing incentives to encourage resettlement

Project Number:

0007

Projected Start Date:

02/21/2020

Project Draw Block by HUD:

Not Blocked

Activity Draw Block by HUD:

Not Blocked

Block Drawdown By Grantee:

Not Blocked

National Objective:

Urgent Need: A community development need having a particular urgency because existing conditions pose a serious and immediate

threat to the health and welfare of the community

Activity Status:

Under Way

Project Title:

Local Buyout/Acquisition Program

Projected End Date:

04/30/2024

Project Draw Block Date by HUD:

08/18/2024 by Denise Hall

Activity Draw Block Date by HUD:

08/18/2024 by Denise Hall

Total Budget:

Grant Number Total Budget Most Impacted and Distressed Budget

B-17-DM-48-0001 \$ 62,475.00 \$ 62,475.00 B-18-DP-48-0001 \$ 0.00 \$ 0.00

Total: \$62,475.00 \$62,475.00

Other Funds: \$ 0.00

Total: \$ 62,475.00

Benefit Report Type:

Direct (Households)

Ancillary Activities

Proposed Beneficiaries	Total	Low	Mod	Low/Mod%
# Renter Households				0.0
# Owner Households	2			0.00
# of Households	2			0.00



Proposed Accomplishments Total # of Singlefamily Units 2 # of Multifamily Units # of Housing Units 2 Proposed budgets for organizations carrying out Activity: **Responsible Organization Organization Type Proposed Budget** Ingleside Local Government \$ 62,475.00 **Location Description:** Activities shall take place in the City of Ingleside. Zip Code 78362.

Activity Description:

The City of Ingleside will provide an acquisition program for residential dwellings affected by Hurricane Harvey. Assistance will be provided to homeowners who are located in a floodplain or reside in a repetitive flood area and who agree to relocate to outside the floodplain or a location of reduced flood risk. These activities will meet the urgent need national objective.

Environmental Assessment: UNDERWAY

Environmental Reviews: None

Activity Attributes: None

Activity Supporting Documents: None



Grantee Activity Number: LBAP_HMID_UN_20-066-031-C225_Jasper

Activity Title: Buyout Program

Activity Type:

Acquisition - buyout of residential properties

Project Number:

0007

Projected Start Date:

03/11/2020

Project Draw Block by HUD:

Not Blocked

Activity Draw Block by HUD:

Not Blocked

Block Drawdown By Grantee:

Not Blocked

National Objective:

Urgent Need: A community development need having a particular urgency because existing conditions pose a serious and immediate

threat to the health and welfare of the community

Activity Status:

Under Way

Project Title:

Local Buyout/Acquisition Program

Projected End Date:

04/30/2024

Project Draw Block Date by HUD:

08/18/2024 by Denise Hall

Activity Draw Block Date by HUD:

08/18/2024 by Denise Hall

Total Budget:

Grant Number Total Budget Most Impacted and Distressed Budget

B-17-DM-48-0001 \$ 147,105.54 \$ 147,105.54

B-18-DP-48-0001 \$ 0.00 \$ 0.00

<u>Total:</u> **\$ 147,105.54 \$ 147,105.54**

Other Funds: \$ 0.00

Total: \$ 147,105.54

Benefit Report Type:

Direct (Households)

Ancillary Activities

None

Proposed Beneficiaries	Total	Low	Mod	Low/Mod%
# Renter Households				0.0
# Owner Households	1			0.00
# of Households	1			0.00

Proposed Accomplishments Total



of Multifamily Units

of Housing Units

Activity funds eligible for DREF (Ike Only)

Total acquisition compensation to owners

of Parcels acquired voluntarily

of Parcels acquired by admin settlement

of Parcels acquired by condemnation

of Properties

Proposed budgets for organizations carrying out Activity:

Responsible OrganizationOrganization TypeProposed BudgetJasperUnknown\$ 147,105.54

Location Description:

Activities shall take place in the City of Jasper. Zip Code 75951.

Activity Description:

The City of Jasper will provide a buyout program for residential dwellings affected by Hurricane Harvey. Assistance will be provided to homeowners who are located in a floodplain or reside in a repetitive flood area and who agree to relocate to outside the floodplain or a location of reduced flood risk. These activities will meet the urgent need national objective.

Environmental	Assessment:	UNDERWAY

Environmental Reviews: None

Activity Attributes: None



Grantee Activity Number: LBAP_HMID_UN_20-066-031-C225_Jasper_HI

Activity Title: Buyout Program - Housing Incentives

Activity Type:

Housing incentives to encourage resettlement

Project Number:

0007

Projected Start Date:

03/11/2020

Project Draw Block by HUD:

Not Blocked

Activity Draw Block by HUD:

Not Blocked

Block Drawdown By Grantee:

Not Blocked

National Objective:

Urgent Need: A community development need having a particular urgency because existing conditions pose a serious and immediate threat to the health and welfare of the community

Activity Status:

Under Way

Project Title:

Local Buyout/Acquisition Program

Projected End Date:

04/30/2024

Project Draw Block Date by HUD:

08/18/2024 by Denise Hall

Activity Draw Block Date by HUD:

08/18/2024 by Denise Hall

Total Budget:

Grant Number Total Budget Most Impacted and Distressed Budget

B-17-DM-48-0001 \$ 25,022.38 \$ 25,022.38 B-18-DP-48-0001 \$ 0.00 \$ 0.00

Total: \$ 25,022.38 \$ 25,022.38

Other Funds: \$ 0.00

Total: \$ 25,022.38

Benefit Report Type:

Direct (Households)

Ancillary Activities

None

Proposed Beneficiaries	Total	Low	Mod	Low/Mod%
# Renter Households				0.0
# Owner Households	1			0.00
# of Households	1			0.00

Proposed Accomplishments Total



# of Singlefamily Units	1
# of Multifamily Units	

Proposed budgets for organizations carrying out Activity:

Responsible Organization Organization Type Proposed Budget

1

 Jasper
 Unknown
 \$ 25,022.38

Location Description:

of Housing Units

Activities shall take place in the City of Jasper. Zip Code 75951.

Activity Description:

The City of Jasper will provide a buyout program for residential dwellings affected by Hurricane Harvey. Assistance will be provided to homeowners who are located in a floodplain or reside in a repetitive flood area and who agree to relocate to outside the floodplain or a location of reduced flood risk. These activities will meet the urgent need national objective..

Environmental Assessment: UNDERWAY

Environmental Reviews: None

Activity Attributes: None



Grantee Activity Number: LBAP_HMID_UN_20-066-035-

C237 PineForest DPA

Activity Title: Acquisition Program - Down-Payment

Assistance

Activity Type:

Homeownership Assistance (with waiver only)

Project Number:

0007

Projected Start Date:

02/14/2020

Project Draw Block by HUD:

Not Blocked

Activity Draw Block by HUD:

Not Blocked

Block Drawdown By Grantee:

Not Blocked

National Objective:

Urgent Need: A community development need having a particular urgency because existing conditions pose a serious and immediate

threat to the health and welfare of the community

Activity Status:

Under Way

Project Title:

Local Buyout/Acquisition Program

Projected End Date:

04/30/2023

Project Draw Block Date by HUD:

08/18/2024 by Denise Hall

Activity Draw Block Date by HUD:

08/18/2024 by Denise Hall

Total Budget:

Grant Number Total Budget Most Impacted and Distressed Budget

B-17-DM-48-0001 \$ 60,000.00 \$ 60,000.00

B-18-DP-48-0001 \$ 0.00 \$ 0.00

<u>Total:</u> \$60,000.00 \$60,000.00

Other Funds: \$ 0.00

Total: \$ 60,000.00

Benefit Report Type:

Direct (Households)

Ancillary Activities

None

Proposed BeneficiariesTotalLowModLow/Mod%# Owner Households30.00# of Households30.00



Proposed Accomplishments Total # of Singlefamily Units 3 # of Multifamily Units # of Housing Units 3 Proposed budgets for organizations carrying out Activity: **Responsible Organization Organization Type Proposed Budget** Pine Forest Unknown \$ 60,000.00 **Location Description:** Activities shall take place in the City of Pine Forest. Zip Code 77662. **Activity Description:**

The City of Pine Forest will provide an acquisition program for residential dwellings affected by Hurricane Harvey. Assistance will be provided to homeowners who are located in a floodplain or reside in a repetitive flood area and who agree to relocate to

outside the floodplain or a location of reduced flood risk. These activities will meet the urgent need national objective.

Environmental Assessment: UNDERWAY

Environmental Reviews: None

Activity Attributes: None



Grantee Activity Number: LBAP_HMID_UN_20-066-035-

C237 PineForest HI

Activity Title: Acquisition Program - Housing Incentives

Activity Type:

Housing incentives to encourage resettlement

Project Number:

0007

Projected Start Date:

02/14/2020

Project Draw Block by HUD:

Not Blocked

Activity Draw Block by HUD:

Not Blocked

Block Drawdown By Grantee:

Not Blocked

National Objective:

Urgent Need: A community development need having a particular urgency because existing conditions pose a serious and immediate

threat to the health and welfare of the community

Activity Status:

Under Way

Project Title:

Local Buyout/Acquisition Program

Projected End Date:

04/30/2023

Project Draw Block Date by HUD:

08/18/2024 by Denise Hall

Activity Draw Block Date by HUD:

08/18/2024 by Denise Hall

Total Budget:

Grant Number Total Budget Most Impacted and Distressed Budget

B-17-DM-48-0001 \$ 27,000.00 \$ 27,000.00

B-18-DP-48-0001 \$ 0.00 \$ 0.00

<u>Total:</u> **\$27,000.00 \$27,000.00**

Other Funds: \$ 0.00

Total: \$ 27,000.00

Benefit Report Type:

Direct (Households)

Ancillary Activities

Proposed Beneficiaries	Total	Low	Mod	Low/Mod%
# Renter Households				0.0
# Owner Households	3			0.00
# of Households	3			0.00



Proposed Accomplishments

of Singlefamily Units

of Multifamily Units

of Housing Units

3

Proposed budgets for organizations carrying out Activity:

Responsible OrganizationOrganization TypeProposed BudgetPine ForestUnknown\$ 27,000.00

Location Description:

Activities shall take place in the City of Pine Forest. Zip Code 77662.

Activity Description:

The City of Pine Forest will provide an acquisition program for residential dwellings affected by Hurricane Harvey. Assistance will be provided to homeowners who are located in a floodplain or reside in a repetitive flood area and who agree to relocate to outside the floodplain or a location of reduced flood risk. These activities will meet the urgent need national objective.

Environmental Assessment: UNDERWAY

Environmental Reviews: None

Activity Attributes: None



Grantee Activity Number: LBAP HMID UN 20-066-035-

C237 PineForest RA

Activity Title: Acquisition Program - Relocation Assistance

Activity Type:

Relocation payments and assistance

Project Number:

0007

Projected Start Date:

02/14/2020

Project Draw Block by HUD:

Not Blocked

Activity Draw Block by HUD:

Not Blocked

Block Drawdown By Grantee:

Not Blocked

National Objective:

Urgent Need: A community development need having a particular urgency because existing conditions pose a serious and immediate

threat to the health and welfare of the community

Activity Status:

Under Way

Project Title:

Local Buyout/Acquisition Program

Projected End Date:

04/30/2023

Project Draw Block Date by HUD:

08/18/2024 by Denise Hall

Activity Draw Block Date by HUD:

08/18/2024 by Denise Hall

Total Budget:

Total:

Grant Number Total Budget Most Impacted and Distressed Budget

\$ 15,000.00

B-17-DM-48-0001 \$ 15,000.00 \$ 15,000.00 B-18-DP-48-0001 \$ 0.00 \$ 0.00

\$ 15,000.00

Other Funds: \$ 0.00

Total: \$ 15,000.00

Benefit Report Type:

Direct (Households)

Ancillary Activities

Proposed Beneficiaries	Total	Low	Mod	Low/Mod%
# Renter Households				0.0
# Owner Households	3			0.00
# of Households	3			0.00



Proposed budgets for organizations carrying out Activity:

Responsible OrganizationOrganization TypeProposed BudgetPine ForestUnknown\$ 15,000.00

Location Description:

Activities shall take place in the City of Pine Forest. Zip Code 77662.

Activity Description:

The City of Pine Forest will provide an acquisition program for residential dwellings affected by Hurricane Harvey. Assistance will be provided to homeowners who are located in a floodplain or reside in a repetitive flood area and who agree to relocate to outside the floodplain or a location of reduced flood risk. These activities will meet the urgent need national objective.

Environmental Assessment	: UNDERWAY		
Environmental Reviews:	None		
Activity Attributes:	None		
Activity Supporting Documents:		None	



Grantee Activity Number: LBAP_HMID_UN_20-066-036-

C242 JeffersonCounty

Activity Title: Buyout Program

Activity Type:

Acquisition - buyout of residential properties

Project Number:

0007

Projected Start Date:

02/05/2020

Project Draw Block by HUD:

Not Blocked

Activity Draw Block by HUD:

Not Blocked

Block Drawdown By Grantee:

Not Blocked

National Objective:

Urgent Need: A community development need having a particular urgency because existing conditions pose a serious and immediate

threat to the health and welfare of the community

Activity Status:

Under Way

Project Title:

Local Buyout/Acquisition Program

Projected End Date:

04/30/2024

Project Draw Block Date by HUD:

08/18/2024 by Denise Hall

Activity Draw Block Date by HUD:

08/18/2024 by Denise Hall

Total Budget:

Grant Number Total Budget Most Impacted and Distressed Budget

B-17-DM-48-0001 \$ 363,513.20 \$ 363,513.20

B-18-DP-48-0001 \$ 0.00 \$ 0.00

<u>Total:</u> \$ 363,513.20 \$ 363,513.20

Other Funds: \$ 0.00

Total: \$ 363,513.20

Benefit Report Type:

Direct (Households)

Ancillary Activities

Proposed Beneficiaries	Total	Low	Mod	Low/Mod%
# Renter Households				0.0
# Owner Households	4			0.00
# of Households	4			0.00



Proposed Accomplishments Total # of Singlefamily Units 4 # of Multifamily Units # of Housing Units 4 Activity funds eligible for DREF (Ike Only) Total acquisition compensation to owners # of Parcels acquired voluntarily # of Parcels acquired by admin settlement # of Parcels acquired by condemnation # of Properties Proposed budgets for organizations carrying out Activity: **Responsible Organization Organization Type Proposed Budget** \$ 363,513.20 Jefferson County Unknown **Location Description:** Activities shall take place in Jefferson County. Zip Codes 77613, 77619, 77622, 77627, 77629, 77640 - 77642, 77651, 77655, 77665, 77701 - 77703, 77705 - 77709 and 77713. **Activity Description:** Jefferson County will provide a buyout program for residential dwellings affected by Hurricane Harvey. Assistance will be provided to homeowners who are located in a floodplain or reside in a repetitive flood area and who agree to relocate to outside the floodplain or a location of reduced flood risk. These activities will meet the urgent need national objective. **Environmental Assessment: UNDERWAY Environmental Reviews:**

None

None



Activity Attributes:

Activity Supporting Documents:

Grantee Activity Number: LBAP_HMID_UN_20-066-036-

C242 JeffersonCounty DPA

Activity Title: Buyout Program - Down-Payment Assistance

Activity Type:

Homeownership Assistance (with waiver only)

Project Number:

0007

Projected Start Date:

02/05/2020

Project Draw Block by HUD:

Not Blocked

Activity Draw Block by HUD:

Not Blocked

Block Drawdown By Grantee:

Not Blocked

National Objective:

Urgent Need: A community development need having a particular urgency because existing conditions pose a serious and immediate

threat to the health and welfare of the community

Activity Status:

Under Way

Project Title:

Local Buyout/Acquisition Program

Projected End Date:

04/30/2024

Project Draw Block Date by HUD:

08/18/2024 by Denise Hall

Activity Draw Block Date by HUD:

08/18/2024 by Denise Hall

Total Budget:

Grant Number Total Budget Most Impacted and Distressed Budget

B-17-DM-48-0001 \$ 140,000.00 \$ 140,000.00

B-18-DP-48-0001 \$ 0.00 \$ 0.00

<u>Total:</u> **\$ 140,000.00 \$ 140,000.00**

Other Funds: \$ 0.00

Total: \$ 140,000.00

Benefit Report Type:

Direct (Households)

Ancillary Activities

None

Proposed BeneficiariesTotalLowModLow/Mod%# Owner Households40.00

of Households 4 0.00

Proposed Accomplishments Total



# of Singlefamily Units		4	
# of Multifamily Units			
# of Housing Units		4	
Proposed budgets for orga	anizations carrying	out Activity:	
Responsible Organization		Organization Type	Proposed Budge
Jefferson County		Unknown	\$ 140,000.00
Location Description:			
Activities shall take place in Jefferson 77665, 77701 - 77703, 77705 - 7770		3, 77619, 77622, 77627, 77629, 77640 - 7	7642, 77651, 77655,
Activity Description:			
provided to homeowners who are loc	cated in a floodplain or resid	dwellings affected by Hurricane Harvey. As de in a repetitive flood area and who agrees will meet the urgent need national object	e to relocate to outside
Environmental Assessmen	t: UNDERWAY		
Environmental Reviews:	None		
Activity Attributes:	None		

None



Grantee Activity Number: LBAP_HMID_UN_20-066-036-

C242 JeffersonCounty HI

Activity Title: Buyout Program - Housing Incentives

Activity Type:

Housing incentives to encourage resettlement

Project Number:

0007

Projected Start Date:

02/05/2020

Project Draw Block by HUD:

Not Blocked

Activity Draw Block by HUD:

Not Blocked

Block Drawdown By Grantee:

Not Blocked

National Objective:

Urgent Need: A community development need having a particular urgency because existing conditions pose a serious and immediate

threat to the health and welfare of the community

Activity Status:

Under Way

Project Title:

Local Buyout/Acquisition Program

Projected End Date:

04/30/2024

Project Draw Block Date by HUD:

08/18/2024 by Denise Hall

Activity Draw Block Date by HUD:

08/18/2024 by Denise Hall

Total Budget:

Grant Number Total Budget Most Impacted and Distressed Budget

B-17-DM-48-0001 \$ 20,000.00 \$ 20,000.00

B-18-DP-48-0001 \$ 0.00 \$ 0.00

<u>Total:</u> **\$20,000.00 \$20,000.00**

Other Funds: \$ 0.00

Total: \$ 20,000.00

Benefit Report Type:

Direct (Households)

Ancillary Activities

Proposed Beneficiaries	Total	Low	Mod	Low/Mod%
# Renter Households				0.0
# Owner Households	4			0.00
# of Households	4			0.00



Proposed Accomplishments

of Singlefamily Units

of Multifamily Units

of Housing Units

4

Proposed budgets for organizations carrying out Activity:

Responsible OrganizationOrganization TypeProposed BudgetJefferson CountyUnknown\$ 20,000.00

Location Description:

Activities shall take place in Jefferson County. Zip Codes 77613, 77619, 77622, 77627, 77629, 77640 - 77642, 77651, 77655, 77665, 77701 - 77703, 77705 - 77709 and 77713.

Activity Description:

Environmental Reviews:

Jasper County will provide a buyout program for residential dwellings affected by Hurricane Harvey. Assistance will be provided to homeowners who are located in a floodplain or reside in a repetitive flood area and who agree to relocate to outside the floodplain or a location of reduced flood risk. These activities will meet the urgent need national objective.

Environmental Assessment: UNDERWAY

None

Activity Attributes: None



Grantee Activity Number: LBAP_HMID_UN_20-066-036-

C242 JeffersonCounty RA

Activity Title: Buyout Program - Relocation Assistance

Activity Type:

Relocation payments and assistance

Project Number:

0007

Projected Start Date:

02/05/2020

Project Draw Block by HUD:

Not Blocked

Activity Draw Block by HUD:

Not Blocked

Block Drawdown By Grantee:

Not Blocked

National Objective:

Urgent Need: A community development need having a particular urgency because existing conditions pose a serious and immediate

threat to the health and welfare of the community

Activity Status:

Under Way

Project Title:

Local Buyout/Acquisition Program

Projected End Date:

04/30/2024

Project Draw Block Date by HUD:

08/18/2024 by Denise Hall

Activity Draw Block Date by HUD:

08/18/2024 by Denise Hall

Total Budget:

Grant Number Total Budget Most Impacted and Distressed Budget

B-17-DM-48-0001 \$ 9,150.00 \$ 9,150.00 B-18-DP-48-0001 \$ 0.00 \$ 0.00

<u>Total:</u> **\$ 9,150.00 \$ 9,150.00**

Other Funds: \$ 0.00

Total: \$ 9,150.00

Benefit Report Type:

Direct (Households)

Ancillary Activities

Proposed Beneficiaries	Total	Low	Mod	Low/Mod%
# Renter Households				0.0
# Owner Households	4			0.00
# of Households	4			0.00



Proposed budgets for organizations carrying out Activity:

Responsible Organization

Organization Type

Proposed Budget

Jefferson County

Unknown

\$ 9,150.00

Location Description:

Activities shall take place in Jefferson County. Zip Codes 77613, 77619, 77622, 77627, 77629, 77640 - 77642, 77651, 77655, 77665, 77701 - 77703, 77705 - 77709 and 77713.

Activity Description:

Jefferson County will provide a buyout program for residential dwellings affected by Hurricane Harvey. Assistance will be provided to homeowners who are located in a floodplain or reside in a repetitive flood area and who agree to relocate to outside the floodplain or a location of reduced flood risk. These activities will meet the urgent need national objective.

Environmental Assessment: UNDERWAY

Environmental Reviews: None

Activity Attributes: None



Grantee Activity Number: LBAP_HMID_UN_20-066-038-C251_RoseHill

Activity Title: Acquisition - general

Activity Type:

Acquisition - general

Project Number:

0007

Projected Start Date:

06/05/2020

Project Draw Block by HUD:

Not Blocked

Activity Draw Block by HUD:

Not Blocked

Block Drawdown By Grantee:

Not Blocked

National Objective:

Urgent Need: A community development need having a particular urgency because existing conditions pose a serious and immediate

threat to the health and welfare of the community

Activity Status:

Under Way

Project Title:

Local Buyout/Acquisition Program

Projected End Date:

02/28/2024

Project Draw Block Date by HUD:

08/18/2024 by Denise Hall

Activity Draw Block Date by HUD:

08/18/2024 by Denise Hall

Total Budget:

Grant Number Total Budget Most Impacted and Distressed Budget

B-17-DM-48-0001 \$ 373,547.04 \$ 373,547.04

B-18-DP-48-0001 \$ 0.00 \$ 0.00

<u>Total:</u> **\$ 373,547.04 \$ 373,547.04**

Other Funds: \$ 0.00

Total: \$ 373,547.04

Benefit Report Type:

Direct (Households)

Ancillary Activities

Proposed Beneficiaries	Total	Low	Mod	Low/Mod%
# Renter Households				0.0
# Owner Households	4			0.00
# of Households	4			0.00
# of Permanent Jobs Created				0.0



Proposed Accomplishments Total # of Singlefamily Units 4 # of Multifamily Units # of Housing Units Total acquisition compensation to owners # of Parcels acquired voluntarily # of Parcels acquired by admin settlement # of Parcels acquired by condemnation # of buildings (non-residential) # of Properties Proposed budgets for organizations carrying out Activity: **Responsible Organization Organization Type Proposed Budget** Rose Hill Acres, City of Local Government \$ 373,547.04 **Location Description:** Activities shall take place in the City of Rose Hill Acres. Zip Codes 77567. **Activity Description:** The City of Rose Hill will provide an acquisition program for residential dwellings affected by Hurricane Harvey. Assistance will be provided to homeowners who are located in a floodplain or reside in a repetitive flood area and who agree to relocate to outside the floodplain or a location of reduced flood risk. These activities will meet the urgent need national objective. **Environmental Assessment: UNDERWAY Environmental Reviews:** None



Activity Attributes:

Activity Supporting Documents:

None

Grantee Activity Number: LBAP_HMID_UN_20-066-038-

C251 RoseHill DPA

Activity Title: Acquisition Program - Down-Payment

Assistance

Activity Type:

Homeownership Assistance (with waiver only)

Project Number:

0007

Projected Start Date:

06/05/2020

Project Draw Block by HUD:

Not Blocked

Activity Draw Block by HUD:

Not Blocked

Block Drawdown By Grantee:

Not Blocked

National Objective:

Urgent Need: A community development need having a particular urgency because existing conditions pose a serious and immediate

threat to the health and welfare of the community

Activity Status:

Under Way

Project Title:

Local Buyout/Acquisition Program

Projected End Date:

02/28/2024

Project Draw Block Date by HUD:

08/18/2024 by Denise Hall

Activity Draw Block Date by HUD:

08/18/2024 by Denise Hall

Total Budget:

Grant Number Total Budget Most Impacted and Distressed Budget

B-17-DM-48-0001 \$ 40,022.90 \$ 40,022.90

B-18-DP-48-0001 \$ 0.00 \$ 0.00

<u>Total:</u> **\$40,022.90 \$40,022.90**

Other Funds: \$ 0.00

Total: \$ 40,022.90

Benefit Report Type:

Direct (Households)

Ancillary Activities

None

Proposed BeneficiariesTotalLowModLow/Mod%# Owner Households40.00# of Households40.00



Proposed Accomplishments

of Singlefamily Units

of Multifamily Units

of Housing Units

4

None

Proposed budgets for organizations carrying out Activity:

Responsible OrganizationOrganization TypeProposed BudgetRose Hill Acres, City ofLocal Government\$ 40,022.90

Location Description:

Activities shall take place in the City of Rose Hill Acres. Zip Codes 77567.

Activity Description:

Environmental Reviews:

The City of Rose Hill will provide an acquisition program for residential dwellings affected by Hurricane Harvey. Assistance will be provided to homeowners who are located in a floodplain or reside in a repetitive flood area and who agree to relocate to outside the floodplain or a location of reduced flood risk. These activities will meet the urgent need national objective.

Environmental Assessment: UNDERWAY

Activity Attributes: None



Grantee Activity Number: LBAP_HMID_UN_20-066-038-C251_RoseHill_HI

Activity Title: Acquisition Program - Housing Incentives

Activity Type:

Housing incentives to encourage resettlement

Project Number:

0007

Projected Start Date:

06/05/2020

Project Draw Block by HUD:

Not Blocked

Activity Draw Block by HUD:

Not Blocked

Block Drawdown By Grantee:

Not Blocked

National Objective:

Urgent Need: A community development need having a particular urgency because existing conditions pose a serious and immediate

threat to the health and welfare of the community

Activity Status:

Under Way

Project Title:

Local Buyout/Acquisition Program

Projected End Date:

02/28/2024

Project Draw Block Date by HUD:

08/18/2024 by Denise Hall

Activity Draw Block Date by HUD:

08/18/2024 by Denise Hall

Total Budget:

Grant Number Total Budget Most Impacted and Distressed Budget

B-17-DM-48-0001 \$ 100,057.26 \$ 100,057.26

B-18-DP-48-0001 \$ 0.00 \$ 0.00

Total: \$ 100,057.26 \$ 100,057.26

Other Funds: \$ 0.00

Total: \$ 100,057.26

Benefit Report Type:

Direct (Households)

Ancillary Activities

None

Proposed Beneficiaries	Total	Low	Mod	Low/Mod%
# Renter Households				0.0
# Owner Households	4			0.00
# of Households	4			0.00

Proposed Accomplishments Total



# of Singlefamily Units	4
# of Multifamily Units	

Proposed budgets for organizations carrying out Activity:

Responsible Organization Proposed Budget Organization Type Rose Hill Acres, City of Local Government \$ 100,057.26

4

Location Description:

of Housing Units

Activities shall take place in the City of Rose Hill Acres. Zip Codes 77567.

Activity Description:

The City of Rose Hill will provide an acquisition program for residential dwellings affected by Hurricane Harvey. Assistance will be provided to homeowners who are located in a floodplain or reside in a repetitive flood area and who agree to relocate to outside the floodplain or a location of reduced flood risk. These activities will meet the urgent need national objective.

Environmental Assessment: UNDERWAY

Environmental Reviews: None

Activity Attributes: None



Grantee Activity Number: LBAP_HMID_UN_20-066-038-C251_RoseHill_RA

Activity Title: Acquisition Program - Relocation Assistance

Activity Type:

Relocation payments and assistance

Project Number:

0007

Projected Start Date:

06/05/2020

Project Draw Block by HUD:

Not Blocked

Activity Draw Block by HUD:

Not Blocked

Block Drawdown By Grantee:

Not Blocked

National Objective:

Urgent Need: A community development need having a particular urgency because existing conditions pose a serious and immediate

threat to the health and welfare of the community

Activity Status:

Under Way

Project Title:

Local Buyout/Acquisition Program

Projected End Date:

02/28/2024

Project Draw Block Date by HUD:

08/18/2024 by Denise Hall

Activity Draw Block Date by HUD:

08/18/2024 by Denise Hall

Total Budget:

Grant Number Total Budget Most Impacted and Distressed Budget

B-17-DM-48-0001 \$ 20,011.45 \$ 20,011.45

B-18-DP-48-0001 \$ 0.00 \$ 0.00

<u>Total:</u> **\$20,011.45 \$20,011.45**

Other Funds: \$ 0.00

Total: \$ 20,011.45

Benefit Report Type:

Direct (Households)

Ancillary Activities

Proposed Beneficiaries	Total	Low	Mod	Low/Mod%
# Renter Households				0.0
# Owner Households	4			0.00
# of Households	4			0.00



Proposed budgets for organizations carrying out Activity:

Responsible Organization

Organization Type

Proposed Budget

Rose Hill Acres, City of

Local Government

\$ 20,011.45

Location Description:

Activities shall take place in the City of Rose Hill Acres. Zip Codes 77567.

Activity Description:

The City of Rose Hill will provide an acquisition program for residential dwellings affected by Hurricane Harvey. Assistance will be provided to homeowners who are located in a floodplain or reside in a repetitive flood area and who agree to relocate to outside the floodplain or a location of reduced flood risk. These activities will meet the urgent need national objective.

Environmental Assessment: UNDERWAY

Environmental Reviews: None

Activity Attributes: None



Grantee Activity Number: LBAP_HMID_UN_20-066-039-C258_Orange

Activity Title: Acquisition - general

Activity Type:

Acquisition - general

Project Number:

0007

Projected Start Date:

02/25/2020

Project Draw Block by HUD:

Not Blocked

Activity Draw Block by HUD:

Not Blocked

Block Drawdown By Grantee:

Not Blocked

National Objective:

Urgent Need: A community development need having a particular urgency because existing conditions pose a serious and immediate

threat to the health and welfare of the community

Activity Status:

Under Way

Project Title:

Local Buyout/Acquisition Program

Projected End Date:

04/30/2024

Project Draw Block Date by HUD:

08/18/2024 by Denise Hall

Activity Draw Block Date by HUD:

08/18/2024 by Denise Hall

Total Budget:

Grant Number Total Budget Most Impacted and Distressed Budget

B-17-DM-48-0001 \$ 199,502.05 \$ 199,502.05

B-18-DP-48-0001 \$ 0.00 \$ 0.00

<u>Total:</u> **\$ 199,502.05 \$ 199,502.05**

Other Funds: \$ 0.00

Total: \$ 199,502.05

Benefit Report Type:

Direct (Households)

Ancillary Activities

Proposed Beneficiaries	Total	Low	Mod	Low/Mod%
# Renter Households				0.0
# Owner Households	3			0.00
# of Households	3			0.00
# of Permanent Jobs Created				0.0



Proposed Accomplishments Total # of Singlefamily Units 3 # of Multifamily Units # of Housing Units 3 Total acquisition compensation to owners # of Parcels acquired voluntarily # of Parcels acquired by admin settlement # of Parcels acquired by condemnation # of buildings (non-residential) # of Properties Proposed budgets for organizations carrying out Activity: **Responsible Organization Organization Type Proposed Budget** Unknown Orange \$ 199,502.05 **Location Description:** Activities shall take place in the City of Orange. Zip Codes 77630 and 77632. **Activity Description:** The City of Orange will provide an acquisition program for residential dwellings affected by Hurricane Harvey. Assistance will be provided to homeowners who are located in a floodplain or reside in a repetitive flood area and who agree to relocate to outside the floodplain or a location of reduced flood risk. These activities will meet the urgent need national objective. **Environmental Assessment: UNDERWAY**

None

None



Environmental Reviews:

Activity Supporting Documents:

Activity Attributes:

Grantee Activity Number: LBAP HMID UN 20-066-039-

C258 Orange DPA

Activity Title: Acquisition Program - Down-Payment

Assistance

Activity Type:

Homeownership Assistance (with waiver only)

Project Number:

0007

Projected Start Date:

02/25/2020

Project Draw Block by HUD:

Not Blocked

Activity Draw Block by HUD:

Not Blocked

Block Drawdown By Grantee:

Not Blocked

National Objective:

Urgent Need: A community development need having a particular urgency because existing conditions pose a serious and immediate

threat to the health and welfare of the community

Activity Status:

Under Way

Project Title:

Local Buyout/Acquisition Program

Projected End Date:

04/30/2024

Project Draw Block Date by HUD:

08/18/2024 by Denise Hall

Activity Draw Block Date by HUD:

08/18/2024 by Denise Hall

Total Budget:

Most Impacted and Distressed Budget **Grant Number Total Budget**

B-17-DM-48-0001 \$ 30,008.38 \$ 30,008.38

B-18-DP-48-0001 \$ 0.00 \$ 0.00

Total: \$ 30,008.38 \$ 30,008.38

Other Funds: \$ 0.00

Total: \$ 30,008.38

Benefit Report Type:

Direct (Households)

Ancillary Activities

None

Proposed Beneficiaries Total Mod Low Low/Mod% # Owner Households 3 0.00 # of Households 0.00 3



Proposed Accomplishments

of Singlefamily Units

of Multifamily Units

of Housing Units

3

3

Proposed budgets for organizations carrying out Activity:

Responsible OrganizationOrganization TypeProposed BudgetOrangeUnknown\$ 30,008.38

Location Description:

Activities shall take place in the City of Orange. Zip Codes 77630 and 77632.

Activity Description:

The City of Orange will provide an acquisition program for residential dwellings affected by Hurricane Harvey. Assistance will be provided to homeowners who are located in a floodplain or reside in a repetitive flood area and who agree to relocate to outside the floodplain or a location of reduced flood risk. These activities will meet the urgent need national objective.

Environmental Assessment: UNDERWAY

Environmental Reviews: None

Activity Attributes: None



Grantee Activity Number: LBAP_HMID_UN_20-066-039-C258_Orange_HI

Activity Title: Acquisition Program - Housing Incentives

Activity Type:

Housing incentives to encourage resettlement

Project Number:

0007

Projected Start Date:

02/25/2020

Project Draw Block by HUD:

Not Blocked

Activity Draw Block by HUD:

Not Blocked

Block Drawdown By Grantee:

Not Blocked

National Objective:

Urgent Need: A community development need having a particular urgency because existing conditions pose a serious and immediate

threat to the health and welfare of the community

Activity Status:

Under Way

Project Title:

Local Buyout/Acquisition Program

Projected End Date:

04/30/2024

Project Draw Block Date by HUD:

08/18/2024 by Denise Hall

Activity Draw Block Date by HUD:

08/18/2024 by Denise Hall

Total Budget:

Grant Number Total Budget Most Impacted and Distressed Budget

B-17-DM-48-0001 \$ 75,020.95 \$ 75,020.95

B-18-DP-48-0001 \$ 0.00 \$ 0.00

<u>Total:</u> **\$75,020.95 \$75,020.95**

Other Funds: \$ 0.00

Total: \$ 75,020.95

Benefit Report Type:

Direct (Households)

Ancillary Activities

None

Proposed Beneficiaries	Total	Low	Mod	Low/Mod%
# Renter Households				0.0
# Owner Households	3			0.00
# of Households	3			0.00

Proposed Accomplishments Total



f of Singlefamily Units		3	
of Multifamily Units			
of Housing Units		3	
Proposed budgets for organ	izations carrying out Activity	:	
Responsible Organization		Organization Type	Proposed Budge
Orange		Unknown	\$ 75,020.95
Location Description:			
Activities shall take place in the City of C	Orange. Zip Codes 77630 and 77632.		
Activity Description:			
provided to homeowners who are locate	sition program for residential dwellings a d in a floodplain or reside in a repetitive f ood risk. These activities will meet the urg	lood area and who agree to	relocate to outside
Environmental Assessment:	UNDERWAY		
Environmental Reviews:	None		
Activity Attributes:	one		

None



Grantee Activity Number: LBAP_HMID_UN_20-066-039-C258_Orange_RA

Activity Title: Acquisition Program - Relocation Payments

Activity Type:

Relocation payments and assistance

Project Number:

0007

Projected Start Date:

02/25/2020

Project Draw Block by HUD:

Not Blocked

Activity Draw Block by HUD:

Not Blocked

Block Drawdown By Grantee:

Not Blocked

National Objective:

Urgent Need: A community development need having a particular urgency because existing conditions pose a serious and immediate threat to the health and welfare of the community

Activity Status:

Under Way

Project Title:

Local Buyout/Acquisition Program

Projected End Date:

04/30/2024

Project Draw Block Date by HUD:

08/18/2024 by Denise Hall

Activity Draw Block Date by HUD:

08/18/2024 by Denise Hall

Total Budget:

Grant Number Total Budget Most Impacted and Distressed Budget

B-17-DM-48-0001 \$ 15,004.19 \$ 15,004.19

B-18-DP-48-0001 \$ 0.00 \$ 0.00

Total: \$15,004.19 \$15,004.19

Other Funds: \$ 0.00

Total: \$ 15,004.19

Benefit Report Type:

Direct (Households)

Ancillary Activities

Proposed Beneficiaries	Total	Low	Mod	Low/Mod%
# Renter Households				0.0
# Owner Households	3			0.00
# of Households	3			0.00



Proposed budgets for organizations carrying out Activity:

Responsible Organization Organization Type Proposed Budget \$ 15,004.19

Orange Unknown

Location Description:

Activities shall take place in the City of Orange. Zip Codes 77630 and 77632.

Activity Description:

The City of Orange will provide an acquisition program for residential dwellings affected by Hurricane Harvey. Assistance will be provided to homeowners who are located in a floodplain or reside in a repetitive flood area and who agree to relocate to outside the floodplain or a location of reduced flood risk. These activities will meet the urgent need national objective.

Environmental Assessment: UNDERWAY

Environmental Reviews: None

Activity Attributes: None



Grantee Activity Number: LBAP_HMID_UN_20-066-040-C259_Dickinson

Activity Title: Buyout Program

Activity Type:

Acquisition - buyout of residential properties

Project Number:

0007

Projected Start Date:

03/11/2020

Project Draw Block by HUD:

Not Blocked

Activity Draw Block by HUD:

Not Blocked

Block Drawdown By Grantee:

Not Blocked

National Objective:

Urgent Need: A community development need having a particular urgency because existing conditions pose a serious and immediate

threat to the health and welfare of the community

Activity Status:

Under Way

Project Title:

Local Buyout/Acquisition Program

Projected End Date:

08/31/2024

Project Draw Block Date by HUD:

08/18/2024 by Denise Hall

Activity Draw Block Date by HUD:

08/18/2024 by Denise Hall

Total Budget:

Grant Number Total Budget Most Impacted and Distressed Budget

B-17-DM-48-0001 \$ 1,121,893.41 \$ 1,121,893.41

B-18-DP-48-0001 \$ 0.00 \$ 0.00

Total: \$ 1,121,893.41 \$ 1,121,893.41

Other Funds: \$ 0.00

Total: \$ 1,121,893.41

Benefit Report Type:

Direct (Households)

Ancillary Activities

None

Proposed Beneficiaries	Total	Low	Mod	Low/Mod%
# Renter Households				0.0
# Owner Households	14			0.00
# of Households	14			0.00

Proposed Accomplishments Total



14
•

of Multifamily Units

of Housing Units 14

Activity funds eligible for DREF (Ike Only)

Total acquisition compensation to owners

of Parcels acquired voluntarily

of Parcels acquired by admin settlement

of Parcels acquired by condemnation

of Properties

Proposed budgets for organizations carrying out Activity:

Responsible OrganizationOrganization TypeProposed BudgetDickinsonUnknown\$ 1,121,893,41

Location Description:

Activities shall take place in the City of Dickinson. Zip Codes 77539 and 77573.

Activity Description:

The City of Dickinson will provide a buyout program for residential dwellings affected by Hurricane Harvey. Assistance will be provided to homeowners who are located in a floodplain or reside in a repetitive flood area and who agree to relocate to outside the floodplain or a location of reduced flood risk. These activities will meet the urgent need national objective.

Environmental	Assessment:	COMPLETED
----------------------	-------------	-----------

Environmental Reviews: None

Activity Attributes: None



Grantee Activity Number: LBAP HMID UN 20-066-040-

C259 Dickinson HI

Activity Title: Buyout Program - Housing Incentives

Activity Type:

Housing incentives to encourage resettlement

Project Number:

0007

Projected Start Date:

03/11/2020

Project Draw Block by HUD:

Not Blocked

Activity Draw Block by HUD:

Not Blocked

Block Drawdown By Grantee:

Not Blocked

National Objective:

Urgent Need: A community development need having a particular urgency because existing conditions pose a serious and immediate

threat to the health and welfare of the community

Activity Status:

Under Way

Project Title:

Local Buyout/Acquisition Program

Projected End Date:

08/31/2024

Project Draw Block Date by HUD:

08/18/2024 by Denise Hall

Activity Draw Block Date by HUD:

08/18/2024 by Denise Hall

Total Budget:

Grant Number Total Budget Most Impacted and Distressed Budget

\$ 142,750.96 B-17-DM-48-0001 \$ 142,750.96

B-18-DP-48-0001 \$ 0.00 \$ 0.00

\$ 142,750.96 \$ 142,750.96 Total:

Other Funds: \$ 0.00

Total: \$ 142,750.96

Benefit Report Type:

Direct (Households)

Ancillary Activities

Proposed Beneficiaries	Total	Low	Mod	Low/Mod%
# Renter Households				0.0
# Owner Households	22			0.00
# of Households	22			0.00



Proposed Accomplishments Total # of Singlefamily Units 22 # of Multifamily Units # of Housing Units 22 Proposed budgets for organizations carrying out Activity: **Responsible Organization Organization Type Proposed Budget** Dickinson Unknown \$ 142,750.96 **Location Description:** Activities shall take place in the City of Dickinson. Zip Codes 77539 and 77573. **Activity Description:** The City of Dickinson will provide a buyout program for residential dwellings affected by Hurricane Harvey. Assistance will be provided to homeowners who are located in a floodplain or reside in a repetitive flood area and who agree to relocate to outside the floodplain or a location of reduced flood risk. These activities will meet the urgent need national objective.

Activity Attributes: None

Environmental Reviews:

Environmental Assessment: COMPLETED

Activity Supporting Documents: None



Grantee Activity Number: LBAP_HMID_UN_20-066-043-

C300 JasperCounty

Activity Title: Buyout Program

Activity Type:

Acquisition - buyout of residential properties

Project Number:

0007

Projected Start Date:

04/13/2020

Project Draw Block by HUD:

Not Blocked

Activity Draw Block by HUD:

Not Blocked

Block Drawdown By Grantee:

Not Blocked

National Objective:

Urgent Need: A community development need having a particular urgency because existing conditions pose a serious and immediate threat to the health and welfare of the community

Activity Status:

Under Way

Project Title:

Local Buyout/Acquisition Program

Projected End Date:

06/30/2024

Project Draw Block Date by HUD:

08/18/2024 by Denise Hall

Activity Draw Block Date by HUD:

08/18/2024 by Denise Hall

Total Budget:

Grant Number Total Budget Most Impacted and Distressed Budget

B-17-DM-48-0001 \$ 1,601,914.00 \$ 1,601,914.00

B-18-DP-48-0001 \$ 0.00 \$ 0.00

<u>Total:</u> **\$ 1,601,914.00 \$ 1,601,914.00**

Other Funds: \$ 0.00

Total: \$ 1,601,914.00

Benefit Report Type:

Direct (Households)

Ancillary Activities

Proposed Beneficiaries	Total	Low	Mod	Low/Mod%
# Renter Households				0.0
# Owner Households	14			0.00
# of Households	14			0.00



Proposed Accomplishments

of Singlefamily Units

of Multifamily Units

of Housing Units

14

Activity funds eligible for DREF (Ike Only)

Total acquisition compensation to owners

of Parcels acquired voluntarily

of Parcels acquired by admin settlement

of Parcels acquired by condemnation

of Properties

Proposed budgets for organizations carrying out Activity:

Responsible OrganizationOrganization TypeProposed BudgetJasper CountyLocal Government\$ 1,601,914.00

Location Description:

Activities shall take place in Jasper County. Zip Codes 75931, 77951, 77956, 77612 and 77615.

Activity Description:

Jasper County will provide a buyout program for residential dwellings affected by Hurricane Harvey. Assistance will be provided to homeowners who are located in a floodplain or reside in a repetitive flood area and who agree to relocate to outside the floodplain or a location of reduced flood risk. These activities will meet the urgent need national objective.

Environmental Assessment: UNDERWAY

Environmental Reviews: None

Activity Attributes: None



Grantee Activity Number: LBAP HMID UN 20-066-043-

C300_JasperCounty HI

Activity Title: Buyout Program - Housing Incentives

Activity Type:

Housing incentives to encourage resettlement

Project Number:

0007

Projected Start Date:

04/13/2020

Project Draw Block by HUD:

Not Blocked

Activity Draw Block by HUD:

Not Blocked

Block Drawdown By Grantee:

Not Blocked

National Objective:

Urgent Need: A community development need having a particular urgency because existing conditions pose a serious and immediate

threat to the health and welfare of the community

Activity Status:

Under Way

Project Title:

Local Buyout/Acquisition Program

Projected End Date:

06/30/2024

Project Draw Block Date by HUD:

08/18/2024 by Denise Hall

Activity Draw Block Date by HUD:

08/18/2024 by Denise Hall

Total Budget:

Grant Number Total Budget Most Impacted and Distressed Budget

\$ 312,375.00 B-17-DM-48-0001 \$ 312,375.00

B-18-DP-48-0001 \$ 0.00 \$ 0.00

\$ 312,375.00 \$ 312,375.00 Total:

Other Funds: \$ 0.00

Total: \$ 312,375.00

Benefit Report Type:

Direct (Households)

Ancillary Activities

Proposed Beneficiaries	Total	Low	Mod	Low/Mod%
# Renter Households				0.0
# Owner Households	14			0.00
# of Households	14			0.00



Proposed Accomplishments Total # of Singlefamily Units 14 # of Multifamily Units # of Housing Units 14

Proposed budgets for organizations carrying out Activity:

Responsible Organization Organization Type Proposed Budget Jasper County Local Government \$ 312,375.00

Location Description:

Activities shall take place in Jasper County. Zip Codes 75931, 77951, 77956, 77612 and 77615.

None

Activity Description:

Jasper County will provide a buyout program for residential dwellings affected by Hurricane Harvey. Assistance will be provided to homeowners who are located in a floodplain or reside in a repetitive flood area and who agree to relocate to outside the floodplain or a location of reduced flood risk. These activities will meet the urgent need national objective.

Environmental Assessment: UNDERWAY Environmental Reviews:

Activity Attributes: None



Grantee Activity Number: LBAP_HMID_UN_20-066-044-C314_Beaumont

Activity Title: Buyout Program

Activity Type:

Acquisition - buyout of residential properties

Project Number:

0007

Projected Start Date:

04/30/2020

Project Draw Block by HUD:

Not Blocked

Activity Draw Block by HUD:

Not Blocked

Block Drawdown By Grantee:

Not Blocked

National Objective:

Urgent Need: A community development need having a particular urgency because existing conditions pose a serious and immediate

threat to the health and welfare of the community

Activity Status:

Under Way

Project Title:

Local Buyout/Acquisition Program

Projected End Date:

06/30/2024

Project Draw Block Date by HUD:

08/18/2024 by Denise Hall

Activity Draw Block Date by HUD:

08/18/2024 by Denise Hall

Total Budget:

Grant Number Total Budget Most Impacted and Distressed Budget

B-17-DM-48-0001 \$ 459,459.00 \$ 459,459.00

B-18-DP-48-0001 \$ 0.00 \$ 0.00

<u>Total:</u> **\$459,459.00 \$459,459.00**

Other Funds: \$ 0.00

Total: \$ 459,459.00

Benefit Report Type:

Direct (Households)

Ancillary Activities

None

Proposed Beneficiaries	Total	Low	Mod	Low/Mod%
# Renter Households				0.0
# Owner Households	4			0.00
# of Households	4			0.00

Proposed Accomplishments Total



# of Singlefamily Units	4
# of Multifamily Units	
# of Housing Units	4
Activity funds eligible for DREF (Ike Only)	

Activity funds eligible for DREF (Ike Only)

Total acquisition compensation to owners

of Parcels acquired voluntarily

of Parcels acquired by admin settlement

of Parcels acquired by condemnation

of Properties

Proposed budgets for organizations carrying out Activity:

Responsible OrganizationOrganization TypeProposed BudgetBeaumontUnknown\$ 459,459.00

Location Description:

Activities shall take place in City of Beaumont. Zip Codes 77701 - 77703, 77705 - 77709 and 77713.

None

Activity Description:

Environmental Reviews:

The City of Beaumont will provide a buyout program for residential dwellings affected by Hurricane Harvey. Assistance will be provided to homeowners who are located in a floodplain or reside in a repetitive flood area and who agree to relocate to outside the floodplain or a location of reduced flood risk. These activities will meet the urgent need national objective.

•		•	•
Environmental Assessment:	UNDERWAY		

Activity Attributes: None



Grantee Activity Number: LBAP_HMID_UN_20-066-044-

C314 Beaumont HI

Activity Title: Buyout Program - Housing Incentives

Activity Type:

Housing incentives to encourage resettlement

Project Number:

0007

Projected Start Date:

04/30/2020

Project Draw Block by HUD:

Not Blocked

Activity Draw Block by HUD:

Not Blocked

Block Drawdown By Grantee:

Not Blocked

National Objective:

Urgent Need: A community development need having a particular urgency because existing conditions pose a serious and immediate

threat to the health and welfare of the community

Activity Status:

Under Way

Project Title:

Local Buyout/Acquisition Program

Projected End Date:

06/30/2024

Project Draw Block Date by HUD:

08/18/2024 by Denise Hall

Activity Draw Block Date by HUD:

08/18/2024 by Denise Hall

Total Budget:

Grant Number Total Budget Most Impacted and Distressed Budget

B-17-DM-48-0001 \$ 124,000.00 \$ 124,000.00

B-18-DP-48-0001 \$ 0.00 \$ 0.00

<u>Total:</u> **\$ 124,000.00 \$ 124,000.00**

Other Funds: \$ 0.00

Total: \$ 124,000.00

Benefit Report Type:

Direct (Households)

Ancillary Activities

Proposed Beneficiaries	Total	Low	Mod	Low/Mod%
# Renter Households				0.0
# Owner Households	4			0.00
# of Households	4			0.00



Proposed Accomplishments

of Singlefamily Units

of Multifamily Units

of Housing Units

4

Proposed budgets for organizations carrying out Activity:

Responsible OrganizationOrganization TypeProposed BudgetBeaumontUnknown\$ 124,000.00

Location Description:

Activities shall take place in City of Beaumont. Zip Codes 77701 - 77703, 77705 - 77709 and 77713.

None

Activity Description:

Environmental Reviews:

The City of Beaumont will provide a buyout program for residential dwellings affected by Hurricane Harvey. Assistance will be provided to homeowners who are located in a floodplain or reside in a repetitive flood area and who agree to relocate to outside the floodplain or a location of reduced flood risk. These activities will meet the urgent need national objective.

Environmental Assessment: UNDERWAY

Activity Attributes: None



Grantee Activity Number: LBAP HMID UN 20-066-045-

C444 Friendswood

Activity Title: Acquisition - general

Activity Type:

Acquisition - general

Project Number:

0007

Projected Start Date:

06/23/2020

Project Draw Block by HUD:

Not Blocked

Activity Draw Block by HUD:

Not Blocked

Block Drawdown By Grantee:

Not Blocked

National Objective:

Urgent Need: A community development need having a particular urgency because existing conditions pose a serious and immediate

threat to the health and welfare of the community

Activity Status:

Under Way

Project Title:

Local Buyout/Acquisition Program

Projected End Date:

08/31/2024

Project Draw Block Date by HUD:

08/18/2024 by Denise Hall

Activity Draw Block Date by HUD:

Total Budget:

Grant Number Total Budget Most Impacted and Distressed Budget

B-17-DM-48-0001 \$ 2,627,650.00 \$ 2,627,650.00

B-18-DP-48-0001 \$ 0.00 \$ 0.00

<u>Total:</u> **\$ 2,627,650.00 \$ 2,627,650.00**

Other Funds: \$ 0.00

Total: \$ 2,627,650.00

Benefit Report Type:

Direct (Households)

Ancillary Activities

Proposed Beneficiaries	Total	Low	Mod	Low/Mod%
# Renter Households				0.0
# Owner Households	20			0.00
# of Households	20			0.00



of Permanent Jobs Created 0.0

Proposed Accomplishments Total

of Singlefamily Units 20

of Multifamily Units

of Housing Units 20

Total acquisition compensation to owners

of Parcels acquired voluntarily

of Parcels acquired by admin settlement

of Parcels acquired by condemnation

of buildings (non-residential)

of Properties

Proposed budgets for organizations carrying out Activity:

Responsible Organization Organization Type Proposed Budget

Friendswood Unknown \$ 2,627,650.00

Location Description:

Activities shall take place in the City of Friendswood. Zip Code 77546.

Activity Description:

The City of Friendswood will provide an acquisition program for residential dwellings affected by Hurricane Harvey. Assistance will be provided to homeowners who are located in a floodplain or reside in a repetitive flood area and who agree to relocate to outside the floodplain or a location of reduced flood risk. These activities will meet the urgent need national objective.

Environmental Assessment: UNDERWAY

Environmental Reviews: None

Activity Attributes: None



Grantee Activity Number: LBAP_HMID_UN_20-066-045-

C444 Friendswood RA

Activity Title: Acquisition Program - Relocation Assistance

Activity Type:

Relocation payments and assistance

Project Number:

0007

Projected Start Date:

06/23/2020

Project Draw Block by HUD:

Not Blocked

Activity Draw Block by HUD:

Not Blocked

Block Drawdown By Grantee:

Not Blocked

National Objective:

Urgent Need: A community development need having a particular urgency because existing conditions pose a serious and immediate

threat to the health and welfare of the community

Activity Status:

Under Way

Project Title:

Local Buyout/Acquisition Program

Projected End Date:

08/31/2024

Project Draw Block Date by HUD:

08/18/2024 by Denise Hall

Activity Draw Block Date by HUD:

Total Budget:

Grant Number Total Budget Most Impacted and Distressed Budget

B-17-DM-48-0001 \$ 135,000.00 \$ 135,000.00

B-18-DP-48-0001 \$ 0.00 \$ 0.00

<u>Total:</u> **\$ 135,000.00 \$ 135,000.00**

Other Funds: \$ 0.00

Total: \$ 135,000.00

Benefit Report Type:

Direct (Households)

Ancillary Activities

Proposed Beneficiaries	Total	Low	Mod	Low/Mod%
# Renter Households				0.0
# Owner Households	20			0.00
# of Households	20			0.00



Proposed budgets for organizations carrying out Activity:

Responsible Organization Organization Type Proposed Budget Friendswood Unknown \$ 135,000.00

Location Description:

Activities shall take place in the City of Friendswood. Zip Code 77546.

Activity Description:

Environmental Reviews:

The City of Friendswood will provide an acquisition program for residential dwellings affected by Hurricane Harvey. Assistance will be provided to homeowners who are located in a floodplain or reside in a repetitive flood area and who agree to relocate to outside the floodplain or a location of reduced flood risk. These activities will meet the urgent need national objective.

|--|

None

Activity Attributes: None

Activity Supporting Documents:	None



Grantee Activity Number: LBAP_HMID_UN_20-066-046-

C455 GalvestonCounty ACQ

Activity Title: Acquisition - general

Activity Type:

Acquisition - general

Project Number:

0007

Projected Start Date:

07/02/2020

Project Draw Block by HUD:

Not Blocked

Activity Draw Block by HUD:

Not Blocked

Block Drawdown By Grantee:

Not Blocked

National Objective:

Urgent Need: A community development need having a particular urgency because existing conditions pose a serious and immediate

threat to the health and welfare of the community

Activity Status:

Under Way

Project Title:

Local Buyout/Acquisition Program

Projected End Date:

08/31/2025

Project Draw Block Date by HUD:

08/18/2024 by Denise Hall

Activity Draw Block Date by HUD:

Total Budget:

Grant Number Total Budget Most Impacted and Distressed Budget

B-17-DM-48-0001 \$ 3,992,621.00 \$ 3,992,621.00

B-18-DP-48-0001 \$ 0.00 \$ 0.00

Total: \$ 3,992,621.00 \$ 3,992,621.00

Other Funds: \$ 0.00

Total: \$ 3,992,621.00

Benefit Report Type:

Direct (Households)

Ancillary Activities

Proposed Beneficiaries	Total	Low	Mod	Low/Mod%
# Renter Households				0.0
# Owner Households	12			0.00
# of Households	12			0.00



of Permanent Jobs Created 0.0

Proposed Accomplishments Total

of Singlefamily Units 12

of Multifamily Units

of Housing Units 12

Total acquisition compensation to owners

of Parcels acquired voluntarily

of Parcels acquired by admin settlement

of Parcels acquired by condemnation

of buildings (non-residential)

of Properties

Proposed budgets for organizations carrying out Activity:

Responsible Organization Organization Type Proposed Budget

Galveston County Local Government \$ 3,992,621.00

Location Description:

Activities shall take place in Galveston County. Zip Codes 77510, 77511, 77517, 77518, 77539, 77546, 77550, 77551, 77554, 77563, 77565, 77568, 77573, 77590, 77591, 77592, 77617, 77623, 77650 and 77951.

Activity Description:

Galveston County will provide an acquisition program for residential dwellings affected by Hurricane Harvey. Assistance will be provided to homeowners who are located in a floodplain or reside in a repetitive flood area and who agree to relocate to outside the floodplain or a location of reduced flood risk. These activities will meet the urgent need national objective.

Environmental Assessment: UNDERWAY

Environmental Reviews: None

Activity Attributes: None



Grantee Activity Number: LBAP_HMID_UN_20-066-046-

C455_GalvestonCounty_RA

Activity Title: Acquisition Program - Relocation Assistance

Activity Type:

Relocation payments and assistance

Project Number:

0007

Projected Start Date:

07/02/2020

Project Draw Block by HUD:

Not Blocked

Activity Draw Block by HUD:

Not Blocked

Block Drawdown By Grantee:

Not Blocked

National Objective:

Urgent Need: A community development need having a particular urgency because existing conditions pose a serious and immediate

threat to the health and welfare of the community

Activity Status:

Under Way

Project Title:

Local Buyout/Acquisition Program

Projected End Date:

08/31/2025

Project Draw Block Date by HUD:

08/18/2024 by Denise Hall

Activity Draw Block Date by HUD:

Total Budget:

Grant Number Total Budget Most Impacted and Distressed Budget

B-17-DM-48-0001 \$ 243,000.00 \$ 243,000.00

B-18-DP-48-0001 \$ 0.00 \$ 0.00

<u>Total:</u> **\$ 243,000.00 \$ 243,000.00**

Other Funds: \$ 0.00

Total: \$ 243,000.00

Benefit Report Type:

Direct (Households)

Ancillary Activities

Proposed Beneficiaries	Total	Low	Mod	Low/Mod%
# Renter Households				0.0
# Owner Households	12			0.00
# of Households	12			0.00



Proposed budgets for organizations carrying out Activity:

Responsible Organization

Organization Type

Proposed Budget

Galveston County

Local Government

\$ 243,000.00

Location Description:

Activities shall take place in Galveston County. Zip Codes 77510, 77511, 77517, 77518, 77539, 77546, 77550, 77551, 77554, 77563, 77565, 77568, 77573, 77590, 77591, 77592, 77617, 77623, 77650 and 77951.

Activity Description:

Galveston County will provide an acquisition program for residential dwellings affected by Hurricane Harvey. Assistance will be provided to homeowners who are located in a floodplain or reside in a repetitive flood area and who agree to relocate to outside the floodplain or a location of reduced flood risk. These activities will meet the urgent need national objective.

Environmental Assessment: UNDERWAY

Environmental Reviews: None

Activity Attributes: None



Grantee Activity Number: LBAP_HMID_UN_20-066-048-

C526 OrangeCounty

Activity Title: Buyout Program

Activity Type:

Acquisition - buyout of residential properties

Project Number:

0007

Projected Start Date:

07/02/2020

Project Draw Block by HUD:

Not Blocked

Activity Draw Block by HUD:

Not Blocked

Block Drawdown By Grantee:

Not Blocked

National Objective:

Urgent Need: A community development need having a particular urgency because existing conditions pose a serious and immediate

threat to the health and welfare of the community

Activity Status:

Under Way

Project Title:

Local Buyout/Acquisition Program

Projected End Date:

12/31/2024

Project Draw Block Date by HUD:

08/18/2024 by Denise Hall

Activity Draw Block Date by HUD:

Total Budget:

Grant Number Total Budget Most Impacted and Distressed Budget

B-17-DM-48-0001 \$ 838,173.69 \$ 838,173.69

B-18-DP-48-0001 \$ 0.00 \$ 0.00

<u>Total:</u> **\$838,173.69 \$838,173.69**

Other Funds: \$ 0.00

Total: \$838,173.69

Benefit Report Type:

Direct (Households)

Ancillary Activities

Proposed Beneficiaries	Total	Low	Mod	Low/Mod%
# Renter Households				0.0
# Owner Households	5			0.00
# of Households	5			0.00



Total Proposed Accomplishments # of Singlefamily Units 5 # of Multifamily Units # of Housing Units 5 Activity funds eligible for DREF (Ike Only) Total acquisition compensation to owners # of Parcels acquired voluntarily # of Parcels acquired by admin settlement # of Parcels acquired by condemnation # of Properties Proposed budgets for organizations carrying out Activity: **Responsible Organization Organization Type Proposed Budget Orange County** Unknown \$838,173.69 **Location Description:** Activities shall take place in Orange County. Zip Codes 77611, 77630, 77632, 77639 and 77662. **Activity Description:** Orange County will provide a buyout program for residential dwellings affected by Hurricane Harvey. Assistance will be provided to homeowners who are located in a floodplain or reside in a repetitive flood area and who agree to relocate to outside the floodplain or a location of reduced flood risk. These activities will meet the urgent need national objective.

Environmental Assessment: UNDERWAY

Environmental Reviews: None

Activity Attributes: None



Grantee Activity Number: LBAP_HMID_UN_20-066-048-

C526_OrangeCounty_DPA

Activity Title: Down-Payment Assistance

Activity Type:

Homeownership Assistance (with waiver only)

Project Number:

0007

Projected Start Date:

07/02/2020

Project Draw Block by HUD:

Not Blocked

Activity Draw Block by HUD:

Not Blocked

Block Drawdown By Grantee:

Not Blocked

National Objective:

Urgent Need: A community development need having a particular urgency because existing conditions pose a serious and immediate

threat to the health and welfare of the community

Activity Status:

Under Way

Project Title:

Local Buyout/Acquisition Program

Projected End Date:

12/31/2024

Project Draw Block Date by HUD:

08/18/2024 by Denise Hall

Activity Draw Block Date by HUD:

Total Budget:

Grant Number Total Budget Most Impacted and Distressed Budget

B-17-DM-48-0001 \$ 175,000.00 \$ 175,000.00

B-18-DP-48-0001 \$ 0.00 \$ 0.00

<u>Total:</u> **\$ 175,000.00 \$ 175,000.00**

Other Funds: \$ 0.00

Total: \$ 175,000.00

Benefit Report Type:

Direct (Households)

Ancillary Activities

None

Proposed BeneficiariesTotalLowModLow/Mod%# Owner Households50.00

of Households 5 0.00

Proposed Accomplishments Total



# of Singlefamily Units	5
# of Multifamily Units	

Proposed budgets for organizations carrying out Activity:

Responsible OrganizationOrganization TypeProposed BudgetOrange CountyUnknown\$ 175,000.00

5

Location Description:

of Housing Units

Activities shall take place in Orange County. Zip Codes 77611, 77630, 77632, 77639 and 77662.

Activity Description:

Orange County will provide a buyout program for residential dwellings affected by Hurricane Harvey. Assistance will be provided to homeowners who are located in a floodplain or reside in a repetitive flood area and who agree to relocate to outside the floodplain or a location of reduced flood risk. These activities will meet the urgent need national objective.

Environmental Assessment: UNDERWAY

Environmental Reviews: None

Activity Attributes: None



Grantee Activity Number: LBAP HMID UN 20-066-048-

C526_OrangeCounty_HI

Activity Title: Buyout Program - Housing Incentives

Activity Type:

Housing incentives to encourage resettlement

Project Number:

0007

Projected Start Date:

07/02/2020

Project Draw Block by HUD:

Not Blocked

Activity Draw Block by HUD:

Not Blocked

Block Drawdown By Grantee:

Not Blocked

National Objective:

Urgent Need: A community development need having a particular urgency because existing conditions pose a serious and immediate

threat to the health and welfare of the community

Activity Status:

Under Way

Project Title:

Local Buyout/Acquisition Program

Projected End Date:

12/31/2024

Project Draw Block Date by HUD:

08/18/2024 by Denise Hall

Activity Draw Block Date by HUD:

Total Budget:

Grant Number Total Budget Most Impacted and Distressed Budget

B-17-DM-48-0001 \$ 175,085.28 \$ 175,085.28

B-18-DP-48-0001 \$ 0.00 \$ 0.00

\$ 175,085.28 \$ 175,085.28 Total:

Other Funds: \$ 0.00

Total: \$ 175,085.28

Benefit Report Type:

Direct (Households)

Ancillary Activities

Proposed Beneficiaries	Total	Low	Mod	Low/Mod%
# Renter Households				0.0
# Owner Households	5			0.00
# of Households	5			0.00



of Singlefamily Units 5

of Multifamily Units 5

of Housing Units 5

Proposed budgets for organizations carrying out Activity:

Responsible Organization Organization Type
Orange County Units

Location Description:

Activities shall take place in Orange County. Zip Codes 77611, 77630, 77632, 77639 and 77662.

Activity Description:

Orange County will provide a buyout program for residential dwellings affected by Hurricane Harvey. Assistance will be provided to homeowners who are located in a floodplain or reside in a repetitive flood area and who agree to relocate to outside the floodplain or a location of reduced flood risk. These activities will meet the urgent need national objective.

Environmental Assessment: UNDERWAY

Environmental Reviews: None

Activity Attributes: None

Activity Supporting Documents: None



Proposed Budget

\$ 175,085.28

Grantee Activity Number: LBAP_HMID_UN_20-066-048-

C526_OrangeCounty_RA

Activity Title: Buyout Program - Relocation Assistance

Activity Type:

Relocation payments and assistance

Project Number:

0007

Projected Start Date:

07/01/2020

Project Draw Block by HUD:

Not Blocked

Activity Draw Block by HUD:

Not Blocked

Block Drawdown By Grantee:

Not Blocked

National Objective:

Urgent Need: A community development need having a particular urgency because existing conditions pose a serious and immediate

threat to the health and welfare of the community

Activity Status:

Under Way

Project Title:

Local Buyout/Acquisition Program

Projected End Date:

12/31/2024

Project Draw Block Date by HUD:

08/18/2024 by Denise Hall

Activity Draw Block Date by HUD:

Total Budget:

Grant Number Total Budget Most Impacted and Distressed Budget

B-17-DM-48-0001 \$ 25,012.18 \$ 25,012.18

B-18-DP-48-0001 \$ 0.00 \$ 0.00

<u>Total:</u> **\$25,012.18 \$25,012.18**

Other Funds: \$ 0.00

Total: \$ 25,012.18

Benefit Report Type:

Direct (Households)

Ancillary Activities

Proposed Beneficiaries	Total	Low	Mod	Low/Mod%
# Renter Households				0.0
# Owner Households	5			0.00
# of Households	5			0.00



Proposed budgets for organizations carrying out Activity:

Responsible Organization Organization Type Proposed Budget

Orange County Unknown \$ 25,012.18

Location Description:

Activities shall take place in Orange County. Zip Codes 77611, 77630, 77632, 77639 and 77662.

None

Activity Description:

Environmental Reviews:

Orange County will provide a buyout program for residential dwellings affected by Hurricane Harvey. Assistance will be provided to homeowners who are located in a floodplain or reside in a repetitive flood area and who agree to relocate to outside the floodplain or a location of reduced flood risk. These activities will meet the urgent need national objective.

Environmental Assessment:	UNDERWAY

Activity Attributes: None

Activity Supporting Documents: None	



Grantee Activity Number: LBAP_SMID_LMA_20-066-033-

C229 GonzalesCounty

Activity Title: Buyout Program

Activity Type:

Acquisition - buyout of residential properties

Project Number:

0007

Projected Start Date:

02/05/2020

Project Draw Block by HUD:

Not Blocked

Activity Draw Block by HUD:

Not Blocked

Block Drawdown By Grantee:

Not Blocked

National Objective:

Low/Mod: Benefit to low- and moderate-income persons/families

Activity Status:

Under Way

Project Title:

Local Buyout/Acquisition Program

Projected End Date:

04/30/2023

Project Draw Block Date by HUD:

08/18/2024 by Denise Hall

Activity Draw Block Date by HUD:

08/18/2024 by Denise Hall

Total Budget:

Grant Number Total Budget Most Impacted and Distressed Budget

B-17-DM-48-0001 \$ 1,298,832.46 \$ 0.00
B-18-DP-48-0001 \$ 0.00 \$ 0.00

Total: \$ 1,298,832.46 \$ 0.00

Other Funds: \$ 0.00

Total: \$ 1,298,832.46

Benefit Report Type:

Direct (Households)

Ancillary Activities

None

 Proposed Beneficiaries
 Total
 Low
 Mod
 Low/Mod%

 # Owner Households
 5
 5
 100.00

 # of Households
 5
 5
 100.00



Activity funds eligible for DREF (Ike Only)

Total acquisition compensation to owners

of Parcels acquired voluntarily

of Parcels acquired by admin settlement

of Parcels acquired by condemnation

of Properties

Proposed budgets for organizations carrying out Activity:

Gonzales County Local Government \$1,298,832.46

Location Description:

Activities shall take place in Gonzales County. Zip Codes 78122, 78140, 78159, 78604, 78614, 78629, 78632, 78658, 78677 and 78959.

Activity Description:

Gonzales County will provide an buyout program for residential dwellings affected by Hurricane Harvey. Assistance will be provided to homeowners who are located in a floodplain or reside in a repetitive flood area and who agree to relocate to outside the floodplain or a location of reduced flood risk. These activities will meet low to moderate income national objective.

Environmental Assessment: UNDERWAY

Environmental Reviews: None

Activity Attributes: None



Grantee Activity Number: LBAP_SMID_LMB_20-066-002-

B957 AustinCounty

Activity Title: Buyout Program

Activity Type:

Acquisition - buyout of residential properties

Project Number:

0007

Projected Start Date:

11/04/2019

Project Draw Block by HUD:

Not Blocked

Activity Draw Block by HUD:

Not Blocked

Block Drawdown By Grantee:

Not Blocked

National Objective:

Low/Mod: Benefit to low- and moderate-income persons/families

Activity Status:

Under Way

Project Title:

Local Buyout/Acquisition Program

Projected End Date:

10/31/2024

Project Draw Block Date by HUD:

08/18/2024 by Denise Hall

Activity Draw Block Date by HUD:

08/18/2024 by Denise Hall

Total Budget:

Grant Number Total Budget Most Impacted and Distressed Budget

B-17-DM-48-0001 \$ 1,049,083.00 \$ 0.00
B-18-DP-48-0001 \$ 0.00 \$ 0.00

Total: \$ 1,049,083.00 \$ 0.00

Other Funds: \$ 0.00

Total: \$ 1,049,083.00

Benefit Report Type:

Direct (Households)

Ancillary Activities

None

Proposed BeneficiariesTotalLowModLow/Mod%# Owner Households3100.00# of Households33100.00



Activity funds eligible for DREF (Ike Only)

Total acquisition compensation to owners

of Parcels acquired voluntarily

of Parcels acquired by admin settlement

of Parcels acquired by condemnation

of Properties

Proposed budgets for organizations carrying out Activity:

Responsible OrganizationOrganization TypeProposed BudgetAustin CountyLocal Government\$ 1,049,083.00

Location Description:

Activities shall take place in Austin County. Zip Codes 77418, 77452, 77473, 77474, 77485,78931, 78933, 78944 and 78950.

Activity Description:

Austin County will provide a buyout program for residential dwellings affected by Hurricane Harvey. Assistance will be provided to homeowners who are located in a floodplain or reside in a repetitive flood area and who agree to relocate to outside the floodplain or a location of reduced flood risk. These activities will meet low to moderate income national objective.

Environmental Assessment: UNDERWAY

Environmental Reviews: None

Activity Attributes: None



Grantee Activity Number: LBAP_SMID_LMB_20-066-003-

B966 GrimesCounty

Activity Title: Buyout Program

Activity Type:

Acquisition - buyout of residential properties

Project Number:

0007

Projected Start Date:

11/06/2019

Project Draw Block by HUD:

Not Blocked

Activity Draw Block by HUD:

Not Blocked

Block Drawdown By Grantee:

Not Blocked

National Objective:

Low/Mod: Benefit to low- and moderate-income persons/families

Activity Status:

Under Way

Project Title:

Local Buyout/Acquisition Program

Projected End Date:

12/31/2023

Project Draw Block Date by HUD:

08/18/2024 by Denise Hall

Activity Draw Block Date by HUD:

08/18/2024 by Denise Hall

Total Budget:

Grant Number Total Budget Most Impacted and Distressed Budget

B-17-DM-48-0001 \$ 1,232,357.98 \$ 0.00
B-18-DP-48-0001 \$ 0.00 \$ 0.00

Total: \$ 1,232,357.98 \$ 0.00

Other Funds: \$ 0.00

Total: \$ 1,232,357.98

Benefit Report Type:

Direct (Households)

Ancillary Activities

None

 Proposed Beneficiaries
 Total
 Low
 Mod
 Low/Mod%

 # Owner Households
 17
 17
 100.00

 # of Households
 17
 17
 100.00



Activity funds eligible for DREF (Ike Only)

Total acquisition compensation to owners

of Parcels acquired voluntarily

of Parcels acquired by admin settlement

of Parcels acquired by condemnation

of Properties

Proposed budgets for organizations carrying out Activity:

Grimes County Local Government \$ 1,232,357.98

Location Description:

Activities shall take place in Grimes County. Zip Codes 77363, 77381, 77484, 77830, 77831, 77861, 77868, 77873, 77875 and 77876.

Activity Description:

Grimes County will provide a buyout program for residential dwellings affected by Hurricane Harvey. Assistance will be provided to homeowners who are located in a floodplain or reside in a repetitive flood area and who agree to relocate to outside the floodplain or a location of reduced flood risk. These activities will meet low to moderate income national objective.

Environmental Assessment: UNDERWAY

Environmental Reviews: None

Activity Attributes: None



Grantee Activity Number: LBAP_SMID_LMB_20-066-011-

C074 WallerCounty

Activity Title: Buyout Program

Activity Type:

Acquisition - buyout of residential properties

Project Number:

0007

Projected Start Date:

11/20/2019

Project Draw Block by HUD:

Not Blocked

Activity Draw Block by HUD:

Not Blocked

Block Drawdown By Grantee:

Not Blocked

National Objective:

Low/Mod: Benefit to low- and moderate-income persons/families

Activity Status:

Under Way

Project Title:

Local Buyout/Acquisition Program

Projected End Date:

01/31/2024

Project Draw Block Date by HUD:

08/18/2024 by Denise Hall

Activity Draw Block Date by HUD:

08/18/2024 by Denise Hall

Total Budget:

Grant Number Total Budget Most Impacted and Distressed Budget

B-17-DM-48-0001 \$ 1,451,057.29 \$ 0.00
B-18-DP-48-0001 \$ 0.00 \$ 0.00

Total: \$ 1,451,057.29 \$ 0.00

Other Funds: \$ 0.00

Total: \$ 1,451,057.29

Benefit Report Type:

Direct (Households)

Ancillary Activities

None

Proposed Beneficiaries	Total	Low	Mod	Low/Mod%
# Renter Households				0.0
# Owner Households	10		10	100.00
# of Households	10		10	100.00

Proposed Accomplishments Total



# of Singlefamily Units	10
-------------------------	----

of Multifamily Units

of Housing Units 10

Activity funds eligible for DREF (Ike Only)

Total acquisition compensation to owners

of Parcels acquired voluntarily

of Parcels acquired by admin settlement

of Parcels acquired by condemnation

of Properties

Proposed budgets for organizations carrying out Activity:

Responsible OrganizationOrganization TypeProposed BudgetWaller CountyUnknown\$ 1,451,057.29

Location Description:

Activities shall take place in Waller County. Zip Codes 77355, 77423, 77445, 77446, 77447, 77466, 77484 and 77493.

Activity Description:

Waller County will provide a buyout program for residential dwellings affected by Hurricane Harvey. Assistance will be provided to homeowners who are located in a floodplain or reside in a repetitive flood area and who agree to relocate to outside the floodplain or a location of reduced flood risk. These activities will meet low to moderate income national objective.

Environmental	Assessment:	

Environmental Reviews: None

Activity Attributes: None



Grantee Activity Number: LBAP_SMID_LMB_20-066-012-

C094 CaldwellCounty

Activity Title: Buyout Program

Activity Type:

Acquisition - buyout of residential properties

Project Number:

0007

Projected Start Date:

11/22/2019

Project Draw Block by HUD:

Not Blocked

Activity Draw Block by HUD:

Not Blocked

Block Drawdown By Grantee:

Not Blocked

National Objective:

Low/Mod: Benefit to low- and moderate-income persons/families

Activity Status:

Under Way

Project Title:

Local Buyout/Acquisition Program

Projected End Date:

11/30/2023

Project Draw Block Date by HUD:

08/18/2024 by Denise Hall

Activity Draw Block Date by HUD:

08/18/2024 by Denise Hall

Total Budget:

Grant Number Total Budget Most Impacted and Distressed Budget

B-17-DM-48-0001 \$ 950,850.25 \$ 0.00
B-18-DP-48-0001 \$ 0.00 \$ 0.00

Total: \$ 950,850.25 \$ 0.00

Other Funds: \$ 0.00

Total: \$ 950,850.25

Benefit Report Type:

Direct (Households)

Ancillary Activities

None

 Proposed Beneficiaries
 Total
 Low
 Mod
 Low/Mod%

 # Owner Households
 5
 5
 100.00

 # of Households
 5
 5
 100.00



Activity funds eligible for DREF (Ike Only)

Total acquisition compensation to owners

of Parcels acquired voluntarily

of Parcels acquired by admin settlement

of Parcels acquired by condemnation

of Properties

Proposed budgets for organizations carrying out Activity:

Responsible OrganizationOrganization TypeProposed BudgetCaldwell, County ofLocal Government\$ 950,850.25

Location Description:

Activities shall take place in Caldwell County. Zip Codes 78610, 78616, 78622, 78632, 78640, 78644, 78648, 78655, 78656, 78611, 78662 and 78953.

Activity Description:

Caldwell County will provide a buyout program for residential dwellings affected by Hurricane Harvey. Assistance will be provided to homeowners who are located in a floodplain or reside in a repetitive flood area and who agree to relocate to outside the floodplain or a location of reduced flood risk. These activities will meet low to moderate income national objective.

Environmental Assessment: UNDERWAY

Environmental Reviews: None

Activity Attributes: None



Grantee Activity Number: LBAP_SMID_LMB_20-066-014-C106_LeeCounty

Activity Title: Buyout Program

Activity Type:

Acquisition - buyout of residential properties

Project Number:

0007

Projected Start Date:

12/12/2019

Project Draw Block by HUD:

Not Blocked

Activity Draw Block by HUD:

Not Blocked

Block Drawdown By Grantee:

Not Blocked

National Objective:

Low/Mod: Benefit to low- and moderate-income persons/families

Activity Status:

Under Way

Project Title:

Local Buyout/Acquisition Program

Projected End Date:

11/30/2023

Project Draw Block Date by HUD:

08/18/2024 by Denise Hall

Activity Draw Block Date by HUD:

08/18/2024 by Denise Hall

Total Budget:

Grant Number Total Budget Most Impacted and Distressed Budget

B-17-DM-48-0001 \$ 901,000.00 \$ 0.00 B-18-DP-48-0001 \$ 0.00 \$ 0.00

<u>Total:</u> **\$ 901,000.00 \$ 0.00**

Other Funds: \$ 0.00

Total: \$ 901,000.00

Benefit Report Type:

Direct (Households)

Ancillary Activities

None

 Proposed Beneficiaries
 Total
 Low
 Mod
 Low/Mod%

 # Owner Households
 5
 5
 100.00

 # of Households
 5
 5
 100.00

Proposed AccomplishmentsTotal# of Singlefamily Units5# of Housing Units5



Activity funds eligible for DREF (Ike Only)

Total acquisition compensation to owners

of Parcels acquired voluntarily

of Parcels acquired by admin settlement

of Parcels acquired by condemnation

of Properties

Proposed budgets for organizations carrying out Activity:

Responsible OrganizationOrganization TypeProposed BudgetLee, County ofLocal Government\$ 901,000.00

Location Description:

Activities shall take place in Lee County. Zip Codes 76578, 77853, 78621, 78659, 78942, 78946, 78947 and 78948.

Activity Description:

Environmental Reviews:

Lee County will provide a buyout program for residential dwellings affected by Hurricane Harvey. Assistance will be provided to homeowners who are located in a floodplain or reside in a repetitive flood area and who agree to relocate to outside the floodplain or a location of reduced flood risk. These activities will meet low to moderate income national objective.

Environmental Assessment: UNDERWAY

Activity Attributes: None

Activity Supporting Documents: None



Grantee Activity Number: LBAP_SMID_LMB_20-066-016-

C112 TylerCounty

Activity Title: Buyout Program

Activity Type:

Acquisition - buyout of residential properties

Project Number:

0007

Projected Start Date:

11/26/2019

Project Draw Block by HUD:

Not Blocked

Activity Draw Block by HUD:

Not Blocked

Block Drawdown By Grantee:

Not Blocked

National Objective:

Low/Mod: Benefit to low- and moderate-income persons/families

Activity Status:

Under Way

Project Title:

Local Buyout/Acquisition Program

Projected End Date:

01/31/2024

Project Draw Block Date by HUD:

08/18/2024 by Denise Hall

Activity Draw Block Date by HUD:

08/18/2024 by Denise Hall

Total Budget:

Grant Number Total Budget Most Impacted and Distressed Budget

B-17-DM-48-0001 \$ 2,476,276.05 \$ 0.00
B-18-DP-48-0001 \$ 0.00 \$ 0.00

Total: \$ 2,476,276.05 \$ 0.00

Other Funds: \$ 0.00

Total: \$ 2,476,276.05

Benefit Report Type:

Direct (Households)

Ancillary Activities

None

 Proposed Beneficiaries
 Total
 Low
 Mod
 Low/Mod%

 # Owner Households
 27
 27
 100.00

 # of Households
 27
 27
 100.00



Activity funds eligible for DREF (Ike Only)

Total acquisition compensation to owners

of Parcels acquired voluntarily

of Parcels acquired by admin settlement

of Parcels acquired by condemnation

of Properties

Proposed budgets for organizations carrying out Activity:

Responsible Organization Organization Type Proposed Budget

Tyler County Unknown \$ 2,476,276.05

Location Description:

Activities shall take place in Tyler County. Zip Codes 75936, 75938, 75942, 75979, 77616, 77624, 77656, 77660, 77663 and 77664.

Activity Description:

Tyler County will provide a buyout program for residential dwellings affected by Hurricane Harvey. Assistance will be provided to homeowners who are located in a floodplain or reside in a repetitive flood area and who agree to relocate to outside the floodplain or a location of reduced flood risk. These activities will meet low to moderate income national objective.

Environmental Assessment: UNDERWAY

Environmental Reviews: None

Activity Attributes: None



Grantee Activity Number: LBAP_SMID_LMB_20-066-018-

C125 PolkCounty

Activity Title: Buyout Program

Activity Type:

Acquisition - buyout of residential properties

Project Number:

0007

Projected Start Date:

12/17/2019

Project Draw Block by HUD:

Not Blocked

Activity Draw Block by HUD:

Not Blocked

Block Drawdown By Grantee:

Not Blocked

National Objective:

Low/Mod: Benefit to low- and moderate-income persons/families

Activity Status:

Under Way

Project Title:

Local Buyout/Acquisition Program

Projected End Date:

11/30/2023

Project Draw Block Date by HUD:

08/18/2024 by Denise Hall

Activity Draw Block Date by HUD:

08/18/2024 by Denise Hall

Total Budget:

Grant Number Total Budget Most Impacted and Distressed Budget

B-17-DM-48-0001 \$ 3,323,510.40 \$ 0.00
B-18-DP-48-0001 \$ 0.00 \$ 0.00

Total: \$ 3,323,510.40 \$ 0.00

Other Funds: \$ 0.00

Total: \$ 3,323,510.40

Benefit Report Type:

Direct (Households)

Ancillary Activities

None

Proposed Beneficiaries	Total	Low	Mod	Low/Mod%
# Owner Households	35		35	100.00
# of Households	35		35	100.00



Activity funds eligible for DREF (Ike Only)

Total acquisition compensation to owners

of Parcels acquired voluntarily

of Parcels acquired by admin settlement

of Parcels acquired by condemnation

of Properties

Proposed budgets for organizations carrying out Activity:

Responsible Organization Organization Type Proposed Budget

Polk County Unknown \$ 3,323,510.40

Location Description:

Activities shall take place in Polk County. Zip Codes 75934, 75939, 75960, 77326, 77332, 77335, 77350, 77351, 77360 and 77399.

Activity Description:

Polk County will provide a buyout program for residential dwellings affected by Hurricane Harvey. Assistance will be provided to homeowners who are located in a floodplain or reside in a repetitive flood area and who agree to relocate to outside the floodplain or a location of reduced flood risk. These activities will meet low to moderate income national objective.

Environmental Assessment: UNDERWAY

Environmental Reviews: None

Activity Attributes: None



Grantee Activity Number: LBAP_SMID_LMB_20-066-026-

C215 MilamCounty

Activity Title: Buyout Program

Activity Type:

Acquisition - buyout of residential properties

Project Number:

0007

Projected Start Date:

02/05/2020

Project Draw Block by HUD:

Not Blocked

Activity Draw Block by HUD:

Not Blocked

Block Drawdown By Grantee:

Not Blocked

National Objective:

Low/Mod: Benefit to low- and moderate-income persons/families

Activity Status:

Under Way

Project Title:

Local Buyout/Acquisition Program

Projected End Date:

04/30/2024

Project Draw Block Date by HUD:

08/18/2024 by Denise Hall

Activity Draw Block Date by HUD:

08/18/2024 by Denise Hall

Total Budget:

Grant Number Total Budget Most Impacted and Distressed Budget

B-17-DM-48-0001 \$ 827,771.00 \$ 0.00
B-18-DP-48-0001 \$ 0.00 \$ 0.00

Total: \$ 827,771.00 \$ 0.00

Other Funds: \$ 0.00

Total: \$827,771.00

Benefit Report Type:

Direct (Households)

Ancillary Activities

None

Proposed BeneficiariesTotalLowModLow/Mod%# Owner Households88100.00# of Households88100.00



Activity funds eligible for DREF (Ike Only)

Total acquisition compensation to owners

of Parcels acquired voluntarily

of Parcels acquired by admin settlement

of Parcels acquired by condemnation

of Properties

Proposed budgets for organizations carrying out Activity:

Responsible Organization Organization Type Proposed Budget

Milam County Unknown \$827,771.00

Location Description:

Activities shall take place in Milam County. Zip Codes 76511, 76518, 76519, 76520, 76523, 76556, 76557, 76567, 76578 and 77857.

Activity Description:

Milam County will provide a buyout program for residential dwellings affected by Hurricane Harvey. Assistance will be provided to homeowners who are located in a floodplain or reside in a repetitive flood area and who agree to relocate to outside the floodplain or a location of reduced flood risk. These activities will meet low to moderate income national objective.

Environmental Assessment: UNDERWAY

Environmental Reviews: None

Activity Attributes: None



Grantee Activity Number: LBAP_SMID_LMB_20-066-027-

C220 GoliadCounty

Activity Title: Buyout Program

Activity Type:

Acquisition - buyout of residential properties

Project Number:

0007

Projected Start Date:

01/23/2020

Project Draw Block by HUD:

Not Blocked

Activity Draw Block by HUD:

Not Blocked

Block Drawdown By Grantee:

Not Blocked

National Objective:

Low/Mod: Benefit to low- and moderate-income persons/families

Activity Status:

Under Way

Project Title:

Local Buyout/Acquisition Program

Projected End Date:

04/30/2023

Project Draw Block Date by HUD:

08/18/2024 by Denise Hall

Activity Draw Block Date by HUD:

08/18/2024 by Denise Hall

Total Budget:

Grant Number Total Budget Most Impacted and Distressed Budget

B-17-DM-48-0001 \$ 1,180,596.96 \$ 0.00
B-18-DP-48-0001 \$ 0.00 \$ 0.00

Total: \$ 1,180,596.96 \$ 0.00

Other Funds: \$ 0.00

Total: \$ 1,180,596.96

Benefit Report Type:

Direct (Households)

Ancillary Activities

None

 Proposed Beneficiaries
 Total
 Low
 Mod
 Low/Mod%

 # Owner Households
 5
 5
 100.00

 # of Households
 5
 5
 100.00



Activity funds eligible for DREF (Ike Only)

Total acquisition compensation to owners

of Parcels acquired voluntarily

of Parcels acquired by admin settlement

of Parcels acquired by condemnation

of Properties

Proposed budgets for organizations carrying out Activity:

Goliad, County of Local Government \$1,180,596.96

Location Description:

Activities shall take place in Goliad County. Zip Codes 77905, 77960, 77963, 77993 and 78107.

Activity Description:

Goliad County will provide a buyout program for residential dwellings affected by Hurricane Harvey. Assistance will be provided to homeowners who are located in a floodplain or reside in a repetitive flood area and who agree to relocate to outside the floodplain or a location of reduced flood risk. These activities will meet low to moderate income national objective.

Environmental Assessment: UNDERWAY

Environmental Reviews: None

Activity Attributes: None



Grantee Activity Number: LBAP_SMID_LMB_20-066-028-

C222 BastropCounty

Activity Title: Buyout Program

Activity Type:

Acquisition - buyout of residential properties

Project Number:

0007

Projected Start Date:

02/05/2020

Project Draw Block by HUD:

Not Blocked

Activity Draw Block by HUD:

Not Blocked

Block Drawdown By Grantee:

Not Blocked

National Objective:

Low/Mod: Benefit to low- and moderate-income persons/families

Activity Status:

Under Way

Project Title:

Local Buyout/Acquisition Program

Projected End Date:

04/30/2024

Project Draw Block Date by HUD:

08/18/2024 by Denise Hall

Activity Draw Block Date by HUD:

08/18/2024 by Denise Hall

Total Budget:

Grant Number Total Budget Most Impacted and Distressed Budget

B-17-DM-48-0001 \$ 1,482,103.21 \$ 0.00
B-18-DP-48-0001 \$ 0.00 \$ 0.00

Total: \$ 1,482,103.21 \$ 0.00

Other Funds: \$ 0.00

Total: \$ 1,482,103.21

Benefit Report Type:

Direct (Households)

Ancillary Activities

None

Proposed BeneficiariesTotalLowModLow/Mod%# Owner Households88100.00# of Households88100.00

Proposed Accomplishments
of Singlefamily Units

8



of Housing Units 8

Activity funds eligible for DREF (Ike Only)

Total acquisition compensation to owners

of Parcels acquired voluntarily

of Parcels acquired by admin settlement

of Parcels acquired by condemnation

of Properties

Proposed budgets for organizations carrying out Activity:

Responsible OrganizationOrganization TypeProposed BudgetBastrop CountyLocal Government\$ 1,482,103.21

Location Description:

Activities shall take place in Bastrop County. Zip Codes 78602, 78612, 78616, 78617, 78621, 78650, 78653, 78659, 78662, 78941, 78953 and 78957.

Activity Description:

Bastrop County will provide a buyout program for residential dwellings affected by Hurricane Harvey. Assistance will be provided to homeowners who are located in a floodplain or reside in a repetitive flood area and who agree to relocate to outside the floodplain or a location of reduced flood risk. These activities will meet low to moderate income national objective.

Environmental Assessment: UNDERWAY

Environmental Reviews: None

Activity Attributes: None



Grantee Activity Number: LBAP SMID LMB 20-066-032-

C226_KarnesCounty

Activity Title: Buyout Program

Activity Type:

Acquisition - buyout of residential properties

Project Number:

0007

Projected Start Date:

02/14/2020

Project Draw Block by HUD:

Not Blocked

Activity Draw Block by HUD:

Not Blocked

Block Drawdown By Grantee:

Not Blocked

National Objective:

Low/Mod: Benefit to low- and moderate-income persons/families

Activity Status:

Under Way

Project Title:

Local Buyout/Acquisition Program

Projected End Date:

04/30/2023

Project Draw Block Date by HUD:

08/18/2024 by Denise Hall

Activity Draw Block Date by HUD:

08/18/2024 by Denise Hall

Total Budget:

Grant Number Total Budget Most Impacted and Distressed Budget

B-17-DM-48-0001 \$ 1,094,872.11 \$ 0.00
B-18-DP-48-0001 \$ 0.00 \$ 0.00

Total: \$ 1,094,872.11 \$ 0.00

Other Funds: \$ 0.00

Total: \$ 1,094,872.11

Benefit Report Type:

Direct (Households)

Ancillary Activities

None

Proposed BeneficiariesTotalLowModLow/Mod%# Owner Households99100.00# of Households99100.00

Proposed Accomplishments
of Singlefamily Units

5

Total



of Housing Units 9

Activity funds eligible for DREF (Ike Only)

Total acquisition compensation to owners

of Parcels acquired voluntarily

of Parcels acquired by admin settlement

of Parcels acquired by condemnation

of Properties

Proposed budgets for organizations carrying out Activity:

Responsible OrganizationOrganization TypeProposed BudgetKarnes, County ofLocal Government\$ 1,094,872.11

Location Description:

Activities shall take place in Karnes County. Zip Codes 78111, 78113, 78116 - 78119, 78144 and 78151.

Activity Description:

Karnes County will provide a buyout program for residential dwellings affected by Hurricane Harvey. Assistance will be provided to homeowners who are located in a floodplain or reside in a repetitive flood area and who agree to relocate to outside the floodplain or a location of reduced flood risk. These activities will meet low to moderate income national objective.

Environmental Assessment: UNDERWAY

Environmental Reviews: None

Activity Attributes: None



Grantee Activity Number: LBAP_SMID_LMH_20-066-002-

B957 AustinCounty RA

Activity Title: Buyout Program - Relocation Assistance

Activity Type:

Relocation payments and assistance

Project Number:

0007

Projected Start Date:

11/04/2019

Project Draw Block by HUD:

Not Blocked

Activity Draw Block by HUD:

Not Blocked

Block Drawdown By Grantee:

Not Blocked

National Objective:

Low/Mod: Benefit to low- and moderate-income persons/families

Activity Status:

Under Way

Project Title:

Local Buyout/Acquisition Program

Projected End Date:

10/31/2024

Project Draw Block Date by HUD:

08/18/2024 by Denise Hall

Activity Draw Block Date by HUD:

Total Budget:

Grant Number Total Budget Most Impacted and Distressed Budget

B-17-DM-48-0001 \$ 115,000.00 \$ 0.00
B-18-DP-48-0001 \$ 0.00 \$ 0.00

Total: \$ 115,000.00 \$ 0.00

Other Funds: \$ 0.00

Total: \$ 115,000.00

Benefit Report Type:

Direct (Households)

Ancillary Activities

Proposed Beneficiaries	Total	Low	Mod	Low/Mod%
# Renter Households				0.0
# Owner Households	3		3	100.00
# of Households	3		3	100.00



Responsible Organization

Organization Type

Proposed Budget

Austin County

Local Government

\$ 115,000.00

Location Description:

Activities shall take place in Austin County. Zip Codes 77418, 77452, 77473, 77474, 77485,78931, 78933, 78944 and 78950.

Activity Description:

Austin County will provide a buyout program for residential dwellings affected by Hurricane Harvey. Assistance will be provided to homeowners who are located in a floodplain or reside in a repetitive flood area and who agree to relocate to outside the floodplain or a location of reduced flood risk. These activities will meet the urgent need national objective.

Environmental Assessment: UNDERWAY

Environmental Reviews: None

Activity Attributes: None



Grantee Activity Number: LBAP_SMID_LMH_20-066-003-

B966 GrimesCounty DPA

Activity Title: Buyout Program - Down-Payment Assistance

Activity Type:

Homeownership Assistance to low- and moderate-income

Project Number:

0007

Projected Start Date:

11/06/2019

Project Draw Block by HUD:

Not Blocked

Activity Draw Block by HUD:

Not Blocked

Block Drawdown By Grantee:

Not Blocked

National Objective:

Low/Mod: Benefit to low- and moderate-income persons/families

Activity Status:

Under Way

Project Title:

Local Buyout/Acquisition Program

Projected End Date:

12/31/2023

Project Draw Block Date by HUD:

08/18/2024 by Denise Hall

Activity Draw Block Date by HUD:

08/18/2024 by Denise Hall

Total Budget:

Grant Number Total Budget Most Impacted and Distressed Budget

B-17-DM-48-0001 \$ 105,562.44 \$ 0.00
B-18-DP-48-0001 \$ 0.00 \$ 0.00

Total: \$ 105,562.44 \$ 0.00

Other Funds: \$ 0.00

Total: \$ 105,562.44

Benefit Report Type:

Direct (Households)

Ancillary Activities

None

 Proposed Beneficiaries
 Total
 Low
 Mod
 Low/Mod%

 # Owner Households
 17
 17
 100.00

 # of Households
 17
 17
 100.00

Proposed Accomplishments
of Singlefamily Units

17



of Housing Units 17

Proposed budgets for organizations carrying out Activity:

Responsible Organization Organization Type Proposed Budget

Grimes County Local Government \$ 105,562.44

Location Description:

Activities shall take place in Grimes County. Zip Codes 77363, 77381, 77484, 77830, 77831, 77861, 77868, 77873, 77875 and 77876.

Activity Description:

Grimes County will provide a buyout program for residential dwellings affected by Hurricane Harvey. Assistance will be provided to homeowners who are located in a floodplain or reside in a repetitive flood area and who agree to relocate to outside the floodplain or a location of reduced flood risk. These activities will meet low to moderate income national objective.

Environmental Assessment: UNDERWAY

Environmental Reviews: None

Activity Attributes: None



Grantee Activity Number: LBAP_SMID_LMH_20-066-003-

B966 GrimesCounty RA

Activity Title: Buyout Program - Relocation Assistance

Activity Type:

Relocation payments and assistance

Project Number:

0007

Projected Start Date:

11/06/2019

Project Draw Block by HUD:

Not Blocked

Activity Draw Block by HUD:

Not Blocked

Block Drawdown By Grantee:

Not Blocked

National Objective:

Low/Mod: Benefit to low- and moderate-income persons/families

Activity Status:

Under Way

Project Title:

Local Buyout/Acquisition Program

Projected End Date:

12/31/2022

Project Draw Block Date by HUD:

08/18/2024 by Denise Hall

Activity Draw Block Date by HUD:

08/18/2024 by Denise Hall

Total Budget:

Grant Number Total Budget Most Impacted and Distressed Budget

B-17-DM-48-0001 \$ 175,103.58 \$ 0.00
B-18-DP-48-0001 \$ 0.00 \$ 0.00

Total: \$ 175,103.58 \$ 0.00

Other Funds: \$ 0.00

Total: \$ 175,103.58

Benefit Report Type:

Direct (Households)

Ancillary Activities

Proposed Beneficiaries	Total	Low	Mod	Low/Mod%
# Owner Households	17		17	100.00
# of Households	17		17	100.00



Responsible Organization

Organization Type

Proposed Budget

Grimes County

Local Government

\$ 175,103.58

Location Description:

Activities shall take place in Grimes County. Zip Codes 77363, 77381, 77484, 77830, 77831, 77861, 77868, 77873, 77875 and 77876.

Activity Description:

Grimes County will provide a buyout program for residential dwellings affected by Hurricane Harvey. Assistance will be provided to homeowners who are located in a floodplain or reside in a repetitive flood area and who agree to relocate to outside the floodplain or a location of reduced flood risk. These activities will meet low to moderate income national objective.

Environmental Assessment: UNDERWAY

Environmental Reviews: None

Activity Attributes: None



Grantee Activity Number: LBAP_SMID_LMH_20-066-012-

C094_CaldwellCounty

Activity Title: Buyout Program - Relocation Assistance

Activity Type:

Relocation payments and assistance

Project Number:

0007

Projected Start Date:

11/22/2019

Project Draw Block by HUD:

Not Blocked

Activity Draw Block by HUD:

Not Blocked

Block Drawdown By Grantee:

Not Blocked

National Objective:

Low/Mod: Benefit to low- and moderate-income persons/families

Activity Status:

Under Way

Project Title:

Local Buyout/Acquisition Program

Projected End Date:

11/30/2023

Project Draw Block Date by HUD:

08/18/2024 by Denise Hall

Activity Draw Block Date by HUD:

08/18/2024 by Denise Hall

Total Budget:

Grant Number Total Budget Most Impacted and Distressed Budget

B-17-DM-48-0001 \$ 50,044.75 \$ 0.00 B-18-DP-48-0001 \$ 0.00 \$ 0.00 Total: \$ 50,044.75 \$ 0.00

Other Funds: \$ 0.00

Total: \$ 50,044.75

Benefit Report Type:

Direct (Households)

Ancillary Activities

Proposed Beneficiaries	Total	Low	Mod	Low/Mod%
# Owner Households	5		5	100.00
# of Households	5		5	100.00



Responsible Organization

Organization Type

Proposed Budget

Caldwell, County of

Local Government

\$ 50,044.75

Location Description:

Activities shall take place in Caldwell County. Zip Codes 78610, 78616, 78622, 78632, 78640, 78644, 78648, 78655, 78656, 78611, 78662 and 78953.

Activity Description:

Caldwell County will provide a buyout program for residential dwellings affected by Hurricane Harvey. Assistance will be provided to homeowners who are located in a floodplain or reside in a repetitive flood area and who agree to relocate to outside the floodplain or a location of reduced flood risk. These activities will meet low to moderate income national objective.

Environmental Assessment: UNDERWAY

Environmental Reviews: None

Activity Attributes: None



Grantee Activity Number: LBAP_SMID_LMH_20-066-014-

C106_LeeCounty_RA

Activity Title: Buyout Program - Relocation Assistance

Activity Type:

Relocation payments and assistance

Project Number:

0007

Projected Start Date:

12/12/2019

Project Draw Block by HUD:

Not Blocked

Activity Draw Block by HUD:

Not Blocked

Block Drawdown By Grantee:

Not Blocked

National Objective:

Low/Mod: Benefit to low- and moderate-income persons/families

Activity Status:

Under Way

Project Title:

Local Buyout/Acquisition Program

Projected End Date:

11/30/2023

Project Draw Block Date by HUD:

08/18/2024 by Denise Hall

Activity Draw Block Date by HUD:

08/18/2024 by Denise Hall

Total Budget:

Grant Number Total Budget Most Impacted and Distressed Budget

B-17-DM-48-0001 \$ 99,000.00 \$ 0.00
B-18-DP-48-0001 \$ 0.00 \$ 0.00

Total: \$ 99,000.00 \$ 0.00

Other Funds: \$ 0.00

Total: \$ 99,000.00

Benefit Report Type:

Direct (Households)

Ancillary Activities

Proposed Beneficiaries	Total	Low	Mod	Low/Mod%
# Owner Households	5		5	100.00
# of Households	5		5	100.00



Responsible Organization

Organization Type

Proposed Budget

Lee, County of

Local Government

\$ 99,000.00

Location Description:

Activities shall take place in Lee County. Zip Codes 76578, 77853, 78621, 78659, 78942, 78946, 78947 and 78948.

Activity Description:

Lee County will provide a buyout program for residential dwellings affected by Hurricane Harvey. Assistance will be provided to homeowners who are located in a floodplain or reside in a repetitive flood area and who agree to relocate to outside the floodplain or a location of reduced flood risk. These activities will meet low to moderate income national objective.

Environmental Assessment: UNDERWAY

Environmental Reviews: None

Activity Attributes: None



Grantee Activity Number: LBAP_SMID_LMH_20-066-027-

C220 GoliadCounty RA

Activity Title: Buyout Program - Relocation Assistance

Activity Type:

Relocation payments and assistance

Project Number:

0007

Projected Start Date:

01/23/2020

Project Draw Block by HUD:

Not Blocked

Activity Draw Block by HUD:

Not Blocked

Block Drawdown By Grantee:

Not Blocked

National Objective:

Low/Mod: Benefit to low- and moderate-income persons/families

Activity Status:

Under Way

Project Title:

Local Buyout/Acquisition Program

Projected End Date:

04/30/2023

Project Draw Block Date by HUD:

08/18/2024 by Denise Hall

Activity Draw Block Date by HUD:

08/18/2024 by Denise Hall

Total Budget:

Grant Number Total Budget Most Impacted and Distressed Budget

B-17-DM-48-0001 \$ 138,689.20 \$ 0.00
B-18-DP-48-0001 \$ 0.00 \$ 0.00

Total: \$ 138,689.20 \$ 0.00

Other Funds: \$ 0.00

Total: \$ 138,689.20

Benefit Report Type:

Direct (Households)

Ancillary Activities

Proposed Beneficiaries	Total	Low	Mod	Low/Mod%
# Owner Households	5		5	100.00
# of Households	5		5	100.00



Responsible Organization

Organization Type

Proposed Budget

Goliad, County of

Local Government

\$ 138,689.20

Location Description:

Activities shall take place in Goliad County. Zip Codes 77905, 77960, 77963, 77993 and 78107.

Activity Description:

Goliad County will provide a buyout program for residential dwellings affected by Hurricane Harvey. Assistance will be provided to homeowners who are located in a floodplain or reside in a repetitive flood area and who agree to relocate to outside the floodplain or a location of reduced flood risk. These activities will meet low to moderate income national objective.

Environmental Assessment: UNDERWAY

Environmental Reviews: None

Activity Attributes: None



Grantee Activity Number: LBAP_SMID_LMH_20-066-032-

C226 KarnesCounty

Activity Title: Buyout Program - Relocation Assistance

Activity Type:

Relocation payments and assistance

Project Number:

0007

Projected Start Date:

02/14/2020

Project Draw Block by HUD:

Not Blocked

Activity Draw Block by HUD:

Not Blocked

Block Drawdown By Grantee:

Not Blocked

National Objective:

Low/Mod: Benefit to low- and moderate-income persons/families

Activity Status:

Under Way

Project Title:

Local Buyout/Acquisition Program

Projected End Date:

04/30/2023

Project Draw Block Date by HUD:

08/18/2024 by Denise Hall

Activity Draw Block Date by HUD:

08/18/2024 by Denise Hall

Total Budget:

Grant Number Total Budget Most Impacted and Distressed Budget

B-17-DM-48-0001 \$ 198,502.86 \$ 0.00
B-18-DP-48-0001 \$ 0.00 \$ 0.00

Total: \$ 198,502.86 \$ 0.00

Other Funds: \$ 0.00

Total: \$ 198,502.86

Benefit Report Type:

Direct (Households)

Ancillary Activities

Proposed Beneficiaries	Total	Low	Mod	Low/Mod%
# Owner Households	9		9	100.00
# of Households	9		9	100.00



Responsible Organization

Organization Type

Proposed Budget

Karnes, County of

Local Government

\$ 198,502.86

Location Description:

Activities shall take place in Karnes County. Zip Codes 78111, 78113, 78116 - 78119, 78144 and 78151.

Activity Description:

Karnes County will provide a buyout program for residential dwellings affected by Hurricane Harvey. Assistance will be provided to homeowners who are located in a floodplain or reside in a repetitive flood area and who agree to relocate to outside the floodplain or a location of reduced flood risk. These activities will meet low to moderate income national objective.

Environmental Assessment: UNDERWAY

Environmental Reviews: None

Activity Attributes: None



Grantee Activity Number: LBAP_SMID_LMH_20-066-033-

C229 GonzalesCounty

Activity Title: Buyout Program - Relocation Assistance

Activity Type:

Relocation payments and assistance

Project Number:

0007

Projected Start Date:

02/05/2020

Project Draw Block by HUD:

Not Blocked

Activity Draw Block by HUD:

Not Blocked

Block Drawdown By Grantee:

Not Blocked

National Objective:

Low/Mod: Benefit to low- and moderate-income persons/families

Activity Status:

Under Way

Project Title:

Local Buyout/Acquisition Program

Projected End Date:

04/30/2023

Project Draw Block Date by HUD:

08/18/2024 by Denise Hall

Activity Draw Block Date by HUD:

08/18/2024 by Denise Hall

Total Budget:

Grant Number Total Budget Most Impacted and Distressed Budget

B-17-DM-48-0001 \$ 83,033.99 \$ 0.00 B-18-DP-48-0001 \$ 0.00 \$ 0.00 Total: \$ 83,033.99 \$ 0.00

Other Funds: \$ 0.00

Total: \$83,033.99

Benefit Report Type:

Direct (Households)

Ancillary Activities

Proposed Beneficiaries	Total	Low	Mod	Low/Mod%
# Renter Households				0.0
# Owner Households	5		5	100.00
# of Households	5		5	100.00



Responsible Organization

Organization Type

Proposed Budget

Gonzales County

Local Government

\$ 83,033.99

Location Description:

Activities shall take place in Gonzales County. Zip Codes 78122, 78140, 78159, 78604, 78614, 78629, 78632, 78658, 78677 and 78959.

Activity Description:

Gonzales County will provide an buyout program for residential dwellings affected by Hurricane Harvey. Assistance will be provided to homeowners who are located in a floodplain or reside in a repetitive flood area and who agree to relocate to outside the floodplain or a location of reduced flood risk. These activities will meet low to moderate income national objective.

Environmental Assessment: UNDERWAY

Environmental Reviews: None

Activity Attributes: None



Grantee Activity Number: LBAP_SMID_LMHI_20-066-002-

B957 AustinCounty

Activity Title: Buyout Program - Housing Incentives

Activity Type:

Housing incentives to encourage resettlement

Project Number:

0007

Projected Start Date:

11/04/2019

Project Draw Block by HUD:

Not Blocked

Activity Draw Block by HUD:

Not Blocked

Block Drawdown By Grantee:

Not Blocked

National Objective:

Low/Mod: Benefit to low- and moderate-income persons/families

Activity Status:

Under Way

Project Title:

Local Buyout/Acquisition Program

Projected End Date:

10/31/2024

Project Draw Block Date by HUD:

08/18/2024 by Denise Hall

Activity Draw Block Date by HUD:

08/18/2024 by Denise Hall

Total Budget:

Grant Number Total Budget Most Impacted and Distressed Budget

B-17-DM-48-0001 \$ 135,263.37 \$ 0.00
B-18-DP-48-0001 \$ 0.00 \$ 0.00

Total: \$ 135,263.37 \$ 0.00

Other Funds: \$ 0.00

Total: \$ 135,263.37

Benefit Report Type:

Direct (Households)

Ancillary Activities

None

Proposed Beneficiaries	Total	Low	Mod	Low/Mod%
# Renter Households				0.0
# Owner Households	3		3	100.00
# of Households	3		3	100.00

Proposed Accomplishments Total



# of Singlefamily Units	3
# of Multifamily Units	
# of Housing Units	3

None

None

Responsible OrganizationOrganization TypeProposed BudgetAustin CountyLocal Government\$ 135,263.37

Location Description:

Activities shall take place in Austin County. Zip Codes 77418, 77452, 77473, 77474, 77485,78931, 78933, 78944 and 78950.

Activity Description:

Environmental Reviews:

Activity Attributes:

Austin County will provide a buyout program for residential dwellings affected by Hurricane Harvey. Assistance will be provided to homeowners who are located in a floodplain or reside in a repetitive flood area and who agree to relocate to outside the floodplain or a location of reduced flood risk. These activities will meet low to moderate income national objective.

nocapiani oi a location oi rocacca noca i	ion. Those delivines will meet less to measure meetic handing expedition.
Environmental Assessment:	UNDERWAY



Grantee Activity Number: LBAP SMID LMHI 20-066-011-

C074 WallerCounty

Activity Title: Buyout Program - Housing Incentives

Activity Type:

Housing incentives to encourage resettlement

Project Number:

0007

Projected Start Date:

11/20/2019

Project Draw Block by HUD:

Not Blocked

Activity Draw Block by HUD:

Not Blocked

Block Drawdown By Grantee:

Not Blocked

National Objective:

Low/Mod: Benefit to low- and moderate-income persons/families

Activity Status:

Under Way

Project Title:

Local Buyout/Acquisition Program

Projected End Date:

01/31/2024

Project Draw Block Date by HUD:

08/18/2024 by Denise Hall

Activity Draw Block Date by HUD:

08/18/2024 by Denise Hall

Total Budget:

Grant Number Total Budget Most Impacted and Distressed Budget

B-17-DM-48-0001 \$ 182,406.72 \$ 0.00
B-18-DP-48-0001 \$ 0.00 \$ 0.00

Total: \$ 182,406.72 \$ 0.00

Other Funds: \$ 0.00

Total: \$ 182,406.72

Benefit Report Type:

Direct (Households)

Ancillary Activities

None

Proposed Beneficiaries	Total	Low	Mod	Low/Mod%
# Renter Households				0.0
# Owner Households	10		10	100.00
# of Households	10		10	100.00

Proposed Accomplishments Total



# of Singlefamily Units	10
# of Multifamily Units	
# of Housing Units	10

None

Responsible OrganizationOrganization TypeProposed BudgetWaller CountyUnknown\$ 182,406.72

Location Description:

Activities shall take place in Waller County. Zip Codes 77355, 77423, 77445, 77446, 77447, 77466, 77484 and 77493.

Activity Description:

Environmental Reviews:

Waller County will provide a buyout program for residential dwellings affected by Hurricane Harvey. Assistance will be provided to homeowners who are located in a floodplain or reside in a repetitive flood area and who agree to relocate to outside the floodplain or a location of reduced flood risk. These activities will meet low to moderate income national objective.

Environmental Assessment: UNDERWAY

Activity Attributes: None



Grantee Activity Number: LBAP_SMID_LMHI_20-066-026-

C215 MilamCounty

Activity Title: Buyout Program - Housing Incentives

Activity Type:

Housing incentives to encourage resettlement

Project Number:

0007

Projected Start Date:

02/05/2020

Project Draw Block by HUD:

Not Blocked

Activity Draw Block by HUD:

Not Blocked

Block Drawdown By Grantee:

Not Blocked

National Objective:

Low/Mod: Benefit to low- and moderate-income persons/families

Activity Status:

Under Way

Project Title:

Local Buyout/Acquisition Program

Projected End Date:

04/30/2024

Project Draw Block Date by HUD:

08/18/2024 by Denise Hall

Activity Draw Block Date by HUD:

08/18/2024 by Denise Hall

Total Budget:

Grant Number Total Budget Most Impacted and Distressed Budget

B-17-DM-48-0001 \$ 163,625.00 \$ 0.00
B-18-DP-48-0001 \$ 0.00 \$ 0.00

Total: \$ 163,625.00 \$ 0.00

Other Funds: \$ 0.00

Total: \$ 163,625.00

Benefit Report Type:

Direct (Households)

Ancillary Activities

None

Proposed Beneficiaries	Total	Low	Mod	Low/Mod%
# Renter Households				0.0
# Owner Households	8		8	100.00
# of Households	8		8	100.00

Proposed Accomplishments Total



# or Singleramily Units		8	
# of Multifamily Units			
# of Housing Units		8	
Proposed budgets for or	ganizations carrying ou	ut Activity:	
Responsible Organization		Organization Type	Proposed Budge
Milam County		Unknown	\$ 163,625.00
Location Description:			
Activities shall take place in Milam and 77857.	County. Zip Codes 76511, 7651	8, 76519, 76520, 76523, 76556, 7655	7, 76567, 76577, 76578
Activity Description:			
to homeowners who are located in	a floodplain or reside in a repetit	is affected by Hurricane Harvey. Assist tive flood area and who agree to reloca eet low to moderate income national o	ate to outside the
Environmental Assessme	ent: UNDERWAY		
Environmental Reviews:	None		
Activity Attributes:	None		

None



Grantee Activity Number: LBAP_SMID_LMHI_20-066-028-

C222 BastropCounty

Activity Title: Buyout Program - Housing Incentives

Activity Type:

Housing incentives to encourage resettlement

Project Number:

0007

Projected Start Date:

02/05/2020

Project Draw Block by HUD:

Not Blocked

Activity Draw Block by HUD:

Not Blocked

Block Drawdown By Grantee:

Not Blocked

National Objective:

Low/Mod: Benefit to low- and moderate-income persons/families

Activity Status:

Under Way

Project Title:

Local Buyout/Acquisition Program

Projected End Date:

04/30/2024

Project Draw Block Date by HUD:

08/18/2024 by Denise Hall

Activity Draw Block Date by HUD:

08/18/2024 by Denise Hall

Total Budget:

Grant Number Total Budget Most Impacted and Distressed Budget

B-17-DM-48-0001 \$ 131,457.97 \$ 0.00
B-18-DP-48-0001 \$ 0.00 \$ 0.00

Total: \$ 131,457.97 \$ 0.00

Other Funds: \$ 0.00

Total: \$ 131,457.97

Benefit Report Type:

Direct (Households)

Ancillary Activities

None

Proposed Beneficiaries	Total	Low	Mod	Low/Mod%
# Renter Households				0.0
# Owner Households	8		8	100.00
# of Households	8		8	100.00

Proposed Accomplishments Total



# of Singlefamily Units		8	
# of Multifamily Units			
# of Housing Units		8	
Proposed budgets for organ	izations carrying out Activi	ity:	
Responsible Organization		Organization Type	Proposed Budge
Bastrop County		Local Government	\$ 131,457.97
Location Description:			
Activities shall take place in Bastrop Co. 78941, 78953 and 78957.	unty. Zip Codes 78602, 78612, 78616,	, 78617, 78621, 78650, 7865	53, 78659, 78662,
Activity Description:			
Bastrop County will provide a buyout proto homeowners who are located in a floo floodplain or a location of reduced flood	odplain or reside in a repetitive flood a	rea and who agree to reloca	ite to outside the
Environmental Assessment:	UNDERWAY		
Environmental Reviews:	None		

Activity Supporting Documents:	None

None



Activity Attributes:

Grantee Activity Number: LBAP SMID UN 20-066-002-

B957 AustinCounty

Activity Title: Buyout Program

Activity Type:

Acquisition - buyout of residential properties

Project Number:

0007

Projected Start Date:

11/04/2019

Project Draw Block by HUD:

Not Blocked

Activity Draw Block by HUD:

Not Blocked

Block Drawdown By Grantee:

Not Blocked

National Objective:

Urgent Need: A community development need having a particular urgency because existing conditions pose a serious and immediate

threat to the health and welfare of the community

Activity Status:

Under Way

Project Title:

Local Buyout/Acquisition Program

Projected End Date:

10/31/2024

Project Draw Block Date by HUD:

08/18/2024 by Denise Hall

Activity Draw Block Date by HUD:

08/18/2024 by Denise Hall

Total Budget:

Grant Number Total Budget Most Impacted and Distressed Budget

B-17-DM-48-0001 \$ 352,171.20 \$ 0.00 B-18-DP-48-0001 \$ 0.00 \$ 0.00 \$ 352,171.20 Total: \$ 0.00

Other Funds: \$ 0.00

Total: \$ 352,171.20

Benefit Report Type:

Direct (Households)

Ancillary Activities

Proposed Beneficiaries	Total	Low	Mod	Low/Mod%
# Renter Households				0.0
# Owner Households	2			0.00
# of Households	2			0.00



Proposed Accomplishments Total # of Singlefamily Units 2 # of Multifamily Units # of Housing Units 2 Activity funds eligible for DREF (Ike Only) Total acquisition compensation to owners # of Parcels acquired voluntarily # of Parcels acquired by admin settlement # of Parcels acquired by condemnation # of Properties Proposed budgets for organizations carrying out Activity: **Responsible Organization Organization Type Proposed Budget Austin County** Local Government \$ 352,171.20 **Location Description:** Activities shall take place in Austin County. Zip Codes 77418, 77452, 77473, 77474, 77485, 78931, 78933, 78944 and 78950. **Activity Description:** Austin County will provide a buyout program for residential dwellings affected by Hurricane Harvey. Assistance will be provided to homeowners who are located in a floodplain or reside in a repetitive flood area and who agree to relocate to outside the floodplain or a location of reduced flood risk. These activities will meet the urgent need national objective.



Environmental Assessment: UNDERWAY

None

None

Environmental Reviews:

Activity Supporting Documents:

Activity Attributes:

Grantee Activity Number: LBAP SMID UN 20-066-002-

B957 AustinCounty HI

Activity Title: Buyout Program - Housing Incentives

Activity Type:

Housing incentives to encourage resettlement

Project Number:

0007

Projected Start Date:

11/04/2019

Project Draw Block by HUD:

Not Blocked

Activity Draw Block by HUD:

Not Blocked

Block Drawdown By Grantee:

Not Blocked

National Objective:

Urgent Need: A community development need having a particular urgency because existing conditions pose a serious and immediate

threat to the health and welfare of the community

Activity Status:

Under Way

Project Title:

Local Buyout/Acquisition Program

Projected End Date:

10/31/2024

Project Draw Block Date by HUD:

08/18/2024 by Denise Hall

Activity Draw Block Date by HUD:

08/18/2024 by Denise Hall

Total Budget:

Grant Number Total Budget Most Impacted and Distressed Budget

B-17-DM-48-0001 \$ 31.43 \$ 0.00 B-18-DP-48-0001 \$ 0.00 \$ 0.00 \$ 31.43 \$ 0.00 Total:

Other Funds: \$ 0.00 Total: \$ 31.43

Benefit Report Type:

Direct (Households)

Ancillary Activities

Proposed Beneficiaries	Total	Low	Mod	Low/Mod%
# Renter Households				0.0
# Owner Households	1			0.00
# of Households	1			0.00



Proposed AccomplishmentsTotal# of Singlefamily Units1# of Multifamily Units1# of Housing Units1

Proposed budgets for organizations carrying out Activity:

None

Responsible OrganizationOrganization TypeProposed BudgetAustin CountyLocal Government\$ 31.43

Location Description:

Activities shall take place in Austin County. Zip Codes 77418, 77452, 77473, 77474, 77485,78931, 78933, 78944 and 78950.

Activity Description:

Environmental Reviews:

Austin County will provide a buyout program for residential dwellings affected by Hurricane Harvey. Assistance will be provided to homeowners who are located in a floodplain or reside in a repetitive flood area and who agree to relocate to outside the floodplain or a location of reduced flood risk. These activities will meet the urgent need national objective.

Environmental Assessment: UNDERWAY

Activity Attributes: None



Grantee Activity Number: LBAP_SMID_UN_20-066-002-

B957 AustinCounty RA

Activity Title: Buyout Program - Relocation Assistance

Activity Type:

Relocation payments and assistance

Project Number:

0007

Projected Start Date:

11/04/2019

Project Draw Block by HUD:

Not Blocked

Activity Draw Block by HUD:

Not Blocked

Block Drawdown By Grantee:

Not Blocked

National Objective:

Urgent Need: A community development need having a particular urgency because existing conditions pose a serious and immediate

threat to the health and welfare of the community

Activity Status:

Under Way

Project Title:

Local Buyout/Acquisition Program

Projected End Date:

10/31/2024

Project Draw Block Date by HUD:

08/18/2024 by Denise Hall

Activity Draw Block Date by HUD:

Total Budget:

Grant Number Total Budget Most Impacted and Distressed Budget

B-17-DM-48-0001 \$ 5,000.00 \$ 0.00
B-18-DP-48-0001 \$ 0.00 \$ 0.00

Total: \$ 5,000.00 \$ 0.00

Other Funds: \$ 0.00

Total: \$ 5,000.00

Benefit Report Type:

Direct (Households)

Ancillary Activities

Proposed Beneficiaries	Total	Low	Mod	Low/Mod%
# Renter Households				0.0
# Owner Households	2			0.00
# of Households	2			0.00



Responsible Organization

Organization Type

Proposed Budget

Austin County

Local Government

\$ 5,000.00

Location Description:

Activities shall take place in Austin County. Zip Codes 77418, 77452, 77473, 77474, 77485,78931, 78933, 78944 and 78950.

Activity Description:

Austin County will provide a buyout program for residential dwellings affected by Hurricane Harvey. Assistance will be provided to homeowners who are located in a floodplain or reside in a repetitive flood area and who agree to relocate to outside the floodplain or a location of reduced flood risk. These activities will meet the urgent need national objective.

Environmental Assessment: UNDERWAY

Environmental Reviews: None

Activity Attributes: None



Grantee Activity Number: LBAP SMID UN 20-066-011-

C074 WallerCounty

Activity Title: Buyout Program

Activity Type:

Acquisition - buyout of residential properties

Project Number:

0007

Projected Start Date:

11/20/2019

Project Draw Block by HUD:

Not Blocked

Activity Draw Block by HUD:

Not Blocked

Block Drawdown By Grantee:

Not Blocked

National Objective:

Urgent Need: A community development need having a particular urgency because existing conditions pose a serious and immediate

threat to the health and welfare of the community

Activity Status:

Under Way

Project Title:

Local Buyout/Acquisition Program

Projected End Date:

01/31/2024

Project Draw Block Date by HUD:

08/18/2024 by Denise Hall

Activity Draw Block Date by HUD:

08/18/2024 by Denise Hall

Total Budget:

Grant Number Total Budget Most Impacted and Distressed Budget

B-17-DM-48-0001 \$ 540,017.51 \$ 0.00 B-18-DP-48-0001 \$ 0.00 \$ 0.00 \$ 540,017.51 Total: \$ 0.00

Other Funds: \$ 0.00

Total: \$ 540,017.51

Benefit Report Type:

Direct (Households)

Ancillary Activities

Proposed Beneficiaries	Total	Low	Mod	Low/Mod%
# Renter Households				0.0
# Owner Households	4			0.00
# of Households	4			0.00



Proposed Accomplishments Total # of Singlefamily Units 4 # of Multifamily Units # of Housing Units Activity funds eligible for DREF (Ike Only) Total acquisition compensation to owners # of Parcels acquired voluntarily # of Parcels acquired by admin settlement # of Parcels acquired by condemnation # of Properties Proposed budgets for organizations carrying out Activity: **Responsible Organization Organization Type Proposed Budget** Waller County Unknown \$ 540,017.51 **Location Description:** Activities shall take place in Waller County. Zip Codes 77355, 77423, 77445, 77446, 77447, 77466, 77484 and 77493. **Activity Description:** Waller County will provide a buyout program for residential dwellings affected by Hurricane Harvey. Assistance will be provided to homeowners who are located in a floodplain or reside in a repetitive flood area and who agree to relocate to outside the floodplain or a location of reduced flood risk. These activities will meet the urgent need national objective. **Environmental Assessment: UNDERWAY Environmental Reviews:**

None

None



Activity Attributes:

Activity Supporting Documents:

Grantee Activity Number: LBAP SMID UN 20-066-011-

C074_WallerCounty HI

Activity Title: Buyout Program - Housing Incentives

Activity Type:

Housing incentives to encourage resettlement

Project Number:

0007

Projected Start Date:

11/20/2019

Project Draw Block by HUD:

Not Blocked

Activity Draw Block by HUD:

Not Blocked

Block Drawdown By Grantee:

Not Blocked

National Objective:

Urgent Need: A community development need having a particular urgency because existing conditions pose a serious and immediate

threat to the health and welfare of the community

Activity Status:

Under Way

Project Title:

Local Buyout/Acquisition Program

Projected End Date:

01/31/2024

Project Draw Block Date by HUD:

08/18/2024 by Denise Hall

Activity Draw Block Date by HUD:

08/18/2024 by Denise Hall

Total Budget:

Grant Number Total Budget Most Impacted and Distressed Budget

B-17-DM-48-0001 \$ 71,428.48 \$ 0.00 B-18-DP-48-0001 \$ 0.00 \$ 0.00 \$ 71,428.48 Total: \$ 0.00

Other Funds: \$ 0.00

Total: \$ 71,428.48

Benefit Report Type:

Direct (Households)

Ancillary Activities

Proposed Beneficiaries	Total	Low	Mod	Low/Mod%
# Renter Households				0.0
# Owner Households	4			0.00
# of Households	4			0.00



Proposed Accomplishments

of Singlefamily Units

of Multifamily Units

of Housing Units

4

Proposed budgets for organizations carrying out Activity:

Responsible OrganizationOrganization TypeProposed BudgetWaller CountyUnknown\$ 71,428.48

Location Description:

Activities shall take place in Waller County. Zip Codes 77355, 77423, 77445, 77446, 77447, 77466, 77484 and 77493.

Activity Description:

Waller County will provide a buyout program for residential dwellings affected by Hurricane Harvey. Assistance will be provided to homeowners who are located in a floodplain or reside in a repetitive flood area and who agree to relocate to outside the floodplain or a location of reduced flood risk. These activities will meet the urgent need national objective.

Environmental Assessment: UNDERWAY

Environmental Reviews: None

Activity Attributes: None

Activity Supporting Documents: None



Grantee Activity Number: LBAP_SMID_UN_20-066-016-

C112_TylerCounty

Activity Title: Buyout Program

Activity Type:

Acquisition - buyout of residential properties

Project Number:

0007

Projected Start Date:

11/26/2019

Project Draw Block by HUD:

Not Blocked

Activity Draw Block by HUD:

Not Blocked

Block Drawdown By Grantee:

Not Blocked

National Objective:

Urgent Need: A community development need having a particular urgency because existing conditions pose a serious and immediate

threat to the health and welfare of the community

Activity Status:

Under Way

Project Title:

Local Buyout/Acquisition Program

Projected End Date:

01/31/2024

Project Draw Block Date by HUD:

08/18/2024 by Denise Hall

Activity Draw Block Date by HUD:

08/18/2024 by Denise Hall

Total Budget:

Grant Number Total Budget Most Impacted and Distressed Budget

B-17-DM-48-0001 \$ 1,011,000.95 \$ 0.00
B-18-DP-48-0001 \$ 0.00 \$ 0.00

Total: \$ 1,011,000.95 \$ 0.00

Other Funds: \$ 0.00

Total: \$ 1,011,000.95

Benefit Report Type:

Direct (Households)

Ancillary Activities

Proposed Beneficiaries	Total	Low	Mod	Low/Mod%
# Renter Households				0.0
# Owner Households	11			0.00
# of Households	11			0.00



Proposed Accomplishments Total # of Singlefamily Units 11 # of Multifamily Units # of Housing Units 11 Activity funds eligible for DREF (Ike Only) Total acquisition compensation to owners # of Parcels acquired voluntarily # of Parcels acquired by admin settlement # of Parcels acquired by condemnation # of Properties Proposed budgets for organizations carrying out Activity: **Responsible Organization Organization Type Proposed Budget** Tyler County Unknown \$1,011,000.95 **Location Description:** Activities shall take place in Tyler County. Zip Codes 75936, 75938, 75942, 75979, 77616, 77624, 77656, 77660, 77663 and 77664. **Activity Description:** Tyler County will provide a buyout program for residential dwellings affected by Hurricane Harvey. Assistance will be provided to homeowners who are located in a floodplain or reside in a repetitive flood area and who agree to relocate to outside the floodplain or a location of reduced flood risk. These activities will meet the urgent need national objective. **Environmental Assessment: UNDERWAY**

None

None



Environmental Reviews:

Activity Supporting Documents:

Activity Attributes:



Grantee Activity Number: LBAP SMID UN 20-066-018-C125 PolkCounty

Activity Title: Buyout Program

Activity Type:

Acquisition - buyout of residential properties

Project Number:

0007

Projected Start Date:

12/17/2019

Project Draw Block by HUD:

Not Blocked

Activity Draw Block by HUD:

Not Blocked

Block Drawdown By Grantee:

Not Blocked

National Objective:

Urgent Need: A community development need having a particular urgency because existing conditions pose a serious and immediate

threat to the health and welfare of the community

Activity Status:

Under Way

Project Title:

Local Buyout/Acquisition Program

Projected End Date:

11/30/2023

Project Draw Block Date by HUD:

08/18/2024 by Denise Hall

Activity Draw Block Date by HUD:

08/18/2024 by Denise Hall

Total Budget:

Most Impacted and Distressed Budget Grant Number Total Budget

B-17-DM-48-0001 \$ 1,424,361.60 \$ 0.00 B-18-DP-48-0001 \$ 0.00 \$ 0.00 Total: \$ 1,424,361.60 \$ 0.00

Other Funds: \$ 0.00

Total: \$ 1,424,361.60

Benefit Report Type:

Direct (Households)

Ancillary Activities

None

Proposed Beneficiaries	Total	Low	Mod	Low/Mod%
# Renter Households				0.0
# Owner Households	15			0.00
# of Households	15			0.00

Total **Proposed Accomplishments**



of Singlefamily Units 15

of Multifamily Units

of Housing Units 15

Activity funds eligible for DREF (Ike Only)

Total acquisition compensation to owners

of Parcels acquired voluntarily

of Parcels acquired by admin settlement

of Parcels acquired by condemnation

of Properties

Proposed budgets for organizations carrying out Activity:

Responsible OrganizationOrganization TypeProposed BudgetPolk CountyUnknown\$ 1,424,361.60

Location Description:

Activities shall take place in Polk County. Zip Codes 75934, 75939, 75960, 77326, 77332, 77335, 77350, 77351, 77360 and 77399.

Activity Description:

Polk County will provide a buyout program for residential dwellings affected by Hurricane Harvey. Assistance will be provided to homeowners who are located in a floodplain or reside in a repetitive flood area and who agree to relocate to outside the floodplain or a location of reduced flood risk. These activities will meet the urgent need national objective.

Environmental Assessment: UNDERWAY

Environmental Reviews: None

Activity Attributes: None

Activity Supporting Documents: None



Grantee Activity Number: LBAP_SMID_UN_20-066-026-

C215 MilamCounty

Activity Title: Buyout Program

Activity Type:

Acquisition - buyout of residential properties

Project Number:

0007

Projected Start Date:

02/05/2020

Project Draw Block by HUD:

Not Blocked

Activity Draw Block by HUD:

Not Blocked

Block Drawdown By Grantee:

Not Blocked

National Objective:

Urgent Need: A community development need having a particular urgency because existing conditions pose a serious and immediate

threat to the health and welfare of the community

Activity Status:

Under Way

Project Title:

Local Buyout/Acquisition Program

Projected End Date:

04/30/2024

Project Draw Block Date by HUD:

08/18/2024 by Denise Hall

Activity Draw Block Date by HUD:

08/18/2024 by Denise Hall

Total Budget:

Grant Number Total Budget Most Impacted and Distressed Budget

B-17-DM-48-0001 \$ 328,316.00 \$ 0.00
B-18-DP-48-0001 \$ 0.00 \$ 0.00

Total: \$ 328,316.00 \$ 0.00

Other Funds: \$ 0.00

Total: \$ 328,316.00

Benefit Report Type:

Direct (Households)

Ancillary Activities

Proposed Beneficiaries	Total	Low	Mod	Low/Mod%
# Renter Households				0.0
# Owner Households	3			0.00
# of Households	3			0.00



Proposed Accomplishments Total # of Singlefamily Units 3 # of Multifamily Units # of Housing Units 3 Activity funds eligible for DREF (Ike Only) Total acquisition compensation to owners # of Parcels acquired voluntarily # of Parcels acquired by admin settlement # of Parcels acquired by condemnation # of Properties Proposed budgets for organizations carrying out Activity: **Responsible Organization Organization Type Proposed Budget** Milam County Unknown \$ 328,316.00 **Location Description:** Activities shall take place in Milam County. Zip Codes 76511, 76518, 76519, 76520, 76523, 76556, 76557, 76567, 76577, 76578 and 77857. **Activity Description:** Milam County will provide a buyout program for residential dwellings affected by Hurricane Harvey. Assistance will be provided to homeowners who are located in a floodplain or reside in a repetitive flood area and who agree to relocate to outside the floodplain or a location of reduced flood risk. These activities will meet the urgent need national objective. **Environmental Assessment: UNDERWAY**

None

None



Environmental Reviews:

Activity Supporting Documents:

Activity Attributes:

Grantee Activity Number: LBAP SMID UN 20-066-026-

C215 MilamCounty HI

Activity Title: Buyout Program - Housing Incentives

Activity Type:

Housing incentives to encourage resettlement

Project Number:

0007

Projected Start Date:

02/05/2020

Project Draw Block by HUD:

Not Blocked

Activity Draw Block by HUD:

Not Blocked

Block Drawdown By Grantee:

Not Blocked

National Objective:

Urgent Need: A community development need having a particular urgency because existing conditions pose a serious and immediate

threat to the health and welfare of the community

Activity Status:

Under Way

Project Title:

Local Buyout/Acquisition Program

Projected End Date:

04/30/2024

Project Draw Block Date by HUD:

08/18/2024 by Denise Hall

Activity Draw Block Date by HUD:

08/18/2024 by Denise Hall

Total Budget:

Grant Number Total Budget Most Impacted and Distressed Budget

B-17-DM-48-0001 \$ 64,343.00 \$ 0.00 B-18-DP-48-0001 \$ 0.00 \$ 0.00 \$ 64,343.00 Total: \$ 0.00

Other Funds: \$ 0.00

Total: \$ 64,343.00

Benefit Report Type:

Direct (Households)

Ancillary Activities

Proposed Beneficiaries	Total	Low	Mod	Low/Mod%
# Renter Households				0.0
# Owner Households	3			0.00
# of Households	3			0.00



Proposed Accomplishments Total # of Singlefamily Units 3 # of Multifamily Units # of Housing Units 3

None

Proposed budgets for organizations carrying out Activity:

Responsible Organization Organization Type Proposed Budget Milam County Unknown \$ 64,343.00

Location Description:

Activities shall take place in Milam County. Zip Codes 76511, 76518, 76519, 76520, 76523, 76556, 76557, 76567, 76577, 76578 and 77857.

Activity Description:

Milam County will provide a buyout program for residential dwellings affected by Hurricane Harvey. Assistance will be provided to homeowners who are located in a floodplain or reside in a repetitive flood area and who agree to relocate to outside the floodplain or a location of reduced flood risk. These activities will meet the urgent need national objective.

Environmental Assessment: UNDERWAY Environmental Reviews:

Activity Attributes: None

Activity Supporting Documents: None



Grantee Activity Number: LBAP SMID UN 20-066-027-

C220 GoliadCounty

Activity Title: Buyout Program

Activity Type:

Acquisition - buyout of residential properties

Project Number:

0007

Projected Start Date:

01/23/2020

Project Draw Block by HUD:

Not Blocked

Activity Draw Block by HUD:

Not Blocked

Block Drawdown By Grantee:

Not Blocked

National Objective:

Urgent Need: A community development need having a particular urgency because existing conditions pose a serious and immediate

threat to the health and welfare of the community

Activity Status:

Under Way

Project Title:

Local Buyout/Acquisition Program

Projected End Date:

04/30/2023

Project Draw Block Date by HUD:

08/18/2024 by Denise Hall

Activity Draw Block Date by HUD:

08/18/2024 by Denise Hall

Total Budget:

Grant Number Total Budget Most Impacted and Distressed Budget

B-17-DM-48-0001 \$ 237,204.00 \$ 0.00
B-18-DP-48-0001 \$ 0.00 \$ 0.00

Total: \$ 237,204.00 \$ 0.00

Other Funds: \$ 0.00

Total: \$ 237,204.00

Benefit Report Type:

Direct (Households)

Ancillary Activities

Proposed Beneficiaries	Total	Low	Mod	Low/Mod%
# Renter Households				0.0
# Owner Households	1			0.00
# of Households	1			0.00



Proposed Accomplishments

of Singlefamily Units

of Multifamily Units

of Housing Units

1

Activity funds eligible for DREF (Ike Only)

Total acquisition compensation to owners

of Parcels acquired voluntarily

of Parcels acquired by admin settlement

of Parcels acquired by condemnation

of Properties

Proposed budgets for organizations carrying out Activity:

Responsible OrganizationOrganization TypeProposed BudgetGoliad, County ofLocal Government\$ 237,204.00

Location Description:

Activities shall take place in Goliad County. Zip Codes 77905, 77960, 77963, 77993 and 78107.

Activity Description:

Goliad County will provide a buyout program for residential dwellings affected by Hurricane Harvey. Assistance will be provided to homeowners who are located in a floodplain or reside in a repetitive flood area and who agree to relocate to outside the floodplain or a location of reduced flood risk. These activities will meet the urgent need national objective.

Environmental Assessment: UNDERWAY

Environmental Reviews: None

Activity Attributes: None

Activity Supporting Documents: None



Grantee Activity Number: LBAP_SMID_UN_20-066-027-

C220 GoliadCounty RA

Activity Title: Buyout Program - Relocation Assistance

Activity Type:

Relocation payments and assistance

Project Number:

0007

Projected Start Date:

01/23/2020

Project Draw Block by HUD:

Not Blocked

Activity Draw Block by HUD:

Not Blocked

Block Drawdown By Grantee:

Not Blocked

National Objective:

Urgent Need: A community development need having a particular urgency because existing conditions pose a serious and immediate

threat to the health and welfare of the community

Activity Status:

Under Way

Project Title:

Local Buyout/Acquisition Program

Projected End Date:

04/30/2023

Project Draw Block Date by HUD:

08/18/2024 by Denise Hall

Activity Draw Block Date by HUD:

08/18/2024 by Denise Hall

Total Budget:

Grant Number Total Budget Most Impacted and Distressed Budget

B-17-DM-48-0001 \$ 27,737.84 \$ 0.00 B-18-DP-48-0001 \$ 0.00 \$ 0.00 Total: \$ 27,737.84 \$ 0.00

Other Funds: \$ 0.00

Total: \$ 27,737.84

Benefit Report Type:

Direct (Households)

Ancillary Activities

Proposed Beneficiaries	Total	Low	Mod	Low/Mod%
# Renter Households				0.0
# Owner Households	1			0.00
# of Households	1			0.00



Proposed budgets for organizations carrying out Activity:

Responsible Organization

Organization Type

Proposed Budget

Goliad, County of

Local Government

\$ 27,737.84

Location Description:

Activities shall take place in Goliad County. Zip Codes 77905, 77960, 77963, 77993 and 78107.

Activity Description:

Goliad County will provide a buyout program for residential dwellings affected by Hurricane Harvey. Assistance will be provided to homeowners who are located in a floodplain or reside in a repetitive flood area and who agree to relocate to outside the floodplain or a location of reduced flood risk. These activities will meet the urgent need national objective.

Environmental Assessment: UNDERWAY

Environmental Reviews: None

Activity Attributes: None

Activity Supporting Documents: None



Grantee Activity Number: LBAP SMID UN 20-066-028-

C222 BastropCounty

Activity Title: Buyout Program

Activity Type:

Acquisition - buyout of residential properties

Project Number:

0007

Projected Start Date:

02/05/2020

Project Draw Block by HUD:

Not Blocked

Activity Draw Block by HUD:

Not Blocked

Block Drawdown By Grantee:

Not Blocked

National Objective:

Urgent Need: A community development need having a particular urgency because existing conditions pose a serious and immediate

threat to the health and welfare of the community

Activity Status:

Under Way

Project Title:

Local Buyout/Acquisition Program

Projected End Date:

04/30/2024

Project Draw Block Date by HUD:

08/18/2024 by Denise Hall

Activity Draw Block Date by HUD:

08/18/2024 by Denise Hall

Total Budget:

Grant Number Total Budget Most Impacted and Distressed Budget

B-17-DM-48-0001 \$ 370,525.79 \$ 0.00 B-18-DP-48-0001 \$ 0.00 \$ 0.00 \$ 370,525.79 Total: \$ 0.00

Other Funds: \$ 0.00

Total: \$ 370,525.79

Benefit Report Type:

Direct (Households)

Ancillary Activities

Proposed Beneficiaries	Total	Low	Mod	Low/Mod%
# Renter Households				0.0
# Owner Households	2			0.00
# of Households	2			0.00



Proposed Accomplishments

of Singlefamily Units

of Multifamily Units

of Housing Units

Activity funds eligible for DREF (Ike Only)

Total acquisition compensation to owners

of Parcels acquired voluntarily

of Parcels acquired by admin settlement

of Parcels acquired by condemnation

of Properties

Proposed budgets for organizations carrying out Activity:

Responsible Organization

Organization 1

Responsible OrganizationOrganization TypeProposed BudgetBastrop CountyLocal Government\$ 370,525.79

Location Description:

Activities shall take place in Bastrop County. Zip Codes 78602, 78612, 78616, 78617, 78621, 78650, 78653, 78659, 78662, 78941, 78953 and 78957.

Activity Description:

Bastrop County will provide a buyout program for residential dwellings affected by Hurricane Harvey. Assistance will be provided to homeowners who are located in a floodplain or reside in a repetitive flood area and who agree to relocate to outside the floodplain or a location of reduced flood risk. These activities will meet the urgent need national objective.

Environmental Assessment: UNDERWAY

Environmental Reviews: None

Activity Attributes: None

Activity Supporting Documents: None



Grantee Activity Number: LBAP_SMID_UN_20-066-028-

C222_BastropCounty_HI

Activity Title: Buyout Program - Housing Incentives

Activity Type:

Housing incentives to encourage resettlement

Project Number:

0007

Projected Start Date:

02/05/2020

Project Draw Block by HUD:

Not Blocked

Activity Draw Block by HUD:

Not Blocked

Block Drawdown By Grantee:

Not Blocked

National Objective:

Urgent Need: A community development need having a particular urgency because existing conditions pose a serious and immediate

threat to the health and welfare of the community

Activity Status:

Under Way

Project Title:

Local Buyout/Acquisition Program

Projected End Date:

04/30/2024

Project Draw Block Date by HUD:

08/18/2024 by Denise Hall

Activity Draw Block Date by HUD:

08/18/2024 by Denise Hall

Total Budget:

Grant Number Total Budget Most Impacted and Distressed Budget

B-17-DM-48-0001 \$ 32,664.41 \$ 0.00
B-18-DP-48-0001 \$ 0.00 \$ 0.00

Total: \$ 32,664.41 \$ 0.00

Other Funds: \$ 0.00

Total: \$ 32,664.41

Benefit Report Type:

Direct (Households)

Ancillary Activities

Proposed Beneficiaries	Total	Low	Mod	Low/Mod%
# Renter Households				0.0
# Owner Households	2			0.00
# of Households	2			0.00



Proposed Accomplishments Total # of Singlefamily Units 2 # of Multifamily Units # of Housing Units 2

Proposed budgets for organizations carrying out Activity:

Responsible Organization Organization Type Proposed Budget Bastrop County Local Government \$ 32,664.41

Location Description:

Activities shall take place in Bastrop County. Zip Codes 78602, 78612, 78616, 78617, 78621, 78650, 78653, 78659, 78662, 78941, 78953 and 78957.

Activity Description:

Bastrop County will provide a buyout program for residential dwellings affected by Hurricane Harvey. Assistance will be provided to homeowners who are located in a floodplain or reside in a repetitive flood area and who agree to relocate to outside the floodplain or a location of reduced flood risk. These activities will meet the urgent need national objective.

Environmental Assessment: UNDERWAY

Environmental Reviews: None

Activity Attributes: None

Activity Supporting Documents: None



Grantee Activity Number: LBAP SMID UN 20-066-032-

C226 KarnesCounty

Activity Title: Buyout Program

Activity Type:

Acquisition - buyout of residential properties

Project Number:

0007

Projected Start Date:

02/14/2020

Project Draw Block by HUD:

Not Blocked

Activity Draw Block by HUD:

Not Blocked

Block Drawdown By Grantee:

Not Blocked

National Objective:

Urgent Need: A community development need having a particular urgency because existing conditions pose a serious and immediate

threat to the health and welfare of the community

Activity Status:

Under Way

Project Title:

Local Buyout/Acquisition Program

Projected End Date:

04/30/2023

Project Draw Block Date by HUD:

08/18/2024 by Denise Hall

Activity Draw Block Date by HUD:

08/18/2024 by Denise Hall

Total Budget:

Grant Number Total Budget Most Impacted and Distressed Budget

B-17-DM-48-0001 \$ 366,958.41 \$ 0.00 B-18-DP-48-0001 \$ 0.00 \$ 0.00 \$ 366,958.41 Total: \$ 0.00

Other Funds: \$ 0.00

Total: \$ 366,958.41

Benefit Report Type:

Direct (Households)

Ancillary Activities

Proposed Beneficiaries	Total	Low	Mod	Low/Mod%
# Renter Households				0.0
# Owner Households	3			0.00
# of Households	3			0.00



Proposed Accomplishments

of Singlefamily Units

3

of Multifamily Units

of Housing Units 3

Activity funds eligible for DREF (Ike Only)

Total acquisition compensation to owners

of Parcels acquired voluntarily

of Parcels acquired by admin settlement

of Parcels acquired by condemnation

of Properties

Proposed budgets for organizations carrying out Activity:

Responsible OrganizationOrganization TypeProposed BudgetKarnes, County ofLocal Government\$ 366,958.41

Location Description:

Activities shall take place in Karnes County. Zip Codes 78111, 78113, 78116 - 78119, 78144 and 78151.

Activity Description:

Karnes County will provide a buyout program for residential dwellings affected by Hurricane Harvey. Assistance will be provided to homeowners who are located in a floodplain or reside in a repetitive flood area and who agree to relocate to outside the floodplain or a location of reduced flood risk. These activities will meet the urgent need national objective.

Environmental Assessment: UNDERWAY

Environmental Reviews: None

Activity Attributes: None

Activity Supporting Documents: None



Grantee Activity Number: LBAP SMID UN 20-066-032-

C226 KarnesCounty RA

Activity Title: Buyout Program - Relocation Assistance

Activity Type:

Relocation payments and assistance

Project Number:

0007

Projected Start Date:

02/14/2020

Project Draw Block by HUD:

Not Blocked

Activity Draw Block by HUD:

Not Blocked

Block Drawdown By Grantee:

Not Blocked

National Objective:

Urgent Need: A community development need having a particular urgency because existing conditions pose a serious and immediate

threat to the health and welfare of the community

Activity Status:

Under Way

Project Title:

Local Buyout/Acquisition Program

Projected End Date:

04/30/2023

Project Draw Block Date by HUD:

08/18/2024 by Denise Hall

Activity Draw Block Date by HUD:

08/18/2024 by Denise Hall

Total Budget:

Grant Number Total Budget Most Impacted and Distressed Budget

B-17-DM-48-0001 \$ 66,167.62 \$ 0.00 B-18-DP-48-0001 \$ 0.00 \$ 0.00 \$ 66,167.62 Total: \$ 0.00

Other Funds: \$ 0.00

Total: \$ 66,167.62

Benefit Report Type:

Direct (Households)

Ancillary Activities

Proposed Beneficiaries	Total	Low	Mod	Low/Mod%
# Renter Households				0.0
# Owner Households	3			0.00
# of Households	3			0.00



Proposed budgets for organizations carrying out Activity:

Responsible Organization

Organization Type

Proposed Budget

Karnes, County of

Local Government

\$ 66,167.62

Location Description:

Activities shall take place in Karnes County. Zip Codes 78111, 78113, 78116 - 78119, 78144 and 78151.

Activity Description:

Karnes County will provide a buyout program for residential dwellings affected by Hurricane Harvey. Assistance will be provided to homeowners who are located in a floodplain or reside in a repetitive flood area and who agree to relocate to outside the floodplain or a location of reduced flood risk. These activities will meet the urgent need national objective.

Environmental Assessment: UNDERWAY

Environmental Reviews: None

Activity Attributes: None

Activity Supporting Documents: None



Grantee Activity Number: LBAP_SMID_UN_20-066-033-

C229 Gonzales County

Activity Title: Buyout Program

Activity Type:

Acquisition - buyout of residential properties

Project Number:

0007

Projected Start Date:

02/05/2020

Project Draw Block by HUD:

Not Blocked

Activity Draw Block by HUD:

Not Blocked

Block Drawdown By Grantee:

Not Blocked

National Objective:

Urgent Need: A community development need having a particular urgency because existing conditions pose a serious and immediate

threat to the health and welfare of the community

Activity Status:

Under Way

Project Title:

Local Buyout/Acquisition Program

Projected End Date:

04/30/2023

Project Draw Block Date by HUD:

08/18/2024 by Denise Hall

Activity Draw Block Date by HUD:

08/18/2024 by Denise Hall

Total Budget:

Grant Number Total Budget Most Impacted and Distressed Budget

B-17-DM-48-0001 \$ 270,135.74 \$ 0.00 B-18-DP-48-0001 \$ 0.00 \$ 0.00 Total: \$ 270,135.74 \$ 0.00

Other Funds: \$ 0.00

Total: \$ 270,135.74

Benefit Report Type:

Direct (Households)

Ancillary Activities

Proposed Beneficiaries	Total	Low	Mod	Low/Mod%
# Renter Households				0.0
# Owner Households	1			0.00
# of Households	1			0.00



Proposed Accomplishments Total # of Singlefamily Units 1 # of Multifamily Units # of Housing Units 1 Activity funds eligible for DREF (Ike Only) Total acquisition compensation to owners # of Parcels acquired voluntarily # of Parcels acquired by admin settlement # of Parcels acquired by condemnation # of Properties Proposed budgets for organizations carrying out Activity: **Responsible Organization Organization Type Gonzales County** Local Government

Location Description:

Activities shall take place in Gonzales County. Zip Codes 78122, 78140, 78159, 78604, 78614, 78629, 78632, 78658, 78677 and 78959.

Activity Description:

Gonzales County will provide an Buyout program for residential dwellings affected by Hurricane Harvey. Assistance will be provided to homeowners who are located in a floodplain or reside in a repetitive flood area and who agree to relocate to outside the floodplain or a location of reduced flood risk. These activities will meet the urgent need national objective.

Environmental Assessment: UNDERWAY

Environmental Reviews: None

Activity Attributes: None

Activity Supporting Documents: None



Proposed Budget

\$ 270,135.74

Grantee Activity Number: LBAP_SMID_UN_20-066-033-

C229 Gonzales County RA

Activity Title: Buyout Program - Relocation Assistance

Activity Type:

Relocation payments and assistance

Project Number:

0007

Projected Start Date:

02/05/2020

Project Draw Block by HUD:

Not Blocked

Activity Draw Block by HUD:

Not Blocked

Block Drawdown By Grantee:

Not Blocked

National Objective:

Urgent Need: A community development need having a particular urgency because existing conditions pose a serious and immediate threat to the health and welfare of the community

Activity Status:

Under Way

Project Title:

Local Buyout/Acquisition Program

Projected End Date:

04/30/2023

Project Draw Block Date by HUD:

08/18/2024 by Denise Hall

Activity Draw Block Date by HUD:

08/18/2024 by Denise Hall

Total Budget:

Grant Number Total Budget Most Impacted and Distressed Budget

B-17-DM-48-0001 \$ 16,606.81 \$ 0.00
B-18-DP-48-0001 \$ 0.00 \$ 0.00

Total: \$ 16,606.81 \$ 0.00

Other Funds: \$ 0.00

Total: \$ 16,606.81

Benefit Report Type:

Direct (Households)

Ancillary Activities

Proposed Beneficiaries	Total	Low	Mod	Low/Mod%
# Renter Households				0.0
# Owner Households	1			0.00
# of Households	1			0.00



Proposed budgets for organizations carrying out Activity:

Responsible Organization

Organization Type

Proposed Budget

Gonzales County

Local Government

\$ 16,606.81

Location Description:

Activities shall take place in Gonzales County. Zip Codes 78122, 78140, 78159, 78604, 78614, 78629, 78632, 78658, 78677 and 78959.

Activity Description:

Gonzales County will provide an Buyout program for residential dwellings affected by Hurricane Harvey. Assistance will be provided to homeowners who are located in a floodplain or reside in a repetitive flood area and who agree to relocate to outside the floodplain or a location of reduced flood risk. These activities will meet the urgent need national objective.

Environmental Assessment:

Environmental Reviews: None

Activity Attributes: None

Activity Supporting Documents: None

Project #/

0008 / Economic Revitalization Program



Grantee Activity Number: ERP_HMID_LMI

Activity Title: Economic Revitalization Program

Activity Type:

Econ. development or recovery activity that creates/retains jobs

Project Number:

8000

Projected Start Date:

05/01/2019

Project Draw Block by HUD:

Not Blocked

Activity Draw Block by HUD:

Not Blocked

Block Drawdown By Grantee:

Not Blocked

National Objective:

Low/Mod: Benefit to low- and moderate-income persons/families

Activity Status:

Under Way

Project Title:

Economic Revitalization Program

Projected End Date:

12/31/2022

Project Draw Block Date by HUD:

08/18/2024 by Denise Hall

Activity Draw Block Date by HUD:

08/18/2024 by Denise Hall

Total Budget:

Grant Number Total Budget Most Impacted and Distressed Budget

B-17-DM-48-0001 \$80,000,000.00 \$80,000,000.00

B-18-DP-48-0001 \$ 0.00 \$ 0.00

Total: \$80,000,000.00 \$80,000,000.00

Other Funds: \$ 0.00

Total: \$80,000,000.00

Benefit Report Type:

Direct (Person)

Ancillary Activities

None

Proposed Beneficiaries	Total	Low	Mod	Low/Mod%
# of Persons	1530	765	765	100.00
# of Permanent Jobs Retained	230	115	115	100.00
# of Permanent Jobs Created	1300	650	650	100.00

Total

Proposed Accomplishments

of Businesses 400



Proposed budgets for organizations carrying out Activity:

Responsible Organization		Organization Type	Proposed Budget
Texas General Land Office		State Agency	\$ 80,000,000.00
Location Description:			
Areas impacted by the disaster.			
Activity Description:			
	ns in exchange for job creation	tance to businesses impacted by Hurricane on or retention for low to moderate income e	, ,
Environmental Assessm	ent:		
Environmental Reviews:	None		
Activity Attributes:	None		
Activity Supporting Docume	ents:	None	



Grantee Activity Number: ERP_SMID_LMI

Activity Title: Economic Revitalization Program

Activity Type:

Econ. development or recovery activity that creates/retains jobs

Project Number:

8000

Projected Start Date:

05/01/2019

Project Draw Block by HUD:

Not Blocked

Activity Draw Block by HUD:

Not Blocked

Block Drawdown By Grantee:

Not Blocked

National Objective:

Low/Mod: Benefit to low- and moderate-income persons/families

Activity Status:

Under Way

Project Title:

Economic Revitalization Program

Projected End Date:

12/31/2022

Project Draw Block Date by HUD:

08/18/2024 by Denise Hall

Activity Draw Block Date by HUD:

08/18/2024 by Steven Edwards

Total Budget:

Grant Number Total Budget Most Impacted and Distressed Budget

B-17-DM-48-0001 \$ 20,000,000.00 \$ 0.00 B-18-DP-48-0001 \$ 0.00 \$ 0.00

<u>Total:</u> **\$ 20,000,000.00 \$ 0.00**

Other Funds: \$ 0.00

Total: \$ 20,000,000.00

Benefit Report Type:

Direct (Person)

Ancillary Activities

None

Proposed Beneficiaries	Total	Low	Mod	Low/Mod%
# of Persons	31	15	16	100.00
# of Permanent Jobs Retained	5	2	3	100.00
# of Permanent Jobs Created	26	13	13	100.00

Total

Proposed Accomplishments

of Businesses 10



of buildings (non-residential)

Proposed budgets for organizations carrying out Activity:

Responsible Organization Organization Type Proposed Budget

Texas General Land Office State Agency \$20,000,000.00

Location Description:

Areas impacted by the disaster.

Activity Description:

The economic revitalization program will provide interim assistance to businesses impacted by Hurricane Harvey through deferred forgivable loans and loans in exchange for job creation or retention for low to moderate income employees. These activities will meet low to moderate income national objective.

Environmental Assessment:

Environmental Reviews: None

Activity Attributes: None

Activity Supporting Documents: None

Project # / 0009 / Homeowner Reimbursement Program



Grantee Activity Number: HRP_HMID_LMI

Activity Title: Homeowner Reimbursement Program

Activity Type:

Rehabilitation/reconstruction of residential structures

Project Number:

0009

Projected Start Date:

04/29/2019

Project Draw Block by HUD:

Not Blocked

Activity Draw Block by HUD:

Not Blocked

Block Drawdown By Grantee:

Not Blocked

National Objective:

Low/Mod: Benefit to low- and moderate-income persons/families

Activity Status:

Under Way

Project Title:

Homeowner Reimbursement Program

Projected End Date:

12/29/2022

Project Draw Block Date by HUD:

08/18/2024 by Denise Hall

Activity Draw Block Date by HUD:

08/18/2024 by Denise Hall

Total Budget:

Grant Number Total Budget Most Impacted and Distressed Budget

B-17-DM-48-0001 \$ 36,000,000.00 \$ 36,000,000.00

B-18-DP-48-0001 \$ 0.00 \$ 0.00

Total: \$36,000,000.00 \$36,000,000.00

Other Funds: \$ 0.00

Total: \$ 36,000,000.00

Benefit Report Type:

Direct (Households)

Ancillary Activities

None

 Proposed Beneficiaries
 Total
 Low
 Mod
 Low/Mod%

 # Owner Households
 303
 131
 172
 100.00

 # of Households
 303
 131
 172
 100.00

Proposed Accomplishments

of Singlefamily Units

303

of Housing Units

303



of Targeted Section 3 Labor Hours

of Section 3 Labor Hours

of Total Labor Hours

of Elevated Structures

of Substantially Rehabilitated Units

ELI Households (0-30% AMI)

Activity funds eligible for DREF (Ike Only)

#Units with other green

#Units deconstructed

#Sites re-used

#Units exceeding Energy Star

#Units with bus/rail access

#Low flow showerheads

#Low flow toilets

#Units with solar panels

#Dishwashers replaced

#Clothes washers replaced

#Refrigerators replaced

#Light fixtures (outdoors) replaced

#Light Fixtures (indoors) replaced

#Replaced hot water heaters

#Replaced thermostats

#Efficient AC added/replaced

#High efficiency heating plants

#Additional Attic/Roof Insulation

#Energy Star Replacement Windows

of Properties

Proposed budgets for organizations carrying out Activity:

Responsible Organization

Organization Type

Proposed Budget

Texas General Land Office

State Agency

\$ 36,000,000.00

Location Description:

Homeowner Reimbursement Program in impacted areas.

Activity Description:

The homeowner reimbursement program will reimburse eligible expenses incurred by homeowners for repairs to a primary residence prior to application for these funds. These activities will meet low to moderate income national objective.



Environmental Assessment	: UNDERWAY			
Environmental Reviews:	None			
Activity Attributes:	None			
Activity Supporting Documents	:	None		



Grantee Activity Number: HRP HMID UN

Activity Title: Homeowner Reimbursement Program

Activity Type:

Rehabilitation/reconstruction of residential structures

Project Number:

0009

Projected Start Date:

07/17/2019

Project Draw Block by HUD:

Not Blocked

Activity Draw Block by HUD:

Not Blocked

Block Drawdown By Grantee:

Not Blocked

National Objective:

Urgent Need: A community development need having a particular urgency because existing conditions pose a serious and immediate

threat to the health and welfare of the community

Activity Status:

Under Way

Project Title:

Homeowner Reimbursement Program

Projected End Date:

09/21/2022

Project Draw Block Date by HUD:

08/18/2024 by Denise Hall

Activity Draw Block Date by HUD:

08/18/2024 by Denise Hall

Total Budget:

Most Impacted and Distressed Budget Grant Number Total Budget

B-17-DM-48-0001 \$ 68,000,000.00 \$ 68,000,000.00

B-18-DP-48-0001 \$ 0.00 \$ 0.00

Total: \$ 68,000,000.00 \$ 68,000,000.00

Other Funds: \$ 0.00

Total: \$ 68,000,000.00

Benefit Report Type:

Direct (Households)

Ancillary Activities

None

Proposed Beneficiaries Total Mod Low/Mod% Low

Owner Households 616 0.00 # of Households 616 0.00

Proposed Accomplishments Total 616

of Singlefamily Units



of Housing Units 616

of Targeted Section 3 Labor Hours

of Section 3 Labor Hours

of Total Labor Hours

of Elevated Structures

of Substantially Rehabilitated Units

ELI Households (0-30% AMI)

Activity funds eligible for DREF (Ike Only)

#Units with other green

#Units deconstructed

#Sites re-used

#Units exceeding Energy Star

#Units with bus/rail access

#Low flow showerheads

#Low flow toilets

#Units with solar panels

#Dishwashers replaced

#Clothes washers replaced

#Refrigerators replaced

#Light fixtures (outdoors) replaced

#Light Fixtures (indoors) replaced

#Replaced hot water heaters

#Replaced thermostats

#Efficient AC added/replaced

#High efficiency heating plants

#Additional Attic/Roof Insulation

#Energy Star Replacement Windows

of Properties

Proposed budgets for organizations carrying out Activity:

Development 2000 Inc Unknown \$ 0.00

Texas General Land Office State Agency \$66,100,000.00

Location Description:

Homeowner Reimbursement Program in impacted areas.

Activity Description:

The homeowner reimbursement program will reimburse eligible expenses incurred by homeowners for repairs to a primary residence prior to application for these funds. These activities will meet the urgent need national objective.



Environmental Assessment	: UNDERWAY			
Environmental Reviews:	None			
Activity Attributes:	None			
Activity Supporting Documents	:	None		



Grantee Activity Number: HRP_SMID_LMI

Activity Title: Homeowner Reimbursement Program

Activity Type:

Rehabilitation/reconstruction of residential structures

Project Number:

0009

Projected Start Date:

04/29/2019

Project Draw Block by HUD:

Not Blocked

Activity Draw Block by HUD:

Not Blocked

Block Drawdown By Grantee:

Not Blocked

National Objective:

Low/Mod: Benefit to low- and moderate-income persons/families

Activity Status:

Under Way

Project Title:

Homeowner Reimbursement Program

Projected End Date:

12/29/2022

Project Draw Block Date by HUD:

08/18/2024 by Denise Hall

Activity Draw Block Date by HUD:

08/18/2024 by Denise Hall

Total Budget:

Grant Number Total Budget Most Impacted and Distressed Budget

B-17-DM-48-0001 \$ 500,000.00 \$ 0.00
B-18-DP-48-0001 \$ 0.00 \$ 0.00

Total: \$ 500,000.00 \$ 0.00

Other Funds: \$ 0.00

Total: \$ 500,000.00

Benefit Report Type:

Direct (Households)

Ancillary Activities

None

Proposed BeneficiariesTotalLowModLow/Mod%# Owner Households44100.00# of Households44100.00

Proposed Accomplishments

of Singlefamily Units

Total

of Housing Units



4

of Targeted Section 3 Labor Hours

of Section 3 Labor Hours

of Total Labor Hours

of Elevated Structures

of Substantially Rehabilitated Units

ELI Households (0-30% AMI)

Activity funds eligible for DREF (Ike Only)

#Units with other green

#Units deconstructed

#Sites re-used

#Units exceeding Energy Star

#Units with bus/rail access

#Low flow showerheads

#Low flow toilets

#Units with solar panels

#Dishwashers replaced

#Clothes washers replaced

#Refrigerators replaced

#Light fixtures (outdoors) replaced

#Light Fixtures (indoors) replaced

#Replaced hot water heaters

#Replaced thermostats

#Efficient AC added/replaced

#High efficiency heating plants

#Additional Attic/Roof Insulation

#Energy Star Replacement Windows

of Properties

Proposed budgets for organizations carrying out Activity:

Responsible Organization

Organization Type

Proposed Budget

Texas General Land Office

State Agency

\$ 500,000.00

Location Description:

Homeowner Reimbursement Program in impacted areas.

Activity Description:

The homeowner reimbursement program will reimburse eligible expenses incurred by homeowners for repairs to a primary residence prior to application for these funds. These activities will meet low to moderate income national objective.



Environmental Assessment	: UNDERWAY		
Environmental Reviews:	None		
Activity Attributes:	None		
Activity Supporting Documents	:	None	



Grantee Activity Number: HRP SMID UN

Activity Title: Homeowner Reimbursement Program

Activity Type:

Rehabilitation/reconstruction of residential structures

Project Number:

0009

Projected Start Date:

05/13/2019

Project Draw Block by HUD:

Not Blocked

Activity Draw Block by HUD:

Not Blocked

Block Drawdown By Grantee:

Not Blocked

National Objective:

Urgent Need: A community development need having a particular urgency because existing conditions pose a serious and immediate threat to the health and welfare of the community

Activity Status:

Under Way

Project Title:

Homeowner Reimbursement Program

Projected End Date:

08/02/2022

Project Draw Block Date by HUD:

08/18/2024 by Denise Hall

Activity Draw Block Date by HUD:

08/18/2024 by Denise Hall

Total Budget:

Grant Number Total Budget Most Impacted and Distressed Budget

B-17-DM-48-0001 \$ 500,000.00 \$ 0.00 B-18-DP-48-0001 \$ 0.00 \$ 0.00 Total: \$ 500,000.00 \$ 0.00

Other Funds: \$ 0.00

Total: \$ 500,000.00

Benefit Report Type:

Direct (Households)

Ancillary Activities

None

Proposed Beneficiaries Total Mod Low/Mod% Low # Owner Households 6 0.00 # of Households 0.00

Proposed Accomplishments Total 6

of Singlefamily Units



of Housing Units 6

of Targeted Section 3 Labor Hours

of Section 3 Labor Hours

of Total Labor Hours

of Elevated Structures

of Substantially Rehabilitated Units

ELI Households (0-30% AMI)

Activity funds eligible for DREF (Ike Only)

#Units with other green

#Units deconstructed

#Sites re-used

#Units exceeding Energy Star

#Units with bus/rail access

#Low flow showerheads

#Low flow toilets

#Units with solar panels

#Dishwashers replaced

#Clothes washers replaced

#Refrigerators replaced

#Light fixtures (outdoors) replaced

#Light Fixtures (indoors) replaced

#Replaced hot water heaters

#Replaced thermostats

#Efficient AC added/replaced

#High efficiency heating plants

#Additional Attic/Roof Insulation

#Energy Star Replacement Windows

of Properties

Proposed budgets for organizations carrying out Activity:

 Responsible Organization
 Organization Type
 Proposed Budget

 Jasper Pioneer Crossing, LLC
 Other
 \$ 0.00

 Texas General Land Office
 State Agency
 \$ 600,000.00

Location Description:

Homeowner Reimbursement Program in impacted areas.

Activity Description:

The homeowner reimbursement program will reimburse eligible expenses incurred by homeowners for repairs to a primary residence prior to application for these funds. These activities will meet the urgent need national objective.



Environmental Assessment: UNDERWAY

Environmental Reviews: None

Activity Attributes: None

Activity Supporting Documents: None

Project # / 0010 / PREPS Program



Grantee Activity Number: PREPS_HMID_UN
Activity Title: PREPS Program

Activity Type:

Rehabilitation/reconstruction of residential structures

Project Number:

0010

Projected Start Date:

11/16/2017

Project Draw Block by HUD:

Not Blocked

Activity Draw Block by HUD:

Not Blocked

Block Drawdown By Grantee:

Not Blocked

National Objective:

Urgent Need: A community development need having a particular urgency because existing conditions pose a serious and immediate threat to the health and welfare of the community

Activity Status:

Completed

Project Title:

PREPS Program

Projected End Date:

06/26/2020

Project Draw Block Date by HUD:

08/18/2024 by Denise Hall

Activity Draw Block Date by HUD:

08/18/2024 by Denise Hall

Total Budget:

Grant Number Total Budget Most Impacted and Distressed Budget

B-17-DM-48-0001 \$ 22,443,328.20 \$ 22,443,328.20

B-18-DP-48-0001 \$ 0.00 \$ 0.00

<u>Total:</u> **\$22,443,328.20 \$22,443,328.20**

Other Funds: \$ 0.00

Total: \$ 22,443,328.20

Benefit Report Type:

Direct (Households)

Ancillary Activities

None

Proposed Beneficiaries Total Low Mod Low/Mod%

Owner Households 15566 0.00 # of Households 15566 0.00

Proposed Accomplishments

of Singlefamily Units

15566

of Singlefamily Units



of Housing Units 15566

of Targeted Section 3 Labor Hours

of Section 3 Labor Hours

of Total Labor Hours

of Elevated Structures

of Substantially Rehabilitated Units

ELI Households (0-30% AMI)

Activity funds eligible for DREF (Ike Only)

#Units with other green

#Units deconstructed

#Sites re-used

#Units exceeding Energy Star

#Units with bus/rail access

#Low flow showerheads

#Low flow toilets

#Units with solar panels

#Dishwashers replaced

#Clothes washers replaced

#Refrigerators replaced

#Light fixtures (outdoors) replaced

#Light Fixtures (indoors) replaced

#Replaced hot water heaters

#Replaced thermostats

#Efficient AC added/replaced

#High efficiency heating plants

#Additional Attic/Roof Insulation

#Energy Star Replacement Windows

of Properties

Proposed budgets for organizations carrying out Activity:

Responsible Organization

Organization Type

Proposed Budget

Texas General Land Office

State Agency

\$ 22,443,328.20

Location Description:

HUD MID counties and zip codes: Aransas, Brazoria, Chambers, Fayette, Fort Bend, Galveston, Hardin, Harris, Jasper, Jefferson, Liberty, Montgomery, Newton, Nueces, Orange, Refugio, San Jacinto, San Patricio, Victoria, and Wharton Counties; 75979, 77320, 77335, 77351, 77414, 77423, 77482, 77493, 77979, and 78934

Activity Description:

PREPS provides temporary repairs of up to \$20,000 for homes with less than \$17,000 in FEMA Verified Loss. The State cost share for this program is 10%.



Environmental Assessment	: COMPLETED		
Environmental Reviews:	None		
Activity Attributes:	None		
Activity Supporting Documents:		None	



Grantee Activity Number: PREPS_SMID_UN
Activity Title: PREPS Program

Activity Type:

Rehabilitation/reconstruction of residential structures

Project Number:

0010

Projected Start Date:

11/18/2017

Project Draw Block by HUD:

Not Blocked

Activity Draw Block by HUD:

Not Blocked

Block Drawdown By Grantee:

Not Blocked

National Objective:

Urgent Need: A community development need having a particular urgency because existing conditions pose a serious and immediate threat to the health and welfare of the community

Activity Status:

Completed

Project Title:

PREPS Program

Projected End Date:

06/28/2020

Project Draw Block Date by HUD:

08/18/2024 by Denise Hall

Activity Draw Block Date by HUD:

08/18/2024 by Denise Hall

Total Budget:

Grant Number Total Budget Most Impacted and Distressed Budget

B-17-DM-48-0001 \$ 144,562.50 \$ 0.00
B-18-DP-48-0001 \$ 0.00 \$ 0.00

Total: \$ 144,562.50 \$ 0.00

Other Funds: \$ 0.00

Total: \$ 144,562.50

Benefit Report Type:

Direct (Households)

Ancillary Activities

None

Proposed BeneficiariesTotalLowModLow/Mod%# Owner Households1000.00# of Households1000.00

Proposed Accomplishments

of Singlefamily Units

100



of Housing Units 100

of Targeted Section 3 Labor Hours

of Section 3 Labor Hours

of Total Labor Hours

of Elevated Structures

of Substantially Rehabilitated Units

ELI Households (0-30% AMI)

Activity funds eligible for DREF (Ike Only)

#Units with other green

#Units deconstructed

#Sites re-used

#Units exceeding Energy Star

#Units with bus/rail access

#Low flow showerheads

#Low flow toilets

#Units with solar panels

#Dishwashers replaced

#Clothes washers replaced

#Refrigerators replaced

#Light fixtures (outdoors) replaced

#Light Fixtures (indoors) replaced

#Replaced hot water heaters

#Replaced thermostats

#Efficient AC added/replaced

#High efficiency heating plants

#Additional Attic/Roof Insulation

#Energy Star Replacement Windows

of Properties

Proposed budgets for organizations carrying out Activity:

Responsible Organization Organization Type Proposed Budget

Texas General Land Office State Agency \$ 144,562.50

Location Description:

State MID counties: Austin, Bastrop, Bee, Caldwell, Calhoun, Colorado, DeWitt, Gonzales, Grimes, Jackson, Lavaca, Lee, Matagorda, Polk, Sabine, Tyler, Walker, and Waller

Activity Description:

PREPS provides temporary repairs of up to \$20,000 for homes with less than \$17,000 in FEMA Verified Loss. The State cost share for this program is 10%.



Environmental Assessment: COMPLETED

Environmental Reviews: None

Activity Attributes: None

Activity Supporting Documents: None

Project # / 0011 / Affordable Rental Program



Grantee Activity Number: ARP_HMID_LMI

Activity Title: Affordable Rental Program

Activity Type:

Affordable Rental Housing

Project Number:

0011

Projected Start Date:

02/24/2019

Project Draw Block by HUD:

Not Blocked

Activity Draw Block by HUD:

Not Blocked

Block Drawdown By Grantee:

Not Blocked

National Objective:

Low/Mod: Benefit to low- and moderate-income persons/families

Activity Status:

Under Way

Project Title:

Affordable Rental Program

Projected End Date:

10/31/2022

Project Draw Block Date by HUD:

08/18/2024 by Denise Hall

Activity Draw Block Date by HUD:

08/18/2024 by Denise Hall

Total Budget:

Grant Number Total Budget Most Impacted and Distressed Budget

B-17-DM-48-0001 \$ 469,303,597.92 \$ 469,303,597.92

B-18-DP-48-0001 \$ 0.00 \$ 0.00

<u>Total:</u> <u>\$ 469,303,597.92</u> <u>\$ 469,303,597.92</u>

Other Funds: \$ 0.00

Total: \$ 469,303,597.92

Benefit Report Type:

Direct (Households)

Ancillary Activities

None

Proposed BeneficiariesTotalLowModLow/Mod%# Renter Households5645448979.52

of Households 5645 4489 79.52

Proposed Accomplishments Total

of Multifamily Units 5645 # of Housing Units 5645



of Targeted Section 3 Labor Hours
of Section 3 Labor Hours
of Total Labor Hours
Activity funds eligible for DREF (Ike Only)
of Properties

Proposed budgets for organizations carrying out Activity:

Responsible OrganizationOrganization TypeProposed BudgetHCS 314, LLCFor Profit\$ 0.00Texas General Land OfficeState Agency\$ 390,140,000.00

Location Description:

Affordable Rental Program in impacted areas.

Activity Description:

Developer will rehabilitate, reconstruct, or construct public housing and affordable multi-family housing projects in areas impacted by Hurricane Harvey - in accordance with the terms of the Contract and all attachments, applicable laws, regulations, and guidance. These activities will meet low to moderate income national objective.

and guidance. These activities will meet low to moderate income national objective.

Environmental Assessment: UNDERWAY

Environmental Reviews: None

Activity Attributes: None

Activity Supporting Documents: None



Grantee Activity Number: ARP_SMID_LMI

Activity Title: Affordable Rental Program

Activity Type:

Affordable Rental Housing

Project Number:

0011

Projected Start Date:

07/27/2019

Project Draw Block by HUD:

Not Blocked

Activity Draw Block by HUD:

Not Blocked

Block Drawdown By Grantee:

Not Blocked

National Objective:

Low/Mod: Benefit to low- and moderate-income persons/families

Activity Status:

Under Way

Project Title:

Affordable Rental Program

Projected End Date:

10/13/2022

Project Draw Block Date by HUD:

08/18/2024 by Denise Hall

Activity Draw Block Date by HUD:

08/18/2024 by Denise Hall

Total Budget:

Grant Number Total Budget Most Impacted and Distressed Budget

B-17-DM-48-0001 \$ 117,325,899.48 \$ 0.00 B-18-DP-48-0001 \$ 0.00 \$ 0.00

<u>Total:</u> **\$ 117,325,899.48 \$ 0.00**

Other Funds: \$ 0.00

Total: \$ 117,325,899.48

Benefit Report Type:

Direct (Households)

Ancillary Activities

None

 Proposed Beneficiaries
 Total
 Low
 Mod
 Low/Mod%

 # Renter Households
 326
 284
 87.12

 # of Households
 326
 284
 87.12

Proposed Accomplishments
of Multifamily Units
326
of Housing Units
326



of Targeted Section 3 Labor Hours

of Section 3 Labor Hours

of Total Labor Hours

Activity funds eligible for DREF (Ike Only)

of Properties

Proposed budgets for organizations carrying out Activity:

Responsible OrganizationOrganization TypeProposed BudgetOAKS TEXAS CITY, LLCOther\$ 0.00

Texas General Land Office State Agency \$97,535,000.00

Location Description:

Affordable Rental Program in impacted areas.

Activity Description:

Developer will rehabilitate, reconstruct, or construct public housing and affordable multi-family housing projects in areas impacted by Hurricane Harvey - in accordance with the terms of the Contract and all attachments, applicable laws, regulations, and guidance. These activities will meet low to moderate income national objective.

Environmental Assessment: UNDERWAY

Environmental Reviews: None

Activity Attributes: None

Activity Supporting Documents: None

Project # / 0012 / State-Managed Harris County Homeowner Assistance



Grantee Activity Number: HAP[Harris]_HMID_LMI

Activity Title: HC HAP State Run

Activity Type:

Rehabilitation/reconstruction of residential structures

Project Number:

0012

Projected Start Date:

12/13/2020

Project Draw Block by HUD:

Not Blocked

Activity Draw Block by HUD:

Not Blocked

Block Drawdown By Grantee:

Not Blocked

National Objective:

Low/Mod: Benefit to low- and moderate-income persons/families

Activity Status:

Under Way

Project Title:

State-Managed Harris County Homeowner

Projected End Date:

12/13/2022

Project Draw Block Date by HUD:

Activity Draw Block Date by HUD:

Total Budget:

Grant Number Total Budget Most Impacted and Distressed Budget

B-17-DM-48-0001 \$ 100,441,370.00 \$ 100,441,370.00 B-18-DP-48-0001 \$ 100,000,000.00 \$ 100,000,000.00

<u>Total:</u> **\$200,441,370.00 \$200,441,370.00**

Other Funds: \$ 0.00

Total: \$ 200,441,370.00

Benefit Report Type:

Direct (Households)

Ancillary Activities

None

Proposed Beneficiaries	Total	Low	Mod	Low/Mod%
# Renter Households				0.0
# Owner Households	350		350	100.00
# of Households	350		350	100.00

Proposed Accomplishments

of Singlefamily Units

350



of Multifamily Units # of Housing Units # of Targeted Section 3 Labor Hours # of Section 3 Labor Hours # of Total Labor Hours # of Elevated Structures # of Substantially Rehabilitated Units # ELI Households (0-30% AMI) Activity funds eligible for DREF (Ike Only) #Units with other green **#Units deconstructed** #Sites re-used **#Units exceeding Energy Star** #Units with bus/rail access #Low flow showerheads #Low flow toilets **#Units with solar panels** #Dishwashers replaced #Clothes washers replaced #Refrigerators replaced #Light fixtures (outdoors) replaced #Light Fixtures (indoors) replaced #Replaced hot water heaters #Replaced thermostats #Efficient AC added/replaced #High efficiency heating plants #Additional Attic/Roof Insulation

Proposed budgets for organizations carrying out Activity:

Responsible OrganizationOrganization TypeProposed BudgetHarris, CountyLocal Government\$ 0.00Texas General Land OfficeState Agency\$ 200,441,370.00

350

1

140

Location Description:

#Energy Star Replacement Windows

of Properties

Activities shall take place in Harris County. Zip Codes 77001 - 77009, 77011-77096, 77098-77099, 77336, 77338-77339, 77345, 77346, 77357, 77373, 77375, 77377, 77379, 77383, 77388, 77389, 77396, 77401, 77411, 77413, 77429, 77433, 77447, 77449, 77450, 77477, 77479, 77484, 77489, 77491, 77493, 77494, 77502 - 77508, 77520 - 77521, 77523, 77530, 77532, 77536, 77546, 77547, 77562, 77571, 77572, 77581, 77586, 77587 and 77598.

Activity Description:



Provider may perform housing implementation services, at the discretion of the GLO, to assist the GLO in the operation of Housing Assistance Program(s) in Harris County. These activities will meet low to moderate income national objective.

Environmental Assessment:	
Environmental Reviews:	None
Activity Attributes Subject to Section 3 Requirements:	Yes
Activity Supporting Documents:	None



Grantee Activity Number: HAP[Harris]_HMID_UN

Activity Title: HC HAP State Run

Activity Type:

Rehabilitation/reconstruction of residential structures

Project Number:

0012

Projected Start Date:

12/13/2020

Project Draw Block by HUD:

Not Blocked

Activity Draw Block by HUD:

Not Blocked

Block Drawdown By Grantee:

Not Blocked

National Objective:

Urgent Need: A community development need having a particular urgency because existing conditions pose a serious and immediate

threat to the health and welfare of the community

Activity Status:

Under Way

Project Title:

State-Managed Harris County Homeowner

Projected End Date:

12/13/2022

Project Draw Block Date by HUD:

Activity Draw Block Date by HUD:

Total Budget:

Grant Number Total Budget Most Impacted and Distressed Budget

B-17-DM-48-0001 \$85,903,444.00 \$85,903,444.00

B-18-DP-48-0001 \$ 0.00 \$ 0.00

<u>Total:</u> \$85,903,444.00 \$85,903,444.00

Other Funds: \$ 0.00

Total: \$ 85,903,444.00

Benefit Report Type:

Direct (Households)

Ancillary Activities

None

Proposed Beneficiaries	Total	Low	Mod	Low/Mod%
# Renter Households				0.0
# Owner Households	150			0.00
# of Households	150			0.00

Proposed Accomplishments Total



of Singlefamily Units 150 # of Multifamily Units # of Housing Units 150 # of Targeted Section 3 Labor Hours 1 # of Section 3 Labor Hours # of Total Labor Hours # of Elevated Structures 60 # of Substantially Rehabilitated Units # ELI Households (0-30% AMI) Activity funds eligible for DREF (Ike Only) #Units with other green **#Units deconstructed** #Sites re-used **#Units exceeding Energy Star** #Units with bus/rail access #Low flow showerheads #Low flow toilets **#Units with solar panels** #Dishwashers replaced #Clothes washers replaced #Refrigerators replaced #Light fixtures (outdoors) replaced #Light Fixtures (indoors) replaced #Replaced hot water heaters #Replaced thermostats #Efficient AC added/replaced #High efficiency heating plants #Additional Attic/Roof Insulation

Proposed budgets for organizations carrying out Activity:

Responsible Organization Organization Type Proposed Budget Harris, County Local Government \$ 0.00

Texas General Land Office \$ 85,903,444.00 State Agency

Location Description:

#Energy Star Replacement Windows

of Properties

Activities shall take place in Harris County. Zip Codes 77001 - 77009, 77011-77096, 77098-77099, 77336, 77338-77339, 77345, 77346, 77357, 77365, 77373, 77375, 77377, 77379, 77383, 77388, 77389, 77396, 77401, 77411, 77413, 77429, 77433, 77447, 77449, 77450, 77477, 77479, 77484, 77489, 77491, 77493, 77494, 77502 - 77508, 77520 - 77521, 77523, 77530, 77532, 77532, 77530, 775322, 77522, 77522, 77522, 77522, 77522, 77522, 77522, 77522, 77522, 77522, 775220, 775220, 7777536, 77546, 77547, 77562, 77571, 77572, 77581, 77586, 77587 and 77598.



Activity Description:

Provider may perform housing implementation services, at the discretion of the GLO, to assist the GLO in the operation of Housing Assistance Program(s) in Harris County. These activities will meet the urgent need national objective.

Environmental Assessment:

Environmental Reviews: None

Activity Attributes

Subject to Section 3 Requirements: Yes

Activity Supporting Documents: None

Project #/

0013 / State-Managed City of Houston Homeowner Assistance



Grantee Activity Number: HAP[Houston]_HMID_LMI

Activity Title: City of Houston HAP

Activity Type:

Rehabilitation/reconstruction of residential structures

Project Number:

0013

Projected Start Date:

12/15/2020

Project Draw Block by HUD:

Not Blocked

Activity Draw Block by HUD:

Not Blocked

Block Drawdown By Grantee:

Not Blocked

National Objective:

Low/Mod: Benefit to low- and moderate-income persons/families

Activity Status:

Under Way

Project Title:

State-Managed City of Houston

Projected End Date:

12/15/2022

Project Draw Block Date by HUD:

Activity Draw Block Date by HUD:

Total Budget:

Grant Number Total Budget Most Impacted and Distressed Budget

B-17-DM-48-0001 \$ 197,269,855.00 \$ 197,269,855.00 B-18-DP-48-0001 \$ 100,000,000.00 \$ 100,000,000.00

<u>Total:</u> **\$297,269,855.00 \$297,269,855.00**

Other Funds: \$ 0.00

Total: \$ 297,269,855.00

Benefit Report Type:

Direct (Households)

Ancillary Activities

None

Proposed Beneficiaries	Total	Low	Mod	Low/Mod%
# Renter Households				0.0
# Owner Households	1411		1411	100.00
# of Households	1411		1411	100.00

Proposed Accomplishments
of Singlefamily Units

1411



of Multifamily Units # of Housing Units # of Targeted Section 3 Labor Hours # of Section 3 Labor Hours # of Total Labor Hours # of Elevated Structures # of Substantially Rehabilitated Units # ELI Households (0-30% AMI) Activity funds eligible for DREF (Ike Only) #Units with other green **#Units deconstructed** #Sites re-used **#Units exceeding Energy Star** #Units with bus/rail access #Low flow showerheads #Low flow toilets **#Units with solar panels** #Dishwashers replaced #Clothes washers replaced #Refrigerators replaced #Light fixtures (outdoors) replaced #Light Fixtures (indoors) replaced #Replaced hot water heaters #Replaced thermostats #Efficient AC added/replaced #High efficiency heating plants

Proposed budgets for organizations carrying out Activity:

Responsible OrganizationOrganization TypeProposed BudgetHouston, City ofLocal Government\$ 0.00Texas General Land OfficeState Agency\$ 297,269,855.00

1411

1

705

Location Description:

#Additional Attic/Roof Insulation #Energy Star Replacement Windows

of Properties

Activities to take place throughout in the City of Houston. Zip Codes 77001 - 77009, 77011 - 77051, 77053 - 77096, 77098, 77099, 77339, 77345, 77373, 77377, 77489 and 77530.

Activity Description:

Provider may perform housing implementation services, at the discretion of the GLO, to assist the GLO in the operation of Housing Assistance Program(s) in The City of Houston. These activities will meet low to moderate income national objective.



Environmental Assessment:	
Environmental Reviews:	None
Activity Attributes Subject to Section 3 Requirements:	Yes
Activity Supporting Documents:	None



Grantee Activity Number: HAP[Houston]_HMID_UN

Activity Title: City of Houston HAP

Activity Type:

Rehabilitation/reconstruction of residential structures

Project Number:

0013

Projected Start Date:

12/15/2020

Project Draw Block by HUD:

Not Blocked

Activity Draw Block by HUD:

Not Blocked

Block Drawdown By Grantee:

Not Blocked

National Objective:

Urgent Need: A community development need having a particular urgency because existing conditions pose a serious and immediate

threat to the health and welfare of the community

Activity Status:

Under Way

Project Title:

State-Managed City of Houston

Projected End Date:

12/15/2022

Project Draw Block Date by HUD:

Activity Draw Block Date by HUD:

Total Budget:

Grant Number Total Budget Most Impacted and Distressed Budget

B-17-DM-48-0001 \$ 127,401,367.00 \$ 127,401,367.00

B-18-DP-48-0001 \$ 0.00 \$ 0.00

<u>Total:</u> **\$ 127,401,367.00 \$ 127,401,367.00**

Other Funds: \$ 0.00

Total: \$ 127,401,367.00

Benefit Report Type:

Direct (Households)

Ancillary Activities

None

Proposed Beneficiaries	Total	Low	Mod	Low/Mod%
# Renter Households				0.0
# Owner Households	605		605	100.00
# of Households	605		605	100.00

Proposed Accomplishments Total



# of Singlefamily Units	605
# of Multifamily Units	
# of Housing Units	605
# of Targeted Section 3 Labor Hours	1
# of Section 3 Labor Hours	1
# of Total Labor Hours	1
# of Elevated Structures	302
# of Substantially Rehabilitated Units	
# ELI Households (0-30% AMI)	
Activity funds eligible for DREF (Ike Only)	
#Units with other green	
#Units deconstructed	
#Sites re-used	
#Units exceeding Energy Star	
#Units with bus/rail access	
#Low flow showerheads	
#Low flow toilets	
#Units with solar panels	
#Dishwashers replaced	
#Clothes washers replaced	
#Refrigerators replaced	

#Replaced hot water heaters

#Light fixtures (outdoors) replaced #Light Fixtures (indoors) replaced

#Replaced thermostats

#Efficient AC added/replaced

#High efficiency heating plants

#Additional Attic/Roof Insulation

#Energy Star Replacement Windows

of Properties

Proposed budgets for organizations carrying out Activity:

Responsible OrganizationOrganization TypeProposed BudgetHouston, City ofLocal Government\$ 0.00Texas General Land OfficeState Agency\$ 127,401,367.00

Location Description:

Activities to take place throughout in the City of Houston. Zip Codes 77001 - 77009, 77011 - 77051, 77053 - 77096, 77098, 77099, 77339, 77345, 77373, 77377, 77489 and 77530.

Activity Description:

Provider may perform housing implementation services, at the discretion of the GLO, to assist the GLO in the



operation of Housing Assistance Program(s) in The City of Houston. These activities will meet the urgent need national objective.

Environmental Assessment:

Environmental Reviews: None

Activity Attributes

Subject to Section 3 Requirements: Yes

Activity Supporting Documents: None

Action Plan History

Version	Date
P-17-TX-48-HIM1 AP#17	10/31/2022
P-17-TX-48-HIM1 AP#16	07/29/2022
P-17-TX-48-HIM1 AP#15	04/29/2022
P-17-TX-48-HIM1 AP#14	01/28/2022
P-17-TX-48-HIM1 AP#13	10/29/2021
P-17-TX-48-HIM1 AP#12	07/29/2021
P-17-TX-48-HIM1 AP#11	05/04/2021
P-17-TX-48-HIM1 AP#10	01/25/2021
P-17-TX-48-HIM1 AP#9	10/22/2020
P-17-TX-48-HIM1 AP#8	07/29/2020
P-17-TX-48-HIM1 AP#7	04/29/2020
P-17-TX-48-HIM1 AP#6	03/04/2020
P-17-TX-48-HIM1 AP#5	01/28/2020
P-17-TX-48-HIM1 AP#4	10/30/2019
P-17-TX-48-HIM1 AP#3	07/30/2019
P-17-TX-48-HIM1 AP#2	06/06/2019
P-17-TX-48-HIM1 AP#1	04/30/2019

